UNITED STATES DEPARTMENT OF THE INTERIOR BUREAU OF LAND MANAGEMENT

REDEIVED PLEEMAIL ROOM

	APPLICATION FOR PERMIT TO DRIL	L, DEI	EPEN, OR PLUG BACK 3 PH 1:31
la.	TYPE OF WORK DRILL	5. 1	LEASE NUMBER FARMINGTON DESCENCE APEA SF-077874
1b.	TYPE OF WELL : GAS	6. 1	IF INDIAN, ALL. OR TRIBE NAME
2.	OPERATOR SOUTHLAND ROYALTY CO.	7. t	UNIT AGREEMENT NAME
3.	ADDRESS & PHONE NO. OF OPERATOR P O BOX 4289 FARMINGTON, NM 87499		FARM OR LEASE NAME HANKS WELL NO. 230
4.	LOCATION OF WELL 1460'S 855'W	11. 5	FIELD, POOL, OR WILDCAT BASIN FRUITLAND COAL SEC. T. R. M OR BLK. SEC. 7 T27N R09W NMPM
14.	DISTANCE IN MILES FROM NEAREST TOWN 10 MILES FROM BLOOMFIELD	12. (COUNTY 13. STATE SAN JUAN NM
15.	DISTANCE FROM 16. ACRE PROPOSED LOCATION 855' TO NEAREST PROPERTY OR LEASE LINE.	S IN I	LEASE 17. ACRES ASSIGNED TO WE
18.		2104' HZED ARE LATTACHE	D procedural review pursuant to 43 CFR 316
21.	ELEVATIONS (DF, FT, GR, ETC.)	22	. APPROX. DATE WORK WILL START
23.	PROPOSED CASING AND	CEMEN'	TING PROPRATE GET VEN
4	OIL CONSERVATION DAY. SANTA FE	LAN	MAY2 6 1989
24.	AUTHORIZED BY REGULATORY AFFAIRS	e P	OIL CON. DIV. BELEGG ABATEOVED AS AMENDED
	IT NO. APPROVA	L DAT	
NOTE	OVED BYTITLE : THIS FORMAT IS ISSUED IN LIEU OF U	JS BLM	FORM 3160-3.

NMOCD

KELLAHIN, KELLAHIN and AUBREY

Attorneys at Law

W. Thomas Kellahin Karen Aubrey

Jason Kellahin Of Counsel El Patio - 117 North Guadalupe
Post Office Box 2265

Santa Fé, New Mexico 87504-2265

Telephone 982-4285 Area Code 505

April 5, 1989

Mr. Michael E. Stogner Oil Conservation Division Post Office Box 2088 Santa Fe, New Mexico 87501

Re: Meridian Oil Inc. Applications for Unorthodox and Administrative Fruitland Coal Gas Locations for Hanks Well No. 205 and Reid Well No. 705 (236)

Dear Mr. Stogner:

I have received copies of your letters dated March 27, 1989, copies enclosed. Mr. John Caldwell of Meridian Oil Inc. informs me that each well has been subsequently relocated to standard well locations.

Accordingly, the Examiner's hearing for these two cases now docketed for April 26, 1989 can now be dismissed.

Very truly yours,

W. Thomas Kellahin

WTK/rs Encl.

cc: Mr. John Caldwell - Meridian Oil Inc. Mr. Alan Alexander - Meridian Oil Inc. OIL CONSERVATION DIVISION
SANTA FE

STATE OF NEW MEXICO



GARREY CARRUTHERS

GOVERNOR

ENERGY, MINERALS AND NATURAL RESOURCES DEPARTMENT

OIL CONSERVATION DIVISION

RECEIVED MAR 28 1989

POST OFFICE BOX 2088 STATE LAND OFFICE BUILDING SANTA FE, NEW MEXICO 87504 (505) 827-5800

March 27, 1989

Meridian Oil, Inc. P.O. Box 4289 Farmington, NM 87499-4289

Attention: Peggy Bradfield

RE: Administrative Application for an Unorthodox Coal Gas Well Location; Southland Royalty Company; Hanks Well No. 230, 1640' FSL - 135' FWL, L-7-27N-9W, Basin Fruitland Coal (Gas) Pool, San Juan County,

New Mexico.

Dear Ms. Bradfield:

Due to the extremity of your request and lack of sufficient evidence to show the necessity of this particular location, this application will be set for hearing on the next available Examiner's Docket scheduled for April 26, 1989.

Sincerely,

Michael E. Stogner Chief Hearing Officer

MES/ag

cc: Oil Conservation Division - Aztec

W. Thomas Kellahin 🗸



ENERGY, MINERALS AND NATURAL RESOURCES DEPARTMENT

OIL CONSERVATION DIVISION

GARREY CARRUTHERS

GOVERNOR

Mike Stoguer

POST OFFICE BOX 2088

PATE LAND OFFICE BUILDING

From: Evnic Buscharta FE. NEW MEXICO 87504

(505) 827-5800

March 27, 1989

Meridian Oil, Inc. P.O. Box 4289

Farmington, NM 87499-4289

Attention: Peggy Bradfield

RE:

Administrative Application for an Unorthodox Coal Gas Well Location; Southland Royalty Company; Hanks Well No. 230, 1640' FSL - 135' FWL, L-7-27N-9W, Basin Fruitland Coal (Gas) Pool, San Juan County,

New Mexico.

Dear Ms. Bradfield:

Due to the extremity of your request and lack of sufficient evidence to show the necessity of this particular location, this application will be set for hearing on the next available Examiner's Docket scheduled for April 26, 1989.

Sincerely,

Michael E. Stogner Chief Hearing Officer

MES/ag

cc:

Oil Conservation Division - Aztec /

W. Thomas Kellahin

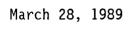
Dea Mike: I concresse ith Meridians applied con. I in spected the Location



T. D. Autry Division Production Manager **Amoco Production Company**

OIL CONSERVATION DIVISION

Southern Division 1670 Broadway P.O. Box 800 Denver, Colorado 80201 303-830-4040



New Mexico Oil Conservation Division 310 Old Santa Fe Trail Road Santa Fe, New Mexico 87504

Attention: Mr. William LeMay

Waiver of Objection Unorthodox Locations Meridian Oil Inc. San Juan County, NM

This is in response to Meridian's request for Waiver of Objection to three unorthodox well locations in the Basin Fruitland Coal Pool.

Enclosed are copies of Meridian's waiver requests, approved by Amoco Production Company, successor in interest to Tenneco Oil Company, for the following wells:

<u>Well Name</u>	<u>Location</u>	<u>Waiver Request</u>
Reid #704	NE-19-28N-9W	Unorthodox location
Reid #705	SW-19-28N-9W	Unorthodox location
Hanks #230	SW-7-27N-9W	Unorthodox location

JLS/oad

Enclosure

cc:

Meridian Oil Inc.

89006.JLS

MERIDIAN OIL

February 25, 1989

Mr. William LeMay New Mexico Oil Conservation Division Post Office Box 2088 Santa Fe, New Mexico 87504

Dear Mr. LeMay:

This is a request for administrative approval for an unorthodox gas well location in the Basin Fruitland Coal Pool.

It is intended to locate the Southland Royalty Company's Hanks #230 at 1640' from the South line and 135' from the West line of Section 07, T-27-N, R-9-W, San Juan County, New Mexico.

The terrain and a wash makes this location necessary.

A copy of this application is being submitted to all offset operators by certified mail with a request that they furnish your Santa Fe office with a Waiver of Objection, and return one copy to this office.

Plats showing the proposed well location and the terrain in Section 7, along with an ownership plat, are attached.

Jeggy Bradfield

reggy bradriero

Sincerely yours,

encl.

WAIVER

hereby waives objection to Southland Royalty Company's application for an unorthodox location for their Hanks #230 as proposed above.

Ву: ________

Date: 3 24/89

xc: Meridian Oil Inc. Tenneco Oil Company

FEB 27 REC'D
TENNECO OIL COMPANY
WRMD Joint Inforest Dept.

MERIDIAN OIL



Mr. William LeMay New Mexico Oil Conservation Division Post Office Box 2088 Santa Fe, New Mexico 87504

Dear Mr. LeMay:

This is a request for administrative approval for an unorthodox gas well location in the Basin Fruitland Coal Pool.

It is intended to locate the Southland Royalty Company's Hanks #230 at 1640' from the South line and 135' from the West line of Section 07, T-27-N, R-9-W, San Juan County, New Mexico.

The terrain and a wash makes this location necessary.

A copy of this application is being submitted to all offset operators by certified mail with a request that they furnish your Santa Fe office with a Waiver of Objection, and return one copy to this office.

Plats showing the proposed well location and the terrain in Section 7, along with an ownership plat, are attached.

Since	cely <u>y</u>	yours,		
		\nearrow	1 -	_
Sign	no s	Drai	epu	ld
Peggy	Bradi	field		


encl.

WAIVER

	hereby	wa	aives object	tion to So	outh	land Ro	oyalty
	any's application for as proposed above.	an	unorthodox	location	for	their	Hanks
ву:			Date:				
xc:	Meridian Oil Inc. Tenneco Oil Company						
	Copy Send to E. Bosch	2/2	7/89	•			

MERIDIAN OIL

Mr. William LeMay New Mexico Oil Conservation Division Post Office Box 2088 Santa Fe, New Mexico 87504



Dear Mr. LeMay:

This is a request for administrative approval for an unorthodox gas well location in the Basin Fruitland Coal Pool.

It is intended to locate the Southland Royalty Company's Hanks #230 at 1640' from the South line and 135' from the West line of Section 07, T-27-N, R-9-W, San Juan County, New Mexico.

The terrain and a wash makes this location necessary.

A copy of this application is being submitted to all offset operators by certified mail with a request that they furnish your Santa Fe office with a Waiver of Objection, and return one copy to this office.

Plats showing the proposed well location and the terrain in Section 7, along with an ownership plat, are attached.

Sincerely yours,

Peggy Bradfield

encl.

WAIVER

Meridian Oil Inc. hereby waives objection to Southland Royalty Company's application for an unorthodox location for their Hanks #230 as proposed above.

By: Culuen

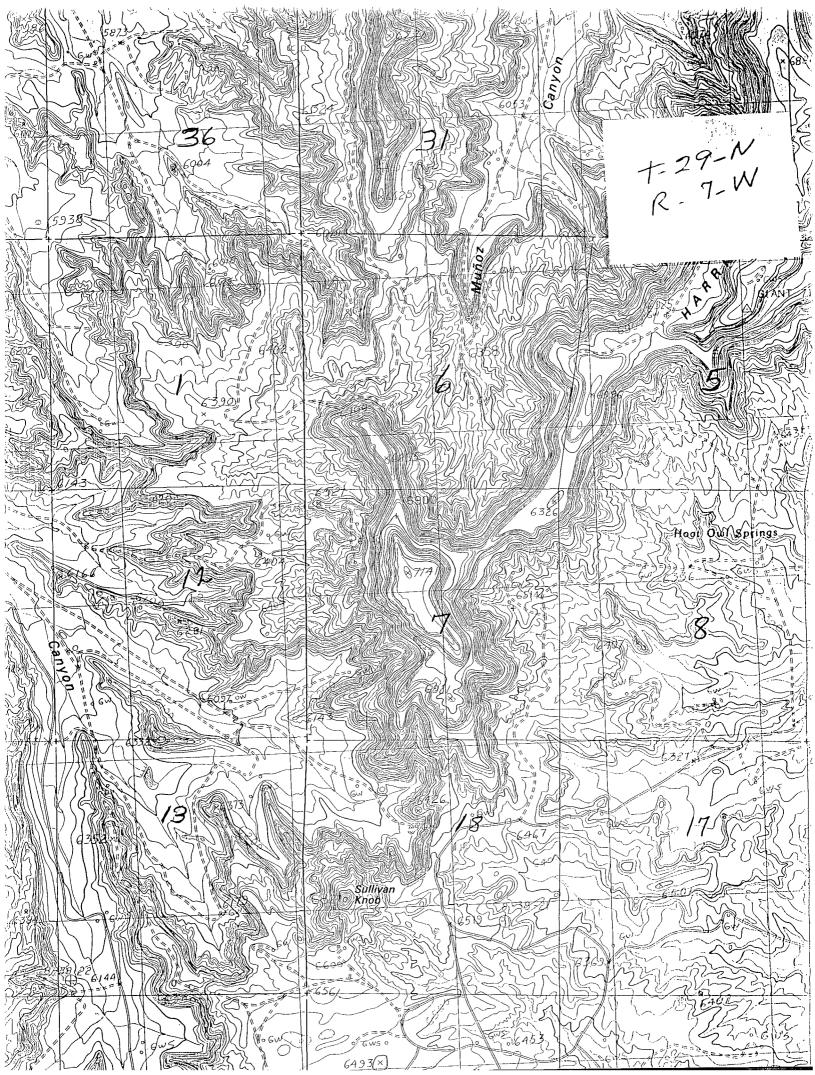
Date: 2/27/89

xc: Meridian Oil Inc.
Tenneco Oil Company

SOUTHLAND ROYALTY CO.

Well Name Hanks #230, Fruitland Coal

Footage---- 1640' FSL; 135' FWL APPLICATION FOR NON-STANDARD LOCATION New Mexico County San Juan Sinte _ Section 7 Township 27N Runge 9W (1)(2) (1)Southland Royalty Co. Hanks Well No. 23 800 FNI-1120 FWE Spud: 7/6/69 Fulcher Kute Pictored Chills Completion South land Royalty Co. ⁾(1) (1)Wanks Will No. 11E 1345 FNL - 750 FWL Spud: 10/19/79 Busin Dokota Complete Southland Royalty to. Hunks Well No. 5 1450 FSL - 790 FUL Spud: 5/15/52 Fulcher Kitz Richard Clists Completion (1) $\overline{(1)}$ (2) Southland Royalty Co. Hunks Well No. 11 1450 1854 - 930 FWE Spod: 5/22/60 Basin Pakota Completio (2) (2) (3) REMARKS: OFFSET OPERATORS: (1) Southland Royalty Company (2) Meridian Oil Inc. Tenneco Oil Company



Form C-102

STATE OF NEW MEXICO P. O. BOX 2084 ENERGY MO MINERALS DEPARTMENT SANTA FE, NEW MEXICO 87501 All distances must be from the outer boundaries of the Section Operator Well No. Southland Royalty Company Hanks (SF - 077874)230 County Unit Letter 27 North 9 West San Juan Actual Factage Location of Wells 1640 feet from the South 135 feet from the West line and line Ground Level Elev. Producting Formation Dedicated Acreage: Fruitland Coal 6121 Basin 323.36 Acre 1. Outline the acreage dedicated to the subject well by colored pencil or hachure marks on the plat below. 2. If more than one lease is dedicated to the well, outline each and identify the ownership thereof (both as to workin interest and royalty). 3. If more than one lease of different ownership is dedicated to the well, have the interests of all owners been consol dated by communitization, unitization, force-pooling. etc? If answer is "yes," type of consolidation Yes If answer is "no," list the owners and tract descriptions which have actually been consolidated. (Use reverse side c this form if necessary.). No allowable will be assigned to the well until all interests have been consolidated (by communitization, unitization forced-pooling, or otherwise) or until a non-standard unit, eliminating such interests, has been approved by the Divisic * Non-standard due to terrain and pipelines. CERTIFICATION 12.1264 I hereby certify that the information co tained herein is true and complete to to best of my knowledge and belief. Regulatory Affairs Southland Royalty Co $^{\prime }\rho _{\cdot }^{\prime }\sigma _{\prime }$ Company EDIN 10-31-88 Registered Prolessional Engineer and/or Land Surveyor Neale C. Edwards

Certificate No.

6857

2000

1500

1000

500

14 50

1860



STATE-OF NEW MEXICO

ENERGY AND MINERALS DEPARTMENT

OIL CONSERVATION DIVISION AZIEC DISTRICT OFFICE

1000 PIO BNAZOS ROAD AZTEC, NEW MEXICO 87410 (505) 334-6178

OIL CONSERVATION DIVISION BOX 2088 SANTA FE, NEW MEXICO 87501		
DATE 3-10-29		
RE: Proposed MC	APR 1669	
Gentlemen:		
I have examined the application day	ted	#***
for the Mendien OI Inc	- Harles \$230	4-7-27N-9a
Operator and my recommendations are as follows:		Unit, S-T-R
Yours truly,		
J. Busch		