RECEIVED

JUL 3 1 1989

OIL CONSERVATION DIV.

SANTA FE

July 26, 1989

New Mexico Oil Conservation Division

ATTN: Mike Stogner

P 0 Box 2088

Santa Fe. New Mexico 87504

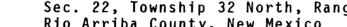
RE: Application for Unorthodox Location

Nassau Resources, Inc. Carracas Unit 22 B #9

1830 FSL - 880' FEL

Sec. 22, Township 32 North, Range 4 West, NMPM

Rio Arriba County, New Mexico



Gentlemen:

Nassau Resources, Inc., hereby requests administrative approval of an unorthodox location for the captioned well based upon terrain.

As indicated by the attached topographic map, the terrain in this section is extremely rough and no other drill sites in the south half of this section are feasible.

Attached is a copy of a letter from Philip Settles of the Jicarilla Ranger District of Carson National Forest indicating their guidelines for development.

This well is in Nassau's Carracas Unit. Lou Deane Montoya, owner of unleased mineral rights in the NW/4 of Section 23, has been notified of this application by certified mail. Amoco Production Co., a party to the unit has also been notified by certified by mail. Kindermac Partners is an operating affiliate with Nassau Resources, Inc. and has been notified of the application.

Also attached are the C-102 plat and production map.

Please contact us if anything further is required to complete this application.

Respectfully submitted,

Fran Perrin

Fran Perrin

Attachments

Main Office Jerome P. McHugh & Associates Operating Affiliate: Nassau Resources, Inc. 650 South Cherry, Suite 1225 Denver, Colorado 80222 (303) 321-2111

XC: Ernie Busch, NMOCD, Aztec, NM Kindermac Partners

Amoco Production Co. Lou Deane Montoya

State of New Mexico Energy, Minerals and Natural Resources Department

Form C-102 Revised 1-1-89

OIL CONSERVATION DIVISION

P.O. Box 2088

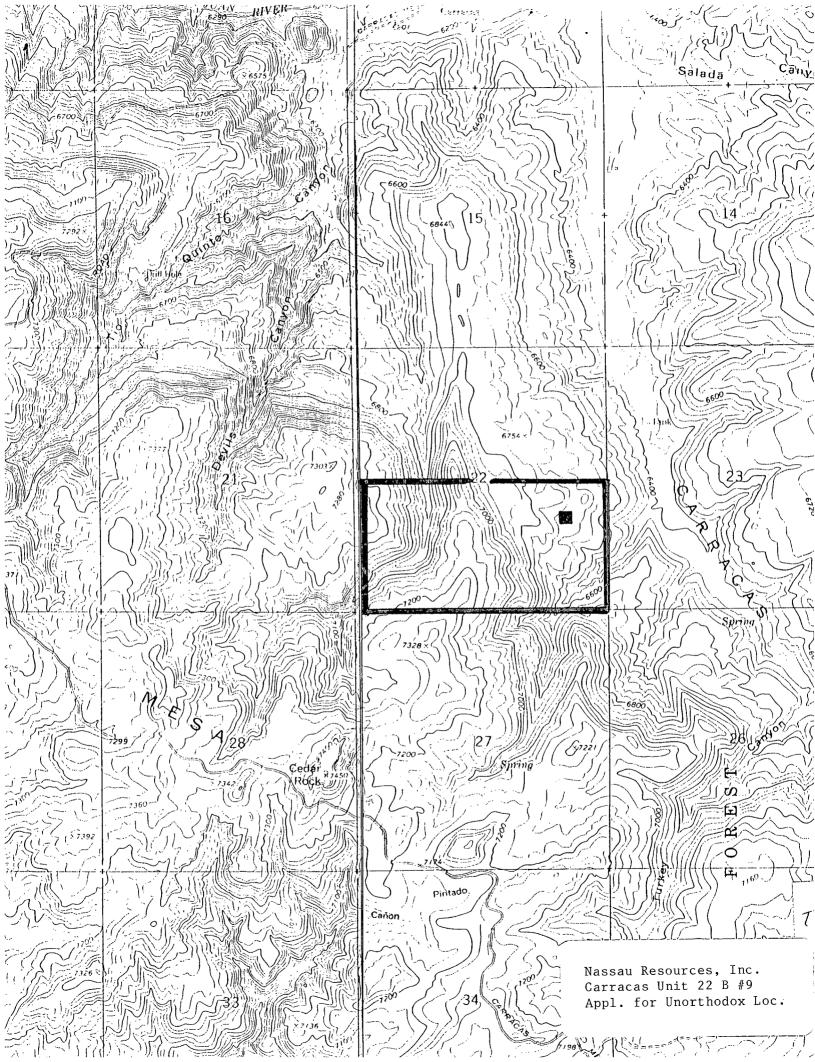
Santa Fe, New Mexico 87504-2088

DISTRICT I P.O. Box 1980, Hobbs, NM 88240 DISTRICT II P.O. Drawer DD, Anesia, NM 88210

DISTRICT III 1000 Rio Brazos Rd., Aziec, NM 87410

WELL LOCATION AND ACREAGE DEDICATION PLAT

Operator				istancos must ba	Lease	- COLINATION	or and socion				Well No.	
Nassau	Resource	s, Inc			Carra	icas Unit	22 B			1		9
Init Letter	etter Section Township				Range				County			
		22]	32 North	4 Wes	t	NM	PM.	<u> </u>	Rio	Arriba	
iciual Footage Loc	cation of Wel):										
1830 Bround level Elev.	led from t		South Formation	line and	Pool 88	30	[cet f	mm.	llic	East	line Dedicated Acr	
	i	•		0	1	.deland	C 1			- 1		_
6715			uitland	COBI Well by colored pe		itland					320.0	Acies
				•		·					,	
2. If mor	re than one le	asc is dedi	icated to the we	ll, outline cach an	d identify the ow	nenship thenso	f (both as to w	orkir	ag interes	n par	yalty).	
				t or batteribab at c	ic well, have the	interest of all	ownen, been co	osoc	رط لمدداذ	соппл	noiteziiai	
	ation, force-p Yes			answer is "yes" ty	me of concertibuti	on Uniti	zarion -	- C	arrac	ac I	luit	
lf answe	r is "no" list :		and tract desci	ipions which hav	e actually been c	onsolidated. (Use reverse aid	k of	arraz	: Q Q U	511 T. F	
	n if neccessar			all interests bear		1 0 11 00 00 00 11						
				all interests have l terest, has been a			mitanon, mmut	THOR	, loiced	pooning,	or otherwise;	
						·····			ODE	DATO	AD CEDTH	FICATION
1				- 1	•	1		İ			·	TCATION the information
ł	ļ			į.		!			onsained	herein	in true and	complete to t
Į	ļ			- 1		!		10	LLI of my	Lnowla	dge and belie	f.
	ļ			l		j .		rs	ighature		#/	
1	!	NT .	D	.		!				M		
}	•			sources, I Init 22 B		(Ī	rigical N	ime /	1	
				Unorthodo		[Y	Jame	s s.	Hazen	
	ĺ		-			()		11/	osition			
	i,			-		i i				d Su	pt.	
	1			{		 		'	Company			. T
	1			}		1			Dale	au K	esource	s, inc.
	i			}		i		1	6/26	/89		
	i		SECTION	22		j		F			OD CEDT	FICATION
-	-				Maria de Compositorio de 1800	-			201	CAEL	OK CEKTI	FICKTION
NM 59696	•					1						Il location sho
Amoco Pr	coductif	on Co.		1		•		1 1		,		om field notes ne or under
100%	ļ			•			- 880' -	11	supervisa	on, and	l that the s	ame is true c
1	ļ			1		! (Q)~	BOO	. 1		to the	but of my	y knowledge d
	ļ			1					belief.	-,		
	į								Date Su	•	Seil 27	1090
									Signabu	· 2 4 s	April 27.	1707
	į į					1 1			Professi	onal Sul	April 27.	EAU
	:					1830				Sin Ch	High AISE	
	i			1		יטכטו			<u>.</u>	8	Eld III	Ca Zi
1	i			1		i I			قى مىھ		Bare	1 19
1	i			1					8 C	24	di Mid	proposi
		A CONTRACTOR OF THE PARTY OF TH	-Constitution of the Constitution of the		السنجي المستحدد				Cenifo Edga	2 6"	5979	
- January					- Newson and			7	Edga	3	Staning CA	279 3 Col 34
0 330 660	990 13	10 1650	1980 2310	2640	2000 1500	1000	500	0		A.	NANA Q	17641.





Reply to: 2820

Date: August 3, 1988

Mr. James Hazen Nassau Resources, Inc. P.O. Box 809 Farmington, New Mexico 87499

Dear James:

It was brought to my attention by Mike Atchison that you will be needing to apply for some unorthadox locations for some of the wells in the Carracas Unit. The current location in need of unorthadox approval is the well location just northwest of the Carracas Administrative site, Section 18, T. 32 N., R. 4 W. The need for moving the location to the new site is based upon wildlife habitat protection and in keeping within the guidelines set forth in the Carson Forest Plan. The Plan, as you know, has a major emphasis in wildlife and wildlife habitat. Also key to this request for moving the location is the current Off-Road-Vehicle restriction policy in place over the entire Carracas Unit. This restriction is in place to limit off-roadvehicle travel within a key wildlife management area so that security area will not be lost by unnecessary road construction.

Whenever possible, locations will be required to be placed along open access roads. Further unorthadox locations can be expected within the Carracas Unit to keep in line with the management direction set forth for this area.

Because of this management direction and the probability of future relocations, I would hope the approval of these unorthadox locations can become routine. If not, please don't hesitate to contact me for further help or if needed to appear in person before the approving officer. If you have any questions, please give me a call.

Sincerely,

PHILIP R. SETTLES


District Forest Ranger

Chilip R Settles

Jerome P. McHugh Farmington, N.M.

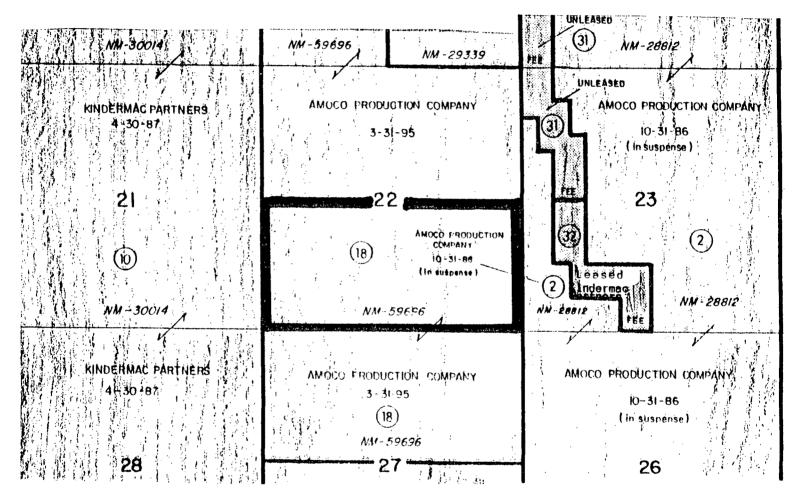
CARING FOR THE LAND AND SERVING PEOPLE





LEASE PLAT

Township 32 North, Range 4 West NMPM Rio Arriba County, NM



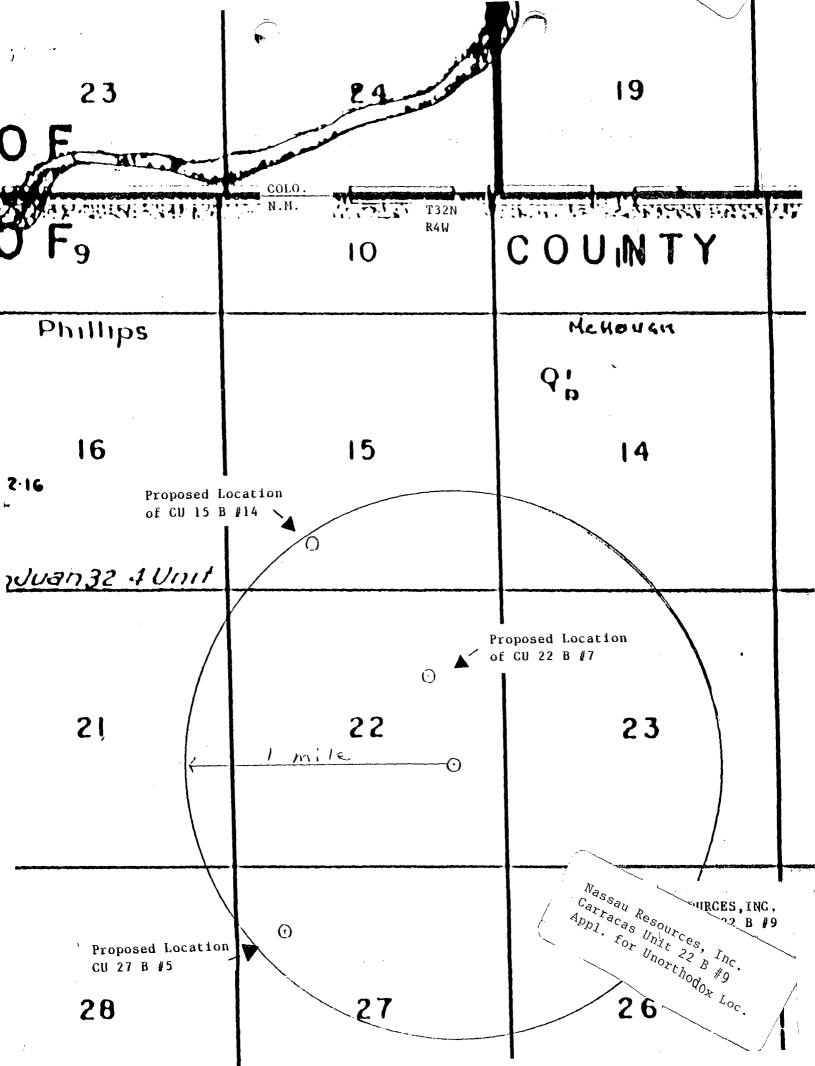
Party to the Unit:
Amoco Production Co.

Operating Affiliate:
Kindermac Partners

Unleased Fee:

Parcel #31 (a Portion of the NW/4 of Sec. 23) Mineral rights owned by J.C. Montoya A/K/A Carlos Montoya, dec. & Lou Deane Montoya 2258 21st Ave.
San Francisco, CA 94116

Nassau Resources, Inc. Carracas Unit 22 B #9 Appl. for Unorthodox Loc.





Amoco Production Company

Denver Region 1670 Broadway P.O. Box 800 Denver, Colorado 80201 303-830-4040

August 3, 1989

RECEIVED

AUG 7 1989

Michael Stogner New Mexico Oil Conservation Division P.O. Box 2088 Santa Fe, NM 87504

OIL CONSERVATION DIV. SANTA FE

File: NWA-601-986.511

Waiver of Objection to Nassau Resources, Inc. application for unorthodox location Carracas Unit 22 "A" Well No. 9 Section 22-T32N-R4W

Rio Arriba County, New Mexico

Amoco Production Company has no objection to the above referenced application by Nassau Resources, Inc. for an unorthodox location for the Carracas Unit 22 "B" Well No. 9 as proposed.

Sincerely,

J.W. Hawkins

JWH/jb

cc: Fran Perrin

Jerome P. McHugh and Associates

P.O. Box 809

Farmington, NM 87499

J.L. Spitler - Building



STATE OF NEW MEXICO

ENERGY AND MINERALS DEPARTMENT

OIL CONSERVATION DIVISION AZTEC DISTRICT OFFICE

GARREY CARRUTHERS
GOVERNOR

1000 PIO BRAZOS POAD AZTEC, NEW MEXICO 87410 (505) 334-8178

Date: 4-8-89	
Oil Conservation Division P.O. Box 2088 Santa Fe, NM 87504-2088	
Re: Proposed MC Proposed DHC Proposed NSLK Proposed SWD Proposed WFX Proposed PMX	AUG 1 0 1989 OIL CONSERVATION DIV. SANTA FE
Gentlemen:	
$\frac{\mathcal{I}-2\mathcal{J}-3\mathcal{J}\mathcal{N}-\mathcal{U}\mathcal{U}}{\text{Unit, S-T-R}}$ and my r	Carracas Must 22B#9 Lease & Well No. ecommendations are as follows:
Yours truly,	AUG 1 0 1989 OIL CONSERVATION ONV. SANTA FEE