# NORTHWEST PIPELINE CORPORATION ONE OF THE WILLIAMS COMPANIES

P.O. BOX 58900 SALT LAKE CITY, UTAH 84158-0900 801-583-8800 FAX: (801) 584-6483

June 7, 1994

New Mexico Oil & Gas Conservation Commission P.O. Box 2088 State Land Office Building Santa Fe, New Mexico 87504

Attention:

Mike Stogner

Chief Hearing Examiner/Engineer

Re: Application for Unorthodox Locations and Non-Standard Proration Unit.

Dear Mr. Stogner:

The Bureau of Land Management and the Bureau of Reclamation has requested Northwest Pipeline (NWP) stake two wells in our upcoming drilling program as unorthodox locations. Both agencies have indicated that you would approve these locations administratively.

The proposed wells are: 1)=Rosa=Unit=#138, located=2218'\_ESL\_,580'\_EEL\_(Unit=C), section=17,=T31N,=R6W, San Juan-Co., 2) Rosa Unit #140, located 1861' FSL, 1705' FWL (Unit K), section 22, T31N, R6W, Rio Arriba Co.. The #138 has been proposed as a dually-completed Pictured-Cliffs and Mesa-Verde well. The #140 has been proposed as a Pictured Cliffs well (see attached wellbore diagrams).

The offset acreage from both wells lies within the boundaries of the Rosa Unit. As Unit operator, NWP does not oppose the unorthodox locations.

NWP has proposed the Rosa Unit #137, a dually completed Mesa Verde and Pictured Cliffs well, staked 1321' FSL, 820' FWL, section 31, T31N, R5W, Rio Arriba Co.. There are only 465.88 acres in section 31; 320 acres in the E/2 and 145.88 acres (lots 1-4) in the W/2. NWP proposes to dedicate the Mesa Verde: N/2 and S/2 and the Pictured Cliffs: NE/4, SE/4 and Lots 1-4. The #137 Mesa Verde will have S/2 dedication (232.99 acres) and the Pictured Cliffs will have Lots 1-4 dedication (145.88 acres).

The offset operator, Phillips Petroleum Co., has signed a waiver which should be in your possession. If you do not have a signed copy of the waiver, please let me know and I will send or fax you a copy.

If you have any questions, please call me at (801)584-7103. Thank you for your help.

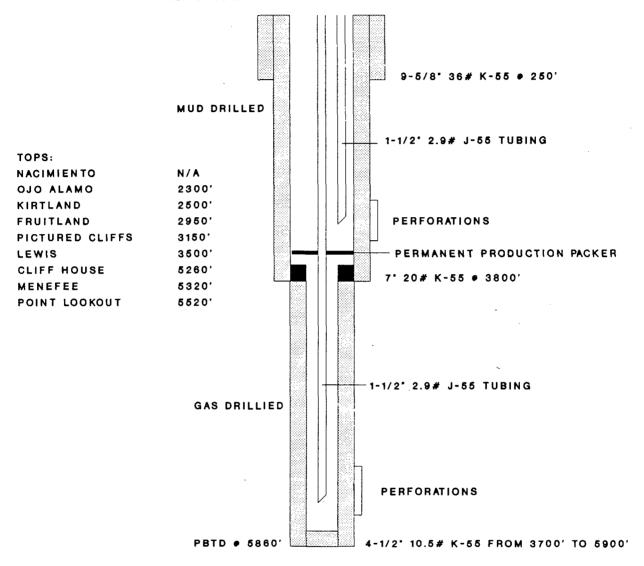
Sincerely

Mark McCallister

Sr. Engineer, Production & Drilling

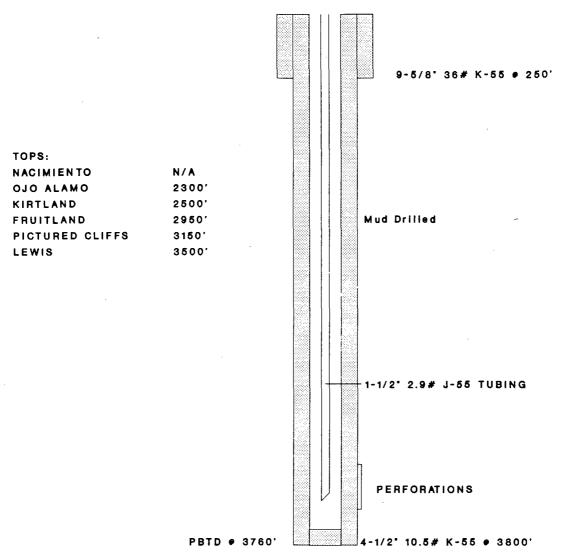
file:unorthlc

## WELLBORE DIAGRAM TYPICAL ROSA UNIT PC/MV DUAL COMPLETION



HOLE SIZE	CASING	CEMENT	VOLUME	TOP OF CMT
12-1/4"	9-5/8" 36#	135 SX	160 CU.FT.	SURFACE
8-3/4"	7° 20#	550 SX	1050 CU.FT.	SURFACE
6-1/4	4-1/2" 10.5#	220 SX	380 CU.FT.	LINER TOP

## WELLBORE DIAGRAM TYPICAL ROSA UNIT PICTURED CLIFFS WELL



	HOLE SIZE	CASING	CEMENT	VOLUME	TOP OF CMT
	12-1/4"	8-5/8" 24#	175 SX	207 CU.FT.	SURFACE
į	6-3/4	4-1/2" 10.5#	490 SX	925 CU.FT.	SURFACE
					<u> </u>
İ					

District 1 PO Box 1980, Hobbs, NM 88241-1980 |
District II PO Drawer DD. Artesia, NM 88211-0719 |
District III 1000 Rio Brazos Rd., Aztec, NM 87410 |
District IV PO Box 2088, Santa Fe, NM 87504-2088

API Number

## State of New Mexico Energy, Minerals & Natural Resources Department

OIL CONSERVATION DIVISION PO Box 2088 Santa Fe, NM 87504-2088

WELL LOCATION AND ACREAGE DEDICATION PLAT

<sup>2</sup> Pool Code

66725

Form C-102
Revised February 10, 1994
Instructions on back
Submit to Appropriate District Office
State Lease - 4 Copies
Fee Lease - 3 Copies

PICTURED CLIFF

Certificate Number

AMENDED REPORT

* Property Code		<del></del>	-	¹ Propert	y Name		Well Number
008480		ROSA UNIT					# 137
' ogrid no. 16189		NORTHWEST	PIPELIN	Operato E CORPOR			• Elevation 6548
				10 Surface	Location		
UL or lot no.	Section 31	Township Range 31N 5W	Lot idn	Feet from the 1321'	North/South line FSL	Feet from the East/Wes 820' FW	
	<b></b>	<sup>11</sup> Botton	n Hole l	Location I	f Different	From Surface	
UL or lot no.	Section	Township Range	Lot Idn	Feet from the	North/South line	Feet from the East/We:	st line County
ofs 1-4 145.8		Y U		der No.			
NO ALLOW	ABLE W					L INTERESTS HAVE E ED BY THE DIVISION	
	16					17 OPERATOR  I hereby certify that the i	CERTIFICATION  nformation contained herein is best of my knowledge and belief
		LOT 1					
						Signature	
						Printed Name	
		LOT 2				Title	
						Date	
			SEC.	31			CERTIFICATION
						was plotted from field not me or under my supervisi and correct to the best of	•
		LOT 3				Date of Survey	5, 1994
		20, 0				Signature and Sealest Pro	netalional Surveyor:
		820'					N D L
		LOT 4				Harry	Jatan

JEFFRIES & ASSCC.

P.02/05

istrict i 2 Now 1980. Hobbs, NM 80241--1920 istrict if D Drawy DD, Artonin. NM 80211-0718 istrict III 500 Rio Branco Rd., Astro, NN 87610 littlet IV 6 Now 2086, Santa Fo, NM 67504--2068 State of New Mexico Energy, Minarale & Natural Resources Department

OIL CONSERVATION DIVISION PO Box 2088 Santa Fe, NM 87504-2088 Form C-102
Revised Pabruary 10, 1994
Instructions on back
Submit to Appropriate District Office
Stata Lasse - 4 Copies
Fee Lasse - 3 Copies

AMENDED REPORT

		WELL	LOC	ATION	AND AC	REAGE DE				
- Tay	Number			' Paul Code			PICTURED			
Property Cod	•	ROSA	UNIT		Preparty	सङ्क्ष			•	# 138
7 фара Мо.		NORTH	WEST	PIPELIN	E CORPORA					Elevellen 6399
					Surface					
Ut or let be	8action 17	31N	6W	Lot Ida	2218 <sup>1</sup>	FSL FSL	Feet from the 580'	Sant/Yest FEL	line	SAN JUAN
	· · · · · · · · · · · · · · · · · · ·					Different 1				· · · · · · · · · · · · · · · · · · ·
UL ar fet 80.	Section	Township	Range	ial ida	Fort frem the	harth/South Ime	Pest from the	Bost/Fost	line .	County
Dedicated Acres	1) Joinh	de jusin e C	I Instidation U	Code 10 Dr	dar No.		1	<u> </u>		
NO ALLO	WABLE W	OR A	SSIGNE NON-S	TANDARD	UNIT, HAS	TION UNTIL ALL	L INTERESTS ED BY THE	HAVE BE	EN (	CONSOLIDATED
	•	Glanco	SEC.		Judan (		Printed Num Title Date 15 SUR\	VEYOR (	CER'	PIFICATION AND AND AND AND AND AND AND AND AND AN
for con	Set of weren	herr Lur He	Call	fe o		2218"		JUNE 3,	199	<b>4</b> .

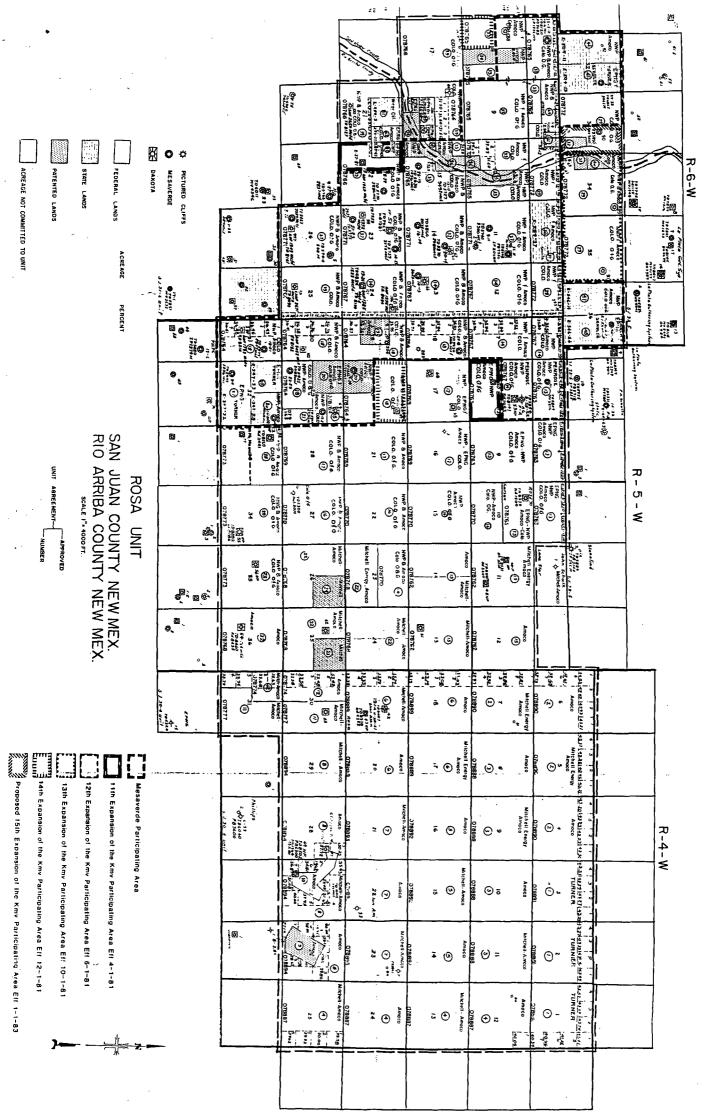
District II
PO Drawer DD. Artesia. NM 98211-0718
District III
PO Drawer DD. Artesia. NM 98211-0718
District III
1000 Do Drazos Rd., Azteo. NM 87410
District IV
PO Bux 2088, Santa Fa. NM 87504-2088

State of New Mexico Energy, Minerals & Nutural Resources Department

OIL CONSERVATION DIVISION PO Box 2088 Santa Fe, NM 87504-2088 Form C-102
Revised February 10, 1894
Instructions on back
Submit to Appropriate District Office
State Lease - 4 Copies
Fee Lease - 3 Copies

AMENDED REPORT

		WELL LO		AND ACE	REAGE DE	DICATION	PLAT		
۱ ۱۸۶۱	Number		<sup>2</sup> Pool Cude		PICTURED CLIFF				
* Property Code		ROSA UNI	Γ	3 Froperty	Nathe			* Well Number # 140	
OGRID No.		NORTHWES	ST PIPELINE		RPORATION 6246				
	6		10	Surface	Location			,	
UL or lot no.	Section 22	Township Range 31N 6V		Feet from the 1861'	North/South line FSL	Feet from the 1705'	Enst/West 1: FWL	RIO ARRIBA	
								THO ARRIBA	
UL or lot no.	Section	Township Rang		Feet from the	Different I	Feet from the	East/West 1	ing County	
13 Deciented Aures	doint a			: No.		••			
NO ALLOW	ABLF. W	ILL BE ASSIG	NED TO THE	S COMPLETI	ON UNTIL ALI	INTERESTS D BY THE D	HAVE BEI	EN CONSOLIDATED	
			WILLIAM  Uate:  To:  Co.  Fax #	S FIELD SER ONE CO THE ME: AUS O	From to Co. William Phone #	I hereby certif	r that the later	ERTIFICATION mation contained berein is of my knowledge and belief	
1705'		SEC	. 22			I bereby certified produced for made or under and correct to the state of Survey	in that the well my right in the light my right in the best of m MAY 18,  Seal of Protogram  6.771	1994	



#### STATE OF NEW MEXICO



### ENERGY, MINERALS AND NATURAL RESOURCES DEPARTMENT

OIL CONSERVATION DIVISION



BRUCE KING GOVERNOR

ANITA LOCKWOOD CABINET SECRETARY

June 10, 1994

POST OFFICE BOX 2088 STATE LAND OFFICE BUILDING SANTA FE, NEW MEXICO 87504 (505) 827-5800

Northwest Pipeline Corporation P.O. Box 58900 Salt Lake City, Utah 84158-0900

Attention: Mark McCallister

RE: Administrative Application for an

Unorthodox Gas Well Location.

Rosa Unit Well No. 38;

2218'FSL-580'FEL (Unit L) of Section 17, Township 31 North, Range 6 West, NMPM, Pictured Cliffs formation,

San Juan County, New Mexico.

Dear Mr. McCallister:

Your letter of application dated June 7, 1994 for the subject well made mention to the fact that it was to be dually completed in both the Pictured Cliffs formation and Blanco Mesaverde Pool. What will the orientation of the 320-acre dedication for the Blanco Mesaverde interval be for this well?

Sincerely,

Michael E. Stogner

Chief Hearing Officer/Engineer

cc: Oil Conservation Division - Aztec