



September 7, 1995

To:

Offset Owners

Re:

Section 18, Township 23 North, Range 25 South

Eddy County, New Mexico

Application for Unorthodox Location

Gentlemen:

You are hereby notified that Synergex, Inc. has made application to the Oil Conservation Division of the State of New Mexico for administrative approval for an unorthodox location pursuant to Rule 104.

A copy of the application, including attachments, is provided for your convenience.

The Division Director may approve the relief requested if no offset owner has entered an objection within twenty (20) days. Any objection must be forwarded within twenty (20) days to the New Mexico Oil Conservation Division, 2040 South Paecho, Santa Fe, New Mexico 87505.

Please feel free to contact me should you have questions about this matter.

Sincerely,

Gary J. Garbacz Vice President

GJG:dg

P 028 238 835

Receipt for
Certified Mail
No Insurance Coverage Provided

ICA Energy, Inc. P.O. Box 233 Odessa, Texas 79760-0233

- 1		
	Postage	\$
	Certified Fee	
İ	Special Delivery Fee	
	Restricted Delivery Fee	
- 66	Return Receipt Showing to Whom & Date Delivered	·
- -	Return Receipt Showing to Whom, Date, and Addressee's Address	
, ,	TOTAL Postage & Fees	\$
PS Form 3800, June 1991	Postmark or Date	

Receipt for Certified Mail
No Insuffice Coverage Provided

Yates Petroleum Corp. 105 South 4th Artesia, New Mexico 88210

rostage	\$
Certified Fee	
Special Delivery Fee	
Restricted Delivery Fee	
Return Receipt Showing to Whorn & Date Delivered	
Return Receipt Showing to Whom, Date, and Addressee's Address	
TOTAL Postage & Fees	\$
Postmark or Dato 412-45	
	Certified Fee Special Delivery Fee Restricted Delivery Fee Return Receipt Showing to Whom & Date Delivered Return Receipt Showing to Whom, Date, and Addressee's Address TOTAL Postage & Fees

P 028 238 844

Receipt for
Certified Mail
No Insurance Coverage Provided

Brooks Oil & Gas Interest 9696 Skilman, LB 34 Dallas, Texas 75243

	Postage	\$
	Certified Fee	
Ì	Special Delivery Fee	
	Restricted Delivery Fee	
- 88	Return Receipt Showing to Whom & Date Delivered	
9	Return Receipt Showing to Whom, Date, and Addressee's Address	
<u> </u>	TOTAL Postage & Fees	\$
S Form 3800, June 1991	Postmark or Date	

P 028 238 834

Receipt for
Certified Mail
No Insurance Coverage Provided

Amoco Attn: Land Department 501 Westlake Park Blvd. Houston, Texas 77079

	Postage	\$
	Certified Fee	
	Special Delivery Fee	
	Restricted Delivery Fee	
991	Return Receipt Showing to Whom & Date Delivered	
l eur	Return Receipt Showing to Whom, Date, and Addressee's Address	
ر ب	TOTAL Postage & Fees	\$
380	Postmark or Date	
PS Form 3800 , June 1991		
PS F		

P 028 238 855

Receipt for
Certified Mail
No Insurance Coverage Provided

Barbara Fasken 303 West Wall Suite 1900 Midland, Texas 79701

1459894

!	Postage	\$
	Certified Fee	
	Special Delivery Fee	
	Restricted Delivery Fee	
991	Return Receipt Showing to Whom & Date Delivered	-
l aur	Return Receipt Showing to Whom, Date, and Addressee's Address	
ر. ا	TOTAL Postage & Fees	\$
PS Form 3800, June 1991	Postmark or Date	

1

57555

P 028 238 815

Receipt for Certified Mail

No Insurance Coverage Provided

Do not use for International Mail

Bledsoe Petro Corp. Attn: Bill Bledsoe 1717 Main Street 5850 Bank One Center Dallas.TX 75201

1		\$
	Certified Fee	
	Special Delivery Fee	
	Restricted Delivery Fee	
991	Return Receipt Showing to Whom & Date Delivered	
ne 1	Return Receipt Showing to Whom, Date, and Addressee's Address	
, 0	TOTAL Postage & Fees	\$
PS Form 3800, June 1991	Postmark or Date	

No Insurance Coverage Provided

Myco Industries 105 South 4th Street Artesia, New Mexico 88210

	Postage	\$
	Certified Fee	
	Special Delivery Fee	
	Restricted Delivery Fee	
	Return Receipt Showing to Whom & Date Delivered	
	Return Receipt Showing to Whom, Date, and Addressee's Address	
	TOTAL Postage & Fees	\$
	Postmark or Date	
Ì		
l		

P. DŹA ŻŚA 857 Receipt for Certified Mail No Insurance Coverage Provided

Morgan Capital Group Box 1015 Midland, Texas 79702

\$
-
\$

P 028 238 849 Receipt for Certified Mail No Insurance Coverage Provided

Chevron USA Inc. Box 1635 Houston, Texas 77251

	Postage	\$
	Certified Fee	
	Special Delivery Fee	
	Restricted Delivery Fee	
991	Return Receipt Showing to Whorn & Date Delivered	
PS Form 3800 , June 1991	Return Receipt Showing to Whom, Date, and Addressee's Address	
, ,	TOTAL Postage & Fees	\$
O		

P 028 238 848 Receipt for Certified Mail No Insurance Coverage Provided

Gary J. Lamb, Inc. Box 3383 Midland, Texas 79702

Postage	\$
Certified Fee	
Special Delivery Fee	
Restricted Delivery Fee	
Return Receipt Showing to Whom & Date Delivered	
Return Receipt Showing to Whom, Date, and Addressee's Address	
TOTAL Postage & Fees	\$
Postmark or Date	L.,
•	

P 028 238 856



Boulders Royalty Corp. 5949 Sherry Lane Suite 850 Dallas, Texas 77251

Postage	\$
Certified Fee	
Special Delivery Fee	
Restricted Delivery Fee	
Return Receipt Showing to Whom & Date Delivered	
Return Receipt Showing to Whom, Date, and Addressee's Address	
TOTAL Postage & Fees	\$
Posimark or Date	
	Certified Fee Special Delivery Fee Restricted Delivery Fee Return Receipt Showing to Whom & Date Delivered Return Receipt Showing to Whom, Date, and Addressee's Address TOTAL Postage & Fees

P 028 238 852



Yates Drilling Co. 105 South 4th Street Artesia, New Mexico 88210

P	ostage	\$
C	ertified Fee	
S	pecial Delivery Fee	
R	estricted Delivery Fee	
	eturn Receipt Showing Whom & Date Delivered	
Ri D	eturn Receipt Showing to Whom, ate, and Addressee's Address	
8	OTAL Postage Fees	\$
P	ostmark or Date	



Master Mineral Box 10886 Midland, Texas 79702

	Postage	\$
PS Form 3800 , June 1991	Certified Fee	
	Special Delivery Fee	
	Restricted Delivery Fee	
	Return Receipt Showing to Whom & Date Delivered	
	Return Receipt Showing to Whom, Date, and Addressee's Address	
	TOTAL Postage & Fees	\$
380	Postmark or Date	
Form		
Σ.		

P D28 238 845

Receipt for

Receipt for Certified Mail
No Insurance Coverage Provided

Marshall & Winston, Inc. P.O. Box 50880 Midland, Texas 79710

Form 3800, June 1991	Postage	\$
	Certified Fee	
	Special Delivery Fee	
	Restricted Delivery Fee	
	Return Receipt Showing to Whom & Date Delivered	
	Return Receipt Showing to Whom, Date, and Addressee's Address	
	TOTAL Postage & Fees	\$
	Postmark or Date	
Form .		

P 028 238 833

Receipt for
Certified Mail
No Insurance Coverage Provided

David Fasken Estate 303 West Wall Suite 1900 Midland, Texas 79701

	Postage	\$
	Certified Fee	
İ	Special Delivery Fee	
ľ	Restricted Delivery Fee	
	Return Receipt Showing to Whom & Date Delivered	
l	Return Receipt Showing to Whom, Date, and Addressee's Address	
	TOTAL Postage & Fees	\$
	Postmark or Date	
		:
١		

P 028 238 850

Receipt for
Certified Mail
No Insurance Coverage Provided

ABO Petroleum Corp 105 South 4th Street Artesia, New Mexico 88210

	Postage	\$
	Certified Fee	
	Special Delivery Fee	
	Restricted Delivery Fee	
991	Return Receipt Showing to Whom & Date Delivered	
aur	Return Receipt Showing to Whom, Date, and Addressee's Address	
ال , 0	TOTAL Postage & Fees	\$
PS Form 3800, June 1991	Postmark or Date	
PS		

P 028 238 846



UMC Petroleum Corp. 1201 Louisiana Suite 1400 Houston, Texas 77002

3586

1	Postage	\$
Ì	Certified Fee	
ţ	Special Delivery Fee	
İ	Restricted Delivery Fee	
991	Return Receipt Showing to Whom & Date Delivered	
ıne 1	Return Receipt Showing to Whom, Date, and Addressee's Address	
ر ر	TOTAL Postage & Fees	\$
PS Form 3800 , June 1991	Postmark or Date	
α,		

P 028 238 854

Receipt for
Certified Mail
No Insurance Coverage Provided

Bureau of Land Management 1717 West Second Street Roswell, New Mexico 88201

Ī	Postage	\$
	Certified Fee	
	Special Delivery Fee	
PS Form 3800, June 1991	Restricted Delivery Fee	
	Return Receipt Showing to Whom & Date Delivered	
	Return Receipt Showing to Whom, Date, and Addressee's Address	
	TOTAL Postage & Fees	\$
	Postmark or Date	

EPB 8E5 850 9 Receipt for **Certified Mail**

Don O. Chappell, Inc. 2200 Ross Avenue, Suite 3838 Dallas, Texas 75201-6768

PS Form 3800 , June 1991	Postage	\$
	Certified Fee	
	Special Delivery Fee	
	Restricted Delivery Fee	
	Return Receipt Showing to Whom & Date Delivered	
	Return Receipt Showing to Whom, Date, and Addressee's Address	
	TOTAL Postage & Fees	\$
	Postmark or Date	

Receipt for Certified Mail

No Insurance Coverage Provided

William Taylor Lagrone P.O. Box 802046 Dallas, Texas 75380

	Postage	\$
	Certified Fee	
	Special Delivery Fee	
	Restricted Delivery Fee	
1991	Return Receipt Showing to Whorn & Date Delivered	
nue	Return Receipt Showing to Whom, Date, and Addressee's Address	
ر ,0	TOTAL Postage & Fees	\$
PS Form 3800 , June 1991	Postmark or Date	

7EB BES BSD 9



Receipt for **Certified Mail** Mo Insurance Coverage Provided

Redstone Oil & Gas Company 8235 Douglas Avenue Suite 1050 Dallas, Texas 75225

	Postage	\$
	Certified Fee	
	Special Delivery Fee	
	Restricted Delivery Fee	
PS Form 3800 , June 1991	Return Receipt Showing to Whom & Date Delivered	
	Return Receipt Showing to Whom, Date, and Addressee's Address	
ر ب	TOTAL Postage & Fees	\$
380	Postmark or Date	
E		
S	,	
or ∣		

P 028 238 842



Max W. Coll II Rt. #9, Box 72F Santa Fe, New Mexico 87505

- II -		
Post	age	\$
Cert	fied Fee	
Spec	cial Delivery Fee	
Rest	ricted Delivery Fee	
Retu to W	rn Receipt Showing /horn & Date Delivered	
Retu	rn Receipt Showing to Whom, , and Addressee's Address	
101 & Fe	AL Postage ees	\$
Retu to W Retu Date TOT & Fe	tmark or Date	

PE8 8E5 850 9 Receipt for **Certified Mail** No Insurance Coverage Provided

Olwick Corporation P.O. Box 10886 Midland, Texas 79702

	\$
Certified Fee	
Special Delivery Fee	
Restricted Delivery Fee	
Return Receipt Showing to Whom & Date Delivered	
Return Receipt Snowing to Whom, Date, and Addressee's Address	
TOTAL Postage & Fees	\$
Postmark or Date	
	Special Delivery Fee Restricted Delivery Fee Return Receipt Showing to Whom & Date Delivered Return Receipt Snowing to Whom, Date, and Addressee's Address TOTAL Postage & Fees

8EB 8ES 8SO 9 Receipt for **Certified Mail** No Insurance Coverage Provided

W. Wesley Perry Oil & Gas Co. P.O. Box 371 Midland, Texas 79702-0371

Postage	\$
Certified Fee	
Special Delivery Fee	
Restricted Delivery Fee	
Return Receipt Showing to Whom & Date Delivered	
Return Receipt Showing to Whom, Date, and Addressee's Address	
TOTAL Postage & Fees	\$
Postmark or Date	
i	
1	

STEVE W. STICHMAN & ASSOCIATES

ATTORNEYS & COUNSELORS AT LAW A PROFESSIONAL CORPORATION ON DIVISION RECEIVED.

THREE CORPORATE PLAZA SUITE 315 SUITE 315 OKLAHOMA CITY, OK 73112-4520 (405) 949-0422 FAX (405) 949-0418

STEVE W. STICHMAN OKLAHOMA BAR ASSOCIATION NO. 8631 STATE BAR OF NEW MEXICO NO. 5422

KELLYE G. BATES OKLAHOMA BAR ASSOCIATION NO. 16174

September 13, 1995

Ms. Florene Davidson Hearing Administrator New Mexico Oil Conservation Division 2040 South Paecho Santa Fe, New Mexico 87505

Re:

N/2 Section 18-T23S-R25E Eddy County, New Mexico

Application for Administrative Approval of Unorthodox Location of Synergex, Inc.

Dear Ms. Davidson:

Synergex, Inc., successor by name change to Bledsoe Partners, Inc., is the operator of the Dark Canyon Unit comprising all of Section 18, Township 23 South, Range 25 East, Eddy County, New Mexico.

The purpose of this letter is to request administrative approval of an unorthodox located 660' from the north line and 660' from the west line of Section 18 pursuant to Rule 104 of the Rules and Regulations of the Oil Conservation Division of the State of New Mexico. This unit is composed entirely of Federal leases and originally produced from the Morrow formation. Production ceased from the Morrow and the communitization agreement was terminated. The leases are extended through April, 1996. Plans are to re-enter the well and test the Strawn/Canyon formations between the depths of approximately 8,500 to 8,600 feet.

Approval was originally granted for an unorthodox location for the Morrow formation by Order of the Oil Conservation Division dated December 3, 1974, in Case No. 5373, Order No. R-4933. A copy of that Order is attached.

The attached plat sets forth the ownership of the offset leasehold and the producing wells on such leasehold. The only producing well on any of the six sections is the Rock Tank #1 located in the northwest quarter of Section 7. The Rock Tank Unit is a 2,285 acre unit which produces from the Morrow formation. Ownership of the South Half ($S\frac{1}{2}$) of Section 18 is common with the North Half (N1/2).

Ms. Florene Davidson September 13, 1995 Page2

The Strawn/Canyon formations are currently not spaced in Section 18. If productive, the unit will consist of the North Half $(N\frac{1}{2})$ of Section 18. The Communitization Agreement is currently being circulated.

Notice is being mailed to each of the offset leasehold owners and to the non-operators in the Rock Tank Unit, notifying them of this application as required by the applicable rules and regulations. A copy of the notice and certified mail receipts is included.

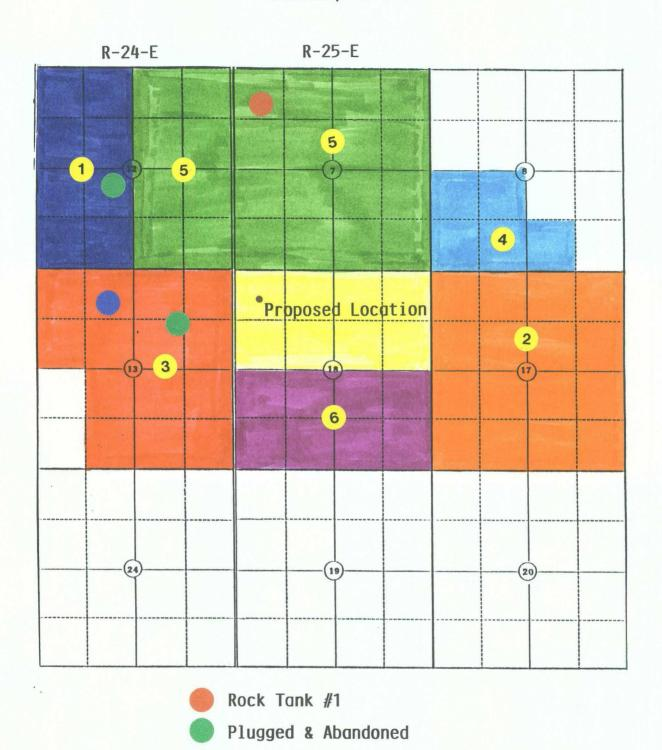
Please feel free to contact me should you have any questions or require additional information. Your assistance is greatly appreciated.

Very truly yours,

Steve Stichman

cc: working interest owners

EDDY COUNTY, NEW MEXICO Township 23 South



Dry Hole

Ownership of Acerage Offsetting the N/2 of Section 18, Township 23 South, Range 25 East, Eddy County, New Mexico

Tract 1:

Description:

W/2, Section 12

T23S-R24E

Eddy County, New Mexico (U.S.A. Lease NM 91505)

Owner:

Barbara Fasken

Fasken Oil & Ranch Interest

303 West Wall Suite 1900

Midland, Texas 79701

Tract 2:

Description:

Section 17-T23S-R25E

Eddy County, New Mexico

Owner:

Unleased (100% U.S.A.)

Bureau of Land Management 1717 West Second Street Roswell, New Mexico 88201

Tract 3:

Description:

N/2, E/2 SW/4, SE/4

Section 13-T23S-R24E

Eddy County, New Mexico (U.S.A. Lease NM 84843)

Owner:

Yates Petroleum Corp.

105 South 4th Street

Artesia, New Mexico 88210

Yates Drilling Co. 105 South 4th Street

Artesia, New Mexico 88210

Myco Industries, Inc. 105 South 4th Street

Artesia, New Mexico 88210

ABO Petroleum Corp. 105 South 4th Street Artesia, New Mexico 88210

Tract 4:

Description: SW/4, SW/4, SE/4

Section 8-T23S-R25E

Eddy County, New Mexico (U.S.A. Lease NM 100958)

Owner:

Chevron USA Inc.

Box 1635

Houston, Texas 77251

Morgan Capital Group

Box 1015

Midland, Texas 79702

Boulders Royalty Corp.

5949 Sherry Lane

Suite 850

Dallas, Texas 75225

Barbara Fasken

303 West Wall Avenue

#1900

Midland, Texas 79701

Gary J. Lamb, Inc.

Box 3383

Midland, Texas 79702

Master Mineral

Box 10886

Midland, Texas 79702

UMC Petroleum Corp.

1201 Louisiana

#1400

Houston, Texas 77002

Marshall & Winston, Inc.

P.O. Box 50880

Midland, Texas 79710

Brooks Oil & Gas Interests 9696 Skillman, LB 34 Dallas, Texas 75243

Tract 5:

Description: E/2 Section 12, T23S, R24E

and Section 7, T23S, R25E Eddy County, New Mexico

Owner:

Part of 2285 acre Rock Tank Unit which produces from Lower Morrow Formation.

Applicant is Operator of Unit.

Tract 6:

Description: S/2 Section 18, T23S, R25E

Eddy County, New Mexico

Owner: Same as proposed unit.

BEFORE THE OIL CONSERVATION COMMISSION OF THE STATE OF NEW MEXICO

IN THE MATTER OF THE HEARING CALLED BY THE OIL CONSERVATION COMMISSION OF NEW MEXICO FOR THE PURPOSE OF CONSIDERING:

CASE NO. 5373 Order No. R-4933

APPLICATION OF MONSANTO COMPANY FOR AN UNORTHODOX LOCATION, EDDY COUNTY, NEW MEXICO.

ORDER OF THE COMMISSION

BY THE COMMISSION:

r E B --

UHT BE-E

This cause came on for hearing at 9 a.m. on November 26, 1974, at Santa Fe, New Mexico, before Examiner Daniel S. Nutter.

NOW, on this 3rd day of December, 1974, the Commission, a quorum being present, having considered the testimony, the record, and the recommendations of the Examiner, and being fully advised in the premises,

FINDS:

- (1) That due public notice having been given as required by law, the Commission has jurisdiction of this cause and the subject matter thereof.
- (2) That the applicant, Monsanto Company, seeks approval of an unorthodox gas well location to test the Morrow formation at a point 660 feet from the North line and 660 feet from the West line of Section 18, Township 23 South, Range 25 East, NMPM, Rock Tank Gas Field, Eddy County, New Mexico.
- (3) That all of said Section 18 is to be dedicated to the well.
- (4) That a well at said unorthodox location will better enable applicant to produce the gas underlying the proration unit
- (5) That no offset operator objected to the proposed unorthodox location.
- (6) That approval of the subject application will afford the applicant the opportunity to produce its just and equitable share of the gas in the subject pool, will prevent the economic loss caused by the drilling of unnecessary wells, avoid the augmentation of risk arising from the drilling of an excessive number of wells, and will otherwise prevent waste and protect correlative rights.

THU 14:43 OIL CONSERVATION DIV

P . 03.

-2-CASE NO. 5373 Order No. R-4933

IT IS THEREFORE ORDERED:

- (1) That an unorthodox gas well location for the Morrow formation is hereby approved for a well to be located at a point 660 feet from the North line and 660 feet from the West line of Section 18, Township 23 South, Range 25 East, NMPM, Rock Tank Gas Field, Eddy County, New Mexico.
- (2) That all of said Section 18 shall be dedicated to the above-described well.
- (3) That jurisdiction of this cause is retained for the entry of such further orders as the Commission may deem necessary.

DONE at Santa Fe, New Mexico, on the day and year hereinabove designated.

> STATE OF NEW MEXICO OIL CONSERVATION COMMISSION

I. R. TRUJILLO, Chairman

ALEX J. ARMIJO, Member

A. L. PORTER, Jr., Member & Secretary

SEAL

STEVE W. STICHMAN & ASSOCIATES
ATTRIBUTES & COUNSELORS AT LAW
TO PROPESSIONAL CORPORATION

STEVE W. STICHMAN OKLAHOMA BAR ASSOCIATION NO. 8631 STATE BAR OF NEW MEXICO NO. 5422

*95 0C 7 AM 8 52

THREE CORPORATE PLAZA SUITE 315 3613 NORTHWEST 56TH STREET OKLAHOMA CITY, OK 73II2-4520 (405) 949-0422 FAX (405) 949-0418

KELLYE G. BATES OKLAHOMA BAR ASSOCIATION NO. 16174

September 28, 1995

Ms. Florene Davidson Hearing Administrator New Mexico Oil Conservation Division 2040 South Paecho Santa Fe, New Mexico 87505

Re:

N/2 Section 18-T23S-R25E Eddy County, New Mexico

Application for Administrative Approval of Unorthodox Location of Synergex, Inc.

Dear Ms. Davidson:

This letter is to follow up my letter of September 13, 1995, requesting administrative approval of an unorthodox location at the referenced section. Enclosed for your records are copies of the return receipts indicating that notice has been received by all necessary parties.

Please note that latest date of receipt was September 22nd.

Should you have any questions, please feel free to contact me.

Very truly yours,

Enclosures

SENDER:	also, wish, to receive the	
 Complete litems 3, and 4a & b Print your name, and address, on the reverse of this 	following services (for an extra) formiso (fee): -	
that we can return this card to you Mattach this form to the front of the mailpiece or o back if space does not permit		
co. Write : Return Receipt Requested : on the mailpied the control of the control	e next to 2 2 P. Restricted Delivery	
3. Article Addressed to:	Aa Article Number 834	
	4b. Service Type	
Anijoco Attn: Land Department	Registered Insured A Certified Insured	
501 Westlake Park Blvd.	Express Mail Return Receipt for Merchandise	
Houston, Texas 77079	Date of Delivery	
5. Signature (Addressee)	87 Addressee's Add Only if requested	
S. Ogradie accessed	and fee is paid)	
6. Signatur		
PS Form 38	T.	
9		
A CANADA CANADA CANADA CANADA CANADA CANADA CANADA CANADA CANADA CANADA CANADA CANADA CANADA CANADA CANADA CAN		
SENDER: Complete items 1 and/or 2 for additional services.	I also wish to receive the following services (for an extra	
 Complete items 3, and 4a & b. Print; your name and address on the reverse of this that we can return this card to you. 		
Attach this form to the front of the mailpiece, or o	た しょうしょく 1 年 1 点巻 たっとう コール・デニー したし撃され 間層	
Write: "Return Receipt Requested" on the mailpiec the article number.	e next to Restricted Delivery Consult postmaster for fee.	
33) Article Addressed to:	4a. Article Number	
	4b. Service Type	
Marshall & Winston, Inc.	Registered Insured	
R.O. Box 50880 Midland, Texas 79710	Express Mail Return Receipt for	
Wildiand, Texas 75710	7. Date of Delivery	(3886) (37) 36 68 90 3899 (4) 45 60 60 50 50 50 50 50 50 50 50 50 50 50 50 50
5. Siegratyje Addycessee)	8. Addressee's Address (Only if requested	
JMO 1 Suttle	and fee is paid)	
6. Signature		
PS Form .38		
SENDER:		
 Complete items 1 and/or 2 for additional services. Complete items 3, and 4a & b. 	following services (for an extra	,
 Print your name and address on the reverse of this that we can return this card to you. 	The second secon	
Attach this form to the front of the mailpiece, or o back if space does not permit.		,≻++1
Write "Return Receipt Requested" on the mailpiece the article number.	Consult postmaster for fee	
3. Afficie Addressed to:	4a. Article Number DOZB 238 855	
Barbara Fasken 303 West Wall	4b. Service Type	
Suite 1900 منست	Registered Insured Certified COD	
Midland, Texas 79701	Express Mail	
	7. Date of Delivery	
5. Signature (Addressee)	8. Addressee's Address (Only if requested	
6. Signature (Agent)	and fee is paid)	
o. Orginature (Agent)		
PS Form 3811 , October 1990 *U.S. GPO: 1990—273-8	61 DOMESTIC RETURN RECEIPT	

080316888888888

DOMESTIC RETURN RECEIPT ±U.S. GPO: 1990-273-861

	SENDER: Complete items 1 and/or 2 for additional services. Complete items 3, and 4a & b. Print your name and address on the reverse of this that we can return this card to you. Attach this form to the front of the mailpiece, or o back if space does not permit. Write Return Receipt Requested, on the mailpiece the article number:	n the 1. Addressee's Address	*** **********************************
	Yates Petroleum Corp. 105 South 4th Street Artesia, New Mexico 88210	4a. Article Number 4b. Set 2 7 7 8 5 3 4b. Set 2 7 7 9	
	5 Signature (Addressee) 6. Signature (Agent) PS Form 3811, October 1990 *U.S. GPO: 1990—273-	8. Addressee's Address (Only if requeste and fee is paid) DOMESTIC RETURN RECEIP	
	SENDER: Complete items 1 and 2 when additional 3 and 4. Put your address in the "RETURN TO" Space on the reverse from being returned to you. The return receipt fee will provide the date of delivery. For additional fees the following services.		
,	the date of delivery. For additional fees the following services and check box(es) for additional service(s) requested. 1. Show to whom delivered, date, and addressee's acceptance (Extra charge) 3. Article Addressed to:	· · · · · · · · · · · · · · · · · · ·	
. 1	ICA Energy, Inc. P.O. Box 233 Odéssa, Texas 79760-0233	Type of Service: Registered Insured COD Express Mail Return Receipt for Merchandise	
	5. Agnature — Addressee 7.5A 7. 4. 4. 4. 4. 4. 4. 4. 4. 4. 4. 4. 4. 4.	Always obtain signature of addressee or agent and DATE DELIVERED. 8. Addressee's Address (ONLY if requested and fee paid)	
	7. Date of Delivery PS Form 3811, Apr. 1989	5 DOMESTIC RETURN RECEIPT	
	SENDER: Complete items 1 and 2 when additional 3 and 4. Put your address in the "RETURN TO" Space on the reverse from being returned to you. The return receipt fee will provide the date of delivery. For additional fees the following service and check box(es) for additional service(s) requested. 1. Show to whom delivered, date, and addressee's ad (Extra charge)	services are desired, and complete items side. Failure to do this will prevent this card you the name of the person delivered to and s are available. Consult postmaster for fees	
	David Fasken Estate 303 West Wall \$uite 1900	4. Article Number 38 8 33 Type of Service: Registered Insured Certified COD Express Mail Return Receipt for Merchandise	The Barton State of the Control of t
	Midland, Texas 79701 5. Signature – Addressee X 6. Signature – Agent	Always obtain signature of addressee or agent and DATE DELIVERED. 8. Addressee's Address (ONLY if requested and fee paid)	- Management of the control of the c
	7. Date of Deflyery 9-18-9		** Particular Comment

PS Form 3811, Apr. 1989

★U.S.G.P.O. 1989-238-815

DOMESTIC RETURN RECEIPT

				B .
3	SENDER:			
	 Complete items 1 and/or 2 for additional services. 	•	I also wish to receive the	
,	Complete items 3, and 4a & b.		following services (for an extra	
	Print your name and address on the reverse of this	s form so	fee):	
	that we can return this card to you. • Attach this form to the front of the mailpiece, or or or the mailpiece, or or or the state of the mailpiece.	on the	1. Addressee's Address	
·	back if space does not permit.	on the		
į	Write "Return Receipt Requested" on the mailpied	ce next to	2. L Restricted Delivery	
į.	the article number.	oo noat to	Consult postmaster for fee.	
į	3. Article Addressed to:	4a Art	icle Number	
	The state of the s		70 720 QCU	
;			100 000 001	g
			vice Type	
	Bureau of Land Management	Regi:	stered 🔲 Insured	
	17,7 West Second Street	X Certi	ified 🔲 COD	
·	Roswell, New Mexico 88201		ess Mail Return Receipt for	
and the second of the second o	17053Well, 146W Wextoo 00201		Merchandise	
	<u> </u>	7. Date	of Delivery	en de la companya de la companya de la companya de la companya de la companya de la companya de la companya de
	Commence of the commence of th	160	9/18/95	
:	5. Signature (Addressee)	0.4 V 44	roased's Address (Only if requests d	•
,	5. Signature (Addressee)	p. Addi	resser's Address (Only if requested fee is paid)	
•		. 1/	ree is paid,	
	6./Signature (Agent)	73		
		e 🗐		:
	2014	Ž []		2
	PS Form 3811 , October 1990 *U.S. GPO: 1990—273	1-861 D (OMESTIC RETURN RECEIPT	
				· · · · · · · · · · · · · · · · · · ·
	and the second second designation of the second sec		- 44 94 44 1 000 000 000 000 000 000 000 000 0	
;		- 1		,
	SENDER:	1	i also wish to receive the	
	• Complete items 1 and/or 2 for additional services.	i	following services (for an extra	
	 Complete items 3, and 4a & b. Print your name and address on the reverse of this 	form so	fee):	
	that we can return this card to you.	, , , , , , , , , , , , , , , , , , , ,	· _	
	Attach this form to the front of the mailpiece, or of the mailpiece, or of the mailpiece.	n the	1. L Addressee's Address	Y. A.
	back if space does not permit.			Ĝ.
*	 Write "Return Receipt Requested" on the mailpiec 	e next to	2. Restricted Delivery	# 64
	the article number.		Consult postmaster for fee.	4
	3. Article Addressed to:	4a. Arti	cle Number A	
		\perp D \cap	78 738 850	
	1		50 000 000	3
	ABO Petroleum Corp		vice Type stered :: Insured	d .
				3
	105 South 4th Street	Certi	fied UCOD	8
	Artesia, New Mexico 88210	Expre	ess Mail Return Receipt for	1
*CRESTANDAMERSBARBERION	,	ļ	Merchandise	\$2555555555555555555555555555555555555
		7./ Date	of Delivery	\$ P
	1		SEP 1 8 1995	- 1
	5. Signature (Addressee)	8 Addr	essee's Address (Only if requested	∮
	(1 1 1 1 1 1 1 1 1 1 1 1 1 1 1 1 1 1 1		fee is paid)	\$
	- HAVUAGO	I IIIA	·	\$
	6. Signature (Agent)			3
	V	12.5		}
	PS Form 3811 , October 1990 OUS GPO: 1990—273	DC	MESTIC RETURN RECEIPT	\$ \$
	PS Form 36 11, October 1990	-861 DC	DIVIESTIC RETORN RECEIFT	t k
	•			•
	}			
	and the second s			\$
	SENDER:			- :
	 Complete items 1 and/or 2 for additional service 	••	i also wish to receive the	6 to 1 to 1 to 1 to 1 to 1 to 1 to 1 to
	• Complete items 3, and 4a & b.	es.	following services (for an extra	(
	 Print your name and address on the reverse of t 	this form s	fee):	*C
	that we can return this card to you.		_	1
	 Attach this form to the front of the mailpiece, or 	or on the	1. Addressee's Address	å
	back if space does not permit.		2. Restricted Delivery	1
	Write "Return Receipt Requested" on the mailp	iece next		*
	the article number.		Consult postmaster for fee.	_
	3. Article Addressed to:	4a. A	Article Number	9
		- D (120 250 052	**
		4h 9	Service Type	– į
	Yåţes Drilling Co.		egistered	60
			\$347	**************************************
	105 South 4th Street	A :		*
	Artesia, New Mexico 88210	LJ Ex	press Mail Return Receipt for	A desired
	, , , , , , , , , , , , , , , , , , , ,	7 17	Merchandise Merchandise Merchandise	_ ⁵
		/. U	35 of Center 18 1992	s de la companya de la companya de la companya de la companya de la companya de la companya de la companya de
		$I_{\mathcal{A}}$	OLI T	Corpus de la Corpu
•	5. Signature (Addressee)	8. A	ddressee's Address (Only if requeste	
•	JAN MACA		d fee is paid)	
	6 Sidnature (A cont			4
	6. Signature (Agent)			\$

	1. Addressee's Address 2. Restricted Delivery Consult postmaster for fee. Article Number B. Aervice Type Certified COD Express Mail Return Receipt for Merchandise 7. Date of Delivery 3. Addressee's Address (Only if requested and fee is paid)	
SENDER: • Complete items 1 and/or 2 for additional services. • Complete items 3, and 4a & b. • Print your name and address on the reverse of thi that we can return this card to you. • Attach this form to the front of the mailpiece, or back if space does not permit. • Write "Return Receipt Requested" on the mailpiece the article number. 3. Article Addressed to: W. Wesley Perry Oil & Gas Co. F.O. Box 371 Midland, Texas 79702-0371 5. Signature (Addressee) 6. Aignature (Agent) PS Form 3811, October 1990 **U.S. GPO: 1990—273	following services (for an extra fee): 1. Addressee's Address 2. Restricted Delivery Consult postmaster for fee. 4a. Article Number Ab. Service Nipe Registered Insured Certified COD Express Mail Return Receipt for Merchandise 7. Date of Delivery 8. Addressee's Address (Only it requested and fee is paid)	
SENDER: • Complete items 1 and/or 2 for additional services. • Complete items 3, and 4a & b. • Print your name and address on the reverse of this that we can return this card to you. • Attach this form to the front of the mailpiece, or eback if space does not permit. • Write "Return Receipt Requested" on the mailpiece the article number. 3 Article Addressed to: Don 0. Chappell, Inc. 2200 Ross Avenue, Suite 3838 Dallas, Texas 75201-6768 5. Signature (Addressee) 6. Signature (Addressee)	following services (for an extra fee): 1. Addressee's Address 2. Restricted Delivery Consult postmaster for fee. 4a. Article Number 4b. Service Type Registered Insured Certified COD Express Mail Return Receipt for Merchandise 7. Date of Delivery SEP 15 1995 8. Addressee's Address (Only if requested and fee is paid)	The state of the s


	CENTER			
	SENDER: • Complete items 1 and/or 2 for additional servi		i also with	—
	Print your name and address on the reverse		i also wish to receive the following services (for an ext	ne di
			fee):	10.
	Attach this form to the front of the mailpiece, back if space does not permit.		1. Addressee's Address	
,	Write "Return Receipt Requested" on the mail	piece next to	2. Restricted Delivery	
1 - 1 - 1 - 1 - 1 - 1 - 1 - 1 - 1 - 1 -	3. Article Addressed to:	4a Arti	Consult postmaster for fee.	
		PO	78 730 951	
	Myco Industries	4b. Ser	vice Type	_ #
	105 South 4th Street	Regis	tered Insured	
The second section of the section of the sect	Artesia, New Mexico 88210	Expre	- 000	्रिकेट प्राप्त (All Strain)
in the second of		-	Merchandise of Delivery	
·	5. Signature /Addynassal		SEP 1 8 1995	
	5. (Signature (Addressee)	8. Addre	essee's Address (Only if romest	<u>_</u>
,	6. Signature (Agent) //	and fe	ee is paid)	
,				
	PS Form 3811 , October 1990 ±U.S. GPO: 1990-2	73-861 DO	MESTIC DETUDAL DES	_ st
		73-001 DO	MESTIC RETURN RECEIP	T (
	SENDER: Complete items 1 and 2 when addition	al services ar	e desired, and complete items	
	3 and 4. But your address in the "RETURN TO" Space on the rever	se side. Failure	to do this will prevent this card	
	from being returned to you. The return receipt fee will prove the date of delivery. For additional fees the following servers.	de vou the nan	ne of the person delivered to and -i.	
	and check box(es) for additional service(s) requested. 1. Show to whom delivered, date, and addressee's	address. 2	☐ Restricted Delivery	
7	(Extra charge) 3. Article Addressed to:	4 Article	(Extra charge)	
	3. Afficie Addressed to.	1002	8 238 842	
		Type of S		
	Max W. Coll II R.c. #9, Box 72F	Regist Certifi	ered Insured	
	Santa Fe, New Mexico 87505	Expres	Dottier Bossint	
			etain signature of addressee	
Martic Carrol Horacide Branch Carlo Carlo	` <u> </u>	_ / ~	nd DATE DELIVERED.	
	5. Signature — Addressee		essee six admos (ONLY if	- 1 888888888888888888888888888888888888
	6. Signature – Agent			
e de la companya de la companya de la companya de la companya de la companya de la companya de la companya de	1 · · · · · · · · · · · · · · · · ·		(F) (F) (F) (F)	
	7. Date of Delivery			
	9/14/93		1800	10000000000000000000000000000000000000
	PS Form 3811, Apr. 1989 *U.S.G.P.O. 1989-238	815	DOMESTIC RETURN RECEIPT	
•	· · · · · · · · · · · · · · · · · · ·			
, ·				Ì
	SENDER:Complete items 1 and/or 2 for additional services.	i	also wish to receive the	ين د د نو
	 Complete items 3, and 4a & b. 	fol	lowing services (for an extra	
	 Print your name and address on the reverse of this that we can return this card to you. 		1): 1.	9
	 Attach this form to the front of the mailpiece, or o back if space does not permit. 	n the		€ }
	 Write "Return Receipt Requested" on the mailpiece the article number. 	, more to	2. Restricted Delivery	
	3. Article Addressed to:	4a Article	nsult postmaster for fee.	2. 3.
,	जनसम्बद्धाः सर्वे अ	PO26	7.58 848	3
	Gary J. Lamb, Inc. Box 3383	4b. Service		
	Midland, Texas 79702	Registere Registere		
:	1	Express	Mail Return Receipt for	ì
		7. Date of I	Merchandise	<u>'</u>
			-· ,	
	5. Signature (Addressee)		ee's Address (Only if requested	;
		and fee	s paid)	;
t	6. Signature (Agent)		,	•

PS Form 3811, October 1990 #U.S. GPO: 1990—273.861; DOMESTIC RETURN RECEIPT

		PS Form 3811 October 1990	DOMESTIC DETLIDA DECEIDT
	,	6. Signature (Agent)	
•	<u> </u>	5. Organization (Hadridosto)	and fee is paid)
	4 4	5. Signature (Addressee)	8. Addressee's Address (Only if requested
	;		7. Date of Delivery 1 5 1995
		Houston, Texas 77251	Express Mail Return Receipt for Merchandise
	,	Box 1635	Certified COD
		. Chevron USA Inc.	4b. Service Type
	;	, <u>, , , , , , , , , , , , , , , , , , </u>	YOU (30 041)
	<u>it</u>	3. Article Addressed to:	4a. Article Number 2 Q Q ()
		 Write "Return Receipt Requested" on the mailpied the article number. 	ce next to Consult postmaster for fee.
	3. 3. 4.	 Attach this form to the front of the mailpiece, or back if space does not permit. 	on the
		that we can return this card to you.	1 Addressee's Address
		 Complete items 1 and/or 2 for additional services. Complete items 3, and 4a & b. Print your name and address on the reverse of this 	following services (for an extra
		SENDER: • Complete items 1 and/or 2 for additional services.	i also wish to receive the
		The second section of the second section of the second section of the second section s	
	i e i		. · · · · · · · · · · · · · · · · · · ·
	u srejeci	RS form 3811, October 1990 W.S. GPO: 1990 1273	961 DOMESTIC RETURN RECEIPT
	age age of the control of the	H. FMML 1	
	To company	6. Signature (Agent)	and ree is paid)
<u>૽ૡ૽૽ૡઌ૽૽૽ૼૹઌઌ૽૽ૹ૽૽ૹૡઌઌઌઌ૽</u>	ya washindake terribi	5. Signature (Addyessee)	8. Addressee's Address (Only if requested and fee is paid)
			4-21-45
	<u>.</u>	3	7. Date of Delivery
	¥.	Dallas, Texas 7 5 251	Express Mail Return Receipt for
	*	5949 Sherry Lane Swite 850	Registered Insured Certified COD
	in the second se	Boulders Royalty Corp.	4b. Service Type
,	4 4 1 1	· · · · · · · · · · · · · · · · · · ·	1 PO28 739 856
	· · · · · · · · · · · · · · · · · · ·	the article number. 3. Article Addressed to:	Consult postmaster for fee.
	į.	Write "Return Receipt Requested"	· · · · · · · · · · · · · · · · · · ·
	# **	• Attach this form to the front of the mailpiece, or	
		 Print your name and address on the reverse of this that we can return this card to you. 	↓ □
	ili eza	 Complete items 3, and 4a & b. 	following services (for an extra
	i.	SENDER: • Complete items 1 and/or 2 for additional services.	i also wish to receive the
	, is	*0.5.d.e.0. 1989-238-8	OUNIESTIC RETURN RECEIPT
	e de la contraction de la cont	PS Form 3811, Apr. 1989 *U.S.G.P.O. 1989-238-8	15 DOMESTIC RETURN RECEIPT
		7. Date of Delivery $0 \pm 6 - 9 \pm 6$	
	2.76 6.9 6.	x	
		6. Signatur – Agent	-
a proposition de la company de la company de la company de la company de la company de la company de la company	erre mangraj 🦺 i	X Addressee	8. Addressee's Address (ONLY if requested and fee paid)
	\$ i. and	5. Signature - Addressee	or agent and DATE DELIVERED. 8. Addressee's Address (ONLY if
•		The state of the s	Always obtain signature of addressee
•	Comments.	DALLAS, TEXAS 75201	Express Mail Return Receipt for Merchandise
		Bledsoe Petro Corporation 5850 BANK ONE CENTER	Registered Insured Cortified COD
		5850 BANK ONE CENTER	Type of Service:
	Š	Bledge Petro Corporation	POZ8 738 815
•	17.4 1	(Extra charge) 3. Article Addressed to:	4. Article Number
	<u>.</u>	🐎 1. 🔲 Show to whom delivered, date, and addressee's a	eddress. 2. 🗆 Restricted Delivery (Etira charge)
		from being returned to you. The return receipt fee will provic the date of delivery. For additional fees the following service and check box(es) for additional service(s) requested.	ces are available. Consult postmaster for fees
	į.	Put your address in the "RETURN-TO" Space on the revers	se side. Failure to do this will prevent this card

	SENDER: • Complete items 1 and/or 2 for additional services.	i also wish to receive the following services (for an extra	
	 Complete items 3, and 4a & b. Complete items 3, and 4a & b. Print your name and address on the reverse of this for 		
	Print your name and address of the state of the that we can return this card to you.	Addressee's Address	
	A Attach this form to the front of the main	2: Restricted Delivery	
	Write "Return Receipt Requested on the	Consult postmaster for fee.	
	the article number.	Article Number 20 0 11	
		b. Service Type	
	William Taylor Lagrone	Registered losured	
		Certified COD Return Receipt for Control of	เ เมิกน์เรียกรับเกิดเกิด
	Dallas, Texas 75380	Profess Mail Return Receipt 101	
		The of Delivery	
Marie Communication of the Com	0 01 2 035	Addressee's Address (Only if requested	
	5. Signature (Addressee)	and fee is paid)	
	10-0-14 (16 XXIII		
	6. Signature (Agent)	TRAIL THE LILL ASSESSED.	
į	PS Form 3811, October 1990 38U.S. GPO: 1990-273-861	DOMESTIC RETURN RECEIPT	
			* .
	SENDER: Complete items 1 and 2 when additional 3 and 4.	services are desired, and complete items	
Ä,	Put your address in the "RETURN TO" Space on the reverse from being returned to you. The return receipt fee will provide	side. Failure to do this will prevent this card	
	the date of delivery. For additional fees the following service and check box(es) for additional service(s) requested.	is are available. Consult postmaster for fees	
	1. Show to whom delivered, date, and addressee's act (Extra charge)		
	3. Article Addressed to:	(Extra charge)	٠
		P 028:738 839	
NA CHAIR	N. Obriel Corporation	Type of Service: Registered Insured	
	Olwick Corporation P.O Box 10886	Certified COD	•
	Midland, Texas 79702	Express Mail Return Receipt for Merchandise	
••		Always obtain signature of addressee	
	5. Signature — Addressee	or agent an CATE DELIVERED	A. (M
	x GE	requested and fee paid 66	2888888289896444 -
	6. Signature – Agent	[E(8)]]	
	ZOPAte of Delivery	1000	
· 學學學	The of Delivery	TOLNMOU	
:	PS Form 3811 , Apr. 1989 * U.S.G.P.O. 1989-238-819		
	Burning and the second	The same of the sa	7
e apendo	SENDER: • Complete items 1 and/or 2 for additional service	is. I also wish to receive the following services (for an extra	Ì
	Complete items 3, and 4a & b.Print your name and address on the reverse of t	1 5	ist.
	that we can return this card to you. • Attach this form to the front of the mailpiece, o	r on the	
	back if space does not permit.	O D D and the d Delivery	. F
	Write "Return Receipt Requested" on the mailpi the article number.	Consult postmaster for fee.	, L
•	3. Article Addressed to:	4a. Article Number	. 6
<i>;</i>	1 h	4b. Service Type	- [
<i>‡</i>	Brooks Oil & Gas Interests	Registered Insured	
	969∯ Skilman, LB 34	Certified COD	ť
	Dallas, Texas 75243	Express Mail Return Receipt for Merchandise	
•	<i>₩</i>	7. Date of Delivery	
	5. Signature (Addressee)	8. Addressee's Address (Only if requested	
		and fee is paid)	
	6. Signature (Agent)		
	De Edy 3911 Deschar 1990	DOMESTIC PETUDIO PECETIFIT	: 1
2	PS Form 3811 , October 1990 ** * U.S. GPO: 1990 **	273-861 DOMESTIC RETURN RECEIPT	•





March 12, 1996

Re: Dark Canyon

N/2 Section 18, T-23-S, R-25-E, NMPM

Eddy County, New Mexico

Mr. William J. LeMay, Director State of New Mexico Energy, Minerals & Natural Resources Dept. Oil Conservation Division 2040 S. Pacheco Santa Fe, New Mexico 87505

Dear Mr. LeMay:

Reference is made to Administrative Order NSL-3597 (NSP) in your correspondence dated November 14, 1995, to Synergex, Inc. of Oklahoma City, Oklahoma (copy enclosed). In said letter you advised Synergex, Inc., as then operator of the Dark Canyon well no. 1 (API 30-015-21439), that the previously approved non-standard gas well location at 660' from north and west lines of Section 18, T-23-S, R-25-E, NMPM, Eddy County, New Mexico, was therein approved for additional spacing and pooling requirements in the then requested Canyon/Strawn formations.

ICA Energy, Inc. has purchased and succeeded to all leasehold interest of Synergex, Inc. (also known as Bledsoe Petro Corporation and Bledsoe Partners, Inc.) of federal leases NM-0100958 and NM-0100958-A covering the N/2 of said Section 18, effective February 1, 1996.

ICA and its operating affiliate, Mineral Technologies, Inc. of Midland, Texas ("MTI"), is proposing to reenter the Dark Canyon well for the purposes of re-completion of production in commercial quantities in order to facilitate lease maintenance on the subject property. As the lease is currently in a two year extension provision from the BLM and inasmuch as the subject leases will terminate on April 11, 1996, pending actual production from the subject wellbore, ICA requests your immediate concurrence of approved location and formation spacing for ICA/MTI to attempt to recomplete either the Morrow, Canyon or Strawn formations accordingly. ICA is going to attempt to establish production from one of these three zones, it being understood that the spacing and designation for the Morrow having previously been approved by your Commission, in the subject property. Failing reestablishment in the known Morrow ICA will, of course, attempt a recompletion in the Canyon/Strawn and as we believe that your previous correspondence and order dated November 14, 1995, is approved, we do ask you to, once again, ratify same for our records accordingly.

Inasmuch as the lease maintenance provision herein is critical, we ask that, if possible, you fax your reply to ICA's offices with a toll free fax number of 1-800-511-5850 or, if any further requirements are needed from our office, you please request same from the undersigned at the above address and fax number.

We look forward to hearing from you in this regard and thank you in advance for your assistance in this urgent lease matter.

Sincerely,

Curtis N. Leonard

Counsel/Land Manager

Cuto M. Leonard

CNL:lsj

Enclosure

CC:

Mineral Technologies, Inc.

P. O. Box 5823

Midland, Texas 79704

STATE OF NEW MEXICO



ENERGY, MINERALS AND NATURAL RESOURCES DEPARTMENT

OIL CONSERVATION DIVISION 2040 S. PACHECO SANTA FE, NEW MEXICO 87505 (505) 827-7131

November 14, 1995

Synergex, Inc. c/o Steve W. Stichman & Associates Three Corporate Plaza - Suite 315 3613 Northwest 56th Street Oklahoma City, Oklahoma 73112-4520

Attention: Steve Stichman

Administrative Order NSL-3597(NSP)

Dear Mr. Stichman:

Reference is made to your application dated September 13, 1995, on behalf of the operator Synergex, Inc., successor by name change to Bledsoe Partners, Inc., for a non-standard Canyon/Strawn gas well location for the existing Bledsoe Petro Corporation Dark Canyon Well No. 1 (API No. 30-015-21439), which was drilled in 1974 to a total depth of 10,405 feet and completed in the Rock Tank-Morrow Gas Pool at a previously approved non-standard gas well location (Division Order No. R-4933, dated December 3, 1974) 660 feet from the North and West lines (Lot 6/Unit D) of Section 18, Township 23 South, Range 25 East, NMPM, Eddy County, New Mexico.

It is our understanding that the Morrow formation in said well will be plugged off and abandoned and recompleted up-hole to test the Canyon and Strawn formations, which pursuant to Division General Rules 104.B(1)(a) and C(2)(b), is also unorthodox. Further, Lots 5 through 8 and the NE/4 (N/2 equivalent) of said Section 18 shall be dedicated to the well forming a non-standard 328.50-acre gas spacing and proration unit for said intervals.

By the authority granted me under the provisions of Division General Rules 104.F(1) and 104.D(2), the above-described unorthodox gas well location and non-standard gas spacing and proration unit are hereby approved.

Said Original Order No. R-4933 shall be placed in abeyance until further notice.

Sincerely,

William J. LeMa

Director

WJL/MES/kv

cc: New Mexico Oil Conservation Division - Artesia
US Bureau of Land Management - Carlsbad

STATE OF NEW MEXICO



ENERGY, MINERALS AND NATURAL RESOURCES DEPARTMENT

OIL CONSERVATION DIVISION

2040 S. PACHECO SANTA FE, NEW MEXICO 87505 (505) 827-7131

March 27, 1996

ICA Energy, Inc. P. O. Box 233

Odessa, Texas 79760-0233 Attn: Curtis N. Leonard

RE: Division Administrative Order NSL-3597 (NSP)

Dear Mr. Leonard:

Per your letter dated March 12, 1996, the subject order by the Division dated November 14, 1995, authorized the operator of the Dark Canyon Well No. 1 (API No. 30-015-21439), located at an unorthodox gas well location 660 feet from the North and West lines (Lot 6/Unit D) of Section 18, Township 23 South, Range 25 East, NMPM, Eddy County, New Mexico, to recomplete from the Morrow formation to the Canyon and Strawn formations to test for gas production within a proposed 328.50-acre non-standard gas spacing and proration unit comprising the N/2 equivalent of said Section 18. This order also placed Division Order No. R-4933, dated December 3, 1974, in abeyance. Order No. R-4933 gave authorization to the operator of this well to drill at an unorthodox gas well location in the Morrow formation.

The provisions of these two orders are <u>well</u> specific and as long as the proper procedures are followed for an "operator change" of a well then the provisions of said order remain in effect.

Please note however, should you reestablish Morrow production in this well, a letter requesting the "abeyance" provision in said Administrative Order NSL-3597(NSP) be lifted will be necessary.

Should you have any questions concerning this matter, please contact me in Santa Fe at (505) 827-8185.

Sincerely,

Michael E. Stogner

Chief Hearing Officer/Engineer

MES:kv

cc: (

OCD - Artesia

US Bureau of Land Management - Carlsbad

STATE OF NEW MEXICO



ENERGY, MINERALS AND NATURAL RESOURCES DEPARTMENT

OIL CONSERVATION DIVISION

2040 S. PACHECO SANTA FE, NEW MEXICO 87505 (505) 827-7131

November 14, 1995

Synergex, Inc. c/o Steve W. Stichman & Associates Three Corporate Plaza - Suite 315 3613 Northwest 56th Street Oklahoma City, Oklahoma 73112-4520

Attention: Steve Stichman

Administrative Order NSL-3597(NSP)

Dear Mr. Stichman:

Reference is made to your application dated September 13, 1995, on behalf of the operator Synergex, Inc., successor by name change to Bledsoe Partners, Inc., for a non-standard Canyon/Strawn gas well location for the existing Bledsoe Petro Corporation Dark Canyon Well No. 1 (API No. 30-015-21439), which was drilled in 1974 to a total depth of 10,405 feet and completed in the Rock Tank-Morrow Gas Pool at a previously approved non-standard gas well location (Division Order No. R-4933, dated December 3, 1974) 660 feet from the North and West lines (Lot 6/Unit D) of Section 18, Township 23 South, Range 25 East, NMPM, Eddy County, New Mexico.

It is our understanding that the Morrow formation in said well will be plugged off and abandoned and recompleted up-hole to test the Canyon and Strawn formations, which pursuant to Division General Rules 104.B(1)(a) and C(2)(b), is also unorthodox. Further, Lots 5 through 8 and the NE/4 (N/2 equivalent) of said Section 18 shall be dedicated to the well forming a non-standard 328.50-acre gas spacing and proration unit for said intervals.

By the authority granted me under the provisions of Division General Rules 104.F(1) and 104.D(2), the above-described unorthodox gas well location and non-standard gas spacing and proration unit are hereby approved.

Said Original Order No. R-4933 shall be placed in abeyance until further notice.

Sincerely,

William J. LeMa

Director

cc:

WJL/MES/kv

New Mexico Oil Conservation Division - Artesia
US Bureau of Land Management - Carlsbad

BEFORE THE OIL CONSERVATION COMMISSION OF THE STATE OF NEW MEXICO

IN THE MATTER OF THE HEARING CALLED BY THE OIL CONSERVATION COMMISSION OF NEW MEXICO FOR THE PURPOSE OF CONSIDERING:

CASE NO. 5373 Order No. R-4933

APPLICATION OF MONSANTO COMPANY FOR AN UNORTHODOX LOCATION, EDDY COUNTY, NEW MEXICO.

ORDER OF THE COMMISSION

BY THE COMMISSION:

This cause came on for hearing at 9 a.m. on November 26, 1974, at Santa Fe, New Mexico, before Examiner Daniel S. Nutter.

NOW, on this 3rd day of December, 1974, the Commission, a quorum being present, having considered the testimony, the record, and the recommendations of the Examiner, and being fully advised in the premises,

FINDS:

- (1) That due public notice having been given as required by law, the Commission has jurisdiction of this cause and the subject matter thereof.
- (2) That the applicant, Monsanto Company, seeks approval of an unorthodox gas well location to test the Morrow formation at a point 660 feet from the North line and 660 feet from the West line of Section 18, Township 23 South, Range 25 East, NMPM, Rock Tank Gas Field, Eddy County, New Mexico.
- (3) That all of said Section 18 is to be dedicated to the well.
- (4) That a well at said unorthodox location will better enable applicant to produce the gas underlying the proration unit.
- (5) That no offset operator objected to the proposed unorthodox location.
- (6) That approval of the subject application will afford the applicant the opportunity to produce its just and equitable share of the gas in the subject pool, will prevent the economic loss caused by the drilling of unnecessary wells, avoid the augmentation of risk arising from the drilling of an excessive number of wells, and will otherwise prevent waste and protect correlative rights.

IT IS THEREFORE ORDERED:

- (1) That an unorthodox gas well location for the Morrow formation is hereby approved for a well to be located at a point 660 feet from the North line and 660 feet from the West line of Section 18, Township 23 South, Range 25 East, NMPM, Rock Tank Gas Field, Eddy County, New Mexico.
- (2) That all of said Section 18 shall be dedicated to the above-described well.
- (3) That jurisdiction of this cause is retained for the entry of such further orders as the Commission may deem necessary.

DONE at Santa Fe, New Mexico, on the day and year hereinabove designated.

STATE OF NEW MEXICO
OIL CONSERVATION COMMISSION

I. R. TRUJILLO, Chairman

ALEX J. ARMIJO, Member

A. L. PORTER, Jr., Member & Secretary

SEAL


Mineral Technologies, Inc.

P.O. Box 5823, Midland, TX 79704

(915) 685-3526 (O) (915) 685-4079 (F)

Sept. 2, 1996

State of New Mexico
Energy, Minerals and Natural Resources Dept.
Oil Conservation Division
Attn: Michael E. Stogner
2040 S. Pacheco
Santa Fe, NM 87505



Re:

Division Administrative Order NSL-3597 (NSP)

Dear Mr. Stogner;

Per your letter dated March 27, 1996, this letter is requesting the "abeyance" provision in said Administrative Order NSL-3597 (NSP) be lifted as Morrow production in the Dark Canyon #1 well has been reestablished.

Should you need any additional information, please do not hesitate to call.

Sincerely,

Amda Shegg Linda Gregg

/lg

cc: OCD-Artesia

US Bureau of Land Management - Carlsbad

P. O. Box 1980
Mobbs, NM 88241-1980
District II - (505) 748-1283
811 S. First
Artesia, NM 88210
District III - (505) 334-6178
1000 Rio Brazos Road
Aziec, NM 87410

District IV - (505) 827-7131

Energy Minerals and Natural Resources Department Oil Conservation Division

2040 South Pacheco Street Santa Fe, New Mexico 87505 (505) 827-7131 Originated 11/1/95

LOUIN C-19A

Submit Original Plus 2 Copies to appropriate District Office

APPLICATION FOR QUALIFICATION OF PRODUCTION RESTORATION PROJECT AND CERTIFICATION OF APPROVAL

THREE COPIES OF THIS APPLICATION MUST BE FILED WITH THE APPROPRIATE DISTRICT OFFICE OF THE OIL CONSERVATION DIVISION.

t.	Opera	ator: Mineral Technologies, Inc. OGRID #: 141913
	Addre	ess: 600 N. Marienfeld Midland, Texas 79701
	Conta	act Party: <u>Carter D. Copeland</u> Phone: (915) 685-3520
n.	Locat Unit L	e of Well: <u>Dark Canyon</u> API #: <u>30-015-21439</u> ion of Well: Letter <u>D</u> , 660 Feet from the <u>North line and 660</u> feet from the <u>West line, Section</u> ship <u>23S</u> , Range <u>25E</u> , NMPM, <u>Eddy</u> County
III.	Previo	ous Producing Pool Name: Rock Tank Lower Morrow
IV.	An	ribe the process used to return the Well to production. (Attach additional information if necessary): Attempt was made to nump the well into a high pressure gas line add the well was returned to production.
V.	Date 1	the Production Restoration Project was commenced: 3/12/96 the Well was returned to production: 4/1/96
VI.	Janua	fy the Oil Conservation Division records which show the Well had thirty (30) days or less production between try 1, 1993 and December 31, 1994: Ongard inactive well list; or [X] OCD Form C-115 (Operator's Monthly Report)
VII.	AFFIC	DAVIT:
	State	of <u>Texas</u>) and the second of
	Count	y of <u>Midland</u>)
		, being first duly sworn, upon oath states:
	1.	I am the Operator or authorized representative of the Operator of the above referenced Well.
	2.	I have personal knowledge of the facts contained in this Application for Qualification of a Production Restoration Project.
	3.	The data utilized to prepare this application is complete and correct. (Name) Carter D. Copeland
		<u>President</u> (Title)

SUBS	CRIBED AND SWORN TO before me this 24 day of Angree 1, 19 1/2.
	LINDA R. GREGG NOTARY PUBLIC State of Texas: State of Texas: Notary Public Notary Public
Му Со	ommission expires: $3 - 9 \approx$
FOR C	OIL CONSERVATION DIVISION USE ONLY:
VIII.	CERTIFICATION OF APPROVAL:
	This Application for Qualification of a Production Restoration Project is hereby approved and the above referenced Well is designated as a Production Restoration Project pursuant to the "Natural Gas and Crude Oil Production Incentive Act" (Laws 1995, Chapter 15, Sections 1 through 8). By copy of this Application and Certification of Approval, the Division notifies the Secretary of the Taxation and Revenue Department of this Approval and certifies that production was restored in this Production Restoration Project on:
	District Supervisor, District Oil Conservation Division
	Date:
IX.	DATE OF NOTIFICATION TO THE SECRETARY OF THE TAXATION AND REVENUE DEPARTMENT.

DATE:

+ Form 3160-5 (June 1990)

UNITED STATES DEPARTMENT OF THE INTERIOR BUREAU OF LAND MANAGEMENT

SUBMIT IN TRIPLICATE

FORM APPROVED
Budget Bureau No. 1004-0135
Expires: March 31, 1993

5. Lease Designation and Serial No.

NM-0100958

6. If Indian, Allottee or Tribe Name

SUNDRY NOTICES AND REPORTS ON WELLS

Do not use this form for proposals to drill or to deepen or reentry to a different reservoir.

Use "APPLICATION FOR PERMIT—" for such proposals

NM-0100958-A

7. If Unit or CA, Agreement Designation

1. Type of Well		NMNM 94485
Oil K Gas Other		8. Well Name and No.
2. Name of Operator		Dark Canyon #1
Mineral Technologies, Inc.		9. API Well No.
3. Address and Telephone No.		30-015-21439
600 N.Marienféld Midland, T	Cexas 79701	10. Field and Pool, or Exploratory Area
4. Location of Well (Footage, Sec., T., R., M., or Survey Description	on)	Rock Tank, LWR Morrow
660' FNL & 660'FWL		11. County or Parish, State
Sec 18-T23 5 -R25E		Eddy,NM
12. CHECK APPROPRIATE BOX(s) TO TYPE OF SUBMISSION	O INDICATE NATURE OF NOTICE, REPOR	T, OR OTHER DATA
Notice of Intent	Abandonment	Change of Plans
X Subsequent Report	Recompletion	New Construction
L23 Subsequent Report	Plugging Back	Non-Routine Fracturing Water Shut-Off
	Casing Repair	
Final Abandonment Notice	□ Altering Casing □ Other RWTP & install A/L	Conversion to Injection
	LA Other ICWIT & ITISCALL IN I	Dispose Water (Note: Report results of multiple completion on Well Completion or Recompletion Report and Log form.)
13. Describe Proposed or Completed Operations (Clearly state all pertine give subsurface locations and measured and true vertical depth		any proposed work. If well is directionally drilled,

This well was previously classified as a shut in well capable of producing gas in pay quantities but did not have a low pressure gas line. An attempt was made to pump the well into a high pressure gas line and the well was returned to production.

Signed Signed	pl~ the President	Date <u>8/8/96</u>
(This space for Federal or State office use) Approved by	Title	Date
Conditions of approval, if any:	Title	Date

Title 18 U.S.C. Section 1001, makes it a crime for any person knowingly and willfully to make to any department or agency of the United States any false, fictitious or fraudulent statements or representations as to any matter within its jurisdiction.



September 9, 1996

Mineral Technologies, Inc. P. O. Box 5823 Midland, Texas 79704

Attention: Linda Gregg

RE: Division Administrative Order NSL-3597(NSP)

Dear Ms. Gregg:

Per your letter dated September 2, 1996 requesting the "abeyance" provisions for Morrow gas production of said Administrative Order NSL-3597(NSP), see letter from the Division dated March 27, 1996, be lifted for the Dark Canyon Well No. 1 (API No. 30-015-21439), located 660 feet from the North and West lines (Unit D) of Section 18, Township 23 South, Range 25 East, NMPM, Eddy County, New Mexico. What is the status of this well as to the Canyon and Strawn formations and, if applicable, were these zones ever tested.

Should you have any questions or comments concerning this matter, please contact me at (505) 827-8185 or e-mail me at "MIKSTOGNER@EMNRDSF.STATE.NM.US.".

Sincerely,

Michael E. Stogner

Chief Hearing Officer/Engineer

MES/kv

cc:

Oil Conservation Division - Artesia

U.S. Bureau of Land Management - Carlsbad

File: NSL-3597(NSP)

CMD : OG5SECT

16 32 8 50 ONGARD
INQUIRE LAND BY SECTION

11/13/95 17:29:14 OGOMES -EMDX PAGE NO: 1

160

" Sec : 18 Twp : 23S Rng : 25E Section Type : NORMAL

6 42.23	42.00	B 40.00	A 40.00
Federal owned	 Federal owned	Federal owned	Federal owned
A			
7 42.16	8 42.11	G 40.00	H 40.00
Federal owned	Federal owned	Federal owned	Federal owned
PF01 HELP PF02 PF07 BKWD PF08 FW	PF03 EXIT D PF09 PRINT	PF04 GoTo PF05 PF10 SDIV PF11	PF06 PF12
84.39 84.11 168.50	84.11	80	80
168.50			

CMD : OG5SĘCT ONGARD INQUIRE LAND BY SECTION 11/13/95 17:29:21 OGOMES -EMDX

PAGE NO: 2

Sec : 18 Twp : 23S Rng : 25E Section Type : NORMAL

12	11	10	9
41.92	42.11	41.86	41.82
Federal owned	Federal owned	Federal owned	Federal owned
13 41.85	14 42.21	15 42.11	16 42.07
Federal owned	Federal owned	Federal owned	Federal owned
PF01 HELP PF02 PF07 BKWD PF08 FV	PF03 EXIT VD PF09 PRINT	PF04 GoTo PF05 PF10 SDIV PF11	PF06 PF12

CMD : OG6IWCM

ONGARD INQUIRE WELL COMPLETIONS

11/13/95 17:29:51 OGOMES -EMDX

Pool Idn : 84000 ROCK TANK; LOWER MORROW (GAS)

OGRID Idn : 25696 BLEDSOE PETRO CORP Prop Idn : 2139 DARK CANYON

Well No : 001 GL Elevation: 99999

U/L Sec Township Range North/South East/West Prop/Act(P/A)

B.H. Locn : 6 18 23S 25E FTG 999 F S FTG 999 F E P

Lot Identifier:

Dedicated Acre: 640.00

Lease Type : F

Type of consolidation (Comm, Unit, Forced Pooling - C/U/F/O) :

M0025: Enter PF keys to scroll

 PF01 HELP
 PF02 PF03
 EXIT PF04 GoTo
 PF05 PF06

 PF07 PF08
 PF09 PF10 NEXT-WC
 PF11 HISTORY PF12

 PF10 NEXT-WC PF11 HISTORY PF12 NXTREC

East F23 150 Sta | Finnel | 8 | 90 | 98627 EX.6767 Enron 9 · I · 88 834.84 Enran 12:+-91 Enren 5 · i · 89 LG-6396 95089 Amoco 19:7: 62 19:3 Chevron Chevron ¥ 6896 8631-8 8631-8 877 82.6 83.6 883 R.F.F. A ...

d.