4/24/08

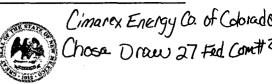
NSC

PKURO81155/804

ABOVE THIS LINE FOR DIVISION USE ONLY

# NEW MEXICO OIL CONSERVATION DIVISION

- Engineering Bureau -



	1220 South St. Francis Drive, Santa Fe, NM 87505
	ADMINISTRATIVE APPLICATION CHECKLIST
THIS	S CHECKLIST IS MANDATORY FOR ALL ADMINISTRATIVE APPLICATIONS FOR EXCEPTIONS TO DIVISION RULES AND REGULATIONS WHICH REQUIRE PROCESSING AT THE DIVISION LEVEL IN SANTA FE
	tion Acronyms:  [NSL-Non-Standard Location] [NSP-Non-Standard Proration Unit] [SD-Simultaneous Dedication]  [DHC-Downhole Commingling] [CTB-Lease Commingling] [PLC-Pool/Lease Commingling]  [PC-Pool Commingling] [OLS - Off-Lease Storage] [OLM-Off-Lease Measurement]  [WFX-Waterflood Expansion] [PMX-Pressure Maintenance Expansion]  [SWD-Salt Water Disposal] [IPI-Injection Pressure Increase]  [EOR-Qualified Enhanced Oil Recovery Certification] [PPR-Positive Production Response]
[1]	TYPE OF APPLICATION - Check Those Which Apply for [A]  [A] Lipitation - Spacing Unit - Simultaneous Dedication  [M NSL
	DHC CTB PLC PC OLS OLM  [C] Injection - Disposal - Pressure Increase - Enhanced Oil Recovery WFX PMX SWD IPI EOR PPR
	[D] Other: Specify
[2]	NOTIFICATION REQUIRED TO: - Check Those Which Apply, or Does Not Apply  [A]
	SUBMIT ACCURATE AND COMPLETE INFORMATION REQUIRED TO PROCESS THE TYPE OF APPLICATION INDICATED ABOVE.
approva	<b>CERTIFICATION:</b> I hereby certify that the information submitted with this application for administrative it is <b>accurate</b> and <b>complete</b> to the best of my knowledge. I also understand that <b>no action</b> will be taken on this tion until the required information and notifications are submitted to the Division.
Bruce Box 1056	Note: Statement must be completed by an individual with managerial and/or supervisory capacity.  Attorney for Applicant Date
Fe, New	Mexico 87504 jamesbruc@aol.com

JAMES BRUCE ATTORNEY AT LAW

POST OFFICE BOX 1056 SANTA FE, NEW MEXICO 87504

369 MONTEZUMA, NO. 213 SANTA FE, NEW MEXICO 87501

(505) 982-2043 (Phone) (505) 660-6612 (Cell) (505) 982-2151 (Fax)

jamesbruc@aol.com

April 23, 2008

Mark E. Fesmire, P.E. Oil Conservation Division 1220 South St. Francis Drive Santa Fe, New Mexico 87505

Dear Mr. Fesmire:

Pursuant to Division Rule 104.F(2), Cimarex Energy Co. of Colorado applies for approval of an unorthodox oil well location for the following horizontal well:

Well name:

Chosa Draw "27" Fed. Com. Well No. 2

Surface location:

130 feet FNL & 990 feet FEL

Bottom hole location:

2310 feet FNL & 660 feet FEL

Well unit (project area):

E½NE¼ of Section 27, Township 25 South, Range 26 East,

N.M.P.M., Eddy County, New Mexico

The well will test the Delaware formation (North Cottonwood Draw-Delaware Pool). Under the Division's statewide rules, spacing is 40 acres, with wells to be at least 330 feet from a quarter-quarter section line. A Form C-102 is attached as Exhibit A.

The well's surface location is unorthodox due to a flood plain covering a portion of the NE¼NE¼ of Section 27. The surface location cannot be moved to the south because that would unduly minimize the length of the horizontal wellbore. The well will penetrate the Delaware, while building the curve, at an unorthodox location 144 feet FNL and 988 feet FEL. However, applicant will only produce the well at the end of the curve, which is orthodox at 357 feet FNL and 958 feet FEL (in the Cherry Canyon member).

Attached as Exhibit B is a land plat. The offsetting acreage in the SE¼ of Section 22 and the W½NE¼ of Section 27 is covered by Federal Leases NM 94839 and NM 92160. The sole lessee of both tracts is Chevron USA Production Company. Exhibit C. Notice of this application has not been sent to both lessor and lessee of the offsetting acreage. Exhibit D.

Please call me if you have any questions concerning this matter.

Very truly yours,

James Bruce

Attorney for Cimarex Energy Co. of Colorado

DISTRICT I 1625 N. French Dr., Hobbs, NM 88240 DISTRICT II

State of New Mexico Energy, Minerals and Natural Resources Department

Form C-102 Revised October 12, 2005

Submit to Appropriate District Office

State Lease - 4 Copies Fee Lease - 3 Copies

☐ AMENDED REPORT

## 1301 W. Grand Avenue, Artesia, NM 88210

DISTRICT III 1000 Rio Brazos Rd., Aztec, NM 87410

DISTRICT IV 1220 S. St. Francis Dr., Santa Fe, NM 87505

#### OIL CONSERVATION DIVISION 1220 South St. Francis Dr.

WELL LOCATION AND ACREAGE DEDICATION PLAT

# Santa Fe, New Mexico 87505

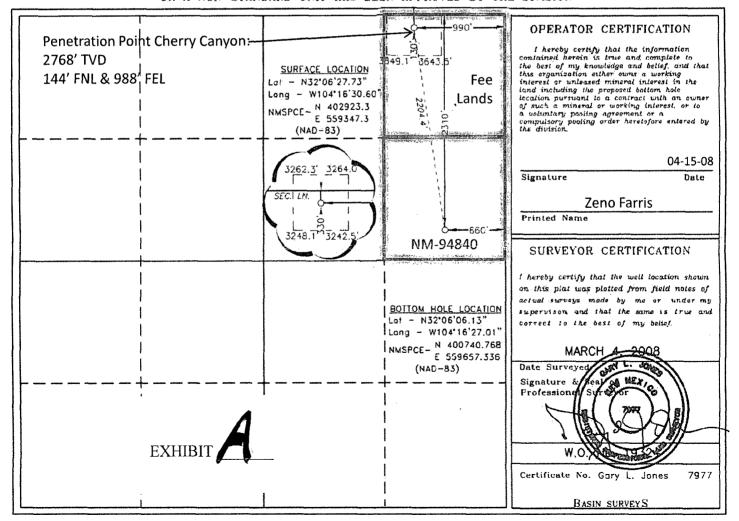
API Number	Pool Code	Fool Name			
	96720	Cottonwood Draw; De	laware, North		
Property Code	Property	Name	Well Number		
	CHOSA DRAW "27	CHOSA DRAW "27" FEDERAL COM			
OGRID No.	Operato	Name	Elevation 3251		
162683 CIMAREX ENERGY CO. OF COLORADO					
	Surface	Location			

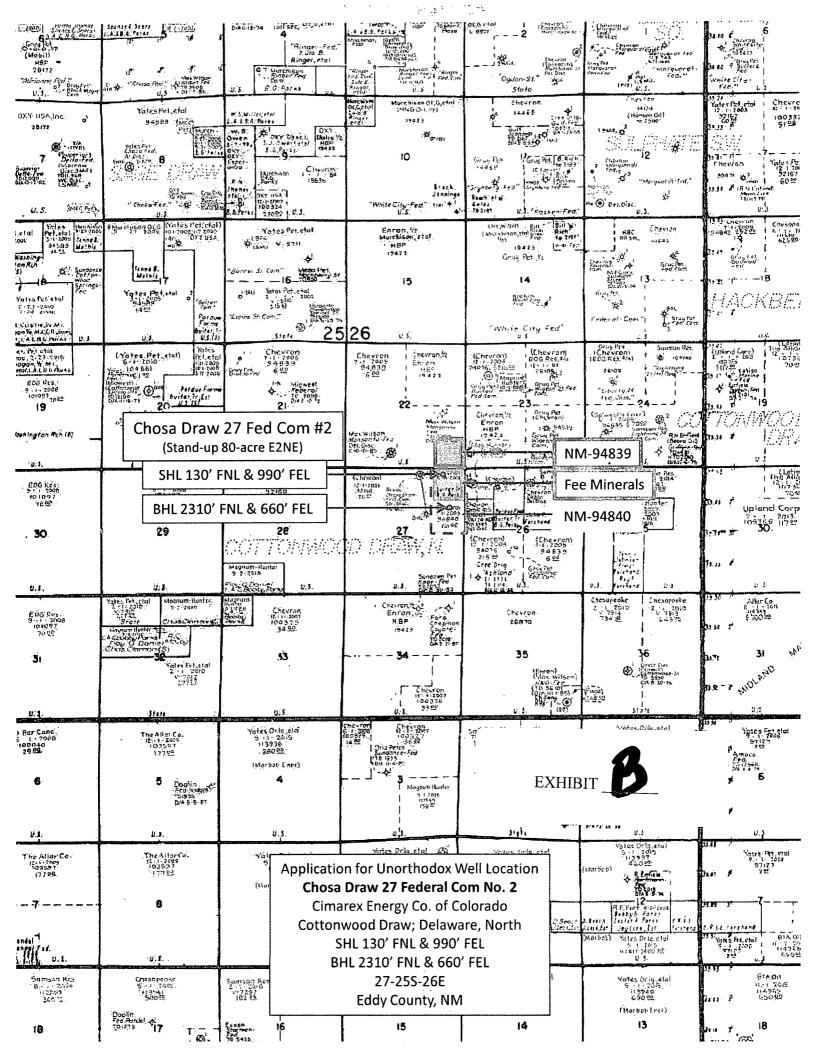
1	UL or lot No.	Section	Township	Range	Lot (dn	Feet from the	North/South line	Feet from the	East/West line	County
	Α	27	25 S	26 E		130	NORTH	990	EAST	EDDY

#### Bottom Hole Location If Different From Surface

UL or lot No.	Section	Township	Range	Lot Idn	Feet from the	North/South line	Feet from the	East/West line	County
H	27	25 S	26 E		2310	NORTH	660	EAST	EDDY
Dedicated Acres Joint or Infill Consolidation Code		Code Or	ier No.						
80			С						

NO ALLOWABLE WILL BE ASSIGNED TO THIS COMPLETION UNTIL ALL INTERESTS HAVE BEEN CONSOLIDATED OR A NON-STANDARD UNIT HAS BEEN APPROVED BY THE DIVISION





## DEPARTMENT OF THE INTERIOR **BUREAU OF LAND MANAGEMENT CASE RECORDATION** (MASS) Serial Register Page

RunDate/Time: 04/23/08 12:09 PM

**Total Acres** 1,480,000

Serial Number NMNM-- - 094839

Page 1 of 1

01 12-22-1987;101STAT1330;30USC181 ET SE Case Type 312021: O&G LSE COMP PD -1987

Commodity 459:

OIL & GAS

Case Disposition: AUTHORIZED

Serial Number: NMNM-- - 094839

Name & Address

Int Rel % Interest

CHEVRON USA PROD CO

PO BOX 1635

HOUSTON TX 772511635

LESSEE

100.000000000

Serial Number: NMNM-- - 094839

Mer Twp Rng Sec STyp SNr Suff Subdivision			Sec STyp SNr Suff Subdivision District/Resource Area		Mgmt Agency
23 0250S 0260E 021	ALL	ENTIRE SECTION	CARLSBAD FO	EDDY	BUREAU OF LAND MGMT
23 0250S 0260E 022	ALIQ	NW,S2;	CARLSBAD FO	EDDY	BUREAU OF LAND MGMT
23 0250S 0260E 023	ALIQ	SE;	CARLSBAD FO	EDDY	BUREAU OF LAND MGMT
23 0250S 0260E 026	ALIQ	SENE, SE;	CARLSBAD FO	EDDY	BUREAU OF LAND MGMT

Serial Number: NMNM-- - 094839

Act Date	Code	Action	Action Remarks Pending Office
04/18/1995	387	CASE ESTABLISHED	#020;
04/19/1995	191	SALE HELD	
04/19/1995	267	BID RECEIVED	\$11840.00;
04/19/1995	392	MONIES RECEIVED	\$11840.00;
05/03/1995	974	AUTOMATED RECORD VERIF	JLR
06/05/1995	237	LEASE ISSUED	
06/05/1995	974	AUTOMATED RECORD VERIF	GSB
06/12/1995	600	RECORDS NOTED	
06/13/1995	084	RENTAL RECEIVED BY MMS	\$2220.00;21/MULTIPLE
06/29/1995	963	CASE MICROFILMED	PAR
07/01/1995	496	FUND CODE	05;145003
07/01/1995	530	RLTY RATE - 12 1/2%	
07/01/1995	868	EFFECTIVE DATE	
03/27/1996	974	AUTOMATED RECORD VERIF	втм
06/11/1996	084	RENTAL RECEIVED BY MMS	\$2220.00;21/000045006
06/09/1997	084	RENTAL RECEIVED BY MMS	\$2220.00;21/00000008
06/09/1998	084	RENTAL RECEIVED BY MMS	\$2220.00;21/000045010
06/14/1999	084	RENTAL RECEIVED BY MMS	\$2,220.00;21/00004501
06/12/2000	084	RENTAL RECEIVED BY MMS	\$2960;21/450147
06/11/2001	084	RENTAL RECEIVED BY MMS	\$2960;21/186
01/01/2004	246	LEASE COMMITTED TO CA	NMNM113988;
02/09/2005	650	HELD BY PROD - ACTUAL	NMNM113988;
02/09/2005	658	MEMO OF 1ST PROD-ACTUAL	/1/
08/09/2005	643	PRODUCTION DETERMINATION	/1/NMNM113988
Line Nr	Remar	ks	Serial Number: NMNM 094839



## DEPARTMENT OF THE INTERIOR **BUREAU OF LAND MANAGEMENT CASE RECORDATION** (MASS) Serial Register Page

RunDate/Time: 04/23/08 12:14 PM

**Total Acres** 1,320.000

Serial Number NMNM-- - 092160

01 12-22-1987;101STAT1330;30USC181 ET SE Case Type 312021: O&G LSE COMP PD -1987

Commodity 459: OIL & GAS

Case Disposition: AUTHORIZED

Serial Number: NMNM-- - 092160

Name & Address

Int Rel % Interest

CHEVRON USA PROD CO

PO BOX 1635

HOUSTON TX 772511635

LESSEE

100.000000000

Serial Number: NMNM-- - 092160

Mer Twp Rng Sec	STyp SNr	Suff Subdivision	District/Resource Area	County	Mgmt Agency
23 0250\$ 0260E 020	ALIQ	SESW,SE;	CARLSBAD FO	EDDY	BUREAU OF LAND MGMT
23 0250\$ 0260E 027	ALIQ	W2NE,NW,S2;	CARLSBAD FO	EDDY	BUREAU OF LAND MGMT
23 0250\$ 0260E 028	ALIQ	N2,N2SW,SE;	CARLSBAD FO	EDDY	BUREAU OF LAND MGMT

Serial Number: NMNM-- - 092160

			Serial Number: NAMM 092100
Act Date	Code	Action	Action Remarks Pending Office
10/19/1993	387	CASE ESTABLISHED	9310061
10/20/1993	191	SALE HELD	
10/20/1993	267	BID RECEIVED	\$34320.00;
10/20/1993	392	MONIES RECEIVED	\$34320.00;
11/03/1993	237	LEASE ISSUED	
11/03/1993	974	AUTOMATED RECORD VERIF	AR/MV
11/15/1993	600	RECORDS NOTED	
11/23/1993	111	RENTAL RECEIVED	\$1980.00;21/MULTIPLE
11/29/1993	963	CASE MICROFILMED	CNUM 570,076 JS
12/01/1993	496	FUND CODE	05;145003
12/01/1993	530	RLTY RATE - 12 1/2%	
12/01/1993	868	EFFECTIVE DATE	
12/13/1993	140	ASGN FILED	SCHUTZ/CHEVRON USA
01/19/1994	139	ASGN APPROVED	EFF 01/01/94;
01/19/1994	974	AUTOMATED RECORD VERIF	BCO/KRP
11/04/1994	111	RENTAL RECEIVED	\$1980.00;21/000000003
11/13/1995	084	RENTAL RECEIVED BY MMS	\$1980.00;21/000000005
11/12/1996	084	RENTAL RECEIVED BY MMS	\$1980.00;21/000000007
11/10/1997	084	RENTAL RECEIVED BY MMS	\$1980.00;21/000045009
11/10/1998	084	RENTAL RECEIVED BY MMS	\$1980.00;21/000045011
11/10/1998	084	RENTAL RECEIVED BY MMS	\$660.00;23/0000450115
11/12/1999	084	RENTAL RECEIVED BY MMS	\$2640;21/450137
11/13/2000	084	RENTAL RECEIVED BY MMS	\$2640;21/181
11/30/2003	235	EXTENDED	THRU 11/30/2005
01/01/2004	246	LEASE COMMITTED TO CA	NMNM111040;
01/30/2004	393	DEC ISSUED	LSE EXTENDED
01/30/2004	974	AUTOMATED RECORD VERIF	LBO
04/10/2004	650	HELD BY PROD - ACTUAL	NMNM111040;
10/30/2006	246	LEASE COMMITTED TO CA	CA NMNM120212
04/04/2008	643	PRODUCTION DETERMINATION	CA NMNM120212
04/04/2008	660	MEMO OF 1ST PROD-ALLOC	CA NMNM120212

Line Nr Serial Number: NMNM-- - 092160 Remarks

> NO WARRANTY IS MADE BY BLM FOR USE OF THE DATA FOR **PURPOSES NOT INTENDED BY BLM**

Page 1 of 2

JAMES BRUCE ATTORNEY AT LAW

POST OFFICE BOX 1056 SANTA FE, NEW MEXICO 87504

369 MONTEZUMA, NO. 213 SANTA FE, NEW MEXICO 87501

(505) 982-2043 (Phone) (505) 660-6612 (Cell) (505) 982-2151 (Fax)

jamesbruc@aol.com

April 23, 2008

## Certified Mail - Return Receipt Requested

Bureau of Land Management 620 East Greene Street Carlsbad, NM 88220 Chevron USA Inc. 15 Smith Road Midland, TX 79705 Attn: P.A. Caldwell

### Ladies and gentlemen:

Cimarex Energy Co. of Colorado has filed an application with the New Mexico Oil Conservation Division seeking an unorthodox oil well location in the E½NE¼ of Section 27, Township 25 South, Range 26 East, N.M.P.M., Eddy County, New Mexico. A copy of the application is enclosed. If you object to the application, you must notify the Division in writing no later than 20 days from the date of this letter (the Division's address is 1220 South St. Francis Drive, Santa Fe, New Mexico 87505). Failure to object will preclude you from contesting this matter later.

Very truly yours,

Attorney for Cimarex Energy Co. of Colorado

EXHIBIT D