Brooks

LOGGED IN

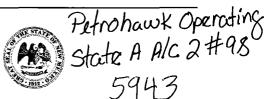
PKVR0826032871

ABOVE THIS LINE FOR DIVISION USE ONLY

## NEW MEXICO OIL CONSERVATION DIVISION

- Engineering Bureau -

1220 South St. Francis Drive, Santa Fe, NM 87505



		· · · · · · · · · · · · · · · · · · ·			<u> </u>
		<u>ADMINISTRATIVE</u>	APPLICA	ATION CHECKLIST	
Т	HIS CHECKLIST IS M			FOR EXCEPTIONS TO DIVISION RULES A ISION LEVEL IN SANTA FE	ND REGULATIONS
\ppli	[DHC-Dow	s: ndard Location] [NSP-Non-St nhole Commingling] [CTB-l ool Commingling] [OLS - Of [WFX-Waterflood Expansion] [SWD-Salt Water Dispos	tandard Prorat Lease Commir f-Lease Storag   [PMX-Press sal] [IPI-Injec	ion Unit] [SD-Simultaneous Ded gling]  [PLC-Pool/Lease Comm	ingling] ent]
1]	[A]	PPLICATION - Check Those Location - Spacing Unit - Si  NSL NSP  One Only for [B] or [C]  Commingling - Storage - Mo  DHC CTB	imultaneous De SD easurement		2000 OCT 9
	[C]	Injection - Disposal - Pressu		nhanced Oil Recovery IPI	AM 8
	[D]	Other: Specify			19
]	NOTIFICAT [A]	ION REQUIRED TO: - Che Working, Royalty or O		h Apply, or Does Not Apply lty Interest Owners	
	[B]	Offset Operators, Lease	eholders or Sur	face Owner	
	[C]	Application is One Wh	ich Requires P	ublished Legal Notice	
	[D]	Notification and/or Cor U.S. Bureau of Land Management -	ncurrent Appro	val by BLM or SLO ic Lands, State Land Office	
	[E]	For all of the above, Pr	oof of Notifica	tion or Publication is Attached, ar	nd/or,
	[F]	☐ Waivers are Attached			
]		CURATE AND COMPLET		FION REQUIRED TO PROCE	SS THE TYPE
	val is <b>accurate</b> a		knowledge. I	submitted with this application for also understand that <b>no action</b> winitted to the Division.	
	Note	Statement must be completed by	an individual with	managerial and/or supervisory capacit	y.
	e W Seay	Edlin W S	-	Agent	9/9/08
rint o	or Type Name	Signature	\	Title	Date
				seay04@leaco.net e-mail Address	
				e-man Address	

## PETROHAWK OPERATING CO STATE A A/C 2 # 98

Petrohawk respectfully requests administrative approval of an unorthodox oil well location for the following well:

State A A/C 2 # 98 10 FSL 1308 FEL, SE/4 SE/4 of Section 5, T22S, R36E, Unit Letter P Lea County, New Mexico

The proposed well will be an infill producer in the Eunice; Seven Rivers-Queen, South oil pool {Pool Code: 24130}, which is an oil pool spaced on 40 acres. Order number R-3200, dated March 14, 1967, found the wells in the project area were in an advanced state of depletion and should be classified as "stripper" wells and authorized the institution of the State Waterflood Project in the South Eunice Pool in Sections 5,8 and 9 of T22S, R36E. In 1983, NSL-1729-O approved the drilling of 6 non-standard location infill oil wells in Sections 8 and 9 of T22S, R36E. Since the late 1980's, 46 of the 56 wells on the State A A/C 2 lease have either been plugged back to the Jalmat Pool or have been plugged and abandoned. Of the 10 wells remaining in the South Eunice Pool only 2 oil wells remain active in Section 8 T22S, R 36E and 8 wells are TA'd.

## **Supporting Data**

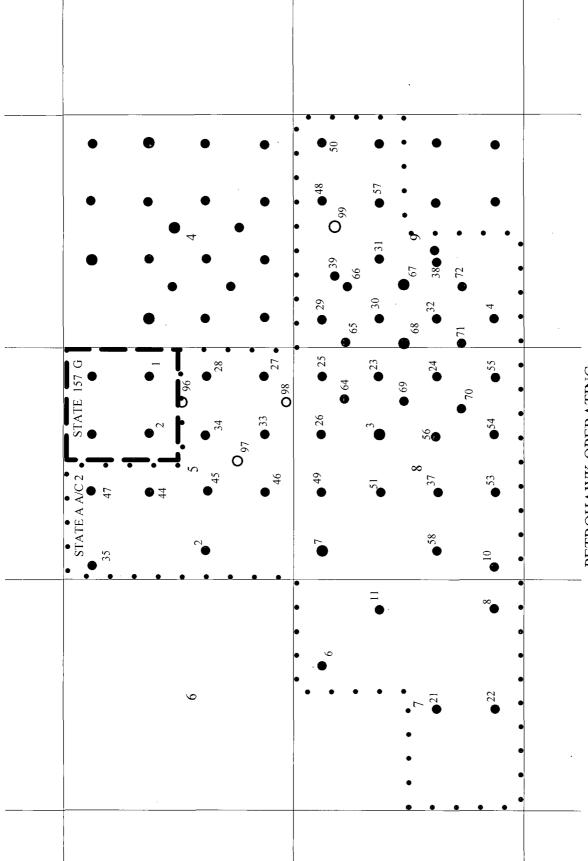
- 1. Petrohawk Operating Company (Petrohawk) is the operator of the proposed State A A/C 2 # 98. The proposed total depth is 4000' in the lower Queen formation.
- 2. The completion will be in the Eunice; Seven Rivers-Queen, South oil pool and the proposed location will not encroach on any wells. The following adjacent Petrohawk wells in the South Eunice pool, State A A/C 2 # 25, 26, 27 and 33 have been plugged back to the Jalmat Gas Pool.
- 3. The cumulative production in the adjacent wells indicates a tight reservoir that where the wells are not usually capable of draining a 40 acre proration unit.

State A A/C 2 # 25 A-8-T22S-R36E Cum Oil 274204 Bls State A A/C 2 # 26 B-8-T22S-R36E Cum Oil 154531 Bls State A A/C 2 # 27 P-5-T22S-R36E Cum Oil 0 Bls State A A/C 2 # 33 O-5-T22S-R36E Cum Oil 119554 Bls

4. The NW/4 and the S/2 of Section 5 and all of Section 8 is covered by a single state lease which has common royalty and working interest ownership. Petrohawk is the operator and 100% working interest of wells on the State A A/C 2 lease.

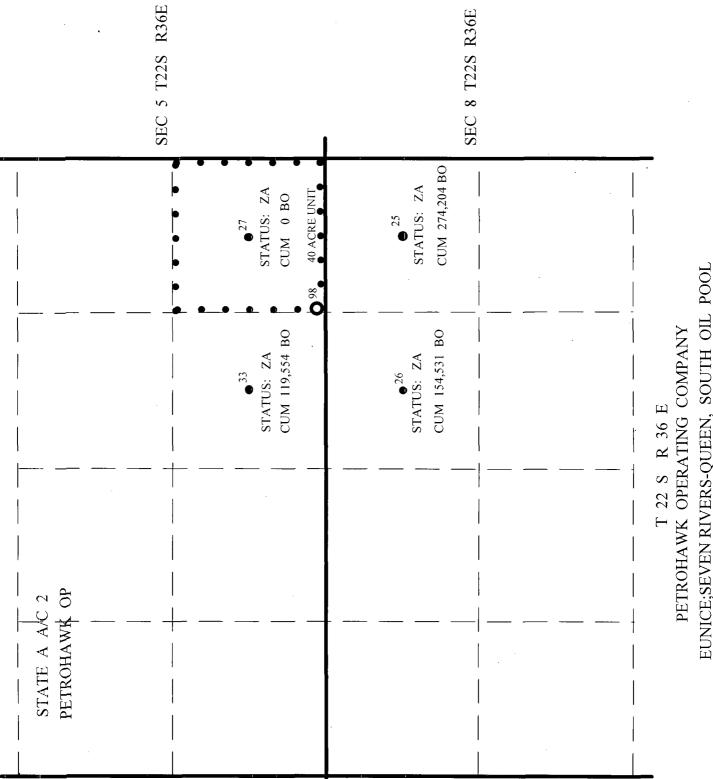
5.	Approval of this application will allow for the recovery of oil and gas reserves which would not otherwise be recovered.

•



PETROHAWK OPERATING STATE A A/C 2 AND STATE 157 G LEASE T 22 S R 36 E

EUNICE; SEVEN RIVERS-QUEEN, SOUTH



EUNICE;SEVEN RIVERS-QUEEN, SOUTH OIL POOL

## State of New Mexico

DISTRICT I 10 N. FRENCH DR., HOBBS, NM 88240

Energy, Minerals and Natural Resources Department

Form C-102

Revised October 12, 2005 Submit to Appropriate District Office

State LEAse - 4 Copies Fee LEAse - 3 Copies

# DISTRICT II

## 1301 W. GRAND AVENUE, ARTESIA, NM 88210

#### DISTRICT III 1000 Rio Brazos Rd., Aztec, NM 87410

## OIL CONSERVATION DIVISION 1220 SOUTH ST. FRANCIS DR.

Santa Fe, New Mexico 87505

DISTRICT IV WELL LOCATION AND ACREAGE DEDICATION PLAT ☐ AMENDED REPORT 1220 S. ST. FRANCIS DR., SANTA PE. NM 87505

API Number	24130	Pool Name EUNICE; SEVEN RIVERS - QUEEN, SOUTH			
Property Code 302433		roperty Name E A A/C 2	Well Number		
OGRID No. 194849	-	erator Name WK OPERATING	Elevation 3568'		

## Surface Location

UL or lot No.	Section	Township	Range	Lot idn	Feet from the	North/South line	Feet from the	East/West line	County
Р	5	22-S	36-E		10	SOUTH	1308	EAST	LEA

#### Bottom Hole Location If Different From Surface

UL or lot No.	Section	Township	Range	Lot Idn	Feet from the	North/South line	Feet from the	East/West line	County
	<del></del>								
Dedicated Acres	Joint o	r Infill Co	nsolidation (	Code Or	der No.				
					<del></del>				

# NO ALLOWABLE WILL BE ASSIGNED TO THIS COMPLETION UNTIL ALL INTERESTS HAVE BEEN CONSOLIDATED

LOT 4 LOT 3	LOT 2	LOT 1	OPERATOR CERTIFICATIO
1			I hereby certify that the inform
	1		herein is true and complete to the be my knowledge and belief, and that th
l			organization either owns a working in or unleased mineral interest in the la including the proposed bottom hole lo
GEODETIC COORDINATES			or has a right to drill this well at the
NAD 27 NME. SURFACE LOCATION			owner of such mineral or working into
			compulsory pooling order heretofore e.
Y=515735.5 N X=824241.3 E			
A-024241.J E			1 1 1 1 1 1 1 1 1 1 1 1 1 1 1 1 1 1 1
LAT.=32.413490° N			Signature Date
LONG.=103.282658° W			Eddie W Seam
			Printed Name
1			
	<u> </u>		SURVEYOR CERTIFICATION
ı	1		I hereby certify that the well lo
			shown on this plat was plotted from to notes of actual surveys made by me
1	1		under my supervision, and that the sa true and correct to the best of my be
			Same D L D Man
1			= 100 . 30 . 300 g
			Date Surveyed
			Signature & Seal of
		,,	Professional Surveyor9
I			1 0 300
	1	•	Konol X & Contino 3
	1		08.11.1041
		•	Certificate No. GARY G. KIDSON

Submit by Email

Print Form

District I
1625 N. French Dr., Hobbs, NM 88240
District II
1301 W. Grand Avenue, Artesia, NM 88210
District III
1000 Rio Brazos Road, Aztec, NM 87410
District IV
1220 S. St. Francis Dr., Santa Fe. NM 87505

State of New Mexico Energy Minerals and Natural Resources

Form C-101 June 16, 2008

Oil Conservation Division 1220 South St. Francis Dr. Santa Fe, NM 87505 Submit to appropriate District Office

☐ AMENDED REPORT

		TION FO		TT TO			rer i		EN, PLUGB	ACK O	R ADI	D A ZONE	
	LLCI		Operator Name	and Address		<u> </u>	LIC, L		I I I I I I I I I I I I I I I I I I I	OGRID 19		/	
					JSTON, TX 7				30 - 🗘	25-	mber (	78	
	erty Code 8 <b>02433</b>					ty Name FE A A/C 2 98							
EUNICE:	SEVEN I	RIVERS-C	Proposed Pool 1 QUEEN, SO	UTH		™ Proposed Pool 2							
					<sup>7</sup> Surfa	face Location							
UL or lot no.	Section 5	Township 22S			n Feet fro	t from the North/S		th/South line Feet from the 1308				County <b>LEA</b>	
		1	<sup>8</sup> Pr	oposed Bo	ottom Hole Lo		If Differe	ent Fron			I		
UL or lot no.	Section	Township	Range	Lot Id			North/So		Feet from the	East/West	line	County	
<u> </u>	. ,	L			Additional V	Well In	format	ion		1			
	Type Code		<sup>12</sup> Well Type Co	de		e/Rotary <b>R</b>		14	Lease Type Code	15 Ground Level Elevation 3568			
16 M	ultiple 10		<sup>17</sup> Proposed Dep <b>4000</b>	th		mation EEN			19 Contractor		<sup>20</sup> S <sub>I</sub>	<sup>20</sup> Spud Date	
							•						
		<u>/</u>		<sup>21</sup> Prop	osed Casing	g and (	Cement	Progr	am	T			
Hole S			Casing Size		Casing weight/foot		Setting Depth		Sacks of Co		Estimated TOC		
12.2 7.87			8.625 5.5		24 15.5		1450 4000		650 725		0		
7.01	<u> </u>						-1000	123		<u>'</u>			
22 Describe th		1641		4- DEEDEN	I DI LICIDACI	Y	1.	.1	nt productive zone a				
Describe the b	lowout prev	vention program	m, if any. Use a	dditional she	eets if necessary.				R	SEC SEC SEC SEC SEC SEC SEC SEC SEC SEC	I ZONE	ED acn	
of my knowled		_	iven above is tru	e and compl	ete to the best	OIL CONSERVATION DIVISION							
Signature:	wh	ear	.,	Approv	ved by:		Mus	- L					
Printed name:			Eddie Sea	у		Title:		-	Geolo	/ ogis1	L		
Title:			Agent	_		Approv	val Date:	9/2		Expiration Da	te: 9/	25/10	
E-mail Addres	SS:	se	ay04@lead	o.net				,				<del>, ,</del>	
Date: 9/9/08 Phone: 575-390-2454						C	ONDITIO	ONS OF	APPROVAL for	Non-Stanc	lard Loca	ition:	

Permit Expires 2 Years From Approval

Date Unless Drilling Underway

CONDITIONS OF APPROVAL for Non-Standard Location: Intent to drill ONLY — CANNOT produce until the Non-Standard Location has been approved by OCD Santa Fe office.