TYPE NSL

ABOVE THIS LINE FOR DIVISION USE ONLY

NEW MEXICO OIL CONSERVATION DIVISION

- Engineering Bureau -2040 South Pacheco, Santa Fe, NM 87505



ADMINISTRATIVE APPLICATION COVERSHEET

		- 1 - 11111111						
THIS	COVERSHEE		FOR ALL ADMINI				S TO DIVISION RULES AN	ND REGULATIONS
Applic	ation Acro	nyms:						
	PC-	DE] wnhole Com Pool Commin [WFX-Wate [SWD]	gling] [OLS erflood Expans -Sait Water Di	Drilling] CTB-Lease 6 - Off-Leas sion] [PN isposai] [(SD-Simuit Commingl e Storage) IX-Pressui IPI-Injecti	aneous De ing] [PL([OLM-Ore Mainten: on Pressur [PPR-Posi	C-Pool/Lease Comi ff-Lease Measurer ance Expansion] e Increase] tive Production Re	nent]
[1]		A] Locatio	rion - Check on - Spacing U ☐ NSP	nit - Directi	onal Drilli	ng	FEB 5 1999	
	C [E	B] Commi	ly for [B] or [C ingling - Stora C	ge - Measur		© OLS	OCCUSERVATION OF	was on
	[(on - Disposal - X PMX				Recovery PPR	
[2]	NOTIFIC		QUIRED TO king, Royalty				Does Not Appl wners	у
	[E	3] Doffs	et Operators, I	Leaseholder	s or Surfac	e Owner		
	[(C]	lication is One	Which Red	quires Publ	ished Lega	l Notice	
	[I]		fication and/or U.S. Bureau of Land M					
	[E	E] 🚨 For a	all of the abov	e, Proof of l	Notificatio	n or Public	ation is Attached, a	nd/or,
	[F	r] 🚨 Wai	vers are Attacl	ned				
[3]	INFORM	IATION / DA	ATA SUBMIT	TTED IS C	OMPLET	E - Certific	cation	
Regulary Reg	ations of the val is accurated in accurate the common terms of the	te Oil Conser ate and compl n. <i>I understa</i>	vation Division to the best to	on. Further of my know <i>mission of a</i>	r, I assert to ledge and to lata (inclu	that the atta where appli ding API n	nplied with all app ached application f cable, verify that al numbers, pool code ckage returned with	for administrative l interest (WI, RI s, etc.), pertinen
	N	ote: Statement	must be complete	7	idual with ma		or supervisory capacity	ı.
Print o	r Type Name		Signaturé	<u>ZYTAUC</u>	nce-c	Title		Date

BURLINGTON RESOURCES

SAN JUAN DIVISION

Sent Federal Express February 11, 1999

Mr. Michael Stogner
New Mexico Oil Conservation Division
2040 South Pacheco
Santa Fe, New Mexico 87505

Re:

EPNG Com C #5 (State Lease #B-1131)

1910'FSL, 1380'FWL, Section 16, T-32-N, R-10-W, San Juan County

30-045-29768

Dear Mr. Stogner:

Burlington Resources is applying for administrative approval of an unorthodox gas well location for the Basin Dakota pool.

This application for the referenced location is due to very bad terrain and the presence of scattered archaeology. The referenced location will utilize half of the existing well pad for the EPNG Com C #100 Fruitland Coal well located at 1850'S, 1487'W and will require no new road construction, to minimize surface land disturbance.

Production from the Basin Dakota pool is to be included in 320 acre gas spacing and proration unit for the west half (W/2) in Section 16.

The following attachments are for your review:

- Application for Permit to Drill (submitted as the El Paso Com C #5) and sundry notice name change to EPNG Com C #5.
- Completed C-102 at referenced location.
- Offset operators/owners plat

Sincerely,

- 7.5 minute topographic map showing no new road construction.
- 7.5 minute topographic map outlining standard windows for the Dakota.

We appreciate your earliest consideration of this application.

Three copies of this application are being submitted to Taurus Exploration USA by certified mail with a request that they furnish you with a Waiver of Objection, keep one copy for their files and return one copy to this office. We appreciate your earliest consideration of this application.

Jugary Stad Liced
Peggy Bradfield
Regulatory/Compliance Administrator
Xc: NMOCD - Aztec Office
WAIVER
hereby waives objection to Burlington Resources' application for a
non-standard location for the EPNG Com C #5 as proposed above.
By: Date:

District I

PO Box 1980. Hobbs, NM 88241-1980

District II

District II 811 South First, Artesia, NM 88210

Date: 12-16-98

Phone: 505-326-9700

District III

1000 Rio Brazos Rd., Aztec, NM 87410

District IV

2040 South Pacheco. Santa Fe. NM 87505

State of New Mexico Energy, Minerals & Natural Resources Department

OIL CONSERVATION DIVISION 2040 South Pacheco Santa Fe. NM 87505 Form C-101

Revised October 18, 1994

Revised October 16, 177

Submit to Appropriate District Office

State Lease - 6 Copies Fee Lease - 5 Copies

AMENDED REPORT

APPLICATION FOR PERMIT TO DRILL, RE-ENTER, DEEPEN, PLUGBACK, OR ADD A ZONE 1 Operator Name and Address. ¹ OGRID Number **Burlington Resources** 14538 PO Box 4289, Farmington, NM 87499 3 API Number 30 – 045- 🕢 Well No. Property Code El Paso Com-C. #5 UL or lot no. Township Lot Idn Feet from the North/South line Feet from the East/West line Section County 32N 10W 1910 1380 16 K South West San Juan ⁸ Proposed Bottom Hole Location If Different From Surface Lot Idn Feet from the North/South line UL or lot no. Section Township Feet from the East/West line County 'Proposed Pool 1 10 Proposed Pool 2 Basin Dakota - 71599 " Work Type Code 12 Well Type Code 13 Cable/Rotary 14 Lease Type Code 15 Ground Level Elevation 6760'GR Rotary State 16 Multiple " Proposed Depth 18 Formation " Contractor 20 Spud Date N/A N/A 8250 Dakota ²¹ Proposed Casing and Cement Program **Hole Size** Casing Size Casing weight/foot Setting Depth Sacks of Cement Estimated TOC 9 5/8' 32.3# 188 cu.ft. 12 3/4" 200' Surface 20# 3881' 8 3/4" 021 cu.ft Surface 3781'-8250' 642 cu ft Surface ²² Describe the proposed program. If this application is to DEEPEN or PLUG BACK give the data on the present productive zone and proposed new productive zone. Describe the blowout prevention program, if any. Use additional sheets if necessary. 11" 2000 psi minimum double gate BOP Note: To facilitate higher hydraulic stimulation completion work, no liner hanger will be used. Instead, a long string of 4 ½" casing will be run and cemented with a minimum of 100' of cement overlap between the 4 1/2" x 7" casing strings. After completion of the well, a 4 ½" CIBP will be set above the last fracturing job to cut and pull the 4 ½" casing above the 7" casing shoe. The 4 ½" bridge plug will then be milled and tubing will be run for completion. ²³ I hereby certify that the information given above is true and complete to the best of OIL CONSERVATION DIVISION my knowledge and belief Signature: Approved by Peggy Bradfield (vkh) OIL & GAS INSPECTOR, DIST, 403 Title: Regulatory/Compliance Administrator

State of New Mexico Energy, Minerals and Natural Resources Department Oil Conservation Division

		API # (assigned by OCD)
		30-045-29768
. Type of Well		5. Lease Number
GAS		6. State Oil&Gas Lease
		B-1131
. Name of Operator		7. Lease Name/Unit Name
-		
BURLINGTON	•	6980
ALSO RELS OIL	& GAS COMPANY	EPNG Com C
		/8/. Well No.
3. Address & Phone No. of Opera		#5
PO Box 4289, Farmington, NM	1 8/499 (505) 326-9/00	9 Pool Name or Wildcat Basin Dakota
1. Location of Well, Footage, S	SOC T P M	10. Elevation:
1910' FSL, 1380' FWL, Sec.1		
1910 FSE, 1380 FWE, Sec. 1	.0, 1-32-W, K 10 W, WHIPI,	San Juan Councy, Ni
Type of Submission	Type of Act	
$_{\mathtt{X}}$ Notice of Intent	Abandonment	Change of Plans
		New Construction
Subsequent Report		_ Non-Routine Fracturing
	Casing Repair	
Final Abandonment		Conversion to Injection
The name of the subject w	well, formerly El Paso Co	om C #5, has been changed to
The name of the subject w	oleted Operations	om C #5, has been changed to he name change.
The name of the subject we EPNG Com C #5. The a	vell, formerly El Paso Contrached plat reflects the Attached plat reflects the Regulatory Admin	om C #5, has been changed to he name change. The state of the state o
The name of the subject we EPNG Com C #5. The a	DEPUTY OIL &	om C #5, has been changed to he name change. FED - 1 1959 DIME mistrator January 29, 1999 wkh

Astrict I 20 Box 1980, Hopps NY 88241-1980

District II PO Drawst CO. Artesia. NM 88211-0719

District III 1000 Ric Bhazos Ro Aztec, NM 87410

District I/ PO Box 2008. Santa Fe. NM 87504-2088

State of New Mexico Energy, Minerals & Natural Resources Department

OIL CONSERVATION DIVISION PO Eax 2088 Santa Fe. NM 87504-2088

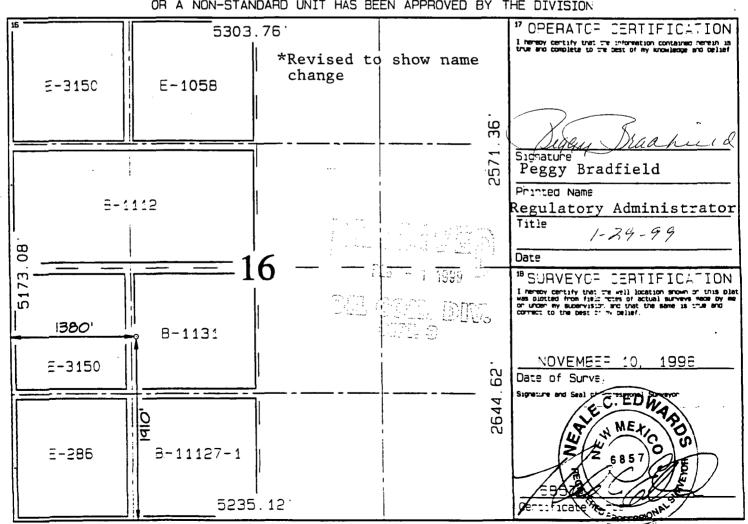
Form C-102
Felised February 21 1994
Instructions on back
Submit to Addressiate District Office
State Lease - 4 Copies
Fee Lease - 3 Copies

! :MENDED FEPORT

WELL LOCATION AND ACREAGE DEDICATION PLAT

'Pool Code	ie	
71599	Basin Dakota	
°Pro	penty Name	Well Number
II. EF	NG COM C	5 ·
* Ope	rator Name	*Elevation
BURLINGTON RESOUP	RCES OIL & GAS COMPANY	6760
¹⁰ Surfa	ce Location	
Range Lot Idn Feet from	the North/South line Feet from the	East west line County
10W 1910) SOUTH 1380	MEST SAN JUAN
ottom Hole Location	n If Different From Sur	face
Range Lot Idn Feet from	the North/South line Feet from the	East mest line Lounty
1311 14 Consolidation Code 15 Order (NO	
	71599 Pro EF Ope BURLINGTON RESOUF 10 Surfa Range Lot Ion Feet from 10W 1910 Ottom Hole Location Range Lot Ion Feet from	71599 Basin Dakota *Property Name EPNG COM C *Operator Name BURLINGTON RESOURCES OIL & GAS COMPANY 10 Surface Location Range Lot Ion Feet from the North/South line Feet from the 1910 SOUTH 1380 Ottom Hole Location If Different From Surface Lot Ion Feet from the North/South line Feet from the Range Lot Ion Feet from the North/South line Feet from the

OR A NON-STANDARD UNIT HAS BEEN APPROVED BY THE DIVISION

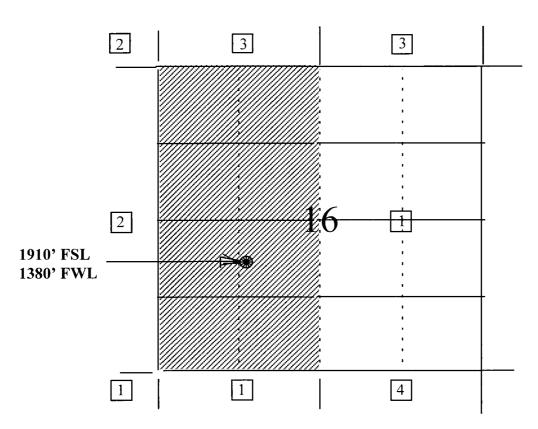


BURLINGTON RESOURCES OIL AND GAS COMPANY

EPNG Com C #5 OFFSET OPERATOR \ OWNER PLAT Nonstandard Location

Dakota Formation Well

Township 32 North, Range 10 West



- 1) Burlington Resources
- 2) Phillips Petroleum Company Attn: Mr. Scott Prather 5525 Hwy. 64, NBU 3004 Farmington, NM 87401
- 3) T. H. McElvain Oil & Gas Company P.O. Box 2148 Santa Fe, NM 87504-2148
- 4) Amoco Production Company San Juan Operation Center 200 Amoco Court Farmington, NM 87401

Re:

EPNG Com C #5 (State Lease #B-1131)

1910'FSL, 1380'FWL, Section 16, T-32-N, R-10-W, San Juan County

30-045-29768

I hereby certify that the following offset operators/owners have been mailed notification of our application for non-standard location to drill the referenced well.

Phillips Petroleum Company Att: Scott Prather 5525 Highway 64, NBU 3004 Farmington, NM 87401

T.H.McElvain Oil & Gas PO Box 2148 Santa Fe, NM 87504

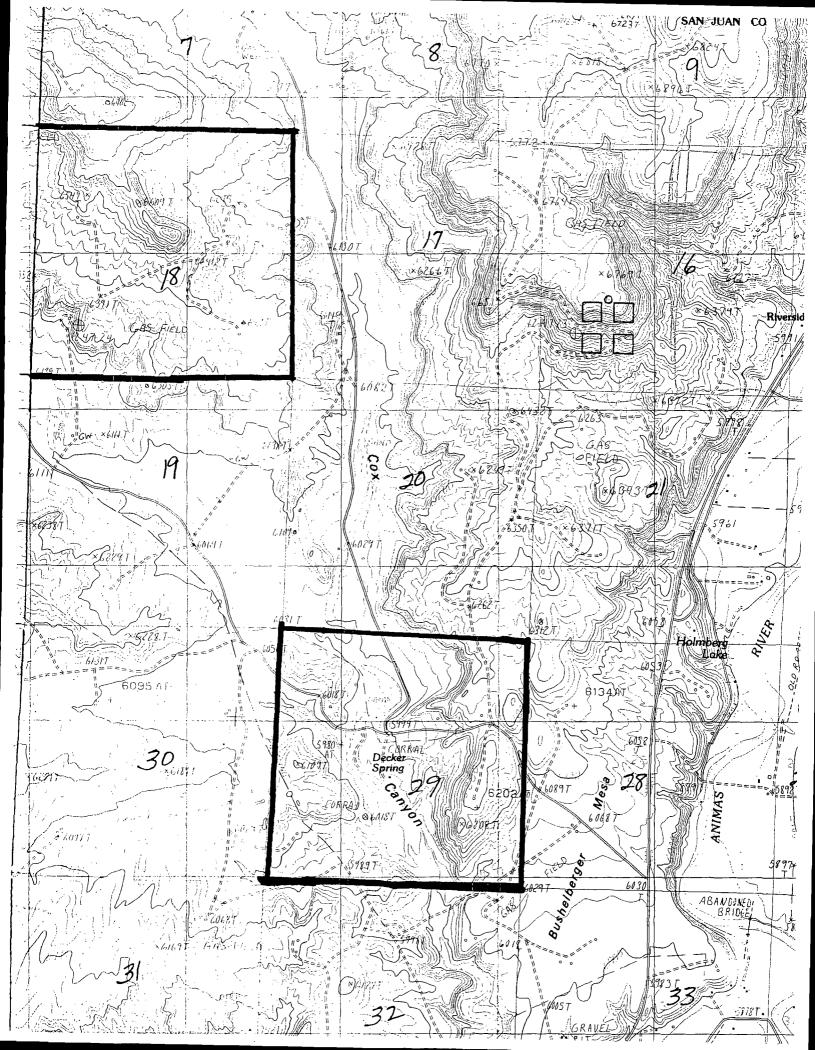
Amoco Production San Juan Operations Center 200 Amoco Court Farmington, NM 87401

Peggy Bradfield

Regulatory/Compliance Administrator

Burlington Resources

BURLINGTON RESOURCES OIL & GAS COMPANY EL PASO COM C #5 1910' FSL & 1380' FWL, SECTION 16, T32N, RIOW, N.M.P.M. SAN JUAN COUNTY, NEW MEXICO APD MAP #I NO NEW CONSTRUCTION NE/SW SECTION 16, T32N, RIOW. 6082 (1529 a) EXISTING 011GW- ×6161.7 R.O.W. \$6069 T Holmberg Lake Decker Spring (TENTO Ø 6018T = \$ 6097. (5983T) ABANDUNED BRIDGE



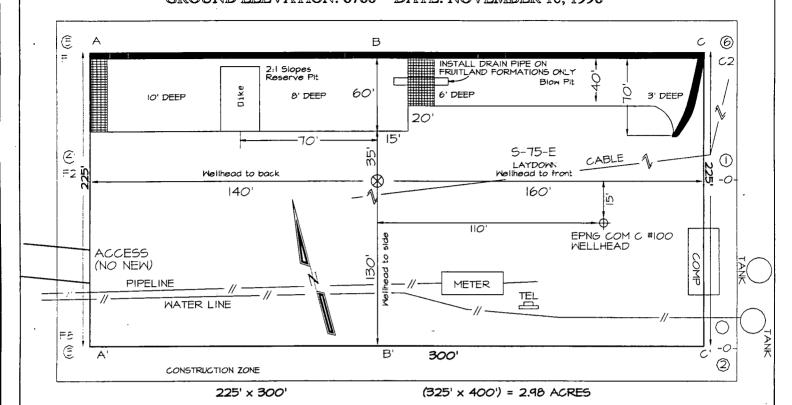
PLAT #1

BURLINGTON RESOURCES OIL & GAS COMPANY

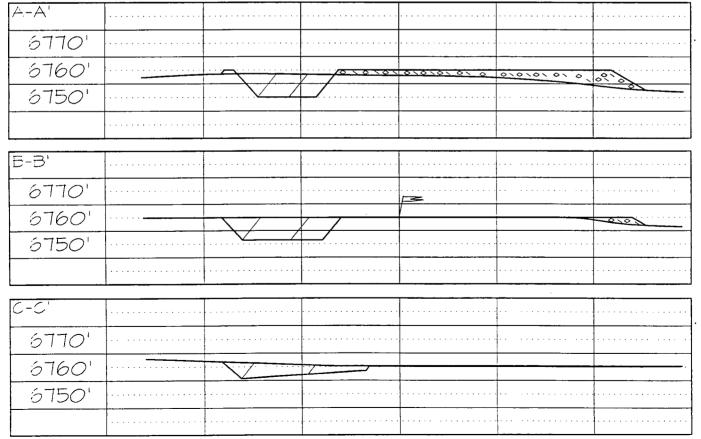
EL PASO COM C #5, 1910' FSL & 1380' FWL

SECTION 16, T32N, R10W, NMPM, SAN JUAN COUNTY, NEW MEXICO

GROUND ELEVATION: 6760' DATE: NOVEMBER 1C, 1998



Reserve Pit Dike: to be 8' above Deep side (overflow - 3' wide and 1' above shallow side). Blow Pit: overflow pipe halfway between top and bottom and to extend over plastic liner and into blow pit.



Note: Sintractor should call One—Call for location of any marked or unmarked buried pipelines or cables on well pad and/or access road at least two (2) working days prior to construction

BURLINGTON RESOURCES

SAN JUAN DIVISION



Sent Federal Express February 11, 1999

Mr. Michael Stogner New Mexico Oil Conservation Division 2040 South Pacheco Santa Fe, New Mexico 87505

Re:

EPNG Com C #5 (State Lease #B-1131)

1910'FSL, 1380'FWL, Section 16, T-32-N, R-10-W, San Juan County

30-045-29768

Dear Mr. Stogner:

Burlington Resources is applying for administrative approval of an unorthodox gas well location for the Basin Dakota pool.

This application for the referenced location is due to very bad terrain and the presence of scattered archaeology. The referenced location will utilize half of the existing well pad for the EPNG Com C #100 Fruitland Coal well located at 1850'S, 1487'W and will require no new road construction, to minimize surface land disturbance.

Production from the Basin Dakota pool is to be included in 320 acre gas spacing and proration unit for the west half (W/2) in Section 16.

The following attachments are for your review:

- Application for Permit to Drill (submitted as the El Paso Com C #5) and sundry notice name change to EPNG Com C #5.
- Completed C-102 at referenced location.
- Offset operators/owners plat
- 7.5 minute topographic map showing no new road construction.
- 7.5 minute topographic map outlining standard windows for the Dakota.

We appreciate your earliest consideration of this application.

Three copies of this application are being submitted to Taurus Exploration USA by certified mail with a request that they furnish you with a Waiver of Objection, keep one copy for their files and return one copy to this office. We appreciate your earliest consideration of this application.

Sincerely,

Stad Lace (

Peggy Bradfield

Regulatory/Compliance Administrator

Xc: NMOCD - Aztec Office

PHILLIPS PETROLEUM COMPANY

WAIVER

hereby waives objection to Burlington Resources' application for a non-standard location for the EPNG Com C #5 as proposed above.

By Date: 2 //. 66

District I

PO Box 1980, Hobbs, NM 88241-1980

District II

811 South First, Artesia. NM 88210

District III

1000 Rio Brazos Rd., Aztec, NM 87410

District IV

2040 South Pacheco, Santa Fe, NM 87505

State of New Mexico

Energy, Minerals & Natural Resources Department

OIL CONSERVATION DIVISION

2040 South Pacheco Santa Fe. NM 87505 Form C-101

Revised October 18, 1994

Instructions on back

Submit to Appropriate District Office State Lease - 6 Copies

AMENDED REPORT

Fee Lease - 5 Copies

APPLIC	ATION	I FOR	PERMIT	TO DRI	LL, RE-EN	TER. DEE	PEN	N, PLUGBA	CK, C	R ADE) A ZONE
			1	Operator Nar	me and Address.			5/14/19/17	~	_	RID Number
Burlingto	n Resou	ırces				U	11			14538	
PO Box 4289, F	armington, i	NM 8749	9					######################################			Pl Number
						<u> </u>	·		· 6 //	-30 - 04	45-27/
Prope	erty Code		El Paso C	om C	, b	roperty Name		SULLING [0)/11/17	#	* Well No.
2711	7)		Li i aso C		7			ENGRY D	- 1. LVC.		
	I		: T2		⁷ Surface	1	Т				
UL or lot no. K	Section 16	Townsh	nip Range 2N 10W	Lot idn	Feet from the 1910'			Feet from the East/W 1380'		st line West	County San Juan
	10	<u> </u>					uth			west	Sali Juai
· · · · · · · · · · · · · · · · · · ·								t From Surfa			T
UL or lot no.	Section	Townsh	ip Range	Lot Idn	Feet from the	North/South fir	ne	Feet from the	East/We 	st line	County
		, D-	oposed Pool I					I ⁰ Decree	ed Pool 2		<u> </u>
Basin Dak	ota - 71		oposea rooi i					rropos	eu rooi 2		
Dubin Buk					1			 			
" Work T	ype Code	T	12 Well Type	Code	13 Cable/Rotary			14 Lease Type Cod	le	15 Ground Level Elevation	
N		į	G		Rot	ary		State		6760'GR	
" M	ultiple		17 Propos	-	" F	ormation	Ţ	" Contracto	r	20 Spud Date	
			825		Dakota			N/A			N/A
Hole Siz							nd Cement Program Setting Depth Sacks of Cemen			t Estimated TOC	
12 3/4"	26	9 5/8	Casing Size	Casing weight/foot		Setting Depth 200'		188 cu.ft.		Surface	
8 3/4"		7"		20#		3881'		1021 cu.ft.		Surface	
6 1/4"		4 1 /2				3781'-8250'		642 cu ft		Surface	
²² Describe the p Describe the blo						ive the data on th	e prese	ent productive zone	and propo	sed new pro	ductive zone.
 11" 2000 ps	i minimu	m doub	nle gate ROF	1							
11 2000 ps	1 111 <i>1</i> 1111111111111111111111111111111	iii dodt	oic gate DOI								
								will be used.			
								en the $4 \frac{1}{2}$ x and pull the 4			
					d tubing will b				72 cas	ing abov	e the / casing
		5- F5									
				14							
" I hereby certify my knowledge ar		rmation gi	above is true	and complete	to the best of	OI	L _C C	ONSERVA [*]	TION	DIVISI	ON
Signature:	b <i>akan</i>	~ 5	raah	1111	(A	pproved by:	11	ino B	تدر	/	
Printed name:	Peggy Bradfi	ield (vkh)	une is	<u> </u>	Ti	tle:	LA CI	L & GAS INSPI	ECTOR I	DIST ARE	
Title: Regulator	y/Complianc	e Adminis	strator		A	pproval Date: VA					N 5 2000
Date: 12-16-98				505-326-9700	C	Approval Date: VAIV 1999 Expiration Date: JAN 5 2000					
					- 11	Attached \Box					

State of New Mexico Energy, Minerals and Natural Resources Department Oil Conservation Division

	Sundry Notices and Re	ports on Wells	
1 m of Well	-		# (assigned by OCD) 30-045-29768
1. Type of Well GAS		5.	Lease Number
		6.	
2. Name of Operator		7,	B-1131 Lease Name/Unit Name
BURLINGTON			6980
RESOURCES OIL & G	AS COMPANY		EPNG Com C
2 Address & Phone No. of Operation		8.	
3. Address & Phone No. of Operator PO Box 4289, Farmington, NM 8		9.	#5 Pool Name or Wildcat
			Basin Dakota
4. Location of Well, Footage, Sec. 1910' FSL, 1380' FWL, Sec.16,			Elevation:
Type of Submission	Type of Act		
X Notice of Intent _	Abandonment Recompletion	_ Change of Pl _ New Construc	
Subsequent Report	Plugging Back	Non-Routine	Fracturing
	Casing Repair	_ Water Shut o	
Final Abandonment	Altering Casing X_ Other - Well Name		o Injection
The name of the subject well EPNG Com C #5. The atta	_		1 1900
(This space for State Use)		istratorJanu	vkh
Approved by	Title	J	Date FIN 1 G

/strict I 20 Box 1980. Hopps \\ 88241-1980

District II PO Dnawer II. Artesia. NM 88211-0719

District III 1000 Ric Bhazos Fo Aztec, NM 87410

Oistrict 1: PO Box 2008. Santa Fe. NM 87504-2088

State of New Mexico Energy, Manerals & Natural Resources Department

OIL CONSERVATION DIVISION PO Ecx 2088 Santa Fe. NM 87504-2088

Fort C-10 Falised February 21, 199 Instructions on Dac

Tioniate District Offic State Lease - 4 Copie Fee Lease - 3 Copie Submit to Acc

-MENDED FEPOR?

				WELL	LOCAT]	DNA NO	AC	CREAGE DEDI	CAT	ION PL	AT		
,,	API Nuto	5.			'Pool Cod	e i				,bcol Name			
30-045-				7	1599			Basin	Da	kota			
Procenty	Cccs	i	- /	1.		*Proper					* Wi	Well Number	
		i				EPN	G	COM C				5 .	
'OG=ID	No.	į				*Operat					• (levation	
14538		!		BURLI	NGTON	RESOURCE	ES	OIL & GAS	CO	MPANY		67 6 0	
						¹⁰ Surface	÷	Location					
UL or lot ro.	Sect;::-	:	Township	Pange	Lat Ion	Feet from the	į	North/South line	řet	t from the	East Mest line	Launty	
К	16		32N	10W		1910		SOUTH	:	1380	WEST	SAN JUA	
			11 [Bottom	Hole L	ocation	Ιf	f Different	Fro	om Surf	ace	<u> </u>	
UL on let no.	Section		Counsoid	Range	Lot Ion	Feet from the		North/South line	Fee	et from the	East mest line	Launty	
W/320		: : :	Jount on In	nfill 14 Cons	olidation Code	¹⁵ Order No			l				
NO AO	VABLE	ΛΊl	L BE OR A	ASSIGNED NON-ST	D TO TH	IS COMPLE UNIT HAS	TIO BE	ON UNTIL ALL	INTI BY	ERESTS H THE DIVI	AVE EEEN CO	NSOLIZATED	
E-31	.50		E-	530 1058	11	levised hange	tc	show name			ATCE CERT		

Maahu. Signature 2571 Peggy Bradfield Printed Name 8-1112 Regulatory Administrato Title 1-29-99 08 Date **SURVEYC= CERTIFICATION I hereby centify that the well location shown or this oless observed from fixed rots of actual surveys necessly on under my supervision, and that the same is thus and connect to the best or my belief. 51 1380' B-1131 NOVEMBER 10. 1995 E-3150 62 Date of Surve 2644. 9 E-286 8-11127-1

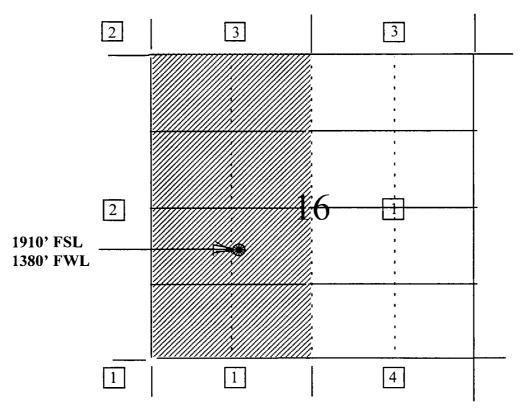
5235.12

BURLINGTON RESOURCES OIL AND GAS COMPANY

EPNG Com C #5 OFFSET OPERATOR \ OWNER PLAT Nonstandard Location

Dakota Formation Well

Township 32 North, Range 10 West



- 1) Burlington Resources
- 2) Phillips Petroleum Company Attn: Mr. Scott Prather5525 Hwy. 64, NBU 3004 Farmington, NM 87401
- 3) T. H. McElvain Oil & Gas Company P.O. Box 2148 Santa Fe, NM 87504-2148
- 4) Amoco Production Company San Juan Operation Center 200 Amoco Court Farmington, NM 87401

Re:

EPNG Com C #5 (State Lease #B-1131) 1910'FSL, 1380'FWL, Section 16, T-32-N, R-10-W, San Juan County 30-045-29768

I hereby certify that the following offset operators/owners have been mailed notification of our application for non-standard location to drill the referenced well.

Phillips Petroleum Company Att: Scott Prather 5525 Highway 64, NBU 3004 Farmington, NM 87401

T.H.McElvain Oil & Gas PO Box 2148 Santa Fe, NM 87504

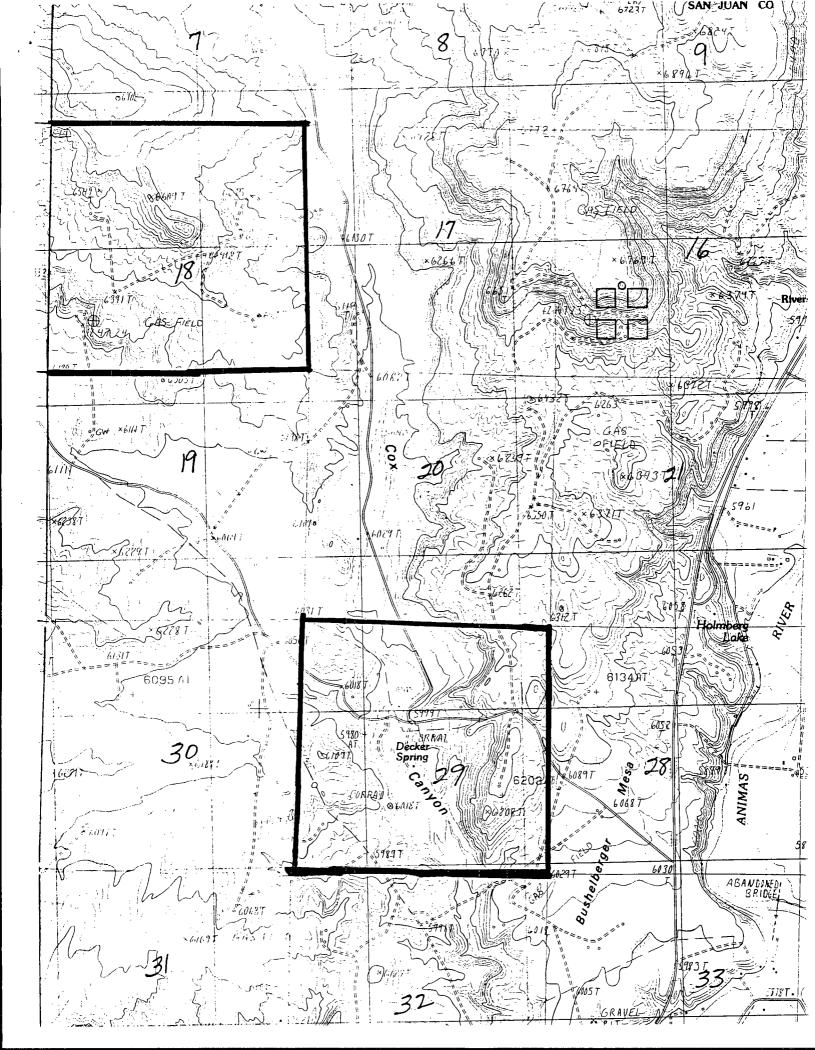
Amoco Production San Juan Operations Center 200 Amoco Court Farmington, NM 87401

Peggy Bradfield

Regulatory/Compliance Administrator

Burlington Resources

BURLINGTON RESOURCES OIL & GAS COMPANY EL PASO COM C #5 1910' FSL & 1380' FWL, SECTION 16, T32N, RIOW, N.M.P.M. SAN JUAN COUNTY, NEW MEXICO APD MAP #I NO NEW CONSTRUCTION NE/SW SECTION 16, T32N, RIOW. EXISTING R.O.W. \$6069 T Holmberg Lake 6134 Deco EOFFE) ABANDUNEDI BRIDGE



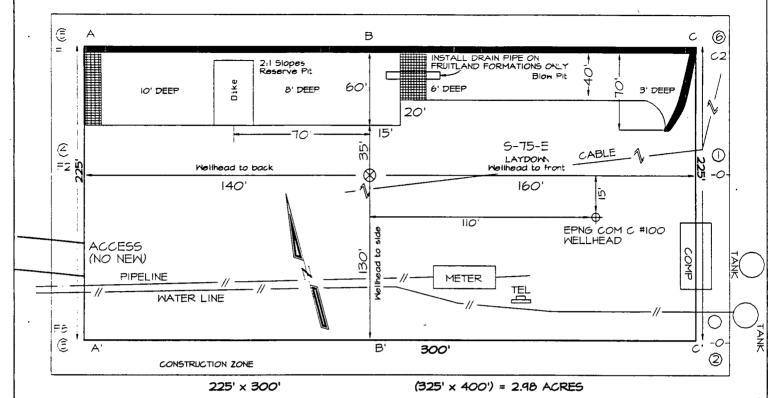
PLAT #1

BURLINGTON RESOURCES OIL & GAS COMPANY

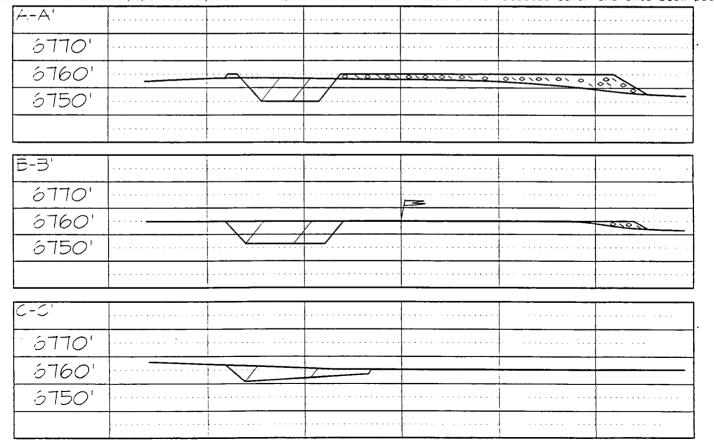
EL PASO COM C #5, 1910' FSL & 1380' FWL

SECTION 16, T32N, R10W, NMPM, SAN JUAN COUNTY, NEW MEXICO

GROUND ELEVATION: 6760' DATE: NOVEMBER 1C, 1998



Reserve Pit Dike: to be 8° above Deep side (overflow - 3° wide and 1° above shallow side). Blow Pit: overflow pipe halfway between top and bottom and to extend over plastic liner and into blow pit.



Note: Ithtractor should call One-Call for location of any marked or unmarked buried pipelines or cables on well bad and/or access road at least two (2) working days prior to construction

BURLINGTON RESOURCES

SAN JUAN DIVISION

MAR - 8 1999

Sent Federal Express February 11, 1999

Mr. Michael Stogner New Mexico Oil Conservation Division 2040 South Pacheco Santa Fe, New Mexico 87505

Re:

EPNG Com C #5 (State Lease #B-1131)

1910'FSL, 1380'FWL, Section 16, T-32-N, R-10-W, San Juan County

30-045-29768

Dear Mr. Stogner:

Burlington Resources is applying for administrative approval of an unorthodox gas well location for the Basin Dakota pool.

This application for the referenced location is due to very bad terrain and the presence of scattered archaeology. The referenced location will utilize half of the existing well pad for the EPNG Com C #100 Fruitland Coal well located at 1850'S, 1487'W and will require no new road construction, to minimize surface land disturbance.

Production from the Basin Dakota pool is to be included in 320 acre gas spacing and proration unit for the west half (W/2) in Section 16.

The following attachments are for your review:

- Application for Permit to Drill (submitted as the El Paso Com C #5) and sundry notice name change to EPNG Com C #5.
- Completed C-102 at referenced location.
- Offset operators/owners plat
- 7.5 minute topographic map showing no new road construction.
- 7.5 minute topographic map outlining standard windows for the Dakota.

We appreciate your earliest consideration of this application.

Three copies of this application are being submitted to Taurus Exploration USA by certified mail with a request that they furnish you with a Waiver of Objection, keep one copy for their files and return one copy to this office. We appreciate your earliest consideration of this application.

Sincerely,

Jan Man Man Color

Peggy Bradfield

Regulatory/Compliance Administrator

Xc: NMOCD - Aztec Office

THINE EVAIN OIL & GAS Limited Partner WAIVER

hereby waives objection to Burlington Resources' application for a non-standard location for the EPNG Com C #5 as proposed above.

By: Date: 3-1-99

District I

PO Box 1980, Hobbs, NM 88241-1980

District II

811 South First, Artesia, NM 88210

District III

1000 Rio Brazos Rd., Aztec, NM 87410

District IV

2040 South Pacheco, Santa Fe, NM 87505

State of New Mexico Energy, Minerals & Natural Resources Department

OIL CONSERVATION DIVISION 2040 South Pacheco

Santa Fe, NM 87505

Form C-101

Revised October 18, 1994

instructions on back

Submit to Appropriate District Office

State Lease - 6 Copies
Fee Lease - 5 Copies

AMENDED REPORT

APPLIC	ATION	FOI	R PE	ERMIT	TO DRI	LL, RE-EN	TER. DEEPI	EN, PL	UGBA	CK, C	OR AD	D A ZONE	
	Operator Name and Address.											GRID Number	
Burlington	n Resou	irces					<i>រី</i> រូប				14538		
PO Box 4289, Fa	armington, l	NM 874	99					$p_{\mathcal{I}_{\mathcal{L}}^{\mathcal{L}}}$	2: 4			API Number	
							(A)D		10	C 7	-30 – 0	45-2976	
Property Code Property Name Property Name Property Name) [][[]		* Well No. #5		
2411	7)			Paso C	Om C					~1.7 LVC	1	#3	
⁷ Surface Location													
UL or lot no.	Section 16	Towns	hip 2N	Range 10W	Lot Idn	Feet from the 1910'			om the 1380'	East/West line		County	
K	10						Sout	_1			Wes	San Juan	
		1					cation If Different From Surface					1	
UL or lot no.	Section	Towns	hip	Range	Lot Idn	Feet from the	North/South line	Feet fr	om the	East/W	est line	County	
								J	1º Propos	15.13			
Basin Dak	ota - 71		ropose	d Pool 1		ļ			Propos	ea Pool 2			
Dasin Dak		377									···		
" Work T	ype Code	T	12	Well Type	Code	13 Cable/	Rotary	" Leas	" Lease Type Code		15 Ground Level Elevation		
N			G			Rots	ту		State			6760'GR	
" M	ultiple		17 Proposed			10 Fo	rmation	13 Contracto		г	20 Spud Date		
L				825		Dakota			N/A N/A				
Hole Siz			Casino			g weight/foot	and Cement Program Setting Depth Sacks			s of Cement		Estimated TOC	
12 3/4"		Casing Size 9 5/8"		22.24		200'		188 cu.ft.		Surface			
8 3/4"		7"	20#			3881'		1021 cu.ft.		Surface			
6 1/4"		41/	/2" 10.5#			3781'-8250'	'-8250' 642 ci		u ft Surf		face		
22 Describe the pr Describe the blow							ive the data on the pr	esent prod	uctive zone	and prop	osed new p	roductive zone.	
	•	·	_	-									
11" 2000 psi	ı mınımu	m aou	ibie 8	gate BOP	•								
Note: To fa	cilitate hi	igher l	ıydra	ulic stim	ulation co	mpletion work	c, no liner hang	er will b	e used.	instead	l, a long	string of 4 ½"	
							ent overlap bet						
									oull the 4	1/2" ca	sing abov	ve the 7" casing	
snoe. The 4	½" briag	ge piu	g Will	i then be	milled an	a tubing Will b	e run for comp	letion.					
23 I hereby certify		mation	givon a	bove is true	and complete	to the best of	OIL CONSERVATION DIVISION						
my knowledge an	la contrar	•	TI.	2 N 1		(A	Approved by:						
Printed name:	Peggy Bradfi	eld (vkh		Mhs	ull	Tit	le: TD:1179	00 00	AS INCO	us	1-		
			_				Approval Date: VAIV 1999 Expiration Date: 1/4N 5 2000						
Title: Regulator		c Aumin	istrator		06 226 0202		proval Date: VAIV	1/2-	1779		_,	4N 5 2000	
Date: 12-16-98				Phone: 5	605-326-9700	11	nditions of Approval : ttached □	MO	rp c	- 10	7 46	KN36	
<u> </u>													

State of New Mexico Energy, Minerals and Natural Resources Department Oil Conservation Division

L. Type of Well	API # (assigned by OCD) 30-045-29768 5. Lease Number
GAS	J. Deane Number
	6. State Oil&Gas Lease
	B-1131
2. Name of Operator	7. Lease Name/Unit Name
BURLINGTON	6980
RESOURCES OIL & GAS COMPANY	EPNG Com C
National Association of Community	8. Well No.
. Address & Phone No. of Operator PO Box 4289, Farmington, NM 87499 (505) 326-9700	#5 9. Pool Name or Wildcat
FO BOX 4289, Farmingcon, MM 87499 (303) 320 9700	Basin Dakota
Location of Well, Footage, Sec., T, R, M	10. Elevation:
1910' FSL, 1380' FWL, Sec.16, T-32-N, R-10-W, NMPM, San J	uan County, NM
Type of Submission Type of Action	
	ge of Plans
	Construction Routine Fracturing
	r Shut off
Final Abandonment Altering Casing Conv	
X Other - Well Name Change	
The name of the subject well, formerly El Paso Com C #5 EPNG Com C #5. The attached plat reflects the name	
	TEC - 1 1000 E

istrict State of New Mexico Form C-10 Felised February 21, 199 20 Box 1980, Hopps, 14 88241-1980 Energy, Minerals & Natural Resources Department Instructions on Dac Tonists District Offic State Lease - 4 Copie Fee Lease - 3 Copie District II PO Drawer ID. Antesia. NM 68211-0719 Submit to Acc OIL CONSERVATION DIVISION PO Edx 2088 District III 1000 Ric Brazos Ro Aztec. NM 87410 Santa Fe. NM 87504-2088 -MENDED REPORT District I/ PO Box 2008. Santa Fe. NM 87504-2088 WELL LOCATION AND ACREAGE DEDICATION PLAT 'Pool Code 'API Nutcen 30-045-71599 Basin Dakota Prosenty Code Property Name Well Number DEPNG COM C 5 'OGFID No. *Operator Name Elevation BURLINGTON RESOURCES OIL & GAS COMPANY 6760 14538 ¹⁰ Surface Location UL or lot fo Feet from the North/South line Feet from the East mest line 15 **32N** 10W 1910 SOUTH 1380 MEST IAUL JAZ ¹¹Bottom Hole Location If Different From Surface North/South line Feet from the Section East west line وعامدت Dedicate: Ares "Joint or Infill | "Consolidation Code W/320NO ALLOWABLE WILL BE ASSIGNED TO THIS COMPLETION UNTIL ALL INTERESTS HAVE BEEN CONSOLICATED OR A NON-STANDARD UNIT HAS BEEN APPROVED BY THE DIVISION " OPERATC= CERTIFICATION 5303.76 I hereby centify that the information contained herein is thus and complete to the best of my knowledge and belie: *Revised to show name change E-3150 E-1058 36 aahull 2571 Signature Peggy Bradfield Printed Name B-1112 Regulatory Administrato Title 1-24-99 Date **SURVEYC= CERTIFICATION I hereby centify that the well location shown on this p was plotted from field notes of actual surveys made by on under My subervision, and that the same is thus and connect to the best or to belief. ್ಲಾಗ ಒಟ್ಟರ 1380' B - 1131NOVEMBER 10. 1995 E-3150 Date of Surve. 2644 Ō E-286 B-11127-1

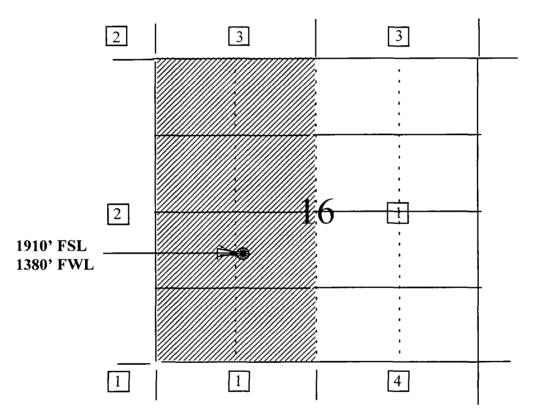
5235.12

BURLINGTON RESOURCES OIL AND GAS COMPANY

EPNG Com C #5 OFFSET OPERATOR \ OWNER PLAT Nonstandard Location

Dakota Formation Well

Township 32 North, Range 10 West



- 1) Burlington Resources
- 2) Phillips Petroleum Company Attn: Mr. Scott Prather5525 Hwy. 64, NBU 3004 Farmington, NM 87401
- 3) T. H. McElvain Oil & Gas Company P.O. Box 2148 Santa Fe, NM 87504-2148
- 4) Amoco Production Company San Juan Operation Center 200 Amoco Court Farmington, NM 87401

Re:

EPNG Com C #5 (State Lease #B-1131) 1910'FSL, 1380'FWL, Section 16, T-32-N, R-10-W, San Juan County 30-045-29768

I hereby certify that the following offset operators/owners have been mailed notification of our application for non-standard location to drill the referenced well.

Phillips Petroleum Company Att: Scott Prather 5525 Highway 64, NBU 3004 Farmington, NM 87401

T.H.McElvain Oil & Gas PO Box 2148 Santa Fe, NM 87504

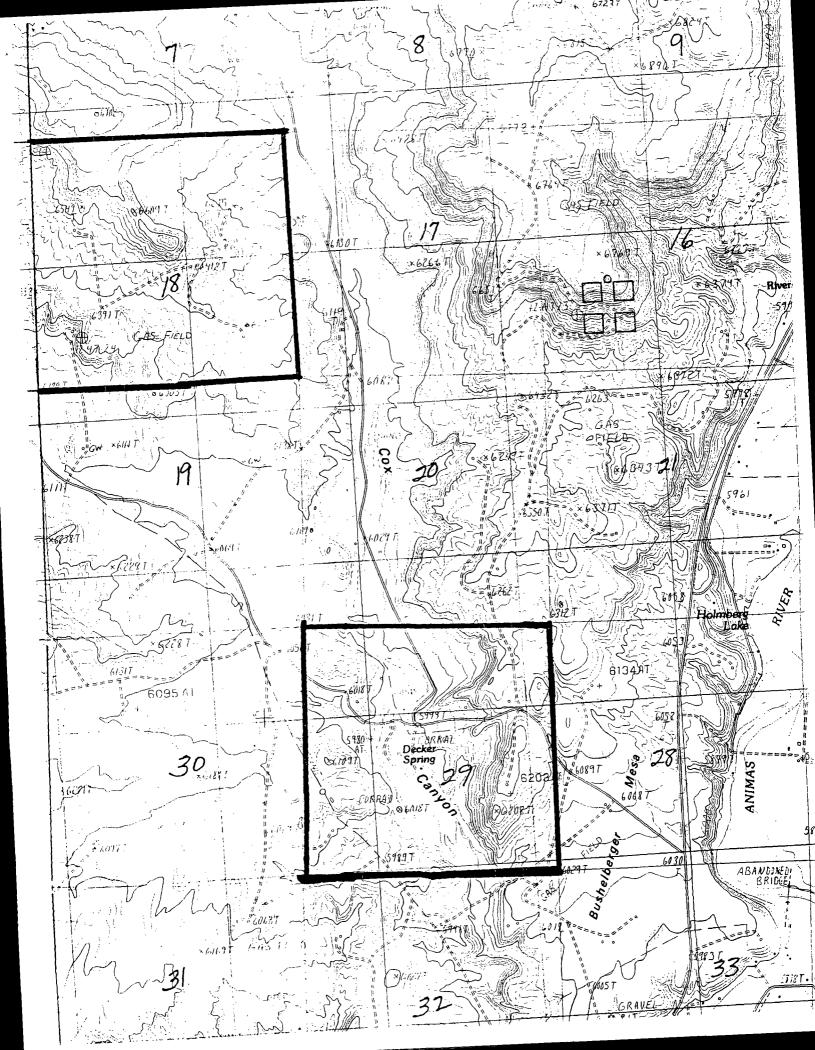
Amoco Production San Juan Operations Center 200 Amoco Court Farmington, NM 87401

Peggy Bradfield

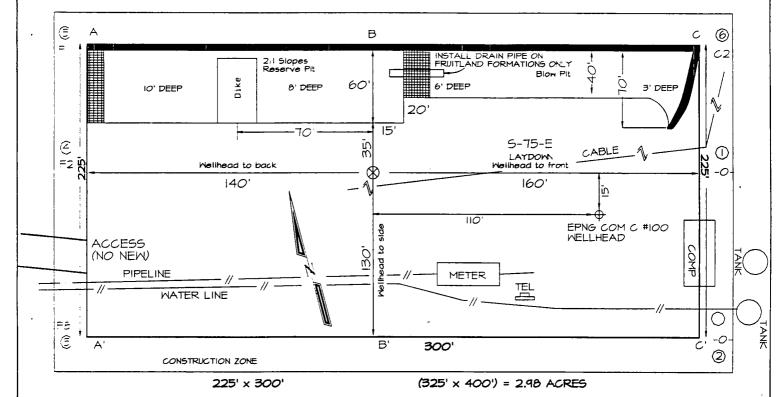
Regulatory/Compliance Administrator

Burlington Resources

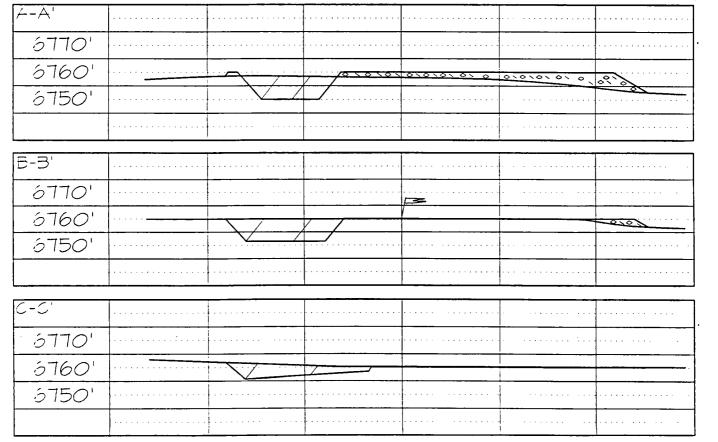
BURLINGTON RESOURCES OIL & GAS COMPANY EL PASO COM C #5 1910' FSL & 1380' FWL, SECTION 16, T32N, RIOW, N.M.P.M. SAN JUAN COUNTY, NEW MEXICO APD MAP #I NO NEW CONSTRUCTION NE/SW SECTION 16, T32N, RIOW. W61307 EXISTING oli GW- x 5/6/ R.O.W 6069T .6031 T Holmberg Decas क्रिक्टि 5,860181 == == [C?; (5923T-ABANDUNEDI BRIDGE 5383 T



PLAT #1 BURLINGTON RESOURCES OIL & GAS COMPANY EL PASO COM C #5, 1910' FSL & 1380' FWL SECTION 16, T32N, R10W, NMPM, SAN JUAN COUNTY, NEW MEXICO GROUND ELEVATION: 6760' DATE: NOVEMBER 1C, 1998



Reserve Pit Dike: to be 8° above Deep side (overflow - 3° wide and 1° above shallow side). Blow Pit: overflow pipe halfway between top and bottom and to extend over plastic liner and into blow pit.



Note: Ithtractor should call One—Call for location of any marked or unmarked burged pipelines or cables on well bad and/or access road at least two (2) working days prior to construction

CMD: ONGARD 02/17/99 14:11:42

OG6C101 C101-APPLICATION FOR PERMIT TO DRILL OGOMES -TPKE

OGRID Idn : 14538 API Well No: 30 45 29768 APD Status(A/C/P): A

Opr Name, Addr: BURLINGTON RESOURCES OIL & GAS C Aprvl/Cncl Date : 01-05-1999

801 CHERRY ST

FT WORTH, TX 76102

Prop Idn: 6980 EPNG COM C Well No: 5

U/L Sec Township Range Lot Idn North/South East/West

--- --- ----- ----- ------

Surface Locn: K 16 32N 10W FTG 1910 F S FTG 1380 F W

OCD U/L : K API County : 45

Work typ (N/E/D/P/A) : N Well typ (O/G/M/I/S/W/C) : G Cable/Rotary (C/R) : F

Lease typ(F/S/P/N/J/U/I): S Ground Level Elevation: 6260

State Lease No: Multiple Comp (Y/N) : N

Prpsd Depth : 8250 Prpsd Frmtn : BASIN DAKOTA

E0009: Enter data to modify record

PF01 HELP PF02 PF03 EXIT PF04 GoTo PF05 PF06 CONFIRM

PF07 PF08 PF09 PRINT PF10 C102 PF11 HISTORY PF12

Date: 2/17/99 Time: 02:14:23 PM

Page: 1 Document Name: untitled

CMD :

ONGARD

02/17/99 14:10:07

OG5SECT

INQUIRE LAND BY SECTION

OGOMES -TPKE

PAGE NO: 1

Sec : 16 Twp : 32N Rng : 10W Section Type : NORMAL

D	C	В	A .
40.00	40.00	40.00	40.00
CS	CS	CS	CS
E03150 0011 12/59	E01058 0002 10/56	E03150 0011 12/59	E03150 0011 12/5
EL PASO PRODUCTIO	EL PASO PRODUCTIO	EL PASO PRODUCTIO	EL PASO PRODUCT:
С	C	C	C
A	 	 	
	 F	G	H
40.00	40.00	40.00	40.00
CS	CS	CS	CS
B11127 0003 03/54	B11127 0003 03/54	E03150 0011 12/59	E01058 0002 10/5
MERIDIAN OIL PROD	MERIDIAN OIL PROD	EL PASO PRODUCTIO	EL PASO PRODUCT
С	C	C	C
		A A	
	l	l	
PF01 HELP PF02	PF03 EXIT PI	F04 GoTo PF05	PF06
PF07 BKWD PF08 FW	D PF09 PRINT PR	F10 SDIV PF11	PF12

Date: 2/17/99 Time: 02:12:50 PM

Page: 1 Document Name: untitled

CMD : OG5SECT

ONGARD

INQUIRE LAND BY SECTION

02/17/99 14:10:14 OGOMES -TPKH

PAGE NO: 2

Sec : 16 Twp : 32N Rng : 10W Section Type : NORMAL

L	K	J	
40.00	40.00	40.00	40,00
CS	CS	CS	CS
•	B11318 0041 06/54	•	•
EL PASO PRODUCTIO	EL PASO PRODUCTIO	<u>:</u>	<u>:</u>
C	l C	C	C
	A A	-	- -
	 N	0	P
40.00	40.00	40.00	40.00
CS	CS	CS	CS
E00286 0040 04/55	B11127 0003 03/54	E00286 0039 04/55	E03150 0011 12/5
EL PASO PRODUCTIO	MERIDIAN OIL PROD	EL PASO PRODUCTIO	EL PASO PRODUCTI
С	C	C	C
	A	A	
F01 HELP PF02	PF03 EXIT PI	F04 GoTo PF05	PF06
F07 BKWD PF08 FW	D PF09 PRINT PI	F10 SDIV PF11	PF12

Date: 2/17/99 Time: 02:12:54 PM