District I	NM 88240 RECEIV	State of	New Mexico
District II	NM 88240 WEGEIV	Energy Minerals	and Natural Resources
1301 W Grand Avenue Ar	tesia NM 88210		

Form C-141 Revised October 10, 2003

-

1020 11, 1101101 21, 110000, 11110		8月77日11月1日日
District II		
1301 W. Grand Avenue, Artesia, I	NM 88210	
District III	APR	17 2000
1301 W. Grand Avenue, Artesia, 1 District III 1000 R10 Brazos Road, Aztec, NM	4 87410	·/ 2003
D' (IV	T & cates car	

District IV 1220 S St. Francis Dr., Santa Fe, NM 8730BBSOCD

District I

Oil Conservation Division 1220 South St. Francis Dr. Santa Fe. NM 87505

Submit 2 Copies to appropriate District Office in accordance with Rule 116 on back side of form

Release Notification and Corrective Action												
						OPERA			X Initia	l Report	XX	Final Report
Name of Company Oxy USA WTP					Contact Dusty Wilson							
							No. (575) 397-	8247				
Facility Nat	ne Byers	B Battery				Facility Typ	e Oil Gathering	g				
	Surface Owner Bob McCasland Mineral Owner			wner	Oxv			Lease 1	Ňo.			
- Surface of	BYERS B 401 AP1 #30 025-28325-00								325-00-00			
Unit Letter	Section	Township	Range			N OF RE	LEASE Feet from the	Fact/	West Line	County		
Unit Letter	Section	Township	Kange	reet nom the	Norui/	South Line	reet nom the	Lasi	west Line	County		
Н	7	20s	38e							Lea		
			La	titude		_ Longitud	le					
				NATI	URE	OF REL	EASE					
Type of Release Oil and Produce Water.						Release 15 bo 1	5 bw	bw Volume Recovered 10 bo 10 bw				
Source of Re	Source of Release Tank Overflow					Date and H 3/27/09	lour of Occurrent	ce	Date and Hour of Discovery 3/27/09			
Was Immedi	ate Notice (If YES, To			5121105			
			Yes 🗌	No 🗌 Not Requ	uired	Jeff Leking	-					
By Whom? I						Date and Hour 3/31/09						
Was a Watercourse Reached?				If YES, Volume Impacting the Watercourse.								
If a Watercon	urse was Im	pacted, Descr	ibe Fully. ³	k								
		. ,	2				WATE	ERC	J 40	ł		
N/A												
		em and Reme		n Taken.* stayed within fire v	wall of	hattery Batt	erv floor is lined y	with nls	estic liner a	nd a vac tri	ick was	used to
				report for remediat			cry noor is micu	with pic	istic mici, a	na a vac at	ick was	useu 10
Describe Are	a Affected	and Cleanup A	Action Tal	ken.*			د					
Remediate to	NMOCD	Requirements.										
L hereby certi	fy that the	information gi	iven above	e is true and comple	ete to t	he hest of my	knowledge and u	indersta	nd that pure	sugnt to NN	10CD r	ules and
				nd/or file certain re								
				ce of a C-141 repor								
				investigate and rep								
		ws and/or regu		otance of a C-141 re	eport a	oes not reliev	e the operator of	respons	sibility for c	ompliance	with any	/ other
	11	. /	11	/			OIL CON	SERV	/ATION	DIVISI	ON	
Signature:	hy fr	2./.	V_				······································					
					Approved by District Supervisor, No. 00 PO.							
Printed Nam	e: Dusty L.	Wilson						<u> </u>	tereffer	ey Ja	m	<u>ک</u>
Title: HES S	pecialist					Approval Dat	te: 0411710	,q	Expiration	Date: —	- (5
	-	wilcon	2010				· · · ·	,	•			
c-mail Addr	ess: dusty_	_wilson@oxy.	com			Conditions of	Approval:			Attached		
Date: 4/14/0	9		Р	hone: (575) 397-82	210					IRP-c	9.4.	2158

Attach Additional Sheets If Necessary •



4008 N. Grimes PMB#269 "Hobbs, NM 88240 575-397-8210 Office 575-397-8204

4/3/2009

NMOCD 1625 N. FRENCH DRIVE HOBBS NM 88240

RE: FINAL REPORT/ REPORTABLE SPILL 03/27/09 Byers "B" Battery

To Whom It May Concern:


This spill occurred on 03/27/2009 and was reported to the NMOCD via telephone the next day. Oxy reported a loss of 15 bbls of Oil, and 15 bbls of Produce Water. 10 bbls of Oil and 10 bbls of Produce Water were recovered by vac truck the day of the release. The original C-141 form was hand delivered with this closure report. The affected spill area was contained within the above listed well location site, and affected a 60' X 40' area, within the battery's fire wall, at the surface level. The Battery floor was covered with a 20 mil plastic liner prior to the spill, and then covered with Pea Gravel, as part of the sites construction. A visual inspection of the site showed that all of the surface fluids were recovered via vac truck at the time of the spill, and that the plastic liner was intact at the time of the spill, containing the fluids on top of the liner with no contamination below the liner. A backhoe, was used to excavate the affected Pea Gravel to a depth of 4", and removed them to an approved disposal, Sundance Services, Eunice NM. The area was backfilled with clean Pea Gravel and remediation completed. The above was approved via telephone by NMOCD, Jeff Leking, on 3/31/09 at 2:45 pm.

This letter is to inform the NMOCD that all remediation for this spill was completed to NMOCD standards, and to close this spill site. If any further information is needed please feel free to contact Dusty Wilson, HES Specialist, Oxy Permian, at (575) 441-7189.

A copy of the C-141, and site photos are being sent with this closure letter. Thank you for your attention on this matter. Thank You.

Dusty L. Wilson


HES Specialist, Oxy Permian, Seminole RMT (375) 441-7189














- --

- · · ·

Ð







Ð

