

PHILLIPS PETROLEUM COMPANY

FARMINGTON, NEW MEXICO 87401 5525 HWY. 64 NBU 3004

March 29, 1999

State of New Mexico
Oil Conservation Division
2040 South Pacheco
Sant Fe, New Mexico 87505

Attn: Mr. Michael Stogner

RE: REQUEST FOR ADMINISTRATIVE APPROVAL OF UNORTHODOX WELL LOCATION SAN JUAN 30-5 UNIT #111 WELL W/2 SECTION 13-30N-5W RIO ARRIBA COUNTY, NEW MEXICO PHILLIPS CONTRACT C40454

Dear Mr. Stogner:

Phillips Petroleum Company (Phillips) as Operator of the captioned well, respectfully requests administrative approval of an unorthodox well location for said well.

Phillips proposes to drill the San Juan 30-5 Unit #111 well at a location of 860' FSL & 1375' FWL of Section 13-30N-5W, Rio Arriba County, New Mexico. This well will be located in the Basin Dakota and Blanco Mesaverde Pools and will have the W/2 of Section 13 designated as the drillblock. This location is necessary due to topographical considerations and prevention of unnecessary resource damage and is at the request of the Carson National Forest. For your benefit in reviewing this request, we are providing the following:

- 1. A letter from the Jicarilla Ranger District, Carson National Forest
- 2. An APD packet for the subject well (Form C-102 included)
- 3. A topographical plat of the area
- 4. A nine section plat exhibiting offset operators

This drill block is located within the confines of the San Juan 30-5 Unit and is completely surrounded by drillblocks operated by Phillips. Per the District OCD office in Aztec, it is our understanding that the 20 day notice period can be waived due to Phillips operating all offsetting drillblocks. We respectfully ask that if possible, the waiting period be waived and this request be expedited.

We thank you for your considerate attention to this request and should you need additional information or clarification on this matter, please do not hesitate to contact the undersigned.

Very Truly Yours,

Scott Prather, CPL Senior Landman San Juan Area (505) 599-3410

cc: J. L. Mathis® C40464 Ernie Busch - OCD, Aztec San Juan 30-5 Unit Owners



Forest Service Southwestern Region 3 Carson National Forest Jicarilla Ranger District 664 East Broadway Bloomfield, New Mexico 87413 505-632-2956 FAX 505-632-3173

File Code: 2820

Date: 3/24/99

Patsy Clugston Phillips Petroleum 5525 Highway 64, NBU 3004 Farmington, NM 87401

RE: Unorthodox location for wells: SJ 30-5 #111, SJ 30-5 #112, SJ 30-5 #83M

Dear Ms. Clugston,,

The Jicarilla Ranger District, Carson National Forest is requesting you apply for an unorthodox location as follows, as discussed by your company representative and Camela Hooley of this office:

SJ 30-5 #111, T30N R5W Sec.13, 860'FSL/1375'FWL SJ 30-5 #112, T30N R5W Sec.12, 1190'FSL/1730'FEL SJ 30-5 #83M, T30N R5W Sec.23, 230'FNL/1440'FWL

The mineral operator is required to comply with other applicable regulations such as the Endangered Species Act and the Archeological Resources Protection Act under 36CFR228.112(c). The operator is also required under 36CFR228.108(c) to minimize or prevent damage to surface resources. The Carson National Forest Management Plan states that surface resource impacts will be minimized when administering mineral resources.

The following conditions apply which require an unorthodox location:

#112	Archeological resources prevent locating the well in an orthodox location.				
#111, #112, 83M	Topography prevents locating the well in an orthodox location.				
location.	Threatened/endangered species concerns prevent locating the well in an orthodox				
#111, #112, #83M (Previously disturbed as	Prevention of unneccesary resource damage requires the location be unorthodox.				

Thank you for your cooperation in this matter.

Mark Catron
District Ranger



Form 3160-3 (July 1992)

UNITED STATES

SUBMIT IN TRIPLICATE* (Other instructions on reverse side)

FORM APPROVED OMB NO. 1004-0136 Expires: February 28, 1995

DEPARTMENT OF THE INTERIOR						5. Lease designation and serial no. $SE = 080538$		
	BUREAU OF	6. IF INDIAN, ALLOTTEE C	OR TRIBE NAME					
APPL	ICATION FOR F	PERMIT T	O DRI	LL OR DEEP	EN	0.7 / 000038		
la. TYPE OF WORK b. TYPE OF WELL		DEEPEN				7. UNIT AGREEMENT NAM SAN JUAN 30		
OIL	GAS WELL X			NGLE MULT	IPLE X	8. FARM OR LEASE NAME	, WELL NO.	
2. NAME OF OPERATOR	WELL OTHER			ONEZONE		SAN JUAN 30	-5 UNIT #113	
Phillips Petroleu	ım <u>Compan</u> y					9. API WELL NO.	<u> </u>	
3. ADDRESS AND TELEPHONI 5525 Highway 64,	eno. NBU 3004, Farmingto	on, NM 8740	1			10. FIELD AND POOL, OR V	VILDCAT	
4. LOCATION OF WELL (Repo At surface UNIT N, 86	ort location clearly and in accord O'FSL & 1375'	ance with any State FWL	requirement	s.*)		BLANCO MESA AND BASIN D	AKOTA	
At proposed prod. zone SAME AS AB						11. SEC., T., R., M., OR BL AND SURVEY OR AREA SECTION 13-		
14. DISTANCE IN MILES AND	DIRECTION FROM NEAREST TOW	'N OR POST OFFICE*				12. COUNTY OR PARISH	13. STATE	
15. DISTANCE FROM PROPOS LOCATION TO NEAREST PROPERTY OR LEASE LIN (Also to nearest drig, uni	E, FT.	16. NO. O	F ACRES IN LEASE	17. NO. OF TO THIS	Rio Arriba NM CACRES ASSIGNED S WELL			
18. DISTANCE FROM PROPOS TO NEAREST WELL, DRIL OR APPLIED FOR, ON THI	ED LOCATION* LING, COMPLETED,		F0F0.		20. ROTAR	ry or cable tools A R Y		
21. ELEVATIONS (Show whe	ther DF,RT, GR, etc.)					22. APPROX. DATE WOR		
23.	1	PROPOSED CASIN	G AND CE	MENTING PROGRAM				
SIZE OF HOLE	GRADE, SIZE OF CASING	WEIGHT PER FO	FOOT SETTING DEPTH			QUANTITY OF CEN	IENT	
				A				
		PRELINA	NAT					
IN ABOVE SPACE DESCRI	BE PROPOSED PROGRAM;	If proposal is to de	epen, give o	lata on present productive :	zone and propo	osed new productive zone. If	proposal is to drill or	

deepen directionally, give pertinent data on subsurface locations and measured and true vertical depths. Give blowout preventer program, if any. 24. SIGNED -TITLE: DATE (This space for Federal or State office use) APPROVAL DATE-Application approval does not warrant or certify that the applicant holds legal or equitable title to those rights in the subject lease which would entitle the applicant to conduct operations thereon. CONDITIONS OF APPROVAL, IF ANY: APPROVED BY – TITLE – - DATE -*See Instructions On Reverse Side

NOS Format

NOTICE OF STAKING (Not to be used in place of Application for Permit to Drill Form 316	0-3)	6. Lease Number SF-080538			
1. Oil Well Gas Well	7. If Indian, Allottee or Tribe Name				
2. Name of Operator		8. Unit Agreement	Name		
PHILLIPS PETROLEUM COMPANY	·	San Juan 30-5 Unit	t		
3. Name of Specific Contact Person		9. Farm or Lease !	Name		
Richard Allred 505-599-3403	.				
4. Address & Phone No. of Operator or a	10. Well No. #111				
5. Surface Location of Well Unit N, 860' FSL & 1375' FWL	11. Field or Wildcat Name				
· ·	ing road entry onto ensions, and reserve	12. Sec., T., R., M., or Blk and Survey or Area			
b) Topographic map showing road, and lea	Section 13, T30N, R5W				
15. Formation Objective (s)	13. County, Parish or Borough	14. State			
Basin Dakota	Rio Arriba	N.M.			

Carson	National	Forest	

18. Signed Hatsy Clusiff Title Regulatory Assistant

Date 03/19/99

Note: Upon receipt of this Notice, the Bureau of Land Management (BLM) will schedule the date of the onsite predrill inspection and notify you accordingly. The location must be staked and access road must be flagged prior to the onsite.

Operators must consider the following prior to the onsite:

- a) H2S Potential
- b) Cultural Resources (Archaeology)
- c) Federal Right of Way or Special Use Permit

District I

-7 19) Box 1980, Hobbs, NM 88241-1980

District II

811 South First, Artesia, NM 88210

District III

1000 Rio Brazas Rd., Adec, NM 87410

District IV

2040 South Pacheco, Santa Fe, NM 87505

State of New Mexico Energy, Minerals & Natural Resources Department

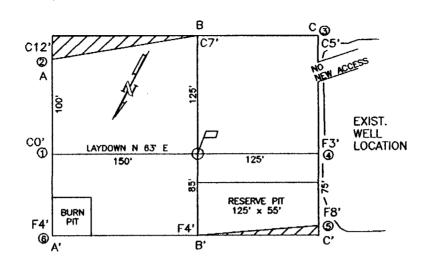
OIL CONSERVATION DIVISION 2040 South Pacheco Santa Fe, NM 87505 Form C-1 Revised October 18, 19 Instructions on ba

Submit to Appropriate District Offi

State Lease - 4 Copi Fee Lease - 3 Copi

AMENDED REPOR

		WI	ELL LO	CATIO	N AND AC	CREAC	GE DEDIC	CATION	PLA	ΛT		
٠,	API Numb			¹ Pool Code			⁵ Pool Name					
⁴ Property (Code			• •						Well Number		
'OGRID	Nu.			PHILI	Operat	or Name			, , _			'Elevation 6891
		·			10 Surfac							
UL or lot no. N	Section 13	Township 30N	Range 5W	Lot Idn	Feet from the	1	h/South line OUTH	Feet from th	ıc	East/West WEST		County RIO ARRIBA
		1		tom Hol	e Location				e			_
UL or lot no.	Section	Township	Range	Lot Idn	Feet from the		h/South line	Feet from th		East/West	line	County
12 Dedicated Acre	2 Joint	or Infill	Consolidation	Code "O	rder No.							· L
NO ALLOWA	BLE WI				COMPLETIO						CONSO	LIDATED OR A
	189°53 2640.00	'W		1320.		477.8	7	17 Ol I hereby	PERA certify t	ATOR	ormation i	TIFICATION contained herein is incompletely and belief
5280 00'								Signatu	re			
52			Sect	ion 13		2	5280:00'	Printed Title Date	Name			
N00°03'E		·			·	3	NORFH	I hereby was plot or under correct t	certify to ted from my sup- o the be. 03/(Survey	that the web a field notes vervision, a ast of my be	l location s of actual nd that th lief.	SIFICATION shown on this plat surveys made by me e same is true and
1375' 2640.0		8601		,		4			مام	al of Profe	BROAD N ME	July 5
N89°57	'W	<u> </u>	4.4 a.z =	1320	0.00'	477.8	b ^	Certifica	ic Napil	18		CHANGE SE



ELEVATION A	-A'	C/L
	6911	
Γ	6901	William
Γ	6891	VIIIIIIIII VIIA
	6881	
	6871	

B-B'	C/L
6911	,
6901	
6891	VIIIIIIII VIIIII
6881	
6871	

C-C,	C/L
6911	
6901	
6891	VIII
6881	
6871	

COMPANY:	PHILLIPS	PETROLEUM	COMPANY
OCIMI FRATA	1 1 11 11 11 1	1 611106000	OO1111 7 11 1 1

LEASE: SAN JUAN 30-5 UNIT No.111

FOOTAGE: 860' FSL, 1375' FWL UNIT N

--- 47 --- 70 N 500 05 W 000 00

SEC. 13 TWN. 30-N RNG. 05-W N.M.P.M COUNTY, RIO ARRIBA STATE, N.M.

ELEVATION: 6891

LATITUDE: <u>36-48-26</u>

LONGITUDE: __107-18-46



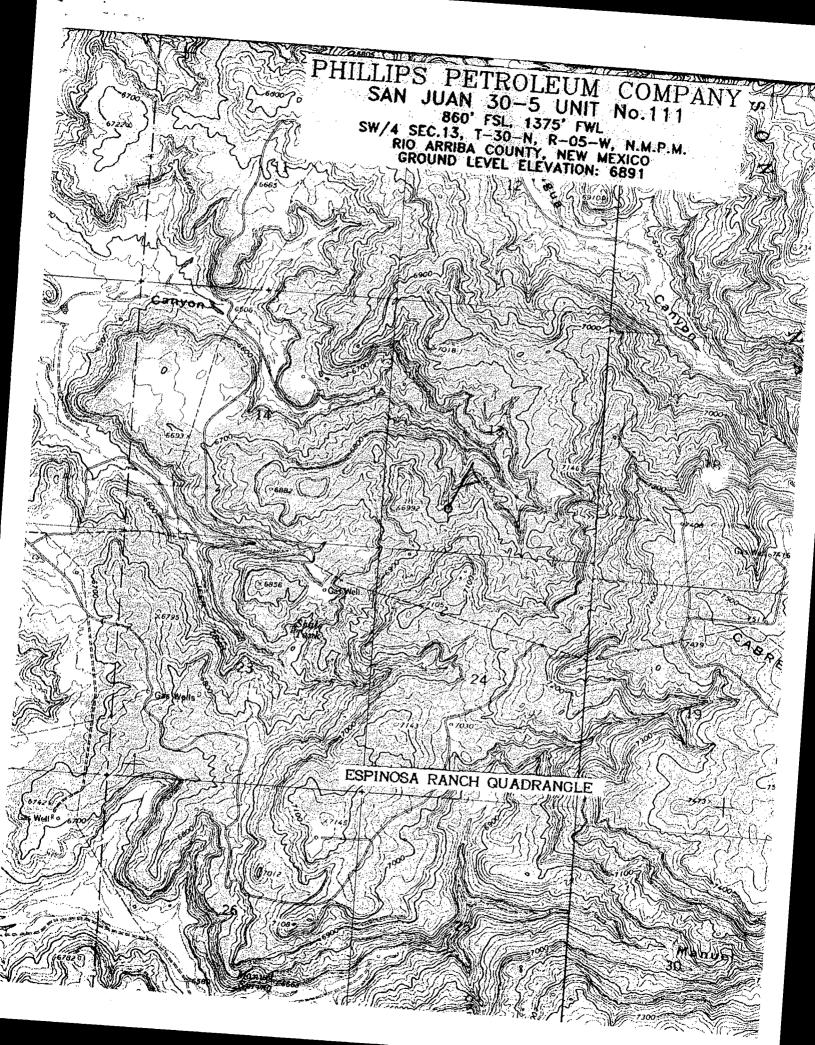
PHILLIPS PETROLEUM COMPANY FARMINGTON, NEW MEXICO

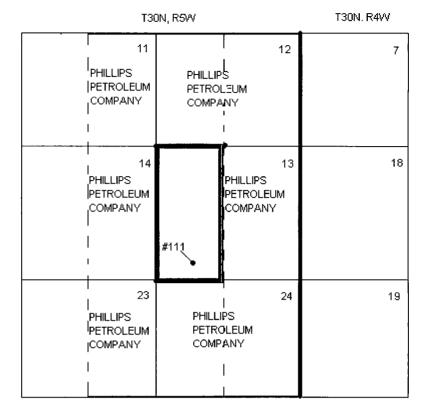
 SURVEYED:
 3/3/99
 REV. DATE:
 APP. BY H.B.

 DRAWN BY:
 T.G.
 DATE DRAWN:
 3/9/99
 FILE NAME:
 P007101

FIELD SERVICES INC.

P.O. BOX 3651 FARMINGTON, NM 87499 OFFICE: (505)334-0408





OWNERSHIP PLAT
OF
NINE SPACING UNITS
SURROUNDING
W/2 SECTION 13-30N-5W
RIO ARRIBA COUNTY, NEW MEXICO

Page: 1 Document Name: untitled

CMD : OG5SECT ONGARD

INQUIRE LAND BY SECTION

04/01/99 10:27:39

OGOMES -TPVI

PAGE NO: 1

Sec : 13 Twp : 30N Rng : 05W Section Type : NORMAL

D	C	В	1
40.00	40.00	40.00	14.47
Federal owned U	 Federal owned U	Federal owned U	 Federal owned U
E	F	 G	2
40.00	40.00	40.00	14.45
Federal owned	 Federal owned	 Federal owned	 Federal owned
U	U	U A A 	U
F01 HELP PF02	PF03 EXIT	PF04 GoTo PF05	PF06 ·
F07 BKWD PF08	FWD PF09 PRINT	PF10 SDIV PF11	PF12

Date: 4/1/99 Time: 10:31:45 AM

Page: 1 Document Name: untitled

CMD :
OG5SECT

ONGARD

INQUIRE LAND BY SECTION

04/01/99 10:27:46

OGOMES -TPVI

PAGE NO: 2

Sec : 13 Twp : 30N Rng : 05W Section Type : NORMAL

L	K	J	3
40.00	40.00	40.00	14.43
Federal owned U	 Federal owned U	 Federal owned U	 Federal owned U
M 40.00	N 40.00	0 40.00	4 14.41
Federal owned U A	 Federal owned U	 Federal owned U	 Federal owned U
F01 HELP PF02 F07 BKWD PF08	PF03 EXIT FWD PF09 PRINT	PF04 GoTo PF05 PF10 SDIV PF11	PF06 PF12

Date: 4/1/99 Time: 10:31:48 AM

Page: 1 Document Name: untitled

CMD : OG5SECT	04/01/99 10:30:42 OGOMES -TPVI PAGE NO: 1		
Sec : 13 Twp : 30N	Rng: 05W Section	Type : NORMAL	
D	C	B	1
40.00	40.00	40.00	14.47
Federal owned U	 Federal owned U 	 Federal owned U	 Federal owned U
E	F	G	2
40.00	40.00	40.00	14.45
Federal owned U	 Federal owned U	 Federal owned U A A	Federal owned U
M0002: This	is the first page		
PF01 HELP PF02	PF03 EXIT P	F04 GoTo PF05	PF06
PF07 BKWD PF08 FW	D PF09 PRINT P	F10 SDIV PF11	PF12

Date: 4/1/99 Time: 10:34:43 AM

Page: 1 Document Name: untitled

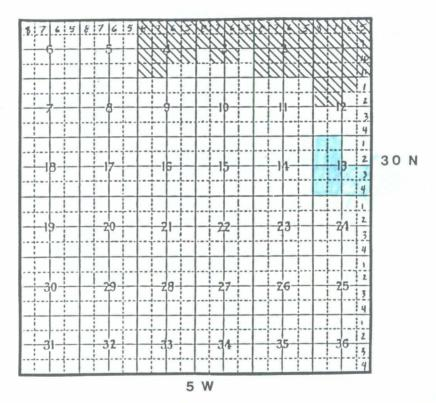
04/01/99 10:30:39 CMD : ONGARD OG5SECT INQUIRE LAND BY SECTION OGOMES -TPVI PAGE NO: 2 Sec : 13 Twp : 30N Rng : 05W Section Type : NORMAL L 40.00 40.00 40.00 14.43 Federal owned Federal owned Federal owned Federal owned U 0 Μ Ν 40.00 40.00 40.00 14.41 Federal owned Federal owned Federal owned Federal owned U U U U Α PF01 HELP PF02 PF03 EXIT PF04 GoTo PF05 PF06 PF07 BKWD PF08 FWD PF10 SDIV PF09 PRINT PF11 PF12

Date: 4/1/99 Time: 10:34:41 AM

SAN JUAN 30-5

RIO ARRIBA COUNTY NEW MEXICO

No. 14-08-001-346 EFFECTIVE 11-7-52







petroleum engineering and government regulation consultants