Oil Conservation Division

1220 South St. Francis Dr.

Santa Fe, NM 87505

Submit 2 Copies to appropriate District Office in accordance with Rule 116 on back side of form

Release Notification and Corrective Action

| | OPERATOR | Initial Report Final Report |
|--|-------------------------------|---|
| Name of Company: Targa Midstream Ser | rvices L P Contact: James Lin | ngnau 505.394.2534, Chuck Tolsma 505.631.6026 |
| Address: PO Box 1909 Eunice, NM 8823 | 1 Telephone No. (50 | 5) 394-2534 |
| Facility Name: Eunice Gathering System | Facility Type | |
| | | |
| Surface Owner: Range | Mineral Owner: | Lease No. |

LOCATION OF RELEASE

| Unit Letter | Section | Township | Range | Feet from the | North/South Line | Feet from the | East/West Line | County |
|-------------|---------|----------|-------|---------------|------------------|---------------|----------------|--------|
| G | 6 | 228 | 37E | | | | | |
| | | | | | | | | Lea |

Latitude <u>32.2505.718N</u> Longitude <u>103.1159.256W</u>

| NATURE | JF KELEASE | | | | | | |
|--|---|----------------|--------------------------|--|--|--|--|
| Type of Release Gas and Produced Liquids | Volume of Release: | Volume Re | ecovered: None | | | | |
| | 13mcfd of gas and 2 to 5 barrells | | | | | | |
| | ofliquid | | | | | | |
| Source of Release: ¹ / ₄ hole in 20" Pipeline | Date and Hour of Occurrence: | Date and F | lour of Discovery | | | | |
| | 6/12/08 2PM | 6/12/08 2P | M | | | | |
| Was Immediate Notice Given? | If YES, To Whom? | | | | | | |
| 🗌 Yes 🛛 🖾 No 🗌 Not Required | | | | | | | |
| By Whom? | Date and Hour | | | | | | |
| Was a Watercourse Reached? | If YES, Volume Impacting the Wa | itercourse. | | | | | |
| Yes X No | | | | | | | |
| If a Watercourse was Impacted, Describe Fully.* | | | | | | | |
| | | | | | | | |
| Describe Cause of Problem and Remedial Action Taken. * | | | | | | | |
| A 20 inch gathering line had a leak and released gas and any produced li | ouids that were lying in the line. Line | was repaired y | with clamp and 300 feet | | | | |
| of pipe ordered to be replaced. When pipe is replaced area will be cleane | | ····· | | | | | |
| | | | | | | | |
| | | | | | | | |
| Describe Area Affected and Cleanup Action Taken.* | | | | | | | |
| Targa replaced 1000 feet of pipeline with new poly pipe. Targa excavate | | | | | | | |
| soil and hauled to an approved landfarm The excavation was backfilled | with 936 yards of clean soil. The area | was delineate | ed and tested per OCD | | | | |
| Guidelines | | | | | | | |
| | | | | | | | |
| | | | | | | | |
| I hereby certify that the information given above is true and complete to | | | | | | | |
| regulations all operators are required to report and/or file certain release notifications and perform corrective actions for releases which may endanger | | | | | | | |
| public health or the environment. The acceptance of a C-141 report by the NMOCD marked as "Final Report" does not relieve the operator of liability should their operations have failed to adequately investigate and remediate contamination that pose a threat to ground water, surface water, | | | | | | | |
| | | | | | | | |
| human health or the environment In addition, NMOCD acceptance of a | C-141 report does not relieve the open | ator of respor | isibility for compliance | | | | |
| with any other federal, state, or local laws and/or regulations. | | | | | | | |
| OIL CONSERVATION DIVISION | | | | | | | |
| Signature for miles | | | | | | | |
| | | | | | | | |
| Printed Name: Don Embrey | Approved by District SNO ROMMENTAL ENGINEER | | | | | | |
| | | | | | | | |
| Title Advisor | Approval Date. 5.13.09 | Expiration D | Date: | | | | |
| | | | | | | | |
| E-mail Address dembrey@targaresources.com Conditions of Approval: | | | | | | | |
| | Attached | | | | | | |
| Date. 5/11/09 Phone: (432) 688-0546 | | | IRP#1895 | | | | |

* Attach Additional Sheets If Necessary

NATUDE OF DELEASE

| <u>District I</u> 1625 N. French Dr., Hobbs, NM 88240 <u>District II</u> 1301 W. Grand Avenue, Artesia, NM 88210 | State of New Mexico Energy Minerals and Natural Resources | Form C-141 Revised October 10, 2003 |
|--|---|--|
| District III 1000 Rio Brazos Road, Aztec, NM 87410 <u>District IV</u> 1220 S. St. Francis Dr., Santa Fe, NM 87505 | Oil Conservation Division 1220 South St. Francis Dr. Santa Fe, NM 87505 | Submit 2 Copies to appropriate District Office in accordance with Rule 116 on back side of form |
| Rele | ease Notification and Corrective Action | |

Initial Report **OPERATOR** Final Report Name of Company: Targa Midstream Services L P Address: PO Box 1909 Eunice, NM 88231 Contact: James Lingnau 505.394.2534, Chuck Tolsma 505.631.6026 Telephone No. (505) 394-2534 Facility Name: Eunice Gathering System Facility Type

| Surface Owner: Range | Mineral Owner: | Lease No. |
|----------------------|----------------|-----------|
| | | |

| LOCATION OF RELEASE |
|---------------------|
|---------------------|

| Unit Letter | Section | Township | Range | Feet from the | North/South Line | Feet from the | East/West Line | County |
|-------------|---------|----------|-------|---------------|------------------|---------------|----------------|--------|
| | 0 | 223 | 576 | | | | | Lea |

Latitude 32.2505.718N Longitude 103.1159.256W

| NATURE OF RELEASE | | | | | | | |
|---|---|--|--|--|--|--|--|
| Type of Release: Gas and Produced Liquids | Volume of Release: 13mcfd of gas and 2 to 5 barrells of liquid | Volume R | lume Recovered: None | | | | |
| Source of Release: 1/4 hole in 20" Pipeline | Date and Hour of Occurrence: 6/12/08 2PM | Date and Hour of Discovery 6/12/08 2PM | | | | | |
| Was Immediate Notice Given? | If YES. To Whom? | | | | | | |
| 🗌 Yes 🗵 No 🗌 Not Required | | | - | | | | |
| By Whom? | Date and Hour | | | | | | |
| Was a Watercourse Reached? | If YES. Volume Impacting the Wa | tercourse | | | | | |
| If a Watercourse was Impacted. Describe Fully.* | | | | | | | |
| Describe Cause of Problem and Remedial Action Taken. * A 20 inch gathering line had a leak and released gas and any produced li of pipe ordered to be replaced. When pipe is replaced area will be cleane | | was repaired v | with clamp and 300 feet | | | | |
| Describe Area Affected and Cleanup Action Taken.* Targa will excavate and sample the area of contamination and remove a Guidelines. | ny contaminated soil. The area will be | cleaned and t | ested per OCD | | | | |
| I hereby certify that the information given above is true and complete to regulations all operators are required to report and/or file certain release public health or the environment. The acceptance of a C-141 report by t liability should their operations have failed to adequately investigate and human health or the environment. In addition, NMOCD acceptance of a with any other federal, state, or local laws and/or regulations. | notifications and perform corrective ac he NMOCD marked as "Final Report" remediate contamination that pose a the | tions for rele does not relic breat to groun | ases which may endanger eve the operator of id water, surface water, | | | | |
| Signature for Ember | VISION | | | | | | |
| Printed Name [·] Don Embrey | Approved by District EMARONMENTAL ENGINEER | | | | | | |
| Title. Advisor | Approval Date: 7.8.08 | Expiration D | ate: 7. 8.08 | | | | |
| E-mail Address: dembrey@targaresources.com | Conditions of Approval: | | Attached | | | | |
| Date: 6/22/08 Phone: (432) 688-0546 | SUBMIT FINAL C 149 | | 187=#1895 | | | | |

SUBMITFINHE C 149

Date: 6/22/08 Phone: (432) 688-0546 * Attach Additional Sheets If Necessary

Embrey, Donald M

.

,

| From: Holland, Roger D. | |
|-------------------------|--|
|-------------------------|--|


Sent: Tuesday, May 12, 2009 7:00 AM


To: Embrey, Donald M


Subject: AMERICAN LEGION 20" PICTURES


Attachments: AMERICAN LEGION 20 INCH BACKFILL.doc

PICTURES 1&2—north site PICTURES 3&4—south site PICTURES 5,6,&7—middle site









 ϕ_{1}

. .