| Date      | SUSPENSE  | D. Brooks   | 06108109  | TYPE NSL   | RK.AA0915936769  |
|-----------|---|---|---|--|--|
| R<br>2009 |   | ABOVE TH<br>MEXICO OIL CONS<br>- Engineering<br>20 South St. Francis Driv | a Duronu  |  | 30-032-30760<br>San Juan 30 5 uni<br>4085N<br>Conocophillips<br>217817 |
|           | ADM   | INISTRATIVE   | APPLICATIO  | ON CHECK   | (LIST 6051   |
| Арр       | lication Acronyms:<br>[NSL-Non-Standard L<br>[DHC-Downhole C<br>[PC-Pool Com<br>[WFX-W<br>[S] | WHICH REQUIRE PROCESS<br>ocation] [NSP-Non-Sta<br>ommingling] [CTB-Le     | GING AT THE DIVISION L<br>ndard Proration Un<br>case Commingling]<br>.ease Storage] [<br>[PMX-Pressure M<br>]] [IPI-Injection P | EVEL IN SANTA FE<br>itt] [SD-Simulta<br>[PLC-Pool/Le<br>OLM-Off-Lease<br>aintenance Exp<br>ressure Increas | ease Commingling]<br>Measurement]<br>pansion]<br>se]                   |
| [1]       | [A] Locat   | TION - Check Those W<br>ion - Spacing Unit - Sim<br>NSL INSP I            |   |  |  |
|           | [B] Comr  | nly for [B] or [C]<br>ningling - Storage - Mea<br>DHC 🗌 CTB 🔲             | surement<br>PLC D PC  | ] ols 🗌 (  | DLM  |
|           |   | ion - Disposal - Pressure<br>WFX 🔲 PMX 🛄                                  |   |  |  |
|           | [D] Other   | : Specify   |   |  | _  |
| [2]       |   | EQUIRED TO: - Check<br>Working, Royalty or Ove                            |   |  | ot Apply   |
|           | [B]   C   | Offset Operators, Leaseh  | olders or Surface O   | wner   |  |
|           | [C] [A  | Application is One Which  | h Requires Publishe   | ed Legal Notice  |  |
|           | [D] [] N  | Notification and/or Conc<br>S. Bureau of Land Management - Co             | urrent Approval by  | BLM or SLO   |  |
|           | [E] 🗌 F   | For all of the above, Proc  | of of Notification or   | Publication is A   | Attached, and/or,  |
|           | [F] 🗌 V   | Waivers are Attached  |   |  |  |
| [3]       | SUBMIT ACCURAT  | <b>FE AND COMPLETE</b>  | INFORMATION   | REQUIRED T   | O PROCESS THE TYPE   |

OF APPLICATION INDICATED ABOVE.

[4] **CERTIFICATION:** I hereby certify that the information submitted with this application for administrative approval is **accurate** and **complete** to the best of my knowledge. I also understand that **no action** will be taken on this application until the required information and notifications are submitted to the Division.

Note: Statement must be completed by an individual with managerial and/or supervisory capacity.

Crystal Tafoya Print or Type Name

Signature Regulatory Technician Title

<u>crystal.tafoya@conocophillips.com</u> e-mail Address

06/05/2009

ConocoPhillips

> June 4, 2009 Sent Overnight UPS

New Mexico Oil Conservation Division NSL Examiner 1220 South St. Francis Drive Santa Fe, New Mexico 87505

Re: San Juan 30-5 Unit 85N Unit F (SENW), 2140' FSL & 2140' FEL, Sec. 36, T30N, R5W Rio Arriba Co., New Mexico API # - 30-039-30760

Dear Sir:

This is a request for administrative approval for a non-standard gas well location in the Blanco Mesaverde and Basin Dakota pool.

The proposed San Juan 30-5 Unit 85N was staked as a commingled MV/DK well. The placement of the well is nonstandard for the Dakota pool per Order R-10987B (2) and for the MV pool per Order R-10987-A(1) because the entire section is not part of the DK or MV Participating Areas (PA). The well is staked in the NW/4 of Section 36 which is not in the PA and is staked closer than 660' from the E/2 & S/2 section lines of which is in the PA, therefore both the MV & DK are NSL for this well. The well is staked non-standard due to the constrictions of major topography on all sides. The current location was very difficult to obtain due to topography.

Production from the Basin Dakota and Blanco Mesaverde are included in the 320.00 acres gas spacing unit, W/2 Section 36, T30N, R5W.

To comply with the New Mexico Oil Conservation Division rules, we are submitting the following to help with your decision process:

- 1. Approved APD cover page and C102 plat showing location of the well
- 2. 9 Section Plan showing wells in the area
- 3. Offset Operator Plat for Section 36 of T29N, R6W
- 4. Topo and aerial maps showing the location of the well

ConocoPhillips is the offset operator and notification has been provided to the WI owners of the affected units indicated above. Please let me know if you have any questions about this application by calling me at 505-326-9837.

Constal Tapya

Crystal Tafoya Regulatory Technician



Re: San Juan 30-5 Unit 85N Unit F (SENW), 2140' FSL & 2140' FEL, Sec. 36, T30N, R5W Rio Arriba Co., New Mexico API # - 30-039-30760

Cryptal Talopa

I hereby certify that the since ConocoPhillips is the offset operator and the Working Interest Owner has been notified by certified mail of our application for administrative approval for non-standard well location of the above well.

BP America Production Company PO Box 21868 Tulsa, OK 74121-1868

Dugan Production Corp. PO Box 420 Farmington, NM 87499-0420

Four Star Oil & Gas Company PO Box 9043 Section 732 Concord, CA 94524-9043

Jabco LLP Bank of America NA Agent PO Box 2546 Fort Worth, TX 76113-2546

Kathleen Quinn C/O Nationsbank O&G Acct. PO Box 840738 Dallas, TX 75284-0738

Langdon D. Harrison Trst, J.M. Harr C/O Zia Data Search Corp Agent PO Drawer 2188 Roswell, NM 88202-2188

Mar Oil & Gas Corporation Attn: M. A. Romero PO Box 5155 Santa Fe, NM 87502 Navatex Energy LP C/O Zia Data Search Corp PO Drawer 2188 Roswell, NM 88202

Phillips – New Mexico Partners, L.P. Attn: Jib Accounting PO Box 1967 Houston, TX 77251-1967

Providence Minerals LLC 14860 Montfort Dr. Suite 209 Dallas, TX 75254

Rio Aribagas LTD C/O Eddye Dreyer Mgmt Co. Agent 4925 Greenville Ave Ste. 900 Dallas, TX 75206

Ruth Zimmerman Trust 842 Muirlands Vista Way La Jolla, CA 92037

Thomas P. Tinnin 2303 Candelarie Rd NW Albuquerque, NM 87107

Tinmil A NM, LLC C/O Tinnin Law Firm 500 Marquette NW Ste 1300 Albuquerque, NM 87102

Williams Production Company C/O D Bird NXEDD327924 PO Box 3102 Tulsa, OK 74101 State of New Mexico Energy, Minerals and Natural Resources Form C-101 Permit 94987

71599

72319

Oil Conservation Division

1220 S. St Francis Dr.

Santa Fe, NM 87505

| IIT TO DRILL, RE-ENTER, DEEPEN, | PLUGBACK, OR ADD A ZONE   |
|---------------------------------|---|
| r Name and Address              | 2. OGRID Number   |
|                                 | 217817  |
|                                 | 3. API Number   |
| 1011,11110/402                  | 30-039-30760  |
| 5. Property Name                | 6. Well No.   |
| SAN JUAN 30 5 UNIT              | 085N  |
|                                 | r Name and Address<br>HILLIPS COMPANY<br>30TH STREET<br>FTON , NM 87402<br>5. Property Name |

#### **5. Surface Location**

| UL - Lot | Section | Township | Range | Lot Idn | Feet From | N/S Line | Feet From | E/W Line | County     |
|----------|---------|----------|-------|---------|-----------|----------|-----------|----------|------------|
| F        | 36      | 30N      | 05W   | F       | 2140      | N        | 2140      | W        | RIO ARRIBA |

### 8. Pool Information

BASIN DAKOTA (PRORATED GAS) BLANCO-MESAVERDE (PRORATED GAS)

### Additional Well Information

|  |          |               | Inductional storage   |                  |                                  |                                    |
|--|----------|---------------|-----------------------|------------------|----------------------------------|------------------------------------|
| 9. Work Type<br>New Well                             |          | 11 Type<br>AS | 11. Cable/Rotary      |                  | 12. Lease Type<br>State          | 13. Ground Level Elevation<br>7384 |
| 14. Multiple   | 15. Prop | osed Depth    | 16. Formation         |                  | 17. Contractor                   | 18. Spud Date                      |
| Y  | 8        | 732           | Dakota Forma          | tion             |                                  |                                    |
| Depth to Ground                                      | water    |               | Distance from nearest | fresh water well |                                  | Distance to nearest surface water  |
| <u>'it:</u> Liner: Synthetic [<br>Closed Loop Syster | <br>n [  | mils thick    | Clay[ Pit Vobume:     |                  | ing Method:<br>h Water 🗌 Brine 🗍 | Diesel/Oil-based 🗍 Gas/Air 🗍       |

## 19. Proposed Casing and Cement Program

| Туре | Hole Size | Casing Type | Casing Weight/ft | Setting Depth | Sacks of Cement | Estimated TOC |
|------|-----------|-------------|------------------|---------------|-----------------|---------------|
| Surf | 12.25     | 9.625       | 32.3             | 200           | 121             | 0             |
| Int1 | 8.75      | 7           | 23               | 4536          | 1053            | 0             |
| Prod | 6.25      | 4.5         | 11.6             | 8732          | 572             | 4436          |

### Casing/Cement Program: Additional Comments

This is a Type 3 well as indicated in the BR/COPC Master Drilling Plan. Cement volumes are indicated in cubic feet instead of sacks. The C144 and DHC will be submitted after the APD is approved. The cement in the production casing will be circulated a minimum of 100' inside the previous casing string.

## Proposed Blowout Prevention Program

| Туре      | Working Pressure | Test Pressure | Manufacturer |
|-----------|------------------|---------------|--------------|
| DoubleRam | 2000             | 2000          | Schafer      |
|           |                  |               |              |

| I hereby certify that the information given above is true and complete to the best<br>of my knowledge and belief.<br>I further certify that the duiling pit will be constructed according to |   | OIL CONSERVATION DIVISION   |                             |  |  |  |  |
|--|---|-----------------------------|-----------------------------|--|--|--|--|
| NMOCD guidelines a gene<br>OCD-approved plan   | 10CD guidelines 🗍 a general permit 🗍 or an (attached) alternative |                             | Approved By: Charlie Perrin |  |  |  |  |
| Printed Name: Electronical   | ly filed by Tracey N Monroe                                       | Title: District Supervisor  |                             |  |  |  |  |
| Title: Regulatory Assistan   | t   | Approved Date: 5/12/2009    | Expiration Date: 5/12/2011  |  |  |  |  |
| Email Address: monrotn@  | conocophillips.com  |                             |                             |  |  |  |  |
| Date: 4/30/2009  | Phone: 505-326-9752   | Conditions of Approval Atta | ched                        |  |  |  |  |

#### <u>District I</u>

1625 N. French Dr., Hobbs, NM 88240 Phone:(505) 393-6161 Fax.(505) 393-0720 District II

1301 W. Grand Ave., Artesia, NM 88210 Phone:(505) 748-1283 Fax:(505) 748-9720

### District III

1000 Rio Brazos Rd., Aztec, NM 87410 Phone:(505) 334-6178 Fax:(505) 334-6170

<u>District IV</u>

1220 S. St. Francis Dr., Santa Fe, NM 87505 Phone: (505) 476-3470 Fax: (505) 476-3462

## State of New Mexico Energy, Minerals and Natural Resources Oil Conservation Division 1220 S. St Francis Dr.

Santa Fe, NMI 87505

| W                | ELL LOCATION AND ACE | EAGE DEDICATION | PLAT               |
|------------------|----------------------|-----------------|--------------------|
| 1. API Number    | 2. Pool Code         |                 | 3. Pool Name       |
| 30-039-30760     | 71599                |                 | NTA (PRORATED GAS) |
| 4. Property Code | 5. Property          |                 | 6. Well No.        |
| 31327            | SAN JUAN :           |                 | 085N               |
| 7. OGRID No.     | 8. Operato           |                 | 9. Elevation       |
| 217817           | CONOCOPHILLI         |                 | 7384               |

#### **10. Surface Location**

| UL - Lot | Section | Township | Range | Lot Idn | Feet From | N/S Line | Feet From | E/W Line | County     |
|----------|---------|----------|-------|---------|-----------|----------|-----------|----------|------------|
| F        | 36      | 30N      | 05W   |         | 2140      | N        | 2140      | W        | RIO ARRIBA |

## 11. Bottom Hole Location If Different From Surface

| UL - Lot | Section    | Township | Rmge            | Lot. Idn | Feet. From      | N/S Line | Feet From | E/W Line      | County |
|----------|------------|----------|-----------------|----------|-----------------|----------|-----------|---------------|--------|
| 12. Dedi | ated Acres | 13.      | loint or Infill | 14       | . Consolidation | Code     |           | 15. Order No. |        |
| 320      | 0.00       |          |                 |          |                 |          |           |               |        |

## NO ALLOWABLE WILL BE ASSIGNED TO THIS COMPLETION UNTIL ALL INTERESTS HAVE BEEN CONSOLIDATED OR A NON-STANDARD UNIT HAS BEEN APPROVED BY THE DIVISION

|  | <br> |  |
|--|------|--|
|  |      |  |
|  |      |  |
|  |      |  |

### OPERATOR CERTIFICATION

I hereby certify that the information contained herein is true and complete to the best of my knowledge and belief, and that this organization either owns a working interest or unleased mineral interest in the land including the proposed bottom hole location(s) or has a right to drill this well at this location pursuant to a contract with an owner of such a mineral or working interest, or to a voluntary pooling agreement or a compulsory pooling order heretofore entered by the division.

E-Signed By: Tracey N Monroe Title: Regulatory Assistant Date: 4/30/2009

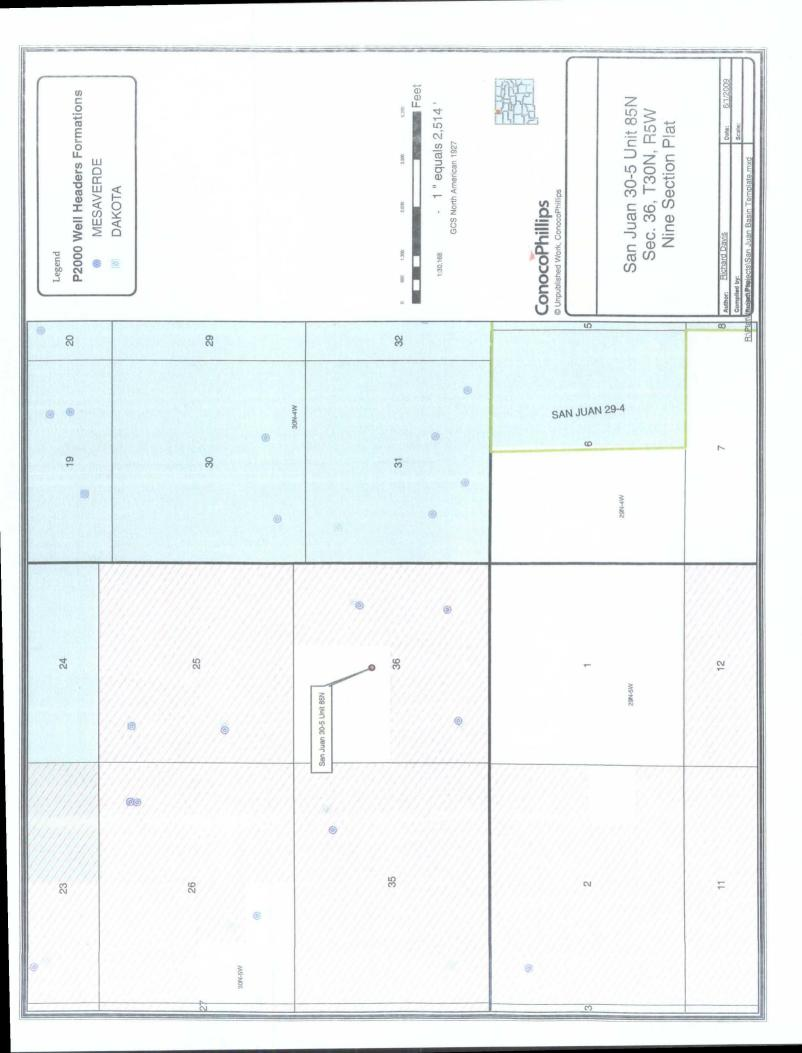
### SURVEYOR CERTIFICATION


I hereby certify that the well location shown on this plat was plotted from field notes of actual surveys made by me or under my supervision, and that the same is true and correct to the best of my belief. Surveyed By: Henry P. Broadhurst, Jr.

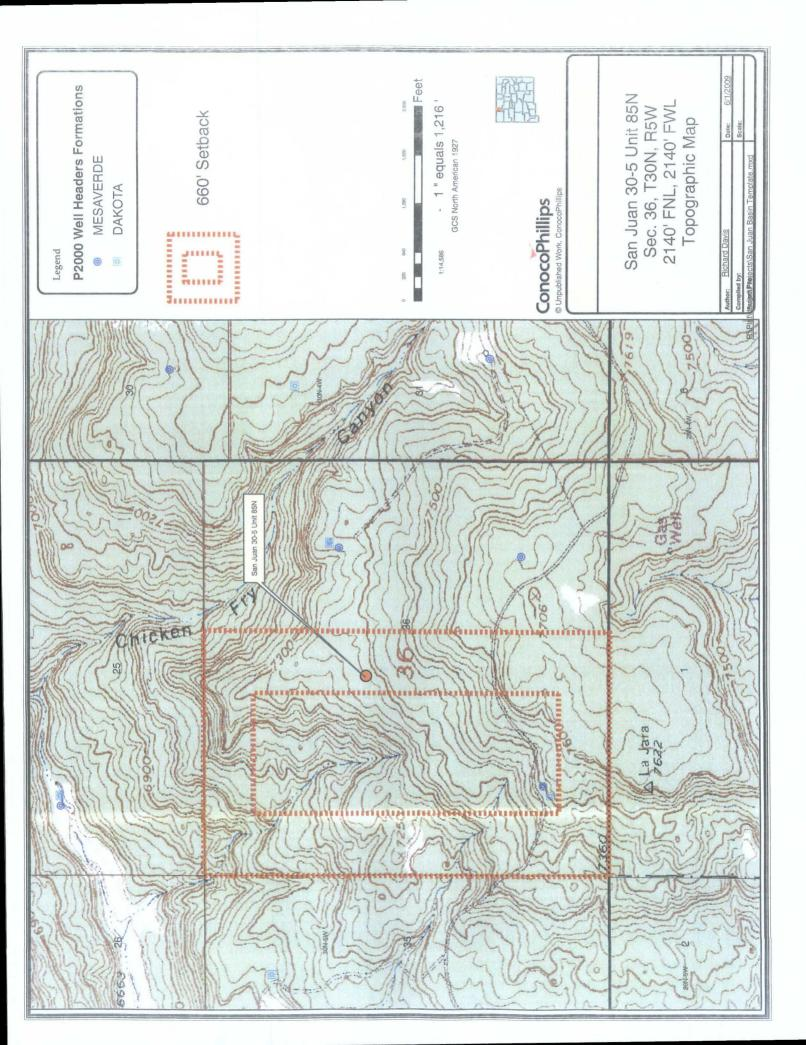
Date of Survey: 2/2/2009


Certificate Number: 11393

Form C-102 Permit 94987









ConocoPhillips

June 4, 2009

BP America Production Company PO Box 21868 Tulsa, OK 74121-1868

Re: San Juan 30-5 Unit 85N Unit F (SENW), 2140' FSL & 2140' FEL, Sec. 36, T30N, R5W Rio Arriba Co., New Mexico API # - 30-039-30760

Dear BP America Production Company:

Attached you will find a copy of our NSL (non-standard location) application to the NMOCD office in Santa Fe. And according to NMOCD Rule 104.E(4) be advised that **BP America Production Company**. has a 20 day time frame from the date this notice is received to let the NMOCD know that you have objection to have the **San Juan 30-5 Unit 85N** being drilled in the currently staked location.

Attached is a copy of the NSL application that was originally submitted to the NMOCD. If you are so inclined, please sign the attached waiver and return it to my attention either by mail at the address shown above or by fax @ 505-599-4062. If the 20 day waiting period expires the NMOCD will conclude that your company has no objection and the NSL approval will be granted to ConocoPhillips Company. If you do have objection to the staked location on this well, please advise the NMOCD and us as soon as possible. If you should have questions concerning this application please feel free to call me at 505-326-9837.

Constal Talaya

Crystal Tafoya Regulatory Technician ConocoPhillips Company

**BP America Production Company** does not object to ConocoPhillips Company drilling the San Juan 30-5 Unit 85N at the current non-standard location Unit F (SENW), 2140' FSL & 2140' FEL, Sec. 36, T30N, R5W in Rio Arriba County, New Mexico. API # 30-039-30760

Working Interest Owner

-



June 4, 2009

Dugan Production Corp. PO Box 420 Farmington, NM 87499-0420

Re: San Juan 30-5 Unit 85N Unit F (SENW), 2140' FSL & 2140' FEL, Sec. 36, T30N, R5W Rio Arriba Co., New Mexico API # - 30-039-30760

Dear Dugan Production Corp:

Attached you will find a copy of our NSL (non-standard location) application to the NMOCD office in Santa Fe. And according to NMOCD Rule 104.E(4) be advised that **Dugan Production Corp**. has a 20 day time frame from the date this notice is received to let the NMOCD know that you have objection to have the **San Juan 30-5 Unit 85N** being drilled in the currently staked location.

Attached is a copy of the NSL application that was originally submitted to the NMOCD. If you are so inclined, please sign the attached waiver and return it to my attention either by mail at the address shown above or by fax @ 505-599-4062. If the 20 day waiting period expires the NMOCD will conclude that your company has no objection and the NSL approval will be granted to ConocoPhillips Company. If you do have objection to the staked location on this well, please advise the NMOCD and us as soon as possible. If you should have questions concerning this application please feel free to call me at 505-326-9837.

Constal Tapya

Crystal Tafoya Regulatory Technician ConocoPhillips Company

**Dugan Production Corp** does not object to ConocoPhillips Company drilling the San Juan 30-5 Unit 85N at the current non-standard location Unit F (SENW), 2140' FSL & 2140' FEL, Sec. 36, T30N, R5W in Rio Arriba County, New Mexico. API # 30-039-30760

Working Interest Owner

¥



June 4, 2009

Four Star Oil & Gas Company PO Box 9043 Section 732 Concord, CA 94524-9043

Re: San Juan 30-5 Unit 85N Unit F (SENW), 2140' FSL & 2140' FEL, Sec. 36, T30N, R5W Rio Arriba Co., New Mexico API # - 30-039-30760

Dear Four Star Oil & Gas Company:

Attached you will find a copy of our NSL (non-standard location) application to the NMOCD office in Santa Fe. And according to NMOCD Rule 104.E(4) be advised that **Four Star Oil & Gas Company**. has a 20 day time frame from the date this notice is received to let the NMOCD know that you have objection to have the **San Juan 30-5 Unit 85N** being drilled in the currently staked location.

Attached is a copy of the NSL application that was originally submitted to the NMOCD. If you are so inclined, please sign the attached waiver and return it to my attention either by mail at the address shown above or by fax @ 505-599-4062. If the 20 day waiting period expires the NMOCD will conclude that your company has no objection and the NSL approval will be granted to ConocoPhillips Company. If you do have objection to the staked location on this well, please advise the NMOCD and us as soon as possible. If you should have questions concerning this application please feel free to call me at 505-326-9837.

Copotal Tapaga

Crystal Tafoya Regulatory Technician ConocoPhillips Company

Four Star Oil & Gas Company does not object to ConocoPhillips Company drilling the San Juan 30-5 Unit 85N at the current non-standard location Unit F (SENW), 2140' FSL & 2140' FEL, Sec. 36, T30N, R5W in Rio Arriba County, New Mexico. API # 30-039-30760

Working Interest Owner

## ConocoPhillips

3401 East 30<sup>th</sup> Street Farmington, NM 87402

June 4, 2009

JABCO LLP Bank of America NA Agent PO Box 2546 Fort Worth, TX 76113-2546

Re: San Juan 30-5 Unit 85N Unit F (SENW), 2140' FSL & 2140' FEL, Sec. 36, T30N, R5W Rio Arriba Co., New Mexico API # - 30-039-30760

Dear JABCO LLP:

Attached you will find a copy of our NSL (non-standard location) application to the NMOCD office in Santa Fe. And according to NMOCD Rule 104.E(4) be advised that **JABCO LLP**. has a 20 day time frame from the date this notice is received to let the NMOCD know that you have objection to have the **San Juan 30-5 Unit 85N** being drilled in the currently staked location.

Attached is a copy of the NSL application that was originally submitted to the NMOCD. If you are so inclined, please sign the attached waiver and return it to my attention either by mail at the address shown above or by fax @ 505-599-4062. If the 20 day waiting period expires the NMOCD will conclude that your company has no objection and the NSL approval will be granted to ConocoPhillips Company. If you do have objection to the staked location on this well, please advise the NMOCD and us as soon as possible. If you should have questions concerning this application please feel free to call me at 505-326-9837.

Comptel Talaga

Crystal Tafoya Regulatory Technician ConocoPhillips Company

Jabco LLP does not object to ConocoPhillips Company drilling the San Juan 30-5 Unit 85N at the current non-standard location Unit F (SENW), 2140' FSL & 2140' FEL, Sec. 36, T30N, R5W in Rio Arriba County, New Mexico. API # 30-039-30760

Working Interest Owner

Ì

Date

Ş

ConocoPhillips

June 4, 2009

Kathleen Quinn c/o NationsBank O&G Acct. PO Box 840738 Dallas, TX 75284-0738

Re: San Juan 30-5 Unit 85N Unit F (SENW), 2140' FSL & 2140' FEL, Sec. 36, T30N, R5W Rio Arriba Co., New Mexico API # - 30-039-30760

Dear Kathleen Quinn:

Attached you will find a copy of our NSL (non-standard location) application to the NMOCD office in Santa Fe. And according to NMOCD Rule 104.E(4) be advised that **Kathleen Quinn**. has a 20 day time frame from the date this notice is received to let the NMOCD know that you have objection to have the **San Juan 30-5 Unit 85N** being drilled in the currently staked location.

Attached is a copy of the NSL application that was originally submitted to the NMOCD. If you are so inclined, please sign the attached waiver and return it to my attention either by mail at the address shown above or by fax @ 505-599-4062. If the 20 day waiting period expires the NMOCD will conclude that your company has no objection and the NSL approval will be granted to ConocoPhillips Company. If you do have objection to the staked location on this well, please advise the NMOCD and us as soon as possible. If you should have questions concerning this application please feel free to call me at 505-326-9837.

Constal Taloya

Crystal Tafoya Regulatory Technician ConocoPhillips Company

Kathleen Quinn does not object to ConocoPhillips Company drilling the San Juan 30-5 Unit 85N at the current non-standard location Unit F (SENW), 2140' FSL & 2140' FEL, Sec. 36, T30N, R5W in Rio Arriba County, New Mexico. API # 30-039-30760

Working Interest Owner

## ConocoPhillips

3401 East 30<sup>th</sup> Street Farmington, NM 87402

June 4, 2009

Langdon D. Harrison Trst, J. M. Harr c/o Zia Data Search Corp Agent PO Drawer 2188 Roswell, NM 88202-2188

Re: San Juan 30-5 Unit 85N Unit F (SENW), 2140' FSL & 2140' FEL, Sec. 36, T30N, R5W Rio Arriba Co., New Mexico API # - 30-039-30760

Dear Langdon D. Harrison Trst, J.M. Harr:

Attached you will find a copy of our NSL (non-standard location) application to the NMOCD office in Santa Fe. And according to NMOCD Rule 104.E(4) be advised that Langdon D. Harrison Trst, J.M. Harr has a 20 day time frame from the date this notice is received to let the NMOCD know that you have objection to have the San Juan 30-5 Unit 85N being drilled in the currently staked location.

Attached is a copy of the NSL application that was originally submitted to the NMOCD. If you are so inclined, please sign the attached waiver and return it to my attention either by mail at the address shown above or by fax @ 505-599-4062. If the 20 day waiting period expires the NMOCD will conclude that your company has no objection and the NSL approval will be granted to ConocoPhillips Company. If you do have objection to the staked location on this well, please advise the NMOCD and us as soon as possible. If you should have questions concerning this application please feel free to call me at 505-326-9837.

Constal Talaya

Crystal Tafoya Regulatory Technician ConocoPhillips Company

Langdon D. Harrison Trst, J.M. Harr does not object to ConocoPhillips Company drilling the San Juan 30-5 Unit 85N at the current non-standard location Unit F (SENW), 2140' FSL & 2140' FEL, Sec. 36, T30N, R5W in Rio Arriba County, New Mexico. API # 30-039-30760

Working Interest Owner

.

Date

.

ConocoPhillips

June 4, 2009

Mar Oil & Gas Corporation Attn: M. A. Romero PO Box 5155 Santa Fe, NM 87502

Re: San Juan 30-5 Unit 85N Unit F (SENW), 2140' FSL & 2140' FEL, Sec. 36, T30N, R5W Rio Arriba Co., New Mexico API # - 30-039-30760

Dear Mar Oil & Gas Corporation:

Attached you will find a copy of our NSL (non-standard location) application to the NMOCD office in Santa Fe. And according to NMOCD Rule 104.E(4) be advised that **Mar Oil & Gas Corporation** has a 20 day time frame from the date this notice is received to let the NMOCD know that you have objection to have the **San Juan 30-5 Unit 85N** being drilled in the currently staked location.

Attached is a copy of the NSL application that was originally submitted to the NMOCD. If you are so inclined, please sign the attached waiver and return it to my attention either by mail at the address shown above or by fax @ 505-599-4062. If the 20 day waiting period expires the NMOCD will conclude that your company has no objection and the NSL approval will be granted to ConocoPhillips Company. If you do have objection to the staked location on this well, please advise the NMOCD and us as soon as possible. If you should have questions concerning this application please feel free to call me at 505-326-9837.

Constal Talaya

Crystal Tafoya Regulatory Technician ConocoPhillips Company

Mar Oil & Gas Corporation does not object to ConocoPhillips Company drilling the San Juan 30-5 Unit 85N at the current non-standard location Unit F (SENW), 2140' FSL & 2140' FEL, Sec. 36, T30N, R5W in Rio Arriba County, New Mexico. API # 30-039-30760

Working Interest Owner

and the second

ConocoPhillips

June 4, 2009

Navatex Energy LP c/o Zia Data Search Corp PO Drawer 2188 Roswell, NM 88202

Re: San Juan 30-5 Unit 85N Unit F (SENW), 2140' FSL & 2140' FEL, Sec. 36, T30N, R5W Rio Arriba Co., New Mexico API # - 30-039-30760

Dear Navatex Energy LP:

Attached you will find a copy of our NSL (non-standard location) application to the NMOCD office in Santa Fe. And according to NMOCD Rule 104.E(4) be advised that **Navatex Energy LP**. has a 20 day time frame from the date this notice is received to let the NMOCD know that you have objection to have the **San Juan 30-5 Unit 85N** being drilled in the currently staked location.

Attached is a copy of the NSL application that was originally submitted to the NMOCD. If you are so inclined, please sign the attached waiver and return it to my attention either by mail at the address shown above or by fax @ 505-599-4062. If the 20 day waiting period expires the NMOCD will conclude that your company has no objection and the NSL approval will be granted to ConocoPhillips Company. If you do have objection to the staked location on this well, please advise the NMOCD and us as soon as possible. If you should have questions concerning this application please feel free to call me at 505-326-9837.

Capital Talaya

Crystal Tafoya Regulatory Technician ConocoPhillips Company

Navatex Energy LP does not object to ConocoPhillips Company drilling the San Juan 30-5 Unit 85N at the current non-standard location Unit F (SENW), 2140' FSL & 2140' FEL, Sec. 36, T30N, R5W in Rio Arriba County, New Mexico. API # 30-039-30760

Working Interest Owner

## ConocoPhillips

3401 East 30<sup>th</sup> Street Farmington, NM 87402

June 4, 2009

Phillips - New Mexico Partners, L.P. Attn: Jib Accounting PO Box 1967 Houston, TX 77251-1967

Re: San Juan 30-5 Unit 85N Unit F (SENW), 2140' FSL & 2140' FEL, Sec. 36, T30N, R5W Rio Arriba Co., New Mexico API # 30-039-30760

Dear Phillips - New Mexico Partners, L.P.:

Attached you will find a copy of our NSL (non-standard location) application to the NMOCD office in Santa Fe. And according to NMOCD Rule 104.E(4) be advised that **Phillips – New Mexico Partners**, L.P. has a 20 day time frame from the date this notice is received to let the NMOCD know that you have objection to have the **San Juan 30-5 Unit 85N** being drilled in the currently staked location.

Attached is a copy of the NSL application that was originally submitted to the NMOCD. If you are so inclined, please sign the attached waiver and return it to my attention either by mail at the address shown above or by fax @ 505-599-4062. If the 20 day waiting period expires the NMOCD will conclude that your company has no objection and the NSL approval will be granted to ConocoPhillips Company. If you do have objection to the staked location on this well; please advise the NMOCD and us as soon as possible. If you should have questions concerning this application please feel free to call me at 505-326-9837.

Crystal Tafoya Regulatory Technician ConocoPhillips Company

**Phillips** – New Mexico Partners, L.P. does not object to ConocoPhillips Company drilling the San Juan 30-5 Unit 85N at the current non-standard location Unit F (SENW), 2140' FSL & 2140' FEL, Sec. 36, T30N, R5W in Rio Arriba County, New Mexico. API # 30-039-30760

Working Interest Owner

ConocoPhillips

June 4, 2009

Providence Minerals LLC 14860 Montfort Dr. Suite 209 Dallas, TX 75254

Re: San Juan 30-5 Unit 85N Unit F (SENW), 2140' FSL & 2140' FEL, Sec. 36, T30N, R5W Rio Arriba Co., New Mexico API # - 30-039-30760

Dear Providence Minerals LLC:

Attached you will find a copy of our NSL (non-standard location) application to the NMOCD office in Santa Fe. And according to NMOCD Rule 104.E(4) be advised that **Providence Minerals LLC**. has a 20 day time frame from the date this notice is received to let the NMOCD know that you have objection to have the **San Juan 30-5 Unit 85N** being drilled in the currently staked location.

Attached is a copy of the NSL application that was originally submitted to the NMOCD. If you are so inclined, please sign the attached waiver and return it to my attention either by mail at the address shown above or by fax @ 505-599-4062. If the 20 day waiting period expires the NMOCD will conclude that your company has no objection and the NSL approval will be granted to ConocoPhillips Company. If you do have objection to the staked location on this well, please advise the NMOCD and us as soon as possible. If you should have questions concerning this application please feel free to call me at 505-326-9837.

Comptal Tapaya

Crystal Tafoya Regulatory Technician ConocoPhillips Company

**Providence Minerals LLC** does not object to ConocoPhillips Company drilling the San Juan 30-5 Unit 85N at the current non-standard location Unit F (SENW), 2140' FSL & 2140' FEL, Sec. 36, T30N, R5W in Rio Arriba County, New Mexico. API # 30-039-30760

Working Interest Owner

# ConocoPhillips

3401 East 30<sup>th</sup> Street Farmington, NM 87402

June 4, 2009

Rio Aribagas LTD c/o Eddye Dreyer Mgmt Co Agent 4925 Greenville Ave Ste 900 Dallas, TX 75206

Re: San Juan 30-5 Unit 85N Unit F (SENW), 2140' FSL & 2140' FEL, Sec. 36, T30N, R5W Rio Arriba Co., New Mexico API # - 30-039-30760

Dear Rio Aribagas LTD:

Attached you will find a copy of our NSL (non-standard location) application to the NMOCD office in Santa Fe. And according to NMOCD Rule 104.E(4) be advised that **Rio Aribagas LTD**. has a 20 day time frame from the date this notice is received to let the NMOCD know that you have objection to have the **San Juan 30-5 Unit 85N** being drilled in the currently staked location.

Attached is a copy of the NSL application that was originally submitted to the NMOCD. If you are so inclined, please sign the attached waiver and return it to my attention either by mail at the address shown above or by fax @ 505-599-4062. If the 20 day waiting period expires the NMOCD will conclude that your company has no objection and the NSL approval will be granted to ConocoPhillips Company. If you do have objection to the staked location on this well, please advise the NMOCD and us as soon as possible. If you should have questions concerning this application please feel free to call me at 505-326-9837.

Constal Talaya

Crystal Tafoya Regulatory Technician ConocoPhillips Company

Rio Aribagas LTD does not object to ConocoPhillips Company drilling the San Juan 30-5 Unit 85N at the current non-standard location Unit F (SENW), 2140' FSL & 2140' FEL, Sec. 36, T30N, R5W in Rio Arriba County, New Mexico. API # 30-039-30760

Working Interest Owner

ConocoPhillips

June 4, 2009

Ruth Zimmerman Trust 842 Muirlands Vista Way La Jolla, CA 92037

Re: San Juan 30-5 Unit 85N Unit F (SENW), 2140' FSL & 2140' FEL, Sec. 36, T30N, R5W Rio Arriba Co., New Mexico API # - 30-039-30760

Dear Ruth Zimmerman Trust:

Attached you will find a copy of our NSL (non-standard location) application to the NMOCD office in Santa Fe. And according to NMOCD Rule 104.E(4) be advised that **Ruth Zimmerman Trust**. has a 20 day time frame from the date this notice is received to let the NMOCD know that you have objection to have the **San Juan 30-5 Unit 85N** being drilled in the currently staked location.

Attached is a copy of the NSL application that was originally submitted to the NMOCD. If you are so inclined, please sign the attached waiver and return it to my attention either by mail at the address shown above or by fax @ 505-599-4062. If the 20 day waiting period expires the NMOCD will conclude that your company has no objection and the NSL approval will be granted to ConocoPhillips Company. If you do have objection to the staked location on this well, please advise the NMOCD and us as soon as possible. If you should have questions concerning this application please feel free to call me at 505-326-9837.

Constal Talonge

Crystal Tafoya Regulatory Technician ConocoPhillips Company

Ruth Zimmerman Trust does not object to ConocoPhillips Company drilling the San Juan 30-5 Unit 85N at the current non-standard location Unit F (SENW), 2140' FSL & 2140' FEL, Sec. 36, T30N, R5W in Rio Arriba County, New Mexico. API # 30-039-30760

Working Interest Owner

## ConocoPhillips

3401 East 30<sup>th</sup> Street Farmington, NM 87402

June 4, 2009

Thomas P Tinnin 2303 Candelaria Rd NW Albuguergue, NM 87107

Re: San Juan 30-5 Unit 85N Unit F (SENW), 2140' FSL & 2140' FEL, Sec. 36, T30N, R5W Rio Arriba Co., New Mexico API # - 30-039-30760

Dear Thomas P Tinnin:

Attached you will find a copy of our NSL (non-standard location) application to the NMOCD office in Santa Fe. And according to NMOCD Rule 104.E(4) be advised that **Thomas P Tinnin**. has a 20 day time frame from the date this notice is received to let the NMOCD know that you have objection to have the **San Juan 30-5 Unit 85N** being drilled in the currently staked location.

Attached is a copy of the NSL application that was originally submitted to the NMOCD. If you are so inclined, please sign the attached waiver and return it to my attention either by mail at the address shown above or by fax @ 505-599-4062. If the 20 day waiting period expires the NMOCD will conclude that your company has no objection and the NSL approval will be granted to ConocoPhillips Company. If you do have objection to the staked location on this well, please advise the NMOCD and us as soon as possible. If you should have questions concerning this application please feel free to call me at 505-326-9837.

Constal Tak

Crystal Tafoya Regulatory Technician ConocoPhillips Company

Thomas P Tinnin does not object to ConocoPhillips Company drilling the San Juan 30-5 Unit 85N at the current non-standard location Unit F (SENW), 2140' FSL & 2140' FEL, Sec. 36, T30N, R5W in Rio Arriba County, New Mexico. API # 30-039-30760

Working Interest Owner

ConocoPhillips

June 4, 2009

Tinmil A NM LLC c/o Tinnin Law Firm 500 Marquette NW Ste 1300 Albuquerque, NM 87102

Re: San Juan 30-5 Unit 85N Unit F (SENW), 2140' FSL & 2140' FEL, Sec. 36, T30N, R5W Rio Arriba Co., New Mexico API # - 30-039-30760

Dear Tinmil A NM LLC:

Attached you will find a copy of our NSL (non-standard location) application to the NMOCD office in Santa Fe. And according to NMOCD Rule 104.E(4) be advised that **Tinmil A NM LLC** has a 20 day time frame from the date this notice is received to let the NMOCD know that you have objection to have the **San Juan 30-5 Unit 85N** being drilled in the currently staked location.

Attached is a copy of the NSL application that was originally submitted to the NMOCD. If you are so inclined, please sign the attached waiver and return it to my attention either by mail at the address shown above or by fax @ 505-599-4062. If the 20 day waiting period expires the NMOCD will conclude that your company has no objection and the NSL approval will be granted to ConocoPhillips Company. If you do have objection to the staked location on this well, please advise the NMOCD and us as soon as possible. If you should have questions concerning this application please feel free to call me at 505-326-9837.

Constal Taloya

Crystal Tafoya Regulatory Technician ConocoPhillips Company

Tinmil A NM LLC does not object to ConocoPhillips Company drilling the San Juan 30-5 Unit 85N at the current non-standard location Unit F (SENW), 2140' FSL & 2140' FEL, Sec. 36, T30N, R5W in Rio Arriba County, New Mexico. API # 30-039-30760

Working Interest Owner

ConocoPhillips

June 4, 2009

Williams Production Company c/o D. Bird NXEDD327924 PO Box 3102 Tulsa, OK 74101

Re: San Juan 30-5 Unit 85N Unit F (SENW), 2140' FSL & 2140' FEL, Sec. 36, T30N, R5W Rio Arriba Co., New Mexico API # - 30-039-30760

Dear Williams Production Company:

Attached you will find a copy of our NSL (non-standard location) application to the NMOCD office in Santa Fe. And according to NMOCD Rule 104.E(4) be advised that **Williams Production Company**. has a 20 day time frame from the date this notice is received to let the NMOCD know that you have objection to have the **San Juan 30-5 Unit 85N** being drilled in the currently staked location.

Attached is a copy of the NSL application that was originally submitted to the NMOCD. If you are so inclined, please sign the attached waiver and return it to my attention either by mail at the address shown above or by fax @ 505-599-4062. If the 20 day waiting period expires the NMOCD will conclude that your company has no objection and the NSL approval will be granted to ConocoPhillips Company. If you do have objection to the staked location on this well, please advise the NMOCD and us as soon as possible. If you should have questions concerning this application please feel free to call me at 505-326-9837.

Copital Takya

Crystal Tafoya Regulatory Technician ConocoPhillips Company

Williams Production Company does not object to ConocoPhillips Company drilling the San Juan 30-5 Unit 85N at the current non-standard location Unit F (SENW), 2140' FSL & 2140' FEL, Sec. 36, T30N, R5W in Rio Arriba County, New Mexico. API # 30-039-30760

.

Working Interest Owner

÷