ſ		FTEW
DATE I	N/1/30/09 SUSPEN	
	/ /	
		NEW MEXICO OIL CONSERVATION DIVISION - Engineering Bureau - 1220 South St. Francis Drive, Santa Fe, NM 87505 Lute Mountain # 42
		ADMINISTRATIVE APPLICATION CHECKLIST 30-045-29358
		ANDATORY FOR ALL ADMINISTRATIVE APPLICATIONS FOR EXCEPTIONS TO DIVISION RULES AND REGULATIONS
Appli	ication Acronym	WHICH REQUIRE PROCESSING AT THE DIVISION LEVEL IN SANTA FE
	[DHC-Dow [PC-Pa	ndard Location] [NSP-Non-Standard Proration Unit] [SD-Simultaneous Dedication] nhole Commingling] [CTB-Lease Commingling] [PLC-Pool/Lease Commingling] ool Commingling] [OLS - Off-Lease Storage] [OLM-Off-Lease Measurement] [WFX-Waterflood Expansion] [PMX-Pressure Maintenance Expansion] [SWD-Salt Water Disposal] [IPI-Injection Pressure Increase] lified Enhanced Oil Recovery Certification] [PPR-Positive Production Response]
[1]	TYPE OF AF [A]	[SWD-Salt Water Disposal] [IPI-Injection Pressure Increase] Iified Enhanced Oil Recovery Certification] [PPR-Positive Production Response] PPLICATION - Check Those Which Apply for [A] Location - Spacing Unit - Simultaneous Dedication NSL NSP SD
	Check [B]	Commingling - Storage - Measurement DHC CTB PLC PC OLS OLM Injection - Disposal - Pressure Increase - Enhanced Oil Recovery WFX PMX SWD IPI EOR PPR
	[C]	Injection - Disposal - Pressure Increase - Enhanced Oil Recovery
	[D]	Other: Specify Amendment to Current DHC
[2]	NOTIFICAT [A]	ION REQUIRED TO: - Check Those Which Apply, or E Does Not Apply Working, Royalty or Overriding Royalty Interest Owners
	[B]	Offset Operators, Leaseholders or Surface Owner
	[C]	Application is One Which Requires Published Legal Notice
	[D]	Notification and/or Concurrent Approval by BLM or SLO U.S. Bureau of Land Management - Commissioner of Public Lands, State Land Office
	[E]	For all of the above, Proof of Notification or Publication is Attached, and/or,
	[F]	Waivers are Attached

[3] SUBMIT ACCURATE AND COMPLETE INFORMATION REQUIRED TO PROCESS THE TYPE OF APPLICATION INDICATED ABOVE.

[4] **CERTIFICATION:** I hereby certify that the information submitted with this application for administrative approval is accurate and complete to the best of my knowledge. I also understand that **no action** will be taken on this application until the required information and notifications are submitted to the Division.

Note: Statement must be completed by an individual with managerial and/or supervisory capacity.

Patsy Clugston	fatsu	Chist	Sr. Regulatory Specialist	11/25/09
Print or Type Name	Signature	0	Title	Date
			clugspl@conocophillips.	com

e-mail Address

Burlington Resources Oil & Gas, LP

3401 East 30th Street Farmington, NM 87402

HE4024-A

November 25, 2009

NMOCD 1220 South St. Francis Drive Santa Fe, New Mexico 87505

> Amend DHC – 4024 Ute Mountain Ute #42 – API – 30-045-29358

Dear Sirs:

On 11/25/09 we submitted a sundry to the Bureau of Land Management changing one of the zones completed on this well from the WC Barker Dome Hermosa to the Honaker Trail and Ismay. The actual perforations have not changed, just the name the zones. This name change is to comply with the Ute Mtn Ute Tribe and Durango BLM's naming conventions. See the attached plat for with the correct pool name.

The zones currently completed in this well are the Barker Dome: Desert Creek; Barker Dome: Ismay; Barker Dome: Akah; and the Honaker Trail. The new-allocation percentages are also attached. The Allocation is 58% Desert Creek, 20% Ismay and 22% Honaker Trail with the Ismay plugged back, so no percentage will be allocated to that zone. Please make the poted changes to your records.

Thanks for your help/and if you should have questions call me at 505-326-9518.

Sincerely, ConocoPhillips Company

aton Clugot

Patsy Clugston Regulatory Specialist

District I 1025 N. French Dr., Hobbs, NM 88240	State of New Mexico	Form C-10: Permit 4425:
Phone.(505) 393-6161 Fax:(505) 393-0720	Energy, Minerals and Natural Resources	
<u>District II</u> 1301 W. Grand Ave., Artesia, NM 88210 Phone:(505) 748-1283 Fax:(505) 748-9720 District III	Oil Conservation Division 1220 S. St Francis Dr.	RCVD OCT 8 '08
1000 Rto Brazos Rd., Aztec, NM 87410 Phone:(505) 334-6178 Fax:(505) 334-6170	Santa Fe, NM 87505	OIL CONS. DIV.
D <u>istrict IV</u> 1220 S. Si Francis Dr., Santa Fe, NM 87505 Phone:(505) 476-3470 Fax:(505) 476-3462		dist. 3

WELL LOCATION AND ACREAGE DEDICATION PLAT

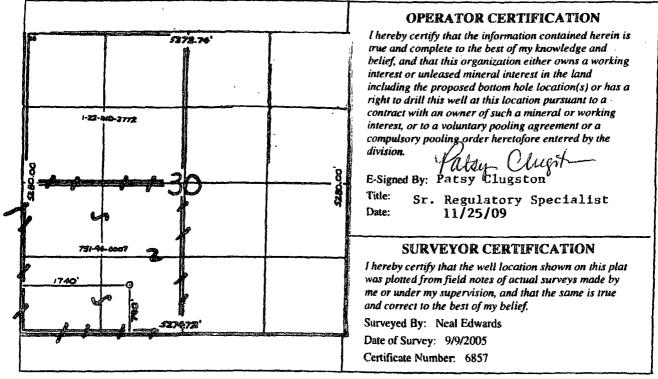
t. API Number 30-045-29358	2. Pool Code Honaker	3. Pool Name Trail
4. Property Code	5. Property Name	6. Well No.
18725	UTE MOUNTAIN UTE	042
7, OGRID No.	8. Operator Name	9. Elevation
14538	BURLINGTON RESOURCES OIL & GAS CO	MPANY LP 6827

10. Surface Location											
UL - Loi	Section	Township	Range	Lot Idn	Feet From	N/S Line	Feet From	E/W Line	County	l	
	30	32N	14W		790	S	1740	W	SAN JUAN		
					and the second division of the second divisio	the second s				/	

11. Bottom Hole Location If Different From Surface

		A	T. DOLLOUI	ATONC TWO	CURCHCOME NE LIN	ucteme pi	I ORI DRI RECE		
UL - Lot Section Township Range		Lot Idn	Feet From	N/S Line	Feet From	E/W Line	County		
12. Dedicated Acres			oint or Infill	14	. Consolidation (lode		15. Order No.	

NO ALLOWABLE WILL BE ASSIGNED TO THIS COMPLETION UNTIL ALL INTERESTS HAVE BEEN CONSOLIDATED OR A NON-STANDARD UNIT HAS BEEN APPROVED BY THE DIVISION



District [

1625 N. French Dr., Hobbs, NM 88240 Phone: (505) 393-6161 Fax. (505) 393-0720 District II

1301 W. Grand Ave., Artesia, NM 88210 Phone:(505) 748-1283 Fax.(505) 748-9720

District III

1000 Rio Brazos Rd., Aztec, NM 87410 Phone: (505) 334-6178 Fax. (505) 334-6170 District IV

1220 S. St Francis Dr., Santa Fe, NM 87505 Phone:(505) 476-3470 Fax:(505) 476-3462

Energy, Minerals and Natural Resources Oil Conservation Division

State of New Mexico

1220 S. St Francis Dr.

Santa Fe. NM 87505

WELL LOCATION AND ACREAGE DEDICATION PLAT

1. API Number	2. Pool Code	3. Poo	Name			
30-045-29358	96353	BARKER DOME;D	ESERT CREEK (G)			
4. Propeny Code 18725	1	5. Propeny Name UTE MOUNTAIN UTE				
7 OGRID No.	1	tor Name	9. Elevation			
14538		S OIL & GAS COMPANY LP	6827			

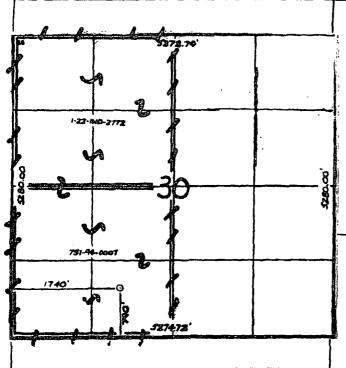
10. Surface Location										
UL - Lot	Section	Township	Range	Lot Idn	Feet From	N/S Line	Feet From	E/W Line	County	
	30	32N	14W		790	S	1740	w	SAN JUAN	l

11. Bottom Hole Location If Different From Surface

	The Doctor Hole Docation in Different From Surface											
UL - Lot	Section	Township	Range	Lot	Idn	Feet From	N/S Line		Feet From	E/W Line	County	
12. Dedi 32.0	cated Acres $\omega 2$	13.1	loint or Infill		14	. Consolidation (Code			15. Order No.		

NO ALLOWABLE WILL BE ASSIGNED TO THIS COMPLETION UNTIL ALL INTERESTS HAVE BEEN CONSOLIDATED OR A NON-STANDARD UNIT HAS BEEN APPROVED BY THE DIVISION

division.



OPERATOR CERTIFICATION

I hereby certify that the information contained herein is true and complete to the best of my knowledge and belief, and that this organization either owns a working interest or unleased mineral interest in the land including the proposed bottom hole location(s) or has a right to drill this well at this location pursuant to a contract with an owner of such a mineral or working interest, or to a voluntary pooling agreement or a compulsory pooling order heretofore entered by the

Fatsy Clust E-Signed By: Patsy Clugston

Sr. Regulatory Specialist Title: 1/15/07 Date:

SURVEYOR CERTIFICATION

I hereby certify that the well location shown on this plat was plotted from field notes of actual surveys made by me or under my supervision, and that the same is true and correct to the best of my belief.

Surveyed By: Neal Edwards

Date of Survey: 9/9/2005

Certificate Number: 6857

District 1

1625 N. French Dr., Hobbs, NM 88240 Phone (505) 393-6161 Fax:(505) 393-0720

District II

1301 W. Grand Ave., Artesia, NM 88210 Phone (505) 748-1283 Fax: (505) 748-9720

Distnet III

1000 Rio Brazos Rd., Aztec, NM 87410 Phone:(505) 334-6178 Fax.(505) 334-6170 District IV

District Ty

1220 S. St Francis Dr., Santa Fe, NM 87505 Phone:(505) 476-3470 Fax⁽⁵⁰⁵⁾ 476-3462

State of New Mexico Energy, Minerals and Natural Resources Oil Conservation Division 1220 S. St Francis Dr. Santa Fe, NM 87505

WELL LOCATION AND ACREAGE DEDICATION PLAT

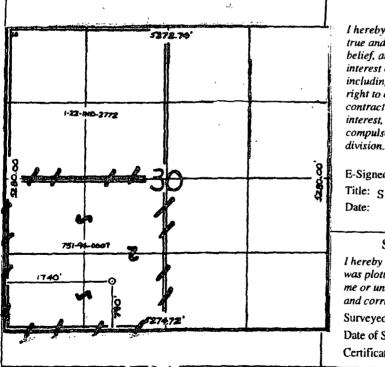
	1. API Number	2. Pool Code	3. Poo	l Name			
	30-045-29358	96354	BARKER DOME; ISMAY (G)				
1	4. Property Code	5. Proper	ny Name	6. Well No.			
	18725	UTE MOUN	UTE MOUNTAIN UTE				
	7 OGRID No.	8. Opera	8. Operator Name				
	14538	BURLINGTON RESOURCES	SOIL & GAS COMPANY LP	6827			

10. Surface Location										
UL - Lot	Section	Township	Range	Lot Idn	Feet From	N/S Line	Feet From	E/W Line	County	l
	30	32N	14W		790	S	1740	w	SAN JUAN	

11. Bottom Hole Location If Different From Surface

UL - Lot Section T		Township	Range	Range Lot I		Feet From	N/S Line		Feet From	E/W Line	County
12. Dedicated Acres			omt or Infill		14	, Consolidation (Code			15. Order No.	
160.00 Sw/4		·				_					

NO ALLOWABLE WILL BE ASSIGNED TO THIS COMPLETION UNTIL ALL INTERESTS HAVE BEEN CONSOLIDATED OR A NON-STANDARD UNIT HAS BEEN APPROVED BY THE DIVISION



OPERATOR CERTIFICATION

I hereby certify that the information contained herein is true and complete to the best of my knowledge and belief, and that this organization either owns a working interest or unleased mineral interest in the land including the proposed bottom hole location(s) or has a right to drill this well at this location pursuant to a contract with an owner of such a mineral or working interest, or to a voluntary pooling agreement or a compulsory pooling order heretofore entered by the

Patsy Clugston

E-Signed By: Patsy Clug

Title: Sr. Regulatory Specialist Date: 1/15/07

SURVEYOR CERTIFICATION

I hereby certify that the well location shown on this plat was plotted from field notes of actual surveys made by me or under my supervision, and that the same is true and correct to the best of my belief.

Surveyed By: Neal Edwards

Date of Survey: 9/9/2005 Certificate Number: 6857

District 1

1625 N. French Dr., Hobbs, NM 88240 Phone:(505) 393-6161 Fax:(505) 393-0720

District II

1301 W. Grand Ave., Artesia, NM 88210 Phone:(505) 748-1283 Fax:(505) 748-9720

District III

1000 Rio Brazos Rd., Aztec, NM 87410 Phone.(505) 334-6178 Fax.(505) 334-6170 District_IV

DISTRICT

1220 S. St Francis Dr., Santa Fe, NM 87505 Phone: (505) 476-3470 Fax: (505) 476-3462

State of New Mexico Energy, Minerals and Natural Resources Oil Conservation Division 1220 S. St Francis Dr. Santa Fe, NM 87505

WELL LOCATION AND ACREAGE DEDICATION PLAT

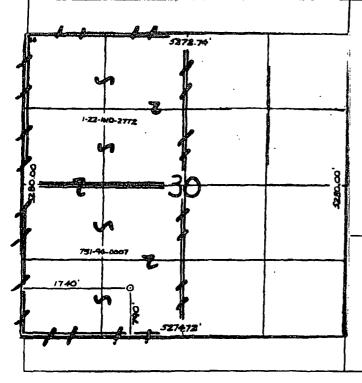
ļ	1. API Number	2. Pool Code	iol Name I-UPPER BARKER CREEK		
	30-045-29358	96352			
ſ	4. Property Code	5. Proper	6. Well No.		
	18725	UTE MOUN	042		
ſ	7. OGRID No.	8. Operat	9. Elevation		
	14538	BURLINGTON RESOURCES	6827		

10. Surface Location										
UL Lot	Section	Township	Range	Lot Idn	Feet From	N/S Line	Feet From	E/W Line	County	
	30	32N	14W		790	S	1740	w	SAN JUAN	

11. Bottom Hole Location If Different From Surface

Different i fom Bufface										
UL - Lot	Section	Township	Range	Lot Idn	Feet From	N/S Line	Feet From	E/W Line	County	
12. Dedicated Acres 320.00 W/2		1	foint or Infill	14	. Consolidation (dation Code 15. Order No.				

NO ALLOWABLE WILL BE ASSIGNED TO THIS COMPLETION UNTIL ALL INTERESTS HAVE BEEN CONSOLIDATED OR A NON-STANDARD UNIT HAS BEEN APPROVED BY THE DIVISION



OPERATOR CERTIFICATION

I hereby certify that the information contained herein is true and complete to the best of my knowledge and belief, and that this organization either owns a working interest or unleased mineral interest in the land including the proposed bottom hole location(s) or has a right to drill this well at this location pursuant to a contract with an owner of such a mineral or working interest, or to a voluntary pooling agreement or a compulsory pooling order heretofore entered by the division.

uertr Patsy Clugston

E-Signed By: Patsy Clugston Title: Sr. Regulatory Specialist Date: 1/15/07

SURVEYOR CERTIFICATION

I hereby certify that the well location shown on this plat was plotted from field notes of actual surveys made by me or under my supervision, and that the same is true and correct to the best of my belief.

Surveyed By: Neal Edwards Date of Survey: 9/9/2005 Certificate Number: 6857 Form C-102 Permit 44255

Commingle SURFACE Type of Cor NEW DRII	P F R D A D	Distribution: BLM 4 Copies Regulatory Accounting Well File Revised: March 9, 2006 Status PRELIMINARY FINAL REVISED Date: 11/20/2009 API No. 30-045-29358 DHC No. DHC4024AZ Lease No. 751-94-0007								
Well Name				· · · · · · · · · · · · · · · · ·		W	Vell No.			
Ute Mounta Unit Letter		Townshij T032N	Range R014W	Footag 790' FSL & 17			#42 County, State San Juan County, New Mexico			
-	Completion Date Test Method HISTORICAL I FIELD TEST PROJECTED OTHER									
Barker D	MATION Dome Hona Trail	ıker	GAS 27 MCFD	PERCENT 22%	COND	ENSATE	E PERCENT 22%			
Barker Do	me Desert	Creek	71 MCFD	58%		×				
Barker	Dome Ism	ay	24 MCFD	20%			20%			
122 JUSTIFICATION OF ALLOCATION: Justification for this allocation is based on spinner log dated from 1997 test.										
APPROVEI) BY		DATE	TITLE			PHONE			
x		ug Engineer								
Bill Akwari										
x Lana	lis to	land	11/20/	69 Engineerin	g Tech.		505-326-9743			
Kandis R	oland									