

SUPPLEMENTAL INFORMATION

energy corporation-

January 13, 2004

JAN 15 2004

Oil Conservation Division 1220 S. Saint Francis Drive

Santa Fe, NM 87505

Oil Conservation Division 1220 South St. Francis Drive Santa Fe, NM 87505

Attention: Mr. Mike Stogner

RE: Application for Administrative Approval of Unorthodox Location Featherhoser State #1 1980' FNL & 2310' FEL, Unit F Section 20-T15S-R33E Eddy County, New Mexico

Dear Mike:

Please accept the enclosed copies of the Return Receipts as proof that notice has been given to the owners of record and/or operators of the offset proration units to the above referenced location. The notice to Colorado Oil Co., Inc. was returned undeliverable. I have enclosed copies of the State Land Office records showing that they are the current lessee and their address of record. Should you need anything further, please call.

Sincerely,


Rayo Milla


Raye Miller Land Department

. .


Enclosures

RM/mp



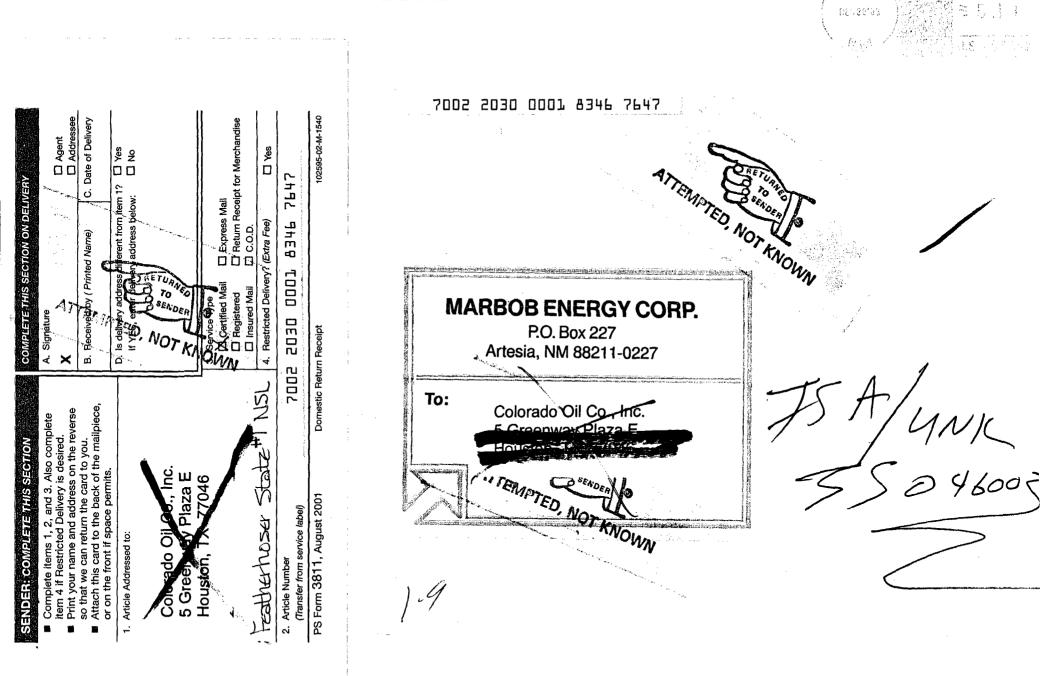


X



 SENDER: COMPLETE THIS SECTION Complete items 1, 2, and 3. Also complete item 4 if Restricted Delivery is desired. Print your name and address on the reverse so that we can return the card to you. Attach this card to the back of the mailpiece, or on the front if space permits. 1. Article Addressed to: 	COMPLETE THIS SECTION ON DELIVERY A. Signature X B. Received by (Printed Name) C. Date of E D. Is delivery address different from item 1? YES, enter delivery address below:
WTG Exploration, Inc. 401 W. Wadley Ave. Midland, TX 79705	If YES, enter delivery address below: No
Featherhoser State#1 NSL	Insured Mail C.O.D. A. Restricted Delivery? (Extra Fee) Yes
2. Article Number (Transfer from service label) 7002	2030 0001 8346 7654
	Return Receipt 102595-02

•



میں میں انہوں

		$x = e^{-\frac{1}{2}}$	
STATE LAND	OFFICE		
Lease Inform	ation Lessee Information		
1984 (Contraction)	d details		
1993 - A.			
Section:	30 Township: 15S Rang	ge: 33E	
Example	: 33 09S	26E	
	Search	Post a comment!	
30 Records	s found.		
Printer frier	ndly version!		
Section's R	Rental Rate: \$0.50		

Unit Letter	Lot	Tract	Qtr/Qtr	Surface Owner	Sub Surface Owner	Acreage	Lease Number	Lease Type	Link	County	Land Restriction	Land Remarks
A			NE4NE4	State	State	40.00	<u>B0-8942-0004</u>	Oil and Gas	O	Lea		
							<u>GM-2521-</u> 0000	Grazing	0	Lea		
в			NW4NE4	State	State	40.00	<u>B0-8942-0004</u>	Oil and Gas	0	Lea		
							<u>GM-2521-</u> 0000	Grazing	0	Lea		
с			NE4NW4	State	State	40.00	<u>B0-8942-0004</u>	Oil and Gas	0	Lea		
							<u>GM-2521-</u> 0000	Grazing	9	Lea		
D	1			State	State	39.56	B0-8942-0004	Oil and Gas	0	Lea		
							<u>GM-2521-</u> 0000	Grazing	0	Lea		
E	2			State	State	39.6	<u>B0-8942-0004</u>	Oil and Gas	0	Lea		
							<u>GM-2521-</u> 0000	Grazing	0	Lea		
F			SE4NW4	State	State	40.00	<u>B0-8942-0004</u>	Oil and Gas	0	Lea	1	
							<u>GM-2521-</u> 0000	Grazing	0	Lea		
G			SW4NE4	State	State	40.00 ²	<u>B0-8942-0004</u>	Oil and Gas	0	Lea		
							<u>GM-2521-</u> 0000	Grazing	0	Lea		
н			SE4NE4	State	State	40.00	<u>B0-8942-0004</u>	Oil and Gas	0	Lea		
							<u>GM-2521-</u> 0000	Grazing	0	Lea		
1			NE4SE4	State	State	40.00	<u>GM-2521-</u> 0000	Grazing	0	Lea		
J			NW4SE4	State	State	40.00	<u>GM-2521-</u> 0000	Grazing	0	Lea		

к		NE4SW4	State	State	40.00	<u>B0-8942-0004</u>	Oil and Gas	0	Lea
						<u>GM-2521-</u> 0000	Grazing	0	Lea
L	3		State	State	39.64	<u>B0-8942-0004</u>	Oil and Gas	0	Lea
						<u>GM-2521-</u> 0000	Grazing	0	Lea
м	4		State	State	39.68	<u>B0-8942-0004</u>	Oil and Gas	0	Lea
						<u>GM-2521-</u> 0000	Grazing	0	Lea
N		SE4SW4	State	State	40.00	<u>B0-8942-0004</u>	Oil and Gas	0	Lea
						<u>GM-2521-</u> 0000	Grazing	0	Lea
0		SW4SE4	State	State	40.00	<u>B0-8942-0004</u>	Oil and Gas	0	Lea
						<u>GM-2521-</u> 0000	Grazing	0	Lea
Р		SE4SE4	State	State	40.00	B0-8942-0004	Oil and Gas	0	Lea
	\uparrow			1	-	<u>GM-2521-</u> 0000	Grazing	0	Lea
1		L	·				L	L	<u>I</u>

1997 - LL

5 22

And a first second second for the second s

If you have any questions about the data or this site please contact Joe Mraz (<u>jmraz@slo.state.nm.us</u>) of the State Land Office. Site maintained by the PRRC, webmaster gotech@prrc.nmt.edu

STATE LAND	<u>Lessee_Inform</u>	ation Matio		
Lease Prefix: Example:	B0 Number:	8942 Assignment: 1234	4 Ogrid Number:	Company Name: Joe Smith
			w Instructions	 t a comment!

14 Records found.

Printer friendly version

Ogrid ID: <u>562</u>	8 <u>3</u> Co	mpany	Name	e: (COLORADO OIL (CO INC Lease Num	ber B0-89	42-0004	
Total Acres:	: 558.48		Assigned From:		Lease Te		10 year lease term 1/8th roy		
Issue Date:	1/10/1941		Termination Date:	Active	Termination Reason:				
Billing Frequency:			Min Annual Rent:	\$ 139.62	Rent Per Acre:		\$ 0.25		
Bill To:		ORADO NC	OIL		Last Bill Date:	12/11/2003	Next Bill (Date:	1/10/2005
Escalation:	0				Current Term:	Extended Primary Term	Prod Stat	•	Producing
	Range 33E	Sect 30	UL D L M A B	Lo 1 2 3 4	St Tr Acreage 39.56 39.64 39.68 40 40		lect UL	Lot Tr A F G H K N O	Acreage 40 🔮 40 🔮 40 🔮 40 🔮 40 🔮 40 🔮
			С		40 🦉			Ρ	40 Ŏ

SIAI	ELA	ND O				
	Lease	<u>Information</u>	Land	<u>Details</u>	<u>Operator</u>	Listing
	Q:	erator				
	- (O) (S	alls -				

Printer friendly version!

Post a comment!

56283	Last Modified	5/25/1994					
COLORADO OIL CO.INC	Effective:	4/27/1994					
SLO							
5 GREENWAY PLAZA E							
HOUSTON	State	тх					
77046	Country	U.S.A.					
	Fax						
•							
	COLORADO OIL CO INC SLO 5 GREENWAY PL/ HOUSTON	Sold Modified COLORADO OIL CO INC Effective: SLO					

If you have any questions about the data or this site please contact Joe Mraz (jmraz@slo.state.nm.us) of the State Land Office. Site maintained by the PRRC, webmaster gotech@prrc.nmt.edu