ARCO Oil and Gas Company Western District Post Office Box 1610 Mildiand, TX 79702 Telephone (915) 688-5200

OIL CONSERVED ON DIVISION RECEIVED



'92 OCT 2 PM 9 03

September 24, 1992

а <sup>а</sup>

Mr. William J. LeMay New Mexico Oil Conservation Division P. O. Box 2088 Santa Fe, New Mexico 87501 Mr. J. T. Sexton New Mexico Oil Conservation Division P. O. Box 1980 Hobbs, New Mexico 88240

RE: Application for Unorthodox Eumont Gas Well Location & Simultaneous Dedication (J. R. Phillips "A" #9 SW/4 Section 31, T-19S, R-37E, Lea County, NM Eumont (Yates/Seven Rivers/Queen) Gas Pool

Dear Mr. LeMay / Mr. Sexton:

ARCO Oil and Gas Company respectfully requests administrative approval for an unorthodox Eumont gas well location for the J. R. Phillips "A" #9 well located 800' FSL, 660' FWL, Section 31, T-19S, R-37E in Lea County, New Mexico. The J. R. Phillips "A" #9 is a Monument McKee gas well which ARCO is preparing to recomplete uphole to the Eumont pool. At the same time, ARCO requests simultaneous dedication of the Eumont gas production from the J. R. Phillips "A" #6 with the Eumont gas production from the J. R. Phillips "A" #9 well. The J. R. Phillips "A" #6 is a Eumont gas well currently dedicated to an existing 160-acre proration unit comprised of the SW/4 Section 31, T-19S, R-37E.

Attached are C-102 forms identifying both the existing and proposed configuration of the subject 160-acre Eumont gas proration unit. Also attached is a list of offset operators and/or co-owners for this unit, and a land plat map of the surrounding area.

ARCO Oil and Gas Company believes approval of this request will be in the interest of conservation, will protect correlative rights, and will allow for a more complete recovery of Eumont gas reserves from the subject acreage.

ARCO Oil and Gas Company is notifying the offset operators of this application by sending a copy of this application package, along with waiver to objection forms, by certified mail. If you need further information, please call me at (915) 688-5546.

Sincerely,

Kotton D. Renfro

Kevin D. Renfro Operations/Analytical Engineer

KDR:lrh cc: J. Cogburn - (Hobbs)

Attachments

# Offset Operators:

Please indicate your approval for our request as detailed in the attached package by signing the waiver form below. Please return the signed waiver in the enclosed self-addressed, stamped envelope.

Thank you for your cooperation in this matter.

# WAIVER TO OBJECTION

# ARCO OIL AND GAS COMPANY

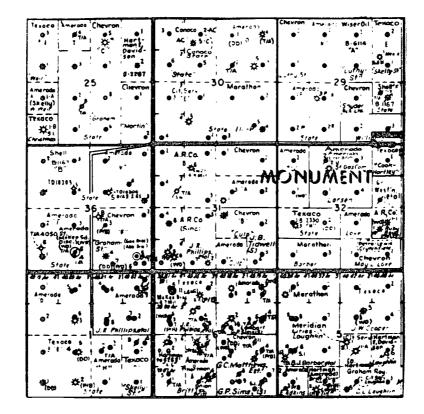
Application for an Unorthodox Eumont Gas Well Location J. R. Phillips "A" #9 and Simultaneous Dedication of Eumont Gas Production J. R. Phillips "A" #6 (existing) J. R. Phillips "A" #9 (new) Eumont Gas Pool SW/4 Section 31, T-19S, R-37E Lea County, New Mexico

I/We do hereby waive any objection to ARCO Oil and Gas Company's request for NMOCD Administrative Approval of an unorthodox well location for the J. R. Phillips "A" #9, and simultaneous dedication of Eumont gas production from the J. R. Phillips "A" #6 and #9 to an existing 160-acre proration unit.

Signed:	 
Title:	 
Company:	 <u></u>
Date:	

## ARCO OIL AND GAS COMPANY Application for an Unorthodox Eumont Gas Well Location J. R. Phillips "A" #9

Simultaneous Dedication of Eumont Gas Production J. R. Phillips "A" #6 (existing) J. R. Phillips "A" #9 (new) Eumont Gas Pool SW/4 Section 31, T19S, R37E Lea County, New Mexico



### OFFSET OPERATORS

Conoco, Inc. Doyle Hartman Meridian Oil Co. Texaco Expl. & Prod. Amerada Hess Corp. Chevron, USA Shell Western E&P, Inc. Oxy USA, Inc. Marathon Oil Submit to Appropriate District Office State Lease -4 copies Fee Lease - 3 copies

. . . .

DISTRICT I P.O. Box 1980, Hobbs, NM 88240

DISTRICT II P.O. Drawer DD, Artesia, NM 88210

DISTRICT III 1000 Rio Brazos Rd., Aztec, NM 87410

#### State of New Mexico Energy, Minerals and Natural Resources Department

Form C-162 Revised 1-1-89

.

# **OIL CONSERVATION DIVISION**

P.O. Box 2088 Santa Fe, New Mexico 87504-2088

# WELL LOCATION AND ACREAGE DEDICATION PLAT

All Distances must be from the outer boundaries of the section

AND GAS CO	OMPANY		Lease J. R.	PHILLIP	'S "A"	Well No. #9
Section 31	Towaship T-19-S	,	Range R	-37-Е	L	EA COUNTY
tion of Well:	COLIMIN					WEST
feet from the		line an	4		feet from the	line
1	-	INCLUSION				Dedicated Acreage: 160
						Acres
than one issue of	different ownership :		-	•	•	
f <u>asccessery</u>	are and tract descrip	tions which h	ive actually been	) hatebilozaco		ad-pooling, or otherprise)
-				•		
			-		contai	PERATOR CERTIFICATION hereby certify that the information ned herein in true and complete to th (my browledge and belief.
					Signat	· · ·
		↓		   +		1 Name INEERING TECHNICIAN
				1	ARC	O OIL AND GAS COMPANY
				1	· · ·	TEMBER 24, 1992
     		8		   	S	URVEYOR CERTIFICATION
6				       	on the actual super	by certify that the well location show is plat was plotted from field notes of surveys made by me or under m rison, and that the same is true an it to the best of my knowledge an
 		]		 	Date	Surveyed
				   		nure & Seal of isional Surveyor
Ì	1					cale No.
	Section 31 tion of Well: feet from the Produ YATES/' the screage dedict than one lease is of than one lease of ion, force-pooling, Yes is "no" list the own f neccessary. ble will be assigned accessary. ble will be assigned accessary. ble vill be accessary. ble v	31     T-19-S       feet from the     SOUTH       Producing Formation     YATES/7-RIVERS/QU       that croage dedicated to the subject w     than cas lease is dedicated to the well       than cas lease of different ownership files, force-pooling, etc.?     Yes       Yes     No     If a soccessary.	Section 31 Township T-19-S tion of Well: feet from the SOUTH line an Producing Formation YATES/7-RIVERS/QUEEN the acronge dedicated to the subject well by colored than one lease is dedicated to the well, outline each is than one lease of different ownership is dedicated to ion, force-pooling, etc.? Yes I no If answer is "yes" is "no" list the owners and tract descriptions which has f reconstant. be will be assigned to the well until all interests have non-standard unit, eliminating such interest, has been SECTI T-19S 6	AND GAS COMPANY     J. R.       Section 31     Township T-19-S     Range Range Range Range Range Range Range Range Range Range Range Range Range Range Range Range Range Range Range Range Range Range Range Range Range Range Range Range Range Range Range Range Range Range Range Range Range Range Range Range Range Range Range Range Range Range Range Range Range Range Range Range Range Range Range Range Range Range Range Range Range Range Range Range Range Range Range Range Range Range Range Range Range Range Range Range Range Range Range Range Range Range Range Range Range Range Range Range Range Range Range Range Range Range Range Range Range Range Range Range Range Range Range Range Range Range Range Range Range Range Range Range Range Range Range Range Range Range Range Range Range Range Range Range Range Range Range Range Range Range Range Range Range Range Range Range Range Range Range Range Range Range Range Range Range Range Range Range Range Range Range Range Range Range Range Range Range Range Range Range Range Range Range Range Range Range Range Range Range Range Range Range Range Range Range Range Range Range Range Range Range Range Range Range Range Range Range Range Range Range Range Range Range Range Range Range Range Range Range Range Range Range Range Range Range Range Range Range Range Range Range Range Range Range Range Range Range Range Range Range Range Range Range Range Range Range Range Range Range Range Range Range Range Range Range Range Range Range Range Range Range Range Range Range Range Range Range Range Range Range Range Range Range Range Range Range Range Range Range Range Range Range Range Range Range Range Range Range Range Range Range Range Range Range Range Range Range Range Range Range Range Range Range Range Range Range Range Range Range Range Range Range Range Range Range Range Range Range Range Range Range Range Range Range Range Range Range Range Range Range Range Range Range Range Range Range Range Range Range	AND GAS COMPANY       J. R. PHILLIP         Section       T-19-S       Rage         31       T-19-S       Rage         feet from the       SOUTH       line and         feet from the       SOUTH       660         Producing Formation       Pool       EUMONT GAS         the screege dedicated to the subject well by colored peacil or backure marks on the pi       the none lease is dedicated to the well, outline each and identify the ownership thereo         thes corege dedicated to the well, outline each and identify the ownership thereo       is intorespooling, ac.?         Yes       No       If answer is "yes" type of consolidation         is "no" list the owners and tract descriptions which have actually bees consolidated. (of accessary.)       SECTION 31         T-19S, R-37E       Section 31         T-19S, R-37E       6	AND GAS COMPANY       J. R. PHILLIPS "A"         Sections       T-19-S       Range         Loss of Well:       660       feet from the         feet from the       SOUTH       line and         Producing Formation       Pool       feet from the         ATES/7-RIVERS/QUEEN       Pool       feet from the         It at SOUTH       line and       660       feet from the         ATES/7-RIVERS/QUEEN       Pool       EUMONT GAS         the scrange dedicated to the analysic well by colored pencil or backure marks on the plat below.       that a consider of all ownern been costolidated on feet from the         fact form the       If answer is "yel" type of costolidation       a costolidated (Use reverse aide of feet form the interest of all ownern been costolidated or costolidated (V) communitatization, unitization, for costolidated on the well unit all interests have been costolidated (V) communitatization, for costolidated on the well unit all interest have been costolidated (V) communitatization, for costolidated on the well unit all interest have been costolidated (V) communitatization, for costolidated on the well unit all interest have been costolidated (V) communitatizion, for costolidated on the well unit all interest have been costolidated (V) communitatizion, unitization, for costolidated (V) communitatizion, for costolidated (V) communitatizion, for costolidated (V) communitatizion, unitization, for costolidated (V) communitatizion, unitization, for costolidated (V) communitatizion, unitization, for costolidated (V) communitaticon (V) costolidated (V) communitatizion, unitization, fo

, OIL CONSERVATION COMMISSION

	• •	Date	February L. 19	5
Sincloin Oil & Cap Co.	The second A. Div	1774- HAU	6	
Operator	Lease		Well No.	
Name of Producing Formation	Caoan	Pool_		
			,	

No. Acres Dedicated to the Well 360

SECTION3	TOWNSH	IP 29-South	RANGE <u>37-E</u>
0 <sup>4</sup> -33 660' ∰6	°3	1-   <i>6</i> -	
o <sup>5</sup>	<sup>7</sup> ం <sup>2</sup>	-	

I hereby certify that the information given above is true and complete to the best of my knowledge.

(1ams) Name Position Administrative Assistant Representing Sinclair Oil & Cas Co. Address P.O. Box 521 - Julse, Oklaham

(over)

																			2	
5-0	0	S S				Date						10/20193	, ,		J. OKY	-				
-ch-US	NSL: (Y/N)	M-31-195-376				Approval						31,1003-	6		Hess, Shel					
		S-T-R M- 2	pluc			Section	3					ate; AND	rs In? 700		2. Meridian amenada Hess, Shel					
			ηÇ			Unit						Release Date: -	All Waivers In?	ä	dian. (	-	2325			
	P.OLA Sand	aloc' fur	Comprising:	For The:	Unit: /	Location	PROFEL-LOLON FULL					CP1C/CM CPP1.P		NOTES:	Conce			ΥC		
	Subject Well: J. R. Phillips A	Location: SOC'FSL - (old	Size of Proration Unit:	Unit Authorized By: A-530	Number of Existing Wells in the Unit:	Name	J. R. Phillips A no. 6					Application Received: 7100	Buck Sheet In? NO		Warriers Dendure From	and marghan		PROPARE SN OLD ON		

OIL CONSER. IN DIVISION RECEIVED 92 OCT 14 PM 8 37

October 12, 1992

Unorthodox Well Location & Simultaneous Dedication

Eumont Gas Pool Lea County, New Mexico

New Mexico Oil Conservation Division P. O. Box 2088 Santa Fe, New Mexico 87504-2088

Attention: Mr. William J. LeMay, Director

Chevron U.S.A., as an offset operator, has no objection to ARCO Oil and Gas Company's application for an unorthodox gas well location for their J. R. Phillips "A" #9 in the subject pool. That location to be 800 feet FSL and 660 feet FWL, Section 31, T-19-S, R-37-E, Lea County, New Mexico. It is our further understanding that the 160 acres currently dedicated to the J. R. Phillips "A" Well No. 6 and comprising the SW/4 of Section 31 will now be dedicated to both wells.

Approved By: F. S. Godbold

Title: Engineering Supervisor, New Mexico Area

Representing: Chevron U.S.A

Date: October 12, 1992

Signed: \_\_\_\_\_\_ ST2mi) and le For FSG

8165.2

OIL CONSERVATION DIVISION RECEIVED

#### DOYLE HARTMAN

*Oil Operator* 500 N. MAIN

'92 OCT 23 AM 9 15

500 N. MAIN P.O. BOX 10426 MIDLAND. TEXAS 79702

(915) 684-4011

October 15, 1992

Certified Mail - Return Receipt Requested

Mr. William J. Lemay State of New Mexico Energy, Minerals & Natural Resources Department Oil Conservation Division P. O. Box 2088 Santa Fe, New Mexico 87504-2088

> Re: ARCO Oil and Gas Company Administrative Application for Unorthodox Location and Simultaneous Dedication Eumont (Gas) Pool J. R. Phillips "A" No. 9 800' FSL and 660' FWL Section 31, T-19-S, R-37-E Lea County, New Mexico

Gentlemen:

Reference is made to the attached notification from ARCO Oil and Gas Company dated September 24, 1992 and received by Hartman September 30, 1992, regarding ARCO's application for an unorthodox location and simultaneous dedication of the above-referenced well. The J. R. Phillips "A" No. 9 well, to be recompleted from the Monument McKee to the Eumont (Gas) pool, is located 800' FSL and 660' FWL of Section 31, T-19-S, R-37-E and would be simultaneously dedicated along with ARCO's J. R. Phillips "A" No. 6 well to the existing 160-acre non-standard Eumont (Gas) proration unit consisting of the SW/4 of Section 31, T-19-S, R-37-E, Lea County, New Mexico.

In light of the fact that ARCO's proposed recompletion does not directly offset us and we are not being encroached upon, we do not feel it is appropriate for us to object to ARCO's administrative request for a location consisting of 800' FSL and 660' FWL of Section 31, T-19-S, R-37-E. Mr. William J. Lemay October 15, 1992 Page 2

Thank you for your consideration in this matter, and please let me know if you need anything further.

Very truly yours,

DOYLE HARTMAN

- K Woon

Patrick K. Worrell Engineer

PKW/jg Attachment

cc: Mr. Kevin D. Renfro ARCO Oil and Gas Company P. O. Box 1610 Midland, Texas 79702

> Mr. James A. Davidson P. O. Box 494 Midland, Texas 79702

Gallegos Law Firm Attn: Mr. Gene Gallegos 141 East Palace Avenue Santa Fe, New Mexico 87501

Mr. Daniel S. Nutter 105 E. Alicante Santa Fe, New Mexico 87501 ARCO Oil and Gas Company Western District Post Office Box 1610 Midland, TX 79702 Telephone (915) 688-5200



September 24, 1992

Mr. William J. LeMay New Mexico Oil Conservation Division P. O. Box 2088 Santa Fe, New Mexico 87501 Mr. J. T. Sexton New Mexico Oil Conservation Division P. O. Box 1980 Hobbs, New Mexico 88240

RE: Application for Unorthodox Eumont Gas Well Location & Simultaneous Dedication U.R. Phillips "A" #9 SW/4 Section 31, T-19S, R-37E, Lea County, NM Eumont (Yates/Seven Rivers/Queen) Gas Pool

Dear Mr. LeMay / Mr. Sexton:

ARCO Oil and Gas Company respectfully requests administrative approval for an unorthodox Eumont gas well location for the J. R. Phillips "A" #9 well located 800' FSL, 660' FWL, Section 31, T-19S, R-37E in Lea County, New Mexico. The J. R. Phillips "A" #9 is a Monument McKee gas well which ARCO is preparing to recomplete uphole to the Eumont pool. At the same time, ARCO requests simultaneous dedication of the Eumont gas production from the J. R. Phillips "A" #6 with the Eumont gas production from the J. R. Phillips "A" #9 well. The J. R. Phillips "A" #6 is a Eumont gas well currently dedicated to an existing 160-acre proration unit comprised of the SW/4 Section 31, T-19S, R-37E.

Attached are C-102 forms identifying both the existing and proposed configuration of the subject 160-acre Eumont gas proration unit. Also attached is a list of offset operators and/or co-owners for this unit, and a land plat map of the surrounding area.

ARCO Oil and Gas Company believes approval of this request will be in the interest of conservation, will protect correlative rights, and will allow for a more complete recovery of Eumont gas reserves from the subject acreage.

ARCO Oil and Gas Company is notifying the offset operators of this application by sending a copy of this application package, along with waiver to objection forms, by certified mail. If you need further information, please call me at (915) 688-5546.

Sincerely,

Koton D. Renfro

Kevin D. Renfro Operations/Analytical Engineer

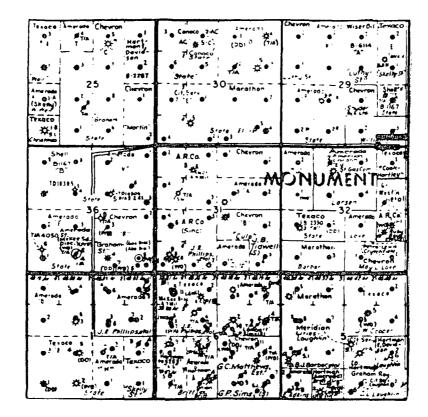
KDR:lrh cc: J. Cogburn - (Hobbs) Attachments

SEP 3'0 1992

ARCO OIL AND GAS COMPANY Application for an Unorthodox Eumont Gas Well Location J. R. Phillips "A" #9

•

Simultaneous Dedication of Eumont Gas Production J. R. Phillips "A" #6 (existing) J. R. Phillips "A" #9 (new) Eumont Gas Pool SW/4 Section 31, T19S, R37E Lea County, New Mexico



### OFFSET OPERATORS

Conoco, Inc. Doyle Hartman Meridian Oil Co. Texaco Expl. & Prod. Amerada Hess Corp. Chevron, USA Shell Western E&P, Inc. Oxy USA, Inc. Marathon Oil Submit to Appropriate District Office State Lease -4 copies Fee Lease - 3 copies

DISTRICT I P.O. Box 1980, Hobbs, NM 88240

DISTRICT II P.O. Drawer DD, Artesia, NM 88210

DISTRICT III 1000 Rio Brazos Rd., Azlec, NM 87410

#### State of New Mexico Energy, Minerals and Natural Resources Department

Ferm C-162 Revised 1-1-89

# OIL CONSERVATION DIVISION

P.O. Box 2088

Santa Fe, New Mexico 87504-2088

### WELL LOCATION AND ACREAGE DEDICATION PLAT All Distances must be from the outer boundaries of the section

perator			<del></del>	Lease		N A 17	Well No.
ARCO OIL A	IND GAS CO				PHILLIPS		#9
M	Section 31	Township T-19-	S	Range R-	-37-E	NMPM Cours	A COUNTY
ctual Footage Locati 800		SOUTH		660			WEST
round level Elev.	lest from the	cing Formation	line and	Pool	·	feet from the	Dedicated Acreage:
3586'		7-RIVERS/Q	אידידו		NT GAS		160
		ted to the subject v					Acres
2. If more 3. If more	has one lease is a	dedicated to the we	il, outline each and	identify the ow	menthip thereof (t	oth as to working inter	• •
lf answer is this form if	neccessary.	No If ners and tract descri	•	actually been c	onsolidated. (Use	<u></u>	
	•	d to the well until a eliminating such in				tion, unitization, force	d-pooling, or otherwise)
			SECTION T-19S,	-		I containe	ERATOR CERTIFICATION hereby certify that the information of herein in true and complete to the my knowledge and belief.
					1   		YN E. GILSON
							Name NEERING TECHNICIAN
						Position ARCO	OIL AND GAS COMPANY
	1				   	Compan SEPT Date	y EMBER 24, 1992
*****	   	*****			[ ] <del> </del>	SU	RVEYOR CERTIFICATION
660 ' <b>5</b> #6	.   5   1   					on this actual supervis	y certify that the well location show plat was plotted from field notes o sterveys made by me or under m on, and that the same is true an to the best of my browledge an
°			<u>]</u>		 	Date Su	rveyed
660 <b>•</b> #9							re & Seal of octal Surveyor
800			۲				

, OIL CONSERVATION COMMISSION

					Date	February	<u>2. 2952</u>
Stophin Old B	Cod Co.		1. 1.	112 11		6	•
Operator		Leas	e			Well No.	
Name of Produ	cing Form	ation <u>Cu</u>	<u> </u>	· ·	Pool.		
No. Acres Dedi	cated to th	ne Well	160	, 			
SECTION	<u> </u>	TOWNSI	IP	<u> 29-Souri</u>	3	RANGE_	<u>. 37</u>
		· · ·				· · · · · · · · · · · · · · · · · · ·	
			Į .				
				•		·	
		•					
			<u> </u>				
		-					
				·			
11	1		1				

		1 <del>.</del>	
o <sup>4</sup> ,099	°3		
o <sup>4</sup> `93 660' ∰ <sup>6</sup>			
o <sup>5</sup>	7 2. 0 0 <sup>2</sup>		
U U	00		

I hereby certify that the information given above is true and complete to the best of my knowledge.

(iama) Name Position Administrative Assistant Representing Sinclair Oil & Cas Co. Address P.O. Box 522 - Tulse, Oklahema

(over)

ARCO Oil and Gas Company Western District Post Office Box 1610 Midland, TX 79702 Telephone (915) 688-5200

OIL CONSERVATION DIVISION RECEIVED



'92 NO# 9 AM 9 28

November 3, 1992

1

---- ---

Mr. William J. LeMay New Mexico Oil Conservation Division P. O. Box 2088 Santa Fe, New Mexico 87501

 RE: Additional Information and Request for Approval 9/24/92 Application for Unorthodox Eumont Gas Well Location & Simultaneous Dedication J. R. Phillips "A" #9 SW/4 Section 31, T19S, R37E, Lea County, NM Eumont (Yates/Seven Rivers/Queen) Gas Pool

Dear Mr. LeMay:

ARCO Oil and Gas Company respectfully requested, by application to your office on 9/24/92, administrative approval for an unorthodox Eumont gas well location for the J. R. Phillips "A" #9 well located 800' FSL, 660' FWL, Section 31, T-19S, R-37E in Lea County, New Mexico. At the same time, ARCO requested simultaneous dedication of the Eumont gas production from the J. R. Phillips "A" #6 with the Eumont gas production from the J. R. Phillips "A" #9 well.

ARCO Oil and Gas Company notified the offset operators of that application by sending a copy of the application package, along with Waiver to Objection forms, by certified mail. Attached with this follow-up letter are copies of the certified mail receipts sent to all offset operators, showing that they have all received a copy of this application and have had more than 21 days to respond to either ARCO or the NMOCD. Also attached are copies of signed waiver forms from 3 of the offset operators, indicating that they have no objection to the proposed work. Since signed waivers have been received from 3 offset operators, and since all offset operators have received notice of ARCO's application by certified mail and have had sufficient time to respond to the application, and no offset operators have objected to this application, ARCO respectfully requests that the NMOCD grant prompt administrative approval of this request so that ARCO may perform the work in a timely manner.

If you need further information, please call me at (915) 688-5546.

Sincerely,

Keton D. Renfro

Kevin D. Renfro Operations/Analytical Engineer

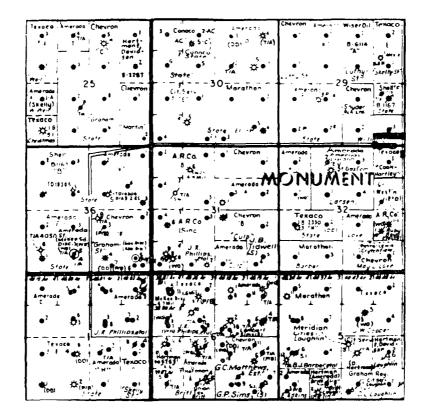
KDR:lrh

Attachments:

Certified Mail Receipts \_\_\_\_\_ Offset Operator List \_\_\_\_\_ Waiver to Objection Forms

## ARCO OIL AND GAS COMPANY Application for an Unorthodox Eumont Gas Well Location J. R. Phillips "A" #9

# Simultaneous Dedication of Eumont Gas Production J. R. Phillips "A" #6 (existing) J. R. Phillips "A" #9 (new) Eumont Gas Pool SW/4 Section 31, T19S, R37E Lea County, New Mexico



## OFFSET OPERATORS

Conoco, Inc. VDoyle Hartman Meridian Oil Co. VTexaco Expl. & Prod. Amerada Hess Corp. V Chevron, USA Shell Western E&P, Inc. Oxy USA, Inc. Marathon Oil

October 12, 1992

Unorthodox Well Location & Simultaneous Dedication

Eumont Gas Pool Lea County, New Mexico

New Mexico Oil Conservation Division P. O. Box 2088 Santa Fe, New Mexico 87504-2088

Attention: Mr. William J. LeMay, Director

Chevron U.S.A., as an offset operator, has no objection to ARCO Oil and Gas Company's application for an unorthodox gas well location for their J. R. Phillips "A" #9 in the subject pool. That location to be 800 feet FSL and 660 feet FWL, Section 31, T-19-S, R-37-E, Lea County, New Mexico. It is our further understanding that the 160 acres currently dedicated to the J. R. Phillips "A" Well No. 6 and comprising the SW/4 of Section 31 will now be dedicated to both wells.

Approved By: F. S. Godbold

Title: Engineering Supervisor, New Mexico Area

Representing: Chevron U.S.A

Date: October 12, 1992

Signed: Sizmi) and le For FSG

8165.2

Offset Operators:

Please indicate your approval for our request as detailed in the attached package by signing the waiver form below. Please return the signed waiver in the enclosed self-addressed, stamped envelope.

Thank you for your cooperation in this matter.

# WAIVER TO OBJECTION

# ARCO OIL AND GAS COMPANY

Application for an Unorthodox Eumont Gas Well Location J. R. Phillips "A" #9 and Simultaneous Dedication of Eumont Gas Production J. R. Phillips "A" #6 (existing) J. R. Phillips "A" #9 (new) Eumont Gas Pool SW/4 Section 31, T-19S, R-37E Lea County, New Mexico

I/We do hereby waive any objection to ARCO Oil and Gas Company's request for NMOCD Administrative Approval of an unorthodox well location for the J. R. Phillips "A" #9, and simultaneous dedication of Eumont gas production from the J. R. Phillips "A" #6 and #9 to an existing 160-acre proration unit.

Signed:	Comt 1 Part	
Title:	Sr Production Engineer	
Company:	TEXACO ECP Inc	
Date:	10-7-92	

#### DOYLE HARTMAN

Oil Operator

500 N. MAIN P.O. BOX 10426

#### MIDLAND, TEXAS 79702

(915) 684-4011

October 15, 1992

Certified Mail - Return Receipt Requested

Mr. William J. Lemay State of New Mexico Energy, Minerals & Natural Resources Department Oil Conservation Division P. O. Box 2088 Santa Fe, New Mexico 87504-2088

> Re: ARCO Oil and Gas Company Administrative Application for Unorthodox Location and Simultaneous Dedication Eumont (Gas) Pool J. R. Phillips "A" No. 9 800' FSL and 660' FWL Section 31, T-19-S, R-37-E Lea County, New Mexico

Gentlemen:

Reference is made to the attached notification from ARCO Oil and Gas Company dated September 24, 1992 and received by Hartman September 30, 1992, regarding ARCO's application for an unorthodox location and simultaneous dedication of the above-referenced well. The J. R. Phillips "A" No. 9 well, to be recompleted from the Monument McKee to the Eumont (Gas) pool, is located 800' FSL and 660' FWL of Section 31, T-19-S, R-37-E and would be simultaneously dedicated along with ARCO's J. R. Phillips "A" No. 6 well to the existing 160-acre non-standard Eumont (Gas) proration unit consisting of the SW/4 of Section 31, T-19-S, R-37-E, Lea County, New Mexico.

In light of the fact that ARCO's proposed recompletion does not directly offset us and we are not being encroached upon, we do not feel it is appropriate for us to object to ARCO's administrative request for a location consisting of 800' FSL and 660' FWL of Section 31, T-19-S, R-37-E. Mr. William J. Lemay October 15, 1992 Page 2

.

Thank you for your consideration in this matter, and please let me know if you need anything further.

Very truly yours,

DOYLE HARTMAN

tuck K. Wonell

Patrick K. Worrell Engineer

PKW/jg Attachment

cc: Mr. Kevin D. Renfro ARCO Oil and Gas Company P. O. Box 1610 Midland, Texas 79702

> Mr. James A. Davidson P. O. Box 494 Midland, Texas 79702

Gallegos Law Firm Attn: Mr. Gene Gallegos 141 East Palace Avenue Santa Fe, New Mexico 87501

Mr. Daniel S. Nutter 105 E. Alicante Santa Fe, New Mexico 87501 ARCO Oil and Gas Company Western District Post Office Box 1610 Midland, TX 79702 Telephone (915) 688-5200

September 24, 1992

. . .

Mr. William J. LeMay New Mexico Oil Conservation Division P. O. Box 2088 Santa Fe, New Mexico 87501 Mr. J. T. Sexton New Mexico Oil Conservation Division P. O. Box 1980 Hobbs, New Mexico 88240

RE: Application for Unorthodox Eumont Gas Well Location & Simultaneous Dedication J. R. Phillips "A" #9 SW/4 Section 31, T-19S, R-37E, Lea County, NM Eumont (Yates/Seven Rivers/Queen) Gas Pool

Dear Mr. LeMay / Mr. Sexton:

ARCO Oil and Gas Company respectfully requests administrative approval for an unorthodox Eumont gas well location for the J. R. Phillips "A" #9 well located 800' FSL, 660' FWL, Section 31, T-19S, R-37E in Lea County, New Mexico. The J. R. Phillips "A" #9 is a Monument McKee gas well which ARCO is preparing to recomplete uphole to the Eumont pool. At the same time, ARCO requests simultaneous dedication of the Eumont gas production from the J. R. Phillips "A" #6 with the Eumont gas production from the J. R. Phillips "A" #9 well. The J. R. Phillips "A" #6 is a Eumont gas well currently dedicated to an existing 160-acre proration unit comprised of the SW/4 Section 31, T-19S, R-37E.

Attached are C-102 forms identifying both the existing and proposed configuration of the subject 160-acre Eumont gas proration unit. Also attached is a list of offset operators and/or co-owners for this unit, and a land plat map of the surrounding area.

ARCO Oil and Gas Company believes approval of this request will be in the interest of conservation, will protect correlative rights, and will allow for a more complete recovery of Eumont gas reserves from the subject acreage.

ARCO Oil and Gas Company is notifying the offset operators of this application by sending a copy of this application package, along with waiver to objection forms, by certified mail. If you need further information, please call me at (915) 688-5546.

Sincerely,

D. Renfro

Kevin D. Renfro Operations/Analytical Engineer

KDR:lrh cc: J. Cogburn - (Hobbs)



SEP 3'0 1992

Attachments

ARCO OIL AND GAS COMPANY Application for an Unorthodox Eumont Gas Well Location J. R. Phillips "A" #9

• . •

Simultaneous Dedication of Eumont Gas Production J. R. Phillips "A" #6 (existing) J. R. Phillips "A" #9 (new) Eumont Gas Pool SW/4 Section 31, T19S, R37E Lea County, New Mexico

taxere bearans Chevron		Chevron 1-0-01: WISERDIL TENOCO.
Istees amoree Chevron	1 Canada 246	
ای کو ایک کر ا	1 Camero 24C 1 254 4C 1 5 C (201 ) (7/4)	
Hart Hart	AC # 5 C (7/4)	i n. n. ana t 1
ment,		
	T Ji Senocu	
1 , , , , , , , , , , , , , , , , , , ,		
	• • • •	
	TIA	withy shell 9
#-1787	State'	a
Nev		
25 0	F. Marathan	ameren Chevron Shell'r
Amerada	CillServ .	
الأسام الانمال	E et n e' e e'	
(32.04)		ا 147 8 سميري
1 A A A A A A A A A A A A A A A A A A A		ATIM TIM
	F	
TELOCO 01000	1 ' <del>8</del>	
will i - "Mortin"	the second se	اللهم فاطبه جلاها
51010	<b>₽ ● <sup>4</sup> ● <sup>1</sup> ● <sup>1</sup></b>	51010 W-1100
	the second s	The second s
	Chevron	Amerada, Amerada Tesocat
Shell Shell	ARCA · ·	
• <sup>1</sup> Brich • <sup>1</sup>		
	<u>بر</u> ا	si Gaster Coort
- B.		C ( ) ) ) / / / / / / / / / / / / / / / /
1 k .		
TD1#3#5_5	Amerida e e s	
	لم الم الم	האויאה יה איין א
5 1 State 5 11 1 State 1		المنفار فالمست
- State - Stat	∎ '** <b>●</b> O'	Lersen P
1	31 <u></u>	
	at all and Chevron	Texaco Amerana ARCA
Amerodo (LOChevron .	ARCo A	al 5 2350 a
		I ●{? ::::● ▶ ● ₩ 9# 1
and the set	(Sinc)	1 1 1 1 1 1 1 1 1 1 1 1 1 1 1 1 1 1 1
T TABAGING 37	Culp	State Leve Aug
and soldiere sal		State State
E Dier Land Groham Gen bei	Lu - Sulp J. B.	Stare Acre Hotel
a piet tere Garanam (an bei)	Lu - Sulp J. B.	Marathan Crymolyna
is a pier tar Groham that has bee	JA America Jigmell	Stare core didit
Value Start Store tal	Lu - Sulp J. B.	Merether:
Store in Conference	JR Arrende Trowell To a Arrende Trowell To	Store Lore Libber Marathan 1 3 Barnar May Lore
Store 1 College College College College	Lu - Sulp J. B.	Merether:
Siole Talan Palar I I Ala	JR Arrende Trowell To a Arrende Trowell To	Marathan • • • • • • • • • • • • • • • • • • •
State Prairie tild Broken for ter	JR Arrende Trowell To a Arrende Trowell To	Marathan • • • • • • • • • • • • • • • • • • •
Stole Part Andrew I all has	JR Arrende Trowell To a Arrende Trowell To	Merether. Survey Burney Mey Lorr Mey Lorr
Store in Control of Stores and the set	Lun Sulp J. Arren S. J. Arren	Marathan • • • • • • • • • • • • • • • • • • •
Store the formation of the second states of the sec	The second secon	Merether. Survey Burney Mey Lorr Mey Lorr
Store in Control of Co	Lun Sulp J. Arren S. J. Arren	Merether. Survey Burney Mey Lorr Mey Lorr
Americada	Lun Sulp J. Arren S. J. Arren	Merether. Survey Burney Mey Lorr Mey Lorr
American	Lun Sulp J. Arren S. J. Arren	Merether. Survey Burney Mey Lorr Mey Lorr
Arrende	Lun Sulp J. Arren S. J. Arren	Merether. Survey Burney Mey Lorr Mey Lorr
American	Lun Sulp J. Arren S. J. Arren	Merether. Survey Burney Mey Lorr Mey Lorr
American	Lun Sulp J. Arren S. J. Arren	Merether. Survey Burney Mey Lorr Mey Lorr
American	Lun Sulp J. Arren S. J. Arren	Merether. Survey Burney Mey Lorr Mey Lorr
are inde are inde	Lun Sulp J. Arren S. J. Arren	Merether. Survey Burney Mey Lorr Mey Lorr
2 2 2 2 2 2 2 2 2 2 2 2 2 2 2 2 2 2 2	Annual An	Marathan 
are sale and a sale and a sale and a sale a sa	Annual An	Marathan 
2 2 2 2 2 2 2 2 2 2 2 2 2 2 2 2 2 2 2	Annual An	Marathan 
2 2 2 2 2 2 2 2 2 2 2 2 2 2 2 2 2 2 2	Annual An	Merether. Survey Burney Mey Lorr Mey Lorr
Amereda 2 2 2 2 2 2 2 2 2 2 2 2 2 2 2 2 2 2 2	Annual An	Merether. Survey Burney Mey Lorr Mey Lorr
Amereda 2 2 2 2 2 2 2 2 2 2 2 2 2 2 2 2 2 2 2	Annual An	Merether. Survey Burney Mey Lorr Mey Lorr
2 2 2 2 2 2 2 2 2 2 2 2 2 2 2 2 2 2 2	Annual An	Merether. Survey Burney Mey Lorr Mey Lorr

#### OFFSET OPERATORS

Conoco, Inc. Doyle Hartman Meridian Oil Co. Texaco Expl. & Prod. Amerada Hess Corp. Chevron, USA Shell Western E&P, Inc. Oxy USA, Inc. Marathon Oil Submit to Appropriate District Office State Lease - 4 copies Fee Lease - 3 copies

•

Т

DISTRICT I P.O. Box 1980, Hobbe, NM 88240

DISTRICT II P.O. Drawer DD, Artesia, NM \$8210

DISTRICT III 1000 Rio Brazos Rd., Aziec, NM 87410

#### State of New Mexico Energy, Minerals and Natural Resources Department

Form C-102 Revised 1-1-89

#### OIL CONSERVATION DIVISION P.O. Box 2088

Santa Fe, New Mexico 87504-2088

WELL LOCATION AND ACREAGE DEDICATION PLAT All Distances must be from the outer boundaries of the section

County LEA COUNTY
the WEST line
160 Acres
ing interest and royalty). Hidated by communitration,
( a. forced-pooling, or otherwise)
OPERATOR CERTIFICATION I hereby certify that the information contained horein in true and complete to the best of my knowledge and belief. Signature EVELYN E. GILSON Tholed Name ENGINEERING TECHNICIAN Position ARCO OIL AND GAS COMPANY Company SEPTEMBER 24, 1992 Data
SURVEYOR CERTIFICATION I hereby certify that the well location show on this plat was plotted from field notes o social surveys made by me or under m supernison, and that the same is true an correct to the best of my boowledge an belief. Date Surveyod
Signature & Seal of Professional Surveyor Ceruficate No.

, OIL CONSERVATION COMMISLION

	·	Date_Fourier	<u>97 I. 2954</u>
States of the Con Co.	<u>م د در م مار محمد مرمع</u>	Am- 11A12 6	
Operator	Lease	Well N	ο.
Name of Producing Format	tion <u>Cucan</u>	Pool	. <u>.</u>
	•••	1	

No. Acres Dedicated to the Well 260

.

SECTION 3		17 <u>29-30361</u>	RANGE	<u>37-Ero</u> t
	- · ·			
0 <sup>4</sup> - 39 660' - 56	o <sup>3</sup>			
o <sup>5</sup>	°, °, °,			

I hereby certify that the information given above is true and complete to the best of my knowledge.

Name	()	- Williams
		ristrativo Ascistant
Represer	nting	Sincleir Gil & Cas Co.
Address	2.0.	Box 521 - Julso, Oklahoma

(over)

# SENDER:

Complete items 1 and/or 2 for additional services.
 Complete items 3 and 4a & b.
 Print your name and address on the reverse of this form so that we can return this card to you.
 Attach this form to the front of the mailpiece, or on the back if space does not permit.
 Write "Return Receipt Requested" on the mailpiece next to the article number.

3: Article Addressed to Texaco Explo: & Prod Attn: R. S. Lane P. O. Box 3109 Midland, Texas 79702

J.R. Philespo A H 9 5. Signature (Addressee)

6 Signature togent) PS Form 3811, October 1990 4U.8. GPO: 1990-27 I also wish to receive the following services (for an extra fee): 11 Addressee's Address 2. Restricted Delivery Consult postmaster for fee.

#### 4a Article Number 0322 (50 637 ... 4b Service Type

4b 'Service Type Registered 
COD Certified 
PCOD CExpress Mail 
Return Receipt for Merchandise

7 Date of Delivery 85P 3 0 1992

8. Addressee's Address (Only if requested and fee is paid)

+US. GPO: 1990-273-881 DOMESTIC RETURN RECEIPT

SENDER: • Complete items 1 and/or 2 for additional services. • Complete items 3, and 4a & b. • Print your name and address on the reverse of this form so that we can return this card to you. • Attach this form to the front of the mailpiece, or on the back if space does not permit. • Write "Return Receipt Requested" on the mailpiece next to the article number.

the article number. 3: Article Addressed to: Amerada Hess Corp. Attn: Regulatory Affairs 1200 Milam St.

Houston, Texas 77002

5. Signature (Addressee)

6 Bignature (Agent)

I also wish to receive the following services (for an extra fee):

2 Restricted Delivery Consult postmaster for fee.

4a Article Number AD 322 150 62 4b. Service Type □ Registered 20 Insured

Registered
 COD
 Certified
 Action Receipt for
 Express Mail
 Action Receipt for
 Merchandise

Date of Dalivery OCT 01 1992

8. Addressee's Address (Only if requested and fee is paid)


PS Form 3811, October 1990

Complete items 1 and/or 2 for additional services	
<ul> <li>Complete items 3, and 4a &amp; b.</li> <li>Print your hame and address on the reverse of the</li> </ul>	is form so fee):
that we can return this card to you. • Attach this form to the front of the mailpiece, or	
back if space does not permit.	
<ul> <li>Write "Return Receipt Requested" on the mailpie the article number.</li> </ul>	Consult postmaster for fee.
3. Article Addressed to:	4a. Article Number
	<u>P322 150 634</u>
Shell Western E&P	4b. Service Type Registered
Attn: J. H. Smitherman	
P. 0. Box 576 Houston, Texas 77001	Express Mail Return Receipt for
nous con, nexas 77001	7. Date of Delivery
SRPhileips P # 9	<b>OCT - 1 1992</b>
5. Signature (Addressee)	8. Addressee's Address (Only if requested
6 Contractor	
6. Signature (Agent)	
PS Form 381 October 1990 +U.8 GPO 1990-27	
ENDER: Complete items 1 and/or 2 for additional services.	I also wish to receive the
Complete items 3, and 4a & b. Print your name and address on the reverse of this	following services (for an extra
hat we can return this card to you.	
Attach this form to the front of the mailpiece, or c ack if space does not permit.	
Write "Return Receipt Requested" on the mailpied	e next to Consult postmaster for fee.
e article number. 3. Article Addressed to:	4a. Article Nümber
	P 322 150 640
Doyle Hartman Attn: Patrick K. Worrell	4b. Service Type Registered 10 Insured
P. 0. Box 10426	
Midland, Texas 79702	Express Mail Return Receipt for
	7. Dete of Delivery
R Phillips A H 5	9-30-92
R Phillips A # 5 Signature (Addressee)	8. Addressee's Address (Only if requested
	and tee is paid)
. Stansture (Agent)	
S Form <b>3811</b> , October 1990 #U.S. GPO: 1990-273	DOMESTIC RETURN RECEIPT
ENDER:	also wish to receive the
Complete items 1 and/or 2 for additional services. Complete items 3, and 4a & b.	following services (for an extra
Print your name and address on the reverse of this nat we can return this card to you.	
Attach this form to the front of the mailpiece, or c ack if space does not permit.	on the
Write "Return Receipt Requested" on the mailpied	ce next to 2. Li Restricted Delivery
article number.	4a. Article Number
	P 322 150 638
Texaco Explo. & Prod.	4b. Service Type
	Registered Insured
Attn: J. A. Head $P$ O Box 728	
P. 0. Box 728	Certified COD
	Express Mail Return Receipt for Merchandise
P. 0. Box 728	Express Mail Return Receipt for
P. O. Box 728 Hobbs, New Mexico 88240 Jr Phillips A # 9	<ul> <li>Express Mail</li> <li>Return Receipt for Merchandise</li> <li>7. Date of Delivery</li> </ul>
P. O. Box 728 Hobbs, New Mexico 88240 Jr Phillips A # 9	<ul> <li>Express Mail</li> <li>Return Receipt for Merchandise</li> <li>7. Date of Delivery</li> <li>8. Addressee's Address (Only if requested and fee is paid)</li> </ul>
P. O. Box 728 Hobbs, New Mexico 88240 Prphieups A # 9	<ul> <li>Express Mail</li> <li>Return Receipt for Merchandise</li> <li>7. Date of Delivery</li> <li>8. Addressee's Address (Only if requested</li> </ul>

. .

•

SEN	DER:
• Co • Co	mplete items 1 and/or 2 for additional services.
•* En	ntyour name and address of the second states of the
	tach this form to the front of the mailpiece, or on the 👫 👘 1. 🗍 Addressee's Address
•. Wr	ite Return Receipt Requested on the mail in a start of Receipt
	NEW TRAINED IN ANY TRANSPORT STATE BOOMER AND STATE AND STATE AND TAKEN AND TAKEN AND TAKEN AND TAKEN AND TAKEN
a 3. 4	Article Addressed to:
30x	y, USA
	tn · · · · · · · · · · · · · · · · · · ·
Š P	A Boy 50250
2014 (1994) 1994 (1994) 1994 (1994) 1994 (1994)	Linanus, TEXAS, 79710
	7 Date pt Detivery
- AR	Prices A Fg
ູວ. ວເຊ	nature! (Addressee) B. Apdressee's Address (Only if requested)
. o. Sig	nature (Agent)
	The Manual
- FS, FOI	m 3811. Octobe/ 1990 + 4 U.S. aPo: 1990 - 323-861 DOMESTIC RETURN RECEIPT
S. S.C.	
	下,而此此此为了"别,我们是你不是你,你说我们还能会说我我,你们是这些我们就是你认真你的?""你们们就是了!"我说:"你们是你们是你的我是想能做了你就是你能没有的。""你,不是不是不
	mplete items 3, and 4a & b at the state of the literation of the state
• Prir	nt your name and address on the reverse of this form so feel
• • Att	ach this form to the front of the mailpiece or on the
Back J	I SDace does not permit
the ar	te: Return Receipt Requested" on the mailpiece next to 2? Restricted Delivery ticle number.
3. A	tricle Addressed to: 4a. Article Number
- A1	Constant of the Port of the state with the Benistered State Incorrect State and the state of the
P	· U. BOX 1150
Υ. M	idland, Texas 79702
	7. Date of Delivery
OP	Phillips A # 9 + \$\$ \$1570 \$\$ \$\$ \$ 0 1992
5. Sig	nature (Addressee) 8. Addressee's Address (Only if requested
	and fee is paid)
6. Sig	nature Appen
	2 magne
PS For	m 3811, October 1990 + S. GPO: 1890-273-881 DOMESTIC RETURN RECEIPT
il and	
SENDE	
Compl	ete items 1 and/or 2 for additional services
: - Compi	ete items 3, and 4a & b.
	our name and address on the reverse of this form so fee):
<ul> <li>Attach</li> </ul>	this form to the front of the mailpiece or on the Two Addressee's Address
<ul> <li>Write '</li> </ul>	acce does not permit. "Return Receipt Requested" on the mailpiece next to 2. Restricted Delivery
the article	e number.
	e Addressed to:
	thon 0il 4b. Service Type
P. 0	n di kalanda 🔰 🚽 🗛 🕹 na kalanda di kalandar 🖉 🖉 👘 👘 🖓 di kalandar
P. 0	and, Texas 79702
P. 0	and, Texas 79702
P. 0	and, Texas 79702 ☐ Express Mail ☐ Return Receipt for Merchandise
P. 0	and, Texas 79702
P. 0 Mid1 <u>Sr Pk</u>	and, Texas 79702 Certified COD Express Mail Return Receipt for Merchandise 7. Date of Delivery SEP 3 0 1992 Ure (Addressee) 8. Addressee's Address (Only if requested
P. 0 Mid1 <u>OR Ph</u> 5. Signati	and, Texas 79702 Certified COD Express Mail Return Receipt for Merchandise 7. Date of Delivery SEP 3 0 1992 Wre (Addressee) 8. Addressee's Address (Only if requested and fee is paid)
P. 0 Mid1 <u>Or Ph</u> 5. Signati	and, Texas 79702 Certified COD Express Mail Return Receipt for Merchandise 7. Date of Delivery SEP 3 0 1992 Ure (Addressee) 8. Addressee's Address (Only if requested



11

PS Form 381.1 October 1990 +U.S. GPO: 1990-273-881 DOMESTIC RETURN RECEIPT