· · · ·					OTGU	J	
12-30-10 DATE IN	SUSPENSE	engineer DKB	LOGGED 14, 2, 30, 10	TYPE NS	L APP NO. 10.	3643	6955
		EXICO OIL CO - Engineer	VETHIS LINE FOR DIVISION USE ONI DISERVATION ring Bureau - Drive, Santa Fe, NM	DIVISION		Darte 6	19 State # 5 315
	ADMI	NISTRATIVE	E APPLICAT	ION CHE	CKLIST 🖯	30-0/9	5-37806
THIS CHECKL	IST IS MANDATORY	FOR ALL ADMINISTRAT WHICH REQUIRE PROC	IVE APPLICATIONS FOR ESSING AT THE DIVISIO	EXCEPTIONS TO IN LEVEL IN SANTA	DIVISION RULES A	ND REGU	ATIONS
Гон	on-Standard Loc C-Downhole Con [PC-Pool Commi [WFX-Wa [SW	nmingling] [CTB ingling] [OLS - O terflood Expansion D-Salt Water Dispo	Standard Proration -Lease Comminglin ff-Lease Storage] n] [PMX-Pressure osal] [IPI-Injection] y Certification]	ng] [PLC-Poo [OLM-Off-Lea Maintenance n Pressure Inc	l/Lease Comm ase Measurem Expansion] rease]	ningling] ent]	
[1] TYPE	[A] Uocatio NS Check One Only	n - Spacing Unit - S SL 🔲 NSP 🗍	e Which Apply for Simultaneous Dedic SD Measurement				
] PLC [] PC ure Increase - Enha] SWD [] IPI] OLM ery] PPR		
	[D] Other: S	Specify				•••	
[2] NOTIF	[A] 🗌 Wa	orking, Royalty or C	eck Those Which A Overriding Royalty I seholders or Surface	Interest Owners		2010 DEC 3.0	JEOEINE
	[C] Ap	plication is One W	hich Requires Publi	shed Legal Not		A 8: 0	DOCE
	U.S.	Bureau of Land Management	DICUITENT Approval - Commissioner of Public Lar roof of Notification	nds, State Land Office		J	and and a second a
	[F] 🗋 Wa	ivers are Attached					

SUBMIT ACCURATE AND COMPLETE INFORMATION REQUIRED TO PROCESS THE TYPE [3] OF APPLICATION INDICATED ABOVE.

[4] CERTIFICATION: I hereby certify that the information submitted with this application for administrative approval is accurate and complete to the best of my knowledge. I also understand that no action will be taken on this application until the required information and notifications are submitted to the Division.

Note: Statement must be completed by an individual with managerial and/or supervisory capacity.

James	Bruce
Print or Ty	pe Name

Date

jamesbruc@aol.com e-mail Address

JAMES BRUCE ATTORNEY AT LAW

ι

POST OFFICE BOX 1056 SANTA FE, NEW MEXICO 87504

369 MONTEZUMA, NO. 213 SANTA FE, NEW MEXICO 87501

(505) 982-2043 (Phone) (505) 660-6612 (Cell) (505) 982-2151 (Fax)

jamesbruc@aol.com

December 29, 2010

Mark E. Fesmire, P.E. Oil Conservation Division 1220 South St. Francis Drive Santa Fe, New Mexico 87505

Dear Mr. Fesmire:

Pursuant to Division Rule NMAC 19.15.15.13, Cimarex Energy Co. of Colorado applies for approval of an unorthodox oil well location for the following well:

Well name:	Darter 9 State Well No. 5
Location:	2310 feet FNL & 1140 feet FWL
Well unit:	SW ¹ / ₄ NW ¹ / ₄ of Section 9, Township 17 South, Range 29
	East, N.M.P.M., Eddy County, New Mexico

The well is in the Grayburg Jackson Seven Rivers-Queen-Grayburg-San Andres-Glorieta-Yeso Pool, which is an oil pool. Under Oil Conservation Division regulations, wells in the pool are spaced on 40 acres, with wells to be no closer than 330 feet to a quarter-quarter section line. A Form C-102 is attached as **Exhibit A**.

Applicant desired to place the proposed well at an orthodox location in the southeast portion of the well unit, but the location was moved to avoid an area of high relief and minimize surface disturbance.

Applicant is developing this area with two or more wells in each well unit to adequately drain the reservoir, and placing the wells in the corners of the well unit. Thus, applicant does not want to move the well to the north or west (where additional wells may be drilled in the future).

The well encroaches on the SE¹/₄NW¹/₄ and NE¹/₄SW¹/₄ of Section 9. The S¹/₂NW¹/₄ of Section 9 is covered by State Lease B-7596 (**Exhibit B**), with common ownership, so no one in the SE¹/₄NW¹/₄ was notified of this application. The NE¹/₄SW¹/₄ of Section 9 is operated by Freedom

Energy LLC, and Chevron U.S.A. Inc. and OXY USA WTP Limited Partnership are lessees. They have been given notice, as shown on **Exhibit C**.

Please call me if you have any questions concerning this application.

Very truly yours,

,

•

Uer James Bruce

Attorney for Cimarex Energy Co. of Colorado

DISTRICT I 1625 N. French Dr., Hobbs. NM 68240 DISTRICT II 1301 W. Grand Avenue, Artesia, NM 88210

..

.

٠,

DISTRICT III 1900 Rio Brazos Rd., Aztec, NM 87410

DISTRICT IV 1220 S. St. Francis Dr., Santa Fc. NM 87505 State of New Mexico Energy, Minerals and Natural Resources Department

Submit one copy to appropriate District Office

02810

BASIN SURVEYS

7977

ies

Certificate No

OIL CONSERVATION DIVISION 1220 South St. Francis Dr. Santa Fe, New Mexico 87505

AMENDED REPORT

			WELL LO	CATION	AND ACREA	GE DEDICATI	ON PLAT	AMENDED	REPORT	
API N	lumber			Pool Code		Pool Name	Pool Name			
30-01	5	<u> </u>	97558		QN-GB-GLOR	IN-GB-GLORIETA-YESO				
Property Co			Р	Property Name ARTER *9 * S			Well Num			
38126					Operator Nam			Eleva	tion	
162683			CIM	AREX E	-	OF COLORADO)	359		
	Surface Location									
UL or lot No.	Section	Township	Township Range Lot Idn Feet from the North/South line Fee					East/West line	County	
E	9	17 S	29 E	29 E 2310 NORTH		1140	WEST	EDDY		
		L	Bottom	Hole Loo	nation If Diffe	rent From Sur	face	I		
UL or lot No.	Section	Township	Range	Lot Idn	Feet from the	North/South line	Feet from the	East/West line	County	
		•						,		
Dedicated Acres	Joint o	r Infill C	onaolidation	Code Ord	der No.	L		L	1	
40										
	I WABLE W	TLL BE A	SSIGNED	TO THIS	COMPLETION L	INTIL ALL INTER	ESTS HAVE BI	EEN CONSOLID	ATED	
						APPROVED BY				
	I			I	1			R CERTIFICAT	NON	
					1					
	<u>rter 9 St 8</u> 50 FNL & 3				1		contained here	rtify that the inform in is true and comp	lete to	
		5501702			ļ		this organizatio	the best of my knowledge and belief, and that this organization either owns a working interest or unleased mineral interest in the		
							land including the proposed bottom hole			
						this location pu owner of such	this location pursuant to a contract with an owner of such a mineral or working interest, or to a voluntary pooling agreement or a compulsory pooling order heretofore entered by			
	231			 ↓			compulsory pool	ing order heretofore	entered by	
No may of a good		eren ander 19 - December (1976) 19 - December (1976)	ananan kanan Kanan kanan Kanan	l Î	I					
j d			~		Darter 9 St 3		Signature	1	1/10/201 Date	
	BO-7596	7000	- 82 82		.650 FNL & 2310	FWL	Signature		DACC	
	비기	5-0000			İ		Natalie Krueger			
1140'							Printed Nam	6		
J.	↑ Si			I 7-	Darter 9 St 7 .750 FNL & 1650	F\\/I	SURVEYO	R CERTIFICAT	יוחא	
				È'			4		1010	
	1	SURFACE	LOCATION	I				; that the well locati as plotted from field		
	1	Lat - N	32*51'00.00"	1			coluci surveys	made by me or	under my	
	1	Long - W NMSPCE- R	04°05'05.05" 673053.3	1			11 -	ed that the same is a best of my belies		
	11	(NAD			ļ					
	ľ			! 1	1		MAR	94, 29, Jan	\	
Dar	rter 9 St 5	······]	-			Date Surreye Signature &	MEXICO	H	
		L140 FWL					Professiona	Surveyor 0		
	I					Δ			5))	
	ļ				EXHIBIT			L X XX		
	l								*//	

9 17s 29e

· · ·

	Records		Surface Owner	Sub Surface Owner	Acreage	Rent Rate	Lease #	Lease Type	County	Land Restriction	Land Remarks
A	NE4NE4	State	State	40.00	\$1.00	E0- 4200-0	Oil & Gas	Eddy			
							GR- 124-0	Grazing & Agriculture	Eddy		
							R3- 736-0	Right of Way	Eddy		
В		NW4NE4	State	State	40.00	\$1.00	E0- 4200-0	Oil & Gas	Eddy		
							GR- 124-0	Grazing & Agriculture	Eddy		
							R1- 3991-0	Right of Way	Eddy		
							R1- 5160-0	Right of Way	Eddy		
							R2- 2344-0	Right of Way	Eddy		
С		NE4NW4	State	State	40.00	\$1.00	E0- 950-3	Oil & Gas	Eddy		
							GR- 124-0	Grazing & Agriculture	Eddy		
						R1- 4075-0	Right of Way	Eddy			
						R3- 1849-0	Right of Way	Eddy			
D		NW4NW4	State	State	40.00	\$1.00	E0- 950-3	Oil & Gas	Eddy		
							GR- 124-0	Grazing & Agriculture	Eddy		
							R1- 4075-0	Right of Way	Eddy		
							R1- 4218-0	Right of Way	Eddy		
		i					R2- 7328-0	Right of Way	Eddy		
							R3- 1997-0	Right of Way	Eddy		
E		SW4NW4	State	State	40.00	\$1.00	B0- 7596-0	Oil & Gas	Eddy		
							GR- 124-0	Grazing & Agriculture	Eddy		
							R1- 5160-0	Right of Way	Eddy		
					Γ		-		· <u></u>		
						-	ЕХ				
							1000-0	 	I		
					l]	R3-				

.

a

•

							Right of Way	Eddy
						R3- 1997-0	Right of Way	Eddy
F	SE4NW4	State	State	40.00	\$1.00	B0- 7596-0	Oil & Gas	Eddy
							Grazing & Agriculture	Eddy
						R1- 4075-0	Right of Way	Eddy
						5100-0	Right of Way	Eddy
						2344-0	Right of Way	Eddy
						R3- 1849-0	Right of Way	Eddy
						R3- 2016 - 0	Right of Way	Eddy
						SW- 291-0	Salt Water Disposal	Eddy
G	SW4NE4	State	State	40.00	\$1.00	E0- 4200-0	Oil & Gas	Eddy
						GR- 124-0	Grazing & Agriculture	Eddy
						R1- 4075-0	Right of Way	Eddy
						R1- 5160-0	Right of Way	Eddy
							Right of Way	
						R3- 736-0	Right of Way	
						R3- 1239-0	Right of Way	Eddy
н	SE4NE4	State	State	40.00	\$1.00	E0- 950-3	Oil & Gas	Eddy
						GR- 124-0	Grazing & Agriculture	Eddy
						R1- 3991-0	Right of Way	Eddy
						R1- 5160-0	Right of Way	Eddy
						R2- 6991-0	Right of Way	Eddy
						R3- 736-0	Right of Way	
1	NE4SE4	State	State	40.00	\$1.00	E0- 4200-0	Oil & Gas	Eddy
						GR- 124-0	Grazing & Agriculture	Eddy
						R1- 4717-0	Right of Way	Eddy
						t	Right of Way	Eddy
						R1_	Right of Way	

JAMES BRUCE ATTORNEY AT LAW

۰,

...

POST OFFICE BOX 1056 SANTA FE, NEW MEXICO 87504

369 MONTEZUMA, NO. 213 SANTA FE, NEW MEXICO 87501

(505) 982-2043 (Phone) (505) 660-6612 (Cell) (505) 982-2151 (Fax)

jamesbruc@aol.com

December 16, 2010

Certified Mail - Return Receipt Requested

To: Persons On Exhibit 1

Ladies and gentlemen:

Cimarex Energy Co. of Colorado has filed an application with the New Mexico Oil Conservation Division seeking an unorthodox oil well location in the SW¼NW¼ of Section 9, Township 17 South, Range 29 East, N.M.P.M., Eddy County, New Mexico. A copy of the application is enclosed. You offset the well. If you object to the application, you must notify the Division in writing no later than 20 days from the date of this letter (the Division's address is 1220 South St. Francis Drive, Santa Fe, New Mexico 87505). Failure to object will preclude you from contesting this matter at a later date.

Very/truly yours,

James Bruce Attorney for Cimarex Energy Co. of Colorado





EXHIBIT A

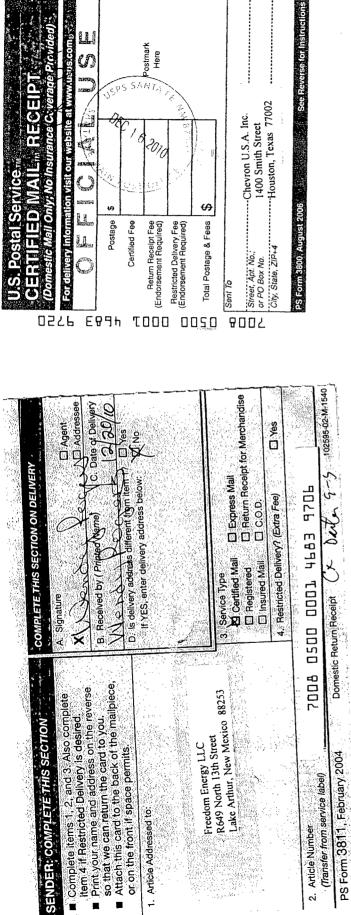
Chevron U.S.A. Inc. 1400 Smith Street Houston, Texas 77002

• +

...

OXY USA WTP Limited Partnership 5 Greenway Plaza Houston, Texas 77046

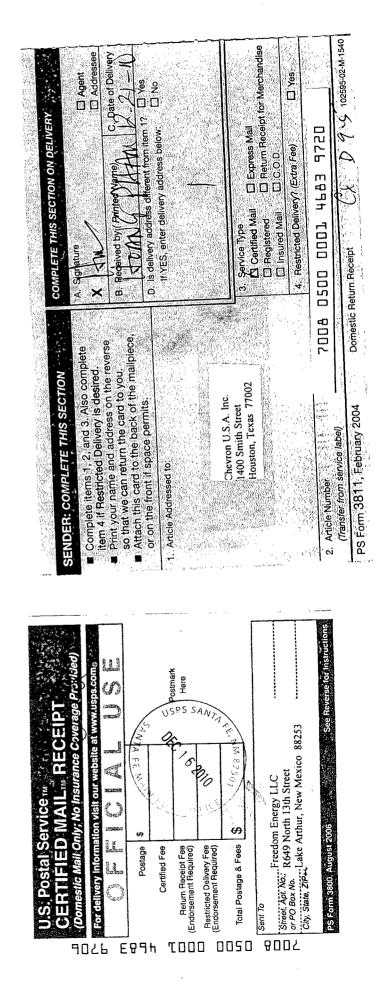
Freedom Energy LLC R649 North 13th Street Lake Arthur, New Mexico 88253




1

D

ostmark Here





JAMES BRUCE ATTORNEY AT LAW

POST OFFICE BOX 1056 SANTA FE, NEW MEXICO 87504

369 MONTEZUMA, NO. 213 SANTA FE, NEW MEXICO 87501

(505) 982-2043 (Phone) (505) 660-6612 (Cell) (505) 982-2151 (Fax)

jamesbruc@aol.com

December 29, 2010

RECEIVED OCD 2010 DEC 30 A 8: 07

David -Re-submitted, des you requested.

÷

fun