TYPE 115L

P.MESD -APP NO. 405040192

ABOVE THIS LINE FOR DIVISION USE ONLY

NEW MEXICO OIL CONSERVATION DIVISION

- Engineering Bureau -

1220 South St. Francis Drive, Santa Fe, NM 87505



ADMINISTRATIVE APPLICATION CHECKLIST

TH	HIS CHECKLIST IS M	ANDATORY FOR ALL ADMINISTRATIV	/E APPLICATIONS FOR	EXCEPTIONS TO DIVISION RUI	LES AND REGULATIONS
	ation Acronym	WHICH REQUIRE PROCE			
мррис	[NSL-Non-Star [DHC-Down [PC-Po	ndard Location] [NSP-Non-St nhole Commingling] [CTB-l	Lease Comminglin f-Lease Storage] [PMX-Pressure sal] [IPI-Injection	g] [PLC-Pool/Lease Co [OLM-Off-Lease Measu Maintenance Expansion Pressure Increase]	ommingling] irement] n]
[1]	TYPE OF AP [A]	PPLICATION - Check Those Location - Spacing Unit - Si ■ NSL ■ NSP ■		-	RA
·	Check [B]	One Only for [B] or [C] Commingling - Storage - M DHC CTB		OLS OLM	Oil FEB 1 3
	[C]	Injection - Disposal - Pressu WFX PMX			Oil Conservation Division Sente Re, Not 87,800 Division
	[D]	Other: Specify			NA 82 Division
[2]	NOTIFICAT [A]	ION REQUIRED TO: - Che Working, Royalty or O			- 363)
	[B]	Offset Operators, Lease	eholders or Surface	Owner	
	[C]	Application is One Wh	ich Requires Publi	shed Legal Notice	
٠	[D]	Notification and/or Cor	ncurrent Approval Commissioner of Public Lan	by BLM or SLO ds, State Land Office	
	[E]	For all of the above, Pr	oof of Notification	or Publication is Attache	d, and/or,
	[F]	Waivers are Attached			
[3]		CURATE AND COMPLET ATION INDICATED ABOV		N REQUIRED TO PRO	OCESS THE TYPE
	val is <mark>accurate</mark> a	TION: I hereby certify that the nd complete to the best of my quired information and notific	knowledge. I also	understand that no actio	
	Note	: Statement must be completed by	an individual with man	nagerial and/or supervisory ca	apacity.
	/ Bohling		Johling	Regulatory Analyst	02/10/2004
Print o	r Type Name	Signature	0	Title	Date
				abohling@PureResources e-mail Address	.com



February 11, 2004

State of New Mexico
Energy, Minerals & Natural Resources Department
Oil Conservation Division
1220 South St. Francis Drive
Santa Fe, New Mexico 87505

ATTN: Mr. Michael Stogner, Examiner

Administrative Application for an Unorthodox Well Location-Catclaw Draw Unit Well No. 18, 1310' FNL & 1310' FWL, UL D, Section 23, T-21-S, R-25-E, Eddy County, New Mexico

RECEIVED

Oil Conservation Division 1220 S. St. Francis Drive Santa Fe, NM 87505

Dear Mr. Stogner,

Pure Resources, L.P. respectfully requests your approval of this administrative application for the subject Unorthodox Gas Well Location. This will be the second gas well dedicated to the Standard 640 acre Proration Unit, as allowed by the Special Pool Rules for the Catclaw Draw; Morrow (Prorated Gas) Pool.

We are currently planning to drill and complete the subject Catclaw Draw Unit Well No. 18 in the Catclaw Draw; Morrow (Prorated Gas) Pool at a location 1310' FNL and 1310' FWL, Unit Letter D of Section 23, T-21-S, R-25-E, Eddy County, New Mexico. This well's location is Unorthodox in that it is less than the required distance from the outer boundary of the proration unit and from the quarter-quarter section line.

As indicated on the attached C-102 plat, the Catclaw Draw Unit Well No. 14 is currently the only other active producer in the subject field on this 640 acre Proration Unit. The Catclaw Draw Well No. 2 was plugged and abandoned in December, 1999 due to uneconomic production. This location for the proposed Well No. 18 will allow us to maximize utilization of structural position and best capture reserves from the Morrow C zone as well as those reserves which were not recovered by Well No. 2, thus preventing waste. Also, as apparent from the the attached Commercial Map, economically viable production from the Morrow formation appears to be very limited to non-existent to the West of the Catclaw Draw Unit boundary. Only active production from the Catclaw Draw; Delaware Pool is currently prevalent in offsets to the West. The HEC Petroleum, Inc. operated Catclaw Draw Unit encompases the subject spacing unit to the North, East and South, hence protection of correlative rights is being observed.

A copy of this letter and attachments are being furnished by Certified Mail to offset operators and Catclaw Draw Unit Working Interest Owners as their notice of this application and to inform them that they have 20 days from receipt of this application by the OCD in which to submit, in writing, any objections to this application to the OCD in Santa Fe, New Mexico. A copy is also being furnished to the New Mexico State Land Office and the BLM for their records.

Pure Resources, L. P. requests your consideration and approval of this administrative Unorthodox Gas well location to prevent waste and protect correlative rights. Attached is a Offset Operators List, C-102 Plat, Commercial, Vicinity and other maps. If you have any questions or require any further information concerning this application, please contact me at (432) 498-8662 or e-mail me at abohling@PureResources.com

Sincerely yours,

Claule Golling
Alan W. Bohling
Regulatory Analyst

HEC PETROLEUM, INC. Catclaw Draw Unit Well No. 18

Non-Standard Location Application
Catclaw Draw; Morrow (Prorated Gas) Pool
1,310' FNL & 1,310' FWL
UL D, Section 23, T-21-S, R-25-E
Eddy County, New Mexico

OFFSET OPERATORS

ARCO Permian 200 Westlake Park Blvd. Rm 266 Houston, Texas 77079

Armstrong Energy Corp. P. O. Box 1973 Roswell, New Mexico 88201

Bean Family Limited Company
P. O. Box 1738
Roswell, New Mexico 88202-1738

Carbon Energy Corporation 1401 17th Street, Suite 1200 Denver, Colorado 80202

Citation Oil & Gas Corp. P. O. Box 690688 Houston, Texas 77269-0688

Concho Resources, Inc. 110 W. Louisiana, #410 Midland, Texas 79701

Devon Energy Production Company, LP 20 N. Broadway, Ste. 1500 Oklahoma City, Oklahoma 73102

Dinero Operation Co. P. O. Box 10505 Midland, Texas 79702

Durango Production Corp. P. O. Box 4848 Wichita Falls, Texas 76308-4848 EOG Resources, Inc. P. O. Box 2267 Midland, Texas 79702

Exxon Mobil Corp. P. O. Box 4721 Houston, Texas 77210-4721

Fasken Oil and Ranch LTD 303 W. Wall, Suite 1800 Midland, Texas 79701-5116

Lario Oil & Gas Company 5013 Andrews Hwy. Odessa, Texas 79762

Matador Operating Co. 8340 Meadow Road, Ste. 150 Dallas, Texas 75231

Nadel and Gussman Permian, LLC 3200 1st National Tower Tulsa, Oklahoma 74103

Oxy USA, Inc. P. O. Box 50250 Midland, Texas 79710

Read & Stevens
P. O. Box 1518
Roswell, New Mexico 88202

Tom Brown, Inc. P. O. Box 2608 Midland, Texas 79702

State of New Mexico

DISTRICT I P.O. Box 1980, Hobbs, NK 66241-1960

P.O. Brawer DO. Artesia, NM 88211-0719

Energy, Minerals and Natural Resources Department

Form C-102 Revised February 10, 1994

Submit to Appropriate District Office

OIL CONSERVATION DIVISION

P.O. Box 2088

Santa Fe, New Mexico 87504-2088

State Lease - 4 Copies Fee Lease - 3 Copies

DISTRICT III 1000 Rio Brazos Rd., Aztec, NM 87410

DISTRICT II

DISTRICT IV

WELL LOCATION AND ACREAGE DEDICATION PLAT

I AMENDED REPORT

P.U. BOX 2000, SARIE PB, M.M. 01304	-2V00					
API Number	Pool Code	Pool Name				
	74320	Catclaw Draw; Morrow (Pro	rated Gas)			
Property Code	Prope	Property Name Catclaw Draw Unit				
4876	Catclaw					
OGRID No.	Opera	tor Name	Elevation			
9812	HEC Petr	oleum, Inc.(Formerly Hallwood)	3366'			

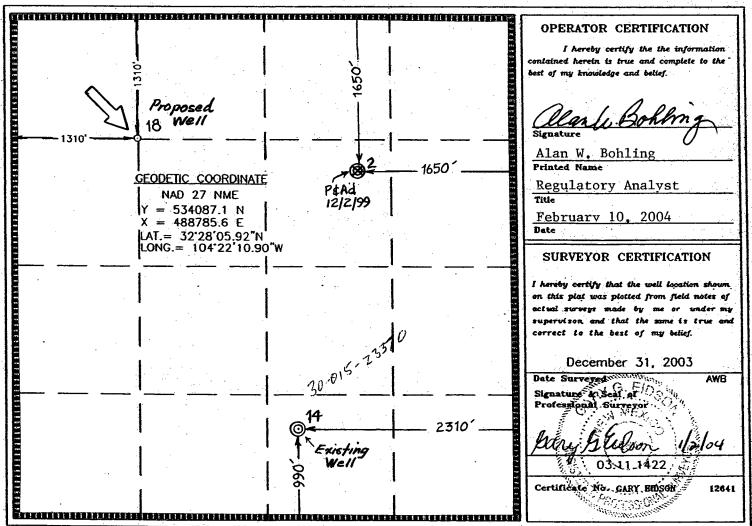
Surface Location

.UL or lot No.	Section	Township	Range	Lot Ida	Feet from the	North/South line	Feet from the	East/West line	County
D	23	21-S	25-E		1310	NORTH	1310	WEST	EDDY
	L		<u> </u>			l:			

Bottom Hole Location If Different From Surface

UL or lot No.	Section	Township	Range	Lot Ida	Feet from the	North/Sou	uth line	Feet from	the East	/West line	County
Dedicated Acres	Joint o	r Infill Co	nsolidation (Code Or	der No.		-			* A *	
640				R-	-4081 Dece	ber 17,	1970-	State &	Federal	Unit	

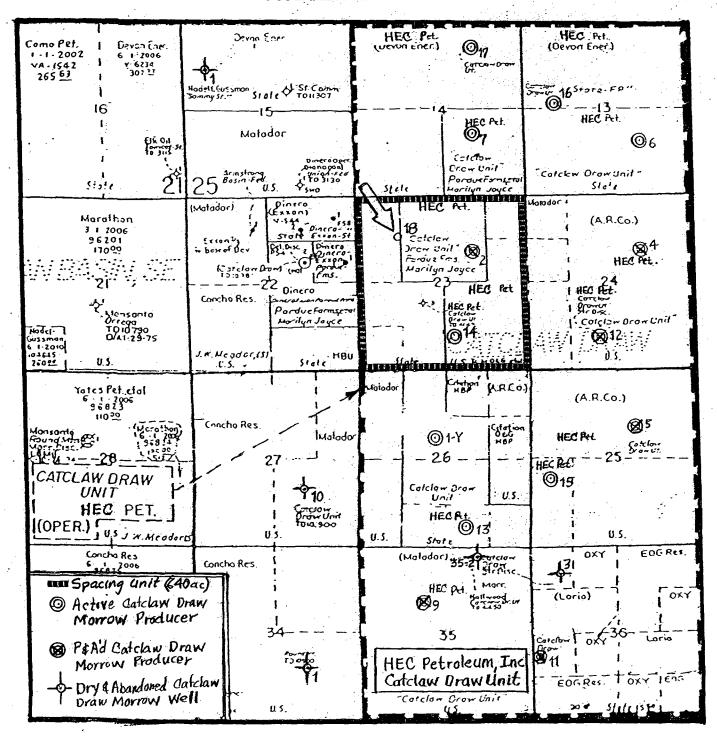
NO ALLOWABLE WILL BE ASSIGNED TO THIS COMPLETION UNTIL ALL INTERESTS HAVE BEEN CONSOLIDATED OR A NON-STANDARD UNIT HAS BEEN APPROVED BY THE DIVISION



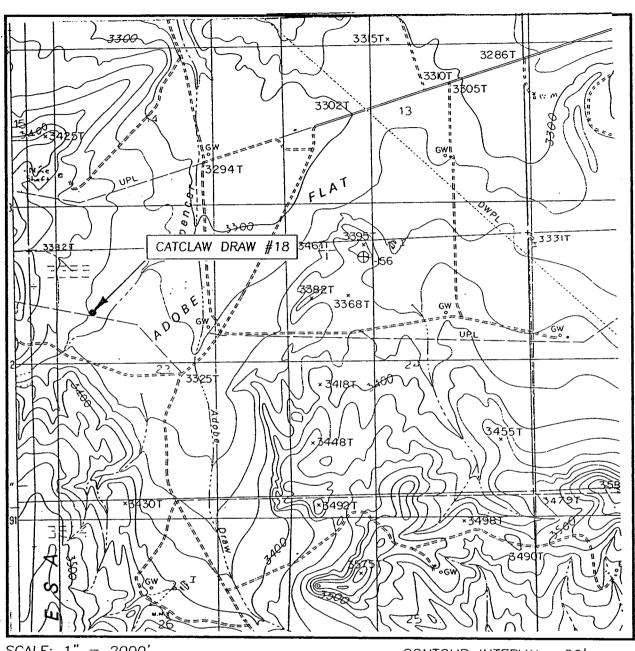
HEC PETROLEUM, INC. Catclaw Draw Unit Well No. 18

Non-Standard Location Application
Catclaw Draw; Morrow (Prorated Gas) Pool
1,310' FNL & 1,310' FWL
UL D, Section 23, T-21-S, R-25-E
Eddy County, New Mexico

COMMERCIAL MAP



LOCATION VERIFICATION MAP



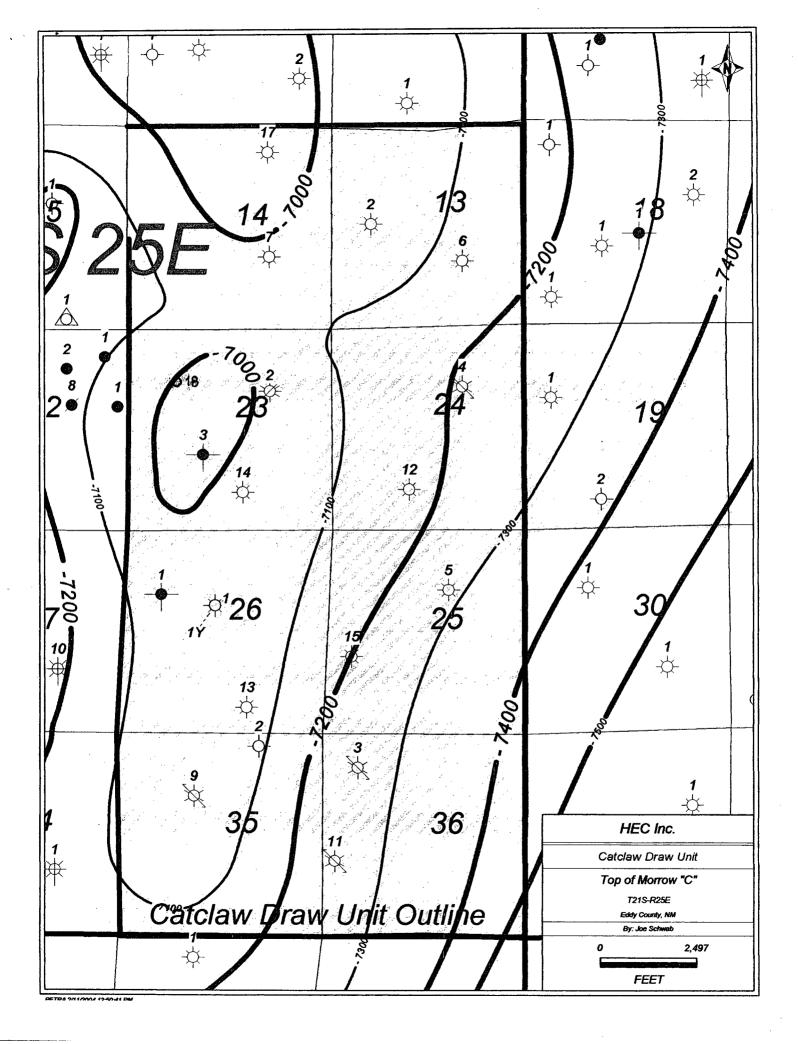
SCALE: 1" = 2000'

CONTOUR INTERVAL: 20' CARLSBAD WEST, N.M.

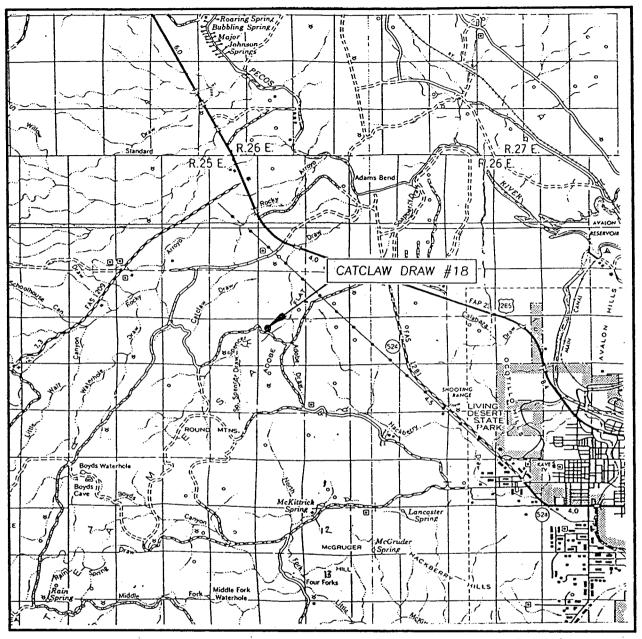
SEC. <u>23</u>	IWP. <u>21-5</u>	RGE	25-L	
SURVEY	N.M.P.M.			
COUNTY	EDDY			1
DESCRIPTION_1	310' FNL &	1310°	FWL	d
ELEVATION	3366'			•
OPERATOR HEC	Petroleum,	Inc.	(Former1	.y
LEASE	CATCLAW DR	'AW	Hallw	ood)
U.S.G.S. TOPOC CARLSBAD I				

JOHN WEST SURVEYING HOBBS, NEW MEXICO (505) 393-3117





VICINITY MAP



SCALE: 1" = 2 MILES

SEC. <u>23</u>	TWP. <u>21-S</u>	RGE	25-E
SURVEY	N.M.P.M.		
COUNTY	EDDY		
DESCRIPTION_	1310' FNL &	1310'	FWL
ELEVATION	<i>3366</i> ′		
OPERATOR HE	C Petroleum,	Inc.	(Formerly

JOHN WEST SURVEYING
HOBBS, NEW MEXICO
(505) 393-3117

DIRECTIONS TO LOCATION

LEASE _____ CATCLAW DRAW

FROM THE INTERSECTION OF STATE HWY #285 AND COUNTY ROAD #407 (APPROX. 7.0 MILES NORTH OF CARLSBAD) GO WEST 3.0 MILES ON COUNTY ROAD #407 (DOUGLAS FIR) TO CATTLE GUARD. ROAD FORKS, GO RIGHT 0.1 MILES TO A STAKED ROAD. FOLLOW STAKED ROAD 864' TO THIS LOCATION.

Stogner, Michael

From:

Bohling, Alan [ABohling@PureResources.com]

Sent:

Wednesday, March 17, 2004 7:46 AM

To:

mstogner@state.nm.us

Subject: Inquiry on Status of NSL Applications

Dear Mr. Stogner,

I am sending you this e-mail to check up on status of three NSL applications I've sent to you. They are:

Well Name

OCD Delivery Date

Approx. End of 20 Day

Notification Period

Catclaw Draw Unit No. 18 02/13//04

03/04/04

West Indian 11 Federal No. 1

02/23/04

03/15/04

Stinking Draw Federal No. 1

02/27/04

03/18/04

I can presently only see the Catclaw Draw Unit No. 18 as very near approval now and have thus informed my anxious engineer accordingly. Apparantly they have a rig scheduled to move onto these wells on or about the last week of this month or first week of April, 2004. My apologies for pestering you on this, but also wanted to be sure that these applications are complete and with no problems as per your initial reviews. The Catclaw Draw No. 18's NSL is due to geology; the West Indian 11 Federal No. 1 was moved to satisfy a BLM request and the Stinking Draw Federal No. 1 is a re-entry into an existing wellbore, but whose actual location changed due to re-survey. Hopefully these are routine and don't present any problems.

Thank you for your time, patience and consideration of this e-mail request.

Sincerely,

Alan

Alan W. Bohling

Pure Resources, L.P. (915) 498-8662 phone (915) 686-7962 fax abohling@pureresources.com

This email has been scanned by the MessageLabs Email Security System. For more information please visit http://www.messagelabs.com/email