April 6, 2000

New Mexico Oil Conservation Division Department of Energy & Minerals State of New Mexico 2040 South Pacheco Santa Fe, NM 87505

Att: Mark Ashley, Engineering

RE: Conoco, Inc., Hardy 36 State Lease, Commingling Order PC-916 Section 36, T20S, R37E, Lea County, New Mexico

Dear Mark,

In reviewing the completion filings on the Hardy 36 State, Well #26 (API #30-025-34311) it is apparent that when the well was transferred from the South Cass Strawn (10460) to the North Hardy Strawn (96893) we did not request that the commingling order be amended also. I have enclosed a copy of the order, the C-l04 and notice from the Oil Conservation Division – Hobbs.

Conoco, Inc. is respectfully requesting that the North Hardy Strawn pool be added to Commingling Order PC-916 due to the existing status of the Hardy 36 State, Well #26. It is anticipated that Conoco, Inc. will be developing the acreage in Section 36 with the future wells to be completed in the North Hardy Strawn. In the event I need to submit any further documentation, please let me know. The justification and methods of measurement are exactly as submitted for the existing order. The Hardy "36" State Lease tank battery facility is located in Unit Letter K, Section 36, T20S, R37E, Lea County, New Mexico. Thank you.

Yours truly,

Ann E. Ritchie, Regulatory Agent

Conoco, Inc.

10 Desta Dr., Suite 100W Midland, TX 79705-4500

cc: Reesa Wilkes-Conoco/Midland, Oil Conservation Division - Hobbs

### District I

PO Box 1980, Hobbs, NM 88241-1980

District II

PO Drawer DD, Artesia, NM 88211-0719 District III

D

# State of New Mexico Energy, Minerals & Natural Resources Department OIL CONSERVATION DIVISION

PO Box 2088

Form C-104 Revised February 10, 1994 Instructions on back: Submit to Appropriate District Office

oo Rio Brazos strict IV Dox 2088, Sa	inta Fe I	NM 87504-2088				IM 87504					MENDED	5 Copies	
					LE.	AND AU	THORI	ZATI	ON TO TR				
1. Opertor name and Address							2 OGRID Number						
Conoco Inc.								1	005073				
10 Desta Dr. Ste 100W Midland, Tx. 79705-4500						· ·					eason for Filing Code		
renc	nana,	1X. 70700 4	500					1	Chang	ge in pool d	lesignation	l	
4 API Number					5 Pool Name				6. Pool Code				
<sup>30</sup> - <sup>0</sup> 3431	1		Hardy-Strawn, North						96893				
	ropertyC	ode	8 Property Name						9 Well Nember			er	
	13396	]	Hardy "36" State						26				
		ce Location							<del> </del>	-1		<del></del> -	
UL or Lot No.	Section	Township	Range	Lot. Idn.	Feet	from the	North South Line Fee		Feet from the	East/West Li	ne C	ounty	
В	36	208	37E	}	}	870	Norht		1650	East	}	Lea	
	Botto	om Hole Loc	ation	<del></del>	•	<del></del>	<del></del>		·	<del></del>	<del></del>		
UL or Lot No.	Section	n Township	Range	Lot. Idn.	Fee	t from the	North/South Line		Feet from the	East/West Li	ne (	County	
		}	}		{								
12 Lse Code	13. Pr	oducing Method Co	de 14. Ga	s Connection Da	le	15. C-129 Permit Number		16. C-129 Effective Date 17. C		7. C-129 Exp	ration Date		
S		P 4-11-98											
II. Oil and	Gas	Transporters											
• •			19. Transporter Name			20 POD 21. O/G							
OGRID			and Addre	<del> </del>		<del></del>				and Descri			
138648		Amoco Pipeline-ICT 502 NW Ave., Levelland, TX 79336			2812568 O		Sec 36, T20S, R37E						
		0021.77	0., 20.0.2	,,									
		Dynergy Mids	ergy Midstream Services, Ltd Partshp				2912061			Sec 36, T20S, R37E			
		6 Desta Dr., Suite 3300, Midland, TX 79705				2812961 G		4					
											···		
						}	1						
									<b>}</b>				
						<b>*</b> •							
V. Produ	ıced	Water							<del></del>	<del></del>			
2	3 POD					24. POD	ULSTR Loc	ation and	Description				
		1											



Mid-Continent Region Exploration/Production Conoco Inc. 10 Desta Drive, Suite 100W Midland, TX 79705-4500

(915) 686-5400

August 13, 1997

15

Mr. William J. LeMay State of New Mexico Oil Conservation Division 2040 S. Pacheco Santa Fe, NM 87504

Re: Amendment of Commingling Order PC-916

for the commingling of Simpson, Tubb-Drin`kard, and Strawn production on the Hardy 36 State Lease Located in Sec. 36, T-20S, R-37E, Lea County

Dear Mr. LeMay:

Commingling Order PC-916 currently provides for surface commingling of production from the Hardy Simpson and the North Hardy Tubb-Drinkard Pools in a common tank battery located in Unit K of the Hardy 36 State Lease. Conoco requests that this order be amended to allow for South Cass Strawn production from this lease to also be commingled with Simpson and Tubb-Drinkard production in this battery. All three of these small pools are defined by a small local structural high and are primarily confined to Section 36.

This 600-acre lease is outlined on EXHIBIT A which also shows the currently producing wells and the formations from which they are producing. EXHIBIT B is a plat of Section 36 showing not only the current producers but proposed future development wells for the lease. Approval is being requested for the commingling of these pools from all current and future wells on the Hardy 36 State Lease. EXHIBIT C is a table showing the well names, pool names, and locations for both current and proposed wells.

The current Order PC-916 specifies that the Hardy Simpson Ellenburger production will be metered and the North Hardy Tubb-Drinkard production determined by subtraction. Separate application has been made to downhole commingle the new Strawn production with the Simpson. Therefore, the combined Simpson/Strawn stream will still be separately metered with the split for these two pools determined by the allocation method approved by the downhole commingling application. The Tubb-Drinkard production will still be determined by subtraction of the metered stream from the total.

erry W. Hoover

Sr. Conservation Coordinator

EXHIBIT D is a table of production data, oil gravities, prices, and revenue. This table shows that mixing the three crudes does not result in any loss in revenue. Since all working and royalty interests are common throughout this lease it will be to the benefit of all parties to operate this lease more efficiently by reducing the amount of equipment and maintenance required to handle each pool separately.

Conoco owns 100% of the working interest in this lease and the State of New Mexico owns all of the royalties. Therefore, there are no other parties to be notified of this application.

The attached battery diagram, EXHIBIT E, is an accurate schematic of the proposed commingled facility.

If there are further questions concerning this application please contact me at (915) 686-6548.

Very truly yours,

Jerry W. Hoover

Sr. Conservation Coordinator

Hobbs - District I 1625 North French Driv Hobbs, NM 88240

OFF: (505) 393-6161 FAX: (505) 393-0720

Jennifer A. Salisbury CABINET SECRETARY

September 1, 1999

Conoco, Inc. 10 Desta Drive, STE 100W Midland, TX 79705-4500

SUBJECT:

WILDCAT WELL PLACED IN POOL

Gentlemen:

According to the provisions of Division Order R-11204, effective July 1, 1999, your Hardy 36 State, Well No. 26, located in Unit B of Section 36, Township 20 South, Range 37 East, is placed in the newly created Hardy-Strawn, North Pool.

Pool Code: 96893

Please arrend your records to show this change in pool designation and also, please notify your transporters of this change.

Sincerely,

Chris Williams / GW CHRIS WILLIAMS District I Supervisor

/sad

file

COMMISSIONER'S OFFICE Phone (505) 827-5760 Fax (505) 827-5766

**ADMINISTRATION** Phone (505) 827-5700

Fax (505) 827-5853

GENERAL COUNSEL Phone (505) 827-5713 Fax (505) 827-4262

PUBLIC AFFAIRS Phone (505) 827-1245 Fax (505) 827-5766

## New Mexico State Land Office **Commissioner of Public Lands** Ray Powell, M.S., D.V.M.

COMMERCIAL RESOURCES Phone (505) 827-5724

Fax (505) 827-6157

MINERAL RESOURCES



(505) 827-4739

ROYALTY MANAGEMENT Phone (505) 827-5772 Fax (505) 827-4739

SURFACE RESOURCES Phone (505) 827-5793 Fax (505) 827-5711

June 14, 2000

Conoco, Inc.

10 Desta Dr. Suite 100W Midland, TX 79705-4500

Attention: Ms. Ann E. Ritchie

Re;

Surface Commingling Application

State "KM" 36, Well # 28, NW/4NW/4

30-015-34999 State "KL" 36, Well # 29, NE/4NW/4

Section 36-20S-37E North Hardy Strawn Pool Lea County, New Mexico

Dear Ms. Ritchie:

We are in receipt of your letter of April 6, 2000 requesting our approval to surface commingle the crude oil from the above subject wells at the Hardy "36" State lease battery facility located in the NE/4SW/4 of Section 36-20S-37E, Lea County, New Mexico.

Since it appears that all the New Mexico Oil Conservation Division's rules and regulations have been complied with, and there will be no loss of revenue to the State of New Mexico as a result of your proposed operation, your request is hereby approved. Our approval is subject to like approval by the New Mexico Oil Conservation Division.

Your \$30.00 filing fee has been received.

Please contact Ms. Debbie Padilla at 505/827-5729 regarding a possible right-of-way through the S/2NW/4 and N/2SW/4 of Section 36-20S-37E.

If you have any questions or if we may be of further help, please contact Pete Martinez at (505) 827-5791.

Very truly yours,

RAY POWELL, M.S., D.V.M. COMMISSIONER OF PUBLIC LANDS

without H. Rank

JAMI BAILEY, Director
Oil, Gas and Minerals Division

(505) 827-5744 RP/JB/pm

pc:

Reader File,

OCD-Attention: David Catanach, Ben Stone,

Debbie Padilla

## May 26, 2000

Oil Conservation Division Att: Mark Ashley, Engineering 2040 South Pacheco Santa Fe, NM 87505

RE: Conoco, Inc., Hardy '36' State Lease, Section 36, T20S, R37E, Lea County, NM Commingling Order PC 916, 3<sup>rd</sup> Amendment

Dear Mark,

Please see attached copies of the initial Commingling Order PC-916, our application of April 6, 2000 to add the Conoco, Inc., State "KM" 36 #28 and State "KL 36, E29 and the subsequent 3<sup>rd</sup> Amendment order issued on April 13, 2000. In copying the orders for the facility engineer I noticed that the order of April 13, 2000 still excluded the NW/4NW/4. The State "KM" 36, Well #28 is located in NW/4NW/4 of Section 36, State Lease No. B-11300. This application was filed in order to add the two tracts – State Lease #B-11300 and State Lease No. B-2366 to the existing Commingling Order PC-916.

Please let me know if this can be corrected or if you need more information from me. Thank you for your assistance.

Yours truly,

Ann E. Ritchie, Regulatory Agent

Conoco, Inc.

10 Desta Dr., Suite 100W

Midland, TX 79705

(915) 684-6381, (915) 682-1458-fax

cc: Reesa Wilkes-Conoco/Midland

April 6, 2000

New Mexico Oil Conservation Division Department of Energy & Minerals State of New Mexico 2040 South Pacheco Santa Fe. NM 87505

Att: Mark Ashley, Engineering Unit

RE: Conoco, Inc., State "KM" 36, Well # 28: 760 FWL & 675' FNL State "KL" 36, Well #29: 2310 FWL & 330' FNL of Section 36, T20S, R37E, Lea County, New Mexico

Dear Mark,

Concerning the above referenced wells, Conoco, Inc. anticipates drilling and completion of the wells in the North Hardy Strawn (96893) Pool. We are requesting permission to surface commingle the crude oil at the Hardy "36" State Lease battery facility located in Unit Letter K of Section 36, T20S, R37E, Lea County, New Mexico, under the existing Commingling Order PC-916.

The State "KM" 36, Well #28 is located in the NW/4NW/4 of Section 36. Conoco, Inc. has 100% working interest and 87.5% NRI, State Lease No. B-11300.

The State "KL" 36, Well #2¶ is located in the NE/4NW/4 of Section 36. Conoco, Inc. has 100% working interest and 87.5% NRI, State Lease No. B-2366.

The S/2NW/4 is Conoco 100% working interest and 87.5% NRI, State Lease No. E-5376 with the remainder of Section 36 being 100% Conoco, Inc. working interest and 87.5% NRI, State lease No. B-2656.

Since ownership is identical under each of the State lease numbers, Conoco, Inc. is requesting to surface commingle production from the State "KM"36 #28 and State "KL" #29, allocating production to each lease number by monthly well test utilizing a test meter. The gas from each well will be separately metered and sold at the common sales meter. The Surface Commingling application submitted on August 13, 1997 by Conoco, Inc. did not reference the multiple lease numbers or the North Hardy Strawn pool, therefore this request is being submitted.

The initial Strawn well in this Section was placed in the South Cass Strawn pool, later revised to the North Hardy Strawn pool. We have separately submitted a request to add the North Hardy Strawn pool to the Hardy "36" State lease tank battery facility.

Page 2 Conoco, Inc. Hardy "36" State Lease battery

Enclosed please see a copy of the area plat, the listing and status of wells from each pool permitted at the battery and the battery diagram. Please let me know if you need any further documentation pertaining to this Surface Commingling request. Thank you.

Yours truly,

Ann E. Ritchie, Regulatory Agent

Conoco, Inc.

10 Desta Dr, Suite 100W Midland, TX 79705-4500

1-800-432-2967, (915) 684-6381, (915) 682-1458-fax; e-mail: Wtor1948@aol.com

cc: Reesa Wilkes-Conoco/Midland, Oil Conservation Division-Hobbs State Land Office – Oil & Gas Division

## Conoco, Inc.

# Hardy "36" State Lease Facility Current Producing Wells Section 36, T20S, R37E, Lea County, New Mexico

#### Hardy Simpson Ellenburger Production

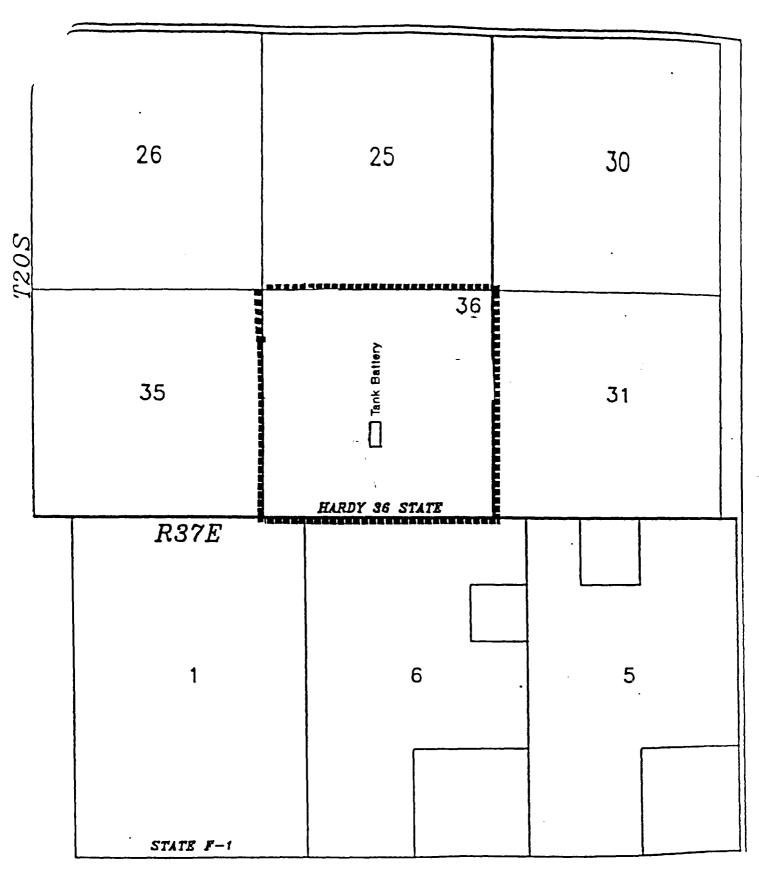
Harty Simpson Ene	HUUIZC	I I I I UU	uction							
Hardy 36 State #1	-	•		S. Cas	ss Strawn			Ltr. K		
Hardy 36 State #15		Simp/I					Unit :	Ltr. N		
Hardy 36 State #21	Hardy	Simp/E	Ellen/ &	2 N. H.	ardy Strav	<i>w</i> n	Unit :	Ltr. B		
Strawn Production										
Hardy 36 State #l	s Straw	n & Ha	Unit :	Ltr. K						
Hardy 36 State, #21	rdy Stra	ıwn & I	en	Unit Ltr. L						
Hardy 36 State, #26	Hardy	Strawn		Unit 1	Ltr. B					
Proposed Strawn Production										
State "KM" 36, Well	North	Hardy		Unit Ltr. D						
State "KL" 36, Well #	North Hardy Strawn					Unit Ltr. C				
North Hardy Tubb/Drinkard Production										
Hardy 36 State #2		North	Hardy	Tubb/I	Drink		Unit !	Ltr. K		
Hardy 36 State #3		Hardy		Unit Ltr. G						
Hardy 36 State #4		North	Hardy	Tubb/1	Drink		Unit 1	Ltr. J		
Hardy 36 State #7		North	Hardy	Tubb/l	Drink		Unit !	Ltr. E		
Hardy 36 State #18			Hardy				Unit !	Ltr. A		
Hardy 36 State #19		North	Hardy	Tubb/I	Drink		Unit !	Ltr. H		
Hardy 36 State #25			Hardy				Unit 1	Ltr. L		
	-	-	-	-	-	-	-	-		
API Gravity/Pool:										

#### API Gravity/Pool:


Hardy Simpson Ellenburger	42.5 API
North Hardy Tubb/Drinkard	42.5 API
Strawn	39.2 <b>AP</b> I


## Combined Hardy 36 State Lease Facility:

Strawn, Tubb/Drinkard, Simpson-Ellenburger 41.5 API



CONOCO INC.
PRODUCTION DEPARTMENT
HARDY 38 STATE LEASE
LEA COUNTY, NEW MEXICO
SCALE: 1" = 2000"







Job separation sheet