L. P. Thompson Division Manager Production Department Hobbs Division



Western Hemisphere Petroleum Division Continental Oil Company P.O. Box 460 1001 North Turner Hobbs, New Mexico 88240 (505) 393-4141

December 15, 1972

New Mexico Oil Conservation Commission (3) P. O. Box 2088 Santa Fe, New Mexico 87501

Gentlemen:

Application for Approval to Commingle Bone Spring Production -Bell Lake Unit Area, Lea County, New Mexico

Continental Oil Company has developed Bone Spring oil production in the Bell Lake Unit Area (Devonian Participating Area "A"). Bell Lake Bone Spring Well No. 3, located on State Lease E-5898 in the NE/4 NW/4 Sec. 6, Township 24 South, Range 34 East, has been producing from the Bone Spring formation for a number of years. The well was classified as noncommercial shortly after completion. Bell Lake Unit No. 11 has recently been completed as a Bone Spring producer on State Lease E-5896 in the SE/4 SW/4 Section 31, Township 23 South, Range 34 East. Production data is being gathered to evaluate whether this well may be classified as a valuable discovery of unitized substances. Pending this determination, Continental would like to minimize the investment required to handle the production from the Bone Spring formation on the two leases. Consequently, it is proposed to commingle the production in a single tank battery after separately metering the production from Bell Lake Unit No. 3.

The attached plat shows the two State leases involved, which are:

Lease E-5896 consisting of Section 31 and W/2 Section 32, Township 23 South, Range 34 East (Common Schools Beneficiary), and

Lease E-5898 consisting of N/2 and SE/4 Section 1, Township 24 South, Range 33 East, and N/2 and SW/4 of Section 6, Township 24 South, Range 34 East (Common Schools Beneficiary),

the location of the two wells and of the commingled tank battery. As shown on the exhibit, flowlines of each of the two wells will be laid to the tank battery as shown on the plat. A second well is contemplated to be drilled in the near future on Lease E-5896.

Fill hake-Spring Pool

NMOCC Page 2 December 15, 1972

A schematic diagram of the proposed commingling installation, which is in accordance with the applicable provisions of the current Commission "Manual for the Installation and Operation of Commingling Facilities," is also attached. Production from Well No. 3 (Lease Number E-5898) will enter a metering heater treater which will separate the gas, oil, and water, metering the water-free oil production, which will then be routed to the stock tanks. Production from Well No. 11 (Lease Number E-5896) will enter a standard heater treater which will permit separation of the oil, gas, and water, from which the water-free oil will enter the oil line to the stock tank. Production from Well No. 11 will be measured by the subtraction method. The oil from the two leases will be commingled in the oil line downstream from the heater treaters. Check valves will prevent flow from one lease facility to the other. The water from the heater treaters will be discharged into the salt water disposal line. Gas production will enter a common gas gathering line and will be used for lease fuel, vented or, at such time as gas volumes are sufficient to attract a market, will be sold to a gas gathering facility.

Beneficiary institution under both leases is the Common Schools. Continental Oil Company owns 100% of the working interest under both leases; consequently, the ownership is identical.

Both wells produce from the Bell Lake Bone Spring Pool. There should be no loss of revenue as a result of the commingling. In fact, production of both wells into common tankage should reduce the amount of time to achieve tank fill-up and materially reduce weathering losses.

The present producing rates for each of these wells as of this date are:

	011	Water	Gas
Bell Lake State 2 No. 3	73	18	34
Bell Lake Unit No. 11	134	79	321

Also attached is a copy of a letter from the Commissioner of Public Lands granting approval of this proposal.

Yours very truly,

Mamphan

L. P. Thompson

js Enc.

State of New Mexico

TELEPHONE 505-827-2748





Commissioner of Public Lands

ALEX J. ARMIJO COMMISSIONER

DIV. Mol.C.

Dⁱv, Engr. Div. O f. Mar

Proc C

Constr. Cond.

December 12, 1972

P. O. BOX 1148 SANTA FE, NEW MEXICO

HCEPS DIVISIONCONTINENTAL 011 Company P. 0. Box 460 Left 1 4 . 1001 North Turner Hobbs, New Mexico 88240

> Re: Application for Approval to Commingle Bone Spring Production-Bell Lake Unit Area, Lea County, New Mexico

ATTENTION: Mr. L. P. Thompson

Gentlemen:

Reference is made to your request dated December 1, 1972, requesting approval to Commingle Bone Spring Production from your Well No. 3 and Well No. 11, and as described in your letter pending a determination of commercial status.

You are hereby given approval to the above request. Any deviation from your proposed request will be reason to cancel approval. This approval is subject to like approval by the New Mexico Oil Conservation Commission.

Your Ten (\$10.00) Dollar filing fee has been received.

Very truly yours,

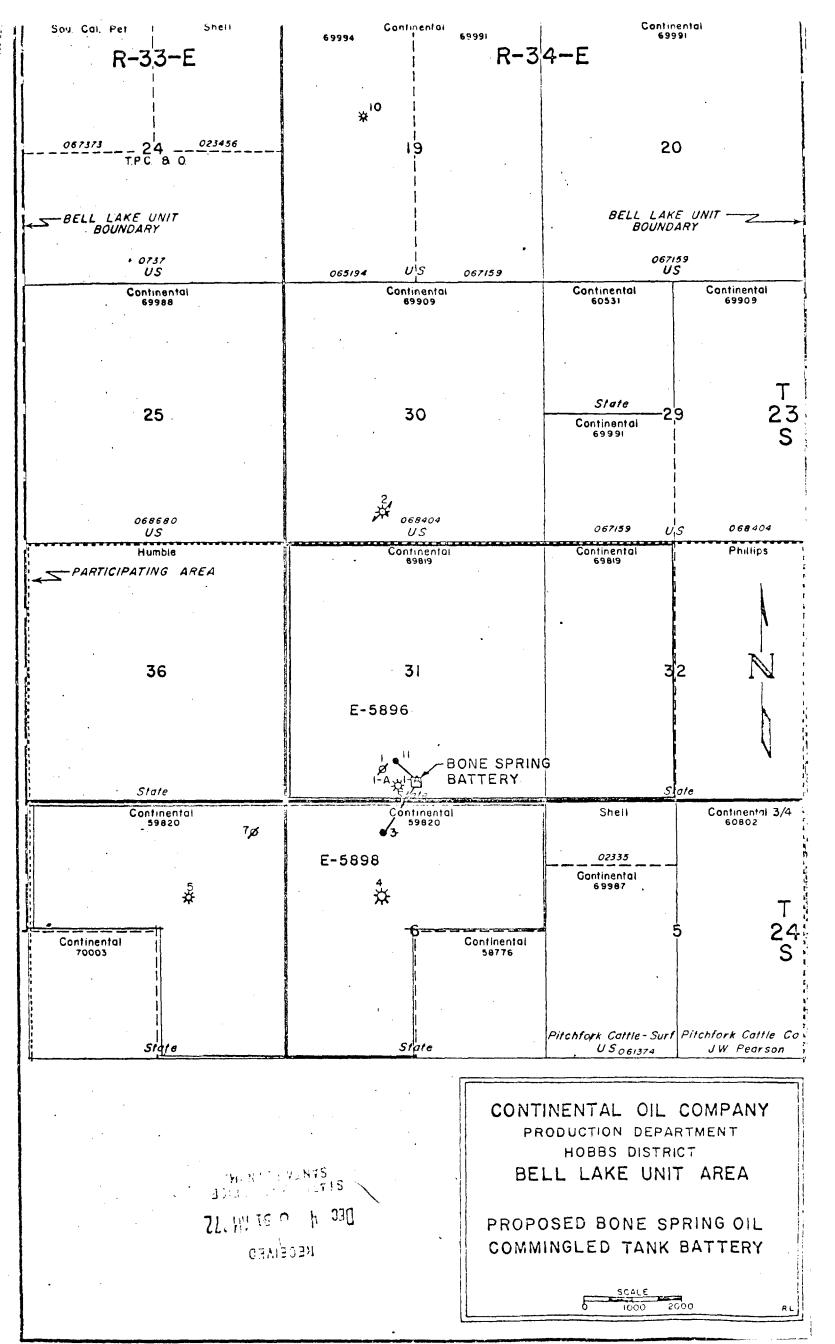
ral D/ GRAHAM, Director

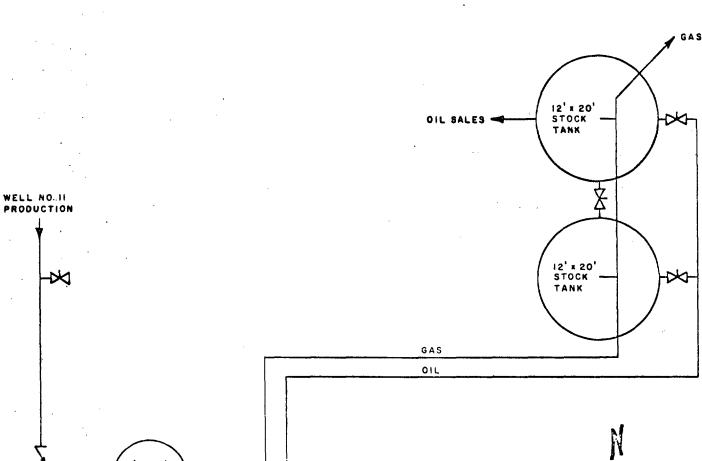
Oil and Gas Department

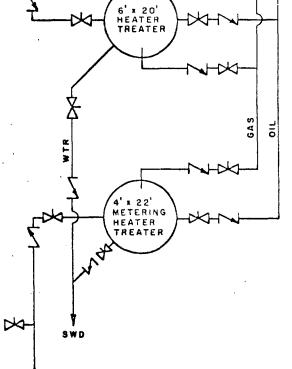
AJA/RDG/s encls. cc:

New Mexico Oil Conservation Commission Santa Fe, New Mexico

New Mexico Oil and Gas Accounting Commission State Leases E-5898 and E-5896













PROPOSED BELL LAKE BONE SPRING COMMINGLED BATTERY REDENKER DEC 4 0 51 AV 72 STANDED DE AV 72