Jones, William V

Full Name: Last Name: First Name: Job Title: Company:	Kim Stewart Stewart Kim Regulatory Analyst Nearburg Producing Company
Business Address:	3300 North "A" St Building 2, Suite 120 Midland, TX 79705
Business: Business Fax:	(915) 686-8235 (915) 687-4130
E-mail:	kstewart@nearburg.com
Categories:	Business

FATED TO KIM 5/30/02 3:20 PM BY WILL JOND

	<u>ــــــــــــــــــــــــــــــــــــ</u>						78		-10	/
53	02	SUSPENSENA	ENGINEER	WJ	LOGGED IN	KN	TYPE	M	P KN	213538633
									T	

ABOVE THIS LINE FOR DIVISION USE ONLY

NEW MEXICO OIL CONSERVATION DIVISION

- Engineering Bureau -1220 South St. Francis Drive, Santa Fe, NM 87505



ADMINISTRATIVE APPLICATION CHECKLIST

TH	IIS CHECKLIST IS MA	NDATORY FOR ALL ADMINISTRATIVE APPLICATIONS FOR EXCEPTIONS T WHICH REQUIRE PROCESSING AT THE DIVISION LEVEL IN SAN	TO DIVISION RU	JLES AND REGULATIO	NS
Applic	ation Acronyms				
	[DHC-Down [PC-Poe]	dard Location] [NSP-Non-Standard Proration Unit] [SD-Si hole Commingling] [CTB-Lease Commingling] [PLC-P ol Commingling] [OLS - Off-Lease Storage] [OLM-Off-L [WFX-Waterflood Expansion] [PMX-Pressure Maintenanc [SWD-Salt Water Disposal] [IPI-Injection Pressure In ified Enhanced Oil Recovery Certification] [PPR-Positive	ool/Lease C .ease Meas ce Expansio ncrease]	Commingling] urement] on]	
[1]	TYPE OF AP	PLICATION - Check Those Which Apply for [A]	5	L I	· ·
[,]	[A]	Location - Spacing Unit - Simultaneous Dedication		MAY - 3 2002	4.
		One Only for [B] or [C]			•
	[B]	Commingling - Storage - Measurement	X OLM		
	[C]	Injection - Disposal - Pressure Increase - Enhanced Oil Rec WFX PMX SWD IPI EOR			
	[D]	Other: Specify			
[2]	NOTIFICATI [A]	ON REQUIRED TO: - Check Those Which Apply, or Do Working, Royalty or Overriding Royalty Interest Own		bly	
	[B]	Offset Operators, Leaseholders or Surface Owner			
	[C]	Application is One Which Requires Published Legal N	lotice		
	[D]	Notification and/or Concurrent Approval by BLM or S U.S. Bureau of Land Management - Commissioner of Public Lands, State Land Offic			
	[E]	For all of the above, Proof of Notification or Publication	on is Attach	ed, and/or,	
	[F]	Waivers are Attached			

[3] SUBMIT ACCURATE AND COMPLETE INFORMATION REQUIRED TO PROCESS THE TYPE OF APPLICATION INDICATED ABOVE.

[4] **CERTIFICATION:** I hereby certify that the information submitted with this application for administrative approval is **accurate** and **complete** to the best of my knowledge. I also understand that **no action** will be taken on this application until the required information and notifications are submitted to the Division.

Note: Statement must be completed by an individual with managerial and/or supervisory capacity.

Kim Stewart	_ Kin Skeart	Regulatory Analyst	May 1, 2002
Print or Type Name	Signature	Title	Date
		kstewart@nearburg.com	
		e-mail Address	

Nearburg Producing Company

- - - - -

Exploration and Production 3300 North "A" Street Building 2. Suite 120 Midland. Texas 79705 915:686-8235 Fax 915:686-7806

May 1, 2002

Mr. David Catanach State of New Mexico Oil Conservation Division 1220 South St. Francis Drive Santa Fe, New Mexico 87505

RE: Lease Commingling for Off Lease Gas Measurement and Sales Meter Allocation Purposes Section 3-16S-28E, Section 10-16S-28E and Section 11-16S-28E Eddy County, New Mexico

Dear Sirs:

Nearburg Producing Company hereby requests administrative approval for Lease commingling for Off Lease Gas Measurement and sales meter allocation of the production from the wells listed on Attachment I.

The sales meter for said wells is located in Section 4, T16S, R28E, Eddy County, New Mexico. See Attachment II showing each well location and sales meter.

All production will be metered using orifice flow meters and integrated on each individual well and the meters will be calibrated on a regular basis. Nearburg will allocate the sales meter volumes using the individual wellhead meter and integrated volumes. All gas production will be produced from the Diamond Mound; Morrow (Gas). Federal and State royalties will not be reduced by using the proposed measurement method.

Also, enclosed Attachment IV, a copy of the notification letter, which was mailed to all interest owners and to the purchasers via Certified Mail.

If you have any questions, please feel free to contact me at the letterhead address.

Very truly yours,

min Stewar

Kim Stewart Regulatory Analyst

Enclosures

ATTACHMENT I

Crow Flats 3 Federal #1

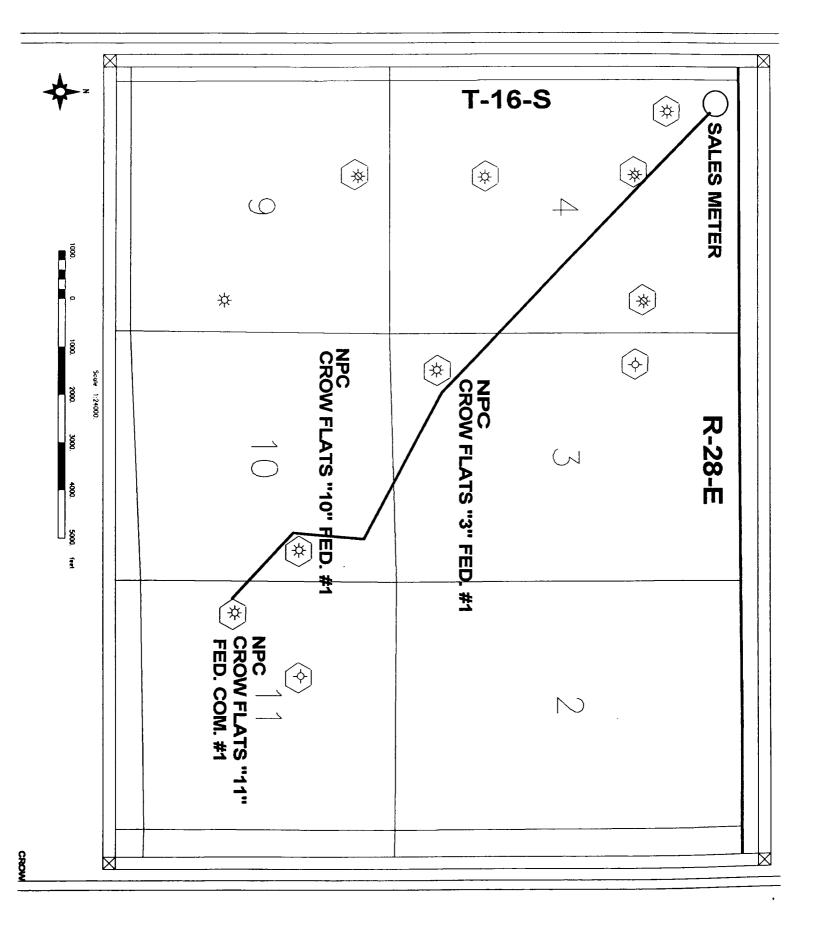
Unit M, 960' FSL and 760' FWL, Section 3-16S-28E Eddy County, New Mexico

Crow Flats 10 Federal Com #1

Unit H, 2310' FNL and 1310' FEL, Section 10-16S-28E Eddy County, New Mexico

Crow Flats 11 Federal Com #1

Unit L, 1980' FSL and 660' FWL, Section 11-16S-28E Eddy County, New Mexico



. į

Reference to question #8:

Detailed Economic Justification:

Nearburg wanted to negotiate a gas contract to keep all three wells economically viable. The three wells are all on Federal Leases. Since the majority of the gas is produced from one well, we needed to deliver the combined production of the three wells to the purchaser at a central point. This allowed us to negotiate a much better gas price for the lower producing wells. The two lower producing wells would have become uneconomic under a contract where the purchaser had to lay the pipe to the individual wells. Nearburg and the Working Interest Owners chose to lay pipe to the purchaser's central delivery point at no cost to the Royalty owner. (See Cost Below). This enabled us to receive a better gas contract and ultimately extended the economic life of the wells. Estimated cost paid by working Interest Owners:

Total costs:	<u>\$104,400</u>
Meters: 3 allocation meters @ \$4,000 each =	\$12,000
Pipeline: Approx. 1-3/4 miles @ \$10/FT =	\$92,400

Gas Gathering System - Allocation for Duke Wells Under Various Contracts One Property per Each Duke Meter

.

.

FEBRUARY 2002

Purchaser: Duke Energy Field Services

			Duke Mtr.	Duke Mtr.	Btu	Gross
	Property	Meter	Mcf	Mcf	Factor	Wellhead
Property	No.	No.	@ 15.025 sat @ 14.65 sat @ 14.65 sat	@ 14.65 sat	@ 14.65 sat	MMBtu
CROW FLATS 3 FED NO. 1	556146	708254SC	231	237	1.1688	277
CROW FLATS 10 FED NO. 1	556147	708252SC	9,624	9,870	1.1676	11,524
CROW FLATS 11 FED NO. 1	556148	708253SC	378	388	1.1675	453

Nearburg Producing Company

Exploration and Production 3300 North "A" Street Building 2, Suite 120 Midland, Texas 79705 915/686-8235 Fax 915/686-7806

ATTACHMENT IV

April 24, 2002

CERTIFIED MAIL – RETURN RECEIPT REQUESTED

- TO: INTEREST OWNERS AND PURCHASER (List Attached)
- RE: Notification of Application of Nearburg Producing Company for Administrative Approval for Lease Commingling for Off Lease Gas Measurement and Sales Meter Allocation Purposes Section 3, T16S, R28E, Eddy County, New Mexico Section 10, T16S, R28E, Eddy County, New Mexico Section 11, T16S, R28E, Eddy County, New Mexico

Dear Interest Owner or Purchaser:

Nearburg Producing Company hereby notifies you that it is seeking approval to first meter and then commingle and off lease measure gas production from wells listed on Attachment I. The common sales meter is located in Section 4, T16S, R28E, Eddy County, New Mexico. See Attachment II showing each well location and sales meter.

All production will be metered and integrated on each individual well and the meters will be calibrated on a regular basis. Nearburg will allocate the sales meter volumes using the individual wellhead meter and integrated volumes.

If you have objection to this request, then it is necessary for you to file a written objection within twenty (20) days of April 24, 2002, with Oil Conservation Division of the State of New Mexico and Bureau of Land Management. If you have no objection, then it is not necessary to do anything.

Please feel free to call if I can be of any assistance.

Very truly yours,

Kin Skusant

Kim Stewart Regulatory Analyst Encl.

ATTACHMENT IV (CON'T)

DISTRIBUTION LIST

Nearburg Exploration Co, L.L.C. PO Box 823085 Dallas, TX 75382-3085

Amoco Pipeline – ICT 502 North West Avenue Levelland, TX 77002

,

Duke Energy Service Two Warren Place 6120 S. Yale, Suite 1200 Tulsa, OK 74136

Eland Energy, Inc. 8150 North Central Expressway Suite 400 Dallas, TX 75206

Tim R. MacDonald 23 Graham Lane Lucas, TX 75002

Devon Energy Production Company, L. P. PO Box 108838 Oklahoma City, OK 73101-8838

Maverick Oil & Gas Corp. 201 West Wall, Suite 803 Midland, TX 79701

Form 3160-5 (June 1990) Do not use this	DEPARTMEN BUREAU OF L SUNDRY NOTICES A form for proposals to drill	OPERATOR'S CO ED STATES T OF THE INTERIOR AND MANAGEMENT ND REPORTS ON WELLS or to deepen or reentry to R PERMIT-" for such proposi	AFR 2 1 2002	FORM APPROVED Edget Bureau No. 1004-0135 Expires: March 31, 1993 5 Lesse Designation and Serial No. NM 18831 6.11 Incian, Allottee or Tribe Name
	SUBMIT I	N TRIPLICATE		7. If Unit or CA, Agreement Designation
1. Type of Well				24774
C, Oil 🛌	Gas Well Other			8. Well Name and No.
2. Name of Operator				Crow Flats 3 Federal #1
Nearburg Produ	cing Company			9. API Well No.
3. Address and Teleph			······································	30 015 30706
	dg 2, Suite 120, Midland, TX 7			10. Field and Pool, or Exploratory Area
4. Location of Well (Fo	ootage, Sec., T., R., M., or Survey Desc	ription)		Diamond Mound, Morrow
Unit M, 960' FS	L & 760' FWL, Sec 3-16S-28E			11. County or Parish, State
				Eddy County, NM
12. CHEC	K APPROPRIATE BOX(s)	TO INDICATE NATURE OF N	OTICE, REPORT, O	R OTHER DATA
TYPE	OF SUBMISSION		TYPE OF ACTION	
X Not	ice of Intent	Abandonment		Change of Plans
		Recompletion		
Sub	osequent Report	Plugging Back		Non-Routine Fracturing
		Casing Repair		Water Shut-Off
Fina	al Abandonment Notice	Altering Casing		Conversion to Injection

13. Describe Proposed or Completed Operations (Clearly state all pertinet details, and give pertinent dates, including estimated date of starting any proposed work. If well is directionally drilled, give subsurface locations and measured and true vertical depths for all markders and zones pertinent to this work.)*

Other Off Lease Gas Measurement & Ls Commgl.

Nearburg Producing Company requests for approval of Off Lease Gas Measurement for Sale Meter Allocations and Lease Commingling with the following wells:

- 1) Crow Flats 10 Federal Com #1 Unit H, 2310' FNL and 1310' FEL Section 10-16S-28E Eddy County, New Mexico
- 2) Crows Flats 11 Federal Com #1 Unit L, 1980' FSL and 660' FWL Section 11-16S-28E Eddy County, New Mexico





Dispose Water

(Note: Report results of multiple completion on Well Completion or Recompletion Report and Log form.)

14. I hereby certify that the foregoing is true and correct Signed Kim Sharp and the	Title Regulatory Analyst	Date	04/24/2002
(This space for Federal or State office use)			
Approved by Conditions of approval, if any:	Title	Date _	


Title 18 U.S.C. Section 1001, makes it a crime for any person knowingly and willfully to make to any department or agency of the United States any false, fictitious or fraudulent statements or representations as to any matter within its jurisdiction.

Form 3160-5 (June 1990) Do not use this for Us	DEPARTMENT BUREAU OF LA SUNDRY NOTICES AI m for proposals to drill of	OPERATOR'S D STATES OF THE INTERIOR ND MANAGEMENT ND REPORTS ON WELLS or to deepen or reentry to PERMIT-" for such prop	a different reservoir	CRM APPROVED CORM APPROVED Contrast Bureau No. 1004-0135 Contrast March 31, 1993 5. Lease Designation and Serial No. VMNM 95630 -6. If Indian, vilottee or Tribe Name
	SUBMIT IN	I TRIPLICATE	<u></u>	7. If Unit or CA, Agreement Designation
1. Type of Well			······································	NMNM 100724
Oil Gas	Other			8. Well Name and No.
2. Name of Operator				Crow Flats 10 Federal Com #1
Nearburg Producing	Company			9. API Well No.
3. Address and Telephone				30 015 30168
	2, Suite 120, Midland, TX 79			10. Field and Pool, or Exploratory Area
4. Location of Well (Footage	e, Sec., T., R., M., or Survey Descrip	otion)		Diamond Mound, Morrow
Unit H, 2310' FNL 8	k 1310' FEL, Sec 10-16S-28E	E		11. County or Parish, State
				Eddy County, NM
12. CHECK A	APPROPRIATE BOX(s) T	O INDICATE NATURE OF	NOTICE, REPORT, C	DR OTHER DATA
TYPE OF	SUBMISSION		TYPE OF ACTION	
X Notice o	fIntent			Change of Plans
	1	Recompletion		
Subsequ	uent Report	Plugging Back		Non-Routine Fracturing
		Casing Repair		Water Shut-Off
Final Ab	andonment Notice	Altering Casing		Conversion to Injection
		Other <u>Off Lease</u>	Gas Measurement & Ls Commgl.	Dispose Water (Note: Report results of multiple completion on Well Completion or Recompletion Report and Log form.)

13. Describe Proposed or Completed Operations (Clearly state all pertinet details, and give pertinent dates, including estimated date of starting any proposed work. If well is directionally drilled, give subsurface locations and measured and true vertical depths for all markders and zones pertinent to this work.)*

Nearburg Producing Company requests for approval of Off Lease Gas Measurement for Sale Meter Allocations and Lease Commingling with the following wells:

- 1) Crow Flats 3 Federal #1 Unit M, 960' FSL and 760' FWL Section 3-16S-28E Eddy County, New Mexico
- 2) Crows Flats 11 Federal Com #1 Unit L, 1980' FSL and 660' FWL Section 11-16S-28E Eddy County, New Mexico




APPROVED

5

LES BABYAK PETROLEUM ENGINEER

2002



Title 18 U.S.C. Section 1001, makes it a crime for any person knowingly and willfully to make to any department or agency of the United States any false, fictitious or fraudulent statements or representations as to any matter within its jurisdiction.

(June 1990) DEPARTME BUREAU OF SUNDRY NOTICES Do not use this form for proposals to d	TITED STATES INT OF THE INTERIOR LAND MANAGEMENT S AND REPORTS ON WELLS S AND REPORTS ON WELLS OR PERMIT-" for such proposals	FORM APPROVED udget Bureau No. 1004-0135 Expires: March 31, 1993 Lease Designation and Serial No. NMNM 95630 Lundian, Allottee or Tribe Name
SUBMI	T IN TRIPLICATE	7. If Unit or CA, Agreement Designation
 Type of Well Oil Well Well Name of Operator Nearburg Producing Company Address and Telephone No. 3300 N A St., Bldg 2, Suite 120, Midland, TX Location of Well (Footage, Sec., T., R., M., or Survey Dr Unit L, 1980' FSL & 660' FWL, Sec 11-16S-2 CHECK APPROPRIATE BOX(5) 	escription)	8. Well Name and No. Crow Flats 11 Federal Com #1 9. API Well No. <u>30 015 30592</u> 10. Field and Pool, or Exploratory Area Diamond Mound, Morrow 11. County or Parish, State Eddy County, NM DR OTHER DATA
TYPE OF SUBMISSION	TYPE OF ACTION	
Notice of Intent	Abandonment Abandonment Plugging Back Casing Repair Altering Casing	Change of Plans Change of Plans New Construction Non-Routine Fracturing Water Shut-Off Conversion to Injection Dispace Water
	OtherOff Lease Gas Measurement & Ls Commgl	Dispose Water (Note: Report results of multiple completion on Well Completion or Recompletion Report and Log form.)

13. Describe Proposed or Completed Operations (Clearly state all pertinet details, and give pertinent dates, including estimated date of starting any proposed work. If well is directionally drilled, give subsurface locations and measured and true vertical depths for all markders and zones pertinent to this work.)*

Nearburg Producing Company requests for approval of Off Lease Gas Measurement for Sale Meter Allocations and Lease Commingling with the following wells:

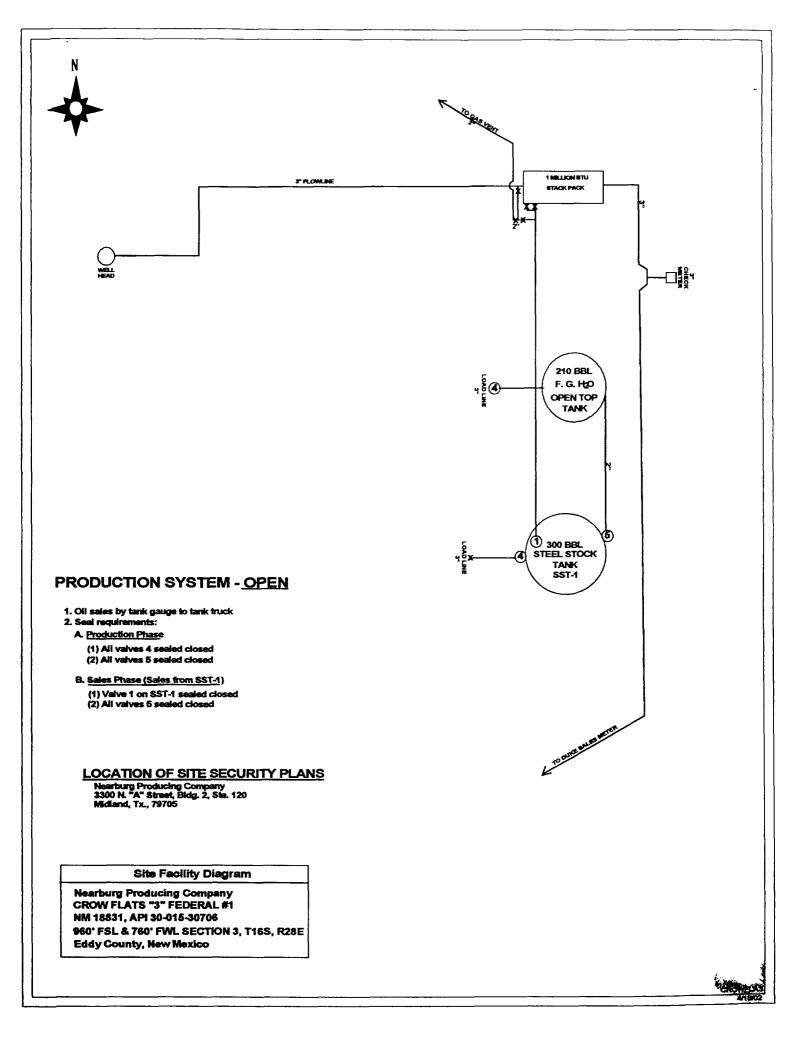
- 1) Crow Flats 10 Federal Com #1 Unit H, 2310' FNL and 1310' FEL Section 10-16S-28E Eddy County, New Mexico
- 2) Crows Flats 3 Federal #1 Unit M, 960' FSL and 760' FWL Section 3-16S-28E Eddy County, New Mexico

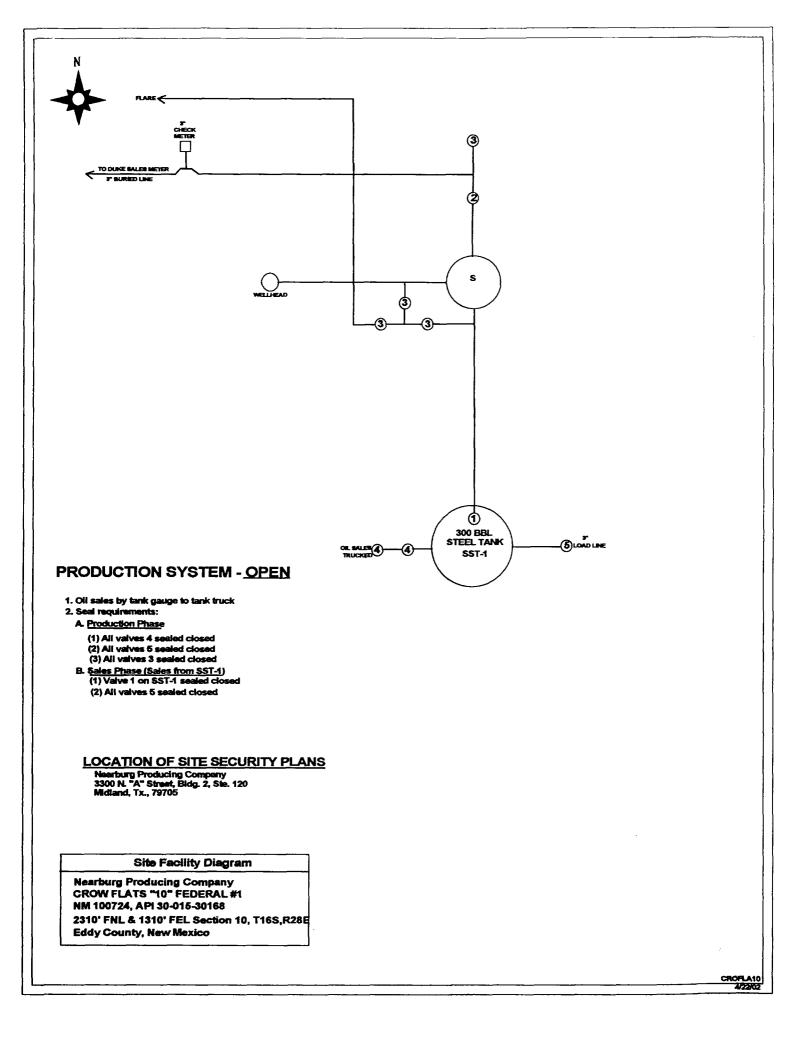
w/2 5000 11

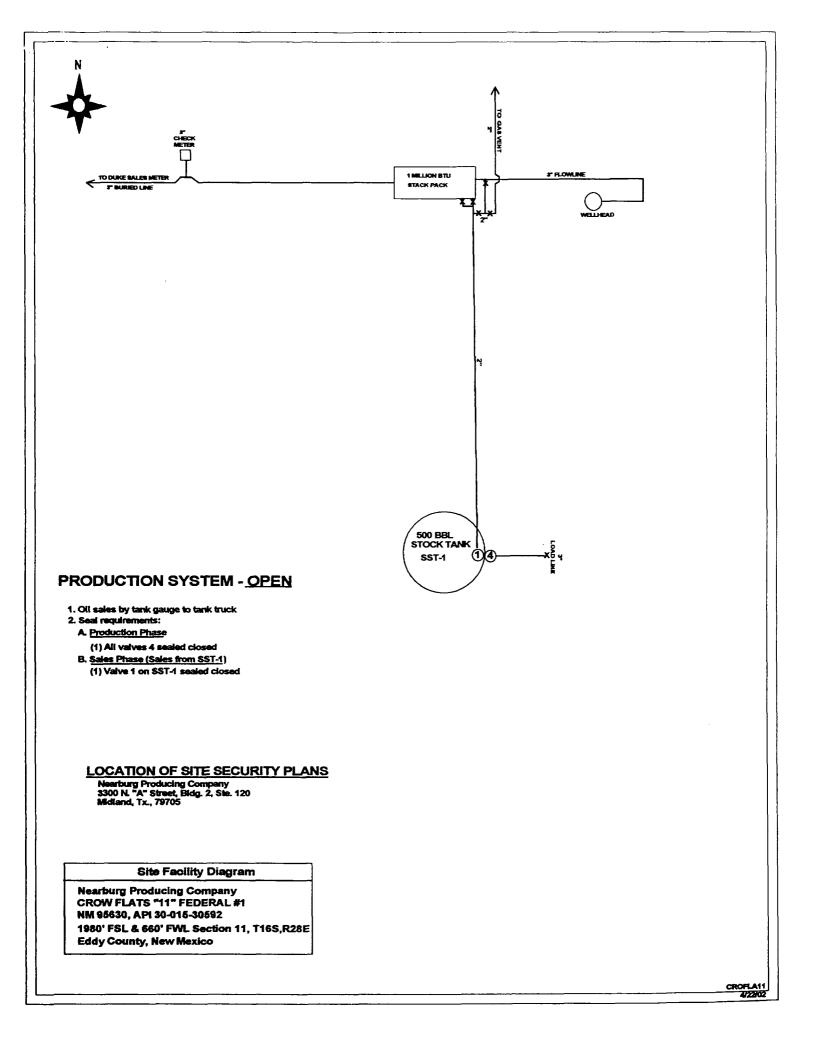


14. I hereby certify that the foregoing is true and correct Signed King Solewant	Title	Regulatory Analyst	Date	04/24/2002
(This space for Federal or State office use)				
Approved by Conditions of approval, if any:	Title		Date	

Title 18 U.S.C. Section 1001, makes it a crime for any person knowingly and wilifully to make to any department or agency of the United States any false, fictitious or fraudulent statements or representations as to any matter within its jurisdiction.







COMMISSIONER'S OFFICE Phone (505) 827-5760 Fax (505) 827-5766

ADMINISTRATION Phone (505) 827-5700 Fax (505) 827-5853

GENERAL COUNSEL Phone (505) 827-5713 Fax (505) 827-4262

PUBLIC AFFAIRS Phone (505) 827-1245 Fax (505) 827-5766 June 20, 2002

> James Bruce P. O. Box 1056 Santa Fe, NM 87504

Application of Concho Oil and Gas Corp. and Re: Nearburg Producing Company for Off Lease Gas Measurement and Approval of Surface Commingling of Production Eddy County, New Mexico

Dear Mr. Bruce:

We are in receipt of your application wherein on behalf of Concho Oil and Gas Corp. and Nearburg Producing Company you have requested our approval for lease commingling, off lease gas measurement and sales meter allocation from the following wells.

Well Name and Number	Description	Pool
Crow Flats 3 Federal #	1 SW/4SW/4 Sec. 3-16S28E	Diamond Mound Morrow
Crow Flats 10 Federal	Com #1 SE/4NE/4 Sec. 10-16S-28E	Diamond Mound Morrow
Crow Flats 11 Federal	Com #1 NW/4SW/4 Sec. 11-16S28E	Diamond Mound Morrow

It is our understanding that the sales meter for said wells is located in Section 4, Township 16 South, Range 28 East.

Since it appears that all the New Mexico Oil Conservation Division's rules and regulations have been complied with, and there will be no loss of revenue to the State of New Mexico as a result of your proposed operation, your request is hereby approved. Our approval is subject to like approval by the New Mexico Oil Conservation Division and the Bureau of Land Management.

Please submit a \$30.00 dollar filing fee.

If you have any questions or if we may be of further help, please contact Pete Martinez at (505) 827-5791.

. .

the recould a

Very truly yours,

5

RAY POWELL, M.S., D.V.M. COMMISSIONER OF PUBLIC LANDS

BY: 1.0 ℃ JAMI BAILEY, Director Oil, Gas and Minerals Division (505) 827-5744 RP/JB/pm pc: Reader File OCD-Attention: David Catanach, Ben Stone, BLM-Roswell, Attn: Mr. Armando Lopez



New Mexico State Land Office **Commissioner of Public Lands** Ray Powell, M.S., D.V.M.



COMMERCIAL RESOURCES Phone (505) 827-5724 Fax (505) 827-6157

MINERAL RESOURCES Phone (505) 827-5744 Fax (505) 827-4739

ROYALTY MANAGEMENT Phone (505) 827-5772 Fax (505) 827-4739

SURFACE RESOURCES Phone (505) 827-5793 Fax (505) 827-5711