NSL MACK ENERGY CORPORATIO

Post Office Box 960 Artesia, New Mexico 88211-0960 (505) 748-1288 / FAX (505) 746-2362

November 30, 2000

Oil Conservation Division Attn: Mike Stogner 2040 South Pacheco Santa Fe, NM 87505

SERVATION DI

Dear Mr. Stogner:

Mack Energy Corporation respectfully requests an administrative approval without notice and hearing of the following unorthodox well location.

Because of our desire to drill this well in a timely manner, we also request your approval be expedited. The well location and legal description is as follows:

Continental A State #7 2314 FNL & 1968 FWL Sec. 30, T17S, R29E Eddy County, New Mexico

The well will be completed in the Yeso formation in the Empire Yeso Pool.

Attached to this application are the following exhibits.

- *A.)* Well location and acreage dedication plat (form C-102) filed with the Artesia office of the Oil Conservation Division (Exhibit A).
- B.) A plat showing the proposed unorthodox locations, the respective proration units, and the offsetting proration units (Exhibit B).
- C.) A map showing the reason for the unorthodox location, the original location would have fallen on top of or too close to existing pipelines (Exhibit C).
- D.) A lease & well location map showing that there is 1 existing Empire Yeso well on the 40-acre tract, 1 well staked and 2 other possible locations for 10-acre spacing (Exhibit D).

Oil Conservation Division November 30, 2000 Page 2

Moving the location 54' east and 4' south will give the distance needed to build a location away from the existing pipelines. The location would have to be moved approximately 600 feet west or northwest to get away from the pipelines to make it orthodox. This will interfere with the existing well and the other 2 locations that will be staked in the future. There are no other possible orthodox locations for this well due to future locations being located on 10-acre spacing.

Mack Energy Corporation is the operator of the adjoining spacing units. Attached is a Signature Page containing the working interest owners in the adjoining spacing units and their approval of the unorthodox location.

Thank you for your assistance in this matter. If you have any questions, please feel free to call.

Sincerely,

MACK ENERGY CORPORATION

latt J. Brewer

Matt J. Brewer Geological Engineer

MB/

Enclosures

DISTRICT I P.O. Box 1969, Hobbs, NM 88241-1980

DISTRICT II P.O. Drawer DD, Artemia, NM 86211-0719

DISTRICT III 1000 Rio Brazos Rd., Aztec, NM 87410 OIL CONSERVATION DIVISION P.O. Box 2088 Santa Fe, New Mexico 87504-2088 Form C-102 Revised February 10, 1994 Submit to Appropriate District Office State Lease - 4 Copies Fee Lease - 3 Copies

AMENDED REPORT

County

FDDY

DISTRICT IV P.O. Box 2088, Santa Fe, NM 87504-2088

8

WELL LOCATION AND ACREAGE DEDICATION PLAT

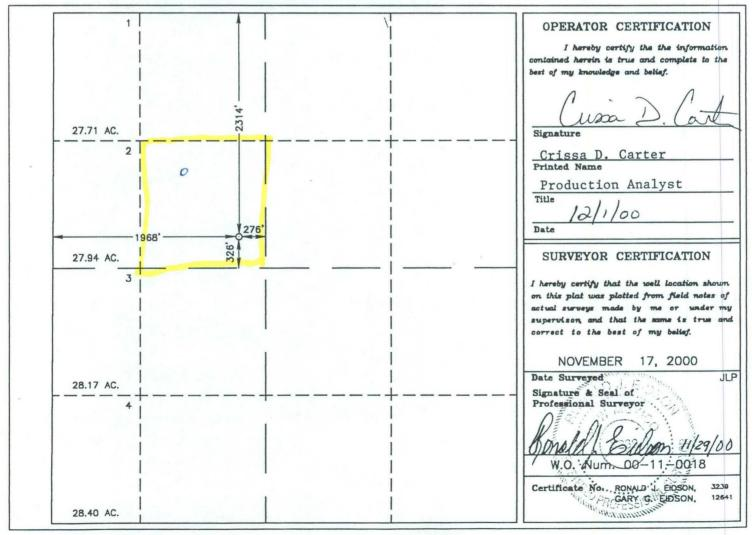
Pool Code	Pool Name		
96210	Empire Yeso		
Property	Well Number		
CONTINENTA	7		
Operator Name		Elevation	
MACK ENERGY	3643		
	96210 Property CONTINENTA Operator	96210 Empire Yeso Property Name CONTINENTAL "A" STATE	

UL or lot No. Section Township Range Lot Idn Feet from the North/South line Feet from the East/West line F 30 17 S 29 E 2314 NORTH 1968 WEST

Bottom Hole Location If Different From Surface

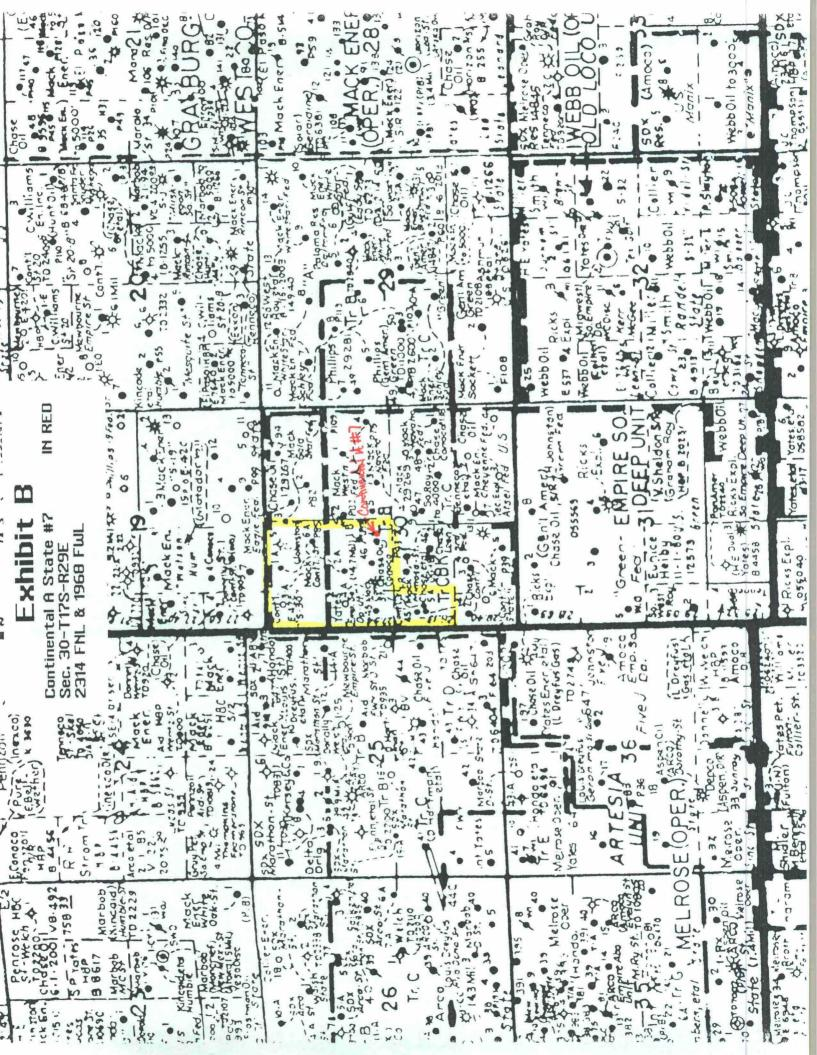
UL or lot No.	Section	Township	Range	Lot Idn	Feet from the	North/South line	Feet from the	East/West line	County
Dedicated Acres	Joint o	r Infill Co	nsolidation	Code Or	der No.				I
40									

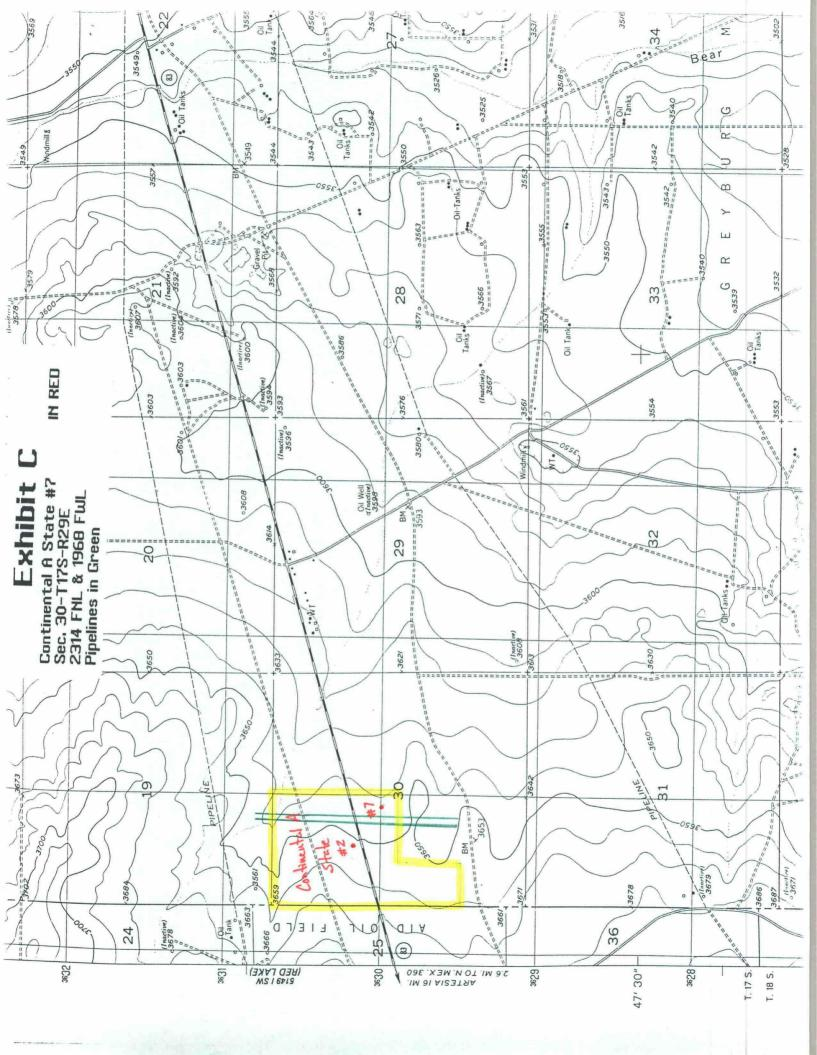
NO ALLOWABLE WILL BE ASSIGNED TO THIS COMPLETION UNTIL ALL INTERESTS HAVE BEEN CONSOLIDATED OR A NON-STANDARD UNIT HAS BEEN APPROVED BY THE DIVISION

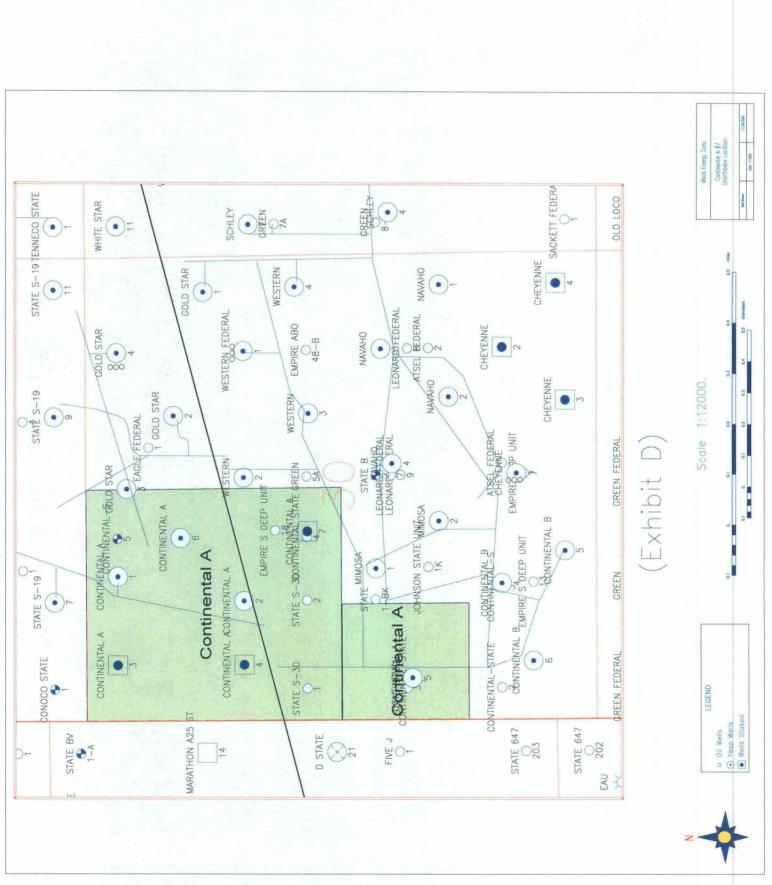


State of New Mexico

Energy, Minerals and Natural Resources Department







ŝ

Colores . Line

SIGNATURE PAGE

The undersigned approves of Mack Energy Corporation's request to drill the following unorthodox location. This well encroaches the SW/4 NE/4, NE/4 SW/4, & NW/4 SE/4 Sec. 30-T17S-R29E:

Continental A State #7 2314 FNL & 1968 FWL Sec. 30-T17S-R29E

CHASE OLL CORPORATION By:

Robert C. Chase, President

Date: 12-1-00

Date: 11-30-00

Date: /2 - /-00

MACK C. AND MARILYN Y. CHASE **TRUST, U/T/A DATED 11/21/83**

By: Mock C, Chase Mack C. Chase

ROBERT CHASE By:

Robert C. Chase

B√. Not Hou Richard L. Chase

Date: 12-1-00

GERENE DIANNE CHASE CROUCH Dealing in per sole and separate property .

m B∕∕ Rebecca S. Ericson, Attorney-in-Fact

Date: //-30-00

BILL W. CHASE

By: Bill W. Chase

BUCKHORN ENTERPRISES CORPORATION By é

J. Thomas Brewer

Date: $\frac{11/.36 \neq 66}{30 \neq 60}$

CMD :	ONGARD	12/13/00 15:45:19
OG6IWCM INÇ	UIRE WELL COMPLETIONS	OGOMES -TPF4
API Well No : 30 15 29697	Eff Date : 07-31-1998	WC Status : A
Pool Idn : 96210 EMPIRE; Y	ESO	
OGRID Idn : 13837 MACK ENE	RGY CORP	
Prop Idn : 21044 CONTINEN	TAL A STATE	
Well No : 002 GL Elevation: 3652		
GL Elevación. 5652		
U/L Sec Town	ship Range North/South	East/West Prop/Act(P/A)
B.H. Locn : F 30 17S	29E FTG 1650 F N !	FTG 1251 F W P
Lot Identifier:		
Dedicated Acre: 40.00		
Lease Type : S		
Type of consolidation (Comm,	Unit, Forced Pooling - C,	/U/F/O) :
M0025: Enter PF keys	to scroll	

PF01 HELP	PF02	PF03 EXIT	PF04 GoTo	PF05	PF06
PF07	PF08	PF09	PF10 NEXT-WC	2 PF11 HISTORY	PF12 NXTREC

Page: 1 Document Name: untitled - -----ONGARD 12/13/00 15:43:06 CMD : INQUIRE WELL COMPLETIONS OG6IWCM OGOMES -TPF4 API Well No : 30 15 30310 Eff Date : 11-05-1998 WC Status : A Pool Idn : 96210 EMPIRE; YESO OGRID Idn : 13837 MACK ENERGY CORP Prop Idn : 22366 WESTERN FEDERAL Well No : 002 GL Elevation: 3641 U/L Sec Township Range North/South East/West Prop/Act(P/A) B.H. Locn : G 30 17S 29E FTG 1650 F N FTG 2310 F E P Lot Identifier: Dedicated Acre: 40.00 Lease Type : F Type of consolidation (Comm, Unit, Forced Pooling - C/U/F/O) : M0025: Enter PF keys to scroll

PF01 HELPPF02PF03 EXITPF04 GoToPF05PF06PF07PF08PF09PF10 NEXT-WCPF11 HISTORYPF12 NXTREC

12/13/00 15:41:15

.

CMD : OG5SECT ONGARD INQUIRE LAND BY SECTION

. _____

OGOMES -TPF4 PAGE NO: 1

Sec : 30 Twp : 17S Rng : 29E Section Type : NORMAL

1	С	B	A
27.71	40.00	40.00	40.00
CS	CS		
E04201 0000	E04201 0000		
CONOCO INC	CONOCO INC	Federal owned	Federal owned
U 09/11/60	U 09/11/60	U	U
А	AA	A A A	A A
2	F		 H
27.94	40.00	40.00	40.00
CS	CS		
E04201 0000	E04201 0000		
CONOCO INC	CONOCO INC	Federal owned	Federal owned
UU 09/11/60	UU 09/11/60	UU	U U
A A	AAA	A A A 	AAA
PF01 HELP PF02	PF03 EXIT P	F04 GoTo PF05	 PF06
PF07 BKWD PF08 FWI	D PF09 PRINT P	F10 SDIV PF11	PF12

12/13/00 15:41:22 OGOMES -TPF4

CMD : OG5SECT ONGARD INQUIRE LAND BY SECTION

.....

PAGE NO: 2

Sec : 30 Twp : 17S Rng : 29E Section Type : NORMAL

3	K	J	I
28.17	40.00	40.00	40.00
CS	CS	CS	CS
E04201 0000	OG0181 0001	OPEN	OPEN
CONOCO INC	HARVEY E YATES CO	1	
UU 09/11/60	UU 09/18/66	UUR	UUR
A A A	AAAA	AAAA	AAAA
4	N	0	
28.40	40.00	40.00	40.00
CS	CS	CS	CS
B07596 0000	B07596 0000	OPEN	OPEN
CONOCO INC	CONOCO INC		
UU 05/10/48	UU 05/10/48	UR	UR
A A	A A A A 	A A A 	AA
F01 HELP PF02	PF03 EXIT P	F04 GoTo PF05	PF06
O7 BKWD PF08 FW	D PF09 PRINT P	F10 SDIV PF11	PF12