OIL CONSERVATION COMMISSION Hobbs DISTRICT

OIL CONSERVATION COMMISSION BOX 2088		DATE	November 16, 1977
SANTA FE, NEW MEXICO	**	RE:	Proposed MC Proposed DHC Proposed NSL Proposed SWD Proposed WFX Proposed PMX NSP
Gentlemen:	M 21 1977		
I have examined the application dated			
for the <u>Continental Oil Co.</u>			
Operator	Lease and	Well No.	Unit, S-T-R
and my recommendations are as follows:			
0.KJ.S.			
			
			



L. P. Thompson Division Manager Production Department Hobbs Division Continental Oil Company P.O. Box 460 1001 North Turner Hobbs, New Mexico 88240 (505) 393-4141

November 8, 1977

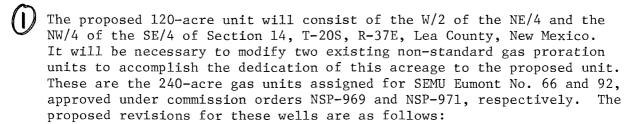
New Mexico Oil Conservation Commission P.O. Box 2088 Santa Fe, New Mexico 87501

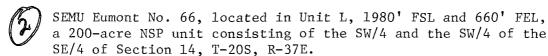
Attention Joe D. Ramey, Secretary-Director

Gentlemen:

Application for NSP Unit, SEMU Eumont No. 98, 2310' FNL and 1980' FEL of Section 14, T-20S, R-37E, Lea County, New Mexico

Continental Oil Company respectfully requests administrative approval for a 120-acre non-standard gas proration unit for its SEMU Eumont No. 98, located in Unit G, Section 14, T-20S, R-37E, Lea County, New Mexico. Approval is requested under Rule R-1670 of the Special Rules and Regulations for the Eumont Gas Pool.





SEMU Eumont No. 92, located in Unit C, 660' FNL and 1980' FWL, a 160-acre NSP consisting of the W/2 and the NE/4 of the NW/4 of Section 14, T-20S, R-37E.

The proposed units conform to requirements in entirety as follows:

- 1) Said unit consists of contiguous quarter-quarter sections (and/or lots).
- Said unit lies wholly within a single governmental section.
- 3) The entire proposed unit may be reasonably presumed to be productive of gas.

NMOCC Page 2 November 8, 1977

- 4) The length or width of said unit does not exceed 5,280 feet.
- 5) Copies of this application have been furnished by certified mail to all offset operators and all operators within said section.

Plats enclosed show the proposed units, the location of wells No. 66, 92 and 98 and offset ownerships. In compliance with regulatory procedures offset operators are being notified by copy of this letter.

It is respectfully requested that the Commission issue orders giving administrative approval to these NSP requests.

Yours very truly,

CRB:rej
CC+enc:

New Mexico Oil Conservation Commission P.O. Box 2088

Santa Fe, New Mexico 87501 (Original + 2)

New Mexico Oil Conservation Commission P.O. Box 1980 Hobbs, New Mexico 88240

Working Interest Owners:

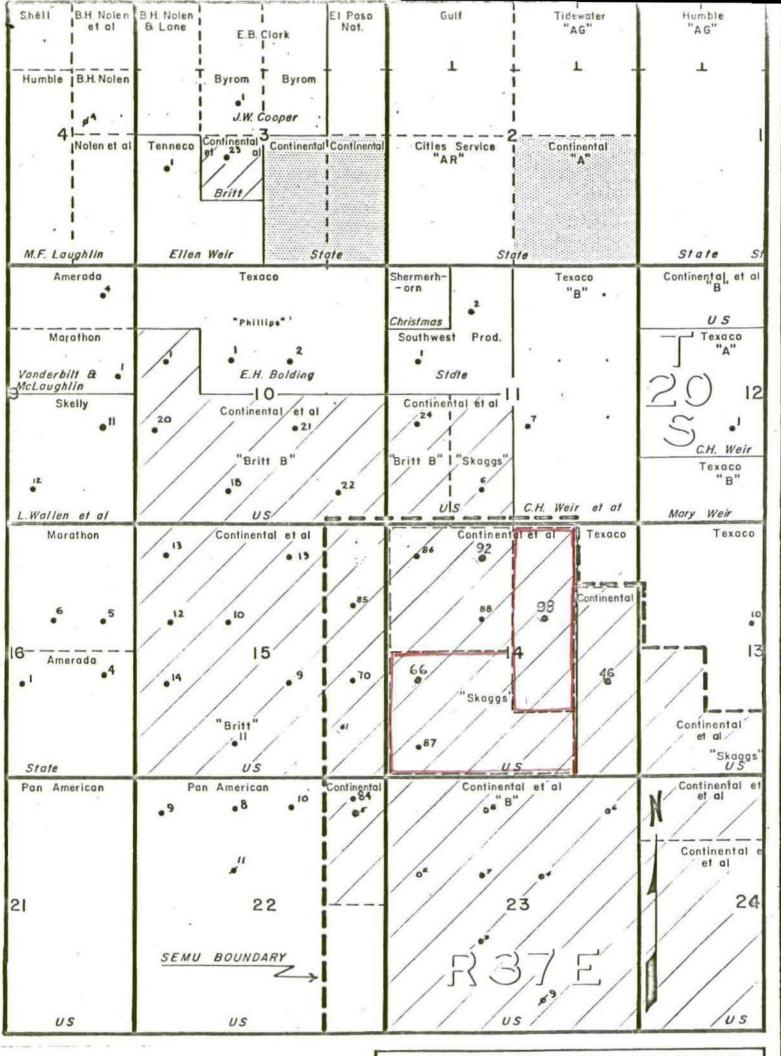
Amoco Production Company Drawer "A" Levelland, Texas 79336


Chevron Oil Company P.O. Box 1660 Midland, Texas 79701

Atlantic Richfield Company P.O. Box 1710 Hobbs, New Mexico 88240

Offset Operators:

Texaco, Inc.
P.O. Box 728
Hobbs, New Mexico 88240







L. P. Thompson Division Manager

E. L. Oshlo Assistant Division Manager

Production Department Hobbs Division North American Production

Continental On C. P.O. Box 460
1001 North Turner Hobbs, New Mexicó 88240
(505) 393-4141

November 16, 1977

New Mexico Oil Conservation Commission P. O. Box 2088 Santa Fe, New Mexico 87501

Attention Joe D. Ramey, Secretary Director

Dear Sir:

Application for NSP Unit - SEMU Eumont No. 98, 2310' FNL and 1980' FEL of Section 14, T-20S, R-37E, Lea County, New Mexico

Please refer to our application for a 120-acre non-standard proration unit for subject SEMU Eumont No. 98. Our request was submitted on November 8, 1977, and it involved the realignment of gas proration units for SEMU Eumont Nos. 92 and 66.

The proposed reassignment of acreage to the NSP unit for SEMU Eumont No. 92, as described in the second paragraph of the application, was erroneous. The correct dedication is the NW/4 of Section 14, T-20S, R-37E.

Your prompt response to this request is appreciated.

Yours very truly,

E.C. Cell

CRB:ses

DISTRIBUTION OF COPIES

New Mexico Oil Conservation Commission P. O. Box 1980 Hobbs, New Mexico 88240

W. I. Owners:

Amoco Production Company Drawer "A" Levelland, Texas 79336

Chevron Oil Company P. O. Box 1660 Midland, Texas 79701

Atlantic Richfield Company P. O. Box 1710 Hobbs, New Mexico 88240

Offset Operators:

Texaco, Inc.
P. O. Box 728
Hobbs, New Mexico 88240

3 NSPS Cumon + Gas Pool SEMU Eugent #98 120 ocre W/2 NE/4 & NOTSE4 14-205-37E 1091 - nw14SEMU Eumon & No 66 200 acre SW/4 and SW/4 SE/4 14-208-37 C Supercede NSP 969 56M4 Eumon + #92 160acre NSP NW/4 14-205-37 E Supercede NSP 971 Wating period 30 days 12-9-77