

1

## PHILLIPS PETROLEUM COMPANY

ODESSA, TEXAS 79762 4001 PENBROOK

NATURAL RESOURCES GROUP Exploration and Production

December 21, 1979

Nonstandard Unit Sims Well No. 2--Unit E, 24, T-22-S, R-37-E, Lea County, Blinebry Gas Pool Coiland New Mexico Department of Energy & Minerals (3) Oil and Gas Division P. O. Box 2088 Santa Fe, New Mexico 87501 Attention: Mr. Joe D. Ramey Director County, Blinebry Gas Pool Nell N, Nell 37 6 Nell N, Nell 37 6 Sly 37 6 Out 16 County Director

Gentlemen:

We respectfully request administrative approval of an exception to Blinebry Gas Pool Special Rule Number 5 (A) of Order Number R-1670 to allow the dedication of a <u>120-acre proration unit</u> to the Sims Well No. 2. The proposed unit is described as the <u>northeast quarter and south half</u> of the northwest quarter, Section <u>24</u>, <u>T-22-S</u>, <u>R-37-E</u>, Lea County, with Well No. 2 located <u>1980'</u> from north and 661' from west section lines. This nonstandard unit is necessitated by the reclassification effective January 1, 1980, of Well No. 4 from gas to oil status and the required separated designation of proration units dedicated to oil and gas wells.

Attached is Form C-102 reflecting the dedicated acreage and well location, a lease plat reflecting offset operators, and a current list of mailing addresses for each offset operator.

Offset operators are hereby requested by certified mail to waive objections to the proposed nonstandard unit to be dedicated to Sims Well No. 2. Copies of certified mail receipts are also attached for your information.

Your consideration and advice subject to the 30-day waiver waiting period will be appreciated.

Yours very truly, JT. Harold McLemore

OIL COMSE WATION DIVISIONAREA Regulation and Proration Analyst SANTA FE

THM:skm Attachments

cc: New Mexico Oil Conservation Division Box 1980 Hobbs, New Mexico 88240

(Offset Operators per addressee list)

#### PHILLIPS PETROLEUM COMPANY

### Sims No. 2

Unit E, Sec. 24, T-22-S, R-37-E, Lea County


Blinbry - Gas Pool

LEASE OFFSET OPERATORS:

• • •

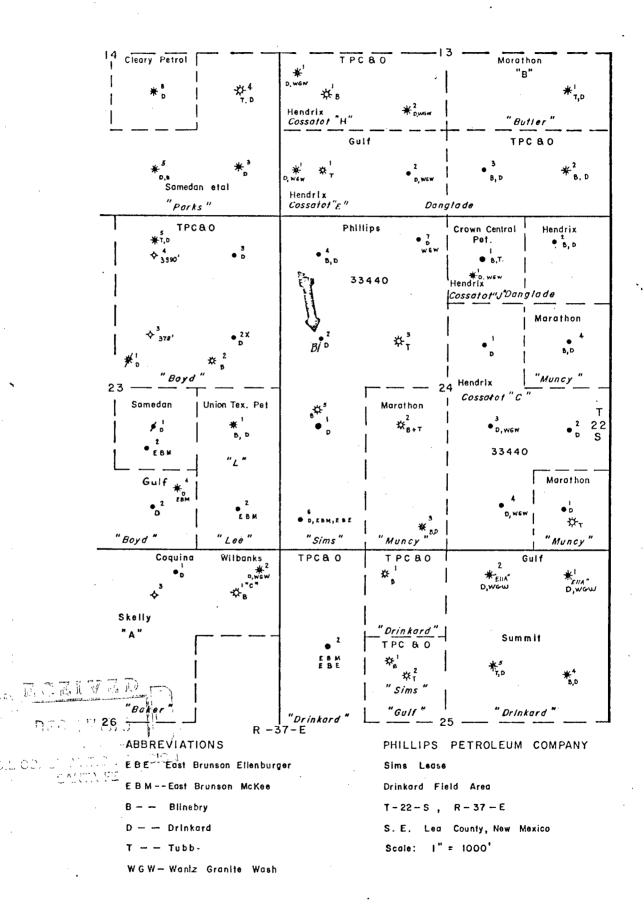
Coquina Oil Corp., Box 2960, Midland, Texas 79702 Crown Central Petroleum Corp., Suite 1002, Wilco Bldg., Midland, Texas 79701 Gulf Energy and Minerals, Inc., Box 1150, Midland, Texas 79701 John H. Hendrix Corp., 525 Midland Tower, Midland, Texas 79701 Marathon Oil Company, Box 552, Midland, Texas 79702 Samedan Oil Corporation, 2207 Wilco Bldg., Midland, Texas 79701 Texas Pacific Oil Company, Inc., 1700 One Main Place, Dallas, Texas 75250 Union Texas Petroleum, 1300 Wilco Bldg., Midland, Texas 79701 Bruce A. Wilbanks, Box 763, Midland, Texas 79701

)

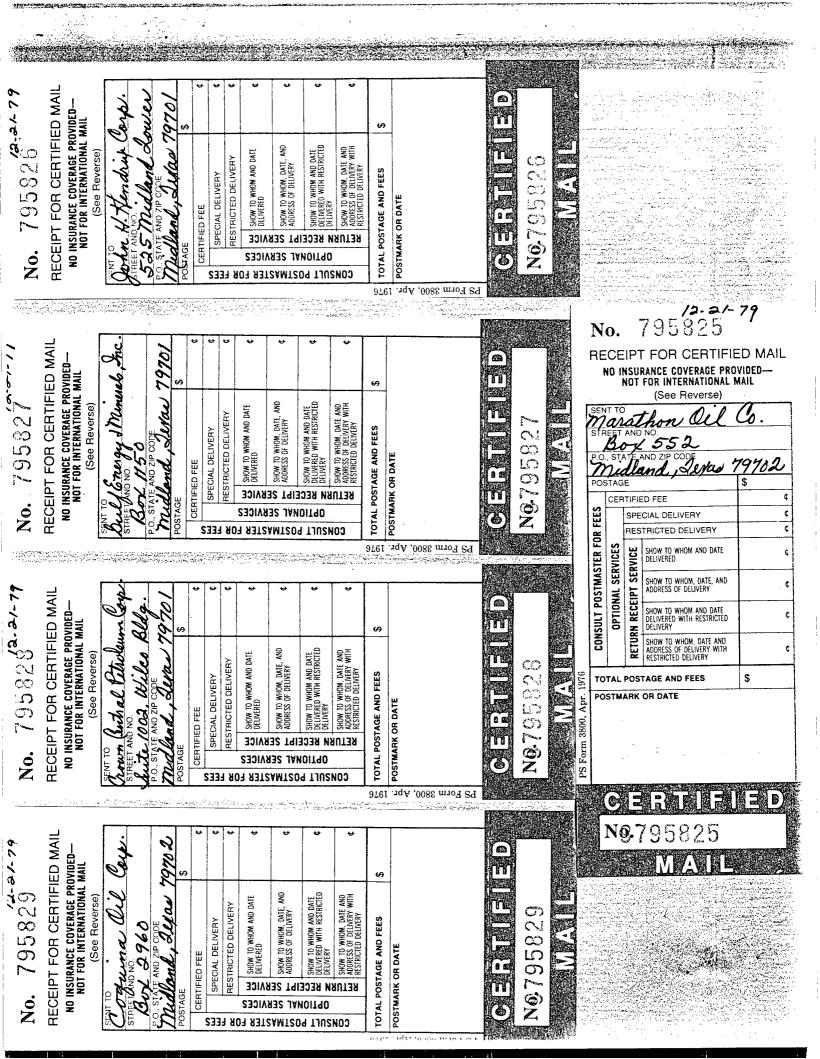



NEW MEXICO OIL CONSERVATION COMMISSION Effective date: 1-1-80 WELL LOCATION AND ACREAGE DEDICATION PLAT						Form C-102 Supersedes C•128 Effective 1-1-65
Amended: Non-st	tandard Gas Pron	ation Unit	er hourdaries of	the Section		Ellective 1-1-03
Operator	All dista	Lease	er boundaries of			Well No.
	troleum Company		Sims	••••		2
	24	22-S	е 37-Е	County	Lea	
Actual Footage Location of 1980 feet fi	. 1	line and 661			wet	
	rom the <b>NOTTH</b> Producing Formation	line and 001 Pool	tee	et from the	west	line Dedicated Acreage:
3322'GR, 3335'RKB Blinebry			BlinebryGas			120 Acres
1. Outline the acreage dedicated to the subject well by colored pencil or hachure marks on the plat below.						
2. If more than one lease is dedicated to the well, outline each and identify the ownership thereof (both as to working interest and royalty).						
dated by commun	itization, unitization	, force-pooling. etc?			nterests of	all owners been consoli-
Yes N	lo It answer is "	'yes," type of consoli	dation			
If answer is "no," list the owners and tract descriptions which have actually been consolidated. (Use reverse side of						
this form if necessary.)						
	-				•	munitization, unitization, approved by the Commis-
	111111111111111111111111					
D	Ċ	В		А		CERTIFICATION
1					I hereby c	ertify that the information con-
1					-	ein is true and complete to the
					bestarmy	knowledge and belief.
1980' 1					2	Muller
f#j <del>,f+</del> //+++		<u> </u>			Name	O
E	F	G		Н	W. J Position	J. Mueller
	;	r - -	1		1	Engineering Spec.
- 661' - #2	2				Company	<u> </u>
₩ 001 ¥72						llips Petroleum Co.
			1		Date	ember 20, 1979
Jun 111111111111111111111111111111111111	Leveles and second		l 		Deet	20, 1979
	K	J		I		
		mild be so in more with			l hereby	certify that the well location
	p.m. 1932	Wall W mall				this plat was plotted from field
	, in the second s	ESTIVIED				actual surveys made by me or supervision, and that the same
			 		is true a	nd correct to the best of my
	10 1 2 D	N F N DITCION	• 		know ledge	and belief.
		SANTA FE	+			
M I	N	0	1	Р	Date Survey	
			1			ne 11, 1947
			1		Registered F	Professional Engineer
			l		and/or Land	Surveyor
	<u></u>		ŀ L			E. Spry
					Certificate N	No. 679

I



I






# Gulf Oil Exploration and Production Company

J. M. Thacker GENERAL MANAGER PRODUCTION SOUTHWEST DISTRICT P. O. Drawer 1150 Midland, TX 79702

### WAIVER



State of New Mexico Energy and Minerals Department Oil Conservation Division Post Office Box 2088 Santa Fe, New Mexico 87501

Gentlemen:

RE: Application for a Non-Standard Proration Unit for the Sims Lease, Blinebry Gas Pool, Well No. 2, Lea County, New Mexico.

This is to advise that Gulf Oil Corporation has been given due notice that Phillips Petroleum Company has made application for a Non-Standard Proration Unit for the Sims Lease, Well No. 2, in the Blinebry Gas Pool.

We hereby waive any objection to the granting of this application for a non-standard unit described as the northeast-quarter and south-half of the northwest-quarter for Well No. 2 which is located in Unit E, 1980' FNL and 661' FWL of Section 24, T-22-S, R-37-E, Lea County, New Mexico.

EXECUTED this \_\_\_\_\_\_ day of JANUARY, 1980.

Yours very truly, GULF OIL CORPORATION

D. T. BERLIN

Manager - Engineering

RTR:sdn

