
on Company, U.S.A. POST OFFICE BOX 1600 • MIDLAND, TEXAS 79702-1600



September 4, 1987

Application for Nonstandard Proration Unit New Mexico "FC" State Well No. 2

New Mexico Oil Conservation Commission P. O. Box 2088 Santa Fe, New Mexico 87504-2088

Attention Michael E. Stogner

Exxon requests approval for a nonstandard proration unit for the above captioned well. It is proposed to complete this well in the undesignated Dean Permo-Pennsylvanian Pool. Field Rules for the Dean Permo-Pennsylvanian pool state that each well completed in said pool shall be located on 80-acre proration units embracing two adjacent governmental quarter-quarter sections or lots within a single governmental section.

The above named lease and proposed well are located in Section 6, T16S, R37E, which is an oversized section. The lots committed to Well No. 2 are oversized as well and contain a total of 91.28 acres. For this reason, Exxon is requesting approval for the nonstandard proration unit.

By copy of this letter, we are notifying the offset operators of our application for a nonstandard proration unit. If you, as an operator, have no objection to this application, we request that you execute the attached waiver, forward a copy to the New Mexico Oil Conservation Commission and return one copy to this office (envelopes enclosed).

The offset operators are:

Amerada-Hess Corporation, 1200 Milam, Sixth Floor, Houston, TX 77002, Attn: Land Department
ARCO Oil and Gas Company, P. O. Box 1610, Midland, TX 79702, Attn: Land Department
BHP Petroleum, Ltd., 1509 West Wall, Midland, TX 79701, Attn: Land Department
Mobil Producing Texas & New Mexico, Inc., 500 W. Illinois, Midland, TX 79702, Attn: Land Department Mr. Michael Stogner

Moncrief Oil Company, 400 Metro Building, Midland, TX 79701, Attn: Land Department
MTS Limited Partnership, P. O. Box 2009, One Mesa Square, Amarillo, TX 79189-2009, Attn: Land Department
Texaco, Inc., 500 N. Lorraine St., Midland, TX 79701, Attn: Land Department

-2-

Sincerely

All. Munay

David A. Murray Permits Supervisor

DAM:jjf Attachments Certified Mail/Return Receipt Requested

Steve Johnson

ate Lse.No	······································		AND ACREAGE DEDI	•		Effective 1-1-65
Operator		All distances must b	Lease		······	Well No.
LXXON C	orporation Section	Township	NEW MEXI	CO FC	. 9	TATE 2
LOT 3	6	165	37E		EA	
Actual Footage Loco	ation of Well:			<u></u>		······································
660		NORTH line on		feet from the	WES	57 line
Ground Level Elev: 3872		RAWN	UNDES. DEAN			
1. Outline the	e acreage dedic	cated to the subject	well by colored penci	l or hachure	e marks	s on the plat below.
2. If more th interest an		s dedicated to the w	ell, outline each and i	dentify the	owners	ship thereof (both as to working
	-	different ownership i	a dedicated to the wel	l have the	interes	sts of all owners been consoli-
		unitization, force-poo		I, HAVE LIE	Interes	
			,			
Yes	No If	answer is "yes;" type	of consolidation	<u> </u>		
If answer i	s "no," list the	e owners and tract de	criptions which have	actually be	en con	solidated. (Use reverse side of
this form if	necessary.)					
						y communitization, unitization,
	ing, or otherwis	e) or until a non-stand	ard unit, eliminating s	uch interes	ts, has	been approved by the Commis-
sion.	·····					
			21		— <u> </u>	CERTIFICATION
	4	à Exxon			۱ ۱ ٬	
	Ę	1 F C "	l l			I hereby certify that the informatio
2400'	5 g	642'			·	tained herein is true and complete
	(70)					best of my knowledge and belief.
	67 <u>8'</u>	_ >	1			
	Ē.	2	ł			Nam
	le la		1			trid a. mm
						Position Permits Supervisor
	5	6	ין		8	Company Exxon Corporation
	é	1	1			Box 1600 Midland, Texas
	Ē				11	Date 9-2-87
		3	1			
	Ę	3	1		11	DE B PSU
		3	1			I here the of the month build want
	,E					snawe of this plat was plotted from
			10	۲	9	nates i octuar survers motor
\setminus $/$		·	I	PDRY HOLE		under in and and the he
	I ·	ļ				is the and correct to the statst
\land	1 ·	ł				knowledge and beliet with
$/$ \setminus		l				CSSIUNAL C
	\searrow I	I				
					16	Date Surveyed 8 - 14 - 87
		/ 1	1		·~ }	Registered Professional Engineer
\setminus /			ł			and/or Land Surveyor
\sim	1	\mathbf{X}	ļ			a nll no
$\langle \rangle$		5 0U	th Line of			DRUCK Cermell
/ \	< i /	· / ////	of Sec.6 SEE W-A-9117-B)			Certificate No.
						906Z
0 330 660	1 1320 16 50	1980 2310 2640	2000 1500 100	0 500	Ē	
					<u> </u>	

ł



STATE OF NEW MEXICO

ENERGY AND MINERALS DEPARTMENT

OIL CONSERVATION DIVISION HOBBS DISTRICT OFFICE

GARREY CARRUTHERS

9-8-87

SEP 11

SASTINE

POST OFFICE BOX 1980 HOBBS, NEW MEXICO 88241-1980 (505) 393-6161

OIL CONSERVATION DIVISION P. O. BOX 2088 SANTA FE, NEW MEXICO 87501

RE:	Proposed:
	MC
	DHC
	NSL
	NSP 🗙
	SWD
	WFX
	PMX

Gentlemen:

I have examined the application for the:

Equa Corp. New mexico FC St H2-C 6-16-37 Operator Lease & Well No. Unit S-T-R


and my recommendations are as follows:

ΘĽ

Yours very truly,

Jerry Sexton Supervisor, District 1

/ed



New Mexico Oil Conservation Commission P. O. Box 2088 Santa Fe, New Mexico 87504-2088

Attention Michael E. Stogner

This is to advise that the undersigned has been given due notice that Exxon Corporation has made an application for a nonstandard proration unit for the New Mexico "FC" State Well No. 2 to be completed in the Undesignated Permo-Pennsylvanian Pool.

We hereby waive any objection to the granting of this application for the above well which will be located 660 feet FNL and 2400 feet FWL of Section 6, T16S, R37E, Lea County, New Mexico.

Executed this <u>8</u>th day of <u>september</u>, 1987.

Company Moncrief eil By Dency E. Sharnton



New Mexico Oil Conservation Commission P. O. Box 2088 Santa Fe, New Mexico 87504-2088

Attention Michael E. Stogner

This is to advise that the undersigned has been given due notice that Exxon Corporation has made an application for a nonstandard proration unit for the New Mexico "FC" State Well No. 2 to be completed in the Undesignated Permo-Pennsylvanian Pool.


We hereby waive any objection to the granting of this application for the above well which will be located 660 feet FNL and 2400 feet FWL of Section 6, T16S, R37E, Lea County, New Mexico.

Executed this 10 day of September , 1987.

Company BHP PETROLEUM COMPANY INC.

Æa!

Regional Manager



New Mexico Oil Conservation Commission P. O. Box 2088 Santa Fe, New Mexico 87504-2088

Attention Michael E. Stogner

This is to advise that the undersigned has been given due notice that Exxon Corporation has made an application for a nonstandard proration unit for the New Mexico "FC" State Well No. 2 to be completed in the Undesignated Permo-Pennsylvanian Pool.

We hereby waive any objection to the granting of this application for the above well which will be located 660 feet FNL and 2400 feet FWL of Section 6, T16S, R37E, Lea County, New Mexico.

Executed this _____ day of <u>September</u>, 1987.

Company Mesce Operating fermited Partnership

22 10. Save



New Mexico Oil Conservation Commission P. O. Box 2088 Santa Fe, New Mexico 87504-2088

Attention Michael E. Stogner

This is to advise that the undersigned has been given due notice that Exxon Corporation has made an application for a nonstandard proration unit for the New Mexico "FC" State Well No. 2 to be completed in the Undesignated Permo-Pennsylvanian Pool.

We hereby waive any objection to the granting of this application for the above well which will be located 660 feet FNL and 2400 feet FWL of Section 6, T16S, R37E, Lea County, New Mexico.

Executed this 2nd day of October , 1987.

Company AR 6 Oil & Gas. By JA Miloleon