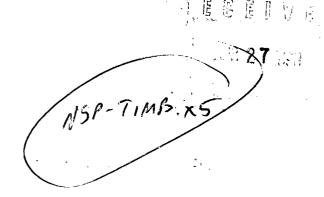
ross Timbers Oil Company

April 24, 1998

Federal Express

Lori Wrotenbery, Director Oil Conservation Division 2040 South Pacheco Santa Fe, New Mexico 87501



Gentlemen:

Cross Timbers Operating Company hereby requests administrative approval of the following 40 acre non-standard proration unit and non-standard location (see attached Form C-102 plat):

> Ollie J. Boyd #2 NW/4 NW/4 (Unit D) Section 23-22S-37E 330' FNL & 440' FWL Lea County, New Mexico Blinebry Oil and Gas Pool (Gas)

Notice of this application has been given to the offset operators as shown on the attached list and plat by certified mail.

This well was recently recompleted from the Blinebry to the Paddock and we are simultaneously filing for a Downhole Commingling Permit to add the Blinebry formation.

As a Blinebry gas completion, the well was spaced on 160 acres. Cross Timbers drilled the #7 and 8 wells located in the NE/4 NW/4 and SW/4 NW/4, respectively, and both are producing from the Blinebry Oil & Gas (Oil) Pool. Therefore we are requesting administrative approval for a 40 acre non-standard proration unit and non-standard location. Please note that a nonstandard location was approved for this well on April 21, 1977 by Order NSL-838.

Jet for the form the We look forward to your approval and please call me at (817) 877-2336 with any questions.

Yours very truly,

Win Klan

Edwin S. Ryan, Jr.

Ray Martin - CTOC Midland cc:

> NMCOD - Hobbs District Office 1000 W. Broadway Hobbs, NM 88240

810 Houston St., Suite 2000, Fort Worth, Texas 76102-6298 (817) 870-2800, Fax (817) 870-1671

District I PO Box 1980, Hobbs, NM 88241-1980 District 11 811 South First, Artesia, NM 88210 1000 Rio Brazos Rd., Aztec, NM 87410

2040 South Pacheco, Santa Fe, NM 87505

District IV

State of New Mexico Energy, Minerals & Natural Resources Department

OIL CONSERVATION DIVISION 2040 South Pacheco Santa Fe, NM 87505

Form C-102 Revised October 18, 1994 Instructions on back

Submit to Appropriate District Office State Lease - 4 Copies

Fee Lease - 3 Copies

☐ AMENDED REPORT

WELL LOCATION AND ACREAGE DEDICATION PLAT

API Number 30-025-10434		72480 Blinebry Oil &		'Pool Name Gas (gas)		
Property Code 003342	011i	e J. Boyd	⁵ Property Name	#2 Well Number		
OGRID No.			⁶ Operator Name	Elevation		
005380	Cros	s Timbers Opera	ating Company	3,339'		
		10	Surface Location			

UL or lot no.	Section 23	Township 225	Range 37E	Lot Idn	Feet from the 330	North/South line North	Feet from the 440	East/West line West	County Lea	,
			II Dat	tom TTal	- Y accessor To	Different En	- Curfosa			

¹¹ Bottom Hole Location If Different From Surface

UL or lot no.	Section	Township	Range	Lot Idn	Feet from the	North/South line	Feet from the	East/West line	County
12 Dedicated Acres	13 Joint	or infill 14	Consolidatio	n Code 15 O	rder No. Appl	ied for non-	-standard u	ınit & unort	hodox
40	N N				loca	tion on Apri	11 20, 1998	3	

NO ALLOWABLE WILL BE ASSIGNED TO THIS COMPLETION UNTIL ALL INTERESTS HAVE BEEN CONSOLIDATED OR A NON-STANDARD UNIT HAS BEEN APPROVED BY THE DIVISION

4440		17 OPERATOR CERTIFICATION I hereby certify that the information contained herein is true and complete to the best of my knowledge and belief
		Signature KERRY L. Sczech Printed Name Reservoir Engr. Title 4/20/98 Date
		18 SURVEYOR CERTIFICATION I hereby certify that the well location shown on this plat was plotted from field notes of actual surveys made by me or under my supervision, and that the same is true and correct to the best of my belief.
		Date of Survey Signature and Seal of Professional Surveyer:
	 · ·.	Certificate Number



April 24, 1998

Certified Mail - Return Receipt Requested

Offset Owners to the NW/4 NW/4 Section 23-22S-37E Lea County, New Mexico (See Attached List)

Re:

Non-standard Proration Unit and Non-standard Location

Ollie J. Boyd #2

NW/4 NW/4 Section 23-22S-37E

Lea County, New Mexico Blinebry Oil and Gas Pool

Gentlemen:

Cross Timbers Operating Company filed an application for administrative approval of the above non-standard proration unit and non-standard location with the New Mexico Oil Conservation Division on April 24, 1998. If you object to the application (copy attached), you must file a written objection with the Oil Conservation Division within 20 days of the date the application was filed.

Yours very truly,

Cross Timbers Operating Company

Edwin S. Ryan, Jr.

Win Tyan

OFFSET OPERATORS BOYD #2 NW/4 NW/4 SECTION 23-22S-37E LEA COUNTY, NEW MEXICO

John H. Hendrix Corporation P.O. Box 3040 Midland, Texas 79702


Anadarko Petroleum Corporation 17001 Northchase Houston, Texas 77060

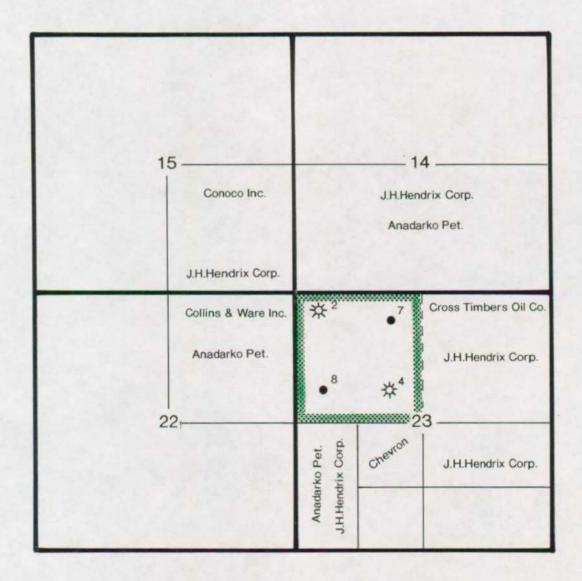
Conoco Inc. 10 Desta Drive West Midland, Texas 79705

Collins & Ware Inc. 508 W. Wall, Suite 1200 Midland, Texas 79701

Cross Timbers Oil Company

GRAPHIC SCALE





NW/4 Sec.23,T-22-S R-37-E Lea county, New Mexico

OFFSET OPERATORS LEASE MAP SEC.23, T-22-S R-37-E LEA COUNTY, NEW MEXICO

Z 293 179 135

US Postal Service Receipt for Certified Mail No Insurance Coverage Provided. Do not use for International Mail (See reverse) Sent to Street & Number Post Office, State, & ZIP Code Postage Certified Fee Special Delivery Fee Restricted Delivery Fee Return Receipt Showing to Whom & Date Delivered

Anadarko Petroleum Corporation 17001 Northchase Houston, Texas 77060 ESR 4/23/98 Boyd #2 & 4 Offset Operator

Fold at line over top of envelope to the right of the return address

CERTIFIED

G 6

Z 293 179 135

MAIL

Z 293 179 137

US Postal Service Receipt for Certified Mail

No Insurance Coverage Provided

Do not use for international Mail (See reverse) Street & Number Post Office, State, & ZIP Code \$ Postage Certified Fee Special Delivery Fee Restricted Delivery Fee Return Receipt Showing to Whom & Date Delivered

Collins & Ware Inc. 508 W. Wall, Suite 1200 Midland, Texas 79701 ESR 4/23/98 Boyd #2 Offset Operator

Fold at line overtop of envelope to the right of the return address

CERTIFIED

Z 293 179 137

MAIL

Z 293 179 134

US Postal Service

Street & Number

Receipt for Certified Mail

No Insurance Coverage Prov Do not use for International Mail (See reverse)

Post Office, State, & ZIP Code

S Postage Certified Fee

Special Delivery Fee

Restricted Delivery Fee Return Receipt Showing to Whom & Date Delivered

E Ret

John H. Hendrix Corporation P.O. Box 3040 Midland, Texas 79702 ESR 4/23/98

Boyd #2 & 4 Offset Operator

Fold at line over top of envelope to the right of the return address

CERTIFIED

Z 293 179 134

MAIL

Z 293 179 136

US Postal Service Receipt for Certified Mail

No Insurance Coverage Provided

Do not use for International Mail (See reverse)

Street & Number

Post Office, State, & ZIP Code

Certified Fee

Special Delivery Fee. Restricted Delivery Fee

Return Receipt Showing to Whom & Date Delivered

Feturn Recept Snowing to Whom,

Conoco Inc.

10 Desta Drive West

Midland, Texas 79705

ESR 4/23/98

Boyd #2 Offset Operator

Fold at line over top of envelope to the right of the return address

CERTIFIED

Z 293 179 136

MAIL

OIL CONSERVATION COMMISSION P. O. BOX 2088 SANTA FE, NEW MEXICO 87501

April 21, 1977

Atlantic Richfield Company
P. 0. Box 1610
Midland, Texas 79701

Attention: J. L. Tweed

Administrative Order NSL-838

Gentlemen:

Reference is made to your application for approval of a non-standard location for your O. J. Boyd Well No. 2 located 330 feet from the North line and 400 feet from the West line of Section 23. Township 22 South. Range 37 East, NMPM, Blinebry Gas Pool, Lea County, New Mexico.

By authority granted me under the provisions of Rule 104 F of the Commission Rules and Regulations, the above-described unorthodox location is hereby approved.

Very truly yours.

JDR/JEK/dr

JOE D. RAMEY. Secretary-Director

cc: 011 Conservation Commission - Hobbs



STATE OF NEW MEXICO

ENERGY, MINERALS AND NATURAL RESOURCES DEPARTMENT

OIL CONSERVATION DIVISION HOBBS DISTRICT OFFICE

GOVERNOR

OIL CONSERVATION DIVISION

POST OFFICE BOX 1980 HOBBS, NEW MEXICO 88241-1980 I505J 393-6161

P. 0. BOX 2088 SANTA FE, NEW MEXICO 87501
RE: Proposed: MC DHC NSL NSP SWD WFX PMX
Gentlemen:
I have examined the application for the: Cross Timbers Dila Ollie J Boyd 2-D-23-22s-37e Operator Lease & Well No. Unit 15-T-R
and my recommendations are as follows:
Recommend approval forming objection of offset suration.
Yours very truly,
Chie Williams

Chris Williams

Supervisor, District 1