NSL (SD) 12/29/99

- 9

RAPTOR RESOURCES, INC.

901 Rio Grande

Austin, Texas 78701

(512) 478-4427

December 3, 1999

Mr. Michael Stogner New Mexico Oil Conservation Division 2040 Pacheo Santa Fe, New Mexico 87504

RE: Application for Unorthodox Gas Well Locations and Simultaneous Dedication Jalmat, Tansil Yts 7 Rvrs (Pro Gas) 1650' FNL and 2310' FEL Section 7, T 22S, R 36E (G) Lea County, New Mexico

Dear Mr. Stogner,

Raptor Resources, Inc. respectfully requests your approval of this administrative application for the subject Unorthodox Gas Well Location and Simultaneous Dedication.

Raptor Resources, Inc. is planning to re-complete it's **State "A" A/C 2 Well No. 9** in the Jalmat Tansil Yates 7-Rivers (Pro Gas Pool. We request the increasing the size of the existing 433.06-acre GPU by 40 acres to include the SW/4 NE/4 Unit G of Section 7. It is our desire to also simultaneously dedicate the existing 473.06-acre Proration Unit assigned to our well nos.5, 8, 19, and 21 to all five wells. Previously approved orders are R 9073, well no 8 is currently carried as temporary abandon.

The offset operator plat shows that Oxy, Texaco, SDX Resources, Southwest Royalties, Chevron, Conoco and Mirage Energy Inc, as the offset operators that could be affected by this unorthodox location. Please find enclosed evidence that they have been notified of this application.

In order to prevent waste, Raptor Resources, Inc. respectfully requests your approval of this application for an unorthodox location and simultaneous dedication. A copy of this letter and attachments has been furnished by Certified Mail to the offset operators as their notice of this application.

If you have any questions or require any further information concerning this application, please contact me at (915) 697-1609 or e-mail me at <u>BRKeathly@juno.com</u>.

Sincerely,

Bill R. Keathly Regulatory Agent for Raptor Resources

Cc: Oil Conservation Division - Hobbs

State "A" A/C 2 # 9 Section 7, T-22S, R-36E, (G) API # 30-025-08822 Lea County, New Mexico

۰.

I.

RE: Application for Unorthodox Location

Notification of Offset Operators:

OXY USA Inc P.O. Box 50250 Midland, TX 79710

Mirage Energy Inc. 7915 N. Llewelyn Hobbs, NM 88242

Chevron USA P.O. Box 1150 Midland, TX 79702


Texaco P.O. Box 3109 Midland, TX 79702


Conoco Inc 10 Desta Dr., Ste 100W Midland, TX 79705

SDX Resources Inc P.O. Box 5061 Midland, TX 79704

Southwest Royalties Inc P.O. Box 11390 Midland, TX 79702

Please find attached evidence that the above listed companies have been sent copies of the Non-standard location request.

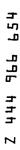





ረናጓ ዓዓሬ ክክክ Z

1

Do not use for International Mail (See reverse) St- Kon 11705





ر م Z 444 966

ŋ

Do not use for International Mail (See reverse) **Receipt for Certified Mail** No Insurance Coverage Provided. LLS A R Street & Number Street & Number N Post Office, State, & ZIP Code **US Postal Service** Sent to

Do not use for International Mail (See reverse)

No Insurance Coverage Provided.

Mr. rei Sr Energy Street & Number

7

Ħ

Hebbs, NM. SSZ42

27/9

Post Office, State, & ZIP Code

θ

Postage

Receipt for Certified Mail

US Postal Service

L#

292.54 θ Bestincted Utiliery Feer midlened Spectal Delivery Fee A Postage

zhate

 \sim φ

PS Floren Postan Brinn Recting Showing of Brinn Recting Showing of Brinn Recting Showing of Brinn Recting Showing of Dave, & Andreases Addrease TOTAL Postage & Fees Postmark or Date

1

 \sim

Ś

TOTAL Postage & Fees

2661 lingA ,008E mio3 29

Postmark or Date

cent Showing to Vanom, Oressee's Address

Return Heer

Date. &

Return Receipt Stowing to Whom & Date Delivered

Special Belivery Fleed GA

=1=75

Certified Fee

۷

Restricted Dentely Fee

1

3 5 2 F Ē TA T.R. (OM 105501 036132 S TRL 2 Closson 2 ō T. The second se S.S C C 3-1535 SILIS OLDO H.B.P. 15-6 M 24126 Reaho HBP . Soxe Chevron 8-112 1 S ò 5 205 ish Amer. PER aroilco CS P 20 166 ŻE H Southwest Royalty Mirage Energy SDX Resources OXY LESA Chevron Conoco Texaco

District I PO Box 1980. Hobbs. NM 88241 1980 District II PO Drawer DD, Artesia, NM 88211-0719 District III 1000 Rio Brazos Rd., Aztec, NM 87410 District IV PO Box 2088, Santa Fe, NM 87504-2088

12-3-99

State of New Mexico Energy, Minerals & Natural Resources Department

OIL CONSERVATION DIVISION PO Box 2088 Santa Fe, NM 87504-2088

Form C-101 Revised February 10. 1994 Instructions on back Submit to Appropriate District Offico State Lease - 6 Copies Fee Lease - 5 Copies

____AMENDED REPORT

APPLICATION FOR PERMIT TO DR1LL, RE-ENTER, DEEPEN, PLUGBACK, OR ADD A ZONE

' Operator Name and Address.								' OGRID No_				
Raptor Resources, Inc.										162791		
901 Rio Grande									' API Number			
Austin	701						^{30 - 0} 25-08822					
' Property Code					' Pr	Property Name					' Well No.	
24	671				Stat	e 'A' A/C 2					9	
					'Surface I						·	
UL or lot no.	Section	Township	Range	Lot Idn	Feet from the			East/West line		County		
G					1650			2310	1	Fact	Lea	
G 7 22S 36E 1650 North 2310 East Lea s Proposed Bottom Hole Location If Different From Surface												
TTT on lot no	0. stine		Range		Feet from the	North/South		Feet from the			County	
UL or lot no	Section	Township	Range	Lot Idn	reet nom me	North/South	me	reet nom me	East/V	Vest line	County	
		L			L			"Deemos	ed Pool 3	<u>,</u>		
		-	sed Pool 1					Propos	ed Pool	2		
Jaln	nat, Tnsl	, Yts, 7-R	ivers (Pro	Gas) (792	240)						·	
						(D) - 1 - 1						
" Work T	ype Code		" Well Type Code		" Cable/Rotary			" Lease type Code		14 Ground Level Elevation		
-	Р		G		R			S		0.000		
16 M	lultiple		17 Proposed Depth		18 Formation			19 Contractor		20 Spud Date		
					Tnsl/Yate	s/7 Rvrs						
			2	Propos	ed Casing a	nd Cement	Pro	gram				
Hole Si	ize	Cas	ing Size	Casi	ng weight/foot	Setting Depth Sacks of Cem			f Cemen	ent Estimated TOC		
							on the p	present productiv	e zone a	ind propos	ed new productive	
		-			iditional sheets if r es-7 Rvrs (Oil)							
Current Stat	us. 110u	ucing in t	ne Jannai	. 141-140								
	PROPOSED OPERATIONS											
1 Set CIBP above the Eunice: 7 Rvrs-Queen												
2. Perf the Tansl @ 3184-3312; Yates @ 3312-3593; 7 Rvrs @ 3593-3775'.												
3. Acidize 4. Frac												
5. POP												
23 I hereby cenify that the information given above is true and complute to the best of my knowledge and balief								TION		SION		
of my knowledge and belief. Signature:						Approved by:						
Printed name:						Title:						
Bill R. Keathly						Approval Date: Expiration Date:						
Date: Phone						Conditions of Approval:						

Attached

(915) 697-1609

District I

۰.,

PO Box 1980, Hobbs. NM 88241-1980

District II PO Drawer DD, Artesia, NM 88211-0719 District III 1000 Rio Brazos Rd. Aztec, NM 87410 District IV PO Box 2088, Santa Fe. NM 87504-2088

State of New Mexico Energy, Minerals & Natural Resources Department

OIL CONSERVATION DIVISION PO Box 2088 Santa Fe, NM 87504-2088

Revised February 21, 1994 instructions on back Submit to Appropriate District Office State Lease - 4 Copies Fee Lease - 3 Copies

____ AMENDED REPORT

t IV 2088, Santa Fe. NM 87504-2088

WELL LOCATION AND ACREAGE DEDICATION PLAT

API Number			2 Pool Code			3 Pool Name						
30-025-08822			79240 Jalma				mat, T	Tnsl, Yts, 7-Rivers (Pro Gas)				
4 Property Code		5 Property Name						6 Well Number				
24671				State 'A' A/C 2						9		
7 OGRID No.				8 Operator Name						9 Elevation		
162791 Raptor			r Resour	rces, Inc,								
						ce Location					,,,,,,,,,,,,	
UL or lot no.	Section	Township			East/We	st line	County					
G	7	228	36E		1650	North		2310		et	Lea	
0	/	223		tom Hol	· · · · · · · · · · · · · · · · · · ·		 From		Ea	51	Lea	
UL or lot no.	Section	Township	Range Lot Idn Feet from the				If Different From Surface			East/West line Count		
12 Dedicated Acres		nt or Infil 14 C	onsolidation	Code 15	Order No.				L		<u> </u>	
			, on bonductor		0,000,000			1. 1.5				
473.06			COLONET		COMPLE	TION UNTIL AL		blied For	AVE DE			
NU ALLUV	WABLE					BEEN APPROVI				EN CON	NSOLIDATED	
16								•		OPDT		
10			E E			661	17 OPERATOR CERTIFICATION					
			3			U U	1		•	y that the information contained herein is ete to the best of my knowledge and belief		
		3				*****	60 >		-	-		
			<u>د کې</u>			5						
			∃ `									
				ΞI			3	1	No P	Zee	> A	
				Ī				Signature	1 1	- te	enty	
				I.V.	2310					R. Keath	ly	
				# 9			1	Printed Nam			_	
				Ŧ					egulatory	Agent -	- Raptor	
				Ŧ			3	Title	13	2-3-99		
				Ŧ			3	Date				
	*******			<u>.</u>				10 CUD	VEVOD	CEDT	FIFICATION	
ŧ								18 SUK	VEIUK	UERI	IFICATION	
Ē			×				1				on shown on this plat I surveys made by me	
k		2316'	\rightarrow				3		-		he same is true and	
ŧ			T				1	correct to th	e best of my	belief.		
ŧ							1					
ŧ								Date of Surv	-			
E		1		1				Signature an	o Seal of Pro	pressional S	Surveyor:	
			180									
E			0		G							
ŧ				1			40					
					6	5	8					
ŧ					5	ŏ	· 0	Certificate N	lumber			
5				.								

Form C-102

STATE OF NEW MEXICO

ENERGY, MINERALS AND NATURAL RESOURCES DEPARTMENT

OIL CONSERVATION DIVISION HOBBS DISTRICT OFFICE

12/22

POST OFFICE BOX 1980 HOBBS, NEW MEXICO 88241-1980 (505) 393-6161

GOVERNOR

OIL CONSERVATION DIVISION P. O. BOX 2088 SANTA FE, NEW MEXICO 87501

RE:	Proposed: MC	
	DHC	<u> </u>
	NSL X	
	NSP X	
	SWD	
	WFX	
	PMX	

Gentlemen:

QK

I have examined the application for the:

<u>rCPS Inc</u> State Lease & Well No. Unit F() S-T-R 5 Operator

and my recommendations are as follows:

Yours very truly,

Ulams hris

Chris Williams Supervisor, District 1

/ed