STATE/FEDERAL/FEE WATERFLOOD UNIT

UNIT AGREEMENT FOR THE DEVELOPMENT AND OPERATION OF THE

NORTH DAGGER DRAW UPPER PENN UNIT

EDDY COUNTY, NEW MEXICO

NO.

BEFORE THE OIL CONSERVATION DIVISION Santa Fe, New Mexico Case Nos. 13227/13228 Exhibit No. 3 Submitted by: Yates Petroleum Corporation Hearing Date: March 4, 2004

-

-

STATE/FEDERAL/FEE WATERFLOOD UNITS

UNIT AGREEMENT FOR THE DEVELOPMENT AND OPERATION OF THE NORTH DAGGER DRAW UPPER PENN UNIT EDDY COUNTY, NEW MEXICO

TABLE OF CONTENTS

SECTION 1.	ENABLING ACT AND REGULATIONS	1
SECTION 2.	LINIT AREA AND DEFINITIONS	1
SECTION 3.	EXHIBITS.	3
SECTION 4.	EXPANSION	3
SECTION 5.	LNITIZED LAND	3
SECTION 6.	LINIT OPERATOR	4
SECTION 7.	RESIGNATION OR REMOVAL OF LINIT OPERATOR	4
SECTION 8.	SUCCESSOR UNIT OPERATOR	4
SECTION 9.	ACCOUNTING PROVISIONS AND I INIT OPERATING AGREEMENT	4
SECTION 10.	RIGHTS AND OBLIGATIONS OF UNIT OPERATOR	4
SECTION 11.	PLAN OF OPERATIONS	5
SECTION 12.	LISE OF SURFACE AND LISE OF WATER	5
SECTION 13.	TRACT PARTICIPATION	5
SECTION 14.	TRACTS QUALIFIED FOR PARTICIPATION	5
SECTION 15		6
А.	ALLOCATION OF UNITIZED SUBSTANCES	.6
В	EXCESS IMPLITED NEWLY DISCOVERED CRUDE OIL	6
С.	EXCESS IMPLITED STRIPPER CRUDE OIL	6
D.	TAKINGUNITIZED SUBSTANCES IN KIND	6
SECTION 16.	OUTSIDE SUBSTANCES	7
SECTION 17.	ROYALTY SETTLEMENT	7
SECTION 18.	RENTAL SETTLEMENT	7
SECTION 19.	CONSERVATION	8
SECTION 20.	DRAINAGE	8

Rev. 1/92

· ·

• . .

SECTION 21.	LOSS OF TITLE	8
SECTION 22.	LEASES AND CONTRACTS CONFORMED AND EXTENDED	8
SECTION 23.	COVENANTS RUN WITH LAND	. 9
SECTION 24.	EFFECTIVE DATE AND TERM	. 9
SECTION 25.	RATE OF PROSPECTING, DEVELOPMENT & PRODUCTION	10
SECTION 26.	NONDISCRIMINATION	10
SECTION 27.	APPEARANCES	10
SECTION 28.	NOTICES	10
SECTION 29	NO WAIVER OF CERTAIN RIGHT	10
SECTION 30.	EQLIPMENT AND FACILITIES NOT FIXTURES ATTACHED TO REALTY	10
SECTION 31.	LINAVOIDABLE DELAY	10
SECTION 32.	NONIOINDER AND SUBSEQUENT IOINDER	10
SECTION 33.	COUNTERPARTS	11
SECTION 34.	IOINDER IN DUAL CAPACITY	11
SECTION 35.	TAXES	11
SECTION 36.	NO PARTNERSHIP	11
SECTION 37.	PRODUCTION AS OF THE EFFECTIVE DATE	11
SECTION 38.	NO SHARING OF MARKET	. 11
SECTION 39.	STATI TORY UNITIZATION	. 11
EXHIBIT "A".	MAP OF UNIT AREA	. 14
EXHIBIT "B".	SCHEDULE OF OWNERSHIP	. 15
EXHIBIT "C".	SCHEDULE OF TRACT PARTICIPATION	. 16

•

2

Rev. 1/92

.

· ·

.

· . ·

STATE/FEDERAL/FEE WATERFLOOD UNITS

UNIT AGREEMENT FOR THE DEVELOPMENT AND OPERATION OF THE NORTH DAGGER DRAW UPPER PENN UNIT EDDY COUNTY, NEW MEXICO

THIS AGREEMENT, entered into as of the 1st day of October, 2003, by and between the parties subscribing, ratifying, or consenting hereto, and herein referred to as the "parties hereto,"

WITNESSETH:

WHEREAS, the parties hereto are the owners of working, royalty or other oil and gas interests in the Unit Area subject to this Agreement;

and

WHEREAS, the Mineral Leasing Act of February 25, 1920, 41 Stat. 437, as amended, 30 U.S.C. Sec. 181 et seq., authorizes Federal lessees and their representatives to unite with each other, or jointly or separately with others, in collectively adopting and operating a cooperative or unit plan of development or operation of any oil or gas pool, field, or like area, or any part thereof for the purpose of more properly conserving the natural resources thereof whenever determined and certified by the Secretary of the Interior to be necessary or advisable in the public interest; and

WHEREAS, the Commissioner of Public Lands of the State of New Mexico is authorized by an Act of the Legislature (Section 1, Chapter 88, Laws 1943, as amended by Section 1 of Chapter 176, Laws of 1961) (Chapter 19, Article 10, Section 45, New Mexico Statutes 1978 Annotated), to consent to and approve the development or operation of State lands under agreements made by lessees of State land jointly or severally with other lessees where such agreements provide for the unit operation or development of part of or all of any oil or gas pool, field or area; and

WHEREAS, the Commissioner of Public Lands of the State of New Mexico is authorized by an Act of the Legislature (Section 1, Chapter 88, Laws 1943, as amended by Section 1, Chapter 162, Laws of 1951) (Chapter 19, Article 10, Section 47, New Mexico Statutes 1978 Annotated) to amend with the approval of lessee, evidenced by the lessee's execution of such agreement or otherwise, any oil and gas lease embracing State lands so that the length of the term of said lease may coincide with the term of such agreements for the unit operation and development of part or all of any oil or gas pool, field or area; and

WHEREAS, the Oil Conservation Division of the State of New Mexico (hereinafter referred to as the "Division") is authorized by an Act of the Legislature (Chapter 72, Laws of 1935 as amended) (Chapter 70, Article 2, Section 2 et seq., New Mexico Statutes 1973 Annotated) to approve this Agreement and the conservation provisions hereof; and

WHEREAS, the Oil Conservation Division of the Energy and Minerals Department of the State of New Mexico is authorized by law (Chapter 65, Article 3 and Article 14, N.M.S. 1953 Annotated) to approve this Agreement and the conservation provisions hereof; and

WHEREAS, the parties hereto hold sufficient interest in the Unit Area covering the land hereinafter described to give reasonably effective control of operations therein; and

WHEREAS, it is the purpose of the parties hereto to conserve natural resources, prevent waste, and secure other benefits obtainable through development and operation of the area subject to this Agreement under the terms, conditions, and limitations herein set forth;

NOW THEREFORE, in consideration of the premises and the promises herein contained, the parties hereto commit to this Agreement their respective interest in the below-defined Unit Area, and agree severally among themselves as follows:

SECTION 1. ENABLING ACT AND REGUIATIONS. The Mineral Leasing Act of February 25, 1920, as amended, supra, and all valid pertinent regulations, including operating and unit plan regulations, heretofore issued thereunder or valid, pertinent, and reasonable regulations hereafter issued thereunder are accepted and made a part of this Agreement as to Federal lands, provided such regulations are not inconsistent with the terms of this Agreement; and as to non-Federal lands, the oil and gas operating regulations in effect as of the Effective Date hereof governing drilling and producing operations, not inconsistent with the terms hereof or the laws of the state in which the non-Federal land is located, are hereby accepted and made a part of this Agreement.

SECTION 2. LINIT AREA AND DEFINITIONS. For the purpose of this Agreement, the following terms and expressions as used herein shall mean:

(a) "Unit Area" is defined as those lands described in Exhibit "B" and depicted on Exhibit "A" hereof, and such land is hereby designated and recognized as constituting the Unit Area, containing 5,612.95 acres, more or less, in <u>Eddy</u>. County, New Mexico.

(b) "Land Commissioner" is defined as the Commissioner of Public Lands of the State of New Mexico.

(c) "Division" is defined as the Oil Conservation Division of the Department of Energy and Minerals of the State of New Mexico.

(d) "Authorized Officer" or "A.O." is any employee of the Bureau of Land Management who has been delegated the required authority to act on behalf of the BLM.

(e) "Secretary" is defined as the Secretary of the Interior of the United States of America, or his duly authorized delegate.

(f) "Department" is defined as the Department of the Interior of the United States of America.

(g) "Proper BLM Office" is defined as the Bureau of Land Management office having jurisdiction over the federal lands included in the Unit Area.

(h) "Unitized Formation" shall mean that interval underlying the Unit Area, the vertical limits of which extend from an upper limit described as the top of the Canyon Carbonate formation found at a depth of 7,680 feet, to a lower limit of the base of the Upper Canyon pay at a depth of 8,076 feet as shown on the GR/CNL/LDT/PEF and GR/DUAL LATEROLOG in the Yates Petroleum Corporation Vann "APD" #1 well (located at 660 feet FNL and 660 feet FWL of Section 21, T-19-S, R-25-E, Eddy County, New Mexico).

(i) "Unitized Substances" are all oil, gas, gaseous substances, sulphur contained in gas, condensate, distillate and all associated and constituent liquid or liquefiable hydrocarbons, other than outside substances, within and produced from the Unitized Formation.

(j) "Tract" is each parcel of land described as such and given a Tract number in Exhibit "B".

(k) "Tract Participation" is defined as the percentage of participation shown on Exhibit "B" for allocating Unitized Substances to a Tract under this agreement.

(1) "Unit Participation" is the sum of the percentages obtained by multiplying the Working Interest of a Working Interest Owner in each Tract by the Tract Participation of such Tract.

(m) "Working Interest" is the right to search for, produce and acquire Unitized Substances whether held as an incident of ownership of mineral fee simple title, under an oil and gas lease, operating agreement, or otherwise held, which interest is chargeable with and obligated to pay or bear, either in cash or out of production, or otherwise, all or a portion of the cost of drilling, developing and producing the Unitized Substances from the Unitized Formation and operations thereof hereunder. Provided that any royalty interest created out of a working interest subsequent to the execution of this Agreement by the owner of the working interest shall continue to be subject to such working interest burdens and obligations.

(n) "Working Interest Owner" is any party hereto owning a Working Interest, including a carried working interest owner, holding an interest in Unitized Substances by virtue of a lease, operating agreement, fee title or otherwise. The owner of oil and gas rights that are free of lease or other instrument creating a Working Interest in another shall be regarded as a Working Interest Owner to the extent of seveneighths (7/8) of his interest in Unitized Substances, and as a Royalty Owner with respect to his remaining one-eighth (1/8) interest therein.

(o) "Royalty Interest" or "Royalty" is an interest other than a Working Interest in or right to receive a portion of the Unitized Substances or the proceeds thereof and includes the royalty interest reserved by the lessor or by an oil and gas lease and any overriding royalty interest, oil payment interest, net profit contracts, or any other payment or burden which does not carry with it the right to search for and produce unitized substances.

(p) "Royalty Owner" is the owner of a Royalty Interest.

(q) "Unit Operating Agreement" is the agreement entered into by and between the Unit Operator and the Working Interest Owners as provided in Section 9, infra, and shall be styled "Unit Operating Agreement, <u>North Dagger Draw Upper Penn</u>. Unit, <u>Eddy</u> County, New Mexico".

(r) "Oil and Gas Rights" is the right to explore, develop and operate lands within the Unit Area for the production of Unitized Substances, or to share in the production so obtained or the proceeds thereof.

(s) "Outside Substances" is any substance obtained from any source other than the Unitized Formation and injected into the Unitized Formation.

(t) "Unit Manager" is any person or corporation appointed by Working Interest Owners to perform the duties of Unit Operator until the selection and qualification of a successor Unit Operator as provided for in Section 7 hereof.

(u) "Unit Operator" is the party designated by Working Interest Owners under the Unit Operating Agreement to conduct Unit Operations.

(v) "Unit Operations" is any operation conducted pursuant to this Agreement and the Unit Operating Agreement.

(w) "Unit Equipment" is all personal property, lease and well equipment, plants, and other facilities and equipment taken over or otherwise

SW SN

acquired for the joint account for use in Unit Operations.

(x) "Unit Expense" is all cost, expense, or indebtedness incurred by Working Interest Owners or Unit Operator pursuant to this Agreement and the Unit Operating Agreement for or on account of Unit Operations.

(y) "Effective Date" is the date determined in accordance with Section 24, or as re-determined in accordance with Section 39.

EXHIBITS. The following exhibits are incorporated herein by reference: Exhibit "A" attached hereto is a map SECTION 1 showing the Unit Area and the boundaries and identity of tracts and leases in said Unit Area to the extent known to the Unit Operator. Exhibit "B" attached hereto is a schedule showing, to the extent known to the Unit Operator, the acreage comprising each Trast, percentages and kind of ownership of oil and gas interests in all land in the Unit Area, and Truet Participation of each Truet. However, nothing herein of in said schedule of map shall be construed as a representation by any party hereto as to the ownership of any interest other than such interest or interests as are shown in said map or schedule as owned by such party. The shapes and descriptions of the respective Tracts have been established by using the best information available. Each Working Interest Owner is responsible for supplying Unit Operator with accurate information relating to each Working Interest Owner's interest. If it subsequently appears that any Tract, because of diverse royalty or working interest ownership on the Effective Date hereof, should be divided into more than one Tract, or when any revision is requested by the A.O., or any correction of any error other than mechanical miscalculations or clerical is needed, then the Unit Operator, with the approval of the Working Interest Owners, may correct the mistake by revising the exhibits to conform to the facts. The revision shall not include any reevaluation of engineering or geological interpretations used in determining Tract Participation. Each such revision of an exhibit made prior to thirty (30) days after the Effective Date shall be effective as of the Effective Date. Each other such revision of an exhibit shall be effective at 7:00 a.m. on the first day of the calendar month next following the filing for record of the revised exhibit or on such other date as may be determined by Working Interest Owners and set forth in the revised exhibit. Copies of such revision shall be filed with the Land Commissioner, and not less than four copies shall be filed with the A.O. In any such revision, there shall be no retroactive allocation or adjustment of Unit Expense or of interests in the Unitized Substances produced, or proceeds thereof.

SECTION 4. EXPANSION. The above described Unit Area may, with the approval of the A.O., Land Commissioner, and the Working Interest Owner of the tract of land to be included, when practicable be expanded to include therein any additional Tract or Tracts regarded as reasonably necessary or advisable for the purposes of this Agreement provided, however, in such expansion there shall be no retroactive silocation or adjustment of Unit Expense or of interests in the Unitized Substances produced, or proceeds thereof. Pursuant to Subsection (b), the Working Interest Owners may agree upon an adjustment of investment by reason of the expansion. Such expansion shall be effected in the following manner:

(a) The Working Interest Owner or Owners of a Tract or Tracts desiring to bring such Tract or Tracts into this unit, shall file an application therefor with Unit Operator requesting such admission. No expansion of the Unit shall be permitted unless the owner of the tract to be included makes application and is in support of an amendment to the Unit Agreement providing for the inclusion of such additional tract, and,

(b) Unit Operator shall circulate such application requesting the proposed expansion to each Working Interest Owner in the Unit Area and in the Tract proposed to be included in the unit, setting out the basis for admission, the Tract Participation to be assigned to each Tract in the enlarged Unit Area and other pertinent data. After negotiation (at Working Interest Owners' meeting or otherwise) if at least three Working Interest Owners having in the aggregate seventy-five percent (75%) of the Unit Participation then in effect have agreed to inclusion of such Tract or Tracts in the Unit Area, then Unit Operator shall:

1. After obtaining preliminary concurrence by the A.O., Land Commissioner and the Working Interest Owner of the tract of land to be included into the Unit, prepare a notice of proposed expansion describing the contemplated changes in the boundaries of the Unit Area, the reason therefor, the basis for admission of the additional Tract or Tracts, the Tract Participation to be assigned thereto and the proposed effective date thereof; and

2. Deliver copies of said notice to Land Commissioner, the A.O. at the proper BLM Office, each Working Interest Owner and to the last known address of each lessee and lessor whose interests are affected, advising such parties that thirty (30) days will be allowed for submission to the Unit Operator of any objection to such proposed expansion; and

3. File, upon the expiration of said thirty (30) day period as set out in (2) immediately above with the Land Commissioner and A.O. and the Working Interest Owner of the tract of land to be included into the Unit, the following: (a) evidence of mailing or delivering copies of said notice of expansion; (b) an application for approval of such expansion; (c) an instrument containing the appropriate joinders in compliance with the participation requirements of Section 14, and Section 34, infra; and (d) a copy of all objections received along with the Unit Operator's response thereto.

The expansion shall, after due consideration of all pertinent information and approval by the Land Commissioner and the A.O., become effective as of the date prescribed in the notice thereof, preferably the first day of the month subsequent to the date of notice. The revised Tract Participation of the respective Tracts included within the Unit Area prior to such enlargement shall remain the same ratio one to another.

SECTION 5. LINITIZED LAND. All land committed to this Agreement as to the Unitized Formation shall constitute land referred to herein as "Unitized Land" or "Land subject to this Agreement". Nothing herein shall be construed to unitize, pool, or in any way affect the oil, gas and other minerals contained in or that may be produced from any formation other than the Unitized Formation as defined in Section 2 (h) of this Agreement.

Rev. 1/92

3

SECTION 6. <u>LINIT OPERATOR</u>. <u>Yates Petroleum Comporation</u> is hereby designated the Unit Operator, and by signing this instrument as Unit Operator, agrees and consents to accept the duties and obligations of Unit Operator for the operation, development, and production of Unitized Substances as herein provided. Whenever reference is made herein to the Unit Operator, such reference means the Unit Operator acting in that capacity and not as an owner of interests in Unitized Substances, when such interest are owned by it and the term "Working Interest Owner" when used herein shall include or refer to the Unit Operator as the owner of a Working Interest when such an interest is owned by it.

Unit Operator shall have a lien upon interests of Working Owners in the Unit Area to the extent provided in the Unit Operating Agreement.

SECTION 7. RESIGNATION OR REMOVAL OF UNIT OPERATOR. Unit Operator shall have the right to resign at any time, but such resignation shall not become effective so as to release Unit Operator from the duties and obligations of Unit Operator and terminate Unit Operator's rights as such for a period of six (6) months after written notice of intention to resign has been given by Unit Operator to all Working Interest Owners, the Land Commissioner and the A.O. unless a new Unit Operator shall have taken over and assumed the duties and obligations of Unit Operator prior to the expiration of said period.

The Unit Operator shall, upon default or failure in the performance of its duties and obligations hereunder, be subject to removal by Working Interest Owners having in the aggregate eighty percent (80%) or more of the Unit Participation then in effect exclusive of the Working Interest Owner who is the Unit Operator. Such removal shall be effective upon notice thereof to the Land Commissioner and the A.O.

In all such instances of effective resignation or removal, until a successor to Unit Operator is selected and approved as hereinafter provided, the Working Interest Owners shall be jointly responsible for the performance of the duties of the Unit Operator and shall, not later than thirty (30) days before such resignation or removal becomes effective, appoint a Unit Manager to represent them in any action to be taken hereunder.

The resignation or removal of Unit Operator under this Agreement shall not terminate its right, title or interest as the owner of a Working Interest or other interest in Unitized Substances, but upon the resignation or removal of Unit Operator becoming effective, such Unit Operator shall deliver possession of all wells, equipment, books and records, materials, appurtenances and any other assets used in connection with the Unit Operations to the new duly qualified successor Unit Operator or to the Unit Manager if no such new Unit Operator is elected. Nothing herein shall be construed as authorizing the removal of any material, equipment or appurtenances needed for the preservation of any wells. Nothing herein contained shall be construed to relieve or discharge any Unit Operator or Unit Manager who resigns or is removed hereunder from any liability or duties accruing or performable by it prior to the effective date of such resignation or removal.

SECTION 8. SLICCESSOR_LINIT_OPERATOR. Whenever the Unit Operator shall tender its resignation as Unit Operator or shall be removed as hereinabove provided, the Working Interest Owners shall select a successor Unit Operator as herein provided. Such selection shall not become effective until (a) a Unit Operator so selected shall accept in writing the duties and responsibilities of Unit Operator, and (b) the selection shall have been approved by the Land Commissioner and the A.O. If no successor Unit Operator or Unit Manager is selected and qualified as herein provided, the Land Commissioner and/or the A.O., at their election, may declare this Agreement terminated.

In selecting a successor Unit Operator, the affirmative vote of three or more Working Interest Owners having a total of sixty-five percent (65%) or more of the total Unit Participation shall prevail; provided that if any one Working Interest Owner has a Unit Participation of more than thirty-five percent (35%), its negative vote or failure to vote shall not be regarded as sufficient unless supported by the vote of one or more other Working Interest Owners having a total Unit Participation of at least five percent (5%). If the Unit Operator who is removed votes only to succeed itself or fails to vote, the successor Unit Operator may be selected by the affirmative vote of the owners of at least seventy-five percent (75%) of the Unit Participation remaining after excluding the Unit Participation of Unit Operator so removed.

SECTION 9. ACCOUNTING PROVISIONS AND UNIT OPERATING AGREEMENT.

Costs and expenses incurred by Unit Operator in conducting Unit Operations hereunder shall be paid, apportioned among and borne by the Working Interest Owners in accordance with the Unit Operating Agreement. Such Unit Operating Agreement shall also provide the manner in which the Working Interest Owners shall be entitled to receive their respective proportionate and allocated share of the benefits accruing hereto in conformity with their underlying operating agreements, leases or other contracts and such other rights and obligations as between Unit Operating Agreement shall be deemed either to modify any of the terms and conditions of this Agreement or to relieve the Unit Operator of any right or obligation established under this Agreement, and in case of any inconsistency or conflict between this Agreement and the Unit Operating Agreement, this Agreement shall prevail. Copies of any Unit Operating Agreement executed pursuant to this Section shall be filed with the Land Commissioner and with the A.O. at the Proper BLM Office as required prior to approval of this Agreement.

SECTION 10. RIGHTS AND ORLIGATIONS OF LINIT OPERATOR. Except as otherwise specifically provided herein, the exclusive right, privilege and duty of exercising any and all rights of the parties hereto including surface rights which are necessary or convenient for prospecting for, producing, storing, allocating and distributing the Unitized Substances are hereby delegated to and shall be exercised by the Unit Operator as herein provided. Upon request, acceptable evidence of title to said rights shall be deposited with said Unit Operator, and together with this Agreement, shall constitute and define the rights, privileges and obligations of Unit Operator. Nothing herein, however, shall be construed to transfer title to any land or to any lease or operating agreement, it being understood that under this Agreement the Unit Operator, in its capacity as Unit Operator, shall exercise the rights of possession and use vested in the parties hereto only for the purposes herein specified.

SECTION 11. PLAN.OF OPERATIONS. It is recognized and agreed by the parties hereto that all of the land subject to this Agreement is reasonably proved to be productive of Unitized Substances and that the object and purpose of this Agreement is to formulate and to put into effect an improved recovery project in order to effect additional recovery of Unitized Substances, prevent waste and conserve natural resources. Unit Operator shall have the right to inject into the Unitized Formation any substances for secondary recovery or enhanced recovery purposes in accordance with a plan of operation approved by the Working Interest Owners, the A.O., the Land Commissioner and the Division, including the right to drill and maintain injection wells on the Unitized Land and completed in the Unitized Formation, and to use abandoned well or wells producing from the Unitized Formation for said purpose. Subject to like approval, the Plan of Operation may be revised as conditions may warrant.

The initial Plan of Operation shall be filed with the A.O., the Land Commissioner and the Division concurrently with the filing of the Unit Agreement for final approval. Said initial plan of operations and all revisions thereof shall be as complete and adequate as the A.O., the Land Commissioner and the Division may determine to be necessary for timely operation consistent herewith. Upon approval of this Agreement and the initial plan by the A.O. and Commissioner, said plan, and all subsequently approved plans, shall constitute the operating obligations of the Unit Operator under this Agreement for the period specified therein. Thereafter, from time to time before the expiration of any existing plan, the Unit Operator shall submit for like approval a plan for an additional specified period of operations. After such operations are commenced, reasonable diligence shall be exercised by the Unit Operator in complying with the obligations of the approved Plan of Operation.

Notwithstanding anything to the contrary herein contained, should the Unit Operator fail to commence Unit Operations for the secondary recovery of Unitized Substances from the Unit Area within eighteen (18) months after the effective date of this Agreement, or any extension thereof approved by the A.O., this Agreement shall terminate automatically as of the date of default.

SECTION 12. USE OF SURFACE AND USE OF WATER. The parties to the extent of their rights and interests, hereby grant to Unit Operator the right to use as much of the surface, including the water thereunder, of the Unitized Land as may reasonably be necessary for Unit Operations.

Unit Operator's free use of water or brine or both for Unit Operations, shall not include any water from any well, lake, pond or irrigation ditch of a surface owner, unless approval for such use is granted by the surface owner.

Unit Operator shall pay the surface owner for damages to growing crops, fences, improvements and structures on the Unitized Land that result from Unit Operations, and such payments shall be considered as items of unit expense to be borne by all the Working Interest Owners of lands subject hereto.

SECTION 13. TRACT PARTICIPATION. In Exhibit "B" attached hereto there are listed and numbered the various Tracts within the Unit Area, and set forth opposite each Tract are figures which represent the Tract Participation, during Unit Operations if all Tracts in the Unit Area qualify as provided herein. The Tract Participation of each Tract as shown in Exhibit "B" was determined in accordance with the following formula:

Tract Participation = 70% A + 30% B

the Area Ratio based on the ratio of the total acreage within the Tract divided by the total acreage within the Unit Area.

the Reserves Ratio based on the ratio of the total Remaining Primary Barrels of Oil Equivalent as of January 1, 2003 for wells within the Tract divided by the total Remaining Primary Barrels of Oil Equivalent as of January 1, 2003 for wells within the Unit Area. Here Barrels of Oil Equivalent (BOE) is calculated as gas volume in Mcf divided by 6 plus oil volume in STBO. (BOE = STBO + MCF/6)

In the event less than all Tracts are qualified on the Effective Date hereof, the Tract Participation shall be calculated on the basis of all such qualified Tracts rather than all Tracts in the Unit Area.

SECTION 14. TRACTS QUALIFIED FOR PARTICIPATION. On and after the Effective Date hereof, the Tracts within the Unit Area which shall be entitled to participation in the production of Unitized Substances shall be those Tracts more particularly described in Exhibit "B" that corner or have a common boundary (Tracts separated only by a public road or a railroad right-of-way shall be considered to have a common boundary), and that otherwise qualify as follows:

(a) Each Tract as to which Working Interest Owners owning one hundred percent (100%) of the Working Interest have become parties to this Agreement and as to which Royalty Owners owning seventy-five percent (75%) or more of the Royalty Interest have become parties to this Agreement.

(b) Each Tract as to which Working Interest Owners owning one hundred percent (100%) of the Working Interest have become parties to this Agreement, and as to which Royalty Owners owning less than seventy-five percent (75%) of the Royalty Interest have become parties to this Agreement, and as to which (1) the Working Interest Owner who operates the Tract and Working Interest Owners owning at least seventy-five percent (75%) of the remaining Working Interest in such Tract have joined in a request for the inclusion of such Tract, and as to which (2) Working Interest Owners owning at least seventy-five percent (75%) of the combined Unit Participation in all Tracts that meet the requirements of Section 14 (a) above have voted in favor of the inclusion of such tract.

(c) Each Tract as to which Working Interest Owners owning less than one hundred percent (100%) of the Working Interest have become parties to this Agreement, regardless of the percentage of Royalty Interest therein that is committed hereto; and as to which (1) the

B =

Working Interest Owner who operates the Tract and Working Interest Owner owning at least seventy-five percent (75%) of the remaining Working Interest in such Tract who have become parties to this Agreement have joined in a request for inclusion of such Tract, and have executed and delivered, or obligated themselves to execute and deliver an indemnity agreement indemnifying and agreeing to hold harmless the other owners of committed Working Interests, their successors and assigns, against all claims and demands that may by made by the owners of Working Interest in such Tract who are not parties to this Agreement, and which arise out of the inclusion of the Tract; and as to which (2) Working Interest Owners owning at least seventy-five percent (75%) of the Unit Participation in all Tracts that meet the requirements of Section 14 (a) and 14 (b) have voted in favor of the inclusion of such Tract and to accept the indemnity agreement. Upon the inclusion of such a Tract, the Tract Participation which would have been attributed to the non-subscribing owners of Working Interest in such Tract, had they become parties to this Agreement and the Unit Operating Agreement, shall be attributed to the Working Interest in such Tract who have become parties to such agreements, and joined in the indemnity agreement, in proportion to their respective Working Interests in the Tract.

If on the Effective Date of this Agreement there is any Tract or Tracts which have not been effectively committed to or made subject to this Agreement by qualifying as above provided, then such Tract or Tracts shall not be entitled to participate hereunder. Unit Operator shall, when submitting this Agreement for final approval by the Land Commissioner and the A.O., file therewith a schedule of those tracts which have been committed and made subject to this Agreement and are entitled to participate in Unitized Substances. Said schedule shall set forth opposite each such committed Tract the lease number or assignment number, the owner of record of the lease, and the percentage participation of such tract which shall be computed according to the participation formula set forth in Section 13 (Tract Participation) above. This schedule of participation shall be revised Exhibit "B" and upon approval thereof by the Land Commissioner and the A.O., shall become a part of this Agreement and shall govern the allocation of production of Unitized Substances until a new schedule is approved by the Land Commissioner and A.O.

SECTION 15.A. ALLOCATION OF UNITIZED SUBSTANCES. All Unitized Substances produced and saved (less, save and except any part of such Unitized Substances used in conformity with good operating practices on unitized land for drilling, operating, camp and other production or development purposes and for injection or unavoidable loss in accordance with a Plan of Operation approved by the A.O. and Land Commissioner) shall be apportioned among and allocated to the qualified Tracts in accordance with the respective Tract Participations effective hereunder during the respective periods such Unitized Substances were produced, as set forth in the schedule of participation in Exhibit "B". The amount of Unitized Substances so allocated to each Tract, and only that amount (regardless of whether it be more or less than the amount of the actual production of Unitized Substances from the well or wells, if any, on such Tract) shall, for all intents, uses and purposes, be deemed to have been produced from such Tract.

The Unitized Substances allocated to each Tract shall be distributed among, or accounted for, to the parties entitled to share in the production from such Tract in the same manner, in the same proportions, and upon the same conditions, as they would have participated and shared in the production from such Tracts, or in the proceeds thereof, had this Agreement not been entered into; and with the same legal force and effect.

No Tract committed to this Agreement and qualified for participation as above provided shall be subsequently excluded from participation hereunder on account of depletion of Unitized Substances.

If the Working Interest and/or the Royalty Interest in any Tract are divided with respect to separate parcels or portions of such Tract and owned now or hereafter in severalty by different persons, the Tract Participation shall in the absence of a recordable instrument executed by all owners in such Tract and furnished to Unit Operator fixing the divisions of ownership, be divided among such parcels or portions in proportion to the number of surface acres in each.

SECTION 15.B. EXCESS. IMPLITED NEWLY DISCOVERED CRUDE OIL. Each Tract shall be allocated any excess imputed newly discovered crude oil in the proportion that its Tract Participation bears to the total of the Tract Participations of all Tracts not previously allocated the total number of barrels of crude oil allocable to these Tracts out of unit production in accordance with the Tract Participations of such Tracts; provided, however, that excess imputed newly discovered crude oil allocated to each such Tract, when added to the total number of barrels of imputed newly discovered crude oil previously allocated to it, shall not exceed, in any month, the total number of barrels of oil allocable to it out of unit production in accordance with its Tract Participation.

SECTION 15.C. EXCESS IMPLITED STRIPPER CRUDE OIL. Each Tract shall be allocated any excess imputed stripper crude oil in the proportion that its Tract Participation bears to the total of the Tract Participations of all Tracts not previously allocated the total number of crude oil barrels allocable to these Tracts out of unit production in accordance with the Tract Participations of such Tracts; provided, however, that excess imputed stripper crude oil allocated to each such Tract, when added to the total number of barrels of imputed stripper crude oil previously allocated to it, shall not exceed, in any month, the total number of barrels of oil allocable to it out of unit production in accordance with its Tract Participation.

SECTION 15.D. TAKING UNITIZED SUBSTANCES IN KIND. The Unitized Substances allocated to each Tract shall be delivered in kind to the respective parties entitled thereto by virtue of the ownership of oil and gas rights therein. Each such party shall have the right to construct, maintain and operate all necessary facilities for that purpose within the Unitized Area, provided the same are so constructed, maintained and operated as not to interfere with Unit Operations. Subject to Section 17 hereof, any extra expenditure incurred by Unit Operator by reason of the delivery in kind of any portion of the Unitized Substances shall be borne by the party taking delivery. In the event any Working Interest Owner shall fail to take or otherwise adequately dispose of its proportionate share of the production from the Unitized Formation then so long as such condition continues, Unit Operator, for the account and at the expense of the Working Interest Owner of the Tract or Tracts concerned, and in order to avoid curtailing the operation of the Unit Area, may, but shall not be required to, sell or otherwise dispose of such production to itself or to others, provided that all contracts of sale by Unit Operator of any other party's share of Unitized Substances shall be only for such reasonable periods of time as are

consistent with the minimum needs of the industry under the circumstances, but in no event shall any such contract be for a period in excess of one year, and at not less than the prevailing market price in the area for like production, and the account of such Working Interest Owner shall be charged therewith as having received such production. The net proceeds, if any, of the Unitized Substances so disposed of by Unit Operator shall be paid to the Working Interest Owner of the Tract or Tracts concerned. Notwithstanding the foregoing, Unit Operator shall not make a sale into interstate commerce of any Working Interest Owner's share of gas production without first giving such Working Interest Owner sixty (60) days' notice of such intended sale.

Any Working Interest Owner receiving in kind or separately disposing of all or any part of the Unitized Substances allocated to any Tract, or receiving the proceeds therefrom if the same is sold or purchased by Unit Operator, shall be responsible for the payment of all royalty, overriding royalty and production payments due thereon, and each such party shall hold each other Working Interest Owner harmless against all claims, demands and causes of action by owners of such royalty, overriding royalty and production payments.

If, after the Effective Date of this Agreement, there is any Tract or Tracts that are subsequently committed hereto, as provided in Section 4 (Expansion) hereof, or any Tract or Tracts within the Unit Area not committed hereto as of the Effective Date hereof but which are subsequently committed hereto under the provisions of Section 14 (Tracts Qualified for Participation) and Section 32 (Non-joinder and Subsequent Joinder); or if

any Tract is excluded from this Agreement as provided for in Section 21 (Loss of Title), the schedule of participation as shown in Exhibit "B" shall be revised by the Unit Operator; and the revised Exhibit "B", upon approval by the Land Commissioner and the A.O., shall govern the allocation of production on and after the effective date thereof until a revised schedule is approved as hereinabove provided.

SECTION 16. OUTSIDE SUBSTANCES. If gas obtained from formations not subject to this Agreement is introduced into the Unitized Formation for use in repressuring, stimulating of production or increasing ultimate recovery which shall be in conformity with a Plan of Operation first approved by the Land Commissioner and the A.O., a like amount of gas with appropriate deduction for loss or depletion from any cause may be withdrawn from unit wells completed in the Unitized Formation royalty free as to dry gas, but not royalty free as to the products extracted therefrom; provided that such withdrawal shall be at such time as may be provided in the approved Plan of Operation or as otherwise may be consented to or prescribed by the Land Commissioner and the A.O. as conforming to good petroleum engineering practices and provided further that such right of withdrawal shall terminate on the termination date of this Agreement.

SECTION 17. ROYALTY SETTLEMENT. The State of New Mexico and United States of America and all Royalty Owners who, under an existing contract, are entitled to take in kind a share of the substances produced from any Tract unitized hereunder, shall continue to be entitled to such right to take in kind their share of the Unitized Substances allocated to such Tract, and Unit Operator shall make deliveries of such Royalty share taken in kind in conformity with the applicable contracts, laws and regulations. Settlement for Royalty not taken in kind shall be made by Working Interest Owners responsible therefor under existing contracts, laws and regulations on or before the last day of each month for Unitized Substances produced during the preceding calendar month; provided, however, that nothing herein contained shall operate to relieve the lesses of any land from their respective lease obligations for the payment of any Royalty due under the leases, except that such Royalty shall be computed on Unitized Substances as allocated to each Tract in accordance with the terms of this Agreement. With respect to Federal leases committed hereto on which the royalty rate depends upon the daily average production per well, such average production shall be determined in accordance with the operating regulations pertaining to Federal leases as though the committed Tracts were included in a single consolidated lease.

If the amount of production or the proceeds thereof accruing to any Royalty Owner (except the United States of America) in a Tract depends upon the average production per well or the average pipeline runs per well from such Tract during any period of time, then such production shall be determined from and after the effective date hereof by dividing the quantity of Unitized Substances allocated hereunder to such Tract during such period of time by the number of wells located thereon capable of producing Unitized Substances as of the Effective Date hereof, provided that any Tract not having any well so capable of producing Unitized Substances on the Effective Date hereof shall be considered as having one such well for the purpose of this provision.

All Royalty due the State of New Mexico and the United States of America and the other Royalty Owners hereunder shall be computed and paid on the basis of all Unitized Substances allocated to the respective Tract or Tracts committed hereto, in lieu of actual production from such Tract or Tracts.

With the exception of Federal and State requirements to the contrary, Working Interest Owners may use or consume Unitized Substances for Unit Operations and no Royalty, overriding royalty, production or other payments shall be payable on account of Unitized Substances used, lost, or consumed in Unit Operations.

Each Royalty Owner (other than the State of New Mexico and the United States of America) that executes this Agreement represents and warrants that it is the owner of a Royalty Interest in a Tract or Tracts within the Unit Area as its interest appears in Exhibit "B" attached hereto. If any Royalty Interest in a Tract or Tracts should be lost by title failure or otherwise in whole or in part, during the term of this Agreement, then the Royalty Interest of the party representing himself to be the owner thereof shall be reduced proportionately and the interest of all parties shall be adjusted accordingly.

SECTION 18. RENTAL SETTLEMENT. Rentals or minimum Royalties due on the leases committed hereto shall be paid by Working Interest Owners responsible therefor under existing contracts, laws and regulations provided that nothing herein contained shall operate to relieve the lessees of any land from their respective lease obligations for the payment of any rental or minimum Royalty in lieu thereof, due under their leases. Rental for lands of the State of New Mexico subject to this Agreement shall be paid at the rate specified in the respective leases from the State

of New Mexico. Rental or minimum Royalty for lands of the United States of America subject to this Agreement shall be paid at the rate specified in the respective leases from the United States of America, unless such rental or minimum Royalty is waived, suspended or reduced by law or by approval of the Secretary or his duly authorized representative.

SECTION 19. CONSERVATION. Operations hereunder and production of Unitized Substances shall be conducted to provide for the most economical and efficient recovery of said substances without waste, as defined by or pursuant to Federal and State laws and regulations.

SECTION 20. DRAINAGE. The Unit Operator shall take all reasonable and prudent measures to prevent drainage of Unitized Substances from unitized land by wells on land not subject to this Agreement.

The Unit Operator, upon approval by the Working Interest Owners, the A.O. and the Land Commissioner, is hereby empowered to enter into a borderline agreement or agreements with working interest owners of adjoining lands not subject to this Agreement with respect to operation in the border area for the maximum economic recovery, conservation purposes and proper protection of the parties and interest affected.

SECTION 21. LOSS OF TITLE. In the event title to any Tract of unitized land shall fail and the true owner cannot be induced to join in this Agreement, such Tract shall be automatically regarded as not committed hereto, and there shall be such readjustment of future costs and benefits as may be required on account of the loss of such title. In the event of a dispute as to title to any Royalty, Working Interest, or other interests subject thereto, payment or delivery on account thereof may be withheld without liability for interest until the dispute is finally settled; provided, that, as to State or Federal lands or leases, no payments of funds due the United States or the State of New Mexico shall be withheld, but such funds shall be deposited as directed by the A.O. or Land Commissioner (as the case may be) to be held as unearned money pending final settlement of the title dispute, and then applied as earned or returned in accordance with such final settlement.

If the title or right of any party claiming the right to receive in kind all or any portion of the Unitized Substances allocated to a Tract is in dispute, Unit Operator at the direction of Working Interest Owners shall either:

(a) require that the party to whom such Unitized Substance are delivered or to whom the proceeds thereof are paid furnish security for the proper accounting therefor to the rightful owner if the title or right of such party fails in whole or in part, or

(b) withhold and market the portion of Unitized Substances with respect to which title or right is in dispute, and impound the proceeds thereof until such time as the title or right thereto is established by a final judgement of a court of competent jurisdiction or otherwise to the satisfaction of Working Interest Owners, whereupon the proceeds so impounded shall be paid to the party rightfully entitled thereto.

Each Working Interest Owner shall indemnify, hold harmless, and defend all other Working Interest Owners against any and all claims by any party against the interest attributed to such Working Interest Owner on Exhibit "B".

Unit Operator as such is relieved from any responsibility for any defect or failure of any title hereunder.

SECTION 22. LEASES AND CONTRACTS CONFORMED AND EXTENDED. The terms, conditions and provisions of all leases, subleases and other contracts relating to exploration, drilling, development or operation for oil or gas on lands committed to this Agreement are hereby expressly modified and amended to the extent necessary to make the same conform to the provisions hereof, but otherwise to remain in full force and effect, and the parties hereto hereby consent that the Secretary and the Land Commissioner, respectively, shall and by their approval hereof, or by the approval hereof by their duly authorized representatives, do hereby establish, alter, change or revoke the drilling, producing, rental, minimum Royalty and Royalty requirements of Federal and State leases committed hereto and the regulations in respect thereto to conform said requirements to the provisions of this Agreement.

Without limiting the generality of the foregoing, all leases, subleases and contracts are particularly modified in accordance with the following:

(a) The development and operation of lands subject to this Agreement under the terms hereof shall be deemed full performance of all obligations for development and operation with respect to each Tract subject to this Agreement, regardless of whether there is any development of any Tract of the Unit Area, notwithstanding anything to the contrary in any lease, operating agreement or other contract by and between the parties hereto, or their respective predecessors in interest, or any of them.

(b) Drilling, producing or improved recovery operations performed hereunder shall be deemed to be performed upon and for the benefit of each Tract, and no lease shall be deemed to expire by reason of failure to drill or produce wells situated on the land therein embraced.

(c) Suspension of drilling or producing operations within the Unit Area pursuant to direction or consent of the Land Commissioner and the A.O., or their duly authorized representatives, shall be deemed to constitute such suspension pursuant to such direction or consent as to each Tract within the Unitized Area.

(d) Each lease, sublease, or contract relating to the exploration, drilling, development, or operation for oil and gas which by its terms might expire prior to the termination of this Agreement, is hereby extended beyond any such term so provided therein, so that it shall be continued in full force and effect for and during the term of this Agreement.

(e) Any lease embracing lands of the State of New Mexico which is made subject to this Agreement shall continue in force beyond the term provided therein as to the lands committed hereto until the termination hereof.

(f) Any lease embracing lands of the State of New Mexico having only a portion of its land committed hereto shall be segregated as to that portion committed and that not committed, and the terms of such lease shall apply separately to such segregated portions commencing as of the Effective Date hereof. Provided, however, that notwithstanding any of the provisions of this Agreement to the contrary, such lease (including both segregated portions) shall continue in full force and effect beyond the term provided therein as to all lands embraced in such lease if oil or gas is, or has heretofore been discovered in paying quantities on some part of the lands embraced in such lease committed to this Agreement or, so long as a portion of the Unitized Substances produced from the Unit Area is, under the terms of this Agreement, allocated to the portion of the lands covered by such lease committed to this Agreement, or, at any time during the term hereof, as to any lease that is then valid and subsisting and upon which the lease or the Unit Operator is then engaged in bena field drilling, reworking, or improved recovery operations on any part of the lands embraced in such lease, then the same as to all lands embraced therein shall remain in full force and effect so long as such operations are diligently prosecuted, and if they result in the production of oil or gas, said lease shall 60ntinue in full force and effect as to all of the lands embraced therein, so long thereafter as oil or gas in paying quantities is being produced from any portion of said lands.

(g) The segregation of any Federal lease committed to this Agreement is governed by the following provision in the fourth paragraph of Section 17 (j) of the Mineral Leasing Act, as amended by the Act of September 2, 1960 (74 Stat. 781-784): "Any (Federal) lease heretofore or hereafter committed to any such (unit) plan embracing lands that are in part within and in part outside of the area covered by any such plan shall be segregated into separate leases as to the lands committed and the lands not committed as of the effective date of unitization; provided, however, that any such lease as to the non-unitized portion shall continue in force and effect for the term thereof but for not less than two years from the date of such segregation and so long thereafter as oil or gas is produced in paying quantities."

SECTION 23. COVENANTS RUN WITH LAND. The covenants herein shall be construed to be covenants running with the land with respect to the interest of the parties hereto and their successors in interest until this Agreement terminates, and any grant, transfer or conveyance of interest in land or leases subject hereto shall be and hereby is conditioned upon the assumption of all privileges and obligations hereunder by the grantee, transferee or other successor in interest. No assignment or transfer of any Working Interest subject hereto shall be binding upon Unit Operator until the first day of the calendar month after Unit Operator is furnished with the original, or acceptable photostatic or certified copy, of the recorded instrument or transfer of any Royalty Interest subject hereto shall be binding upon the Working Interest Owner responsible therefor until the first day of the calendar month after said Working Interest Owner is furnished with the original, or acceptable photostatic or certified copy, of the recorded instrument or transfer.

SECTION 24. EFECTIVE DATE AND TERM. This Agreement shall become binding upon each party who executes or ratifies it as of the date of execution or ratification by such party and shall become effective on the first day of the calendar month next following the approval of this Agreement by the A.O., the Land Commissioner and the Commission.

If this Agreement does not become effective on or before ______, it shall ipso facto expire on said date (hereinafter call "Expiration Date") and thereafter be of no further force or effect, unless prior thereto this Agreement has been executed or ratified by Working Interest Owners owning a combined Participation of at least seventy-five percent (75%); and at least seventy-five percent (75%) of such Working Interest Owners committed to this Agreement have decided to extend Expiration Date for a period not to exceed one (1) year (hereinafter called "Extended Expiration Date"). If Expiration Date is so extended and this Agreement does not become effective on or before the Extended Expiration Date, it shall ipso facto expire on Extended Expiration Date and thereafter be of no further force and effect.

Unit Operator shall file for record within thirty (30) days after the Effective Date of this Agreement, in the office of the County Clerk of _______ County, New Mexico, where a counterpart of this Agreement has become effective according to its terms and stating further the effective date.

The terms of this Agreement shall be for and during the time that Unitized Substances are produced from the unitized land and so long thereafter as drilling, reworking or other operations (including improved recovery operations) are prosecuted thereon without cessation of more than ninety (90) consecutive days unless sooner terminated as herein provided.

This Agreement may be terminated with the approval of the Land Commissioner and the A.O. by Working Interest Owners owning eighty percent (80%) of the Unit Participation then in effect whenever such Working Interest Owners determine that Unit Operations are no longer profitable, or in the interest of conservation. Upon approval, such termination shall be effective as of the first day of the month after said Working Interest Owners' determination. Notice of any such termination shall be filed by Unit Operator in the office of the County Clerk of <u>Eddy</u> County, New Mexico, within thirty (30) days of the effective date of termination.

Upon termination of this Agreement, the parties hereto shall be governed by the terms and provisions of the leases and contracts affecting the separate Tracts just as if this Agreement had never been entered into.

Notwithstanding any other provisions in the leases unitized under this Agreement, Royalty Owners hereby grant Working Interest Owners a period of six months after termination of this Agreement in which to salvage, sell, distribute or otherwise dispose of the personal property and facilities used in connection with Unit Operations. SECTION 25. RATE OF PROSPECTING, DEVELOPMENT & PRODUCTION. All production and the disposal thereof shall be in conformity with allocations and quotas made or fixed by any duly authorized person or regulatory body under any Federal or State Statute. The A.O. is hereby vested with authority to alter or modify from time to time, in his discretion, the rate of prospecting and development and within the limits made or fixed by the Division to alter or modify the quantity and rate of production under this Agreement, such authority being hereby limited to alteration or modification in the public interest, the purpose thereof and the public interest to be served thereby to be stated in the order of alteration or modification; provided, further, that no such alteration or modification shall be effective as to any land of the State of New Mexico as to the rate of prospecting and development in the absence of the specific written approval thereof by the Land Commissioner and as to any lands in the State of New Mexico or privately-owned lands subject to this Agreement or to the quantity and rate of production from such lands in the absence of specific written approval thereof by the Division.

Powers in this Section vested in the A.O. shall only be exercised after notice to Unit Operator and opportunity for hearing to be held not less than fifteen (15) days from notice, and thereafter subject to administrative appeal before becoming final.

SECTION 26. NONDISCRIMINATION. Unit Operator in connection with the performance of work under this Agreement relating to leases of the United States, agrees to comply with all of the provisions of Section 202 (1) to (7) inclusive of Executive Order 11246, (30 F.R. 12319), which are hereby incorporated by reference in this Agreement.

SECTION 27. <u>APPEARANCES</u>. Unit Operator shall have the right to appear for or on behalf of any interests affected hereby before the Land Commissioner, the Department, and the Division, and to appeal from any order issued under the rules and regulations of the Land Commissioner, the Department or the Division, or to apply for relief from any of said rules and regulations or in any proceedings relative to operations before the Land Commissioner, the Department or the Division or any other legally constituted authority; provided, however, that any other interested party shall also have the right at his or its own expense to be heard in any such proceeding.

SECTION 28. NOTICES. All notices, demands, objections or statements required hereunder to be given or rendered to the parties hereto shall be deemed fully given if made in writing and personally delivered to the party or parties or sent by postpaid certified or registered mail, addressed to such party or parties at their last known address set forth in connection with the signatures hereto or to the ratification or consent hereof or to such other address as any such party or parties may have furnished in writing to the party sending the notice, demand or statement.

SECTION 29. NO.WAIVER OF CERTAIN RIGHT. Nothing in this Agreement contained shall be construed as a waiver by any party hereto of the right to assert any legal or constitutional right or defense as to the validity or invalidity of any law of the State wherein said Unitized Lands are located, or regulations issued thereunder in any way affecting such party, or as a waiver by any such party of any right beyond his or its authority to waive; provided, however, each party hereto covenants that it will not resort to any action to partition the unitized land or the Unit Equipment.

SECTION 30. EQLIPMENT AND FACILITIES NOT FIXTURES ATTACHED TO REALTY. Each Working Interest Owner has heretofore placed and used on its Tract or Tracts committed to this Agreement various well and lease equipment and other property, equipment and facilities. It is also recognized that additional equipment and facilities may hereafter be placed and used upon the Unitized Land as now or hereafter constituted. Therefore, for all purposes of this Agreement, any such equipment shall be considered to be personal property and not fixtures attached to realty. Accordingly, said well and lease equipment and personal property is hereby severed from the mineral estates affected by this Agreement, and it is agreed that any such equipment and personal property shall be and remain personal property of the Working Interest Owners for all purposes.

SECTION 31. LINAVOIDABLE_DELAY. All obligations under this Agreement requiring the Unit Operator to commence or continue improved recovery operations or to operate on or produce Unitized Substances from any of the lands covered by this Agreement shall be suspended while, but only so long as, the Unit Operator, despite the exercise of due care and diligence, is prevented from complying with such obligations, in whole or in part, by strikes, acts of God, Federal, State or municipal law or agency, unavoidable accident, uncontrollable delays in transportation, inability to obtain necessary materials or equipment in open market, or other matters beyond the reasonable control of the Unit Operator whether similar to matters herein enumerated or not.

SECTION 32. NONIONDER AND SUBSEQUENT IOINDER Joinder by any Royalty Owner, at any time, must be accompanied by appropriate joinder of the corresponding Working Interest Owner in order for the interest of such Royalty Owner to be regarded as effectively committed. Joinder to this Agreement by a Working Interest Owner, at any time, must be accompanied by appropriate joinder to the Unit Operating Agreement in order for such interest to be regarded as effectively committed to this Agreement.

Any oil or gas interest in the Unitized Formations not committed hereto prior to submission of this Agreement to the Land Commissioner and the A.O. for final approval may thereafter be committed hereto upon compliance with the applicable provisions of this Section and of Section 14 (Tracts Qualified for Participation) hereof, at any time up to the Effective Date hereof on the same basis of Tract Participation as provided in Section 13, by the owner or owners thereof subscribing, ratifying, or consenting in writing to this Agreement and, if the interest is a Working Interest, by the owner of such interest subscribing also to the Unit Operating Agreement.

It is understood and agreed, however, that from and after the Effective Date hereof the right of subsequent joinder as provided in this Section shall be subject to such requirements or approvals and on such basis as may be agreed upon by Working Interest Owners owning not less than eighty percent (80%) of the Unit Participation then in effect, and approved by the Land Commissioner and A.O. Such subsequent joinder by a proposed Working Interest Owner must be evidenced by his execution or ratification of this Agreement and the Unit Operating Agreement and, where State or Federal land is involved, such joinder must be approved by the Land Commissioner or A.O. Such joinder by a proposed Royalty Owner must

be evidenced by his execution, ratification or consent of this Agreement and must be consented to in writing by the Working Interest Owner responsible for the payment of any benefits that may accrue hereunder in behalf of such proposed Royalty Owner. Except as may be otherwise herein provided, subsequent joinder to this Agreement shall be effective as of the first day of the month following the filing with the Land Commissioner and A.O. of duly executed counterparts of any and all documents necessary to establish effective commitment of any Tract or interest to this Agreement, unless objection to such joinder by the Land Commissioner or the A.O., is duly made sixty (60) days after such filing.

SECTION 33. COLINTERPARTS. This Agreement may be executed in any number of counterparts, no one of which needs to be executed by all parties and may be ratified or consented to by separate instrument in writing, specifically referring hereto, and shall be binding upon all those parties who have executed such a counterpart, ratification or consent hereto with the same force and effect as if all parties had signed the same document, and regardless of whether or not it is executed by all other parties writing or claiming an interest in the land within the described Unit Area. Furthermore, this Agreement shall extend to and be binding on the parties hereto, their successors, heirs and assigns.

SECTION 34. IOINDER IN DIJAL CAPACITY. Execution as herein provided by any party as either a Working Interest Owner or a Royalty Owner shall commit all interests owned or controlled by such party; provided, that if the party is the owner of a Working Interest, he must also execute the Unit Operating Agreement.

SECTION 35. TAXES. Each party hereto shall, for its own account, render and pay its share of any taxes levied against or measured by the amount or value of the Unitized Substances produced from the unitized land; provided, however, that if it is required or if it be determined that the Unit Operator or the several Working Interest Owners must pay or advance said taxes for the account of the parties hereto, it is hereby expressly agreed that the parties so paying or advancing said taxes shall be reimbursed therefor by the parties hereto, including Royalty Owners, who may be responsible for the taxes on their respective allocated share of said Unitized Substances. No taxes shall be charged to the United States or to the State of New Mexico, nor to any lessor who has a contract with a lessee which requires his lessee to pay such taxes.

SECTION 36. <u>NO PARTNERSHIP</u>. The duties, obligations and liabilities of the parties hereto are intended to be several and not joint or collective. This Agreement is not intended to create, and shall not be construed to create, an association or trust, or to impose a partnership duty, obligation or liability with regard to any one or more of the parties hereto. Each party hereto shall be individually responsible for its own obligation as herein provided.

SECTION 37. <u>PRODUCTION AS OF THE EFFECTIVE DATE</u>. Unit Operator shall make a proper and timely gauge of all leases and other tanks within the Unit Area in order to ascertain the amount of merchantable oil above the pipeline connection, in such tanks as of 7:00 a.m. on the Effective Date hereof. All such oil which has been produced in accordance with established allowables shall be and remain the property of the Working Interest Owner entitled thereto, the same as if the unit had not been formed; and the responsible Working Interest Owner shall promptly remove said oil from the unitized land. Any such oil not so removed shall be sold by Unit Operator for the account of such Working Interest Owners, subject to the payment of all Royalty to Royalty Owners under the terms hereof. The oil that is in excess of the prior allowable of the wells from which it was produced shall be regarded as Unitized Substances produced after Effective Date hereof.

If, as of the Effective Date hereof, any Tract is overproduced with respect to the allowable of the wells on that Tract and the amount of over-production has been sold or otherwise disposed of, such over-production shall be regarded as a part of the Unitized Substances produced after the Effective Date hereof and shall be charged to such Tract as having been delivered to the parties entitled to Unitized Substances allocated to such Tract.

SECTION 38. NO SHARING OF MARKET. This Agreement is not intended to provide and shall not be construed to provide, directly or indirectly, for any cooperative refining, joint sale or marketing of Unitized Substances.

SECTION 39. STATUTORY UNITIZATION. If and when Working Interest Owners owning at least seventy-five percent (75%) Unit Participation and Royalty Owners owning at least seventy-five percent (75%) Royalty Interest have become parties to this Agreement or have approved this Agreement in writing and such Working Interest Owners have also become parties to the Unit Operating Agreement, Unit Operator may make application to the Division for statutory unitization of the uncommitted interests pursuant to the Statutory Unitization Act (Chapter 65, Article 14, N.M.S. 1953 Annotated). If such application is made and statutory unitization is approved by the Division, then effective as of the date of the Division's order approving statutory unitization, this Agreement and/or the Unit Operating Agreement shall automatically be revised and/or amended in accordance with the following:

(1) Section 14 of this Agreement shall be revised by substituting for the entire said section the following:

"SECTION 14. TRACTS QUALIFIED FOR PARTICIPATION. On and after the Effective Date hereof, all Tracts within the Unit Area shall be entitled to participation in the production of Unitized Substances."

(2) Section 24 of this Agreement shall be revised by substituting for the first three paragraphs of said section the following:

Interest Owners owning a combined Unit Participation of at least sixty-five percent (65%) as to all Tracts within the Unit Area.

"Unit Operator shall, within thirty (30) days after the Effective Date of this Agreement, file for record in the office of the County Clerk of <u>Eddy</u> County, New Mexico, a certificate to the effect that this Agreement has become effective in accordance with its terms, therein identifying the Division's order approving statutory unitization and stating the Effective Date."

(3) This Agreement and/or the Unit Operating Agreement shall be amended in any and all respects necessary to conform to the Division's order approving statutory unitization.

Any and all amendments of this Agreement and/or the Unit Operating Agreement that are necessary to conform said agreements to the Division's order approving statutory unitization shall be deemed to be hereby approved in writing by the parties hereto without any necessity for further approval by gald parties, except as follows:

(a) If any amendment of this Agreement has the effect of reducing any Royalty Owner's participation in the production of Unitized Substances, such Royalty Owner shall not be deemed to have hereby approved the amended agreement without the necessity of further approval in writing by said Royalty Owner; and

(b) If any amendment of this Agreement and/or the Unit Operating Agreement has the effect of reducing any Working Interest Owner's participation in the production of Unitized Substances or increasing such Working Interest Owner's share of Unit Expense, such Working Interest Owner shall not be deemed to have hereby approved the amended agreements without he necessity of further approval in writing by said Working Interest Owner.

Executed as of the day and year first above written.

YATES PETROLEUM CORPORATION Attorney-in-Fact

Date of Execution:

10/24/2003

STATE OF NEW MEXICO)

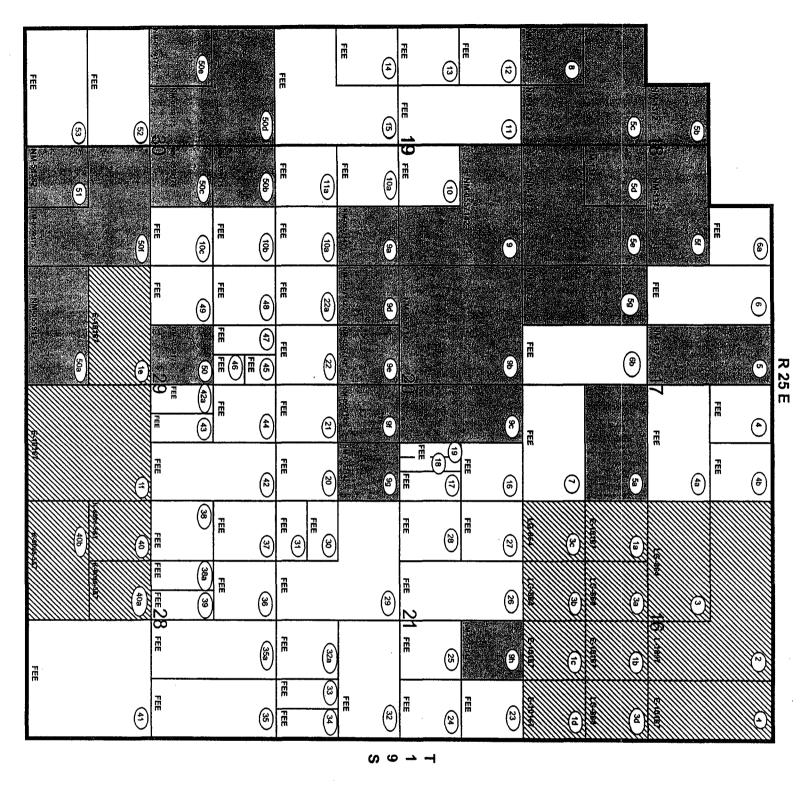
COUNTY OF EDDY


The foregoing instrument was acknowledged before me this 24th day of October, 2003, byRandy G. Patterson, Attorney-in-Fact for Yates Petroleum Corporation, a New Mexico corporation, on behalf of said corporation.

My Commission Expires:

3-1-06

Un cherry Part A Such Part A





Susan Vierra 1/24/04

9e	9 6	9c	96	9a	9	8	7	6b	6a	6	5g	5f	5e	5d	ຮົ	5b	5a	ĊΊ	4b	4a	Ä	3d	ဒင	3b	За	ω	2	1f	1e	1d	1c	1b	1a	<u>د</u>		NORTH
40.00	40.00	80.00	160.00	40.00	120.00	41.22	80.00	80.00	40.00	80.00	80.00	80.00	120.00	40.00	121.27	40.00	80.00	80.00	40.00	80.00	40.00	40.00	40.00	40.00	40.00	80.00	160.00	160.00	80.00	40.00	40.00	40.00	40.00	80.00		DAGGER D
Federal	Federal	Federal	Federal	Federal	Federal	Federal	Fee	Fee	Fee	Fee	Federal	Fee	Fee	Fee	State	State	State	State	State	State	State	State	State	State	State	State	State		NORTH DAGGER DRAW UPPER PENN UNIT							
																																				PENN UNIT
35	34	33	32a	32	31	30	29	28	27	26	25	24	23	22a	22	21	20	19	18	17	16	15	14	13	12	11a	11	10c	10b	10a	10	ЧG	66	9f		
80.00	20.00	20.00	40.00	80.00	20.00	20.00	120.00	40.00	40.00	80.00	40.00	40.00	40.00	40.00	40.00	40.00	40.00	10.00	10.00	20.00	40.00	121.30	41.27	41.24	41.21	40.00	80.00	40.00	40.00	80.00	40.00	40.00	40.00	40.00		
Fee	Fee	Fee	Fee	Fee	Fee	Fee	Fee	Fee	Fee	Fee	Fee	Fee	Fee	Fee	Fee	Fee	Fee	Fee	Fee	Fee	Fee	Fee	Fee	Fee	Fee	Fee	Fee	Fee	Fee	Fee	Fee	Federal	Federal	Federal		
																			•																	
						53	52	51	50f	50e	50d	50c	50b	50a	50	49	48	47	46	45	44	43	42a	42	41	40b	40a	40	39	38a	38	37	36	35a		
						81.39	81.37	40.00	120.00	41.35	121.33	40.00	40.00	80.00	40.00	40.00	40.00	20.00	10.00	10.00	40.00	20.00	20.00	80.00	160.00	80.00	40.00	40.00	20.00	20.00	40.00	40.00	40.00	80.00		
						Fee	Fee	Federal	Fee	Fee	Fee	Fee	Fee	Fee	Fee	Fee	Fee	Fee	State	State	State	Fee	Fee	Fee	Fee	Fee	Fee									
Total		Fee	State	Federal	Lease												,																			
5612.95		2767.78	1040.00	1805.17	Acres																														Page 2	Exhibit "A"
100.00%		49.31%	18.53%	32.16%	Percent											·																				

,

.

•

LE SHOWING ALL LANDS AND LEAS UNTY, NEW MEXICO DESCRIPTION CFLANDS ANGE 25 EAST, NAPA SECTION 16: EZNERA SECTION 16: SUMASHIP 18 SOUTH RANGE 25 EAST, NAPA SECTION 16: SUMASHIP 18 SOUTH RANGE 25 EAST, NAPA SECTION 16: SUMASHIP RANGE 25 EAST, N	3 80.00	2 160.00	11 160.00	1e 80.00	1d 40.00	1c 40.00	10.00	12 40 89		EDDY CO
	0 TOWNSHIP 19 SOUTH, RANGE 25 EAST, NMPM SECTION 16: S/2NW/4									T DESCRIPTION
				80.000000 E-MORSANTO COMPANY NAL-402-104 STATE - HBP						ACRES SEPARAL NUMBER AND
Markel Encond ITY Description Description <thdescription< th=""></thdescription<>	YATES PETROLEUM CORPORATION	YATES PETROLEUM CORPORATION	VATES PETROLEUM CORPORATION	YATES PETROLEUM CORPORATION	VATES PETROLEUM CORPORATION	VATES PETROLEUM CORPORATION	YATES PEROLEUM CORPORATION	YATES RETROLEUM CORPORATION	YATES PETROLEUM CORPORATION	LESSEE OF RECORD
	COMMISSIONER OF	COMMISSIONER OF	COMMISSIONER OF			COMMISS			100,000000 COMMISSIONER OF PUBLIC LANDS	BASIC ROVALTY
WORKING INTEREST AND PERCENTAGE AND PERCENTAGE BAND PERCENTAGE BAND PERCENTAGE BAND PERCENTAGE BELLO, ENNE BELLO, ENNE <	12.50000 NORMAN ELIZABETHA		12.50000 MORE	12.50000 14.50000 14.50000 14.50000 14.50000 14.50000 14.50000 14.50000 14.50000 14.50000 14.50000 14.50000 14.50000 14.50000 14.50000 14.50000 14.50000 14.50000 14.50000 14.50000 14.50000 14.50000 14.50000 14.50000 14.50000 14.50000 14.50000 14.50000 14.50000 14.50000 14.50000 14.50000 14.50000 14.50000 14.50000 14.50000 14.50000 14.50000 14.50000 14.50000 14.50000 14.50000 14.50000 14.50000 14.50000 14.50000 14.50000 14.50000 14.50000 14.50000 14.50000 14.50000 14.50000 14.50000 14.50000 14.50000 14.500000 14.50000 14.50000 14.50000 14.50000 14.50000 14.50000 14.50000 14.50000 14.50000 14.50000 14.50000 14.50000 14.50000 14.50000 14.50000 14.50000 14.50000 14.50000 14.50000 14.50000 14.50000 14.50000 14.50000 14.50000 14.50000 14.50000 14.50000 14.50000 14.50000 14.5000000000000000000000000000000000000					12.500000 MONEL	OVERRIDING ROYALTIN
	RUSTEE - 1300000 BELLO, ERNIE		VIEABURG EXPLORATING EVEN OF A VIEABURG EVEN OF	VIELEVALUAGE DEVICAN	BROWN JEROTHERS H BROWN JEROTHERS H BROWN JEROTHERS H HODGE SAWORD L.] HODGE SAWORD L.] BROWN JEROTHERS LE SPACE BUILDING COR SPACE BUILDING COR SPACE BUILDING COR VAIN VERVERV, FRED VAIN VERVERVERV, FRED VAIN VERVERVERVERVERVERVERVERVERVERVERVERVERV	A BROWN PROTHERS H BROWN PRANCES H OLIVER, WILLIAM B. TH SAFCE BUILDING COR UNIT PETROLEUM CO UNIT PETROLEUM CO UNIT PETROLEUM CO UNIT PETROLEUM CO UNIT PETROLEUM CO	BROWN BROTHERS H BROWN BROTHERS H BROWN FAVACES B ELSE & HOUEN TE HOOGE SANFORD J. HOUGE SANFORD J. HOUGE SANFORD J. HOUREN RELIER BETROLEMICO VAN VRAMEN, FREDI VAN VRAMEN, FREDI	BROWN RECTITERST BROWN RECTITERST BROWN FAMILY BROWN FAMI		WORKING INTEREST

.

	*	*		TR #
,	40.00 TOWN	40.00 TOWN RANG SECTI		ACRES OF LA
	FRANCE 25 EAST, MAPM SECTION 18: NEASEA TOWNSHIP 19 SOUTH, RANCE 25 EAST RANCE 25 EAST SECTION 17: NWLANEM	TOWNSHIP 19 SOUTH, RANGE 25 EAST, NAIPM SECTION 18: SWIASWIA	TOWNSHIP 19 SOUTH. RANGE 25 EAST, NAIPM SECTION 18: SE/45W/4	OF LANDS
10,000000 1,250000 1,250000 2,500000 2,500000 1,2500000 1,2500000	41.0000000	48.000000	48-0000000	ACRES
CONTRELAM KINCAID, ETAL NA-406E FEE - 400 NA-4006 NA-4006 NA-4006 NA-4006 NA-4006 NA-4006 NA-4006 FEE - 400 FEE - 40	NIL-GREADERUNAA OLI, ETAL STARE-MERP ROYE GRAASS, ETUX NM-402088	LG-884, GOXDUINA OK, ETAL NM-402-894-8 STATE-4889	LG-994, COXCUINA OF, ETAL NAL-AGENER-B STATE-468P	EXPRIMINENTE
STATE OF LILLE M. YATES VATES, JOHN A. TRUST Q.UWAO PEGGY A. YATES STATE OF LILLE M. CORPORATION VATES DELLING COMPONY SHARBRO OIL LIMITED COMPORATION VATES PETROLEUM CORPORATION VATES PETROLEUM CORPORATION	VATES PETROLEUM CORPORATION	VAITES PETROLEUM CORPORATION	TATES PETROLEUM CORPORATION	AND PERCENTAGE
4 19997 CULVARES, STIELLIAM MARC 4 19997 CULVARES, SMILLA 1 19997 CULVARESS, A BETTYR, 1 19997 CULVARESS, 1 19997 CULVARESS, A BETTYR, 1	DECK.R		100 00000 CCMMMISSICILIER OF PUBLIC LANDS	AND PERCENTAGE
C (104/170) Endución (102/18) C (104/170) 0.2714400 ENERGIO (102/18) C (102/18) 0.270400 ENERGIO (102/18) C (102/18) 0.180510 ENERGIO (102/18) C (102/18) 0.180510 ENERGIO (102/18) C (102/18) 0.180510 ENERGIO (102/18) ENERGIO (102/18) 0.280610 ENERGIO (102/18) ENERGIO (102/18) 0.280610 ENERGIO (102/18) ENERGIO (102/18) 0.280610 ENERGIO (10				AND PERCENTAGE
TRUST O LUMO PEGGYA YATES AYATES DETIRUING COMPORATION YATES, JOHN A YATES, JOHN A	DI BELLO, ERNIE BINNI, FRANCES B. ELSIE G. HOLDEN, TESTAMENTARY HOOE, SANFORD J., III KELLER, BETSY H. KELLER, BETSY H. KUNTER, WILLMA B. TRUST UNT PETROLEIM COMPANY VIA VRAMKA, FREDENCK, JR. VAN VRAMKA, JR. JANKA, JAN	OLAVER, WILLIAM B, TRUST SPACE BUILDING CORPORATION WATE FETROLEUM CORPORATION WATES FETROLEUM CORPORATION BELO, ERANG BROWN BROTHERS HARRIMAN TRUST BUILT, FERMENS BUILTER, WILLIAM B, TRUST OLAVER, WILLIAM B, TRUST VAN VEANCER, FREEDERICK, JR VATES FETROLEUM CORPORATION	ELSE G. HOLDEN, TESTAMENTARY GENDRON, J. W. GOODNOW, DAVID HODGE, JOSEPH R. HODGE, SANFORD J., III KAWASANI, DR. ISAAC A. KELLER, BETSY H. GOLVER, WILLAMB B. TRUST SCACE BULLOW B. TRUST SCACE BULLOW CORPORATION UNIT PETROLEUM COMPANY INT PETROLEUM CORPORATION INT PETROLEUM CORPORATION	AND PERCENTAGE
2.083330 403-5-W 9-30-1992 7.5.00000 2.083340	AGREEMEN BOYDE X ST BOYDE X ST SECTION ST SECTION ST 402-104-U 402-104-U 402-104-U 402-104-U 402-104-U 402-104-U 402-104-U 402-104-U 402-104-U 402-104-U	0.100030 402-104-H 2-15-1993 0.20004 35.161100 0.009103 OPERATING 0.099103 AGREEMENT 0.099103 AGREEMENT	0.049651 SECTION 18: SW/4 0.148654 402:104-H 2:15:1993 0.016517 0.016517 0.016517 0.016517 0.016517 0.049513 0.049513 0.049513 0.049513 0.049513 0.049513 0.049513 0.049513 0.049513 0.049513 0.049513 0.049513 0.049513 0.049513 0.049513 0.049513 0.049513 0.049513 0.049513 0.049513 0.049513 0.049513 0.049513 0.049513 0.049513 0.049513 0.049513 0.049513 0.049513 0.049513 0.049513 0.049513 0.049513 0.049513 0.049513 0.049513 0.049513 0.049513 0.049513 0.049513 0.049513 0.049513 0.049513 0.049513 0.049513 0.049513 0.049513 0.049513 0.049513 0.049513 0.049513 0.049513 0.049513 0.049513 0.049513 0.049513 0.049513 0.049513 0.049513 0.049513 0.049513 0.049513 0.049513 0.049513 0.049513 0.049513 0.049513 0.049513 0.049513 0.049513 0.049513 0.049513 0.049513 0.049513 0.049513 0.049513 0.049513 0.049513 0.049513 0.049513 0.049513 0.049513 0.049513 0.049513 0.049513 0.049513 0.049513 0.049513 0.049513 0.049513 0.049513 0.049513 0.049513 0.049513 0.049513 0.049513 0.049513 0.049513 0.049513 0.049513 0.049513 0.049513 0.049513 0.049513 0.049513 0.049513 0.049513 0.049513 0.049513 0.049513 0.049513 0.049513 0.049513 0.049513 0.049513 0.049513 0.049513 0.049513 0.049513 0.049513 0.049513 0.049513 0.049513 0.049513 0.049513 0.049513 0.049513 0.049513 0.049513 0.049513 0.049513 0.049513 0.049513 0.049513 0.049513 0.049513 0.049513 0.049513 0.049513 0.049513 0.049513 0.049513 0.049513 0.049513 0.049513 0.049513 0.049513 0.049513 0.049513 0.049513 0.049513 0.049513 0.049513 0.049513 0.049513 0.049513 0.049513 0.049513 0.049513 0.049513 0.049513 0.049513 0.049513 0.049513 0.049513 0.049513 0.049513 0.049513 0.049513 0.049513 0.049513 0.049513 0.049513 0.049513 0.049513 0.049513 0.049513 0.049513 0.049513 0.049513 0.049513 0.049513 0.049513 0.049513 0.049513 0.049513 0.049513 0.049513 0.049513 0.049513 0.049513 0.049513 0.049513 0.049513	INGRENCE

SECTION 17: NEI/NE/		TR TRACT DESCRIPTION # ACRES OF LANDS
International FEE - Name FEE - Name 11,250000 CALLANGE & CATTLE COD. / CONOCCO NAMERS AN FEE - NAME 11,250000 CALLANGE & CATTLE COD. / CONOCCO NAMERS AN FEE - NAME 11,250000 L. JERNASSINUL. ETUX // CONOCCO NAMERS AN FEE - NAME 2,500000 F. GRED CHELORESS. ETINX // CONOCCO NAMERS AN FEE - NAME 2,500000 F. HANGLE E. HINNELE, ETUX // CONOCCO NAMERS AN FEE - NAME 2,500000 F. HANGLE E. STATE // CONOCCO NAMERS AN FEE - HANGLE STATE // CONOCCO NAMERS AN AND AN FEE - HANGLE STATE // CONOCCO NAMERS AN AND AND AND AND AND AND AND AND AND		ACRES SERTE BUUMBER AND EXTRACTION DATE
SHARENO OLL LIMITED COMPANY SHARENO OLL LIMITED COMPANY STATES, JOHN A. VATES PETROLEM CORPORATION YATES PETROLEM CORPORATION YATES PETROLEUM CORPORATION YATES PETROLEUM CORPORATION YATES PETROLEUM CORPORATION YATES PETROLEUM CORPORATION YATES PETROLEUM CORPORATION YATES PETROLEUM CORPORATION	VATES PETROLEUM CORPORATION VATES DRILLING COMPANY SHARBO OL LIMITED COMPANY ESTATE OF LILLE M. VATES VATES PETROLEUM CORPORATION VATES PETROLEUM CORPORATION	LESSEE OF RECORD AND PERCENTAGE
4 186667 CARTER, STERLING MARC 4 186667 CARTER, STERLING MARC 4 186667 CARTER, STERLING MARC 4 186667 CHURCESS, JANES W 5 500000 CHURCESS, JANES W 4 186667 CHURCESS, JANES W 4 186667 CHURCESS, JANES W 1 186667 CHURCESS, SHILLEY 4 186667 CHURCESS, SHILLEY 1 1866670 CHURCHSS, A BETTY R, 1 10000000 CHURCHS, JANES R, A BETTY R, 1 10000000 CHURCHS, JANESS, SHILLEY 1 10000000 CHURCHS, SCOTT 1 10000000 CHURCHSS, LOU ANN 1 10000000 CHURCHSS, SOTT 1 10000000 CHURCHSS, SCOTT 1 100000000 CHURCHSS, JANES C, JR,	SCOTT, KENNA CARTER SWORE, JANES R UNDER, GAVE E LIZABETH L VATE SROTHELS A 199907 CARTER, MICHAEL T, LIVING A 199907 CARTER, STOLAEL T, 199907 CARTER, STOLAEL T, 199007 CARTER, STOLAE S, 199007 CA	BASIC ROYALTY AND PERCENTAGE
0 1041 0 1041 0 2144 0 2500 0 2500 0 1300 0 130000000000		
G SOUTHWEST ROYATTES TATES DRUNNO PEGYATTES VATES PETROLEUN CORPORATION TATES, JOHN A	B STATE OF LILLE M, VATES B SHARBOT OL LIMPTED COMPANY S CONTINUES ORILLINE SOMULTED VATES DRILLINE COMPANY VATES, JOHN A VATES, JOHN A STATE OF LILLE M, VATES	WORKING INTEREST
12.500000 SECTION 17: NE/4 2.068320 403-5-W 9-30-1162 75.00000 403-5-AA 7-1-1982 2.083340	2.08333 OPERATING 2.08333 OPERATING 2.08333 40REEMENT 7.5.00000 SECTION 17. NE/4 2.08333 403-5-AA 7.1-1992 2.08333 2.083333	REFERENCE

120.00 TOWNSHIP 19 SOUTH, RANGE 25 EAST, NMPM SECTION 18: NEXSEA, SZSE/4	40.00	121.27					
TOWNSHIP 18: RANGE 25 EAS SECTION 18: NI			40.00	80,88	160.00		ACRES
SOUTH, T, NMPM EASEA, SZSE/4	TOWNSHIP 19 SOUTH RANGE 25 EAST, NMPM SECTION 18: NW/4SE/4	TOWNSHIP IS SOUTH, REANCE ZE AST, NAMM SECTION 18: LOT 3 (NW/ASW/4), E/2SW/4	RANGE 25 EAST, NMPM SECTION 18: SE/MWW	rowiship 19 South Range 25 East, NMPM Section 17: N2SE4	TOWNSHP 18 SOUTH PANGE 25 EAST, NAPH SECTION 17: EZAWI/4,		OF LANDS
120.0000000 104-1372 L. C. JOH-HISON 204-401-200 THEDERAL - HEP	40.00000 (1984-1372 L C. 20044NSON 1984-401-209 FEDERAL - 1987	121.27000000Hat-1372 L.C.,200HHNSON PEDERAL - Happ	40.000000 MBL-401-202 MBL-401-202 FEDERAL - HEP		80.0000001484 1372 L.C. 200444504 1484-01-200 FROUEFAL - HaiP	1250000 GUETOS SUPERINDAR FOUNDATION / CONOC PEE - HBP 5.000000 MANSTALL & WINSTON, INC. / CONOCO	EXPRIATION BROKE
SHARBRO OIL LIMITED COMPANY TRUST O LIMITE DEGEY A VATES ESTATE OF LILLE M. VATES YATES DRILLING COMPANY YATES PETROLEUM CORPORATION	SHABBRO CILL LIMITED COMPANY TRUST Q UMO PEGAY A. YATES ESTATE OF LULUE M. YATES YATES DRILLING COMPANY YATES DRILLING COMPANY YATES PETROLEUM CORPORATION	SHAGBOO OIL LIMITED COMPANY TRUST Q LIMO PEGGY A YATES ESTATE OF LILLE M. YATES YATES DRILLING COMPANY YATES PETROLEUM CORPORATION YATES PETROLEUM CORPORATION	ISHARRO OLL LIMITED COMPANY TRUET OL UNO PEGOY A. YATES ESTATE OF LILLE M. YATES YATES DRILLING COMPANY YATES DETROLEUM CORPORATION YATES PETROLEUM CORPORATION	SHARBO OK, LMITEG COMPANY TRUST OL WWO PEGGY A, YATES ESTATE OF LILLE M, YATES YATES DRILLING COMPANY YATES PETROLEUM CORPORATION YATES PETROLEUM CORPORATION	SIMARBO OKL LIMITED COMPANY TRUST OLIWO DEGGY A, YATES ESTATE OF LILLE M, YATES YATES BRILLING COMPANY YATES PETROLEUM CORPORATION	N/CONOC YATES PETROLEUM CORPORATION	┥┝━
8.330000 8.335000 8.339000 16.670000 50.000000 50.000000	8.336000 6.3356000 16.670000 8.335000 50.000000	8.330000 8.335000 16.670000 50.0000000 50.0000000	8.330000 8.335000 16.670000 50.000000 50.000000	8.330000 8.335000 16.670000 6.000000 50.000000	8.330000 8.335000 16.670000 8.335000 50.000000 50.000000	100.000000	-
0 00 00 00 00 00 00 00 00 00 00 00 00 0		O MINERALS MANAGEMENT SERVICE	O MINIFERALS MAXAGEMENT 0 0 0 0	MINERALS	00 MINYERALS MAAAAGEMEENT SERVICE	MECOLODY PATTERSC PHILLPS, I PHILLPS, I PHILLS,	
12.500000	12.500000	12.500000	12.50000	12.500000	12.500000	0.257340 0.250410 0.55560 0.55560 0.55560 0.55560 0.055560 0.055560 0.055560 0.055560 0.055560 0.055560 0.055560 0.055560 0.0575240 0.0775240 0.0775240 0.0775240	
ROUTHON WIRE AN A CONTRACT OF							AND PERCENTAGE
VAITES PETROLEUM CORPORATION	ESTATE OF LILLIE M. YATES SHADBRO OK, LIMITED COMPANY TRUST OLWYO PEGGY A. YATES YATES DRILLING COMPANY YATES DRILLING COMPANY YATES, JOHN A.	VATES PETROLEUM CORPORATION	VATES PETROLEUM CORPORATION	DI ESTATE OF LULIE IK YATES SHARBRO OL LUNED COMPANY UTRUST QURVO PEGGY A YATES YATES DRILLING COMPANY YATES, PETROLEUM CORPORATION U YATES, JOHN A	BESTATE OF LILLE & YATES SHARBRO OK LIMITED COMPANY TRUST O LUMYO PEGGY A YATES YATES DRILING COMPANY YATES PETROLEUM CORPORATION YATES, JOHN A YATES, JOHN A		AND PERCENTAGE
100.000000	8.33333 8.33333 8.333333 18.666666 50.00000 8.333334	100.000000	100.00000 OPERATING AGREENENT SECTION / NW4 JOHNSTON / HANKS (SEE D O DINION) 401-208-G 1-18-19	1.041700 OPEA/TING 1.041700 AGREELMENT 1.041800 CONHOC, IAC. 2.043300 SECTION 17: SE4 83.750000 403-5-AB 4-1-1983 1.041700	1.041700 OPERATING 1.041700 AREEMENT 1.041000 CAREEMENT 2.083300 JENNY COM 1, 2 2.750000 SECTION 17, IN/4 1.041700 403-517 4-1-19		Reference

BASIC ROYALTY AND PERCENTAGE AND PERCENTRE <t< th=""></t<>
Beautronalization Description Description Description Description 100 Resci. C. Secon History C. C. Secon History C. C. Secon History C. C. Secon History C. Secon
Instance
Instruction
· · · · · · · · · · · · · · · · · · ·

		TR TR
00 TOWNSHP 19 SOUTH RECTION 17: EZSW4, SECTION 17: EZSW4,		ACRES OF LANDS
20.000000 BDF E. GLASS, ETTUX 199-403-5-8 FEE - HBP 2.500000 CLEAND & CREATE CO. / CONOCO 1.1 AMAGE AND & CREATE CO. / CONOCO 1.2 AMAGE AND & CREATE CO. / CONOCO 1.1 AMAGE AND & CREATE CO. / CONOCO 1.2 AMAGE AND & CREATE CO. / CONOCO 1.1 AMAGE AND & CREATE FUX / CONOCO 1.2 AMAGE AND & CREATE FUX / CONOCO 1.1 AMAGE AND & CREATE FUX / CONOCO 1.2 AMAGE AND & CREATE FUX / CONOCO 1.3 AMAGE AND & CREATE FUX / CONOCO 1.4 AMAGE AND & CREATE AND & CREATE AND & CREATE AND & CREATE AND	1.250000 CALLAND & CHILLEE CO. / CONVOCO INS.403-500 FIE: HSP FIE: 1.250000 INS.403-500 FIE: HSP FIE: 2.2500000 INS.403-500 FIE: HSP FIE: 7.2500000 INS.403-500 FIE: HSP FIE: 7.2500000 SUB FIAIL IPSE ARSSOCIATES / CONVOCO INS.403-500 FIE: HSP FIE: 7.2500000 SUB FILL ASSENCE FOUNDUM TOW/ CONVOCO INS.400-500 FIE: HSP FIE: 7.500000 SUB FILL ASSENCE FOUNDUM TOW/ CONVOCO INS.400-500 FIE: HSP FIE: 7.500000 SUB FILL ASSENCE FOUNDUM TOW/ CONVOCO FIE: HSP FIE: FIE:	ACRES THENRIFL NUMBER
VATES PETROLEUM CORPORATION VATES DISLUNG COMPANY SWARGRO OL LIMITED COMPANY ESTATE OF LILLE M. VATES VATES DISLUNG COMPANY SURGEO OL LIMITED COMPANY SURGEO OL LIMITED COMPANY STATES DETROLEUM CORPORATION VATES PETROLEUM CORPORATION	8	AND PERCENTAGE
SWOPE JAMES R TURNER, CANCE ELZABETHL VAN WINKEL, JOANNE D. NTES PERTURNE H, LIVING B. 333333 A. 196607 A. 196007 CARTER, MICHAEL JOANNE D. A. 196007 A. 196007 CARTER, MICHAEL Y, ALFRED FOY, N. A. 196007 A. 196007 CARTER, MICHAEL Y, ALFRED FOY, N. A. 196007 A. 196007 CARTER, MICHAEL Y, ALFRED FOY, N. A. 196007 A. 196007 CURREY, ALFRED FOY, N. A. 196007 A. 196007 CURREY, ALFRED ISLE HINKLE, JONNE ISLE <t< td=""><td>100.00000 HINKLE LIVING TRUST HINKLE, CHARLES E. HINKLE, CHARLES E. HINKLE, KARES LISLE 100.000000 HINKLE, JARREY M. HOWELL, JAARES H. & BETTY R. HOWELL, SHREY M. LANDSHEFT, RICHARD H., JR. LANDSHEFT, RICHARD H., JR. MCDOMALD, JAKES CO.JR. MCDOMALD, JAKES CO.JR. MCDOMALD, JR. KONGEN, MCDOMALD PATTERSON, RANDY G. NEDRORD, JR. HINGLE COMPARY, INC. NEDRORD, JR. HINGLE, GANTE GLASS SARTORI, LENKA HINKLE SAUNDERS, ALLISON CANRE C. SCHARER, THELMAN, ARRER</td><td>AND PERCENTAGE</td></t<>	100.00000 HINKLE LIVING TRUST HINKLE, CHARLES E. HINKLE, CHARLES E. HINKLE, KARES LISLE 100.000000 HINKLE, JARREY M. HOWELL, JAARES H. & BETTY R. HOWELL, SHREY M. LANDSHEFT, RICHARD H., JR. LANDSHEFT, RICHARD H., JR. MCDOMALD, JAKES CO.JR. MCDOMALD, JAKES CO.JR. MCDOMALD, JR. KONGEN, MCDOMALD PATTERSON, RANDY G. NEDRORD, JR. HINGLE COMPARY, INC. NEDRORD, JR. HINGLE, GANTE GLASS SARTORI, LENKA HINKLE SAUNDERS, ALLISON CANRE C. SCHARER, THELMAN, ARRER	AND PERCENTAGE
		ANDRERCENTAGE
STATE OF LILLE M. VATES TRUST ON LIMITED COMPANY TRUST OL LIMITED COMPANY TRUST OF LING COMPANY VATES OFFICIENT COMPANY VATES, JOHN A VATES, JOHN A		AND PERCENTAGE
1.041700 (OPERATING 1.041700 (AGREEMENT 1.041700 (AGREEMENT 1.041700 (CONCOL, INC. 2.030300 (BARBARA) FEDEFAL 10 59.75000 (BARBARA) FEDEFAL 10 59.75000 (AGS-5.X 4-1-1993		

		e 41 12					7 80.00		
90 TOWERS IN 95 SOUTH, SECTION 19: NE/4SE/4	- U			. <u></u>	·		20 TOWNSHIP 18 SOUTH RANGE 25 EAST, NMPM SECTION 17: SZSE4		ACRES OF LANDS
40,000001 NAM-405-302 FEDERAL - 1480 FEDERAL - 1480		41,220000 INM- 1844,0000000, INC. FEDERAL-MARP		7.500000 DOW PHELESSX ASSOCIATES / CONOCO NM-403-65 FEEHEP 2.500000 QUETIODSSPEENOR FOUNDATION / CONOC MM-403-51 FEEHEP	5.00000 FLOYD CHARRESS, ETUX / CONCCO FEE - Har 5.000000 CLARENCEE HINKLE, ETUX / CONCCO NAL-03-50 FEE - Har 5.000000 F. Harageressty,TE / CONCCO	FEE - Hap 2.500000 CA LAND & COATFILE CO. / CONVOCO NA 403-00 1. J. MARCINAL ETUXI CONVOCO NA 403-00 FEE - Hap	20.000000 ROY E. CLASS, ETUX NM-403-55 FEE - HEP 20.000000 CORDELLAND, MINCAID, ETAL		ACRES SERIAL WINNERER AND
YA IES PEIROLEUM CORPORATION	YATES PETROLEUM CORPORATION	VATES PETROLEUM CORPORATION	TATES TEINGLEUM CORONATION		VATES FETROLEUM CORPORATION	SHARBARO OIL UMITED COMPANY ESTATE OF LILLE M. VATES VATES, DUMO PEGSY A. VATES VATES PETROLEUM CORPORATION VATES PETROLEUM CORPORATION	YATES PETROLEUM CORPORATION YATES DRULING COMPANY SHARBRO OIL LIMITED COMPANY ESTATE OF LILLE M. YATES YATES, JOHN A. YATES TRUST QUIMO PEGGY A. YATES TRUST QUIMO PEGGY A. YATES TRUST QUIMO PEGGY A. YATES YATES DRULING COMPANY		LESSEE OF RECORD
			CUETICS R. R. HING RABURN, I RABURN, I RADOLE, M ROOLE, G SARTORI SALINDER SCIANER SCIANER SCIANER SCIANER SCIANER SCIANER SCIANER SCIANER SCIANER SCIANER SCIANER SCIANER SCIANER SCIANER SCIANER SCIANER SCIANER SCIANER SCIANER SCIANER SCIANER SCIANER SCIANER SCIANER SCIANER SCIANER SCIANER SCIANER SCIANER SCIANER SCIANER SCIANER SCIANER SCIANER SCIANER SCIANER SCIANER SCIANER SCIANER SCIANER SCIANER SCIANER SCIANER SCIANER SCIANER SCIANER SCIANER SCIANER SCIANER SCIANER SCIANER SCIANER SCIANER SCIANER SCIANER SCIANER SCIANER SCIANER SCIANER SCIANER SCIANER SCIANER SCIANER SCIANER SCIANER SCIANER SCIANER SCIANER SCIANER SCIANER SCIANER SCIANER SCIANER SCIANER SCIANER SCIANER SCIANER SCIANER SCIANER SCIANER SCIANER SCIANER SCIANER SCIANER SCIANER SCIANER SCIANER SCIANER SCIANER SCIANER SCIANER SCIANER SCIANER SCIANER SCIANER SCIANER SCIANER SCIANER SCIANER SCIANER SCIANER SCIANER SCIANER SCIANER SCIANER SCIANER SCIANER SCIANER SCIANER SCIANER SCIANER SCIANER SCIANER SCIANER SCIANER SCIANER SCIANER SCIANER SCIANER SCIANER SCIANER SCIANER SCIANER SCIANER SCIANER SCIANER SCIANER SCIANER SCIANER SCIANER SCIANER SCIANER SCIANER SCIANER SCIANER SCIANER SCIANER SCIANER SCIANER SCIANER SCIANER SCIANER SCIANER SCIANER SCIANER SCIANER SCIANER SCIANER SCIANER SCIANER SCIANER SCIANER SCIANER SCIANER SCIANER SCIANER SCIANER SCIANER SCIANER SCIANER SCIANER SCIANER SCIANER SCIANER SCIANER SCIANER SCIANER SCIANER SCIANER SCIANER SCIANER SCIANER SCIANER SCIANER SCIANER SCIANER SCIANER SCIANER SCIANER SCIANER SCIANER SCIANER SCIANER SCIANER SCIANER SCIANER SCIANER SCIANER SCIANER SCIANER SCIANER SCIANER SCIANER SCIANER SCIANER SCIANER SCIANER SCIANER SCIANER SCIANER SCIANER SCIANER SCIANER SCIANER SCIANER SCIANER SCIANER SCIANER SCIANER SCIANER SCIANER SCIANER SCIANER SCIANER SCIANER SCIANER SCIANER SCIANER SCIANER SCIANER SCIANER SCIANER SCIANER SCIANER SCIANER SCIANER SCIANER SCIANER SCIANER SCIANER SCIANER SCIANER SCIANER SCIANER SCIANER SCIANER SCIANER SCIANER SCIANER SCIANER SCIANER SCIANER SCIANER SCIANER SCIANER SCIANER SCI	100.00000 MCCAW, WILLIAM JACK MCDONALD, JACK SCOTT MCDONALD, JACK SCOTT MCDONALD, JACK SCOTT MCDONALD, JACK SCOTT MCDONALD, MARK SC, JRC MCDFORD, CYDNEY MCDONALD PATTERSON, RANDY G.	100.0000 KMCJUD, HUGH M. UANCSHEFT, NULLIAN BRUAN 100.000000 UANGFORD, JEFFERSON MILVER UNASFORD, DOLERT GLASS 100.00000 JANFFOOD, DODE M. & VALERE INAGENALI & WINSTON, INC.	CURRY, A DESPER, ELLS, SA HARPER, HINALE L HINALE, I HINALE, I HIN	75.00000 BCCK, RAY HALL 8.33333 BOWEN, BETTINUNE H, LIVING 4.168667 CARTER, MICHAEL T. 4.166667 CARTER, STERLING MARC 4.166667 CAULINE PROPERTIES PARTNERSHIP 4.166667 CAULINES W, MARC W, 166668 SIRLEY 75.000000 CHUCHESS, SIRLEY 8.333333 CRANFORD, JO ALICE	VAN WINKLE, JOANNE D. YATES BROTHERS	BASIC ROYALTY AND PERCENTAGE
	INDEGNERATEDER STANLING KOLEFEREN EINEREN FAMILING INDEGNERATION ANDE STEPHENER MARTIN AND CHUNK AND AND AND	12.0000 SPARIETS OF LECOMENSATE SECTION			0.214600 0.118020 0.118020 0.118020 0.118020 0.118020 0.118020 0.118020 0.118020 0.118020 0.118020 0.118020 0.118020 0.118020 0.118020 0.118020 0.118020 0.118020 0.118020 0.118020 0.118020 0.118020 0.118020 0.118020 0.118020 0.118020 0.118020 0.118020 0.118020 0.118020 0.118020 0.118020 0.118020 0.118020 0.118020 0.118020 0.118020 0.118020 0.118020 0.118020 0.118020 0.118020 0.118020 0.118020 0.118020 0.118020 0.118020 0.118020 0.118020 0.118020 0.118020 0.118020 0.118020 0.118020 0.118020 0.118020 0.118020 0.118020 0.118020 0.118020 0.118020 0.118020 0.118020 0.118020 0.118020 0.118020 0.118020 0.118020 0.118020 0.118020 0.118020 0.118020 0.118020 0.118020 0.118020 0.118020 0.118020 0.118020 0.118020 0.118020 0.118020 0.118020 0.118020 0.118020 0.118020 0.118020 0.118020 0.118020 0.118020 0.118020 0.118020 0.118020 0.118020 0.118020 0.118020 0.118020 0.118020 0.118020 0.118020 0.118020 0.118020 0.118020 0.118020 0.118020 0.118020 0.118020 0.118020 0.118020 0.118020 0.118020 0.118020 0.118020 0.118020 0.118000 0.118020 0.118000 0.118000 0.118000 0.118000 0.118000 0.118000 0.118000 0.118000 0.118000 0.118000 0.118000 0.118000 0.118000 0.118000 0.118000 0.118000 0.118000 0.118000 0.118000 0.118000 0.118000 0.118000 0.118000 0.118000 0.118000 0.118000 0.118000 0.118000 0.118000 0.118000 0.118000 0.118000 0.118000 0.118000 0.118000 0.118000 0.118000 0.118000 0.118000 0.118000 0.118000 0.118000 0.118000 0.118000 0.118000 0.118000 0.118000 0.118000 0.118000 0.118000 0.118000 0.118000 0.118000 0.118000 0.118000 0.118000 0.118000 0.118000 0.118000 0.118000 0.118000 0.118000 0.118000 0.118000 0.118000 0.118000 0.118000 0.118000 0.118000 0.118000 0.118000 0.118000 0.118000 0.118000 0.118000 0.118000 0.118000 0.118000 0.118000 0.118000 0.118000 0.118000 0.118000 0.118000 0.118000 0.118000 0.118000 0.118000 0.118000 0.118000 0.118000 0.118000 0.118000 0.118000 0.118000 0.118000 0.118000 0.118000 0.118000 0.118000 0.118000 0.1180000000000		0.186200 GAVANESS 3103 UP DAE DAGS ESTATE 0.49440 GAVANESS 2006 FEB 1 2 500 C ESTATE 0.104180 GAVANESS 2006 FEB 1 2 500 C ESTATE 0.104180 GAVANESS 2006 FEB 1 2 500 C ESTATE 0.21440 ESSAWS 2006 FEB 1 2 500 C ESSAWS 0.21440 ESSAWS 2006 ESSAWS 0.21440 ESSAWS 0.21440 ESSAWS 2006 ESSAWS		OVERREING ROYALIX
AVORSA AVVENSINE CHUDRENS BARGAT COVE, KATHLEEN TRUST, DECTO (KGC) 3 9000 COVE, KENNETH G. 4 5000 COVE, RAIDY DEC HARVEY E YATES COMPANY HARVEY E YATES COMPANY MARENO CORPORATION VALUE COPORATION INC. 5 50000000, CATE COMPANY MARENO CORPORATION SACRAMENTO PARTNERS LIMITED SPIRAL, INC.							DJ25.20 ESTATE OF LILLE M. YATES DJ25.20 SHARBRO OH, LIMITED COMPANY DT0257 TRUST Q LIWIO PEGGY A. YATES D AUXI YATES DRLLING COMPANY D0257 SJ YATES, JOHN A.		1 DAD AND PERCENTAGE
0.540000) OPERATING 0.560000 AREEMENT 0.640000 PARISH V COM #1 0.867700 SECTION 19: SE/4 0.260000 0.467750 1.050000 0.221900 0.221900 0.2251900 0.2251900 1.2500000 7.200250 7.200250 7.200250 7.200250 7.200250	100.000000 OPERATING AGREEMENT ROSS EG FED COM #2 SECTION 18: NE/4 401-202-U 5-20-1986	100.000000					1,041700 OPERATING 1,041700 AGREEMENT 1,041800 CONOCO, INC. 2,083300 SECTION 17: SE/4 93,750000 403-5-AB 4-1-1983 1,041700		REFERENCE

<u></u>	8	2 *	8 8	8 * 7
4000 RANKSE ZE EAST, NAVASE/4 SECTION 20: NAVASE/4	40.00 TOWNSHIP IS SOUTH, RANGE 25 EAST, NMPM SECTION 20 NE/ASW/4	40.00 TOWNSHIP 19 SOUTH RANGE 25 EAST, NM/PM SECTION 20: NW/ASW/4	80.00 TOWNSHIP 19 SOUTH, RANGE 25 EAST, NMPM SECTION 20: W/ZNE/4	ACRES OF LANDS 196.00 TOWNSHIP 19 SOUTH, RANGE 25 EAST, MAPM SECTION 20. NW/4
40.000000 INAMADIS202 FEDERAL - HBP	40.000001 INAL4857142, OCOTILLO PETROLEUM INAL491-202 FEREPAL - HBP	40.00000 INALARS/142, OCDTILLO PETROLEUM PEDERAL - HBP	80.000000 NM-4657142. OCOTILLO PETROLEUM NM-401-202 FEIDERAL - HBP	EXTRACTION DATE 160.000000 NNA-0057142, OCOTILLO PETROLEUM NNA-005-202 FEDERAL - HBP
	VATES PETROLEUM CORPORATION	VATES PETROLEUM CORPORATION	VATES PETROLEUM CORPORATION	AND PERCENTAGE VATES PETROLEUM CORPORATION
		MINERA	100.000000 MINERALS MANAGEMENT SERVICE	AND PERCENTAGE
	12.0000 Biological and the second sec		12.50000 Received and Providences of The Received Received And Andre Strenden Received Magnetic Transmission Magnetic Transmission	AND REPORT A CELL
AND DE TROCEMICOPPORTION EL LONG BECOM BRICHERS HARPINAN TRUST BROWN BROTHERS HARPINAN BUNN, FRANCES B. BUNN, FRANCES B. BUNN, FRANCES B. COLL CLARE L. COLL CLARE L. COLL CLARE L. COLL CLARE C. COLL ANX W. II COLL MAX W. II C	AND DEFINCTEM CORPORATION AND DEFINCT MARKES H. 1. 2000 COLL CHARKE C. 2. 2000 COLL FRICT 5. 2000 COLL FRICT 5. 2000 COLL FRICT 5. 2000 COLL FRICT 5. 2000 COLL AND F. II 5. 2001 COLL AND F.	ABO PETROLEMA CORPORATION ABO PETROLEMA CORPORATION BLIN, FRANCES B. BUNN, ROBERT B. COLL CHARGE C. COLL JON F. COLL JON F. CO	ABO PETROLEUM CORPORATION T UNIX T U	AND PERCENTAGE
RV 0.004123 SECTION 20: S2 0.004123 ACREMENT 0.004124 ACREMENT 0.004125 ACREMENT 0.004123	1.17167 0.52734 0.52734 0.52734 0.70312 0.70312 0.70312 0.70312 0.70312 0.70312 0.70312 0.70312 0.70312 0.70312 0.04678 0.04678 0.04678 0.04678 0.04678 0.04678 0.04678 0.04678 0.04678 0.04678 0.04678 0.04678 0.04678 0.04678 0.04678 0.04678 0.04678 0.04678 0.04678 0.04678 0.04678 0.04678 0.04678 0.04678 0.04678 0.04678 0.04678 0.04678 0.04678 0.04678 0.04678 0.04678 0.04678 0.04678 0.04678 0.04678 0.04678 0.04678 0.04678 0.04678 0.04678 0.04678 0.04678 0.04678 0.04678 0.04678 0.04678 0.04678 0.04678 0.04678 0.04678 0.04678 0.04678 0.04678 0.04678 0.04678 0.04678 0.04678 0.04678 0.04678 0.04678 0.04678 0.04678 0.04678 0.04678 0.04678 0.04678 0.04678 0.04678 0.04678 0.04678 0.04678 0.04678 0.04678 0.04678 0.04678 0.04678 0.04678 0.04678 0.04678 0.04678 0.04678 0.04678 0.04678 0.04678 0.04678 0.04678 0.04678 0.04678 0.04678 0.04678 0.04678 0.04678 0.04678 0.04678 0.04678 0.04678 0.04678 0.04678 0.04678 0.04678 0.04678 0.04678 0.04678 0.04678 0.04678 0.04678 0.04678 0.04678 0.04678 0.04678 0.04678 0.04678 0.04678 0.04678 0.04678 0.04678 0.04678 0.04678 0.04678 0.04678 0.04678 0.04678 0.04678 0.04678 0.04678 0.04678 0.04678 0.04678 0.04678 0.04678 0.04678 0.04678 0.04678 0.04678 0.04678 0.04678 0.04678 0.04678 0.04678 0.04678 0.04678 0.04678 0.04678 0.04678 0.04678 0.04678 0.04678 0.04678 0.04678 0.04678 0.04678 0.04678 0.04678 0.04678 0.04678 0.04678 0.04678 0.04678 0.04678 0.04678 0.04678 0.04678 0.04678 0.04678 0.04678 0.04678 0.04678 0.04678 0.04678 0.04678 0.04678 0.04678 0.04678 0.04678 0.04678 0.04678 0.04678 0.04678 0.04678 0.04678 0.04678 0.04678 0.04788 0.04788 0.04788 0.04788 0.04788 0.04788 0.04788 0.04788 0.04788 0.04788 0.04788 0.04788 0.04788 0.04788 0.04788 0.04788 0.04788 0.04788 0.04788 0.04788 0.04788 0.04788 0.04788 0.04788 0.04788 0.04788 0.04788 0.04788 0.04788 0.04788 0.04788 0.04788 0.04788 0.04788 0.047888 0.047888 0.047888 0.047888 0.047888 0.047888 0.047888 0.0478888 0.047888888 0.04788888888888888888888888888888888888	¥	0.62500 2.06333 2.06333 2.06333 3.12500 0 0 0.25000 0 0.62500 0 0.62500 0 0.62500 0 0.62500 0 0.62500 0 0.62500 0 0.62500 0 0 0.62500 0 0.62500 0 0.62500 0 0.62500 0 0.62500 0 0.62500 0 0.62500 0 0.62500 0 0.62500 0 0.62500 0 0.62500 0 0.62500 0 0.62500 0 0.62500 0 0.62500 0 0.62500 0 0.62500 0 0.62500 0 0.62500 0 0 0.62500 0 0 0.62500 0 0 0 0.62500 0 0 0 0 0 0 0 0 0 0 0 0 0 0 0 0 0 0	TION 67.542500 TION 100.000000

10c			106		102			10	9	<u>د</u>		# 18
40.00 R			40.00 TC		80.00 TC			40.00 TO	40.08 	80 동문 문		ACRES OF
TOWNSHIP 19 SOUTH, RANGE 25 EAST, NMPM SECTION 30: SE/ANE/4			TOWNSHIP 19 SOUTH, RANGE 25 EAST, NMPM SECTION 30: NE/4NE/4		TOWNSHIP 19 SOUTH, RANGE 25 EAST, NAPM SECTION 18: NW/ASEA, SE/ASE4			TOWNSHIP 19 SOUTH, RANGE 25 EAST, NMPM SECTION 19: SW/4NE/4	- FANGE 25 EAST, NMPN SECTION 21: NW/ANE/4	RANGE 25 EAST, NAPM SECTION 20: NE/4SE/4		DESCRIPTION OF LANDS
10.000000 J.JOHN MCGNNEY, ETUX NAL403-448 FEE - HBP	20.000000 ED PA RISH, ENDX/ ROGER HANKS NM-403-44-MI FEE - HBP	10.000000 FRANCES FELLINGCELRATH, ETAL NAM-403-448-L FEE - HBP	10.000000 JOHN MCGINEEY, ETUX NGA-403-448 FEE - HBP	PEE - HBP	20.00000 JOHN MACGAMEY, ETUX FEE - HBP 20.00000 FFANCES FEB MICELPANTH, ETAL NA-403-4480 FEE - HBP			10.000000 JOHN MCGINNEY, ETUX INN 403-448 FEE - HBP	40.000000 INAL 401-202 FEDERAL - H IP			ACRES SEPAAL NUMBER AND EXPRIATION SATE
YATES PETROLEUM CORPORATION	YATES PERIOLEUM CORPORATION YATES DOLLING COMPARY ABO PETROLEUM CORPORATION MYCCO INDUSTRIES, INC.	YATES PETROLEUM CORPORATION	YATES PETROLEUM CORPORATION	YATES DRALING COMPANY ABO PETROLEUM CORPORATION MYCO INDUSTRIES, INC.	YATES PETROLEUM CORPORATION	YATES PETROLEM CONFORMION YATES DRILING COMPARY ABO PETROLEUM CORPORATION MYCO INDUSTRIES, INC.	VATES PETROLEUM CORPORATION	YATES PETROLEUM CORPORATION		·		LESSEE OF RECORD AND PERCENTAGE
100.000000	93 3333 2 2222 2 2222 2 22222	100.0000	100.000000	2 222220 2 222220 2 222220 2 222220	100.000000	2 .222220 2 .222220 2 .222220 2 .222220 2 .222220 2 .222220	100.000000	100.000000	100,000000		100	
DI PAGE, HETTIE JEWEL PARSONS, NANCY JOY JR. R. HINKLE COMPANY, INC.	ELLIS, GE HINES, EL MCGIVNE MCGIVNE	DIBRIDENBAUGH, MAKY ANN ELLIS, ALAN F ELLIS, ALAN F	OBEGGS, JOHN C. & VIRGINIA, M. BEGGS, JOHN C. & VIRGINIA, M. BRIDENBAUGH, MARY ANN	Mogrvney, Woquiddy (PAGE, Heft PARSONS, N R. R. HINKLE	D BEGUSS JOTAY C. & VINJENIA M. BREDENRAJUCH, MARY ANN GELLIS, GEORGE R. HINES, ELIZABETH E. MACCOMB, VIRGENI, FELL LIVING TRUST DACCOMB, VIRGENI, FELL LIVING TRUST DACCOMB, VIRGENI, FELL LIVING TRUST	MCGIVNEY, MCGUIDOY MCGUIDOY PAGE, HETT PARSONS, M PARSONS, M	O ELLIS, GEORGE R. HINES, ELIZABETH E. MICCOMB, VIRGINIA FELL, LIVING TRUST	BEGGS, JOH BRIDENBAUC ELLIS, ALAN				BASIC ROYALTY AND PERCENTAGE
4 69920 DYAMBERS, UT IN SERVING, STATU 100 4 69920 DYAMBERS, ROBERT E. US 0 390640 DAWSOK, NEXACIONEERS	000000 1000000000000000000000000000000	0 18440 INSCOME CEREALE CHANGER CALL A COM 0 18440 INSCOME CEREALE CALL A COM 0 18440 INSCOME CALL A COM 0 184	078840 PANJERS COLLEY DECKING SATE	1 second Markov Ma Na kate Markov Markov Na kate Markov Ma			語言の	0.181240 HAVEBER 101 EDEXAGESTATE				OVERADING ROXALTY'S AUTO-STATES
2015 AUVENSHINE CHILDRENS 2012 CONE, KATHLEEN TRUST, DEC'D (BOO) 2012 CONE, KATHLEEN TRUST, DEC'D (KGC)	AND SOLVANDARINE PETROLEMM CO. SPIRAL, INC. YATES PETROLEUM CORPORATION	ALCOLOGY , NENNETH G.	AUTO AVVENSIME CALIDRENS CONE, KATHLEEN TRUST, DEC'D (BOO) CONE, KATHLEEN TRUST, DEC'D (KGC)	AND HARVEY E. YATES COMPANY MUCCIWA CORPORATION MUCCIWA CONFORMING COLARK EDELORATION, INC. SUCKAMENTO PARTNERS LIMITED SUCKAMENTO PARTNERS LIMITED SUCKAMENTO PARTNERS LIMITED VATES PETROLEUM CORPORATION YATES PETROLEUM CORPORATION	CONE, KATHLEEN TRUST, DECD (600) SONE, KATHLEEN TRUST, DECD (600) SONE, KANDY LEE CONE, RANDY LEE DONE, RANDY LEE MUNCONERS PETROLEIM CORP.			SIGN VATES PETROLEUM CORPORATION	AND FE INCLEUM CANONALION STATE OF CILLE M, VATES SAGAMENTO JANTRES, INC. SAGAMENTO PARTNERS, UMTED SAGRAMENTO PARTNERS, UMTED SAGRAMENTO PARTNERS, UMTED VATES OF LINA COMPANY VATES PETROLEUM CORPORATION	BELLO, ENVIE BELLO, ENVIE COLL, CHARLES H. COLL, CHARLES H. COLL, CHARLES H. COLL, JONF F. COLL, JONF J. COLL, JO	SWARBRO OL LIMITED COMPANY SPACE BUILDING CORPORATION TRUST O LIMIO PEGDERICK, JR VAN VRANKEN, FREDERICK, JR VAN TRUST DULLING COMPONY VATES PETROLEUM CORPORATION AND RETROLEUM CORPORATION	AND PERCENTAGE
1.104964 0.736843 1.104964	1.304000 1.407980 90.2006530 90.2006530	1.11/310 0.372/37 1.11/310	1.117310 1.117310	3.251900 0.865398 0.867500 12.500000 1.250000 1.365200 1.365230 1.365230	0.540000 (AFEXA LING 0.560000 (AFEXA LING 0.840000 (PARISH IV COM #1 0.827500 SECTICN 18: SE4 0.280000 (41-202-S 6-13-1986 0.468750 1.050000		SECTION 19: NE/4 401-202-U 5-20-1986	100.000000 OPERATING AGREEMENT ROSS EG FED COM #2	2.18/2001/DFEA4.11NG 0.1302/01A/DEEMENT 2.18/2000 ALTO ACU COM #1 46.093750 SECTION 21: NE/4 0.2504/19.401-202.X 8-23-1994 0.1302/01 2.18/7500 46.022911		1.319445 1.004123 1.044308 0.004129 0.507222 - 6.507222 - 6.507222 1.0443006	REFERENCE

14 41.27 TOWNSHIP IS SOUTH, RANGE 25 EAST, NMPM SECTION 19: LOT 3 (NW/ASW/4)	13 4124 TRANCE SE EAST, NAME SECTION 19 LOT 2 (SW/ANW/A)	41.27	114 40.00 TOWNSHP 10 SOUTH. RANGE & EAST, IMBU SECTION 19: SWIASEA SECTION 19: SWIASEA	11 80.00 TOWNSHIP 19 SOUTH, RANGE 25 EAST, NMPM SECTION 19: E/2NW/4,	# ACRES OF LADS
8.254000	9 200000 9 200000 9 200000 2 000000	41.210000	0000000011 0000000010 0000000010 0000000	20,00000 3,33333 10,00000 20,00000 20,00000 20,00000	AUSTES CHEMIAL MUNICIPAL AND 10.000000 PENNIT CONTRACT New 403-444 PEN-1659 FEE-1659 FEE-1659 FEE-1659 FEE-1659 FEE-1659 FEE-1659
MINNERY, ETAL/ CONOCO	(MINEPALS) (MINEPALS) (7 HANK	2			0
VATES PETROLEUM CORPORATION	MINEPAL ACRESS CITES SERVICE COMPANY DEFOCI, INC. / HUSKY OIL COMPANY VATES FETRICLEUM CORPORATION CATHE COME CALIFORNY ALVENSHIE COME FAULT DOUGLAS L. CONE CLIFFORD COME FAULT TOM R. COME CLIFFORD COME FAULT TOM R. COME MARATHON OIL COMPANY SACRAMENTO PARTNERS LIMITED SPIRAL INC.	VATES RETROLEUM CORPORATION CATHLE CORE MCCOMP AUVENSHIVE CHILDRENS KATHLEN CORE CLIFFORD CONE FAMILY TRUST TOMR. CORE KATHLEN CORE FAMILY LONE TOMR. CORE KATHLEN CORE FAMILY LONE MARATHON OL CONE MARATHON OL CONE MARATHON OL CONE MARATHON OL CONE MARATHON OL CONE MARATHON OL CONE		1 111111	AND PERCENTAGE VATES PETROLEUM CORPORATION VATES PETROLEUM CORPORATION VATES DELLUNG COMPORATION AND PETROLEUM CORPORATION MYCO INDUSTRIES, INC.
BUTTS ROBING ALL BUTTS ROBING ALL CHISUM RANCHES, LTD CHISUM RANCHES, LTD CLUCK BARBARA JEAN HULLER, SHIELEY MARLENE WATTS IDEUL JENNIER ANN JOHES, DAREL W JOHES, DAREL W JOHES, DAREL W JOHES, DON JOHES, PEGGY LOU BORT MANNING, JOHNNIE RAY			100,000000 100,000000 100,000000 100,000000 100,000000 100,000000 100,000000 100,000000 100,000000 100,000000 100,000000 100,000000 100,000000 100,000000 100,000000 100,000000 100,000000 100,000000 100,000000 100,000000 100,000000 100,000000 100,000000 100,000000 100,000000 100,000000 100,000000 100,000000 100,000000 100,000000 100,000000 100,000000 100,000000 100,000000 100,000000 100,000000 100,000000 100,000000 100,000000 100,000000 100,000000 100,000000 100,000000 100,000000 100,000000 100,000000 100,000000 100,000000 100,000000 100,000000 100,000000 100,000000 100,000000 100,000000 100,000000 100,000000 100,000000 100,000000 100,000000 100,000000 100,000000 100,000000 100,000000 100,000000 100,000000 100,000000 100,000000 100,000000 100,000000 100,000000 100,000000 100,000000 100,000000 100,000000 100,000000 100,000000 100,000000 100,000000 100,000000 100,000000 100,000000 100,000000 100,000000 100,000000 100,000000 100,000000 100,000000 100,000000 100,000000 100,000000 100,000000 100,000000 100,00000000	100.000000 BALWICK UNNITED PARTNERSHIP 100.000000 JOHASON, S. P. III & BARBARA J. 100.000000 LODEWICK, LAURA PATRICA 100.000000 PJC UMITED PARTNERSHIP 100.000000 SPIRAL, INC.	AND PERCENTAGE AND PERCENTAGE HINES, ELIZABETH E HINES, ELIZABETH E MCCOMB, VIRCHIN FELL LIVING TRUST 2.22220 MCGINNEY, JANKS H. 2.22220 MCGINNEY, JANKS H. 3.22220 MCGINNEY, JANKS H. 3.2220
0.414660 0.414660 0.414660 0.414660 0.414660 0.414660 0.414660 0.414660 0.414660 0.414660 0.414660 0.414600 0.414600 0.414600 0.414600 0.414600 0.414600 0.414600 0.414600 0.414600 0.414600 0.414600 0.414600 0.414600 0.414600 0.414600 0.414600 0.414600 0.414600 0.414600 0.414600 0.414600 0.414600 0.414600 0.414600 0.414600 0.414600 0.414600 0.414600 0.414600 0.414600 0.414600 0.414600 0.414600 0.414600 0.414600 0.414600 0.414600 0.414600 0.414600 0.414600 0.414600 0.414600 0.414600 0.414600 0.414600 0.4146000 0.414600 0.414600 0.414600 0.414600 0.414600 0.414600 0.414600 0.414600 0.414600 0.414600 0.414600 0.414600 0.414600 0.414600 0.414600 0.414600 0.414600 0.414600 0.414600 0.414600 0.414600 0.414600 0.414600 0.414600 0.414600 0.414600 0.414600 0.414600 0.414600 0.414600 0.414600 0.414600 0.414600 0.414600 0.414600 0.414600 0.414600 0.414600 0.414600 0.414600 0.414600 0.414600 0.414600 0.414600 0.414600 0.414600 0.414600 0.414600 0.414600 0.414600 0.414600 0.414600 0.414600 0.414600 0.414600 0.414600 0.4146000 0.4146000 0.4146000 0.4146000 0.41460000000000000000000000000000000000	ACCOMPANY OF A DATA OF A D		1.3000 2.3437/6 1.6000 1.6000 1.6000 1.6000 1.6000 1.6000 1.6000 1.6000 1.6000 1.6000 1.6000 1.6000 1.6000 1.6000 1.6000 1.6000 1.6000 1.6000 1.6000 1.6000 1.6000 1.6000 1.6000 1.6000 1.6000 1.6000 1.6000 1.6000 1.6000 1.6000 1.6000 1.6000 1.6000 1.6000 1.6000 1.6000 1.6000 1.6000 1.6000 1.6000 1.6000 1.6000 1.6000 1.6000 1.6000 1.6000 1.6000 1.6000 1.6000 1.6000 1.6000 1.6000 1.6000 1.6000 1.6000 1.6000 1.6000 1.6000 1.6000 1.6000 1.6000 1.6000 1.6000 1.6000 1.6000 1.6000 1.6000 1.6000 1.6000 1.6000 1.6000 1.6000 1.6000 1.6000 1.6000 1.6000 1.6000 1.6000 1.6000 1.6000 1.6000 1.6000 1.6000 1.6000 1.6000 1.6000 1.6000 1.6000 1.6000 1.6000 1.6000 1.6000 1.6000 1.6000 1.6000 1.6000 1.6000 1.6000 1.6000 1.6000 1.6000 1.6000 1.6000 1.6000 1.6000 1.6000 1.6000 1.6000 1.6000 1.6000 1.6000 1.6000 1.6000 1.6000 1.6000 1.6000 1.6000 1.6000 1.6000 1.6000 1.6000 1.6000 1.6000 1.6000 1.6000 1.6000 1.6000 1.6000 1.6000 1.6000 1.6000 1.6000 1.6000 1.6000 1.6000 1.6000 1.6000 1.6000 1.6000 1.6000 1.6000 1.6000 1.6000 1.6000 1.6000 1.6000 1.6000 1.6000 1.6000 1.6000 1.6000 1.6000 1.6000 1.6000 1.6000 1.6000 1.6000 1.6000 1.6000 1.6000 1.6000 1.6000 1.6000 1.6000 1.6000 1.6000 1.6000 1.6000 1.6000 1.6000 1.6000 1.6000 1.6000 1.6000 1.6000 1.6000 1.6000 1.6000 1.6000 1.6000 1.6000 1.6000 1.6000 1.6000 1.6000 1.6000 1.6000 1.6000 1.6000 1.6000 1.6000 1.6000 1.6000 1.6000 1.6000 1.6000 1.6000 1.6000 1.6000 1.6000 1.6000 1.6000 1.6000 1.6000 1.6000 1.6000 1.6000 1.6000 1.6000 1.6000 1.6000 1.6000 1.6000 1.6000 1.6000 1.6000 1.6000 1.6000 1.6000 1.6000 1.6000 1.6000 1.6000 1.6000 1.6000 1.6000 1.6000 1.6000 1.6000 1.6000 1.6000 1.6000 1.6000 1.6000 1.6000 1.6000 1.6000 1.6000 1.6000 1.6000 1.6000 1.6000 1.6000 1.6000 1.6000 1.6000 1.6000 1.6000 1.6000 1.6000 1.6000 1.6000 1.6000 1.60		OLISION MEDIFICIO ENTINO MAD PERCENTIACE 0.135400 PERLINA AL CELVIDIANUS 0.5000 COME, REINETH G. 0.135400 PERLINA AL CELVIDIANUS 0.5000 COME, RAINDY LEE 0.135400 PERLINA AL CELVIDIANUS 1.5000 COME, RAINDY LEE 0.135400 PERLINA AL CELVIDIANUS 1.5000 COME, RAINDY LEE 0.300000 PERLINA AL CELVIDIANUS 1.5000 COME, ROUNCE, TOME, ROUNCE, TOME, ROUNCH, CATHLE CELVIDIANUS 0.300000 PERLINA AL CELVIDIANUS 1.5000 SUCRAMENTO PARTICIPATION 1.400000 PERLINA AL CELVIDIANUS PERLINA AL CELVIDIANUS SUCRAMENTO PARTICIPATION 1.4000000 PERLINA AL CELVIDIANUS PERLINA AL CELVIDIANUS SUCRAMENTO PARTICIPATION 1.4000000 PERLINA AL CELVIDIANUS PERLINA AL CELVIDIANUS SUCRAMENTO PARTICIPATION 1.40000000 PERLINA AL CELVIDIANUS PE
COME, KATHLEEN TRUST, DECD (RGC) BOOME, KATHLEEN TRUST, DECD (RGC) BOOME, RANDY LEE BOOME, FOMR BOOME, CATHLE COME OZARK EXPLORATION, INC.	MARVEY E. VATES COMPORATION 2022/RE EDU CARTION N.C. (GAS) 2022/RE EDU CARTION N.C. (GAS) 2022/RE EDU CARTION N.C. (GAS) 2022/RE EDU CARTON N.C. (GAS)	MARCEN CARES PETROLEUM CORP.	COME, IXATHLEEN TRUST, DECD (600) COME, IXATHLEEN TRUST, DECD (600) COME, IXANETH G. COME, IXANETH G. COMERS, ETHOLEIM COMPORATION IXATES INFORMATION INTES INFORMATION	EXPLORERS PETROLEUM CORP. HARVEY E. YATES COMPANY JALAPEN CORPORATION, INC. (GAS) OZARK EXPLORATION, INC. (GAS) OZARK (GAS) / ALTURA (OLL) ALTURA LENKOY LTO HARTNERS LIMITED SACRAMENTO PARTNERS LIMITED SAFIRAL, INC. VATES RERAY CORPORATION YATES PETROLEUM CORPORATION	AND PERCENTIACE STATE ONE, KEINRETH G. STORE CONE, RANDY LEE STORE CONE, TOM R. STORE TOM R. STORE TOM R. STORE TOM R. STORE TO PARTNERS LIMITED SOFRAL, INC. YATES PETROLEUM CORPORATION
0.2244069 (OPERATING 0.198376 (AREMENT 0.2244059 (CONOCCO, INC. 0.2244070 SECTION 16: SW14 0.0344070 (ASECTION 16: SW14 0.0344070 (ASECTION 16: SW14 0.355080 0.355080 0.355080 0.254070 0.224070 0.2261750	49.328100 49.328100 49.328100 49.328100 49.328100 49.328100 49.328100 49.328100 49.328100 49.328100 49.328100 49.328100 49.328100 49.328100 49.328100 49.328100 49.328100 49.328100 49.328100 49.328100 49.328100 49.328100 49.328100 49.328100 49.328100 49.328100 49.328100 49.328100 49.328100 49.328100 49.328100 49.328100 49.328100 49.328100 49.328100 49.328100 49.328100 49.328100 49.328100 49.328100 49.328100 49.328100 49.328100 49.328100 49.328100 49.328100 49.328100 49.328100 49.328100 49.328100 49.328100 49.328100 49.328100 49.328100 49.328100 49.328100 49.328100 49.328100 49.328100 49.328100 49.328100 49.328100 49.328100 49.328100 49.328100 49.328100 49.328100 49.328100 49.328100 49.328100 49.328100 49.328100 49.328100 49.328100 49.328100 49.328100 49.328100 49.328100 49.328100 49.328100 49.328100 49.328100 49.328100 49.328100 49.328100 49.328100 49.328100 49.328100 49.328100 49.328100 49.328100 49.328100 49.328100 49.328100 49.328100 49.328100 49.328100 49.328100 49.328100 49.328100 49.328100 49.328100 49.328100 49.328100 49.328100 49.328100 49.328100 49.328100 49.328100 49.328100 49.328100 49.328100 49.328100 49.328100 49.328100 49.328100 49.328100 49.328100 49.328100 49.328100 49.328100 49.328100 49.328100 49.328100 49.328100 49.328100 49.328100 49.328100 49.328100 49.328100 49.328100 49.328100 49.328100 49.328100 49.328100 49.328100 49.328100 49.328100 49.328100 49.328100 49.328100 49.328100 49.328100 49.328100 49.328100 49.328100 49.328100 49.328100 49.328100 49.328100 49.328100 49.328100 49.328100 49.328100 49.328100 49.328100 49.328100 49.328100 49.328100 49.328100 49.328100 49.328100 49.328100 49.328100 49.328100 49.328100 49.328100 49.328100 49.328100 49.328100 49.328100 49.328100 49.328100 49.328100 49.328100 49.328100 49.328100 49.328100 49.328100 49.328100 49.328100 49.328100 49.328100 49.328100 49.328100 49.328100	0.823390 0FFRATING 9.465720 ACREEMENT 1.310880 AMOCO PROD. CO 28.65804 26.65894 403-1170 12.311480 0.923390 43.325100		0.523360 OPERATING 6.405720 AGREEMENT 1.310690 AMOCO PROD. CO SECTION 19. LOTS 1, 2, 26.02094 403-1170 10.12.1981 0.623360 2.7.43390 2.7.43390 2.7.43390	1.104960 0.388321 1.104970 1.381210 1.381210 1.381240 1.382430 1.382430 1.382430 1.382430 1.382430

20 40.00	19	10.00	17 20,00	16 40.00	5 [5] [2] [8]	* ACYES
00 TOWNSHIP 19 SOUTH, RANGE 25 EAST, NMPM SECTION 20: SE/4SE/4	0 TOWNSHIP 19 SOUTH, RANGE 25 EAST, MMPM SECTION 20: WIZWZSE/ANE/4	0 TOWNSHIP 19 SOUTH, RANGE 25 EAST, NARPA SECTION 26 B/2W/2SE/ANE/4	0 TOWNSHIP 19 SOUTH, RANGE 22 EXST, NUPN SECTION 20: EZSE4NE4	0 TOWKSHIP 19 SOUTH, SECTION 20: NE/4NE/4		
5. 1933331 Casing, E. ROSS / REDGER HANKS 1988-403-487 1988-403-487 1988-403-487 2. 500000 SIDENVIE H. MCORRESON / READING & 2. 500000 SIDENVIE H. MCORRESON / READING & 1988-403-497-A 1988-403-497-A	10.0000001205511255 VALUGATERMAARATHON 7884-400-1779-A 7825 - H889	10.0000091884.04.70785	2.00000 SSUBALEY L. JONES ESTATE / MARATHON <u>HEE - HAP</u> 2.000000 JUNE: LONES GULMORE / MARATHON <u>HEE - HAP</u> 4.000000 SSUBATA (LA LA L	5.00000 PASENCIA ACHESCIA COOPER HEE - H8P 5.00000 B.P. CH4SCA RE, ETAL TRUST BA-403-1784A RE - H8P 10.000000 BREASED INNERVALS 1.000007 BREASED INNERVALS 1.000007 BREASED INNERVALS 3.335333 BREASED INNERVALS 3.335333 BREASED INNERVALS		
ABD PETROLEUM CORPORATION SHARBRO OKL LMITED COMPANY TRUST OLWNO PEGGY A YATES ESTATE OF LILLE M, YATES YATES DRILING COMPANY YATES, JOHNA SHARBRO OKL LMITED COMPANY TRUST OLWNO PEGGY A YATES ESTATE OF LILLE M, YATES	VATES PETROLELM CORPORATION	VATES PERIOLEUNG COMPONATION VATES DELING COMPONATION ABO PETROLEUN CORPORATION MYCO INCUSTRIES, INC		VALES PETROLEMA CORPORATION VALES PETROLEMA CORPORATION SUCCAMENTO PARTNERS LIMITED SUCCAMENTO SUBJECT VOLVINOS, LIMITED HOLLINFOS, LIMITED HOLLINFOS, LIMITED HOLLINFOS, LIMITED HOLLINFOS, LIMITED HOLLINFOS, LIMITED	VATES PETROLEIAN CORPORATION VATES PETROLEIAN CORPORATION SINTAL NC SACRAMENTO PARTNERS LIMITED	AND PERCENTING
16.666668 BP AUERICA PRODUCTION COMPANY 18.66667 BC/ON EVERTA'N PRODUCTION CO., LP 8.33333 GCOD EARTH MINERALS, LLC 19.66667 HEARD, MYRTLE 33.33334 HICKAM, JEWELT 18.333333 MICKAM, JEWELT 18.666667 MATLOCK MINERALS, LIMITED COMPANY 18.666667 MEARBURG EXPLORATION COMPANY 18.666667 MEARBURG EXPLORATION COMPANY 18.666666 POWELL BONNIE			100,00000 100,00000 100,00000 100,00000 100,00000 100,00000 100,00000 100,00000 100,00000 100,00000 100,00000 100,00000	HOOPER, RO JOHNSON, S PJC LIMITED SHARBRO SPIRAL, INC.		AND PERCENTAGE MCNATT, MARTHA JANE OWNBEY, JAMES L TRUST OWNBEY, WILLIAM ROGERS, JOHN C. SHAW, ALBERT EDWARD SHAW, ALBERT EDWARD SHAW, TEREA, NITER VIVOS TRUST SHAW, TEREA, NITER VIVOS TRUST SHAW, TEREA, NITER VIVOS TRUST SHAW, THORAL, R. THORNITON, JO E. WIGHNAM, KARARET WILLIAMISON, DONNA OWNBEY
117500 GAMBERS, JOLDE SELANG, STATE 0300000 CINERY FLORENCIN ESSUA 0300000 DINERY FLORENCIN ESSUA 0300000 DINERY FLORENCIN ESSUA 1500000 FREEMAN ALCE ANTONIES 150000 FREEMAN ALCE ANTONIES 030000 DINITY ETOLEFY E ORIGELS 0.281000 ORIGINAL ELEMENTE ORIGELS 4.687500 ORIGINAL ELEMENTE ORIGELS 0.300000 SCLINA RESOLUCES INC.					2.343750 2.343750 3.343750 2.343750 2.343750 4.667500 4.667500 4.667500 4.667500 4.667500 4.667500 4.667500 4.667500 4.667500 4.667500 4.667500 4.667500 4.667500 4.667500 4.667500 4.667500 4.667500 4.667500 4.667500 4.667500 4.667500 4.667500 4.667500 4.667500 4.667500 4.667500 4.667500 4.667500 4.667500 4.667500 4.667500 4.667500 4.667500 4.667500 4.667500 4.667500 4.667500 4.667500 4.667500 4.667500 4.667500 4.667500 4.667500 4.667500 4.667500 4.667500 4.667500 4.667500 4.667500 4.667500 4.667500 4.667500 4.667500 4.667500 4.667500 4.667500 4.667500 4.667500 4.667500 4.667500 4.667500 4.667500 4.667500 4.667500 4.667500 4.667500 4.667500 4.667500 4.667500 4.667500 4.667500 4.667500 4.667500 4.667500 4.667500 4.667500 4.667500 4.667500 4.667500 4.667500 4.667500 4.67550 4.67550 4.67550 4.67550 4.67550 4.67550 4.67550 4.67550 4.67550 4.67550 4.67550 4.67550 4.07550 4.07550 4.07550 4.07550 4.07550 4.07550 4.07550 4.07550 4.07550 4.07550 4.07550 4.07550 4.07550 4.07550 4.07550 4.07550 4.07550 4.07550 4.07550 4.07550 4.07550 4.07550 4.07550 4.07550 4.07550 4.07550 4.07550 4.07550 4.07550 4.07550 4.07550 4.07550 4.07550 4.07550 4.07550 4.07550 4.07550 4.07550 4.07550 4.07550 4.07550 4.07550 4.07550 4.07550 4.07550 4.07550 4.07550 4.07550 4.07550 4.07550 4.07550 4.07550 4.07550 4.07550 4.07550 4.07550 4.07550 4.07550 4.07550 4.07550 4.07550 4.07550 4.07550 4.07550 4.07550 4.07550 4.07550 4.07550 4.07550 4.07550 4.07550 4.07550 4.07550 4.07550 4.07550 4.07550 4.07550 4.07550 4.07550 4.07550 4.07550 4.07550 4.07550 4.07550 4.07550 4.075500 4.075500 4.075500 4.075500 4.075500 4.075500 4.075500 4.075500 4.075500 4.075500 4.075500 4.075500 4.075500 4.075500 4.075500 4.075500 4.075500 4.075500 4.075500 4.075500 4.075500 4.075500 4.075500 4.075500 4.075500 4.075500 4.075500 4.075500 4.075500 4.075500 4.075500 4.075500 4.075500 4.075500 4.0755000 4.0755000 4.07550000000000000000000000000000000000	And Jefferde RF (MU): 0.312500
TUN DO PETROLEUM CORPORATION TUN DO BELLO, FRANCE DUSCAD BROWN BROTHERS HARRIMAN TRUST DOSDA BIANN, FRANCES B. DOSDA BIANN, FRANCES B. DOSDA COLL, CHARLES H. DUSCAD COLL, CHARLES H.	AD PETROLEM CORPORATION HOLLYHOX, LID LODEWICK, JOHN W. LODEWICK, LAURA PATRICIA MYCO INUUSTRIES, INC. MACO INTERNA MACO INTERNA MAC	HOLTMORT LTD LODEWICK JUHA PATRICIA LIDDEWICK JUHA PATRICIA MICO INDUSTRIES, NC. MICO INDUSTR	HOLLYHOCK LITD LODEWICK LAURA PATRICA LODEWICK LAURA PATRICA MICO NOUSTRIES, INC. NEARBURG EXPLORATION COMPANY SACRAMENTO PARTNERS LIMITED SFIRAL INC. YATES PETROLEUM CORPORATION YATES PETROLEUM CORPORATION	HOLLMOCLUM LODEWICK, JUNE PATRICA MYCO INDUSTRIES, IWC. MYCO INDUSTRIES, IWC. VIEXABURG DEVICATION COMPANY SUCRAMENTO PARTNERS LIMITED SUPRILING COMPANY VATES PETROLEUM CORPORATION	AVACENSAME CHLIDNENS CORE, KATHLEEN TRUST, DECTD (RGC) CORE, KATHLEEN TRUST, DECTD (RGC) CORE, KATHLEEN TRUST, DECTD (RGC) CORE, KATHLEEN TRUST, DECTD (RGC) CORE, TOM R. EXPLOREDS PETROLEUM CORP. HANNEY E. YATES COMPANY MICLOWIN, CATHLE COMP. MICLOWIN, CATHLE COMP. CARK DEPTORENTION NC. SUCRAMENTO PARTNERS LIMITED SUCRAMENTO PARTNERS LIMITED	SPIRAL INC. SPIRAL INC. VATES EVERGY CORPORATION VATES PETROLEUM CORPORATION
3.298611 OPEEATING 0.004129 SECTION 20: S2 0.004129 SECTION 20: S2 0.065122 401-202 A 4-16-1875 0.065122 1.171875 0.527343 0.527343 0.527343 0.527343	0.023000 OPEFA/TING 2.063300 ROSS EG FED COM #10 2.063301 ROSS EG FED COM #10 3.125000 401-202-P 6-1-1992 7.50000 6.250000 6.250000 0.025000 0.025000	2.08330/ 0/FEVA IING 2.08330/ ROSS EG FED COM #10 2.08330/ ROSS EG FED COM #10 2.08330/ ROSS EG FED COM #10 2.08330/ ROSS 2000 2.250000 6.250000 0.025000 0.025000 0.025000		2.083301 ACREEMENT 2.083301 ROSS EG FED COM #10 2.083301 ROSS EG FED COM #10 3.125000 401-202-P 6-1-1982 7.500000 6.250000 6.250000 6.250000 6.250000	0.224008 OPERATING 0.189379 AGREEMENT 0.284078 CONVOCO, INC. 0.284078 CONVOCO, INC. 0.284070 SECTION 15: SWM 0.084689 GOLTION 11:1-1982 0.284070 1.1-1982 0.284070 0.2.55800 0.2.55800 0.2.55800 0.2.55800 0.2.55800 0.2.55800 0.2.55800 0.2.55800 0.2.55800 0.2.55800 0.2.55800 0.2.55800 0.2.55800 0.2.55800 0.2.55800 0.2.55800 0.2.55800 0.2.55800 0.2.55800 0.2.55800 0.2.55800 0.2.55800 0.2.55800 0.2.55800 0.2.55800 0.2.55800 0.2.55800 0.2.55800 0.2.55800 0.2.55800 0.2.55800 0.2.55800 0.2.55800 0.2.55800 0.2.55800 0.2.55800 0.2.55800 0.2.55800 0.2.55800 0.2.55800 0.2.55800 0.2.55800 0.2.55800 0.2.55800 0.2.55800 0.2.55800 0.2.55800 0.2.55800 0.2.55800 0.2.55800 0.2.55800 0.2.55800 0.2.55800 0.2.55800 0.2.55800 0.2.55800 0.2.55800 0.2.55800 0.2.55800 0.2.55800 0.2.55800 0.2.55800 0.2.55800 0.2.55800 0.2.55800 0.2.55800 0.2.55800 0.2.55800 0.2.55800 0.2.55800 0.2.55800 0.2.55800 0.2.55800 0.2.55800 0.2.55800 0.2.55800 0.2.55800 0.2.55800 0.2.55800 0.2.55800 0.2.55800 0.2.55800 0.2.55800 0.2.55800 0.2.55800 0.2.55800 0.2.55800 0.2.55800 0.2.55800 0.2.55800 0.2.55800 0.2.55800 0.2.55800 0.2.55800 0.2.55800 0.2.55800 0.2.55800 0.2.55800 0.2.55800 0.2.55800 0.2.55800 0.2.55800 0.2.55800 0.2.55800 0.2.55800 0.2.55800 0.2.55800 0.2.55800 0.2.55800 0.2.55800 0.2.55800 0.2.55800 0.2.55800 0.2.55800 0.2.55800 0.2.55800 0.2.55800 0.2.55800 0.2.55800 0.2.55800 0.2.55800 0.2.55800 0.2.55800 0.2.55800 0.2.55800 0.2.55800 0.2.55800 0.2.55800 0.2.55800 0.2.55800 0.2.55800 0.2.55800 0.2.55800 0.2.55800 0.2.55800 0.2.55800 0.2.55800 0.2.55800 0.2.55800 0.2.55800 0.2.55800 0.2.55800 0.2.55800 0.2.55800 0.2.55800 0.2.55800 0.2.55800 0.2.55800 0.2.55800 0.2.55800 0.2.55800 0.2.55800 0.2.55800 0.2.55800 0.2.55800 0.2.55800 0.2.55800 0.2.55800 0.2.55800 0.2.55800 0.2.55800 0.2.558000 0.2.558000 0.2.558000000000000000000000000000000000	

	•		21 40.00 TOWNSHIP 19 SOUTH, RANGE 25 EAST, NMPM SECTION 20: SWI4SE/4												TR TRACT DESCRIPTION # ACRES OF LANOS
1.666657 (EEX) X TRI HALDT, ETAL (MA-400-4677-C FEE - MED	15.00000 NEW MACRAED OSAGE COOP NM-403-4037-03 FEE - Haar	2.500000 BOWNE NU BRIORRUSON / READING & NM-403-405"-A FEE - 1489	5.833333 (CAPIL, E-BAQES) / KOGER FAVINS FEE - HEP	2.500000 FLAG REDRETERN OIL COMPANY / MUNRO NM-498-7 FEE - HER	5.000000 ATLANDIC REICHFIELD COMPANY NM-403-72807;-A FEE - HERP	2.500000 MARSHAREL 88;WINSTON, INC. NNA-403-42987 FEE - HEP	0.053334) C. R. MARDAN, EFTUX / ROGER HANNS PEE - Haddy FEE - Haddy	0,83339, MARTIE-MEMARD / ROGER HAVINS FEE - Har	0.83333 J.E.W.E.LI HADKAM/ ROGER HANKS FEE - HEEP	0.83333 BOUNDE POWERLL / ROGER HANKS FEE - Hap-					ACRES SERVILINUMBER AND EXPRISION DATE
ABO PETROLEMI CORPORATION SHARBRO OLI LIMITED COMPANY TRUST OLI UNIO PEGGY A. YATES ESTATE OF LILLIE M. YATES YATES, JOHN A. YATES, JOHN A.	ABO PETROLEMI CORPORATION SHARBRO OLI LIMITED COMPANY TRUST O LUNIO PEGGY A. YATES ESTATE OF LILLIE M. YATES YATES, DORLLING COMPANY YATES, JORILING COMPANY	ABO PETROLEUM CORPORATION SHARBRO OL LIMITED COMPANY TRUST OLUMO PEGGY A YATES ESTATE OF LILLE M. YATES YATES DELLING COMPANY YATES, JOHNA	ABOY FE INCLEMM CONFORMATION SHARBRO OLL LIMITED COMPARY TRUST OLUMIO PEGGY A. YATES ESTATE OF LILLE M. YATES YATES DELLING COMPANY YATES, JOHN A.			VATES PETROLEUM CORPORATION	ABO PE INCLEMM CONFORMINM SHARBRO OLL IMITED COMPANY TRUST O LUNIO PEGGY A. YATES ESTATE OF ILLIE M. YATES YATES ABULING COMPANY YATES, JOHN A.	ABO PETROLEUMI COMPONATION SHARBRO OLL LIMITED COMPANY TRUST Q LIVINO PEGGY A. YATES ESTATE OF LILLE M. 'NATES YATES DRILLING COMPANY YATES DRILLING COMPANY	ABO PETROLEUM CORPORATION SHARBRO OLL LIMITED COMPARY TRUST Q LUW/O PEGGY A. YATES ESTATE OF LILLE M. YATES YATES DRULING COMPARY YATES, JOHN A.	ABO PETROLEMM CORPORATION SHARBRO OL LIMITED COMPARY TRUST Q LUM/O PEGGY A. YATES ESTATE OF LILLE M. YATES YATES DRILLING COMPANY YATES, JOHN A.	ABO PE INCLEMM CORPORTING SWARBRO DI, LIMITED COMPARY TRUST Q LUMIO PEGGY A YATES ESTATE OF LILLE M, YATES VATES DRULING COMPANY YATES, JOHN A	ABO PE INCLEMM COPPORATION SWARBRO OLI LIMITED COMPARY TRUST OLI LIMITED PEGGY A YATES ESTATE OF LILLE M. YATES VATES ORILING COMPANY YATES ORILING COMPANY	SHAPBED OF LINATED AND A PERSY AND A PERSY A PARES ESTATE OF LILLE M. VATES VATES DELLING COMPANY VATES DENLING COMPANY	YATES DRILLING COMPANY YATES, JOHNA AGO PETROLEUN CORPORATION SHARBRO OIL LIMITED COMPANY TRUST OJ LIVNO PEGGY A YATES ESTATE OF LILLIE M. VATES YATES DRILLING COMPANY YATES DRILLING COMPANY	AND PERCENTAGE
16.666607 SHEETS, ELIZARE HI RUTH NIXON 16.666607 WEDDERBURN PROPERTIES, LLC 6.333333 16.666666 3.3333334	Ross, J Ross, Jo Ross, Ra Ross, Rc Ross, Rc	NEARBUR PANHAND POWELL ROSS FAN ROSS, BE ROSS, BE		DEVON ENE	100.000000		<u>}</u> -	+		10.000000 (0.000007 8.333333 (0.000087 3.333333 8.333333	10,000000 16,660607 16,660607 16,600067 33,33333 8,333333	18,000000 18,000000 18,000007 18,000007 18,000007 18,000007 18,000007 18,000007 18,000007 18,000007	16.000007 (SUSS. III.L.)		AND PERCENTAGE
0.10000	0.39000 0.39000 0.35470 0.35470 0.35470 0.35470 0.355470		SINTERNA STATE AND A STATE OF A S					and a second sec	i i i i i i i i i i i i i i i i i i i				0.130000 0.130000	0.3001540 (20054440) 2/W / 1/A (FANUP 0.300520) (0001751 (2014) 0.3554770 0.3554770 0.3554770 0.3554770 0.3554770 0.3554770 0.3554770	AND PERCENTACE
HOGE, SAVEORD J. II HOGE, SAVEORD J. II KAWASAKI, DR. ISAAC A KELLER, BETSY H. MOORE, CHARLES CLINE MYCO INDUSTRIES, INC.	LUEN COLL SALLY KOOKS DELINIPE, MELANIE COLL ELSIE G. HOLDEN, TESTAMENTARI ESTATE OF ULLE M. VATES GENDRON, J. W. GCODHOW, DAVID	T T T T T T T T T T T T T T	diagan Bello, Envicon Control Diagan Bello, Envicon Diagan Bello, Envicon Diagan Bello, Envicon Diagan Bunk, FRANCES B. Diagan Bunk, FRANCES B. Diagan Bunk, ROBERT B. Diagan Bunk, ROBERT B.					an ann an Aonaichte Ann an Aonaiste Ann an Aonaichte Ann an Aonaichte Ann an Aonaichte Ann			VATE SPELLING COMPANY, AND	SCHUMA ELECTRON TO COMPANY SCHUMA ADDIPHIC SCHUMA ADDIPHIC SCHUMA ADDIPHIC SPACE BUILDING CORPORATION SPACE BUILDING CORPORATION TRUST OLIVINO PEGASYA V TE	HOOGE SAMFORD J., III AVMASARI, DR. ISAAC A KLIER BETSY'H MOORE, CHARLES CLINE MYCO INDUSTRIES, INC.	ATOM COLL MAX W. II DAUSTI COLL MAX W. II DAUSTI COLL SALLY RODGERS DETEMPLE, MELANE COLL ELSE G. HOLDEN, TESTAMENTARY ESTATE OF ILLUE M. YATES GENDRON, J. W. GCODNOW, DAVID	AND PERCENTAGE
0.0004888 0.0004128 0.0024128 0.002055 0.0102055 3.958333	1.0168750 0.016756 0.002065 0.002065 0.006415 0.004120			2 20082414							ON 6.597222 0.66015331 1.646306				ACTENENCE

				22 40.00 TOWNS RANGE SECTIO		<u>.</u>			······································							# JAUKES JUF LANUS
				TOWNSHIP 19 SOUTH RANGE 25 EAST, NMPM SECTION 20: SE/4SW/4												
0.833333 JOE E.ROSS/ROGER HANKS NM-403-497-E FEE - HBD	1.666667 JENAW HILDT, ETAL FREE 1989 FEE 1989				2.30000 FEE - 金田 FEE - 金田		2.500000 MARSHALL & WINSTON, INC. / MARAT	1,250000 ILLIJVARAJINATE COLL TRUSTEE NKA-408-877-M FEE-HBOP	3./50000 COLL TRACTOR INC. INCOMENTATION	0.88359 C. R. BURDYN, ETUX / ROGER HAANKS NHA 199497-K FEE - MBP		0.053351 /EW1981 HICKAM/ / ROGER HANKS INN-408-007-1 Fee-9000	0.83333 BONSULE POWELL / ROGER HANKS NNA-400-497-W FEE- 4809	0.83334 ALTOBINGS / ROGER HANKS NN-408-497-G FEE-1989		
ABO PETROLEUM CORPORATION SHARBRO OIL LIMITED COMPANY TRUST Q LIVNO PEGGY A, YATES ESTATE OF LILLIE M. YATES YATES DEILLING COMPANY	ABO PETROLEUM CORPORATION SHARBRO OIL LIMITED COMPANY TRUST QUMO PEGGY A. YATES ESTATE OF ILLIE M. YATES YATES DRILLING COMPANY YATES, JOHN A.	ABO PETROLEUM CORPORATION SHARBRO OLL LIMITED COMPANY TRUST QUMO PEGGY A YATES ESTATE OF LILLE M YATES YATES DRULING COMPANY YATES, JOHN A	ABO PETROLEUM COMPORATION SHARBRO OLL UMITED COMPANY TRUST QUW/O PEGGY A YATES ESTATE OF ULLE M. YATES YATES DRULLING COMPANY YATES, JOHN A.	ABO PETROLEUM CORPORATION SHARBRO OLL LIMIED COMPANY TRUST QUMID PEGGY A YATES ESTATE OF LULIE M. YATES YATES DRULING COMPANY YATES, JOHN A			YATES, JOHN A. YATES PETROLEUM CORPORATION	ABO PETROLEUM CORPORATION SHARBRO OIL LIMITED COMPANY TRUST Q LIMIO PEGGY A. YATES ESTATE OF LILLE M. YATES YATES DRILLING COMPANY			ABO PETROLEUM COMPONATION SWARRO OLL UMICDE COMPANY TRUST QUIVIO PEGGY A. YATES ESTATE OF LULIE M. YATES VATES, DULING COMPANY YATES, JOHN A	ABD PETROLEUM CORPORATION SHARBYO ON, LIMITED COMPANY TRUST QUIVID PEGGY A, YATES ESTATE OF LILLE M, YATES SHALLING COMPANY YATES, JOHN A	ABO PETROLEUM CORPORATION SWARERO OLL LIMITED COMPANY TRUST QUWYO PEGGY A. YATES ESTATE OF LULJE M. YATES YATES DENLLING COMPANY YATES, JOHNA.	ABO PETROLEUM CORPORATION SHARBRO OIL LIMITED COMPANY TRUST QUWIO PEGGY A YATES ESTATE OF LILLE M. YATES YATES DRULING COMPANY YATES, JOHN A.	ABO PETROLEUM COMPORATION SHARRO OIL UMITED COMPANY TRUST QUWID PEGGY A. YATES ESTATE OF ILLIE M. YATES YATES DRILING COMPANY YATES, JOHN A.	
16,600005 13,333334	16.566667 WEDDE-RUIAN PROPERTIES, LLC 16.66667 / 8.333333 8.333333 31.333333	ROSS, JO ROSS, RU ROSS, RC ROSS, RC ROSS, RU SHEETS,	16.66667 (PANHANULE KUTALIT UJANFANT 16.66667 (POVEL), BONNE 8.333333 (ROSS FAMILY LIVING TRUST 16.666666 (ROSS, BART 33.33333) (ROSS, GART 8.333334 (ROSS, J. T.	16.666667 [CODE EARTH MINERALS. LLC 16.66667 [CODE EARTH MINERALS. LLC 8.333335] HEAKD, MYRTLE 16.666667 [HICKAM, JEWELT. 33.33334] HEAKBLIKG EXPLORATION COMPANY 8.333332] NEAKBLIKG EXPLORATION COMPANY			100.000000	16.666666 16.646667 8.33333 16.666667 33.33433	16.666667 18.666667 19.32333 19.32333 19.32333 19.32333 19.32333 19.32333 19.3233 19.3233 19.3233 19.3233 19.3233 19.323 19.323 19.323 19.323 19.323 19.323 19.323 19.323 19.323 19.323 19.323 19.323 19.323 19.323 19.323 19.323 19.323 19.323 19.323 19.323 19.323 19.323 19.323 19.323 19.323 19.323 19.323 19.323 19.323 19.323 19.323 19.323 19.323 19.323 19.323 19.323 19.323 19.323 19.323 19.323 19.323 19.323 19.323 19.323 19.323 19.323 19.323 19.323 19.323 19.323 19.323 19.323 19.323 19.323 19.323 19.323 19.3233 19.323 19.323 19.323 19.323 19.323 19.323 19.323 19.323 19.323 19.323 19.323 19.323 19.323 19.323 19.323 19.323 19.323 19.323 19.323 19.323 19.323 19.323 19.323 19.323 19.323 19.323 19.323 19.323 19.323 19.323 19.323 19.323 19.323 19.323 19.323 19.323 19.323 19.323 19.323 19.323 19.323 19.323 19.323 19.323 19.323 19.323 19.323 19.323 19.323 19.323 19.323 19.333 19.333 19.333 19.333 19.333 19.333 19.333 19.333 19.333 19.333 19.333 19.333 19.333 19.333 19.333 19.333 19.333 19.333 19.333 19.333 19.333 19.333 19.333 19.333 19.333 19.333 19.333 19.333 19.333 19.333 19.333 19.333 19.333 19.333 19.333 19.333 19.333 19.333 19.333 19.333 19.333 19.333 19.333 19.333 19.333 19.333 19.333 19.333 19.333 19.333 19.333 19.333 19.333 19.333 19.333 19.333 19.333 19.333 19.333 19.333 19.333 19.333 19.333 19.333 19.333 19.333 19.333 19.333 19.333 19.333 19.333 19.333 19.333 19.333 19.333 19.333 19.333 19.333 19.333 19.333 19.333 19.333 19.333 19.333 19.333 19.333 19.333 19.333 19.333 19.333 19.333 19.333 19.333 19.333 19.333 19.333 19.333 19.333 19.333 19.333 19.333 19.333 19.333 19.333 19.333 19.333 19.333 19.333 19.333 19.333 19.333 19.333 19.333 19.333 19.333 19.333 19.333 19.333 19.333 19.333 19.333 19.333 19.333 19.333 19.333 19.333 19.333 19.333 19.333 19.333 19.333 19.333 19.333 19.333 19.333 19.333 19.333 19.333 19.333 19.333 19.333 19.333 19.333 19.333 19.333 19.333 19.333 19.333 19.333 19.333 19.333 19.333 19.333 19.333 19.333 19.333 19.333 19.333 19.333 19.333 19.333 19.333 19.333 19.333 19.333 10.333 10.333 10.333	16.5666667 16.5666667 18.5866667 19.5866667 19.5866667 19.5866667 19.5866667 19.5866667 19.5866667 19.5866667	16.666667 16.666667 18.333333 16.666667 33.333333	14.6666666 16.6666667 18.333333 18.666667 33.333333	16.566666 16.566667 8.333333 18.666667 33.33333 33.33334 23.333334	19.666666 19.666666 19.666667 19.666667 19.333333 19.666667 23.333333	16.666687 16.666687 8.333333 16.666687 33.333333	48 666868
		0.355400 0.355400 0.355400 0.355400 0.355400 0.355400 0.355400 0.355400 0.355400 0.355400 0.355400 0.355400 0.355400 0.355400 0.355400 0.355400 0.355400 0.355400 0.355400 0.355400 0.355400 0.355400 0.355400 0.355400 0.355400 0.355400 0.355400 0.355400 0.355400 0.355400 0.355400 0.355400 0.355400 0.355400 0.355400 0.355400 0.355400 0.355400 0.355400 0.355400 0.355400 0.355400 0.355400 0.355400 0.355400 0.355400 0.355400 0.355400 0.355400 0.355400 0.355400 0.355400 0.355400 0.355400 0.355400 0.355400 0.355400 0.355400 0.355400 0.355400 0.355400 0.355400 0.355400 0.355400 0.355400 0.355400 0.355400 0.355400 0.355400 0.355400 0.355400 0.355400 0.355400 0.355400 0.355400 0.355400 0.355400 0.355400 0.355400 0.355400 0.355400 0.355400 0.355400 0.355400 0.355400 0.355400 0.355400 0.355400 0.355400 0.355400 0.355400 0.355400 0.355400 0.355400 0.355400 0.355400 0.355400 0.355400 0.355400 0.355400 0.355400 0.355400 0.355400 0.355400 0.355400 0.355400 0.355400 0.355400 0.355400 0.355400 0.355400 0.355400 0.355400 0.355400 0.355400 0.355400 0.355400 0.355400 0.355400 0.355400 0.355400 0.355400 0.355400 0.355400 0.355400 0.355400 0.355400 0.355400 0.355400 0.35540000000000000000000000000000000000	0.000000 0.000000 0.000000 0.000000 0.000000													
MYCO NIDUSTRIES, NIC OLVER, WILLIAM B, TRUST PANHANDLE ROYALTY COMPANY SCHUMANI, ADOLPH P. SHARRO OIL I, MITTE COMPANY	HOOGE, JOSEPH J., III HOOGE, SAAFORD J., III KANASAN, DR. ISAAC A. KELLER, BETSY H. MARSHALL & WINSTON, INC.	DEALEN COLL, SALLY ROOGERS DETEMPLE, MELANIE COLL ESTATE OF LILLIE M. VATES GENORON, J. W. GENORON, J. W. GENORON, J. W.	And Coll Constants And Coll Coll Your E And Coll Coll Your E And Coll Coll WAX M. II And Coll Coll WAX M. II	19 JASS MARO PETROLEUM CORPORATION 19 JASS MARONI BROTHERS HARRIMAN TRUST 19 JANN BROTHERS HARRIMAN TRUST 19 JANN, FRANCES B. 19 JANN, ROJERT B. 20 JUL CHARLES H.										VAN VRANKEN, FREDERICK, JR. VATES DRILLING COMPARY VATES PETROLEUM CORPORATION VATES, JOHN A.	CULVER, WILLIAM B. TRUST PARHANDLE ROYAL TY COMPANY SCHUMAN, ADOLPH P. SHARBRO OIL LIMITED COMPANY SHARBRO OIL LIMITED COMPANY SHARBRO OIL LIMITED COMPANY TRUST Q UMYO PEGGY A. YATES	
4.583333 0.004130 0.004130 0.004129	0.0000899 0.0000899 0.004189 0.004189 0.004189 0.004085 0.004085 0.004085 0.0102205	0.48756 0.016755 0.002085 1.527778 0.008194 0.004129	0.527343 1.171875 0.7081871 0.7081875 0.708125	3.819445 OPERATING 0.004129 (AGREEMENT 0.004129 SECTION 20: S/2 0.004129 401-202-A 4-16-1875 0.004755 1.171875	-									6.59722 6.63722 96.015313 1.649306	8.375000 8.375000 0.004129 0.010425 0.01023 1.848305	

						222 40.00 TOWNSHIP 19 SOUTH, FRANGE 25 EAST, NMPM SECTION 20: SW/4SW/4									# ACRES OF LANDS
0.833334 BORNE POWED FROGER HANKS	0.833333 JAURANA ROSS / ENDERER HANKS NIN-4409-497-G FEE-9480P					5.635333 CARLE: ROSS / ROBER HAANS FRE-MBP	5.000000 FLAS REDFERNOS (COMPANY / MUNRO NAM 4897-T FEE-MBP			0.833333 C. R. MIXON, ETHEF SHOGER HANKS NA-453-467-K FEE-4889	0,833333 MAYRABE FEARD NODGER HANKS NAMARBANGTJ FEE-JEBP			0.833333 AL TOBUROSS / ROBER HAINKS INAL 4029-497-6 Fee Jacop	EXPERIMITION DATE
+						ABD PE INCLEMA CONFORMITA SHARBRO OLLIMATED COMPANY TRUST OLUWIO PEGGY A VATES ESTATE OF LILLE M. VATES VATES DRILLING COMPANY VATES, JOHNA		ABO PE INCLEMA CORPORTION SHARBRO OL LUMITED COMPANY TRUST Q UWYD PEGGY A YATES ESTATE OF LULLE M. YATES YATES DRULUNG COMPANY YATES, JOHN A.	ABO PETROLEMA CORPORATION SHARBRO OLL HANTED COMPANY TRUST O LIVINO PEGGY A. YATES ESTATE OL LILLE M. YATES YATES DOLLING COMPANY YATES, JOHNA	ABO RETROLEMA CORPORATION SHARBRO QUE UNMED COMPANY TRUST QUIVNO PEGGY A. YATES ESTATE OF LILLE M. YATES YATES OF LILLE M. YATES YATES JOHN A.		ABO PE INCLEMA COMPANY SHARBRO OL LIMITED COMPANY TRUST Q UMVO PEGGY A. YATES ESTATE OF LULLE M. YATES YATES DEVLUAG COMPANY YATES, JOHNA		YATES, JOHNA JBO PETROLEUM CORPORATION SHAVBRO OL LIMITED COMPANY TRUST OLIWIO PEGGY A YATES ESTATE OF LILLE M. YATES YATES DRILLING COMPANY YATES, JOHNA	
16.66666	16.666667 8.333333 16.666667 3.333334	8.33333 19.666667 23.33333 23.33333	WEDDERBURN PROP	14.000007 IRCUSS, UZE E. 16.000007 IRCUSS, RAUPH 8.333337 IRCUSS, ROUBERT 16.000008 IRCUSS, ROUMLID 33.333337 IRCUSS, WILLIAM 8.333334 SHEETS, ELIZABETH RUTH HIXON	POWELL, BON ROSS FAMILY ROSS, BERT A ROSS, GARY ROSS, J. T.			10.000000 10.000000 8.333333 10.000007 33.333334 8.333334 8.333334	16.666666 16.666667 8.33333 18.666667 33.333334 33.33334	16.6566666 16.6566867 8.333333 16.656667 13.533333 33.33333	16.060607 16.060607 18.033333 19.050607 13.333334	16.000000 16.000000 8.000007 8.000007 13.000007 13.000007	16,060607 16,060607 8,333333 19,0606087 13,333334	16.053533 16.066666 16.066667 16.33333 18.33333 19.333334 19.333334	AND PERCENTAGE
					Conception of the second										AND PERSENTAGENET AV
		VATES PETROLEUM CORPORATION	CUVER, WILLIAM B. TRUST SHARERO OIL LIMITED COMPANY SHARERO OIL LIMITED COMPANY RULLING CORPORATION TRUST O LIMITO PEGGY A VATES YATES DRILLING COMPANY	ETEMPLE, MELAWIE COLL ESE G. HOUCHN TESTAMENTARY ESTATE OF LILLE M. YATES KELLER, BETSY H. MARCIN MESTON, INC. MARCO INDUSTRIES, INC.	E SAN COLL POLL ON F A COLL JON F A COLL JON F A COLL JON F A COLL JON F A COLL MAX W II COLL MAX W II COLL MAX W II COLL MAX W II COLL SALLY RODGERS	Environmental and the induction componention for single based of the componential based bundly from Componential based bundly from Componential based bundly from Componential based bundly componential based bundly componential based bundly componential based bundly from Componential based based based bundly from Componential based based ba								SPACE EUILDING CORPORATION TRUST Q LUNO PEGGY A, VTTES VAN VRANKEN, FREDERICK, JR. VAN VRANKEN, FREDERICK, JR. VATES DRILLING COMPANY VATES PETROLEUM CORPORATION VATES AFTROLEUM CORPORATION VATES, JOHN A.	AND PERCENTAGE
		59.787090 1.910550	9.378000 1.527780 1.527780 1.910550 7.642150	0.016790 0.002070 1.527780 0.002070 3.126530 4.586530		3.821090 (DEEA/TING 0.004130) (AREEMENT 0.004130 (SECTION 20: SZ 0.004780) 401-202.A 4-16-1975 1.172370 0.527570								1.909723 0.004129 NN 59.755986 N. 1.909723	

				25	24				23		 						* A
<u></u>				40.00 TOWNSHIP 19 SOUTH, RANGE 25 EAST, NMPM SECTION 21: SW/4NE/4	40.00 TOWNSHIP 19 SOUTH, RANGE 25 EAST, NMPM SECTION 21: SEANE4				40.00 TOWNSHIP 19 SOUTH, RANGE 25 EAST, NMPM SECTION 21: NE/4NE/4	na t _a n	<u>2</u>	<u></u>					ACRES OF LANDS
0,6333360055, X100 / ROGER HANKS 984-403-499-6 9FEE - HBP		1,66666717HLDT, LENA W., ETAL 900-403-402-C TEE - HEP	5.85339 CARE - RADO / RADER MANNS FEE - HBP		20.000000 JAARY ELANE CRIBBS 20.000000 JAARY ELANE CRIBBS	2.50000 WHILIAN E.FARHA TRUST 7.500000 PAALPH NOC JR 7.500000 SARA C. GARRETSON	FEE - HBP	2.50000977 18. RODINE 3494-403-1872	15,000000000000000000000000000000000000	5.000000 FLAG REDFERN OIL COMPANY / MUNHO 944-497-T FFEE - HBP	928	3.750006CDLL PREDUCTION, INC. / ROGER HANNS PREE - HBP		0.8333350001741 LE HEARD / KOUSEK PANKS FEE - HBP	495		EXPRIATION DATE
ABO PETROLELMI CORPORATION SHARARO OIL LIMITED COMPANY TRUST Q LIMIO PEGGY A. YATES ESTATE OF LILLIE M. YATES YATES DRILLING COMPANY YATES, JOHN A.	SHARBOOL LIMITED COMPARY TRUST O LIMIO PEGGY A VATES ESTATE OF LILLE M. YATES YATES ORALING COMPARY YATES, JOHN A	YATES PETROLEUM CORPORATION	SHARBOOL LIAM CONCONNANT SHARBOOL LIAM CONCONNANT TRUST Q LUWO PEGGY A YATES ESTATE OF LULUE M. YATES YATES OBULING COMPANY YATES, JOHNA	SACRAMENTO PARINERS UMITED SHARBRO OKL UMITED COMPANY ESTATE OF LILLE M. VATES	NEARBURG EXPLORATION COMPANY NEARBURG EXPLORATION COMPANY	NEARBURG EXPLORATION COMPANY NEARBURG EXPLORATION COMPANY NEARBURG EXPLORATION COMPANY	YATES DRILLING COMPANY YATES PETROLEUM CORPORATION NEARBURG EXPLORATION COMPANY	ABO PETROLEUM CORPORATION MYCO INDUSTRIES, INC.	ABU PE INCLEUM CONFORATION MYCO INDUSTRIES, INC. YATES DRILLING COMPANY YATES PETROLEUM CORPORATION		ABO PETROLEUN CORPORATION SHARBROOL LUNTED COMPANY TRUST QUWYO PEGGY A. YATES ESTATE OF LULLE M. YATES YATES SHALING COMPANY YATES, JOHN A.			YAND FE INCLEMIN CONFORMY SHARBRO OIL LIMITED COMPANY TRUST Q UWY/D PEGGY A. YATES ESTATE OF LUNC M. YATES YATES ORLUNG COMPANY YATES, JOHN A.	ABO PETROLEAM CORPORATION SHARBAO OL LIMITED COMPANY TRUST Q LIMIO PEGGY A YATES ESTATE OF LIMIC PARAMANY YATES BRILLING COMPANY YATES, JOHN A	SHARBRO OL, LIMITED COMPANY TRUST Q UM/O PEGGY A, YATES ESTATE OF LILLIE M, YATES YATES DRILLING COMPANY YATES, JOHN A.	AND PERCENTAGE
16.66660 SHEETS, ELIZABETH RUTH NIXON 16.666667 WEDDERBURN PROPERTIES, LLC 8.333333 16.66667 33.33333		100.000000 ROSS FAMILY LIVING TRUST ROSS, BERT A & OLETA F. ROSS, GARY	HICKAM MATLOC NEARBU PANHAN POWELL	SO 000000 BP AMERICA PRODUCTION COMPANY 25.000000 DEVON ENERGY PRODUCTION CO., LP 25.000000 DECOD EARTH MINERALS, LLC	100.000000	100.000000 100.000000	20.000000 40.000000 100.000000	GARRET	10.000000 FARHA, MARY LESLIE 70.000000 FARHA, MARY LESLIE 70.000000 FARHA, W. E. III		16,666666 16,666666 13,33333 16,666667 13,333333 13,333334 13,333334	10.0000000 19.666667 19.666667 19.666667 19.3333333 19.666667 19.3333333	19.5666666 19.6666667 8.333333 19.6666677 33.333333	10.000000 10.666667 13.333333 13.333334 14.666667	16,666666 16,666667 13,33333 10,866667 33,333333 8,333333	6,566667) 8,333333 16,666667) 33,333333 8,333333	AND PERCENTAGE
0.19520		0.40140 TOM BEOMAN INC. 1440 (1.28040) 14 0.229800 14 0.229800 14 1.29980 14 1.299800 14 1.299800 14 1.299800 14 1.299800 14 1.299800 14 1.2998	0.200400 ESSLAV JANES L. S. T. VAN 1.074220 FREEMA COLESSIE COMMERS 7.0781240 [RECOMBLE CALESSIE COMMERS 7.071250 [RECOMBLE CALESSIE COMMERS 7.071250 [RECOMBLE CALESSIE COMMERS 7.071250 [RECOMPLEX THE FLORE 7.071250] [COLETIN STIEFIER]	17187500 GAMPERS (CULTEREN) GASANE		1.562520	7.0312460 7.031250 3.515640 33 42 7 7 7 10 7 10 7 10 7 10 7 10 7 10 7 10		0.1562501 14								AND PERCENTAGE AND A MARKED AND A
			SACRAMENTO PATTNERS LIMITED SACRAMENTO PATTNERS LIMITED SUPPORT SHARBED OIL LIMITED COMPANY VATES DRILLING COMPANY VATES PETROLEUM CORPORATION	ABO PETROLEUN CORPORATION ASSOCIESTATE OF LILLIE M. YATES	ESTATE OF LILLE W. VATES ESTATE OF LILLE W. VATES MAYCO INDUSTRIES, INC. NEARBURG EXPLORATION COMPANY SHARBRO OIL LIMITED COMPANY TOM BROWN, INC. YATES DECIMING COMPANY YATES PETROLEUM COMPORATION		YATES DRILLING COMPANY YATES DRILLING COMPANY YATES PETROLEUM CORPORATION	SACRAMENTO PARTNERS LIMITED SHARBRO OIL LIMITED COMPANY	ABU PEIRKULEUM COMPONATION BADO ESTATE OF LILLIE M. YATES MYCO INDUSTRIES, INC. NEARBURG EXPLORATION COMPANY								AND PERCENTAGE
			43.95/20150 SECTION 21: NE/4 0.2604(19.001-202-X 8-23-1994 0.190210 2.197500 48.822911	2:187500 OPERATING 0.130210 AGREEMENT 2:187500 ALTO AOL COM #1	2 187500 (OPERATING 0 130210) AGREEMENT 2 187500 (ALTO ACL COM #1 30.73976) SECTION 21: NE4 0 230419 (01-202.X 8-23-1994 0.130210) 0.130210 0.130210 15.360000 2.187500 48.822011		15.360000 2.187500 46.822911	0.260419 401-202-X 8-23-1884 0.130210	2 187500 OPERATING 0 1902 10 AGREEMENT 2 187500 ALTO AOL COM #1 30 783750 SECTION 31 NEW								

																											26																	_	# >
	,		•															<u>.</u>								SECTION 21: E/2NW/4	80.00 TOWNSHIP 19 SOUTH, RANGE 25 EAST, NMPM																		ACRES OF LANDS
5.000000000000000000000000000000000000	5.000000 DEERR-MOCHE CORPORATION	3454 -403-17 17 7EE - H8P	30.000000 PANHANDLE ROWALTY COMPANY	5.0000003MARDRRISCON, BODWINIE 340A-403-1813-A			1.6666673 ARD, WRYTLE / ROGER HANKS		FEE - HBP	1.666666 SAUCKAM, JEWEL / ROGER HANKS		REE - HBP	1.000000 PUWVELL, BURARE / ROGER HAVAS			THE - HBP	1.666667 MOISS, ALNOW / ROGER HANKS		FEE - HBP	1.6666673602SS, JOEEE / MODGER HANKS		3.333333 HUDT, LENAW, ETAL			-	11.666657 CARL E. FOSS / ROGER HANKS	1.600007 FL 6K. MIX.031, JK. E 17	2 500000 MERR-MCCHE CORP	5.000000 JUDI ANTICARCHAR LD COMPANY		and so that the	15 00000009984HANDE ROYALTY COMPANY	1.2500007000RRISON, BONOVIC 3800-403-1893-A	1		TETE - HBP	0.0333333005ARD, MESTILE / ROGER HANKS		FREE - HBP	0.853333888CXAM, ###PEL / ROGER HANRS			文明朝 - 403-450年 第121日 - HBP	0 ACCCCCCCCCCCCCCCCCCCCCCCCCCCCCCCCCCCC	EXPRIATIONDATE
				MBERS				YAT							YAT				EST					EST									BERS		EST			YAT				EST YAT			
NEARBURG EXPLORATION COMPANY MAX 17. COLL 11 JAMES 11. COLL	ES PETROLEUM CORPORATION	MYCO INDUSTRIES, INC. YATES DIRELING COMPANY YATES PETROLEUM CORPORATION	PETHOLEUM CORPORATION	ES PETROLEUM CORPORATION	YATES DRALLING COMPANY YATES, JOHN A.	SHARBROD OIL LIMITED COMPANY TRUST QUIVINO PEGGY A. YATES ESTATE OF LILLIE M. YATES	ABO PETROLEUM CORPORATION	YATES DRELING COMPANY	ST QUINNO PEGGY A. YATES	ABO PETROLEUM CORPORATION SHARBRO OIL LIMITED COMPANY	ES DRELLING COMPANY ES, JOHN A.	st Quawio Peggy A. Yates Ate of Lillie M. Vates	RERO OIL LIMITED COMPANY		es dealling company	TRUST QUINNO PEGGY A. YATES	PETROLEUM CORPORATION	ES CORPLLING COMPANY ES, JOHN A.	ST QUUWIO PEGGY A. YATES Ate of Lille M. Vates	ABO PETROLEUM CORPORATION SHARERO OIL LIMITED COMPANY		ES PETROLEUM CORPORATION	ES UPALLING COMPANY ES, JOHN A.	ATE OF LILLIE M. VATES	SHARBRO OIL LIMITED COMPANY TRUST OUNWO PEGEY A. YATES	PETROLEUM CORPORATION	SHORNER TO FAR INCRASS CHARLES	RBUING EXPLORATION COMPANY	RBUING EXPLORATION COMPANY RBUING EXPLORATION COMPANY	ES PETROLEUM CORPORATION	MYCO MUNUSTRIES, BAC. YATES DARE LING COMPANY	PETROLEUM CORPORATION	ES PETROLEUN GURPORATION	ES, JOHNA	ATE OF LILLIE M. VATES	rero oil limited company St Quimio Peogy A. Yates	PETROLEUM CORPORATION	ES DRULLING COMPANY	ATE OF LILLIE M. VATES	SHARBRO OIL LIMITED COMPANY	ES, JOHN A.	ATE OF LILLIE M. VATES	SHARBRO OIL LIMITED COMPANY TRUST QUIMIO PEGGY A. YATES	PETROLEUM CORPORATION	
100,000000		10.000000	10,000000		83 333334 6 333333	10,0666067	0.343333	33.333334	8.3333333	16.0000057	8333334	8.333333 16.666667	16.666667	8.333333	10,00000/ 33,333334	10.000007 WELVLEKBURN PROPERTIES, LLC	SHEETS, EI	33 333334 ROSS, RONALD 8 333333 ROSS, WILLIAM	8.333333 ROSS, RALPH 16.666667 ROSS, ROBERT	16.6666667 ROSS, J. T.	ROSS, GARY	ï≦	POWELL, B	NEARBURG EXPLORATION COMPAN	MARSHALL &	18, 666666 HICKAM, JEWEL T	25.000000 GOOD EARTH MINERALS, LLC	DEVIDAL ENED	100.000000	70.000000	10.000000	10.000000		8 333333	16.666667	16.666667	16.666666	8.333334 8.333333	16.666667	10.000000	8.333333	16.666667	16.866667 8.333333	16.6666666	
																meat 0	0.195300	0.236940	0.236980	0.260420	0.236980	0.401040 PROBATOR W	0.260420 256 UBA RESOL			0.260420 DAWSON NEVA	0.537100 (11118-195, 10)																		
																						CONTRACTOR OF A				CHANNERS																			
													YATES PETROLEUM CORPORATION	SPIRAL, INC.	SHARBRO OIL LIMITED COMPANY	PITCH ENERGY CORPORATION	MYCO INDUSTRIES, INC.	LODEWICK, JOHN W.	ESTATE OF UILLIE M. YATES	DETEMPLE, MELANIE COLL	COLL, RICHARD KEITH	COLL MAX W. III	200 COLL, KENNETH JAMES	COLL, JON F. II	COLL, CLARKE C.	SHI COLL, CHARLES H.	BLANTON, KIMBERLY STEWART																		
								-					7.500000	6.250000	6.770833	5.468750 0.781250	7.500000	2.083333	0.260416	0.625000	0.280417 0.280416	0.022344	0.250416	0.37 1979	0.703125 403-497-U2 4-14-1983	1 1.562500 HOOPER AMP #2 0.260417 SECTION 21: NW/4	0.280417 AGREEMENT														<u>.</u>				

		29 12		28 40.00		27 40.00	\neg	TR TR # AC
	SECTION 21: NWI4SWI4 EZSWI4	120.00 TOWNSHIP 19 SOUTH, RANGE 25 EAST, NMPM	SECTION 21: SW/ANW/A	DO TOWNSHIP 19 SOUTH, RANGE 25 EAST, NMPM		00 TOWINSHIP 19 SOUTH, RANGE 25 EAST, NMPM SECTION 21: NW/4NW/4		TRACT DESCRIPTION ACRES OF LANDS
2.50000 POWELL SCHWIE / ROGER HANKS 2.500000 POWELL SCHWIE / ROGER HANKS NN-403-SF44 FEE - HEP	17.500000 5.000000 2.500000	2.500000 NIXON, C. &, JIR. ETAL NM-103-205	FEE - HBP 5.00000 JOHNSON & P IN & BARBARA TRUST NM.404 125A FEE - HBP 10.000000 INATE NUMERALS 1.000007 INALEASED MINIERALS 3.333533 INALEASED MINIERALS 3.333533 INALEASED MINIERALS 1.000007 INALEASED MINIERALS 1.000007 INALEASED MINIERALS	5.000000 COOPER, WARRICIA JOHNSON		40.000000 MAARY LEE JUNKES NNA-403-1585 FEE - HBP	2.500000 UNILEASEDGATINERALS	ACRES SERIAL NORMER AND EXPRIATIONEDATE
SHARBRO OIL LIMITE CONPANY TRUST QUEVIN PEGGY A. YATES ESTATE OF LILLE M. YATES YATES DRILLING COMPANY YATES, JOHNA ABO PETROLEUM CORPORATION SHARBRO OIL LIMITED COMPANY TRUST QUEVINO PEGGYA A YATES ESTATE OF LILLE M. YATES YATES DRILLING COMPANY	ESTATE OF LILLE M. YATES BGO PEROS EIN CORPORATION SHARBRO OL LIMITED COMPANY TRUST Q LIMO PEGGY A YATES STATE OF LILLE M. YATES YATES DELLING COMPANY YATES DELLING COMPANY YATES PETROLEUM CORPORATION SHARBRO OL LIMITED COMPANY TRUST Q UNIO PEGGY A YATES ESTATE OF LILLE M. YATES YATES DENLING COMPANY YATES DENLING COMPANY YATES DENLING COMPANY	SACRAMENTO PARTNERS LIMITED SHARBRO OIL LIMITED COMPANY	YATES DRALING COMPANY YATES DRALING COMPANY MODELING COMPANY YATES DRALING COMPANY YATES BERNELING COMPANY YATES FROLEING COMPANY YATES FROLENC COMPANY YATES FROLENC COMPANY UNITS BLODEWICK LONG B. LODEWICK LONE B. LODEWICK LODEWICK ENERGY, INC.	ABO PETROLEUM CORPORATION MYCO INDUSTRIES, INC.	YATES PETROLEUM CORPORATION	ABO PETROLEUM CORPORATION MYCO INDUSTRIES, INC. YATES DRILLING COMPANY	JON F. COLL	LESSEE OF RECORD
16.666667 16.666667 16.666667 16.666667 16.666667 16.666667 16.666667 16.666667 16.666667 16.666667 16.666667 16.666667 16.666667 16.666667 16.666667 16.666667 16.666667 16.666667 16.666667 16.666667 16.666667 16.666667 16.666667 16.666667 16.666667 16.66667 16.66667 16.66667 16.66667 16.66667 16.66667 16.66667 16.66667 16.66667 16.66667 16.66667 16.66667 16.66667 16.66667 16.66667 16.66667 16.66667 16.66667 16.66667 16.66667 16.66667 16.66667 16.66667 16.66667 16.66667 16.66667 16.66667 16.66667 16.66667 16.66667 16.66667 16.66667 16.66667 16.66667 16.66667 16.66667 16.66667 16.66667 16.66667 16.66667 16.66667 16.66667 16.66667 16.66667 16.66667 16.66667 16.66667 16.66667 16.66667 16.66667 16.66667 16.66667 16.66667 16.66667 16.6667 16.6667 16.66667 16.6667 16.6667 16.6667 16.6667 16.6667 16.6667 16.6667 16.6667 16.6667 16.6667 16.6667 16.6667 16.6667 16.6667 16.6667 16.6667 16.6667 16.6667 16.6667 16.6667 16.6667 16.6667 16.6667 16.6667 16.6667 16.6667 16.6667 16.6667 16.6667 16.6677 16.6667 16.6677 16.6677 16.6677 16.6677 16.6677 16.6677 16.6677 16.6677 16.6677 16.6677 16.6677 16.6677 16.6677 16.6677 16.6677 16.6677 16.6677 16.6677 16.6677 16.6677 16.6677 16.6677 16.6677 16.6677 16.6677 16.6677 16.6677 16.6677 16.6677 16.6677 16.6777 16.6777 16.6777 16.6777 16.6777 16.6777 16.6777 16.6777 16.6777 16.67777 16.67777 16.67777 16.677777 16.677777777777777777777777777777777777	25.00000 HEARD, MYRTLE 16.00000 HEARD, MYRTLE 20.00000 HEARD, MYRTLE 20.00000 HEARD, MYRTLE 20.00000 HEARD, MYRTLE COMPANY 20.33333 MATLOCK MINEPALS LIMITED COMPANY 20.33333 MATLOCK MINEPALS LIMITED COMPANY 20.33334 PANABURG ENCYALT COMPANY 20.33344 PANABURG ENCYALT COMPANY 20.	GOOD EA	10.000000 PAC LIAMTED PACTINERSHIP 10.000000 SPIPAL, INC. 10.000000 10.000000 10.000000 10.000000 10.000000 10.000000 10.000000 10.000000 10.000000 10.000000 10.000000 10.000000	10.000000 HOOPER, ROBERT G. 10.000000 JOHNSON, S. P. III & BARBARA J.	40.00000 GSCHERTZ, MORRIS E.	20.000000 HINKLE, MADISON M. 20.000000 HINKLE, ROLLA R. III 20.000000 NUEVO SEIS, LIMITED	100 000000	BASIC ROYALTY AND PERCENTAGE
		1.1771000 CHANBERS NOULE DEE KING ESTABLIG		0.250000 NONE 2010 110 100 100 100 100 100 100 100 10		1875000 MONES 1875000 1		OVERRIDING ROYALTY: T
HODGE, JOSEPH R. HODGE, SANFORD J., III HOLTHOOK, LTHO HOLTHOOK, LTHO KAWASAN, DR. ISAAC A. KUMASAN, DR. ISAAC	BROWN BROTHERS HARRINAN TRUST BALLER COLL CHARLES H COLL CHARLES H COLL CHARLES H COLL AND F. COLL JON F. COLL SALLY ROOGEN COLL SALLY ROOMEN COLL SAL	U 2047 ABO PETROLEUM CORPORATION	COLL CHARLESH COLL CHARLESH COLL CHRECH AMES COLL CHRECH AMES COLL CULVER ENCL COLL WAYN II COLL MAYN II COLL	ABO PETROLEUM CORPORATION	COLL, CHRISTOPHER DALE COLL, CLANE C. COLL, BIOL J. COLL, BIOL J. COLL, BIOL J. COLL, MAX W. II COLL, MAX W. II COLL, MAX W. II COLL, MICHAE DE L. COLL, SULY, ROGERS DE TEMPLE, MELANIE COLL ESTATE OF LILLE M. VATES HOLTNOCK, LITD LODEWICK, JOHN W. MICO INDUSTRIES, INC. NEARBURG EXPLORATION COMPANY PTICH ENERGY CORPORATION SACRAMENTO PARTNERS, LIMITED SALRBRO OL, LIMTED COMPANY YATES DRILING COMPANY YATES DRILING COMPANTON	ABO PETROLEUM CORPORATION BLANTON, KIMBERLY STEWART COLL, CHARLES H.		WORKING INTEREST
0.0165220 0.0026520 1.0416620 0.0165220 0.0165220 0.0165220 1.041670 1.041670 1.041670 1.041670 1.041670 1.041670 1.041670 1.041670 1.041670 1.041670		3.125000 OPERATING 0.0185201 AGREEMENT	1.562301 (PARCENENT 1.562301 (PARCENENT 1.562301 (PARCENENT) 0.703125 (403-497-U2 4.14-1993 0.703125 0.371979 0.20417 0.220417 0.220417 0.220417 0.220417 0.220417 0.220417 0.220417 0.220417 0.22244 0.220417 0.22244 0.22244 0.220417 0.22343 1.500000 0.718250 0.710833 1.500000 0.718250 0.710833 0.260416 0.250000	7.500000 OPERATING 0.260417 AGREENENT	0.280471 SECTION 21.11,NV/4 0.703125 402-497-U2 4-14-1993 0.703125 402-497-U2 4-14-1993 0.260416 0.260406 0.222344 0.260406 0.222344 0.260406 0.222344 0.260406 0.222344 0.260406 2.260333 2.068333 2.068333 2.068333 2.068333 2.068333 2.068333 2.068333 2.068333 2.068333 2.068333 2.068333 2.068333 2.068333 2.068333 2.068333 2.068333 2.068333 2.068333 2.068333 2.068346 5.460750 5.460750 5.460750 5.460750 5.460750 5.460750 5.460750 5.460750 5.460750 5.460750 5.460750 5.460750 5.460750 5.460750 5.460750 5.460750 5.460750 5.460750 5.460750 5.460750 5.460750 5.460750 5.460750 5.460750 5.460750 5.460750 5.460750 5.460750 5.460750 5.460750 5.460750 5.460750 5.460750 5.460750 5.460750 5.460750 5.460750 5.460750 5.460750 5.460750 5.460750 5.460750 5.460750 5.460750 5.460750 5.460750 5.460750 5.460750 5.460750 5.460750 5.460750 5.460750 5.460750 5.460750 5.460750 5.460750 5.460750 5.460750 5.460750 5.460750 5.460750 5.460750 5.460750 5.460750 5.460750 5.460750 5.460750 5.460750 5.460750 5.460750 5.460750 5.460750 5.460750 5.460750 5.460750 5.460750 5.460750 5.460750 5.460750 5.460750 5.460750 5.460750 5.460750 5.460750 5.460750 5.460750 5.460750 5.460750 5.460750 5.460750 5.460750 5.460750 5.460750 5.460750 5.460750 5.460750 5.460750 5.460750 5.460750 5.460750 5.460750 5.460750 5.460750 5.460750 5.460750 5.460750 5.460750 5.460750 5.460750 5.460750 5.460750 5.460750 5.460750 5.460750 5.460750 5.460750 5.460750 5.460750 5.460750 5.460750 5.460750 5.460750 5.460750 5.460750 5.460750 5.460750 5.460750 5.460750 5.460750 5.460750 5.460750 5.460750 5.460750 5.460750 5.460750 5.460750 5.460750 5.460750 5.460750 5.460750 5.460750 5.460750 5.460750 5.460750 5.460750 5.460750 5.460750 5.460750 5.460750 5.460750 5.460750 5.460750 5.460750 5.460750 5.460750 5.460750 5.460750 5.460750 5.460750 5.460750 5.460750 5.460750 5.460750 5.460750 5.460750 5.460750 5.460750 5.460750 5.460750 5.460750 5.460750 5.460750 5.460750 5.460750 5.460750 5.460750 5.460750 5.460750 5.460750 5.460750 5.460750 5.460750 5.460750 5.460750 5.460750000000000000000	7.500000 OPERATING 0.260417 AGREEMENT 1.562500 HOODER AMP #2		REFERENCE

	8 20 8	TR TRACT # ACRES
TOWNSHIP 19 SOUTH, RANGE 25 EAST, NMPM SECTION 21: SZSWASW/4		T DESCRIPTION S OF LANDS
8.33334 WIGEBAS, ANDREA C. NINERALS INNERALS NINETALE LORENE / COODUNA FEE - HEP	2.500000 HICKAR, EMBEL/ ROCER HANKS FEE. Hap 7.500000 MC/RISCI, IMPAILE / ROCER HANKS NM.403-48/3 FEE. Hap 7.500000 MC/RISCI, IMPAIL 9.750000 MC/RISCI, IMPAIL 9.7500000 MC/RISCI, IMPAIL 9.750000 MC/RISCI, IMPAIL 9.7500000 MC/RISCI, IMPAIL 9.7500000 MC/RISCI, IMPAIL 9.75000000 M	ACRES SERIAL HADRESSER AND EXPRIATION SPATE
VATES PETROLEUM CORPORATION MYCO INDUSTRIES, INC. VATES DRILLING COMPANY YATES PETROLEUM CORPORATION	YATES, JOHNA MAD FE TROLEUM CORPORATION SHARBRO ON LIMITED COMPANY TRUST OLIVINO REGGYA, YATES STATES DELLING COMPANY YATES, JOHNA SARBRO ON LIMITED COMPANY TRUST OLIVINO REGGYA, YATES STATES DELLING COMPANY YATES, JOHNA MOD FE TROLEUM CORPORATION YATES, DELLING COMPANY YATES, DELLING COMPANY YATES DELLING COMPANY YATES DELLING COMPANY YATES DELLING COMPANY YATES DELLING COMPORATION YATES DELLING COMPANY YATES DELLING COMPORATION YATES DELLING COMPORATION YATES DELLING COMPORATION YATES DELLING COMPORATION YATES DELLING COMPANY YATES DELLING COMPORATION YATES DELLING COMPORATION Y	LESSEE OF RECORD AND PERCENTAGE
22.000000 25.000000 25.000000 25.000000 25.000000 25.000000	16.0000000 100.0000000 100.0000000 100.0000000 100.0000000 100.0000000 100.0000000 100.0000000 100.0000000 100.0000000 100.0000000 100.0000000 100.0000000 100.0000000 100.0000000 100.0000000 100.0000000 100.0000000 100.0000000 100.0000000 100.0000000 100.0000000 100.0000000 100.0000000 100.0000000 100.0000000 100.0000000 100.0000000 100.0000000 100.0000000 100.0000000 100.0000000 100.0000000 100.0000000 100.0000000 100.0000000 100.0000000 100.0000000 100.0000000 100.0000000 100.0000000 100.0000000 100.00000000	BASIC ROYALTY AND PERCENTAGE
		AND PERCENTACE
AUGUAU (ABO PERROLEUM CORPORATION 1900) BELLO, ERNE 1910) BROWN BROTHERS HARRIMAN TRUST 1910) BROWN BROTHERS HARRIMAN TRUST 1910) COLL, CHARLES H. COLL, MAX W. II COLL, MAX W. II COLL MAX	OUVER, WILLIAM & TRUST SCHUMAN, ACOLEM, CORPORATION SCHUMAN, ACOLEM, CORPORATION SWRERO OLL LIMPE D. COMPANY VATURA MICH, FREDERICK, JR. VATURA MICH, FRANCES, B. COLL, CHARLES, H. COLL, CHARLES, H. COLL, CHARLES, H. COLL, CHARLES, H. COLL, CHARLES, H. COLL, CHARLES, H. COLL, MAY, W. II COLL, MAY, W. II COLL, MAY, W. II COLL, MAY, W. II COLL, CHARLES, H. COLL, CHARLES, H. COLL, CHARLES, H. COLL, MAY, W. II COLL, SALLY ROOGERS INC. ELESCORCES INC. ELEBOROW, J. M. GEODROW, J. M. HOUCH, KILLING, COMPANY MICH, BEISY, H. LOGEWICK, JUNE, AND MICH, JANNING COMPANY, MAY, MARLES, CLINE MICO MUSTRIES, NIC: NEARENGY CORPORATION SAVARENG COL MATCH MICO MUSTRIES, NIC: NEARENG CORPORATION SAVARENG COLLINATION COMPANY MICH, BEISY, H. LOGEWICK, JUNE, FREDERICH, JR. MICO, MAY, MARLES, CLINE MICO, MICH, JAN, COLEN, TEST, MARLES, LIMITED SCHUMAN, ADOLPH, P. SAVARENG, OLL MATCH, COMPANY VATES BETIOLEUM COMPANY VATES BETIOLEUM COMPANY VATES DEVELOW, COMPOND, JR.	AND PERCENTAGE
3 125000 (OPERATING 0.016517 (HOOPER AMP #1 0.016517 (HOOPER AMP #1 0.016517 SECTION 21: SW14 2.343750 1.054687 1.054687 2.343750 0.033516 0.033516 0.033516 0.033516 0.033516 0.033516 0.033516 0.033516 0.033516 0.033516 0.033516 0.033516 0.033516	0.016520 0.016520 0.016520 0.016520 0.016520 0.016520 0.016520 0.016520 0.016520 0.016520 0.016520 0.016527 0.016517 0.016517 0.016517 0.016517 0.016517 0.016517 0.016517 0.016517 0.016517 0.016517 0.016517 0.016517 0.016517 0.016517 0.016517 0.016517 0.016517 0.016517 0.016517 0.016517 0.016517 0.016517 0.00259 0.0234750 0.016517 0.00259 0.0234750 0.016517 0.00259 0.016517 0.00259 0.016517 0.00259 0.016517 0.00259 0.016517 0.00259 0.016517 0.00259 0.016517 0.00259 0.016517 0.00259 0.016517 0.00259 0.016517 0.00259 0.016517 0.00259 0.016517 0.00259 0.016517 0.00259 0.016517 0.00259 0.016517 0.00259 0.016517 0.00259 0.016517 0.00259 0.016517 0.00259 0.016517 0.00259 0.016517 0.00259 0.016517 0.00259 0.016517 0.00259 0.016517 0.00259 0.016517 0.00259 0.016517 0.00259 0.016517 0.00259 0.016517 0.00259 0.016517 0.00259 0.016517 0.00259 0.016517 0.00259 0.016517 0.00259 0.016517 0.00259 0.016517 0.00259 0.016517 0.00259 0.016517 0.00259 0.016517 0.00259 0.016517 0.00259 0.016517 0.00259 0.016517 0.00259 0.016517 0.00259 0.016517 0.00259 0.016517 0.00259 0.016517 0.00259 0.016517 0.00259 0.016517 0.00259 0.016517 0.00259 0.016517 0.00259 0.016517 0.00259 0.016517 0.00259 0.016517 0.00259 0.016517 0.00259 0.016517 0.00259 0.016517 0.00259 0.016517 0.00259 0.016517 0.00259 0.016517 0.00259 0.016517 0.00259 0.016517 0.00259 0.016517 0.00259 0.016517 0.00259 0.016517 0.00259 0.016517 0.00259 0.016517 0.00259 0.016517 0.00259 0.016517 0.00259 0.016517 0.00259 0.016517 0.00259 0.016517 0.00259 0.016517 0.00259 0.016517 0.00259 0.016517 0.00259 0.016517 0.00259 0.016517 0.00259 0.016517 0.00259 0.016517 0.00259 0.016517 0.00259 0.016517 0.00259 0.016517 0.00259 0.016517 0.00259 0.016517 0.00259 0.016517 0.00259 0.016517 0.00259 0.016517 0.00259 0.016517 0.00259 0.016577 0.00259 0.016577 0.00259 0.016577 0.00259 0.0	REFERENCE

RANGE 25 EAST, NAPH SECTION 21: SWASEA		# ACRES OF LANDS
5.83333	JTR. 1.580000 NUXXX, C. R., A. ETAL. HAPA 11.580000 NUXXX, C. R., A. ETAL. 11.1000000 ROSS, CURL E. AND GER HANKS 1.1000000 ROSS, CURL E. AND GER HANKS 1.000000 ROSS, CURL E. AND GER HANKS 1.000000 ROSS, CURL E. AND GER HANKS 1.000000 ROSS, LORE E. AND GER HANKS NAL400-407-E REE - HBP FEE - HBP REE - HBP	
	Successful and the second seco	AND PERCENTAGE
25.00000 GOVO ENERGY PRODUCTION CO. LP 25.00000 GOVO EARTH NINERALS, LLC 16.00000 GOVO EARTH NINERALS, LLC 16.00000 HEARD, MYRTLE 15.000007 HEARD, MYRTLE 15.000007 NEREL 7. 10.000000 ROSS FANITY LY INNIG TRUST NO GOVOOR ROSS FANITY LY INNIG TRUST 16.000000 ROSS ANTY	Source By Allefic A PRODUCTION CC 5000000 BP Allefic A PRODUCTION CC 5000000 BP Allefic A PRODUCTION 6000000 BP Allefic A PRODUCTION 6000000 BP Allefic A PRODUCTION 60000000 BP Allefic A PRODUCTION CO	AND PERCENTAGE
1.P	3.1120000 1.5522000 1.5522000 1.5522000 1.5522000 1.5522001 1.5522001 1.5522001 1.5522001 1.5522001 1.5522001 1.5522001 1.5522001 1.5522001 1.5522001 1.5522001 1.5522001 1.5522001 1.5522001 1.5522001 1.5522001 1.5522001 1.5522001 1.5522001 1.5522001 1.5522001 1.5522001 1.5522001 1.5522001 1.5522001 1.5522001 1.5522001 1.5522001 1.5522001 1.5522001 1.5522001 1.5522001 1.5522001 1.5522001 1.5522001 1.5522001 1.5522001 1.5522001 1.5522001 1.5522001 1.5522001 1.5522001 1.5522001 1.5522001 1.5522001 1.5522001 1.5522001 1.5522001 1.5522001 1.5522001 1.5522001 1.5522001 1.5522001 1.5522001 1.5522001 1.5522001 1.5522001 1.5522001 1.5522001 1.5522001 1.5522001 1.5522001 1.5522001 1.5522001 1.5522001 1.5522001 1.5522001 1.5522001 1.5522001 1.5522001 1.5522001 1.5522001 1.5522001 1.5522001 1.5522001 1.5522001 1.5522001 1.5522001 1.5522001 1.5522001 1.5522001 1.5522001 1.5522001 1.5522001 1.5522001 1.5522001 1.5522001 1.5522001 1.5522001 1.5522001 1.5522001 1.5522001 1.5522001 1.5522001 1.5522000 1.5522000 1.55220000 1.55220000 1.55220000 1.552200000 1.55220000000000000000000000000000000000	
ELLER VILLE W WORE STEPHEN SOLT. ESTATE U JUST WOORE STEPHEN SOLT. WICOMPANY VIESS FICH ENERGY CORPORATION U JUST WARENO OIL LIMED COMPANY VIESS BRILLING COMPANY VIESS BRILLING COMPANY VIESS BRILLING COMPANY VIESS BRILLING COMPANY VIESS BRILLING COMPANY		AND PERCENTAGE
4.427080 0.520830 0.520830 0.520830 0.520830 3.437500 2.3437500 2.343750 0.396530 0.396530 3.437500 3.437500 3.437500	8 49 9 N N 4 9 9 9 9 4 4 9 1 4 9 9 4 4 9 1 4 9 9 4 4 9 1 4 9 1 4 9 1 4 9 1 4 9 1 4 9 1 4 9 1 4 9 1 4 9 1 4 9 1	0.002753 1.041690 0.016517 0.016517

		35 80.00		¥4 20.00		33 20.00									TR TRACT # ACRES
<u>'</u>		0 TOWNSHIP 19 SOUTH, RANGE 25 EAST, NMPM SECTION 28: E/2NE/4		D TOWNSHIP 19 SOUTH, RANGE 25 EAST, NMPM SECTION 21: EZSE/4SE/4) TOWNSHIP 19 SOUTH, RANGE 25 EAST, NMPM SECTION 21: W/2SE/4SE/4	· · · · · · · · · · · · · · · · · · ·	<u></u>				<u></u>			ST DESCRIPTION
40.000000 WILLIAM H MARTIN, ETAL FEE - HBP 20.000000 MARSHALL & WINSTON, INC.	10.000000 ROLLA ROBERTS HINKLE, TRUST NM-103-103 FEE - HBP	10.000000 CLARENCE E MININGE, ETUX INM-103-197 FEE - HBP	10.000000 MULVIHILL FLICE SELLMEYER	10.000000 SELLMEYER, JOHNA S., ETUX NM-403-1723 FEE-HBP	2.500000 (UNA EASED Hamer halts	17.142800 TONKIN, NAMCY P. ETAL NA-403-533 FEE- HBP 0.3377200 S & E COMPNAY	1.350000 MILANTIC ROFFEED COMPANY 2.500000 KEER-MCORE CORPORATION	15.00000 PANSHANDE ROBRAUTY COMPANY NM-400-1717 FEE - HBP	3.610000 MORRISON, BOURREEH.	0.833333 HEAMD, MRT11E /ARDOGER HAVINS NM-400-497-J FEE - NBP			0.833333 (FOSS, AL TOW) REDGER HANKS NAL-480-497-6 FEE - 480P		ACRES SERVIT NUMBER
ABO PETROLEUM CORPORATION MYCO INDUSTRIES, INC. YATES PETROLEUM CORPORATION ABO PETROLEUM CORPORATION MYCO INUSTRIES, NC. YATES DRILLING COMPANY YATES PETROLEUM CORPORATION YATES PETROLEUM CORPORATION	SACRAMENTO PARTNERS LIMITED SHARBRO OLL LIMITED COMPANY ESTATE OF LILLIE M. YATES YATES PETROLELIM CORPORATION	SACRAMENTO PARTNERS LIMITED SHARBRO OIL LIMITED COMPANY ESTATE OF LILLIE M. YATES YATES PETROLEUM CORPORATION	NEARBURG EXPLORATION COMPANY	ABO PETROLEUM CORPORATION MYCO INDUSTRIES, INC. YATES DRILLING COMPANY YATES DETEON END COMPATION	ESTATE OF STEPHEN SCOTT MOORE RICHARD LYONS MOORE MICHAEL HARRISON MOORE	VATES PETROLEUM CORPORATION	NEARBURG EXPLORATION COMPANY NEARBURG EXPLORATION COMPANY	ABO PETROLEUM CORPORATION MYCO INDUSTRIES, INC. YATES ORLING COMPANY YATES PETROLEUM CORPORATION	UNION PACIFIC RESOURCES COMPANY CROSS TIMBERS OIL COMPANY, LP	ABO PETROLEMA CORPORATION SHARBRO ON LIMATED COMPANY TRUST O LUMO PEGGY A YATES ESTATE OF LULE M. YATES VATES DRILLING COMPANY YATES, JOHNA	ABU PETROLEMA CONFORMATION SHARBROOD LIMATED COMPANY TRUST Q UNIO PEGGY A YATES ESTATE OF LULE M. YATES YATES DULING COMPANY YATES, JOHN A	ABU PETROLEMI CONFORMATION SHARBRO ON LIMITED COMPANY TRUST Q UNIO PEGGY A YATES ESTATE OF LILLE M. YATES YATES OFLILLE QMPANY YATES, JOHN A.	ABO PETROLEUM CORPORATION SHARBRO OL LIMITED COMPANY TRUST Q UMO PEGGY A YATES ESTATE OF LILUE M, YATES YATES, DOWN A.	SHARBRO OUL LIMITED COMPANY TRUST Q LIMIO PEGGY A YATES ESTATE OF LILLE M YATES YATES DRILLING COMPANY YATES, JOHN A	LESSEE OF RECORD AND PERCENTAGE
25 000000 JAJCSCH, LINDA S. 25 000000 JAJCSCH DONATION 25 000000 JAJCSH DONATION INC. 25 000000 MACHIDO'Y COMM. & ENERGY, INC. 25 000000 RCUNIDO'Y COMM. & ENERGY, INC. 25 000000 RCUNIDO'Y COMM. & ENERGY, INC. 25 000000 SARTORI, JENNA HINKLE 25 000000 SIGMAR, INC.	33 333334 HINKLE, JAMES LISLE 16 666667 HINKLE, KRISTEN 16 666666 JUDISON: DONALD H 33 333333 JUDISON, JUDITH E	33 333334 JARKLAND, INC. 16.666667 BOWEN, BETTIANNE H, LIVING 16.666666 HINKLE LUVING TRUST 33.333333 HINKLE, CHARLES E.	10000000	10.000000 MULVHIIL FILICE SELLMEYER 10.000000 SELLMEYER, JOHN SLADE 10.000000	33.330000 33.330000 33.330000	100.000001 CUTTER, NAKYY T, REVOCABLE LINLEY T, SOLARI REVOCABLE PODPECHAN, FRANK W, REVOCABLE			34,615385 85,384615		16.0606000 16.0606007 16.333333 16.333333 33.33333 8.333333 8.333333 16.333333 3.333333 3.333333 3.333333 3.333333	10,000000 16,666667 16,606667 16,606667 13,33333 18,33333 1,333334	16.666606 SHEETS, ELIZABETH RUTH NXXN 16.66667 WEDDERBURN PROPERTIES, LLC 18.353333 15.666667 23.333334	16.666687 ROSS, JOE E B.33333 ROSS, RAUPH 13.866667 ROSS, ROMERT 13.33334 ROSS, ROMALD B.333332 ROSS, WILLIAM	BASIC HOYALIY AND PERCENTAGE
2111100 0.2000 0.2000 0.1111000 0.1111000 0.1111000 0.1111000 0.1111000 0.1111000 0.1111000 0.1111000 0.1111000 0.111100 0.111100 0.111100 0.111100 0.111100 0.111100 0.111100 0.111100 0.111100 0.111100 0.111100 0.111100 0.111100 0.111100 0.111100 0.111100 0.111100 0.111100 0.111100 0.111100 0.111100 0.111100 0.111100 0.111100 0.111100 0.111100 0.111100 0.111100 0.111100 0.111100 0.111100 0.111100 0.111100 0.111100 0.111100 0.111100 0.111100 0.111100 0.111100 0.111100 0.111100 0.111100 0.111100 0.111100 0.111100 0.111100 0.111100 0.111100 0.111100 0.111100 0.111100 0.111100 0.111100 0.111100 0.111100 0.111100 0.111100 0.111100 0.111100 0.111100 0.111100 0.111100 0.111100 0.111100 0.111100 0.111100 0.111100 0.111100 0.111100 0.111100 0.111100 0.111100 0.111100 0.111100 0.111100 0.111100 0.111100 0.111100 0.111100 0.111100 0.111100 0.111100 0.111100 0.111100 0.111100 0.111100 0.111100 0.111100 0.111100 0.111100 0.111100 0.111100 0.111100 0.111100 0.111100 0.111100 0.111100 0.111100 0.111100 0.111100 0.111100 0.111100 0.111100 0.111100 0.111100 0.111100 0.111100 0.111100 0.111100 0.111100 0.111100 0.111100 0.111100 0.111100 0.111100 0.111100 0.111100 0.111100 0.111100 0.111100 0.111100 0.111100 0.111100 0.111100 0.111100 0.111100 0.111100 0.111100 0.111100 0.111100 0.111100 0.111100 0.111100 0.111100 0.111100 0.111100 0.111100 0.111100 0.111100 0.111100 0.111100 0.111100 0.111100 0.111100 0.111100 0.111100 0.111100 0.111100 0.111100 0.111100 0.111100 0.111100 0.111100 0.111100 0.111100 0.111100 0.111100 0.111100000000	155 155 155 155 155 155 155 155 155 155	2 2003300 IDE/ONE EXERCIS PRODUCTION CO: LEPIE 0.0778000 IN/CO: IND/S: URL: SUB- 0.0778000 IN/CO: IND/S: URL: SUB- 0.0778000 IN/CO: IND/S: URL: SUB- 0.146400 INF: SUB-0.0728		9.375000 KOVE									0.185312		AND PERIODINA ANALASIA AND PERIODINA ANALASIA
HOOGE SANFORD J., III HAAPENG CORPORATION MYCO INDUSTRIES, NC. VEARBURG EXPLORATION COMPANY OLVER, WILLIAM B., TRUST SANFANKENTO PATTIERS LIMITED SANFANKENTO PATTIERS LIMITED SHARBRO OL LIMITED COMPANY SPIRAL, INC. UNIT PETROLEUM COMPANY YAN VRANKEN, FREDERICK, JR. YATES DRILLING COMPANY	BUNN, FRANCES B. DEVON ENERGY PRODUCTION CO., LP SESTATE OF LILLE M. YATES HARVEY E. YATES COMPANY	UISISSA AAO PETROLEUM CORPORATION RADIATA BELLO, ERVIE UNITATA DELLO, ERVIE UNITATA DE AMERICA PRODUCTION COMPANY BROWN BROTHERS HARRIMAN TRUST		ABO PETROLEUM CORPORATION E. G. L RESOURCES, INC. ESTATE OF LILLE M. YATES MOTORE MICHAEL HARRISON	MOORE, RICHARD L MOORE, STEPHEN SCOTT, ESTATE MYCO INDUSTRES, INC. NEARBURG EXPLORATION COMPANY PTICH EMERGY CORPORATION SACRAMENTO PARTNERS LIMITED SHARRO OIL, LIMITED COMPANY VIATES DRILLING COMPANY VIATES PETROLEUM CORPORATION	E. G. L. RESOURCES, INC. ESTATE OF LILLE M. YATES MOORE, MICHAEL HARRISON									AND PERCENTAGE
0.0014450 0.165960 15.220078 0.410695 0.410695 0.410695 0.410695 1.402610 7.402610 7.402610 7.402610 7.402611 7.402615 1.503055 6.371462 6.371462 6.371462 6.371462 6.371462 6.371462 6.371462 6.371462 6.371462 6.371462 6.371462 6.371462 6.371462 6.371462 6.371462 6.371462 6.371462 6.371462 6.371462 6.371462 6.371462 6.371462 6.371462 6.371462 6.371462 6.371462 6.371462 6.371462 6.371462 6.371462 6.371462 6.371462 6.371462 7.40261 7.40261 7.40261 7.40261 7.40261 7.40261 7.40261 7.40261 7.40261 7.40261 7.40261 7.40261 7.40261 7.40261 7.40261 7.40261 7.40261 7.40261 7.40261 7.40261 7.40261 7.40261 7.40261 7.40261 7.40261 7.40261 7.40261 7.40261 7.40261 7.40261 7.40261 7.40261 7.40261 7.40261 7.40261 7.40261 7.40261 7.40261 7.40261 7.40261 7.40261 7.40261 7.40261 7.40261 7.40261 7.40261 7.40261 7.40261 7.5026 7.4026 7.4026 7.5026 7.5026 7.5026 7.5026 7.5026 7.5026 7.5026 7.5026 7.5026 7.5026 7.5026 7.5026 7.5026 7.5026 7.5026 7.5026 7.5026 7.5026 7.5026 7.5026 7.5026 7.5026 7.5026 7.5026 7.5026 7.5026 7.5026 7.5026 7.5026 7.5026 7.5026 7.5026 7.5026 7.5026 7.5026 7.5026 7.5026 7.5026 7.5026 7.5026 7.5026 7.5026 7.5026 7.5026 7.5026 7.5026 7.5026 7.5026 7.5026 7.5026 7.5026 7.5026 7.5026 7.5026 7.5026 7.5026 7.5026 7.5026 7.5026 7.5026 7.5026 7.5026 7.5026 7.5026 7.5026 7.5026 7.5026 7.5026 7.5026 7.5026 7.5026 7.5026 7.5026 7.5026 7.5026 7.5026 7.5026 7.5026 7.5026 7.5026 7.5026 7.5026 7.5026 7.5026 7.5026 7.5026 7.5026 7.5026 7.5026 7.5026 7.5026 7.5026 7.5026 7.5026 7.5026 7.5026 7.5026 7.5026 7.5026 7.5026 7.5026 7.5026 7.5026 7.5026 7.5026 7.5026 7.5026 7.5026 7.5026 7.5026 7.5026 7.5026 7.5026 7.5026 7.5026 7.5026 7.5026 7.5026 7.5026 7.5026 7.5026 7.5026 7.5026 7.5026 7.5026 7.5026 7.5026 7.5026 7.5026 7.5026 7.5026 7.5026 7.5026 7.5026 7.5026 7.5026 7.5026 7.5026 7.5026 7.5026 7.5026 7.5026 7.5026 7.5026 7.5026 7.5026 7.5026 7.5026 7.5026 7.5026 7.5026 7.5026 7.5026 7.5026 7.5026 7.5026 7.5026 7.5026 7.5026 7.5026 7.5026 7.5026 7.5026 7.5026 7.5026 7.5026 7.5026 7.5026 7.5026 7.5026 7.5026 7.5026 7.5026 7.502	0.006610 403-497-Y 1-11-1978 0.175781 2.182472 1.040665	15.232076 OPERATING 0.000810 AGREEMENT 1.563055 ROSS IZ #1 0.000811 SECTION 28: N2	0.520000 0.520000 3.427500 2.3.437500 0.781250 0.390650 3.437500 3.437500 56065040	OPERATING AGREEMENT SECTION 21:		3.437500 (OPERATING 4.427080 ACREEMENT 0.390630 SECTION 21: SE/4 0.520830 403-497-11 8-23-1994									REFERENCE

			TR TRACT # ACRES
RUNNES BOUTH SECTION 28: NW/JINW/4			CT DESCRIPTION LES OF LANDS
40,00000000000000000000000000000000000		10300000 CLARENCE FINANCE, ETUX 10300000 CLARENCE FINANCE 10400000 COLLAR ROBERTS HINKLE, TRUST 1040000 WHILLAN H HANTIN, ETAL 10300000 WHILLAN H HANTIN, ETAL 10300000 WHILEASED WHISTON, INC. 20300000 WHILEASED WHISTON, INC.	ACRES SERVIL NEWSER AND EXPRIATION DATE
ABO PETROLEUM CORPORATION INTO: DRULING COMPANY YATES PETROLEUM CORPORATION	LODEWICK ENERGY, INC. JOHN W LODEWICK ULURA PATRICIA LODEWICK SUCRAMENTO PARTNERS LIMITED SPIRAL, INC.	SUCRAMENTO PARTIFIES LIMITED SHARBRO OL LIMITED COMPANY ESTATE OF LILLE M. VATES VATES PETROLEMA CORPORATION SUCRABRO OL LIMITED COMPANY ESTATE OF POLIENA CORPORATION MICO INCLUME COMPORATION VATES PETROLEMA CORPORATION VATES PETROLEMA CORPORATION VATES PETROLEMA CORPORATION VATES PETROLEMA CORPORATION VATES PETROLEMA CORPORATION VATES PETROLEMA CORPORATION VATES PETROLEMA CORPORATION	LESSEE OF RECORD AND PERCENTAGE
25.00000 25.00000 25.00000 25.00000 25.000000 25.000000 25.000000 25.000000 25.000000 25.000000 25.000000 25.000000 25.000000 25.000000 25.000000 25.000000 25.000000 25.000000 25.000000 25.000000 25.000000 25.000000 25.000000 25.000000 25.000000 25.000000 25.000000 25.000000 25.000000 25.000000 25.000000 25.000000 25.000000 25.000000 25.000000 25.000000 25.000000 25.000000 25.000000 25.000000 25.000000 25.000000 25.000000 25.000000 25.000000 25.000000 25.000000 25.000000 25.000000 25.000000 25.000000 25.000000 25.000000 25.000000 25.000000 25.000000 25.000000 25.000000 25.000000 25.000000 25.000000 25.000000 25.000000 25.000000 25.000000 25.000000 25.000000 25.000000 25.000000 25.000000 25.000000 25.0000000000		33.33334 ARALAND, INC. 16.666667 BOWEN BETTIANNE H, LIVING 16.666667 BOWEN BETTIANNE H, LIVING 16.666667 HINALE LIVING TRUST 13.33333 HINALE LIVING TRUST 16.666667 HINALE KRISTEN 16.666667 HINALE KRISTEN 16.666667 HINALE KRISTEN 10.00000 JUDSON, JUDITHL 25.00000 JUDSON, JUDITHL 25.00000 JUDSON, JUDITHL 25.00000 KR, HINALE KRISTON, INC. 25.00000 R, R, HINALE COMPANY, INC. 25.00000 R, R, HINALE COMPANY, INC. 25.00000 SIGMAR, INC. 25.00000 SIGMAR, INC.	BASIC ROYAL TY AND PERCENTAGE
		2.003330 IEVAN ELEMENT NOTIFICS (NOTIFICS NOTIFICS NO	OVERBUING ROYALDAR
× يع 	× SI3	TATES ERECLEM CORPORATION TATES ERECALEM CORPORATION TATES ERECLEM CORPORATION BOD PETROLEM CORPORATION TATES ERECT FRODUCTION COMPANY BELLO, ENVE BUINN, FRANCES B. COMMUNISMOTHERS HARRANNI TRUST BUINN, FRANCES B. COMMUNISMOTHERS HARRANNY ESTATE OF LILLE M. YATES GENDRON, J. W. ESTATE OF LILLE M. YATES GENDRON, J. W. ESTATE OF LILLE M. YATES GENDRON, J. W. HANGE, HOUDEN, TESTAMENTON HANGE, CHARLES CUMPANY HANGE, CHARLES CUMPANY GUNER, WILLIM B. TRUST MICO INDUSTRES, INC. NOORE, CHARLES CUMPANY GUNER, WILLIM B. TRUST SACRAMENTO PARTNES UNITED SACRAMENTO PARTN	WORKING INTEREST
0.007527 0.007527 1.367187 ROSS IZ #1 0.007527 GSCENOV 8: N2 0.007527 GSCENOV 8: N2 0.007527 0.007527 0.007527 0.007527 0.007527 0.007527 0.007527 0.007527 0.007527 0.007527 0.007527 0.007527 0.007527 0.007527 0.007527 0.007527 0.007527 0.007527 0.007527 0.007527	0.007227 AGREEMENT 0.007227 AGREEMENT 0.007227 SECTON 28 N2 0.007227 SECTON 28 N2 0.007227 SECTON 28 N2 0.007227 SECTON 28 N2 0.007227 403-497-Y 1-11-1978 0.007227 403-497-Y 1-11-1978 0.007227 403-497-Y 1-11-1978 0.007227 403-497-Y 1-11-1978 0.007227 31-13000 3.125000 0.015227 3.125000 0.01527 3.125000 0.01527 3.125000 0.01527 3.125000 0.01527 3.125000 0.01527 3.125000 0.01527 3.125000 0.01527 0.394280 1.39710 0.394280 1.39710 1.39780 0.007527 0.394280 1.39780 1.39780 0.007527 0.394280 1.39780 1.39780 0.007527 0.394280 1.39780 1.39780 0.007527 0.394280 1.39780 1.39780 0.007527 0.394280 1.39780 0.007527 0.394280 0.007527 0.394280 0.007527 0.394280 0.007527 0.394280 0.007527 0.394280 0.007527 0.394280 0.007527 0.394280 0.007527 0.394280 0.007527 0.394280 0.007527 0.394280 0.007527 0.394280 0.007527 0.394280 0.007527 0.394280 0.007527 0.394280 0.007527 0.394280 0.007527 0.394280 0.007527 0.394280 0.007527 0.394280 0.007527 0.394280 0.007527 0.394280 0.007527 0.394280 0.007527 0.394280 0.007527 0.394280 0.007527 0.394280 0.007527 0.394280 0.007527 0.394280 0.007527 0.394280 0.007527 0.394280 0.007527 0.394280 0.007527 0.394280 0.007527 0.394280 0.007527 0.394280 0.007527 0.394280 0.007527 0.394280 0.007527 0.394280 0.007527 0.394280 0.007527 0.394280 0.007527 0.394280 0.007527 0.394280 0.007527 0.394280 0.007527 0.394280 0.007527 0.394280 0.007527 0.394280 0.007527 0.394280 0.007527 0.394280 0.007527 0.394280 0.007527 0.394280 0.007527 0.394280 0.007527 0.394280 0.007527 0.394280 0.007527 0.394280 0.007527 0.394280 0.007527 0.394280 0.007527 0.394280 0.007527 0.394280 0.007527 0.394280 0.007527 0.394280 0.007527 0.394280 0.007527 0.394280 0.007527 0.394280 0.007527 0.394280 0.007527 0.394280 0.007527 0.394280 0.007527 0.394280 0.007527 0.394280 0.007527 0.394280 0.007527 0.394280 0.007527 0.394280 0.007527 0.394280 0.007527 0.394280 0.007527 0.394280 0.007527 0.394280 0.007527 0.394280 0.007527 0.394280 0.007527 0.394280 0.007527 0.007527 0.007527 0.007527 0.007527 0.007527 0.007527 0.007527 0.007527 0.007527 0.005	90.7517960 90.7517960 90.7517960 10.006802 10.006802 10.006802 10.006802 10.006802 10.006802 10.006802 10.006802 10.006802 10.006802 10.006802 10.006802 10.006802 10.006802 10.006802 10.006802 10.006802 10.006802 10.006802 10.006802 10.006802 10.006802 10.006802 10.006802 10.006802 10.006802 10.006802 10.006802 10.006802 10.006802 10.006802 10.006802 10.006802 10.006802 10.006802 10.006802 10.006802 10.006802 10.006802 10.006802 10.006802 10.006802 10.006802 10.006802 10.006802 10.006802 10.006802 10.006802 10.006802 10.006802 10.006802 10.006802 10.006802 10.006802 10.006802 10.006802 10.006802 10.006802 10.006802 10.006802 10.006802 10.006802 10.006802 10.006802 10.006802 10.006802 10.006802 10.006802 10.006802 10.006802 10.006802 10.006802 10.006802 10.006802 10.006802 10.006802 10.006802 10.006802 10.006802 10.006802 10.006802 10.006802 10.006802 10.006802 10.006802 10.006802 10.006802 10.006802 10.006802 10.006802 10.006802 10.006802 10.006802 10.006802 10.006802 10.006802 10.006802 10.006802 10.006802 10.006802 10.006802 10.006802 10.006802 10.006802 10.006802 10.006802 10.006802 10.006802 10.006802 10.006802 10.006802 10.006802 10.006802 10.006802 10.006802 10.006802 10.006802 10.006802 10.006802 10.006802 10.006802 10.006802 10.006802 10.006802 10.006802 10.006802 10.006802 10.006802 10.006802 10.006802 10.006802 10.006802 10.006802 10.006802 10.006802 10.006802 10.006802 10.006802 10.006802 10.006802 10.006802 10.006802 10.006802 10.006802 10.006802 10.006802 10.006802 10.006802 10.006802 10.006802 10.006802 10.006802 10.006802 10.006802 10.006802 10.006802 10.006802 10.006802 10.006802 10.006802 10.006802 10.006802 10.006802 10.006802 10.006802 10.006802 10.006802 10.006802 10.006802 10.006802 10.006802 10.006802 10.006802 10.006802 10.006802 10.006802 10.006802 10.006802 10.006802 10.006802 10.006802 10.006802 10.00680	REFERENCE

		38a 20													¥		TR TR # AC
	,	20.00 TOWNSHIP 19 SOUTH, RANGE 25 EAST, NMPM SECTION 28: W/2SE/4NW/4	-					9-1-1-2-1-1-1-1-1-1-1-1-1-1-1-1-1-1-1-1-					<u></u>		40.00 TOWNSHIP 19 SOUTH, RANGE 25 EAST, NMPM SECTION 28: SW/4NW/4		ACRES OF LANDS
0.833333 HIL MM FEI	2.916667 RO NM			2.500000 FL	2.500000 MAO	15.000000 NE	2.500000 MA	0.853333 HE							5.8333333 RO		ACRES SE
3 HILDT, LENA W. ETAL NM-403-497-C FEE - HBP	NAOSS, CAPLE / ROGER HANKS NM-403-497 FEE - HBP	NIXON, C. R., JR. ETAL NM-103-246 FEE - HBP	HONDO OIL & GAS COMPANY NN-403-497-W FEE - HBP	FLAG-REDFERN OIL COMPANY NM-403-497-V FEE - HBP FEE - HBP	niofrison, Bonnie H. / Reading NM-403-497-5 Fee - HBP	NEW MEXICO OSAGE COOP / COQUINA NM-403-497-R1 FEE - HBP	MAARSHALL & WINSTON, INC. / TXO FRE - HBP FEE - HBP	HEAKD, MAXYILE / KUGEK HAANS FEE - HBP	HICKAM, JEWEL / ROGER HAVIKS NM-403-497-1 FEE - HBP ,	powell, bonne / roger hanks NM-402-497-h Fee - HBP	ROSS, ALTON / ROGER HANKS NM-402-497-6 FEE - HBP	FEE - HEP	HILDT, LENA W., ETAL FEE - HBP FEE - HBP	FEE - 1439	NIA-UN- G. K., JR. ETAL NIA-103-206 FEE - HISP ROSS, CARL E. / ROGER HANKS		SERIAL NUMBER AND EXPRIATION DATE
YATES PETROLEUM CORPORATION	ABO PETROLEIM CORPORATION SHARBRO OUL LIMTED COMPANY TRUST Q UWO PEGGY A VATES ESTATE OF LILLIE M. YATES VATES DRILLING COMPANY VATES DRILLING COMPANY	SACRAMENTO PARTNERS LIMITED SHARBRO OIL LIMITED COMPANY ESTATE OF LILLE M. YATES	ABO PETROLEUM CORPORATION MYCO INDUSTRIES, INC. YATES DRILLING COMPANY YATES PETROLEUM CORPORATION ARCO PERMAN	ABO PETROLEUM CORPORATION MYCO INDUSTRES, INC. YATES DRILLING COMPANY YATES PETROLEUM CORPORATION	ABO PETROLEUM CORPORATION MAYCO INDUSTRIES, INC. YATES DRILLING COMPANY YATES PETROLEUM CORPORATION	ABO PETROLEUM CORPORATION MYCO INDUSTRIES, INC. YATES DRILLING COMPANY YATES PETROLEUM CORPORATION	ABO PETROLEUM CORPORATION MYCO INDUSTRIES, INC. YATES DRILLING COMPANY YATES PETROLEUM CORPORATION	ABU TE INCLEVIN EDECOMPANY SHARBRO OLI LIMITED COMPANY TRUST Q UMVO PEGGY A VATES ESTATE OF LILLE M. VATES VATES DELLING COMPANY YATES, JOHN A	ABO PETROLEUM CORFORMION SHARBRO OLI LIMITED COMPANY TRUST QUINIO PEGGY A YATES ESTATE OF LILLE M. YATES YATES DRILLING COMPANY YATES JOHNA	ABO PE INCLEMM CONFORMINM SHARBRO OLLIMITED COMPANY TRUST Q UMVO PEGGY A VATES ESTATE OF LILLE M, YATES VATES DELLING COMPANY YATES, JOHN A.	ABO PE INCLEUM CONCURN SHARBRO ON LUMITED COMPANY IRUST QUMVO PEGOY A YATES ESTATE OF LULLE M YATES YATES DRILLAG COMPANY YATES JOHNA	SAARBRO OK, LIMITED COMPANY SHARBRO OK, LIMITED COMPANY TRUST O LIMITO PEGGY A YATES ESTATE OF LILLIE M, YATES YATES DRILLING COMPANY YATES, JOHN A	YATES PETROLEUM CONFORATION	SHARBRO OIL LIMITED COMPANY TRUST Q LIMITED COMPANY ESTATE OF LILLE M, VATES YATES DRILLING COMPANY YATES, JOHN A	ABO PETROLEUM CORPORATION		AND PERCENTAGE
100.000000			12.500000 12.500000 12.500000 12.500000 50.0000000	<u> </u>		25.000000 25.000000 25.000000	25.000000 25.000000 25.000000	16.6666667 8.333333 16.6666667 33.333334 8.3333334	16.6666667 16.6666667 8.333333 16.6666667 33.333334 8.3333334	10.000000 16.0606667 16.0606667 16.0606667 33.333334 8.333334 8.3333334	16.000000 16.000007 16.000007 16.000007 16.000007 16.000007 16.000007 16.000007 16.000007 16.0000000	16,000007 8,333333 16,0000067 33,333334 8,3333334 8,3333334	100.00000	16.660667 8.333333 16.6606667 33.333334 8.3333334 8.3333334	25.000000 25.000000 16.6666666	50 00000	
POWELL BONNIE ROSS FAMILY LIVING TRUST ROSS, BERT A. & OLETA F.	HEARD, MARTLE HICKAM, JEWEL T. MARSHALL & WINSTON, INC. MARTLOCK, MINERALS LIMITED COMPANY MARTLOCK, MINERALS LIMITED COMPANY PANNAMINE REPLOPATION COMPANY PANNAMINE REPLOPATION COMPANY	BP AMERICA PRODUCTION COMPANY DEVON ENERGY PRODUCTION CO., LP GOOD EARTH MINERALS, LLC									SHEETS, ELIZABETH RUTH NIXON WEDDERBURN PROPERTIES, LLC	Ross, J. T. Ross, J. T. Ross, Rale Ross, Robert Ross, Romald	IPOWELL, BOANIE ROSS FAMILY LIVING TRUST ROSS, BERT A. & OLETA F. ROSS GARY	HICCAM, EWELT, MARSHUL & WINSTON, INC. MATLOCK INVERSILS LIMITED COMPANY NEARBURG EXPLORATION COMPANY PANNANCIE ROYALTY COMPANY	DEVON EN		AND PERCENTAGE
0.260417 0.401042 0.260417	0.260417 0.260417 1.562500 0.390625 0.520633 7.031250	1.562500 0.781250 0.390625								Microsoft Science and	0,196312 0,196312 0,196312	0.236979 0.236979 0.236979 0.236979 0.236979	0.401042 0.401042 0.260417	0.280417 1.562500 0.390625 0.520633 7.031250	0.781250 0.390625 0.260417	1 5 5 5 5 5 5 5 5 5 5 5 5 5 5 5 5 5 5 5	
0.30277	200417 DAWISON VEDAGENARERS	HAMBERS LOUTE DEE KING ESIN E 807893 HAMBERS ROBERT E. H HAMBERS ROBERT E. H HAMBERS LOUTE DEE KING ESIN E 807893													CANAGES FOR A CANAGES A STATE AND A CANAGES		OVERROING NO VALUE
HOLDER, SHIT OND J. III HOLLYHOCK LTD JALAPENO CORPORATION JOHNSON, S. P. III & BARBARA J.	BROWN BROTHERS HARRIMAN TRUST BUNN, FRANCES DESTATE OF LILLE M, YATES DHARVEY E, YATES COMPANY THORGE, JOSEPH R. HORGE, SAGEPH R.	BELLO, ERNIE BELLO, ERNIE BP AMERICA PRODUCTION COMPANY								YATES PETROLEUM CORPORATION	SHARAD OL LIMIED COMPANY SPIRAL INC. UNIT PETROLEUN COMPANY VAN VRANGEN, FREDERICK, JR. VAN VRANGEN, FREDERICK, JR. YATES DIRLING COMPANY YATES ENERGY CORPORATION	MYCOTINGS, GARANTA FAINSA MYCOTINGS, GYPLORATION COMPANY NEARBURG EXPLORATION COMPANY OLIVER, WILLIAM B. TRUST P.C. LIMITED FARTNERS LIMITED	UDHNSON, S. P. III & BARBARA J. LODEWICK, JOHN W. BARBARA J.	DESTATE OF LILLE M. YATES DESTATE OF LILLE M. YATES DEMARVEY E. VATES COMPANY HODGE, SANFORD J., III HOLLYHOCK, LITD	BELLO, FEINCLEUM CONFORMIUM BELLO, ERNIE BEROWN BROTHERS HARRIMAN TRUST	SHARRO OIL LIMITED COMPANY SPACE BUILDING CORPORATION SPIRAL, INC. UNIT PETROLEUM COMPANY VAN VERVEN, FREDERICY, JR. VAN VRANKEN, FREDERICY, JR. VATES BRENGY CORPORATION VATES PETROLEUM CORPORATION VATES PETROLEUM CORPORATION	WORKING INTEREST
0.0071255 2.043333 0.145082 3.125000	0.007527 SECTION 28: NZ 0.007527 403-497-Y 1-11-1978 1.907910 0.917876 0.917876 0.001255	13.375930 OPERATING 0.007527 AGREEMENT 1.367 188 ROSS IZ #1				-				26.907/821	1.909682 1.38544 5.575020 0.304509 0.304509	13.229067 0.513167 0.007534 3.125000 6.556211	0.145216 2.083333	0.007534 403-497-Y 1-11-1978 1.909662 0.918719 0.001255 2.083334	13.32900/ OPERATING 0.007534 AGREEMENT 1.369443 ROSS IZ #1 0.007534 SECTION 28: NZ	1.907910 0.010818 1.367186 0.3007527 13.315637 0.304232 0.304232	REFERENCE

.

	•				39 20.00 TOWNSHIP 19 SOUTH, RANGE 25 EAST, NMPM SECTION 28: EZSE/4NW/4			······								# ACRES OF LANDS
1250000 HEARD, MRYTLE / ROGER HANKS	1,250000 MACKAM, JEWEL / ROGER HANKS MALATG-497-1 FEE - HBP	1250000 POWELL BOMME / ROGER HANKS ML4403497-14 FEE - HBP	125000014R035, ALTON MOGER HAVINS FEE - HBP		8750000 IROSS, CARL E / ROGER HANKS FEE - HBP											EXPRIATION DATE
ABO PETROLEUM CORPORATION SHARBRO OIL LIMITED COMPANY	ABO PETROLENI CORPORATION SHARBRO OL LIMITED COMPANY TRUST Q LUMYO PEGEV A VATES ESTATE OF LILLE M. VATES YATES DRILLING COMPANY VATES DRILLING COMPANY VATES DRILLING COMPANY	AGO PETROLEUN CORPORATION SHARBRO OIL LIMITED COMPANY TRUST OL LIMITED COMPANY TRUST OF LILLE M. VATES ESTATE OF LILLE M. VATES VATES DRILLING COMPANY YATES, JOHNA	ABUYE INCLEMM CONFORMATION SHARBRO OLI LIMITED COMPANY TRUST Q UNYO PEGGY A. YATES ESTATE OF ILLUE M. YATES YATES DRILLING COMPANY YATES. DRILLING COMPANY	ABO PETROLEMI CORPORATION SHARBRO OLI LIMITED COMPANY TRUST Q LUMO PEGGY A. YATES ESTATE OF LILLE M. YATES YATES JOHN A. YATES JOHN A.	ABO PE IRCULEUM CONFORMATION SHARBRO OLL LIMITED COMPANY TRUST OLUMYO PEGGY A. YATES ESTATE OF LILLE M. YATES YATES DELLING COMPANY YATES, JOHNA	MYCO INDUSTRIES, INC. YATES DRILLING COMPORATION YATES PETROLEUM CORPORATION ARCO PERMIAN	ABO PETROLEUM CORPORATION MYCOI NUUSTRIES, MC. YATES DRILLING COMPANY YATES PETROLEUM CORPORATION	YATES PETROLEUM COMPORATION	MYCO INDUSTRIES, INC. YATES DRILLING COMPANY YATES PETROLEUM CORPORATION	MACO INCUSTRES, INC. YATES DRILLING COMPANY YATES PETROLEUM CORPORATION	ABO PETROLEMI CORPORATION SHARBRO OLI LIMITED COMPANY TRUST O LUNIO PEGGY A, YATES ESTATE OF LILLE M, YATES YATES JOHNA YATES JOHNA	ABO PETROLEMA CORPORATION SHARBRO OLI LIMITED COMPANY TRUST O LUNIO PEGGY A YATES ESTATE OF LILLE M. YATES SESTATE OF LILLE M. YATES YATES, JOHNA.	SHARBO OF INCLEMENT COMPANY SHARBO ON LIMITED COMPANY TRUST O LIMUD PEGGY A YATES ESTATE OF LILLE M. YATES YATES DRILLING COMPANY YATES DRILLING COMPANY		ABO PETROLEUM CORPORATION SHARBRO OL LUMITO ECOMPANY TRUST O LUNIO PEGGY A. YATES ESTATE OF LULE M. YATES YATES JOHN A.	
16.666666 16.666667	16.666666 16.666667 8.33333 8.33333 33.33333 8.333333	16 6666666 19 000007 19 000007 19 000007 19 000007 19 000007 19 00007 19 0000007 19 00007 19 000000000000000000000000000000000000	18.666667 ROSS, ROVALD 8.333333 ROSS, ROVALD 8.333333 ROSS, WILLIAM 13.333334 8.333334	ROSS FA ROSS J ROSS J ROSS J	18:060006 (SCOU EAX IH MINEMALS, LLC 16:06087 (HEAD, MYRTLE 8:33333 (HCXAM, JEWEL T. 16:06067 (MARSHALL & WINSTON, INC. 33:33334 (MATCOX: MINEMALS LIMITED COMPANY 8:333339 (POWELL): BONNIE 8:333339 (POWELL): BONNIE		25.00000 25.00000 25.00000 25.00000	25.00000 25.00000 25.00000	25.00000 25.00000 25.00000	25.00000 25.00000 25.00000	16,666666 16,666667 8,33333 16,666667 33,33333	16.666666 8.333333 8.333333 9.333334 3.333333	16.666667 8.33333 18.066667 33.333334 8.333333	16.666667 SHELLAM 19.666867 SHELLAM 19.666667 19.666667 13.33333 14.86667 13.33333	16.666666 [ROSS, GARY 16.66667 ROSS, J.T. 8.33333 ROSS, JOE E. 16.666687 ROSS, RALPH 33.33334 ROSS, ROBERT 34.33334 ROSS, ROBALD	AND PERCENTAGE
				Andream Andream <t< td=""><td>0.241220 Contraction of the cont</td><td></td><td></td><td></td><td></td><td></td><td></td><td></td><td></td><td></td><td>0.226070 [GOBERTS MINER]</td><td>AND PERCENTAGE, SUCCESSION OF</td></t<>	0.241220 Contraction of the cont										0.226070 [GOBERTS MINER]	AND PERCENTAGE, SUCCESSION OF
	9. 		LODEWICK, JOHN WICK, JOHN WICK, JOHN 200 LODEWICK, LAURA PATRICIA 2.00 MYCO NDUSTRIES, INC. 13,37 NEARBURG EXPLORATION COMPANY 0.32 PUC LIMITED PARTNERSHIP SACAMENTO PARTNERSHIP		COMPANY			,	·				TALES PE INCLEMIN CORPORATION	·····	SACRAMENTO PARTNERS LIMITED	AND PERCENTAGE
	26.943222	1.307180 1.307180 5.569004 0.007527 0.007527	2.093334 13.375540 0.356867 9.125000	0.0917878 0.001255 0.001255 0.001255 0.001256 0.0145002 0.145002 0.145002	13.375830 (OPERATING 0.007527 (AGREEMENT 1.387188 (ROSS IZ #1) 0.007527 (SECTION 28: N2 0.007527 (402-497.Y 1-11-1978 1.907910								36 949223	1.907910 1.967188 5.569904 0.007527 13.375580 0.304229	2.083333 2.083333 13.375500 3.155000 3.1550186	

à.	±	ę	Ê	\$		
8 8	180.00	80	40,98	40.08		ACRES
TOWNSIP 19 SOUTH FRANCE 25 EAST, NNPM SECTION 28: E/2NE/4	TOWNSHIP 19 SOUTH. RANGE 25 EAST, MMPM SECTION 28: SE/4	TOWNSHIP 16 SOUTH RANGE 25 EAST, NMPM SECTION 28: SZSW/4	PANGE 25 EAST, NMPM SECTION 28: NE/ASW/4	PLOWIES HIP 18 SOUTH, RANGE 25 EAST, NMPM SECTION 28: NW/ASW/4		UT LANUS
11.060006 CAPL E ROCS NNA-430-400 FEE - 480 FEE - 480	90.000000 MAATRIN, WITLLAM F NAA-430-887-N FEE - 1889 90.000000 MELITON, MEELEN B.		40,00000 (K-0006000) NM-402-40022 STATE 44889	40,00000 K-600063877,1 STATE 40000 STATE 400000	FEE - 4000 1.250000 MARSHELL 0 1.250000 MOREUDAL FEE - 4000 FEE - 4000 FEE - 4000 FEE - 4000 FEE - 4000	
,	WM H, ETAL N B	E 30'S OIL & GAS & CONOCO	K-400444627, FVE 30'S OIL & GAS & CONOCO NM-4027-48297 STATE 44897	K 400066287, FIVE SO'S OIL & GAS & COMOCO NM-40264872-A STATE 48899		
JABO PETROLEUM CORPORATION SHARBRO ON, LIMITED COMPANY TRUST Q UWYO PEOGY A, VATES ESTATE OF LILLE M, VATES SATES DRILLAG COMPANY VATES COMPANY VATES PETROLEUM CORPORATION SHARBRO OIL LIMITED COMPANY TRUST Q UMYO PEOGY A, VATES ESTATE OF LILLE M, VATES ESTATE OF LILLE M, VATES STATES DRILLANC COMPANY VATES UPINA	ABO PETROLELIM CORPORATION MYCO INDUSTRIES, INC. YATES ORLUNG COMPANY YATES PETROLELIM CORPORATION NEARBURG EXPLORATION COMPANY	VATES PETROLEUM CORPORATION	YATES PETROLEUM CORPORATION	YATES PETROLEUM CORPORATION	TRUST Q LUWO PEGYA YATES ESTATE OF LULE M YATES YATES DRILLING COMPANY YATES, DONLA COMPANY MYCD INDUSTRIES, INC. MYCD INDUSTRIES, INC. YATES DRILLING COMPANY YATES DRILLING COMPANY NATES DRILLING COMPANY YATES DRILLING COMPANY	
16.6666661 19.6466667 19.6466667 19.333333 10.0000000 10.0000000 10.666666 16.666667 16.666667 16.666667 16.666667 16.666667 16.666666 16.6666661 16.6666661 16.6666661 16.6666661 16.6666661 16.6666661 16.6666661 16.6666661 16.6666661 16.6666661 16.6666661 16.6666661 16.6666661 16.6666661 16.6666661 16.6666661 16.6666661 16.6666661 16.6666661 16.6666661 16.6666661 16.666661 16.666661 16.666661 16.666661 16.666661 16.666661 16.666661 16.666661 16.666661 16.666661 16.666661 16.666661 16.666661 16.666661 16.666661 16.666661 16.666661 16.666661 16.666667 16.666667 16.666667 16.66667 16.66667 16.666667 16.666667 16.66667 16.66667 16.66667 16.66667 16.66667 16.66667 16.66667 16.66667 16.66667 16.66667 16.66667 16.66667 16.66667 16.66667 16.66667 16.66667 16.66667 16.66667 16.66667 16.66667 16.66667 16.66667 16.66667 16.66667 16.66667 16.66667 16.66667 16.66667 16.66667 16.66667 16.66667 16.66667 16.66667 16.66667 16.66667 16.6667 16.6667 16.6667 16.6667 16.6667 16.6667 16.6667 16.6667 16.6667 16.6667 16.6667 16.6667 16.6667 16.6667 16.6667 16.6667 16.6667 16.6667 16.6667 16.6667 16.6667 16.6667 16.6667 16.6667 16.6667 16.6667 16.6667 16.6667 16.6667 16.6667 16.6667 16.6667 16.6667 16.6667 16.6667 16.6667 16.6667 16.6667 16.6667 16.6667 16.6667 16.6667 16.6667 16.6667 16.6667 16.6667 16.6667 16.6667 16.6667 16.6667 16.6667 16.6667 16.6667 16.6667 16.6667 16.6667 16.6667 16.6667 16.6667 16.6667 16.6667 16.6667 16.6667 16.6667 16.6667 16.6667 16.6667 16.6667 16.6667 16.6667 16.6667 16.6667 16.6667 16.6667 16.6667 16.667 16.6667 16.6667 16.6667 16.6667 16.6667 16.6667 16.6667 16.6667 16.6667 16.6667 16.6667 16.6667 16.6667 16.6667 16.6667 16.6667 16.6667 16.6667 16.6667 16.6667 16.6667 16.6667 16.6667 16.6667 16.6667 16.6667 16.6667 16.6667 16.6667 16.6667 16.6667 16.6667 16.6667 16.6667 16.6667 16.6667 16.6667 16.6667 16.6667 16.6667 16.6667 16.6667 16.6667 16.6667 16.6667 16.6667 16.6667 16.6667 16.6667 16.6667 16.6667 16.6667 16.6667 16.6667 16.6667 16.6667 16.6667 16.6667 16.6667 16.6667 16.6667 16.6667 16.6667 16.666	100,0000 100,0000 100,0000 100,0000	100,00000	100,0000000	100,000000	8,33333 11,686667 33,333334 8,5000000 25,000000 25,000000 25,000000 25,000000 25,000000 25,000000 25,000000 25,000000 25,000000 25,000000 25,000000 25,000000 25,000000 25,000000 25,000000 25,000000 25,000000 25,000000 25,000000 25,000000 25,000000 25,000000 25,000000 25,000000 25,000000 25,000000 25,000000 25,000000 25,000000 25,000000 25,000000 25,000000 25,000000 25,000000 25,000000 25,000000 25,000000 25,000000 25,000000 25,000000 25,000000 25,000000 25,000000 25,000000 25,000000 25,000000 25,000000 25,000000 25,000000 25,000000 25,000000 25,000000 25,000000 25,000000 25,000000 25,000000 25,000000 25,000000 25,000000 25,000000 25,000000 25,000000 25,000000 25,000000 25,000000 25,000000 25,000000 25,000000 25,000000 25,000000 25,000000 25,000000 25,000000 25,000000 25,000000 25,000000 25,000000 25,000000 25,000000 25,000000 25,000000 25,000000 25,000000 25,000000 25,000000 25,000000 25,000000 25,000000 25,000000 25,000000 25,000000 25,000000 25,000000 25,000000 25,000000 25,000000 25,000000 25,000000 25,000000 25,000000 25,000000 25,000000 25,000000 25,000000 25,000000 25,000000 25,000000 25,000000 25,000000 25,000000 25,000000 25,000000 25,000000 25,000000 25,000000 25,000000 25,0000000 25,0000000 25,0000000000	
Seed BP AMERICA PRODUCTION COMPANY Seed DE VOIL ENERGY PRODUCTION CO., LP 3333 GOOD EARTH MINERALS, LLC 68667 FIEXRE, MYRTLE 33334 HICKAR, BEWELT 33334 HICKAR, BEWELT 33334 HICKAR, BEWELT 33334 ROSS AND E ROYALTY COMPANY FANHANDLE ROYALTY COMPANY FANHANDLE ROYALTY COMPANY 68667 ROSS FARM, LUVING TRUST 33334 ROSS, J.T. 33334 ROSS, J.T. 33334 ROSS, J.T.	OD BOYD, ELEANOR MARGARET OD GURPATRICK TUNING SURVIVOR'S TRUST OD ELWIS, CALTERINE P DEFERSON KARA BOYD RUNYAL, BARBARA ANE REV. TRUST RUNYAL, BARBARA ANE REV. TRUST TACKITT, KAREN WILLIAMS, OD FINLAY, FOR LIFE, REMAIN WILLIAMS, ROSEMARY	commussioner of Public Lands	COMMISSIONER OF PUBLIC LAMPS			
91 15000 05 152200 05 152000 05 152200 05 152000000000000000000000000000000000000	2.063333 B3 0.1562506 B4 2.063334 E 1.627063 B4 1.627063 B4 1.627063 B4 0.274375 D0 1.1974375 D0 7.729167 1.1974375 D0 7.729167		12.50000 010-1111-10-11-10-11-11-10-11-11-10-11-11	12.50000		
ABD ABD PETROLEUM CORPORATION TSO BELLO, ERNIE SO BROWN BROTHERS HARRIMAN TRUST SO BROWN BROTHERS HARRIMAN TRUST SO DE ACQUISTION - 1, LP SO DE	ANGLANGDALE CORPORATION BUE WIBOURNE, CURTS W. BUE ARBURG EXPLORATION COMPANY RUTHEA, INC. SUG VINITAGE PETROLEUM, INC. SUG VATES PETROLEUM CORPORATION	INDED F & J ENERGY PARTNERS, LTD. MANDALE CORPORATION STM NEWBOURGE, CLIPTIS W. CAN NEARBURG EXPLORATION COMPANY REPYOLOS, FRD N. MANTAGE PETROLEUM, INC. MANTAGE PETROLEUM, CORPORATION VATES PETROLEUM CORPORATION STATES	MEMBOLAE CORPORATION MEMBOLARE, CURTIS W. 2007 REARBURG EXPLORATION COMPANY 2007 RUTHEA, INC. 2007 INTIGE PETROLEUM, INC. 2007 VATES PETROLEUM, CORPORATION 2007	MEMBOLANE CORPORATION MEMBOLANE, CURTIS W. NEARBURG EXPLORATION COMPANY RUTHEA, INC. 1441 VATES PETROLEUM CORPORATION		
1.083750 0.0027164 0.0027164 0.0027164 0.0027164 2.08334 2.08334 2.083334 2.083334 2.083335 1.083750 0.0297163 0.083750 0.0185161 18.332942	0.62500000 AC 2.500000 AC 33.750000 SE 0.6250000 AC 12.500000 AC 50.000000	3.833000 (0 2.500000 SI 28.484000 40 3.833000 0.825000 12.500000 50.000000	2.55000 Q 2.4530000 S 2.4530000 S 1.2550000 4 12.550000 4 50.000000 S	0.774286 2.057143 38.57143 0.714286 57.142857 57.142857		
0.00PERATING 1 AGREEMENT 1 BINGER AKU #1 4 SECTION 28: NE/4 4 403-1553 E 1-12-1983 3 3 3 3 4 4 4 403-1553 E 1-12-1983 3 3 3 3 3 3 4 4 4 4 5 4 6 4 7 12 1983 1 12 10 10 10 10 10 10 10 10 10 10 10 10 10	OPERATING AGREENENT SECTION 28: SZ 402-4022-8 1-15-1975 402-4022-8 1-15-1975	0 OPERATING 0 AGREEMENT 0 SECTION 28: S/2 0 0 4/2 4/8/2-B 1-15-1975 0 0	0 OPERATING 0. JARREDATING 1. SECTION 28. SZ 402-4622-8 1-15-1975 0	0 POPENATING 3 AGREEMENT 3 SECTION 28: S7 3 AUZ-4822-8 1-15-1975 4 AUZ-4822-8 1-15-1975		

						423 2000 TOWNSHP 19 SOUTH, RANGE 25 EAST, NMPM SECTION 28: WZZWI/NE/4												TR TRACT DESCRIPTION # ACRES OF LANDS
0.416667 MYRTUE MEARD NM-403-459-J FEE - HSP	0.41667) JEWELL NOCKAM NM-403-457-4 FEE - Hop			0.4169671.00E E. ROSS FEE - HBP FEE - HBP	0.853333 LENA W. HELDT NM-403-487-C FEE - H&P	2.916967 (CARL E ROSS FEE - HBP		0.833333 WILLIAM H. NIXON ESTATE NM-403-1553-1 FEE - HBP				0.8535350C, R. NAXON, JR. TFEE - HBP			1 8			ACRES SERVAL NUMBER AND EXPRUATION DATE
ABO PETROLEUM CORPORATION SHARBRO OIL LIMITED COMPANY TRUST Q U/W/O PEGGY A. VATES	ABO PETROLEMA CORPORATION SHARBRO OIL LIMITED COMPANY TRUST Q UNIVO PEGGY A VATES ESTATE OF LILLING COMPANY YATES DRILLING COMPANY YATES. JORILLING COMPANY	ABO PETROLEUM CORPORATION SHARBRO DU LIMITED COMPANY TRUST Q LIMITO PEGGY A YATES ESTATE OF LILLE M. YATES YATES DELLING COMPANY YATES, JOHNA	ABO PETROLEMA COMPORATION SHARBRO DUL NANTED COMPANY TRUST Q UWYO PEGGY A YATES ESTATE OF LILLE M. YATES YATES DELLUKG COMPANY YATES, JOHNA	ABO PETROLEMA CORPORATION SHARBRO DU LIMATED COMPANY TRUST Q LIMVO PEGGY A YATES ESTATE OF LILLE M. YATES YATES OFLING COMPANY YATES, JOHN A.	YATES PETROLEUM CORPORATION	ABO PETROLEUM COMPORATION SHARBRO DUL IMITED COMPANY TRUST Q LIVINO PEGGY A YATES ESTATE OF LILLE M. YATES YATES DEILING COMPANY YATES, JOHNA.	VATES PETROLEUM CORPORATION	YATES PETROLEUM CORPORATION	YATES PETROLEUM CORPORATION	VALES PETROLEUM CORPORATION	ABO PETROLEUM CORPORATION NYCO INDUSTRIES, INC. YATES DRILLING COMPANY YATES PETROLEUM CORPORATION	ABO PETROLEUM CONFORMIUM INTOD INUSTRIES, INC. YATES DRILLING COMPANY YATES PETROLEUM CORPORATION	MYCO NOUSTREE, MC. YATES DRILLING COMPANY YATES PERCIEUM CORPORATION	ABO PE INCLEMA CONCOMMUN SHARBRO DU LIANTED COMPANY TRUST Q UNIO PEGGY A VATES ESTATE OF ULLE MA VATES VATES ORUMA COMPANY VATES, JOHNA	SHARBIN OR, LIMITED COMPANY SHARBIN OR, LIMITED COMPANY ITRUST O UNIVO PEGGY A VATES ESTATE OF LILLE M VATES VATES DRULING COMPANY VATES, JOHN A	ABO PETROLELMA CONPORATION SHARBRO OLL MATTED COMPANY TRUST OLL WHO PEGGY A VATES ESTATE OF LILLE MLY ATES YATES DRELING COMPANY YATES, JOHN A	SHARRO OK, LANTED COMPANY TRUST OLIVNO PEGGY A, YATES ESTATE OF ILLINE M, YATES YATES DRILLING COMPANY YATES, JOHN A	LESSEE OF RECORD AND PERCENTAGE
16.666666 16.666667 8.333333	16,666666 16,666667 8,333333 16,666667 33,333334 8,333334	16.666666 16.666666 8.33333 16.666667 13.33333 8.33333	16.666667 ROSS, RALPH 16.66667 ROSS, ROBERT 8.33333 ROSS, RONALD 16.66667 ROSS, WILLIAM 33.33334 SHEPTS, ELLZABETH RUTH NIXON 33.33334 SHEPTS, ELLZABETH RUTH NIXON 33.33334 SHEPTS, ELLZABETH RUTH NIXON	16.689699 POWELL, BOWNE 16.669697 ROSS FAMILY VUNNO TRUST 8.333333 ROSS, BERT A & OLETA F. 16.686697 ROSS, GARY 33.33334 ROSS, J.T. 8.333335 ROSS, JOE E.	100.000000 MATLOCK MINERALS UMITED COMPANY NEARBURG EXPLORATION COMPANY PANHANDLE ROYALTY COMPANY	16.66667 DEVON ENERGY PRODUCTION CO., UP 8.333333 GOOD EARTH MINERALS, LLC 16.66667 DEVON ENERGY PRODUCTION CO., UP 16.666667 INEARD, MYRTLE 33.33334 INVERALS, MYRTLE 33.33334 INVERALS, MYRTLE T 8.333332 MARSHALL & WINSTON, INC.		100.000000	100.000000		10,000000 10,000000 10,000000 70,000000	20.00000	25.00000 25.00000 25.00000	16,666667 16,666667 18,566667 13,333333 8,333333		16,6969000 16,668687 16,668687 18,668687 33,33333 4,845868 4,8455868	16.66667 IROSS, ROBERT 8.33333 ROSS, ROBLD 16.66667 ROSS, WILLIAM 33.33334 SHEETS, ELIZABETH RUTH NIXON 8.333334 SHEETS, ELIZABETH RUTH NIXON	BASIC ROYALTY AND PERCENTAGE
				CALCULATION OF A	0.56640 PLANTING TO VEHICLE COMMENSION OF THE CO	Sulfares to totte											0.236976 0.236976 0.185310 0.185310 0.185310 0.185310 0.185310 0.185310 0.185310 0.185310 0.185310 0.185310 0.185310 0.185310 0.185310 0.185310 0.185310 0.185310 0.185310 0.185310 0.185310 0.185310 0.185310 0.185310 0.185310 0.185310 0.185310 0.185310 0.185310 0.185310 0.185310 0.185310 0.185310 0.185310 0.185310 0.185310 0.185310 0.185310 0.185310 0.185310 0.185310 0.185310 0.185310 0.185310 0.185310 0.185310 0.185310 0.185310 0.185310 0.185310 0.185310 0.185310 0.185310 0.185310 0.185310 0.185310 0.185310 0.185310 0.185310 0.185310 0.185310 0.185310 0.185310 0.185310 0.185310 0.185310 0.185310 0.185310 0.185310 0.185310 0.185310 0.185310 0.185310 0.185310 0.185310 0.185310 0.185310 0.185310 0.185310 0.185310 0.185310 0.185310 0.185310 0.185310 0.185310 0.185310 0.185310 0.185310 0.185310 0.185310 0.185310 0.185310 0.185310 0.185310 0.185310 0.185310 0.185310 0.185310 0.185310 0.185310 0.185310 0.185310 0.185310 0.185310 0.185310 0.185310 0.185310 0.185310 0.185310 0.185310 0.185310 0.185310 0.185310 0.185310 0.185310 0.185310 0.185310 0.185310 0.185310 0.185310 0.185310 0.185310 0.185310 0.185310 0.185310 0.185310 0.185310 0.185310 0.185310 0.185310 0.185310 0.185310 0.185310 0.185310 0.185310 0.185310 0.185310 0.185310 0.185310 0.185310 0.185310 0.185310 0.185310 0.185310 0.185310 0.185310 0.185310 0.185310 0.185310 0.185310 0.185310 0.185310 0.185310 0.185310 0.185310 0.185310 0.185310 0.185310 0.185310 0.185310 0.185310 0.185310 0.185310 0.185310 0.185310 0.185310 0.185310 0.185310 0.185310 0.185310 0.185310 0.185310 0.185310 0.185310 0.185310 0.185310 0.185310 0.185310 0.185310 0.185310 0.185310 0.185310 0.185310 0.185310 0.185310 0.185310 0.185310 0.185310 0.185310 0.185310 0.185310 0.185310 0.185310 0.185310 0.185310 0.185310 0.185310 0.185310 0.185310 0.185310 0.185310 0.185310 0.185310 0.185310 0.185310 0.185310 0.185310 0.185310 0.185310 0.185310 0.185310 0.185310 0.185310 0.185310 0.185310 0.185310 0.185310 0.185310 0.185310 0.185310 0.1853100000000000000000000000000000000000	Alle PERCENTAGE
		UNIT PE-IROLEUM COMPANY VAITES DRILLING COMPANY VAITES PETROLEUM CORPORATION	MYCO INUS INES, INC. OLVER, WILLMA B. TRUST SACRAMENTO PARTNERS LIMITED SCHMMN, ADOLPH P. SPRAL, INC. TRANSREPHBLIC RESOURCES, LTD	ALLANCK, LTD MALLANCK, LTD MAWASAR, DR. ISAAC A KELLER, BETSY H GODEWICK, JANH W. LODEWICK, JANH A PATRICIA	199 GFB ACQUISTION - 1, LP 200 GOODHOW, DAVID 190 HODGE, JOSEPH R.	ADD FEILO ERNIE CONFORMITAN BEDELLO, ERNIE BIONN BROTHERS HARRIMAN TRUST BUNN, FRANCES B. SDE ESIE G. HOLDEN, TESTAMENTARY SDE ESIE G. HOLDEN, TESTAMENTARY											YATES PETROLEUM CORPORATION	AND PERCENTAGE
		9.007163 1.093763 54.682485 54.682485	0.08750 0.037163 6.250000 6.250000 6.250000 6.250000 6.250000 6.250000 6.250000 6.250000	2.008194 2.008334 0.037164 0.037164 2.083333 2.083333	4.398054 0.037164 0.001549	0.037164 AREEMENT 0.037164 AREEMENT 0.008291 BINGER AKU #1 0.037164 SECTION 28: NE/4 0.018582 403-1533-E 1-12: 1983 0.055745											1.089750 54.893079	KEFERENCE

HP 19 SOUTH, 25 EAST, NMPM N 28: NE/4NE/4NW/4	HP 19 SOUTH, 25 ENST, NAPM V 28: NW/ANE/4,	-IIP 19 SOUTH, 25 EAST, NAIPM 4 29: E2SWI4NE/4	7TION 3S
10.000000 DORCHESTER NM-403-1728 FEE - HBP	5,000000 PATRICIA JOHNSON COO PATRICIA JOHNSON, III TRUST FEE - HBP 1,000000 S. P. JOHNSON, III TRUST 1,000000 VIALEASED MINEFALS 1,000000 VIALEASED MINEFALS 10,000000 VIALEASED MINEFALS 10,000000 VIALEASED MINEFALS 10,000000 VIALEASED MINEFALS 10,000000 VIALEASED MINEFALS	7.30000 NEW MEXICO O SAGE COOP 7.30000 NEW MEXICO O SAGE COOP 9 0.20833 C. R. MXON, JR. 9 1.250000 BONNE H. MORRISON 9 1.2500000 BONNE H. MORRISON <th>ACRES SERIAL NUMBER AND EXPRIATION DATE</th>	ACRES SERIAL NUMBER AND EXPRIATION DATE
DORCHESTER 1988 FAMILY TRUST NM-403-1728 FEE - HBP	00 PATRICIA, JOHNSON COOPER 01 PEE - HBP 11 FEE - HBP 12 INA-403-1724 13 INA-403-1724 14 FEE - HBP 15 INA-403-1724 16 INAE-602-2 17 INAE-602-2 17 INAE-104-2 17 INAE-104-2 17 INAE-104-2 17 INAE-604-2 17 INAE-104-2 17 INAE-104-2 17 INAE-104-2 17 INAE-604-2 17 INAE-604-2 17 INAE-104-2 17 INAE-104-2 17 INAE-604-2 17 INAE-604-2 17 INAE-604-2 17 INAE-104-2 17 INAE-104-2 17 INAE-104-2 17 INAE-104-2 18 INAE-104-2 19 INAE-104-2 10 INAE-104-2 10 INAE-104-2 10 INAE-104-2	NREW MEDICO OSAGE COOP FEE - HBP C. R. NIXON, JR. MA-403 - HSS FEE - HBP BOINIE H: MIORRISON NRA-403 - HSS FEE - HBP NRA-403 - HSS FEE - HBP NRA-403 - HSS FEE - HBP NRA-403 - HSS NRA-403 - HSS NRA-403 - HSS NRA-403 - HSS NRA-403 - HSS FEE - HBP BOINIE H: MIORRISON NRA-403 - HSS FEE - HBP BOINIE H: MIORRISON NRA-403 - HSS FEE - HBP NRA-403 - HSS FEE - HBP FEE - HBP FEE - HBP FEE	SR AND ATE
ABO PETROLEUM CORPORATION MYCO INDUSTRIES, INC. YATES DRILLING COMPANY YATES PETROLEUM CORPORATION	ABO PETROLEUM CORPORATION MYCO INDUSTRIES, INC. YATES DRILLING COMPORATION ABO PETROLEUM CORPORATION MYCO INDUSTRIES, INC. YATES DRILLING COMPONY YATES AND COMPON	VATES PETROLEUM CORPORATION VATES PETROLEUM CORPORATION VATES PETROLEUM CORPORATION VATES PETROLEUM CORPORATION MCCO INDUSTRIES, INC. VATES PETROLEUM CORPORATION VATES PETROLEUM CORPORATION	LESSEE OF RECORD AND PERCENTAGE
10.00000 DORCHESTER 1988 FAMILY TRUST 10.00000 70.000000		10000000 2,000000 2,000000 2,000000 2,000000 2,000000 100,00000 100,00000 100,00000 100,00000 100,000000 100,000000 100,000000 100,000000 100,000000 100,000000 100,000000 100,000000 100,000000 100,000000 100,000000 100,000000 100,000000 100,000000 100,0000000 100,000000 100,0000000 100,000000 100,0000000 100,000000 100,0000000 100,000000 100,0000000 100,000000 100,0000000 100,000000 100,0000000 100,000000 100,0000000 100,0000000 100,0000000000000000000000000000000000	BASIC ROYALTY AND PERCENTAGE
	3.000000 3.000000 3.0000000		OF EACH AND A CARD AND A CARD A CA
FIRST ROSKELL COMPANY HOLLYHOK, LTD LODEWICK, JOHN W.	BELLO, ERNIE BROWN BROTHERS HAARIMAN TRUST BROWN BROTHERS HAARIMAN TRUST ELSIE G, HODEN, TESTAMENTARY GENDRON, J. W. GENDRON, J. W. GENDRON, J. W. GEORACQUISITION, J. III HOUGE, LOSEPH R. HOOGE, JANFORD J., III HOUGE, J. BETSY, H. LODEWICK, LOHAN W. LODEWICK, JOHN W. LONER, WILLING, COMPANY W. VIES PETROLEUM COMPANY VATES PETROLEUM COMPANY VATES PETROLEUM COMPANY	ADD PETROLEUM CORPORATION RELLO, EPINE BROWN BROTHERS HARRINAW TRUST BROWN BROTHERS HARRINAW TRUST BROWN BROTHERS HARRINARY GRONON, J. W. CENDRON, J. W. CORNOR, J. W. CORNOR, J. W. CORNOR, DAVID HANG, FRANCA HOOGE, J. SAFORD J., W. HOOGE, SANFORD J., W. HOOGE, SANFORD J., W. HOOGE, SANFORD J., W. HOOGE, SANFORD J., W. CORNWC, LUNAR PATRICA HOOGE, SANFORD J., W. HOOGE, SANFORD J., W. HOOGE, SANFORD J., W. CORNWC, LUNAR A TRUST CONNOC, LUNA HOOGE, SANFORD J., W. HOOGE, SANFORD J., W. CORNWC, LUNAR A TRUST SCHAWA, AOUTH P. SERVIL, NOC. SERVIC, J. W. SERVIL, NOC. SERVIC, J. W. NATES FERVILEN COMPANY VATES PERIOLEUM COMPANY VATES PERIOLEUM COMPANY VATES PERIOLEUM COMPANY	AND PERCENTAGE
0.337-500 (OPEKATING 2.083333) AGREEMENT 1.041668 (VOIGHT ALD COM #1 1.041667 (SECTION 28: NW/4		1.003750 OPERATING 0.037164 ACREEMENT 0.009221 BINGER ACU #1 0.009221 BINGER ACU #1 0.005745 425535 1-12.1993 0.005745 42.1553-E 1-12.1993 0.005745 4.19845 0.0037163 0.0037163 0.0037163 0.0037163 0.0037163 0.0037163 0.0037163 0.0037163 0.0037163 0.0037163 0.0037163 0.0037163 0.0037163 0.0037163 0.0037163 0.0037163 0.0037163 0.0037163 0.0037163 0.0037163 0.0037163 0.0037163 0.0037163 0.0037163 0.0037163 0.0037163 0.0037163 0.0037163 0.0037163 0.0037163 0.0037163 0.0037163 0.0037163 0.0037163 0.0037163 0.0037163 0.0037163 0.0037163 0.0037163 0.0037163 0.0037163 0.0037163 0.0037163 0.0037163 0.0037163 0.0037163 0.0037163 0.0037163 0.0037163 0.0037163 0.0037163 0.0037163 0.0037163 0.0037163 0.0037163 0.0037163 0.0037163 0.0037163 0.0037163 0.0037163 0.0037163 0.0037163 0.0037163 0.0037163 0.0037163 0.0037163 0.0037163 0.0037163 0.0037163 0.0037163 0.0037163 0.0037163 0.0037163 0.0037163 0.0037163 0.0037163 0.0037163 0.0037163 0.0037163 0.0037163 0.0037163 0.0037163 0.0037163 0.0037163 0.0037163 0.0037163 0.0037163 0.0037163 0.0037163 0.0037163 0.0037163 0.0037163 0.0037163 0.0037163 0.0037163 0.0037163 0.0037163 0.0037163 0.0037163 0.0037163 0.0037163 0.0037163 0.0037163 0.0037163 0.0037163 0.0037163 0.0037163 0.0037163 0.0037163 0.0037163 0.0037163 0.0037163 0.0037163 0.0037163 0.0037163 0.0037163 0.0037163 0.0037163 0.0037163 0.0037163 0.0037163 0.0037163 0.0037163 0.0037163 0.0037163 0.0037163 0.0037163 0.0037163 0.0037163 0.0037163 0.0037163 0.0037163 0.0037163 0.0037163 0.0037163 0.0037163 0.0037163 0.0037163 0.0037163 0.0037163 0.0037163 0.0037163 0.0037163 0.0037163 0.0037163 0.0037163 0.0037163 0.0037163 0.0037163 0.0037163 0.0037163 0.0037163 0.0037163 0.0037163 0.0037163 0.0037163 0.0037163 0.0037163 0.0037163 0.0037163 0.0037163 0.0037163 0.0037163 0.0037163 0.0037163 0.0037163 0.0037163 0.0037163 0.0037163 0.0037163 0.0037163 0.0037163 0.0037163 0.0037163 0.0037163 0.0037163 0.0037163 0.0037163 0.0037163 0.0037163 0.0037163 0.0037163 0.0037163 0.0037163 0.0037163 0.0037163 0.0037163 0.0037163 0.0037163	REFERENCE


•


.

26

52	2	50	50e	Sod	50c	508	50a	
81.37	43 88	120.00	41.35	121.33	4000 (17)	40.00	80 00	ACRES
TOWNSHIP 19 SOUTH, RANGE 25 EAST, NMPM SECTION 30: LOT 3 (NW/ASW/4), NE/ASW/4	TOWNSHIP 19 SOUTH. RANGE 25 EAST, NMPM SECTION 30: SW/ASE/4	TOWNSHIP 19 SOUTH, RANCE 25 EAST, NMPM SECTION 30: N2SE4, SEASE4	FANCE 25 EAST, NAPH SECTION 36 LOT 2 (SWANN/4)	TOWNSKIP 'I SOUTH, FANCE 25 EAST, NAPM SECTION 30 LOT (AWV/41WV/4), EZMW/4 EZMW/4	TOWNSHIP 19 SOUTH. PANGE 28 EAST, NMPM SECTION 3C SW/ANE/4	TOWNSHIP 19 SOUTH, RANGE 26 EAST, NMPM SECTION 30: NM/4NE/4	TOWNSHIP 18 SOUTH, RANGE 25 EAST, MARM SECTION 28: SZSW/4	OF LAÑOS
81370000 (S. P. J. 1985) (S. O.N. III, ETAL FEE - 1987) FEE - 1987	40 000000 NM-54 32 FEDER42 - MIBP	120.000000 NM-4059805, ISETTY A. ASPDEN NM-404-450 FEDERAL-HIBP	41.350000 MAN-055000, BBETTY A. ASPDEN FEDERAL-HEBP	121 33000 NAM-OSBARGS HEETTY A. ASPDEN NAM-OSBARGS HEETTY A. ASPDEN FEDERAL-REAP	40,000000 NAM-00000005,0005TTY & ASPDEN FEDERAL-00000 FEDERAL-000000	40.000000 NM-405984005,5882TTTY A. ASPDEN NM-40X-499 FEDERML-HEBP	80.000000 NAL-OSENDOS JERTITY A ASPDEN NAL-401-4200 FEDERAL-HEADP	EXPRIMEMODATE
CATHE CONE MCCOWN AUVENSHINE GULDRENS KATHLEEN CONE TRUST DOUGLAS L. CONE	WEARBURG EXPLORATION COMPANY	YATES PETROLEUM CORPORATION	VATES PETROLEUM CORPORATION	YATES PETROLEUM CORPORATION	VATES PETROLEUM CORPORATION	YATES PETROLEUM CORPORATION	YATES PETROLEUM CORPORATION	AND PERCENTAGE
2, 142224 JOHNSON, S 1, 142225 PJC LIMITED 1, 142224 1, 142224	MINERALS	MINERALS	100.000000 MINERALS M	MINERALS	MINERALS			AND PERCE
JOHNSON, S. P. III, & BARBARA J. PJC LIMITED PARTINERSHIP	AAAAAGEMENT	WANAGEMENT SERVICE	MANAGEMENT	ANNAGE MENT SERVICE		Annagement Service	MANAGEMENT SERVICE	NTAGE
9.375000	12.50000	12.500000	12.500000		12.500000	12.500000	12.500000	
O GAANGERS, JOLLELEE BRUCKSVALL DO GAANGERS, JODERTSE, JR V DWISCH, NEW GHANE BS UNISCH, NEW GHANE BS UPSCOME GELESTE GAANGEBS			O IDENTITY OF CONCENTRATION OF CONCENTRA					NO REPORTACE
ADVENSHINE CHILDRENS BECORE, KATHLEEN TRUST, DECTD (BOO) BECONE, KATHLEEN TRUST, DECTD (KGC) BECONE, KENNETH G.	AVVENSING CHURENS CONE, KATHLEEN TRUST, DEC'D (KGC) CONE, KENKETH G. CONE, RANKETH G. CONE, TOM R. CONE, TOM R. CONE, TOM R. CONE, TOM R. CONE, CONE CONE, CANNENTO PARTNERS LIMITED SACRAMENTO PARTNERS LIMITED SPRAL, INC.	DIAVIENSINE CHLINEENS COME, KATHLEEN TRUST, DECD (KGC) COME, KATHLEEN TRUST, DECD (KGC) COME, DECNE, VENNETHG, COME, CRUNETHG, COME, TOM R. COME, COME, DEPTROLEUM CO. COME, CANNER DEPTROLEUM CO. MICOMM, CATHE COME NEARBURG EXPLORATION COMPORATION SUGAMENTO PARTNERS LIMITED SUGAMENTO PARTNERS LIMITED SUGAMENTO PARTNERS LIMITED SUGAMENTO PARTNERS LIMITED	AVVENSIME CHURKENS SOCKE, KATHLEEN TRUST, DEC'D (KGC) CONE, KATHLEEN TRUST, DEC'D (KGC) CONE, RANNY LEE CONE, TOMR CONE, TOMR SPIRAL, INC. SSIPAL, INC. SSIPAL, INC.	AUVENSAMIE CHILDREN'S GOORE, KATHEEN TRUST, DEC'D (KGC) GOORE, KATHEEN TRUST, DEC'D (KGC) GOORE, RAMOY LEE GOORE, TOM R. GOORE,	DALADENSING CHLIDDENS CORE, KATHLEEN TRUST, DECTD (KGC) CORE, KENNETHG. CORE, KENNETHG. CORE, TON R CORE, TON R CO	WAAVENSHINE CHILDRENS CONE: KATHEEN TRUST, DEC'D (KGC) CONE: RANDY LEE GOOKE: RANDY LEE SACRAMENTO PARTNERS LMITED SACRAMENTO PARTNERS LMITED SSIPAL, INC. SSIPAL, INC.	VATES PETROLEUM CORPORATION VATES PETROLEUM CORPORATION	NEARBURG EXPLORATION COMPANY SACRAMENTO PARTNERS LIMITED SPIRAL, INC. VIOIT, MILNA EVELYN VATES DRILLING COMPANY
0.599601 0.399734 0.599601 0.599601		0.312742 0.206482 0.312742 0.312740 0.312740 0.312740 0.312740 0.300810 0.300810 0.300810 0.300810 0.3004110 0.394110 0.394110 0.394110	0,7445 0,7447 1,117310 1,117310 0,372437 1,117310 1,117310 1,177360 1,396640 1,407990 1,407990 1,407990 1,407990	0.73642 1.10489 1.10484 1.10486 1.104860 0.368321 1.104970 1.386321 1.386230 1.3862490 1.382490 1.382490 1.382490	1.104864 1.104864 1.104864 1.104864 1.104860 1.104860 1.104860 1.381210 1.3812400 1.3824300 1.392430 1.392430	1.156058 0.770705 1.156058 0.385353 1.445080 1.4450820 1.456820 1.456820 92.173106	48.229197 25.000000 75.000000	25.000000 3.125000 3.125000 12.500000 0.837500
0.599601 OPERATING 0.399734 IGREEMENT 0.599601 DAGGER ZW #1 0.599601 SECTION 30: SW/4	AGREEMENT AGREEMENT CONOCO INC. 3) SECTION 30: SE/4 401-190-F 12-1-1987 401-190-F 12-1-1987					<u>, , , , , , , , , , , , , , , , , , , </u>	000PERATING 01AGREEMENT BOYDX STATE COM #2 SECTION 28: SW/4 402-104-E	

TR TRACT DESCRIPTION AC	ACRES	SEBMAL NUMBER AND EXTRATION DATE	LESSEE OF RECORD AND PERCENTAGE	BASIC ROYALTY AND PERCENTAGE		OVERCIPING ROWATTY STATES	WORKING INTEREST	REFERENCE
			CLIFFORD CONE			PHOBANDRY, T & EAVE THE A	EDD4000 CONE, RANDY LEE	0.199867 403-22-E
			TOM R. CONE FAMILY I ROST	1.142224			CONE, TOM R. MCCOWN, CATHIE CONE	0.599601
			KENNETH G. CONE				SACRAMENTO PARTNERS LIMITED	0.755592
· · · · ·			D C TRUST, MARILYN J. CONE		-		TY YATES PETROLEUM CORPORATION	0.755592
			MARATHON OIL COMPANY					01.71 BOL
			SACKAMENTO PARTNERS LIMITED					
			YATES PETROLEUM CORPORATION	1.4-38304 85.050908				
53 81.39 TOWNSHIP 19 SOUTH,	4.069500	S.P. BOHNSON, IR, ETAL	CATHIE CONE MCCOWN	_	D	NIE OF	- A.A.A.A.A.A.A.A.A.A.A.A.A.A.A.A.A.A.A.	
SECTION 30: LOT 4		FOE-HABP	KATHLEEN CONE TRUST			WSON NEW CHAMPERS (1997)	UNKAT CONE, KATHLEEN TRUST, DECD (BOD)	
(SW/ASW/A), SE/ASW/A			CLIFFORD CONE	1.142224	•		10.000	
			CLIFFORD CONE FAMILY TRUST	1.142224		BARRIER BERNERER	P 121080 CONE, TOM R.	0.599601
			KENNETH G. CONE	1,142224			MARKS OIL INC.	5.625690
			KATHLEEN CONE TRUST	1.142224			SACRAMENTO PARTNERS LIMITED	0.755592
			D C TRUST, MARILYN J. CONE	0.849063			SPIRAL INC.	0.755592
			SACRAMENTO PARTNERS LTD	1.439384				N7CC07.M
			SPIRAL, INC.	1.439384				
	40.885000	MANUTERALS	VATES PETROLEUM CORPORATION	100.0000001				
	-	NELENAL-4-B, COVERT, KUTH K.	CITIES SERVICE OIL & GAS CORPORATIO	TIC 100.000000				
	16.312750	NUMERICALS						
	16.312750	18.312750 MARKERALS NUMBER 4-4-B, COVERT, RUTH K.				「「「「「「「」」」」「「「」」」」」」」」」」」」」」」」」」」」」」」」		
	16.312750	MANAHAAAS Malaraa-a-B, Covert, Ruth K. Manahaa-a-B, Covert, Ruth K.	MARATHON OIL COMPANY	100.000000				
	18.312750 9.156375 9.156375	18 12750 INNEEDALS 19 135375 INNEEDALS 19 135375 INNEEDALS 19 136375 INNEEDALS 19 136375 INNEEDALS 19 136375 INNEEDALS 19 136375 INNEEDALS 19 136375 INNEEDALS 19 136375 INNEEDALS	WARAYHON OIL COMPANY DEPCO, INC.	100,000000				
	9.136375	nimeranu: Nimeranu: A.B. Covert, Ruthk Nimeranu: A.B. Covert, Ruthk Nimeranu: A.B. Covert, Ruthk Nimeranu: A.B. Covert, Ruthk	DEPCO, INC.	000000000				
	16.312750 9.156375 9.186375	Nimeranu. Nimeranu. Nimeranu. Nimeranu. Nimeranu. Nimeranu. Nimeranu. Nimeranu.	DEPCO, INC.	100,000000				
	16.312750 9.156375 9.156375	Nameraku: Nameraku: A.B., Covert, Ruthk Nameraku: A.B., Covert, Ruthk Nameraku: A.B., Covert, Ruthk Nameraku: A.B., Covert, Ruthk	DEPCO, INC.	100:000000 100:0000000				
		Nimeranu. Nimeranu. Nimeranu. Handrau. Nimeranu. Nimeranu. Nimeranu. Nimeranu. Handrau. Nimeranu. Nimeranu. Nimeranu. Handrau. Nimeranu. Handrau. Nimeranu. Handrau. Handrau. Handrau. Handrau. Handrau. Handrau. Handrau. Handrau. Handrau. Handrau. Handrau. Handrau. Handrau. Handrau. Handrau. Handrau. Handrau. Handrau. Handrau. Handrau. Handrau. Handrau. Handrau. Handrau. Handrau. Handrau. Handrau. Handrau. Handrau. Handrau. Handrau. Handrau. Handrau. Handrau. Handrau. Handrau. Handrau. Handrau. Handrau. Handrau. Handrau. Handrau. Handrau. Handrau. Handrau. Handrau. Handrau. Handrau. Handrau. Handrau. Handrau. Handrau. Handrau. Handrau. Handrau. Handrau. Handrau. Handrau. Handrau. Handrau. Handrau. Handrau. Handrau. Handrau. Handrau. Handrau. Handrau. Handrau. Handrau. Handrau. Handrau. Handrau. Handrau. Handrau. Handrau. Handrau. Handrau. Handrau. Handrau. Handrau. Handrau. Handrau. Handrau. Handrau. Handrau. Handrau. Handrau. Handrau. Handrau. Handrau. Handrau. Handrau. Handrau. Handrau. Handrau. Handrau. Handrau. Handrau. Handrau. Handrau. Handrau. Handrau. Handrau. Handrau. Handrau. Handrau. Handrau. Handrau. Handrau. Handrau. Handrau. Handrau. Handrau. Handrau. Handrau. Handrau. Handrau. Handrau. Handrau. Handrau. Handrau. Handrau. Handrau. Handrau. Handrau. Handrau. Handrau. Handrau. Handrau. Handrau. Handrau. Handrau. Handrau. Handrau. Handrau. Handrau. Handrau. Handrau. Handrau. Handrau. Handrau. Handrau. Handrau. Handrau. Handrau. Handrau. Handrau. Handrau. Handrau. Handrau. Handrau. Handrau. Handrau. Handrau. Handrau. Handrau. Handrau. Handrau. Handrau. Handrau. Handrau. Handrau. Handrau. Handrau. Handrau. Handrau. Handrau. Handrau. Handrau. Handrau. Handrau. Handrau. Handrau. Handrau. Handrau. Handrau. Handrau. Handrau. Handrau. Handrau. Handrau. Handrau. Handrau. Handrau. Handrau. Handrau. Handrau. Handrau. Handrau. Handrau. Handrau. Handrau. Handrau. Handrau. Handrau. Handrau. Handrau. Handrau. Handrau. Handrau. Handrau. Handrau. Handrau. Handrau. Handrau. Handrau. Handrau. Handrau. Handrau. Handrau.	DEPCO, INC.	0000001201				
		Nameraju 4. B. Covert, Ruth K. Nameraju 4. B. Covert, Ruth K. Nameraju 4. B. Covert, Ruth K. Nameraju 4. B. Covert, Ruth K.	DEPOD, INC.	100,000000				
	9,1563751 9,1563751 9,1563751 9,1563751 9,1563751	Nimeranu. 1995-1994 - B. Covert, Ruthk. 1995-1995 1996-1994 - B. Covert, Ruthk. 1996-1994 - B. Covert, Ruthk.	DEPCO, INC.	0000001201				
	9,1581750 9,1581751 9,1383751	Nameraju 4. B. Covert, Ruth K. Nameraju 4. B. Covert, Ruth K. Nameraju 4. B. Covert, Ruth K. Nameraju 4. B. Covert, Ruth K.	DEPCO, INC.	100:000000				
	9 1382750 1 1382751 1 1382751 1	Namerajus Naisora, 4.8. concert, ruthk Naisora, 1.8. concert, ruthk Naisora, 4.8. concert, ruthk Naisora, 4.8. concert, ruthk	DEPCO, INC.	100,00000			- -	
		Manderau 4.B. Covert, Ruth K. Maraka 4.B. Covert, Ruth K. Maraka 4.B. Covert, Ruth K. Maraka 4.B. Covert, Ruth K.	DEPCO, INC.	100,000000				
	9 1863751 9 1863751 9 1863751 9 1863751 9	Marenda 4.B. Covert, Ruth K. Marenda 4.B. Covert, Ruth K. Marenda 4.B. Covert, Ruth K. Marenda 4.B. Covert, Ruth K.	DEPCO, INC.	1002000000				
	9 1863751 9 1863751 9 1863751 9 1863751 9 1863751 9 1863751 9 1863751	Marenda, 4.B. Covern, Ruth K. Marenda, 4.B. Covern, Ruth K. Marenda, 1.B. Covern, Ruth K. Marenda, 4.B. Covern, Ruth K.	DEPCO, INC.	1002000000				
	9 1362750 9 1363751 9 1363751 9 1363751	Nimeranu. Kiingasalis Nimeranu 4.8. covert, ruth K Nimeranu Nimeranu 4.8. covert, ruth K	DEPCO, INC.	000000 101 100 100 100 100 100 100 100 1				
	9,1883751 9,1883751 9,1883751 9,1883751 9,1883751 9,1883751 9,1883751 9,1883751 9,1883751 9,1883751 9,1883751 9,1883751 9,1883751 9,1883751 9,1883751 9,1883751 9,1883751 9,1883751 9,1883751 9,1883751 9,1883751 9,1883751 9,1883751 9,1883751 9,1883751 9,1883751 9,1883751 9,1883751 9,1883751 9,1883751 9,1883751 9,1883751 9,1883751 9,1883751 9,1883751 9,1883751 9,1883751 9,1883751 9,1883751 9,1883751 9,1883751 9,1883751 9,1883751 9,1883751 9,1883751 9,1883751 9,1883751 9,1883751 9,1883751 9,1883751 9,1883751 9,1883751 9,1883751 9,1883751 9,1883751 9,1883751 9,1883751 9,1883751 9,1883751 9,1883751 9,1883751 9,1883751 9,1883751 9,1883751 9,1883751 9,1883751 9,1883751 9,1883751 9,1883751 9,1883751 9,1883751 9,1883751 9,1883751 9,1883751 9,1883751 9,1883751 9,1883751 9,1883751 9,1883751 9,1883751 9,1883751 9,1883751 9,1883751 9,1883751 9,1883751 9,1883751 9,1883751 9,1883751 9,1883751 9,1883751 9,1883751 9,1883751 9,1883751 9,1883751 9,1883751 9,1883751 9,1883751 9,1883751 9,1883751 9,1883751 9,1883751 9,1883751 9,1883751 9,1883751 9,1883751 9,1893751 9,1893751 9,1893751 9,1893751 9,1893751 9,1893751 9,1893751 9,1893751 9,1893751 9,1893751 9,1893751 9,1893751 9,1893751 9,1893751 9,1893751 9,1893751 9,1893751 9,1893751 9,1893751 9,1893751 9,1893751 9,1993751 9,1993751 9,1993751 9,1993751 9,1993751 9,1993751 9,1993751 9,1993751 9,1993751 9,1993751 9,1993751 9,1993751 9,1993751 9,1993751 9,1993751 9,1993751 9,1993751 9,1993751 9,1993751 9,1993751 9,1993751 9,1993751 9,1993751 9,1993751 9,1993751 9,1993751 9,1993751 9,1993751 9,1993751 9,1993751 9,1993751 9,1993751 9,1993751 9,1993751 9,1993751 9,1993751 9,1993751 9,1993751 9,1993751 9,1993751 9,1993751 9,1993751 9,1993751 9,1993751 9,1993751 9,1993751 9,1993751 9,1993751 9,1993751 9,1993751 9,1993751 9,1993751 9,1993751 9,1993751 9,1993751 9,1993751 9,1993751 9,1993751 9,1993751 9,1993751 9,1993751 9,1993751 9,1993751 9,1993751 9,1993751 9,1993751 9,1993751 9,1993751 9,1993751 9,1993751 9,1993751 9,1993751 9,1993751 9,1995751 9,1995751 9,19957551 9,19957555755555555555555	Nimeranu 4. B. Covern, Ruth K. Nimeranu 4. B. Covern, Ruth K. Nimeranu 4. B. Covern, Ruth K. Nimeranu 4. B. Covern, Ruth K.	DEPCO, INC.	1002000000				
	9,1362750 9,1363751 9,1363751 9,1363751 9,1363751 9,1363751	Nimeraju 1. 1. 1. 1. 1. 1. 1. 1. 1. 1. 1. 1. 1.	DEPCO, INC.	100,000000				
		Marenda, 4.B. Covern, Ruthk. Marenda, 4.B. Covern, Ruthk. Marenda, 4.B. Covern, Ruthk. Marenda, 4.B. Covern, Ruthk.	DEPCO, INC.	1001000000				
		Mareadou 4-B, Covesti, Ruthik, Mareadou 4-B, Covesti, Ruthik, Mareadou 4-B, Covesti, Ruthik, Mareadou 4-B, Covesti, Ruthik, Mareadou 4-B, Covesti, Ruthik,	DEPCO, INC.	100.000000				
		Marenda, 4.B. Covert, Ruth K. Marenda, 4.B. Covert, Ruth K. Marenda, 4.B. Covert, Ruth K. Marenda, 4.B. Covert, Ruth K.	DEPCO, INC.	100.000000				
	9 186375 9 186375 9 186375 9	Marenda, 4.B. Covern, Ruthk. Marenda, 1.B. Covern, Ruthk. Marenda, 1.B. Covern, Ruthk. Marenda, 4.B. Covern, Ruthk.	DEPCO, INC.	100.000000				
	9 1362750 9 136375750 9 136375750	Nimeraju 4. B. Covert, Ruth K. Nimeraju 4. B. Covert, Ruth K. Nimeraju 4. B. Covert, Ruth K. Nimeraju 4. B. Covert, Ruth K.	DEPCO, INC.	100,000000				
	9 1362750 9 136375750 9 136375750 7 136375750 7 136375750	Namerajus Naisora, 4.8. covert, ruthk Naisora, 4.8. covert, ruthk Naisora, 4.8. covert, ruthk Naisora, 4.8. covert, ruthk	DEPCO, INC.	1002000000				





Susan Vierra 1/24/04

9e	90	9c	9b	9a	9	8	7	6b	6a	6	5g	5f	5e	5d	5c	55	5a	ĊIJ	4b	4a	4	3d	<u>Зс</u>	:3b	За	ယ	2	1f	1e	1d	1c	1b	1a		NORTH
40.00	40.00	80.00	160.00	40.00	120.00	41.22	80.00	80.00	40.00	80.00	80.00	80.00	120.00	40.00	121.27	40.00	80.00	80.00	40.00	80.00	40.00	40.00	40.00	40.00	40.00	80.00	160.00	160.00	80.00	40.00	40.00	40.00	40.00	80.00	DAGGER D
Federal	Fee	Fee	Fee	Fee	Federal	Federal	Federal	Federal	Federal	Federal	Federal	Federal	Fee	Fee	Fee	State	State	State	State	State	State	State	State	State	State	State	State	State	NORTH DAGGER DRAW OFFER FENN UNIT						
35	34	33	32a	32	31	30	29	28	27	26	25	24	23	22a	22	21	20	19	18	17	16	15	14	13	12	11a	11	10c	10b	10a	10	9h	06	9f	
80.00	20.00	20.00	40.00	80.00	20.00	20.00	120.00	40.00	40.00	80.00	40.00	40.00	40.00	40.00	40.00	40.00	40.00	10.00	10.00	20.00	40.00	121.30	41.27	41.24	41.21	40.00	80.00	40.00	40.00	80. <u>0</u> 0	40.00	40.00	40.00	40.00	
Fee	Fee	Fee	Fee	Fee	Fee	Fee	Fee	Fee	Fee	Fee	Fee	Fee	Fee	Fee	Fee	Fee	Fee	Fee	Fee	Fee	Fee	Fee	Fee	Fee	Fee	Federal	Federal	Federal							
						53 81.39	52 81.37		50f 120.00		_														_					38a 20.00				U	
						39 Fee																													
Total		Fee	State	Federal	Lease			<u>a</u>	<u> </u>	<u> </u>		<u>.</u>	<u>.</u>	<u><u> </u></u>	<u> </u>		,																		
5612.95		2767.78	1040.00	1805.17	Acres																										÷				Page 2
100.00%		49.31%	18.53%	32.16%	Percent																														

NORTH DAGGER DRAW UPPER PENN UNIT

•

Exhibit "A"

	0.099103 OPERATING 0.099103 AGREEMENT 0.099103 AMOLE AMN ST COM 1	ZABLTHA TRUSTEE 0:4 50000 BELLO, ERNIE 0. BROWN BROTHERS HARRIMAN TRUST 0. BUNN, FRANCES B. 0.	12.500000 INCRMAN, EUZ	100.000000 COMMISSIONER OF PUBLIC LANDS	VATES PETROLEUM CORPORATION	40,000000 LG-BEA, COOUHEA, ONL, ETAL NM-402-104-B STATE-HBP	TOWNSHIP 19 SOUTH, RANGE 25 EAST, NMPM	3a 40.00
	AGREEMENT BOYD X SECTION 16: N/2 402-104-C 2-11-1974				YATES PETROLEUM CORPORATION	LG-384, COQUERA COR, NM-402-104-B STATE - HBP	1	8 8
	AGREEMEN BOYD X SECTION 18 402-104-C		12.50000 NOVE 1		YATES PETROLEUM CORPORATION	L-1987, COQUINA COL. NIM-402-104-A STATE - HBP	1	180.00
		ļ	12.500000	COMMISSIONER OF PUBLIC	YATES PETROLEUM CORPORATION	160.000000 E-10152, MONSANTED COMPANY NM-402-104 STATE - HBP		11 160.00
	5.000000 (OPERATING 5.000000 AGREEMENT BOYD X STATE COM #2 SECTION 29: SW/4 402-104-E		12.500000 MOME	COMMAISSIONER OF PUBLIC LAND	YATES PETROLEUM CORPORATION	E-10167, MONSAGTO NM-402-104 STATE - HBP		1e 80.00
	0.033123 AGREATING 0.033123 AGREATING 0.033123 BOYD X ST COM 10 0.045212 BOYD X ST COM 10 0.045212 BCCTION 16: SE4 7 501442 AC-104-U 8: 25-1985 0.045123 AGREATING 10: 425-1985 0.045123 AGREA	ļ	12.500000 (NOME	COMMAINSSIONER OF	YATES PETROLEUM CORPORATION	40.00000 E-16457, MONSATATO COMPANY NA-402-104 STATE - HBP	TOWNSHIP 19 SOUTH, RANGE 25 EAST, NMPM SECTION 18: SE/ASE/4	14 40.00
	0.03304 (APEEATING 0.03304 (APEEANT 0.03304 (BOYD X ST COM 10 7.50000 SECTION 16: SE4 0.03304 (42:104-U 8:25-1985 1.042586 1.042586 1.043924 1.043924 1.043924 1.043924		12.50000 NOVE 14 14	ŝ	YATES PETROLEUM CORPORATION			16 40.00
DESCRIPTION VATES PETROLEMA CONFORMATION IND PERCENTAGE Mail relation of the second of the se	0.033140)OPEA/TING 0.033140) AGREEMENT 0.033140) BOYD X ST COM 10 0.0106570 SECTION 18: SE/4 0.006570 7.620133 7.620133 7.620133 7.633140 1.632271 1.632272			8	YATES PETROLEUM CORPORATION		TOWNSHIP 18 SOUTH. RANGE 25 EAST, NNPM SECTION 16: NW/ASE/4	tb 40.00
OF LANDS ACRES SHOAL NUMBER and LESSER TO MADE AND PERCENTAGE OF LANDS EDPRIATION DATE AND PERCENTAGE AND PERCENTAGE TOWNSHIP 19 SOUTH, RANGE 25 EAST, NAPA 80.000000 [E-INFIG) NOLSMEND COMPANY YATES PETROLEUM CORPORATION 100.00000 SECTION 16 E2/RE4 NOLSMEND NOLSMEND COMPANY YATES PETROLEUM CORPORATION 100.00000 SECTION 16 E2/RE4 STATE - HBP NOLSMEND 100.00000	0.069103 (ACREMENT 0.069103 (ACREMENT 0.069103 (ACREMENT 0.046551 SECTION 16: SN/4 0.046551 SECTION 16: SN/4 0.046517 0.046517 0.046517 0.046517 0.046513 0.046513 0.046513 0.046513 0.046513 0.046513 0.046513 0.046513 0.046513 0.046513 0.046513 0.046513 0.046513 0.046513 0.046513 0.046513 0.046513 0.046513 0.046513 0.046513 0.046513 0.046513 0.046513 0.046513 0.046513 0.046513 0.046513 0.046513 0.046513 0.046513 0.046513 0.046513 0.046513 0.046513 0.046513 0.046513 0.046513 0.046513 0.046513 0.046513 0.046513 0.046513 0.046513 0.046513 0.046513 0.046513 0.046513 0.046513 0.046513 0.046513 0.046513 0.046513 0.046513 0.046513 0.046513 0.046513 0.046513 0.046513 0.046513 0.046513 0.046513 0.046513 0.046513 0.046513 0.046513 0.046513 0.046513 0.046513 0.046513 0.046513 0.046513 0.046513 0.046513 0.046513 0.046513 0.046513 0.046513 0.046513 0.046513 0.046513 0.046513 0.046513 0.046513 0.046513 0.046513 0.046513 0.046513 0.046513 0.046513 0.046513 0.046513 0.046513 0.046513 0.046513 0.046513 0.046513 0.046513 0.046513 0.046513 0.046513 0.046513 0.046513 0.046513 0.046513 0.046513 0.046513 0.046513 0.046513 0.046513 0.046513 0.046513 0.046513 0.046513 0.046513 0.046513 0.046513 0.046513 0.046513 0.046513 0.046513 0.046513 0.046513 0.046513 0.046513 0.046513 0.046513 0.046513 0.046513 0.046513 0.046513 0.046513 0.046513 0.046513 0.046513 0.046513 0.046513 0.046513 0.046513 0.046513 0.046513 0.046513 0.046513 0.046513 0.046513 0.046513 0.046513 0.046513 0.046513 0.046513 0.046513 0.046513 0.046513 0.046513 0.046513 0.046513 0.046513 0.046513 0.046513 0.046513 0.046513 0.046513 0.046513 0.046513 0.046513 0.046513 0.046513 0.046513 0.046513 0.046513 0.046513 0.046513 0.046513 0.046513 0.046513 0.046513 0.046513 0.046513 0.046513 0.046513 0.046513 0.046513 0.046513 0.046513 0.046513 0.046513 0.046513 0.046513 0.046513 0.046513 0.046513 0.046513 0.046513 0.046513 0.046513 0.046513 0.046513 0.046513 0.046513 0.046513 0.046513 0.046513 0.046513 0.046513 0.046513 0.046513 0.046513 0.046513 0.046513 0.046513 0.046513 0.046513 0.			<u>§</u>	VATES PETROLEUM CORPORATION			1 40 8
DESCRIPTION ACRES JAHOA NUMBERARIU LESSEE OF RECORD DISCIPLIFICATION OF LAND FROENTAGE AND PERCENTAGE AND PERCENTAGE AND PERCENTAGE AND PERCENTAGE	20.000000 OPEATING BAREEMENT BARD X SECTION 16: N2 402-104-C 2-11-1974	ž	12.500000 NGNE	100.000000 COMMISSIONER OF PUBLIC LANDS	YATES PETROLEUM CORPORATION		TOWNSHIP 19 SOUTH, RANGE 25 EAST, NMPM SECTION 16: E/2NE/4	80.00
		ALING WORKING INTEREST	OVERRIDING ROY AND PERCENTAG	BASIC ROYALTY AND PERCENTAGE	LESSEE OF RECORD AND PERCENTAGE	ACRES SERIAL NUMBER AND	T DESCRIPTION S OF LANDS	TR TRACT # ACRES

میں بولاً

														*			8			*			ť		·					*7
·····														40.00 T			10.70			40.00			20.52 (0.77) -	1						ACRES
													SECTION 17: NW/4NE/4	TOWNSHIP 19 SOUTH, RANGE 25 EAST, NMPM	·		SECTION 18: NE/4SE/4	TOWNSHIP 10 SOUTH		TOWNSHIP 19 SOUTH, RANGE 25 EAST, NMPM SECTION 18: SW/4SW/4			RANGE 25 EAST, NMPM SECTION 18: SE/ASW/4							OF LANDS
5.000000 MARSHALL & W		3.750000 DON PHILLES A NM-403-68 FEE - HBP	2.5000001R. R. HINNGE ES NM. 403-5R FEE - HBP	NM-403-50 FEE - HBP	FEE - HBP	2.500000 FLOYD CHILDRE	1.2500001L J. MARSHALL		1.250000 CA LAND & CAT		10.000000 CURUELLAE SUIV.AID, ETAL NAL-403-5C	_	FEE - H8P	10.000000 ROY E. GLASS, ETUX	-			40 mmonil C. AR4 CONTRANA OIL ETAL		40,00000001145-6004, COMMENTATION, ETAL NAM-402-104-89 STATE - H897			NAL 402-1048 STATE - HBP							EXPRIATIONS
IBASTON, INC. / CONOCO	ODE FICO SUPERIOR FOUNDATION / CONOC NM-403-5T FEE - HBP	DON PHILIPS & ASSOCIATES / CONOCO NM-403-88 FEE - HBP	r. r. hinge essiate / conoco NM-403-57 Fee - HBP		FEE - HBP CLARENCEE MINKLE, ETUX/CONOCO	FLOYD CHRUSPESS, ETUX / CONOCO			CA LAND & CATTLE CO. / CONOCO				-					MA OIL ETAL						A OII FTAI						
SOUTHWEST ROYALTIES, INC.	TATES PETROLEUM CONPORTION	YATES PETROLEUM CORPORATION	VATES PETROLEUM CORPORATION		YATES PETROLEUM CORPORATION	VATES PETROLEUM CORPORATION			TRUST Q UWI/O PEGGY A VATES	ESTATE OF LILLIE M. VATES VATES, JOHN A.	YATES FE INVLEYM CONFORMININ YATES DRILLING COMPANY SHARBRO OIL LIMITED COMPANY	TATES, JUTINA.	SHANDRO OR LIMITED COMPANY ESTATE OF LILLIE M. YATES	YATES PETROLEUM CORPORATION YATES DRILLING COMPANY				YATES PETROLEUM CORPORATION						VATES PETROLEUM CORPORATION						AND PERCENTAGE
100 000000 HHLLPS, DONE ASSOCIATES QUETTO SUPERIOR FOUNDATION R. R. HINRUE COMPANY, INC. PARIMON, HELEN CHARE TRUST RADULE, MARY G. RODLE, GAYLE GLASS SARTORI, JENNA HINGE SUNKTOR J. JENNA HINGLE SUNKTOR J. JENNA HINGLE			MARSHALL & WINSTON, INC. MARSHALL & WINSTON, INC. MARSHALL CLARIBELY. TRUST		100.000000 LANGFORD, JEFFERSON MILVER	100.000000 KINCAD, HJGH M.	エエヨ	HINDLE CHARLES E	4 165667 HARPER, B.W. 100.000000 HINKLE LWING TRUST	EW	ខន្ធ	4. 1999001 CHARDANE ET NOVENTIEGE FANTINES	222	75.000000 BECK, RAY HALL 8.333333 BOWEN, BETTIANNE H, LIVING				100,000000 COMMISSIONER OF PUBLIC LANDS						100.000000 COMMISSIONER OF PUBLIC LANDS					· · · · · · · · · · · · · · · · · · ·	AND PERCENTAGE
	0.073240		1000000		0.150200	0.214840 HA TAY AND	0.186310		0.19310		0.520830 LUESCOMPLE CHUR STE CHAMPLESS	0 30030 FREEMAN ANGE AND BANKS	0 104170 DAWSON VENERAL	0.49400 CANRENS JOILE DECKING SAVE				12 SOOD NORWAY, FLUX ARE IN MANAGED ST					A CONTRACTOR AND A CONTRACTOR A	12 SOODO NOBHAN ELIZABETH STRUSTER TA						PARALEXUE NAVE
												UZ: TROI VAITES PETROLEUM CORPORATION	D 10073 TRUST Q UW/D PEGGY A. YATES	SUBJECT COLUMBIA RIVER RESOURCES, INC.	OLIVER, WILLIAM B. TRUST UMIT PETROLEUM COMPANY YATES PETROLEUM CORPORATION	HODGE, SANFORD J., III KELLER, BETSY H. KELLER, BEYSLORATION COMPANY	STORE SPROWN BROTHERS HARRIMAN TRUST BUNN, FRANCES B. SCH. ELSIE G. HOLDEN, TESTAMENTARY	VATES PETROLEUM CORPORATION BELLO, ERNIE	UNIT PETROLEUM COMPANY	LEODOD BROWN BROTHERS HARRIMAN TRUST	UNIT PETROLEUM COMPANY YATES PETROLEUM CORPORATION	OLIVER, WILLIAM B. TRUST	DECKER BROWN BROTHERS HARRIMAN TRUST	VATES PETROLEUM CORPORATION	VAN VRANKEN EREFISION	CUVER, WILLIAM B. TRUST	KELLER, BETSYH MOORE, CHARLES CLINE	HODGE, JOSEPH R. HODGE, SANFORD J., III KAWASAKI DR ISAAC A	GOODNOW, DAVID	
- 													2.083330 403-5-W 9-30-1982 4 189670 403-5-AA 7-1-1922	12.500000 OPERATING 2.083330 AGREEMENT 2.083330 SECTION 17- NEW	0.033140 24.522231 0.033140 37.653272	0.005524 402-104-U 8-25-19 0.016570 37.620133	0.033140 AGREEMENT 0.033140 BOYD X ST COM 10 0.016570 SECTION 16: SE/4	81.171545 0.033140 OPERATING	0.099103 SECTION 16: SW/4 18.332940 402-104-H 2-15-19 0.099103	0.099103 AGREEMENT 0.099103 AMOLE AMN ST COM 1	35, 181100 59,962691 0 069101 (DEEPATING	0.100038 402-104-H 2-15-1983 0.250094	0.100038 AGREEMENT 0.100038 AMOLE AMN ST COM 1	63.598282 0.100038 OPERATING	0.247757 34.832590 0.069103	0.099103	0.049551 0.247757	0.016517 0.016517 0.069103	0.049651 SECTION 16: SW/4 0.148654 402-104-H 2-15-1993 0.099103	

TR TR		t 8													<u> </u>	40.00									
ACRES OF LANDS		80.00 TOWNSHIP 19 SOUTH RANCE 25 EAST, NMPM SECTION 17: SZNE/4			-											1	RANGE 25 EAST, NMPM SECTION 17: NE/4NE/4								
ACRES S		20.000000 R	20.000000		2.500000 Q	2.500000	TIZ	5.000000 F	5.000000 Q	5.000000	7.500000 D	2.500000 Q	10.0000000 M			10.000000 R	71 Z	10.000000 0		1.250000 C	1 250000 I.	2.500000 F	2.500000	2.500000 P	3.750000 0
Serual Markaber And Exprision date		oroye (199455, ETUX NM-405399 Fee - 1497	CORDERIANA, KINCAID, ETAL NIM-40302	#- (CA LINERAGATTLE CO. / CONOCO NIM-40828	J. MAREMALL, ETUX / CONOCO	N-403-807 EE - H997	NIN-403-22 NIN-403-22 NIN-403-22	CLARGEDE E. HINKLE, ETUX / CONOCO	5.000000 R. R. HUNGERESTATE / CONOCO	ON PREMERS & ASSOCIATES / CONOCO M-408423 FF - 14927	2.500000 QUETROSSUPERIOR FOUNDATION / CONOC NML40368 FEE - HEP	MARSHOUL AS WINSTON, INC. / CONOCO			OY E. CHARSS, ETUX	NM-40859 FEE - HBP	CORD erna S A. KINCAID, ETAL	EE - HAP	0 CA LABBEICATTLE CO. / CONOCO NM-40358	J. MARSHALL, ETUX/CONOCO	FLOYD CAREDRESS, ETUX / CONOCO	CLARENCE E. HINKLE, ETUX / CONOCO	R. R. HUNDLE ESTATE / CONOCO	TON MANY THE ACCOUNTED / TONIOOD
LESSEE OF RECORD AND PERCENTAGE		YATES PETROLEUM CORPORATION YATES DRILING COMPANY SHARRO OLLIMITED COMPANY ESTATE OF LULIE M. YATES YATES, JOHN A. TATES TRUST OLUMIO PEGGY A. YATES	VATES PETROLEUM CORPORATION VATES DRILLING COMPANY SHABBBO OIL I MITED COMPANY	SHARBRO OLL LIMITED COMPANY ESTATE OF LILLE M. YATES YATES, JOHN A TRUST O LIMNO PEGGY A YATES	VATES PETROLEUM CORPORATION	VATES PETROLEUM CORPORATION		YATES PETROLEUM CORPORATION	YATES PETROLEUM CORPORATION	VATES PETROLEUM CORPORATION	VATES PETROLEUM CORPORATION	C VATES PETROLEUM CORPORATION	SOUTHWEST ROYALTIES, INC.			YATES PETROLEUM CORPORATION	YATES DRILLING COMPANY SHARBRO OIL LIMITED COMPANY ESTATE OF LILLE M. YATES YATES, JOHN A	YATES PETROLEUM CORPORATION	SHARBRO OIL LIMITED COMPANY ESTATE OF LILLIE M. YATES YATES, JOHN A TRIIST OILWYD PEGGY A YATES	VATES PETROLEUM CORPORATION	YATES PETROLEUM CORPORATION	YATES PETROLEUM CORPORATION	YATES PETROLEUM CORPORATION	YATES PETROLEUM CORPORATION	
		75.000000 8.333333 4.166667 4.166667 4.1666667 4.166666	75.000000 8.333333 4 186867	4, 160867 4, 160867 4, 160867	100.000000	100.000000		100.000000	100.000000	100.000000 MAHFC	100.000000	100.000000 MCQUID	100,000000			75.000000		-+		100.000000	100.000000	100.000000	100.000000	100.000000	
BASIC ROYALTY AND PERCENTAGE	SCOTT, KENNA CARTER SWOPE, JAMES R. TIRNER, GAYLE ELIZABETH L. VAN WINKGE, JOANNE D. YATES BROTHERS	CAR	CHILDRESS, SHIRLEY CRANFORD, JO ALICE CURRY, ALFRED FOY, IV	RESS		HINALE, JAMAGS LISLE	HOWELL, JAMES H. & BETTY R. HOWELL, SHIRLEY M.	KINCAID, HUGH M. LANDSHEFT, RICHARD H., JR.	LANGFORD, JEFFERSON MILNER	MANFOOD, EDDIE M. & VALERIE MARSHALL & WINSTON, INC. MARSHALL & WINSTON, INC.	MCCAW, WILLIAM JACK MCDONALD, JACK SCOTT MCDONALD, JAMES C., JR.	MCQUIDPY COMM. & ENERGY, INC. MEDFORD, CYDNEY MCDONALD PATTERSON, RANDY G.	DIFILIES, DON & ASSOCIATES QUETICO SUPERIOR FOUNDATION R. R. HINGLE COMPANY, INC. RABURN, MARGARET SWOPE RAND, HELEN CHASE TRUST	RIDDLE, MARY (S. ROCHE, GAYLE GLASS SARTORI, JENNA HINKLE SAUNDERS, ALLISON CLAIRE C.	SCHAFER, THEUMA M. SCOTT, KENNA CARTER SWOPE, JAMES R. TURNER, GAYLE ELIZABETH L.	VATES BECK	BOWEN, BETTIANNE H, L CARTER, MICHAEL T. CARTER, STERLING MAR CAUNAPE PROPERTIES P	CHILDRESS, SHIRLEY CRANFORD, JO ALICE	OURR Despi Ellis, Harp	HINKLE LIVING TRUST HINKLE, CHARLES E	HINGLE, KRISTEN HOWELL, JAMES H. & BETTY R.	KIN	LANGFORD, JEFFERSON MILNER LANGFORD, LOU ANN	MA	
AND PERCENTAGE	0.104170 0.107420 0.185300 0.072240 0.781250	0.104170 0.43040 0.104170 0.104170 0.104170 0.214640 0.224640 0.224640 0.224640 0.224640 0.224640 0.224640 0.224640 0.224640 0.224640 0.224640 0.224640 0.224640 0.224640 0.224640 0.224640 0.224640 0.224640 0.224640 0.224640 0.224640 0.224640 0.224640 0.224640 0.224640 0.224640 0.224640 0.224640 0.224640 0.224640 0.224640 0.224640 0.224640 0.224640 0.224640 0.224640 0.224640 0.224640 0.224640 0.224640 0.224640 0.224640 0.224640 0.224640 0.224640 0.224640 0.224640 0.224640 0.224640 0.224640 0.224640 0.224640 0.224640 0.224640 0.224640 0.224640 0.224640 0.224640 0.224640 0.224640 0.224640 0.224640 0.224640 0.224640 0.224640 0.224640 0.224640 0.224640 0.224640 0.224640 0.224640 0.224640 0.224640 0.224640 0.224640 0.224640 0.224640 0.224640 0.224640 0.224640 0.224640 0.224640 0.224640 0.224640 0.224640 0.224640 0.224640 0.224640 0.224640 0.224640 0.224640 0.224640 0.224640 0.224640 0.224640 0.224640 0.224640 0.224640 0.224640 0.224640 0.224640 0.224640 0.224640 0.224640 0.224640 0.224640 0.224640 0.224640 0.224640 0.224640 0.224640 0.224640 0.224640 0.224640 0.224640 0.224640 0.224640 0.224640 0.224640 0.224640 0.224640 0.224640 0.224640 0.224640 0.224640 0.224640 0.224640 0.224640 0.224640 0.224640 0.224640 0.224640 0.224640 0.224640 0.224640 0.224640 0.224640 0.224640 0.224640 0.224640 0.224640 0.224640 0.224640 0.224640 0.224640 0.224640 0.224640 0.224640 0.224640 0.224640 0.2246400 0.2246400 0.22464000000000000000000000000000000000	0.390630 BUNTING TON EVERG 0.520630 UPSCOMBE CELESTE 0.097660 DSCOMB RESOLUTION	0 130210 PROBAND W T & B 0.058500 POBLETS MIKE H	0.439460	0.0366220	0.195310 4 4 4 4 4 4 4	0.214040 20 21 2 2 2 2 2 2 2 2 2 2 2 2 2 2 2 2	0.195300	0.097660	0.073240	0.870910	1.0406500 0.05865400 0.107420 0.107420 0.107420 0.107420	0.005440	0.214840 0.104170 0.107420 0.107420 0.180300	0.195310 CHAMBERS LOTTED	0.439400 SKAWERS FOR HT 0.104170 UHRY FLOREN E M 0.104170 DWSSN, ALSA CLA 0.214040 EKSAMU UMRSH	0.520630 SUNNINGION EVERY	0.097660 0553,179785 6004055 0.130210 399084401 W. T. & E 0.056500 815854753,MIKE H 0.195310	0439480	0.036620	0.214840	0.196300	0.097660 3.125000	
			A THE REPORT OF A DECEMPTION O	Contract of the second									ann an Ar Ar Ann an Ar Ann an Ar Ann an An Ann an Ann an Ann an An Ann an Ann			EEXING ESTRE		Crock of the second s	occool occool occool occool occool occool occool occool occool occool occool occool occool occool occool occool occool occool occool occool occool occool occool occool occool occool occool occool occool occool occool occool occool occool occool occool occool occool occool occool occool occool occool occool occool occool occool occool occool occool occool occool occool occool occool occool occool occool occool occool occool occool occool occool occool occool occool occool occool occool occool occool occool occool occool occool occool occool occool occool occool occool occool occool occool occool occool occool occool occool occool occool occool occool occool occool occool occool occool occool occool occool occool occool occool occool occool occool occool occool occool occool occool occool occool occool occool occool occool occool occool occool occool occool occool occool occool occool occool occool occool occool occool occool occool occool occool occool occool occool occool occool occool occool occool occool occool occool occool occool occool occool occool occool occool occool occool occool occool occool occool occool occool occool occool occool occool occool occool occool occool occool occool occool occool occool occool occool occool occool occool occool occool occool occool occool occool occool occool occool occool occool occool occool occool occool occool occool occool occool occool occool occool occool occool occool occool occool occool occool occool occool occool occool occool occool occool occool occool occool occool occool occool occool occool occool occool occool occool occool occool occool occool occool occool occool occool occool occool occool occool occool occool occool occool occool occool occool occool occool occool occool occool occool occool occool						
AND PERCENTAGE		SHARBRO OLLILLEM, TATES SHARBRO OLLILMED COMPANY SOUTHWEST ROYALTES TRUST OLUMYO PEGGY A. YATES TATES DRILLING COMPANY YATES PETROLEUM CORPORATION	YATES, JOHN A.									A 4000 ((() () () () () () () ()				ESTATE OF LILLIE M. YATES	SAURIAGO OIL LUMITED COMPANY SOUTHWEST ROYALTIES TRUST Q UNIXO PEGGY A. YATES YATES DRILLING COMPANY YATES PETROL ELM CORPORATION	YATES, JOHN A.							
	_	2.083333 40 2.083333 40 2.083333 40 2.083333 40 4.166868 40 12.500000	2.083333		<u>.</u>											2.083330 OP	2.083330 AG 12.500000 SE 2.083330 403 4.166670 403 75.000000	2.083340	· .						•
NET ENERGE		AGREEMENT SECTION 17. NE/4 SECTION 17. NE/4 403-5-AA 7-1-1992											\$			ERATING	1AGREEMENT SECTION 17: NE/4 1403-5-W 9-30-1982 1403-5-AA 7-1-1982								

y e	5	8	8	: 2 a	Э		#R
120.00 R R	לג 8 ד ק נע	121.27 T	40.00 R S		100.00 77 81		ACRES O
TOWNSHIP 19 SOUTH, FANGE 25 EAST, NAPA SECTION 18: NEXEM, S/2SE/4	ROWERSHIP 19 SOUTH RANCE 25 EAST, NMPM SECTION 18: NW/ASE/	Trownsille 19 SOUTH, RANGE 22 EAST, MNPM SECTION 18: LOT 3 (MW/ASW/4), E/2SW/4 E/2SW/4	RAINGE 25 EAST, NMPM SECTION 18: SE/4NV/4	FRANCE 25 EAST, NMPM SECTION 17: N23214	TOWNSHIP 18 GOUTH, SECTION 17: EZNW/4,		OF LANDS
120.00000 NM-1372 L. C. JOHNSON PEDERAL - HBP	40.000000	121.270000 (NA-1372 L C. JOHNSON NA-401-200 FEDERAL - HEP	40.00000	90,0000 MAH-1972 L.C., JOHANSON PEDERAL - HBP	90.00000	1 250000 CUE TICO SUPERIOR FOUNDATION / CONOC FIRE -1987 5 000000 MAATSHALL & WINKSTON, INC. / CONOCO	ACRES SERIAL NUMBER AND EXPRIATION DATE
SHARBRO OIL LIMITED COMPANY TRUST Q ILLIO PEGGY A VATES ESTATE OF ILLIO M VATES YATES DRILLING COMPANY YATES DRILLING COMPORATION YATES PETROLEUM CORPORATION	TRUST Q UWO PEGYA YATES ESTATE OF LULIE M. YATES ESTATE OF LULIE M. YATES YATES DELLING COMPANY YATES PETROLEUM CORPORATION	TRUST Q LIVE THEO COMPARY TRUST Q LIVE PEGY A VATES ESTATE OF LILLE M. VATES YATES DETLING COMPARY YATES PETROLEUM CORPORATION	TRUST Q UWO DELLMITED COMPANY TRUST Q UWO DEGY A TATES ESTATE OF LILLE M. YATES YATES DELLING COMPANY YATES PETROLEUM CORPORATION	TRUSTO O ULUMITED COMPARY TRUSTO O UNIO PEGGY A VATES ESTATE OF LILLIE M. YATES YATES DELLING COMPARY YATES PETROLEUM CORPORATION	TRUST O LIMITED COMPANY TRUST O LIMITED COMPANY ESTATE OF LILLE M. YATES YATES DULLING COMPANY YATES PETROLEUM CORPORATION YATES PETROLEUM CORPORATION	CONOC YATES PETROLEUM CORPORATION	LESSEE OF RECORD AND PERCENTAGE
8.330000 8.335000 16.670000 8.335000 50.000000 50.000000	8.330000 8.330000 16.670000 8.335000 50.000000	8.330000 8.335000 16.670000 8.335000 50.000000 50.000000	8.335000 8.335000 16.670000 8.335000 50.000000 50.000000	8.330000 8.335000 16.670000 8.335000 50.000000 50.000000	8.339000 8.335600 16.670000 8.335000 50.000000	100.000000	
MINERALS MUNICEMENT SERVICE	MINERALS	INMPERALS MANAGEMENT SERVICE	MINERALS	MINERALS	MINERALS MANAGE	MACQUIDDY MACDEFORD. PATTERSO PHILLIPS, D QUETICO R. R. HINKI R. RABURN, M RAND, HELL RIDDUE, MA RACHE, GA SARTORI, J SAUKDERS SCHAFER, 'G SCHAFER, 'G	BASIC ROYALTY AND PERCENTAGE
12,500000	12.50000	12.500000	12.500000	12.500000	12.500000	0.256910 0.277240 0.077240 0.285940 0.285940 0.285940 0.058590 0.058590 0.058590 0.058590 0.058590 0.058590 0.058590 0.058590 0.058590 0.058590 0.058590 0.058590 0.058590 0.058590 0.058590 0.058590 0.058590 0.058590 0.058590 0.058590 0.058590 0.058590 0.058590 0.058590 0.058590 0.058590 0.058590 0.058590 0.058590 0.058590 0.058590 0.058590 0.058590 0.058590 0.058590 0.057240 0.057240 0.057240 0.057240 0.057240 0.057240 0.057240 0.057240 0.057240 0.057240 0.057240 0.057240 0.057240 0.057240 0.057240 0.057240 0.057240 0.057240 0.057240 0.057240 0.057240 0.057240 0.057240 0.057240 0.057240 0.057240 0.057240 0.057240 0.057240 0.057240 0.057240 0.057240 0.057240 0.057240 0.057240 0.057240 0.057240 0.057240 0.057240 0.057240 0.057240 0.057240 0.057240 0.077240 0.077240 0.077240 0.077240 0.077240 0.077240 0.077240 0.077240 0.077240 0.077240 0.077240 0.077240 0.077240 0.077240 0.077240 0.077240 0.077240 0.077240 0.077240 0.0772400 0.0772400 0.0772400 0.0772400 0.0772400 0.0772400 0.0772400 0.0772400 0.0772400 0.0772400 0.0772400 0.0772400 0.0772400 0.0772400 0.0772400 0.0772400 0.0772400 0.0772400 0.0772400 0.077240 0.077240 0.077240 0.077240 0.077240 0.077240 0.077240 0.077240 0.077240 0.077240 0.077240 0.077240 0.077240 0.077240 0.077240 0.077240 0.077240 0.077240 0.077240 0.077240 0.077240 0.077240 0.077240 0.077240 0.077240 0.077240 0.077240 0.077240 0.077240 0.077240 0.077240 0.077240 0.077240 0.077240 0.077240 0.077240 0.077240 0.077240 0.077240 0.077240 0.077240 0.077240 0.077240 0.077240 0.077240 0.077240 0.077240 0.077240 0.077240 0.077240 0.077240 0.077240 0.077240 0.077240 0.077240 0.077240 0.077240 0.077240 0.077240 0.077240 0.077240 0.077240 0.077240 0.077240 0.077240 0.077240 0.077240 0.077240 0.077240 0.077240 0.077240 0.077240 0.077240 0.077240 0.077240 0.077240 0.077240 0.077240 0.077240 0.077240 0.077240 0.077240 0.077240 0.077240 0.077240 0.077240 0.077240 0.077240 0.077240 0.077240 0.077240 0.077240 0.077240 0.077240 0.077240 0.077240 0.077240 0.077240 0.077240 0.077240 0.077240 0.077240000000000000	
Barded Stems to the additional and the additional a							AND PERCENTAGE
VATES PETROLEUM CORPORATION	SHARRO OL LILLE K, YATES SHARRO OL LIMITED COMPANY TRUST O LIVINO PEGGY A, YATES YATES ORILLING COMPANY. YATES PETRICIELUM CORPORATION YATES, JOHN A.	VATES PETROLEUM CORPORATION	TATES PETROLEUM CORPORATION	ESTATE OF LILLE M. TATES STRUST O LIMITED COMPANY TATES DELLING COMPANY TATES DELLING COMPANY TATES, JOHN A VATES, JOHN A	U ESTATE OF LIQUE M. YATES SHARBRO OL LIMITED COMPANY TRUST O LUMIO PEGGY A YATES YATES DRILLING COMPANY YATES PERLUAEUM CORPORATION YATES, JOHN A.		EX AND PERCENTAGE
100.000000	8.333333 8.333333 15.666666 50.000000 8.333334	100,000000		1.041000 1.041600 2.083300 83.750000 1.041700	1.041700 1.041800 2.083300 1.041700 1.041700		
			AGREEMENT AGREEMENT SECTION 18: NN/14 JOHNSTON / HANKS (SEE D O OFNANON) 401-208-G 1-18: 1971		D) CHPEANTING D) AGREEMENT D) JENNY COM 1, 2 D) JENNY COM 1, 2 D) SECTION 17: NWA D) 403-5-Y2 4-1-1983		REFERENCE

, †

	6a 40.00																•	6 80.00				50 80 80		·,	95 00	# AC
	00 TOWNSHIP 19 SOUTH, RANGE 25 EAST, NMPM SECTION 18: NE/4NE/4						<u> </u>				<u>.</u>						SECTION 17: W/2NW/4	00 TOWNSHIP 19 SOUTH, RANGE 25 EAST, NMPM				00 TOWNSHIP 19 SOUTH		RANGE 25 EAST, NMPM SECTION 18: S/2NE/4		ACRES OF LANDS
10.000000	10.00000				10.000000	2.500000	7.50000		5 00000	5.000000	5.00000	2.50000	2.500000		20.000000			20.00000				80 000000			80.00000	
CORRENILIA M. KINCAID, ETAL NM-460-55C Fee-memp	roy e Glass, etux NM-409-5-8 Fee - 1985				MARSHALL & WINSTON, INC. / CONOCO NM-403-19984 FEE - INSP	QUETADD SUPERIOR FOUNDATION / CONOC NM-489-5T FEE - MBP	7.500000 DON MANDLIPS & ASSOCIATES / CONOCO INAL-489-035 FEE - HEFP	FEE - HERP	NA-480-80	NN-403-5P FEE - NBP CLARENCE E. HINAGLE, ETUX / CONIOCO	NN-480-050 FEE - HEBP FLOYID CHILDRESS, ETUX / CONOCO	I. J. NUMESHALL, ETUX / CONOCO	NN-403-50N		PEE - HERP		FEE - NEEP	DIROYE GLASS, ETUX			NNA-494-2009 FEDERAAL - HEP	NH-1977 L. C. JOHNSON		NM-445-209 Federal - H89	NM-1372 L. C. JOHNSON	EXPREMENON DATE
YATES, JOHN A. TRUST Q UMO PEGGY A, YATES YATES PETROLEUM CORPORATION YATES DRILLING COMPANY SHARBRO OIL LIMITED COMPANY ESTATE OF LULIE M. YATES YATES, JOHN A.	YATES PETROLEUM CORPORATION YATES DRILLING COMPANY SHARBRO OK LIMITED COMPANY ESTATE OF ULLIE M. YATES				YATES PETROLEUM CORPORATION		1		VATES DETEN FIM CORPORATION	YATES PETROLEUM CORPORATION	YATES PETROLEUM CORPORATION	VATES PETROLEUM CORPORATION	YATES PETROLEUM CORPORATION	ESTATE OF LILLIE M. YATES YATES, JOHN A. TRUST Q UWYO PEGGY A. YATES	YATES DRILLING COMPANY SHARBRO OIL LIMITED COMPANY	YATES, JOHN A. TRUST Q UNIO PEGGY A. YATES	SHARBRO OR LIMITED COMPANY ESTATE OF LILLIE M. YATES	YATES PETROLEUM CORPORATION YATES DRILLING COMPANY		YATES PETROLEUM CORPORATION	TRUST Q UWO PEGGY A. YATES ESTATE OF LILLIE M. YATES YATES DRILLING COMPANY	SHARBRO OIL LEMITED COMPANY	YATES PETROLEUM CORPORATION	IRUSI Q UIWO PEGGY A. TATES ESTATE OF LILLING COMPANY VATES DRILLING COMPANY VATES JOHN A.	SHARBRO OL LINETED COMPANY	AND PERCENTAGE
4, 166667 4, 166666 75,000000 8,333333 4, 166667 4, 166667 4, 166667	75.000000 8.333333 4.166667 4.166667			=	100,000000	100.000000 MCQUID MEDFOR PATTER	TOU.GOUDOU		100 00000	100.000000	100.000000	100.000000	100.000000	4.166867 4.166667 4.166666	8.333333 4.166667	4.188867 4.166666 75.000000	4.166667 4.166667	75.000000 8.333333		8,335000 50,000000	8.335000 8.330000 16.670000	8.330000	50.000000	8.339000 15.670000 8.335000	8.330000	
7 JOANANGE PROOFERINES PAATINERSHIP 6 OHILDRESS, JAMES W. 9 OCHILDRESS, JAMES W. 9 OCHILDRESS, JAMES W. 9 OCHILDRESS, JAMES POV, IV 7 OLIRRY, ALFRED FOV, IV 7 DESEER, LYINE 7 DESEER, LYINE	0 DECK, RAY HALL SIBOWEN BETTANNE H. LVING 7 CARTER, MICHAEL T. 7 CARTER, STERLING MARC	SCOTT, KENNA CARTER SWOPE, JAMES R. TURNER, GATZE ELIZABETH L. VAN WINKLE, JOANNE D. VATES BROTHERS	ROCHE, GAYLE GLASS SARTORI, JENNA HINKLE SAUNDERS, ALLISON CLAIRE C. SCHAFER THELMA M.	RABURN, MARCARET SWOPE RAND, HELEN CHASE TRUST RIDDLE, MARY G	PHILLIPS, DON & ASSOCIATES DIJETICO SUPERIOR FOUNDATION R. R. HINNGLE COMPANY, INC.	ACQUIDDY COMAL & ENERGY, INC. MEDFORD, CYDNEY MCDONALD PATTERSON, RANDY G.	VICDONALD, JACK SCOTT VICDONALD, JACK SCOTT	MARSHALL & WINSTON, INC. MARSHALL, CLARIBEL Y. TRUST	LANGFORD, LOU ANN ANGFORD, ROBERT GLASS	LANDSHEFT, RICHARD H., JR. LANDSHEFT, WILLIAM BRIAN LANGFORD, JEFFERSON MILNER	HOWELL, JAMES T. & DETITION HOWELL, SHIRLEY M.	HINGLE KRISTEN	HINGLE LIVING TRUST HINGLE, CHARLES E. HINGLE JAMES LISLE	DESPER, LYNN E. ELLIS, SALLY A. HARPER, B. W.		CAUHAPE PROPERTIES PARTNERSHIP CHILDRESS, JAMES W. CHILDRESS, SHIRLEY		BECK, RAY HALL BOWEN, BETTIANNE H., LIVING				MINERALS MANAGEMENT SERVICE			MINERALS MANAGEMENT SERVICE	IAND PERCENTAGE
0.214940 0.390640 0.520840 0.520840 0.097640 0.130200 0.058600	0.195320 0.439440 0.104160 0.104160 0.104160	0.104160 0.107420 0.105300 0.073240 0.781240	0.585940 0.036620 0.097660 0.214840	0.107420 0.058600 0.073240	1.640640 0.585940 0.878920	0.878900	0.260420	3.125000	0.195320	0.130200 0.130200 0.195320	0.195320	0.030620	0.439440	0.130200 0.058600 0.195320	0.520840	0.214840	0.104160	0.185320 0	10:00:00:00	ourses:	12014-014-0	12.500000	2011		12 500000 B	
																							MAREAN EMENT ING AN	Invite na state poly na state and st	ANTES SELM	
YATES, JOHN A.	SEATE OF LILIE M, YATES SWARBRO OK LINATED COMPANY TRUST Q UWO PEGGYA, YATES YATES DRULING COMPANY YATES DETROLEUM CORPORATION															·	É	ESTATE OF LILLIE M. VATES		YATES, JOHN A.	A SHARBRO OIL IMITED COMPANY TRUST Q UW/O PEGGY A VATES A VATES DRILLING COMPANY A VATES DELLING COMPANY	ESTATE OF LILLIE M. YATES		ž	AL STATE OF LALIE M. YATES	
0.520830	0.520835 OPERA 0.520835 AGREE 0.520830 CONOC 1.041878 SECTIO 96.875000 403-5V				<u></u>					·				BARE	AGRE	1.041700 403-5	1.041600 CONC 2.083300 JENN	1.041700 OPER		1.041700 403-5	1.041700 AGR 1.041600 CON 2.083300 BARE	1.041700 OPEF	0.520830	0.520830 CON 1.041870 SECT 96.875000 403-5	0.520835 OPE	
	5 OPERATING 5 AGREEMENT 9 CONOCO, INC. 9 SECTION 18: NE/4 9 SECTION 18: NE/4													BARBARA FEDERAL 10 SECTION 17: SW/4	OPERATING	5-Y 4-1-199	0 CONOCO, INC. 0 JENNY COM 1, 2	RATING		5-X 4-1-198	0 AGREEMENT 0 CONOCO, INC. 0 BARBARA FEDERAL 10	OPERATING		CONOCO, INC. SECTION 18: NE/4 403-SL 2-7-1980	OPERATING	

S

\$ 8 8		# ACRES
RANCE 25 EAST, NAIPM SECTION 17: EZSWI4, EZSWI4		OF LANDS
22000000 ROY E. GLASS, ERLIX PEE - HBP 2.2000000 CALAND & CATRIE CR0. / CONOCO 2.200000 CALAND & CATRIE CR0. / CONOCO 1.1 MA-403-SC FEE - HBP 5.00000 FLE - HBP 5.00000 FLE - HBP 5.00000 CALENCE E. HIRLE J. ETUX / CONOCO FEE - HBP 7.20000 DON PHILLIPS & AREAD CATES / CONOCO NM-403-SC FEE - HBP 7.20000 CALENCE E. HIRLE J. ETUX / CONOCO NM-403-SC FEE - HBP 7.20000 CALENCE E. HIRLE J. ETUX / CONOCO NM-403-SC FEE - HBP 10.000000 FLE - MBP FEE - HBP FEE - HBP FEE - HBP FEE - HBP FEE - HBP FEE - HBP		ACRES SERIAL NUMBERIAND
VATES PETROLEUM CORPORATION VATES DELING COMPANY SHARBOO OIL LIMITED COMPANY ESTATE OF ULLIE M VATES VATES, DOWA VATES PETROLEUM CORPORATION VATES PETROLEUM CORPORATION	VATES PETROLEUM CORPORATION VATES PETROLEUM CORPORATION VATES PETROLEUM CORPORATION VATES PETROLEUM CORPORATION VATES PETROLEUM CORPORATION VATES PETROLEUM CORPORATION	LESSEE OF RECORD
110000000 BECC NAV HALL 11000000 BECC NAV HALL 11000000 BECC NAV HALL 11000000 HINGE PROPERTIES PARTNERSHIP 11000000 HINGE PROPERTIES PARTNERSHIP 11000000 HINGE SALLY M 11000000 HINGE SALLY M 110000000 HINGE WALLS 110000000 HINGE WALS 11000000	100.000000 HINKLE LUNING TRUST HINKLE CHARLES IL HINKLE CHARLES IL HINKLE CHARLES IL HINKLE CHARLES IL HINKLE CHARLES IL HINKLE MISE IL HINKL	AND PERCENTAGE
	0.139000 0.149000 0.149000 0.149000 0.149000 0.149000 0.149000 0.149000 0.149000 0.149000 0.149000 0.149000 0.149000 0.149000 0.149000 0.149000 0.149000 0.149000 0.149000 0.149000 0.149000 0.149000 0.149000 0.149000 0.149000 0.149000 0.149000 0.149000 0.149000 0.149000 0.149000 0.149000 0.149000 0.149000 0.149000 0.149000 0.149000 0.149000 0.149000 0.149000 0.149000 0.149000 0.149000 0.149000 0.149000 0.149000 0.149000 0.149000 0.149000 0.149000 0.149000 0.149000 0.149000 0.149000 0.149000 0.149000 0.149000 0.149000 0.149000 0.149000 0.149000 0.149000 0.149000 0.149000 0.149000 0.149000 0.149000 0.149000 0.149000 0.149000 0.149000 0.149000 0.149000 0.149000 0.149000 0.149000 0.149000 0.149000 0.149000 0.149000 0.149000 0.149000 0.149000 0.149000 0.149000 0.149000 0.149000 0.149000 0.149000 0.149000 0.149000 0.149000 0.149000 0.149000 0.149000 0.149000 0.149000 0.149000 0.149000 0.149000 0.149000 0.149000 0.149000 0.149000 0.149000 0.149000 0.149000 0.149000 0.149000 0.149000 0.149000 0.149000 0.149000 0.1490000 0.149000 0.149000 0.149000 0.149000 0.149000 0.149000 0.149000 0.149000 0.149000 0.149000 0.149000 0.149000 0.149000 0.149000 0.149000 0.149000 0.149000 0.149000 0.149000 0.149000 0.149000 0.149000 0.149000 0.149000 0.149000 0.149000 0.149000 0.149000 0.149000 0.149000 0.149000 0.149000 0.149000 0.149000 0.149000 0.149000 0.149000 0.149000 0.149000 0.149000 0.149000 0.149000 0.149000 0.149000 0.149000 0.149000 0.149000 0.149000 0.149000 0.149000 0.149000 0.149000 0.149000 0.149000 0.149000 0.149000 0.149000 0.149000 0.149000 0.149000 0.149000 0.1490000 0.1490000 0.149000 0.149000 0.149000 0.149000 0.149000 0.149000 0.149000 0.149000 0.149000 0.149000 0.149000 0.149000 0.149000 0.149000 0.149000 0.149000 0.149000 0.149000 0.149000 0.149000 0.149000 0.149000 0.149000 0.149000 0.149000 0.149000 0.149000 0.149000 0.149000 0.149000 0.1490000 0.1490000 0.14900000000000000000000000000000000000	AND PERCENTAGE
didudi insuran in garai insuran in garai insuran in garai insuran insuran insuran insuran insuran insuran insuran insuran insuran insuran insuran insuran insuran insuran insuran insuran insuran insuran insuran insuran insuran insuran insuran insuran insuran insuran insuran insuran insuran insuran insuran insuran insuran insuran insuran insuran insuran insuran insuran insuran insuran insuran insuran insuran insuran insuran insuran insuran insuran insuran insuran insuran insuran insuran insuran insuran insuran insuran insuran insuran insuran insuran insuran insuran insuran insuran insuran insuran insuran insuran insuran insuran insuran insuran insuran insuran insuran insuran insuran insuran insuran insuran insuran insuran insuran insuran insuran insuran insuran insuran insuran insuran insuran insuran insuran insuran insuran insuran insuran insuran insuran insuran insuran insuran insuran insuran insuran insuran insuran insuran insuran insuran insuran insuran insuran insuran insuran insuran insuran insuran insuran insuran insuran insuran insuran insuran insuran insuran insuran insuran insuran insuran insuran insuran insuran insuran insuran insuran insuran insuran insuran insuran insuran insuran insuran insuran insuran insuran insuran insuran insuran insuran insuran insuran insuran insuran insuran insuran insuran insuran insuran insuran insuran insuran insuran insuran insuran insuran insuran insuran insuran insuran insuran insuran insuran insuran insuran insuran insuran insuran insuran insuran insuran insuran insuran insuran insuran insuran insuran insuran insuran insuran insuran insuran insuran insuran insuran insuran insuran insuran insuran insuran insuran insuran insuran insuran insuran insuran insuran insuran insuran insuran insuran insuran insuran insuran insuran insuran insuran insuran insuran insuran insuran insuran insuran insuran insuran insuran insuran insuran insuran insuran insuran insuran insuran insuran insuran insuran insuran insuran insuran insuran insuran insuran insuran insuran insuran insuran insu		
1.041700 JAREEMIN 2.06300 JAREEMIN 33.75000 SECTION 17: SW/ 1.041700 403-5-X 41-1980		ACTEXENCE

ດ

•

ى بە			*
40.00 TOWNSHIP 19 SOUTH. RANGE 25 EAST, NAPM SECTION 18: NE/ASE/4	120.00 TOWNSHIP 19 SOUTH, RANGE 25 EAST, NMPM SECTION 18: N2NE/4, SE/4NE/4	41.22 TOWNSHIP 19 SOUTH. RANGE 2: EAST, NMPM SECTION 18: LOT 4 (SWIASWIA)	80.00 R
40.000000 NNA-0537422, SOCOTILLO PETROLEUM NNA-401-3222 FEDER04 時間的	120.000000 NM-0637482 SOCOTILLO PETROLEUM FEDERAL-18885P	41.220000 NN-15441 CEDINOCO, INC. NN-401-5388 FEDERAL-1880	20.00000 ROY E. GLARSS, ETUX 20.00000 CORRELAMEL KINCAUD, ETAL NM-403-62 FEE - H3P FEE - H3P 2.500000 CA LIAND BLCANTILE CO. / CONOCCO NM-403-82 FEE - H3P 5.000000 FEE - H3P FEE - H3P
YATES PETROLEUM CORPORATION	YATES PETROLEUM CORPORATION	YATES PETROLEUM CORPORATION	AND PERCENTAGE AND PERCENTAGE VATES PETROLEUM CORPORATION VATES DRILLING COMPANY ESTATE OF LILLE M. VATES VATES, JOHN A VATES, JOHN A VATES, JOHN A VATES, JOHN A VATES PETROLEUM CORPORATION VATES PETROLEUM CORPORATION
100.000000 MINEFALS MANAGEMENT SERVICE	100.000000 MINIFERALS MAAVAGEMENT SERVICE	MINERAL	AND PERCINAND TEND
12.0000 Constitution of the second se	12.500000 JUDISEN BY 4 FEEL S LUU ROGERS EX LETTERPARSES FAMILY UNING STREET E NUGETINE (NHO TRUST)		
AVERSINE CHUDRENS PHYSICONE, KATHLEEN TRUST, DECTD (KGC) PHYSICONE, KATHLEEN TRUST, DECTD (KGC) PHYSICONE, KENNETH G. CONE, KENNETH G. DEVLOREDS PETROLEUM CORP. PHYSICONE, CRAINTY LEE. PHYSICONE, CRAINTY LEE. PHYSICONE, CATHLE COMPARY MACOWN, CATHLE COMPARY ALLAPERO CORPORATION MACOWN, CATHLE COMPARY COLORE DEPLORATION INC. COLOR DEPLORATION INC. SUBJECT. INC. COLOR DEPLORATION INC. PHYSICAL	ALIES PEIK		EXAMPLE AND AND AND AND AND AND AND AND AND AND
6-13 8-13	AGREEMENT ROSS EG FED COM #2 SECTION 19: NE/4 401-202-U 5-20-1986		1.041700 OPERATING 1.041700 AGREEMENT 1.041800 SECTION 17. SE4 2.763000 403-5.AB 4.1.1983 1.041700

	ş	2	8 7	90
40.00 TOWNSHIP SOUTH, RANGE 25 EAST, NAMPN SECTION 20: NW/4SE/4	40.00 TOWNSHIP 19 SOUTH, RANGE ZE EAST, NMPM SECTION 20: NE/ASW/4	40.00 TOWNSHIP 19 SOUTH RANGE 25 EAST, IMMAN SECTION 20: NW/ASW/4	80.00 TOWNSHIP 19 SOUTH RANGE 25 EAST, NMPM SECTION 20: W/2NE/4	ACRES OF LANDS
40.00000 Marianso 742, OCOTELLO PETROLEUM Marianza - Hap	40.000000 DIBLARDY-2002 DIBLARDY-2002 DIBLARDY-2002 DIBLARDY-AL - HEP	44.00000000000000000000000000000000000	80.000000 0000 0000 0000 0000 0000 0000	160.00000 THE TROLEUM 160.00000 THE TROLEUM 190.00000 THE TROLEUM
YATES PETROLEUM CORPORATION	YATES PETROLEUM CORPORATION	YATES PETROLEUM CORPORATION	VATES PETROLEUM CORPORATION	AND PERCENTAGE VATES PETROLEUM CORPORATION
	MINEERALS		MINERALS MANAGEMEN	AND PERCENTAGE 100.000000 MINERALS MANAGEMENT SERVICE
	12.50000 DEPARTMENT FOR FRAME MARINE ELEMENTS AND ELEMENT		12.50000 Inter cali Propertiti Sur Producti Stati Billion Ballione Stati Producti Stati Billione Stati Billione Stati Producti Stati Billione Stati Billione Stati Producti Stati Billione Stati Billion	Außbenzehnung 12.50000 UUS Alter aus der
ACUT RENAL DIVERSI MARMANA TRUST BROWN BROTHERS MARMANA TRUST BROWN BROTHERS MARMANA COLL CAMPLES H COLL CAMPLES COLL CAMPLES CAMPLES CAMPLES CAMPLES CAMPLES CAMPLES CAMPLES CAMPLES CAMPLES CAMPLES CAMPLES CAMPLES CAMPLES CAMPLES CAMPLES CAMPLES CAMPLES CAMPLES CAMPLES CAMPLES CAMPLES CAMPLES CAMPLES CAMPLES CAMPLES CAMPLES CAMPLES CAMPLES CAMPLES CAMPLES CAMPLES CAMPLES CAMPLES CAMPLES CAMPLES CAMPLES CAMPLES CAMPLES CAMPLES CAMPLES CAMPLES CAMPLES CAMPLES CAMPLES CAMPLES CAMPLES CAMPLES CAMPLES CAMPLES CAMPLES CAMPLES CAMPLES CAMPLES CAMPLES CAMPLES CAMPLES CAMPLES CAMPLES CAMPLES CAMPLES CAMPLES CAMPLES CAMPLES CAMPLES CAMPLES CAMPLES CAMPLES CAMPLES CAMPLES CAMPLES CAMPLES CAMPLES CAMPLES CAMPLES CAMPLES CAMPLES CAMPLES CAMPLES CAMPLES CAMPLES CAMPLES CAMPLES CAMPLES CAMPLES CAMPLES CAMPLES CAMPLES CAMPLES CAMPLES CAMPLES CAMPLES CAMPLES CAMPLES CAMPLES CAMPLES CAMPLES CAMPLES CAMPLES CAMPLES CAMPLES CAMPLES CAMPLES CAMPLES CAMPLES CAMPLES CAMPLES CAMPLES CAMPLES CAMPLES CAMPLES CAMPLES CAMPLES CAMPLES CAMPLES CAMPLES CAMPLES CAMPLES CAMPLES CAMPLES CAMPLES CAMPLES CAMPLES CAMPLES CAMPLES CAMPLES CAMPLES CAMPLES CAMPLES CAMPLES CAMPLES CAMPLES CAMPLES CAMPLES CAMPLES CAMPLES CAMPLES CAMPLES CAMPLES CAMPLES CAMPLES CAMPLES CAMPLES CAMPLES CAMPLES CAMPLES CAMPLES CAMPLES CAMPLES CAMPLES CAMPLES CAMPLES CAMPLES CAMPLES CAMPLES CAMPLES CAMPLES CAMPLES CAMPLES CAMPLES CAMPLES CAMPLES CAMPLES CAMPLES CAMPLES CAMPLES CAMPLES CAMPLES CAMPLES CAMPLES CAMPLES CAMPLES CAMPLES CAMPLES CAMPLES CAMPLES CAMPLES C	AD PERIOLEUM COMPORATION	AND VE TROJECION CONVOLVITION BLIAN, FRANCES B. BLIAN, ROBERT B. COLL, CHARLES H. COLL, CHARLES H. COLL, CHARLES H. COLL, CHARLES H. COLL, CHARLES H. COLL, CALARGE C. COLL, COLL F. I. COLL, LON F. I. COLL, MAX W. II COLL, SALT KROGERS COLL, SALT KROGERS COLL, SALT KROGENS DETEMPLE, MANDEL MAN MARCHINES, INC. CALORER, WILLIAND FEGIST, A. VATES VATES DERILING COMPANY VATES DERILING COMPANY VATES DERILING COMPANY VATES DERILING COMPANY VATES DERILING COMPANY VATES DERILING COMPANY VATES DERILING COMPANY	AD PETROLEM CORPORATION PLAND HOLLMOCK, LTD PLAND LODEWICK, JOHN W. 25000 LODEWICK, JOHN W. 25000 LODEWICK, JOHN P. 1000EWICK, JOHN P. 1000E	AND PERCENTAGE
0 0 0 0 0 0 0 0 0 0 0 0 0 0 0 0 0 0 0	3.81945 OPERATING 1.171875 OREEMATING 0.227343 SECTION 20: S/2 0.227343 401-202.A 4-16-1975 1.171875 0.048671 0.0486750 0.488750 0.488750 0.488750 0.488750 0.488750 0.488750 0.488750 0.488750 0.488750 0.488750 0.488750 0.488750 0.488750 0.488750 0.488750 0.488750 0.488750 0.488750 0.488750 0.488750 0.488750 0.488750 0.488750 0.488750 0.488750 0.488750 0.488750 0.488750 0.488750 0.488750 0.488750 0.488750 0.488750 0.488750 0.488750 0.488750 0.488750 0.488750 0.488750 0.488750 0.488750 0.488750 0.488750 0.488750 0.488750 0.488750 0.488750 0.488750 0.488750 0.488750 0.488750 0.488750 0.488750 0.488750 0.488750 0.488750 0.488750 0.488750 0.488750 0.488750 0.488750 0.488750 0.488750 0.488750 0.488750 0.488750 0.488750 0.488750 0.488750 0.488750 0.488750 0.488750 0.488750 0.488750 0.488750 0.488750 0.488750 0.488750 0.488750 0.488750 0.488750 0.488750 0.488750 0.488750 0.488750 0.488750 0.488750 0.488750 0.488750 0.488750 0.488750 0.488750 0.488750 0.488750 0.488750 0.488750 0.488750 0.488750 0.488750 0.488750 0.488750 0.488750 0.488750 0.488750 0.488750 0.488750 0.488750 0.488750 0.488750 0.488750 0.488750 0.488750 0.488750 0.488750 0.488750 0.488750 0.488750 0.488750 0.488750 0.488750 0.488750 0.488750 0.488750 0.488750 0.488750 0.488750 0.488750 0.488750 0.488750 0.488750 0.488750 0.488750 0.488750 0.488750 0.488750 0.488750 0.488750 0.488750 0.488750 0.488750 0.4887500 0.488750 0.488750 0.488750 0.488750 0.488750 0.488750 0.488750 0.488750 0.488750 0.488750 0.488750 0.488750 0.488750 0.48750 0.488750 0.488750 0.488750 0.488750 0.488750 0.488750 0.488750 0.488750 0.488750 0.488750 0.488750 0.488750 0.488750 0.488750 0.488750 0.488750 0.488750 0.488750 0.488750 0.488750 0.488750 0.488750 0.488750 0.488750 0.488750 0.488750 0.488750 0.488750 0.488750 0.488750 0.488750 0.488750 0.488750 0.488750 0.488750 0.488750 0.488750	3.004130 GPENALING 3.004130 SECTION 20: SZ 0.064430 SECTION 20: SZ 1.172490 401-202.A 4-16-1975 1.172490 0.527620 0.172500 0.172500 0.172500 0.172500 0.172500 0.172500 0.1756200 1.172670 0.004130 0.004130 1.910740 1.910740 1.910740	0.025000 (OPERATING 2.083300 (OREEMENT 2.083330 (ROSS EG FED COM #10 2.083330 (SECTION 18: NE4 3.1250000 (401-202-P 5.50000) 6.250000 6.250000 0.0525000 0.0525000	67, 642500

100			10b 40					10 40	97 7		8	₩TR > TI
40.00 TOWNSHIP 19 SOUTH, RANGE 25 EAST, NMPM SECTION 30: SE/4NE/4			40.00 TOWNSHIP 19 SOUTH, RANGE 25 EAST, NMPM SECTION 30: NE/4NE/4		RANGE 25 EAST, NMPM SECTION 19: MWASE4, SEASE4	80 00 TOWNSHIP 19 SOUTH		40.00 TOWNSHIP 19 SOUTH, RANGE 25 EAST, NMPM SECTION 19: SW/4NE/4	40.00 TOWNSHIP 19 SOUTH, PRANCE 25 EAST, NAIPH SECTION 21: NW/ANE/4		40.00 TOWNSHIP 19 SOUTH, RANCE 25 LANST, MIRPH	ACRES OF LANDS
10.000000 JOHN MCGIVNEY, ETUX NM-403-448 FEE-HBP	20.00000 ED PARISH, ETUX / ROGER HANKS NA 403-448-M FEE - HBP					VAL403-443-M FEE - H89 720,000000 JOHN MCGIVNEY, ETUX	10.000000 FRANCES FLL MEZELYA IN, ETAL NM 402 448-L FEE - HBP 20.000000 ED PARISH, ETUX / ROGER HANKS	10.000000 JUCHIN INCGINNEY, ETUX NMI-403-448 FEE - 1992	40,000000 NAN-GSATME2, OCOTTILLO PETROLEUM PEDERNA - HBP		40,00000 MALUSSING, COOTILLO PETROLEUM	ACRES SERVAL SUMMERS AND EXPRIATION DATE
YATES PETROLEUM CORPORATION	YATES PETROLEUM CORPORATION YATES ORILLING COMPANY ABO PETROLEUM CORPORATION MYCO INDUSTRIES, INC.	YATES PETROLEUM CORPORATION	YATES PETROLEUM CORPORATION	YATES DRILLING COMPANY ABO PETROLEUM CORPORATION MYCO INDUSTRIES, INC.	VATES PETROLEUM CORPORATION	YALES UNLING COMPORATION ABO PEROLEUM CORPORATION MYCO INDUSTRIES, INC. YATES PETROLEUM CORPORATION	VATES PETROLEUM CORPORATION	YATES PETROLEUM CORPORATION	VATES PETROLEUM CORPORATION		VATES PETROLEUM CORPORATION	LESSEE OF RECORD AND PERCENTAGE
100.000000 PAGE HETTE JEWEL PARSONS, NANCY JOY R. R. HINKLE COMPANY, INC.	93.33349 FLUS, GEORGE R. 2.22220 INCCOMB VIRGINIA FELL, LIVING TRUST 2.22220 INCCOMB VIRGINIA FELL, LIVING TRUST 2.22222 INCCOMPLY, JAMES H 2.22222 INCCOMPLY, COMM, & ENERGY, INC.	100.000000 BRIDENBAUCH, MARY ANN ELLIS, ALAN F ELLIS, ALAN F	HOLDOCODO BEEGS. JOHN C. & VIRGINIA M. BEGGS. JOHN C. & VIRGINIA M. BRIDENBAUGH, MARY ANN	2 222220 MACGINNEY, JOHN C. 2 222220 MACGUIDDY COMMA & ENERGY, INC. 2 222220 PAGGUEDY COMMANY, INC. 2 PARSONS, NUMCY JOY R. R. HINKLE COMPANY, INC.	EUROENBAUGH, MARY ANN EUROE BLUS, GEORGE R. INDES, BLUZARETH E. MCCOMB VIRGINAL FELL, LVNING TRUST	222220 MACHINE L, JOHN & ENERGY, INC. 222220 PAGE: HETTIE JEWEL PARSOKS, MARCY JOY R, R, HINKE COMPANY, INC.	HINES, ELIZA MCCOMB, VII MCGINNEY, J	100.000000 BEGGS, JOHN C. & VIRGINIA M. BRIDENBAUGH, MARY ANN ELLIS FLANF			100.000000 MINERALS MANAGEMENT SERVICE	BASIC ROYALTY: AND PERCENTAGE
4 1998201017AMBERS LOTUEOLE MING ESTATE 400 4 1998201014AMBERS BOORETE, 18 0 39064010AMS093 VEVKOVAMBERS	0.16400 0.78140 0.78140 1.55277 1.55277 0.39060		影望着	1,640500 0,50000 1,607500 0,50000 0,50000 0,50000 0,50000 0,50000 0,50000 0,50000 0,50000 0,50000 0,50000 0,50000 0,50000 0,50000 0,50000 0,50000 0,50000 0,50000 0,50000 0,50000 0,50000 0,50000 0,50000 0,50000 0,50000 0,50000 0,50000 0,50000 0,50000 0,50000 0,50000 0,50000 0,50000 0,50000 0,50000 0,50000 0,50000 0,50000 0,50000 0,50000 0,50000 0,50000 0,50000 0,50000 0,50000 0,50000 0,50000 0,50000 0,50000 0,50000 0,50000 0,50000 0,50000 0,50000 0,50000 0,50000 0,50000 0,50000 0,50000 0,50000 0,50000 0,50000 0,50000 0,50000 0,50000 0,50000 0,50000 0,50000 0,50000 0,50000 0,50000 0,50000 0,50000 0,50000 0,50000 0,50000 0,50000 0,50000 0,50000 0,50000 0,50000 0,50000 0,50000 0,50000 0,50000 0,50000 0,50000 0,50000 0,50000 0,50000 0,50000 0,50000 0,50000 0,50000 0,50000 0,50000 0,50000 0,5000000 0,5000000 0,500000000	130000 Instantial Cartanananananananananananananananananana	0.0300000 4.61.740 4.61.740 4.61.740 4.61.740 4.61.740 4.61.740 4.61.740 4.61.740 4.61.740 4.61.740 4.61.740 4.61.740 4.61.740 4.61.740 4.61.740 4.61.740 4.61.740 4.61.740 4.61.740 4.61.740 4.61.740 4.61.740 4.61.740 4.61.740 4.61.740 4.61.740 4.61.740 4.61.740 4.61.740 4.61.740 4.61.740 4.61.740 4.61.740 4.61.740 4.61.740 4.61.740 4.61.740 4.61.740 4.61.740 4.61.740 4.61.740 4.61.740 4.61.740 4.61.740 4.61.740 4.61.740 4.61.740 4.61.740 4.61.740 4.61.740 4.61.740 4.61.740 4.61.740 4.61.740 4.61.740 4.61.740 4.61.740 4.61.740 4.61.740 4.61.740 4.61.740 4.61.740 4.61.740 4.61.740 4.61.740 4.61.740 4.61.740 4.61.740 4.61.740 4.61.740 4.61.740 4.61.740 4.61.740 4.61.740 4.61.740 4.61.740 4.61.740 4.61.740 4.61.740 4.61.740 4.61.740 4.61.740 4.61.740 4.61.740 4.61.740 4.61.740 4.61.740 4.61.740 4.61.740 4.61.740 4.61.740 4.61.740 4.61.740 4.61.740 4.61.740 4.61.740 4.61.740 4.61.740 4.61.740 4.61.740 4.61.740 4.61.740 4.61.740 4.61.740 4.61.740 4.61.740 4.61.740 4.61.740 4.61.740 4.61.740 4.61.740 4.61.740 4.61.740 4.61.740 4.61.740 4.61.740 4.61.740 4.61.740 4.61.740 4.61.740 4.61.740 4.61.740 4.61.740 4.61.740 4.61.740 4.61.740 4.61.740 4.61.740 4.61.740 4.61.740 4.61.740 4.61.740 4.61.740 4.61.740 4.61.740 4.61.740 4.61.740 4.61.740 4.61.740 4.61.740 4.61.740 4.61.740 4.61.740 4.61.740 4.61.740 4.61.740 4.61.740 4.61.740 4.61.740 4.61.740 4.61.740 4.61.740 4.61.740 4.61.740 4.61.740 4.61.740 4.61.740 4.61.740 4.61.740 4.61.740 4.61.740 4.61.740 4.61.740 4.61.740 4.61.740 4.61.740 4.61.740 4.61.740 4.61.740 4.61.740 4.61.740 4.61.740 4.61.740 4.61.740 4.61.740 4.61.740 4.61.740 4.61.740 4.61.740 4.61.740 4.61.740 4.61.740 4.61.740 4.61.740 4.61.740 4.61.740 4.61.740 4.61.740 4.61.740 4.61.740 4.61.740 4.61.740 4.61.740 4.61.740 4.61.740 4.61.740 4.61.740 4.61.740 4.61.740 4.61.740 4.61.740 4.61.740 4.61.740 4.61.	0.18520 PSCS06E 2015 FE 644A46265 51 51 51 50 50 50 50 50 50 50 50 50 50 50 50 50		12.300000 Alexandre externational and a second and a se			OVERRIDING ROYALDNA AND PERCENTAGEN
AUXIA AUVENSHINE CHILDREN'S 1.104504 AUXIA AUVENSHINE CHILDREN'S DEC'D (BOO) 0.736643 AUXIA COME, KATHLEEN TRUST, DEC'D (KGC) 1.104564 1.104564			KALE RAVERSHIRE CHILDREN DECD (BOO) 1.11/3/0 10722 CONE, KATHLEEN TRUST, DECD (BOO) 1.11/3/0 1.11/3/0 1.11/3/0 1.11/3/0 1.11/3/0	9						BUNN, FRANCES B. 0.004131 BUNN, FRANCES B. 0.004131 COLL, CHARLES H. 1.17288 COLL, CLARGE C. 0.527572 COLL, MON F. 0.004730 COLL, MAX W. II 0.004730 COLL, MAX W. III 0.004730 COLL, MAX W. III 0.004730 COLL, MAX W. III 0.004730 COLL, MAX W. IIII 0.004730 MYCO INGUSTRES, INC. 0.00431 MYANDER FEDERIX, JR. 0.00431 MYAN FROUGE, MEDICINCIN 0.00		
1964 1964	0662	2437 7310	310 310	5980 7500 7500 7500 7500 7500 7500 7500 75	0000 PARSE MENT 0000 PARSE IV COM #1 7500 SECTION 19: SE4 0000 401-202-S 6-13-1986 #750	0000 OPERATING	401-202-U 5-20-1986	AGREEMENT ROSS EG FED COM #2 SECTION 19: NE/4		0.004131 401-202.A 4-16-1975 0.006130 1.172383 0.527572 0.527572 0.527572 0.527572 0.527572 0.527572 0.527572 0.527572 0.527572 0.527572 0.527572 0.527572 0.527572 0.527572 0.527572 0.527572 0.527572 0.527572 0.527572 0.527572 0.527572 0.527572 0.527572 0.527572 0.527572 0.527572 0.527572 0.527572 0.527572 0.527572 0.527572 0.527572 0.527572 0.527572 0.527572 0.527572 0.527572 0.527572 0.527572 0.527572 0.527572 0.527572 0.527572 0.527572 0.527572 0.527572 0.527572 0.527572 0.527572 0.527572 0.527572 0.527572 0.527572 0.527572 0.527572 0.527572 0.527572 0.527572 0.527572 0.527572 0.527572 0.527572 0.527572 0.527572 0.527572 0.527572 0.527572 0.527572 0.527572 0.527572 0.527572 0.527572 0.527572 0.527572 0.527572 0.527572 0.527572 0.527572 0.527572 0.527572 0.527572 0.527572 0.527572 0.527572 0.527572 0.527572 0.527572 0.527572 0.527572 0.527572 0.527572 0.527572 0.527572 0.527572 0.527572 0.527572 0.527572 0.527572 0.527572 0.527572 0.527572 0.527572 0.527572 0.527572 0.527572 0.527572 0.527572 0.527572 0.527572 0.527572 0.527572 0.527572 0.527572 0.527572 0.527572 0.527572 0.527572 0.527572 0.527572 0.527572 0.527572 0.527572 0.527572 0.527572 0.527572 0.527572 0.527572 0.527572 0.527572 0.527572 0.527572 0.527572 0.527572 0.527572 0.527572 0.527572 0.527572 0.527572 0.527572 0.527572 0.527572 0.527572 0.527572 0.527572 0.527572 0.527572 0.527572 0.527572 0.527572 0.527572 0.527572 0.527572 0.527572 0.527572 0.527572 0.527572 0.527572 0.527572 0.527572 0.527572 0.527572 0.527572 0.527572 0.527572 0.527572 0.527572 0.527572 0.527572 0.527572 0.527572 0.527572 0.527572 0.527572 0.527572 0.527572 0.527572 0.527572 0.527572 0.527572 0.527572 0.527572 0.527572 0.527572 0.527572 0.527572 0.527572 0.527572 0.527572 0.527572 0.527572 0.527572 0.527572 0.527572 0.527572 0.527572 0.527572 0.527572 0.527572 0.527572 0.527572 0.527572 0.527572 0.527572 0.527572 0.527572 0.527572 0.527572 0.527572 0.527572 0.527572 0.527572 0.527572 0.527572 0.527572 0.527572 0.527572 0.5275772 0.5275772 0.5275772 0.52757772 0.5275772 0.57	1.319445 0.001022 0.004129 0.004129 0.004129 0.004121 1.940200 1.940200 0.004121 AGREENENT 0.004131 SECTON 20: SZ	REFERENCE

La construction la constructio
日本語の
出版

2	5			å	d d	* _
	10.00	10.00		40,90	121.30	ACRES
TOWNSHIP 19 SOUTH, RANGE 25 EAST, NMPM SECTION 20: SEASEA	TOWNSHIP 19 SOUTH RANGE 25 EAST, MAPM SECTION 20: W/ZW/ZSEANE/4	TOWNSHIP 19 SOUTH, RANGE 25 EAST, NMPM SECTION 20 EZWIZSE/ANE/4	TOWNSHIP 19 SOUTH RANGE 25 EAST, NAPM SECTION 20 EZSE/ANE/4	TOWNSHIP 19 SOUTH, RANGE 25 EVEN, NAPH SECTION 20: NEANE4	FOWNSHIP 19 SOUTH, RANGE 25 EAST, NMPM SECTION 18: LOT 4 (SWIASWA), EZSWA	OF LANDS
5.833333 CARL E. ROSS / ROGER HANKS NM-405-497 FEE - NBP 	10.000000 JAWAUES VALIGHT/MARA/THON NAL-MES-17/9-A FEEHB/P	10.000000 ELIA MJ. JONES 1044-400-1731 FEE - MBP	2.00000 SYMMLEY L. JONES ESTATE / MARATHON Net-est-tip 2.00000 JONEL JONES GLUNORE / MARATHON Net-tip 4.00000 MARTIN VATES, N. ESTATE 2.00000 GLUBERT, SJE GAVERETT 4.00000 ESSEG, & BALY G, WX	5.00000 PATIBLIA JOHNSON COOPER FEE - HSP 5.000000 S. P. JOHNSON, III, ETAL, TRUST NA-483-1184A FEE - HSP 10.000000 SPEAL, EVERSP, N.N.C. 1.000000 UNLEASED INNERALS 1.000000 UNLEASED INNERALS 3.333333 UNLEASED INNERALS 3.333333 UNLEASED INNERALS 3.333333 UNLEASED INNERALS	30.330000 JAPKISON PROPERTIES / CONVOCO HE - HSP 30.330000 JAUKAS B. LOBEWICK, ETAL / CONVOCO HALEAS B. LOBEWICK, ETAL / CONVOCO HALEASED INDEPAUS 30.320000 JALEASED INDEPAUS	ACRES STRAKL WAREPR AND DUTEL ATION DATE
ABO PETROLEUM CORPORATION SHARBRO OIL LIMITED COMPANY TRUST OLIVIDO PEGGY A YATES ESTATE OF LILLE M YATES YATES DRULING COMPANY YATES, JOHNA ABO PETROLEUM CORPORATION SHARBRO OIL LIMITED COMPANY TRUST O LIMITED COMPANY SHARBRO OIL LIMITED COMPANY SHARBRO OLI LIMITED COMPANY	VATES PETROLELAN CORPORATION	YATES PETROLEUMS CORPORATION YATES DRILLING COMPARAY ABO PETROLEUM CORPORATION MYCO INDUSTRIES, INC		VATES PETROLELIA CORPORATION VATES PETROLELIA CORPORATION SUCCAMENTO PARTNERS LIMITED UNIVEY E VATES HOLLYHOX LIMITED HOLLYHOX LIMITED JOHN W LODEWRX	VATES PETROLELIM CORPORATION VATES PETROLELIM CORPORATION SINTAL INC. SACRAMENTO PARTNERS LIMITED	AND PERCENTAGE
16.666669 (BP AMERICA PRODUCTION COMPANY 16.66667) IEVEN PRODUCTION CO., IP 8.33333 (COOP EARTH MINEPALS, LLC 16.66667) IEARD, MYRTILE 33.33334 (INCAM, JEWELT, 1 16.66667) IMATLOCK MINEPALS, LIMITED COMPANY 16.66667) IMATLOCK MINEPALS, LIMITED COMPANY 16.66667) IMATLOCK MINEPALS, LIMITED COMPANY 16.66667 (INATRONG ENCOVALTY COMPANY 16.66667 (INATRONG ENCOVALTY COMPANY 16.666666 (POWELL, BONNIE	100.000000 KQCH, IDUIGLAS, Q PANHANDLE ROYALTY COMPANY	JONES, LA	100.000000 (SAREET, CAROLSUE & ESTATE GILLADCE: JONEL & ESTATE JONES, STANLEYL ESTATE 100.000000 PITCH ENERGY CORPORATION 100.000000 100.000000 100.000000	HOOPER, J JOHNSON, PLC LIMITE SHARBRO SPIRAL, IN	100.000000 BALWICK LMITED PARTNERSHIP LOOEWICK, JOHN W PJC, LIMITED PARTNERSHIP SPIRAL, INC. 100.000000 100.000000	AND PERCENTAGE AND PERCENTAGE OWNBEY, JAMES L. TRUST OWNBEY, JAMES L. TRUST OWNBEY, JAMES L. TRUST OWNBEY, JAMES STEPHEN OWNBEY, JOHN C. SHAW, ARDISE INTER VIVOS TRUST SHAW, ARDISE INTER VIVOS TRUST SHAW, ARDISE INTER VIVOS TRUST SHAW, THORAL JR. THORNTON, JA E. WAGNON, MARGARET WIGHNON, MARGARET
1,12500 CHANGELSS, VOLLE DER KONG ESTATE 1,17100 CHANGELSS, VOLLE DER KONG ESTATE 0,390620 CHEV FLÖPENCE NESSION 0,390620 CHEV FLÖPENCE NESSION 1,502500 FREEMAN, ALLEE ANNUMNES 1,502500 FREEMAN, ALLEE 1,502500 FREE			2.50000 HAPSHYON CHI COMPANY 1.666640 1.550000 1.250000 3.750000 3.750000 3.750000 3.750000 3.750000 3.750000 3.750000 3.750000 3.750000 3.750000 3.750000 3.750000 3.750000 3.750000 3.750000 3.750000 3.750000 3.750000 3.750000 3.750000 3.750000 3.750000 3.750000 3.750000 3.750000 3.750000 3.750000 3.750000 3.750000 3.750000 3.750000 3.750000 3.750000 3.750000 3.750000 3.750000 3.750000 3.750000 3.750000 3.750000 3.750000 3.750000 3.750000 3.750000 3.750000 3.750000 3.750000 3.750000 3.750000 3.750000 3.750000 3.750000 3.750000 3.750000 3.750000 3.750000 3.750000 3.750000 3.750000 3.750000 3.750000 3.750000 3.750000 3.750000 3.750000 3.750000 3.750000 3.750000 3.750000 3.750000 3.750000 3.750000 3.750000 3.750000 3.750000 3.750000 3.750000 3.750000 3.750000 3.750000 3.750000 3.750000 3.750000 3.750000 3.750000 3.750000 3.750000 3.750000 3.750000 3.750000 3.750000 3.750000 3.750000 3.750000 3.750000 3.750000 3.750000 3.750000 3.750000 3.750000 3.750000 3.750000 3.750000 3.750000 3.750000 3.750000 3.750000 3.750000 3.750000 3.750000 3.750000 3.750000 3.750000 3.750000 3.750000 3.750000 3.750000 3.750000 3.750000 3.750000 3.750000 3.750000 3.750000 3.750000 3.750000 3.750000 3.750000 3.750000 3.750000 3.750000 3.750000 3.750000 3.750000 3.750000 3.750000 3.750000 3.750000 3.750000 3.750000 3.750000 3.750000 3.750000 3.750000 3.750000 3.750000 3.750000 3.750000 3.750000 3.750000 3.750000 3.750000 3.750000 3.750000 3.750000 3.750000 3.750000 3.750000 3.750000 3.75000000000000000000000000000000000000		2.343750 1.56250 1.56250 2.343750 2.343750 4.687500 4.687500 4.687500 4.687500 4.687500 4.687500 4.687500 4.687500 4.687500 4.687500 4.687500 4.687500 4.687500 4.687500 4.687500 4.687500 4.687500 4.687500 4.687500 4.687500 4.687500 4.687500 4.687500 4.687500 4.687500 4.687500 4.687500 4.687500 4.687500 4.687500 4.687500 4.687500 4.687500 4.687500 4.687500 4.687500 4.687500 4.687500 4.687500 4.687500 4.687500 4.687500 4.687500 4.687500 4.687500 4.687500 4.687500 4.687500 4.687500 4.687500 4.687500 4.687500 4.687500 4.687500 4.687500 4.687500 4.687500 4.687500 4.687500 4.687500 4.687500 4.687500 4.687500 4.687500 4.687500 4.687500 4.687500 4.687500 4.687500 4.687500 4.687500 4.687500 4.687500 4.687500 4.687500 4.687500 4.687500 4.687500 4.687500 4.687500 4.687500 4.687500 4.687500 4.687500 4.687500 4.687500 4.687500 4.687500 4.687500 4.687500 4.687500 4.687500 4.687500 4.687500 4.687500 4.687500 4.687500 4.687500 4.687500 4.687500 4.687500 4.687500 4.687500 4.687500 4.687500 4.687500 4.687500 4.687500 4.687500 4.687500 4.687500 4.687500 4.687500 4.687500 4.687500 4.687500 4.687500 4.687500 4.687500 4.687500 4.687500 4.687500 4.687500 4.687500 4.687500 4.687500 4.687500 4.687500 4.687500 4.687500 4.687500 4.687500 4.687500 4.687500 4.687500 4.687500 4.687500 4.687500 4.687500 4.687500 4.687500 4.687500 4.687500 4.687500 4.687500 4.687500 4.687500 4.687500 4.687500 4.687500 4.687500 4.687500 4.687500 4.687500 4.687500 4.687500 4.687500 4.687500 4.687500 4.687500 4.687500 4.687500 4.687500 4.687500 4.687500 4.687500 4.687500 4.687500 4.687500 4.687500 4.687500 4.687500 4.687500 4.687500 4.687500 4.687500 4.687500 4.687500 4.687500 4.687500 4.687500 4.687500 4.687500 4.687500 4.687500 4.687500 4.687500 4.687500 4.687500 4.687500 4.687500 4.687500 4.687500 4.687500 4.687500 4.687500 4.687500 4.687500 4.687500 4.687500 4.687500 4.687500 4.687500 4.687500 4.687500 4.687500 4.687500 4.687500 4.687500 4.697500 4.697500 4.697500 4.697500 4.6975000000000000000000000000000000000000	0.31/2500 0.31/2500 0.31/2500 0.31/2500 0.31/2500 0.31/2500 0.31/2500 0.31/2500 0.31/2500 0.31/2500 0.31/2500 0.31/2500 0.31/2500 0.31/2500 0.31/2500 0.31/2500 0.31/2500 0.31/2500 0.31/2500 0.31/2500 0.31/2500 0.31/2500 0.31/2500 0.31/2500 0.31/2500 0.31/2500 0.31/2500 0.31/2500 0.31/2500 0.31/2500 0.31/2500 0.31/2500 0.31/2500 0.31/2500 0.31/2500 0.31/2500 0.31/2500 0.31/2500 0.31/2500 0.31/2500 0.31/2500 0.31/2500 0.31/2500 0.31/2500 0.31/2500 0.31/2500 0.31/2500 0.31/2500 0.31/2500 0.31/2500 0.31/2500 0.31/2500 0.31/2500 0.31/2500 0.31/2500 0.31/2500 0.31/2500 0.31/2500 0.31/2500 0.31/2500 0.31/2500 0.31/2500 0.31/2500 0.31/2500 0.31/2500 0.31/2500 0.31/2500 0.31/2500 0.31/2500 0.31/2500 0.31/2500 0.31/2500 0.31/2500 0.31/2500 0.31/2500 0.31/2500 0.31/2500 0.31/2500 0.31/2500 0.31/2500 0.31/2500 0.31/2500 0.31/2500 0.31/2500 0.31/2500 0.31/2500 0.31/2500 0.31/2500 0.31/2500 0.31/2500 0.31/2500 0.31/2500 0.31/2500 0.31/2500 0.31/2500 0.31/2500 0.31/2500 0.31/2500 0.31/2500 0.31/2500 0.31/2500 0.31/2500 0.31/2500 0.31/2500 0.31/2500 0.31/2500 0.31/2500 0.31/2500 0.31/2500 0.31/2500 0.31/2500 0.31/2500 0.31/2500 0.31/2500 0.31/2500 0.31/2500 0.31/2500 0.31/2500 0.31/2500 0.31/2500 0.31/2500 0.31/2500 0.31/2500 0.31/2500 0.31/2500 0.31/2500 0.31/2500 0.31/2500 0.31/2500 0.31/2500 0.31/2500 0.31/2500 0.31/2500 0.31/2500 0.31/2500 0.31/2500 0.31/2500 0.31/2500 0.31/2500 0.31/2500 0.31/2500 0.31/2500 0.31/2500 0.31/2500 0.31/2500 0.31/2500 0.31/2500 0.31/2500 0.31/2500 0.31/2500 0.31/2500 0.31/2500 0.31/2500 0.31/2500 0.31/2500 0.31/2500 0.31/2500 0.31/2500 0.31/2500 0.31/2500 0.31/2500 0.31/2500 0.31/2500 0.31/2500 0.31/2500 0.31/2500 0.31/2500 0.31/2500 0.31/2500 0.31/2500 0.31/2500 0.31/2500 0.31/2500 0.31/2500 0.31/2500 0.31/2500 0.31/2500 0.31/2500 0.31/2500 0.31/2500 0.31/2500 0.31/2500 0.31/2500 0.31/2500 0.31/2500 0.31/2500 0.31/2500 0.31/2500 0.31/2500 0.31/2500 0.31/2500 0.31/2500 0.31/2500 0.31/2500 0.31/2500 0.31/2500 0.31/2500 0.31/2500 0.31/2500 0.31/2500 0.31/2500 0.31/2500 0.31/2500 0.31/2500 0.31/2
USES DI BELLO, ERME DORS DI BELLO, ERME DORS DI BELLO, ERME DORS DI BINNI, FRANCES HARRIMANI TRUST DORS DI BINNI, FRANCES H. DORS DI BINNI, ROBERT B. DORS DI BINNI, ROBERT B. DORS DI CULL CLARKE C. DI BILLIO COLL, CLARKE C. DI BILLIO COLL, CLARKE C. DI BILLIO COLL, LON F. II	AD PERIOLELIM CORPORATION HOLVIMOX, LTU LODEWICK, JOHN W LODEWICK, JOHN W LODEWICK, JUNEA PATRICIA MICO INDUSTRIES, INC. WARBURG EXPLORATION COMPANY NATES DRILLING COMPANY VATES DRILLING COMPANY VATES DRILLING COMPANY VATES PERIOLEUM CORPORATION	AD PETROLEUM CORPORATION HOLVINGOK, LTD LODEWICK, JOHN W. LODEWICK, JOHN W. MCODINUCISTRES, INC. MARGUNGS EXPLORATION COMPANY SACRAMENTO ENTROLEMITED SYRIAL. INC. YATES DERLING COMPANY YATES DERLING COMPANY YATES DERLING COMPANY	A BUSING AD PERIOLEUM CORPORATION HOLCHMOCK, LIVIN LODEWICK, LUNAR PATRICIA MICO INDUSTRIES, INC. MICABURG EXPLORATION COMPANY SACRAMENTO PARTNERS LIMITED SPIRAL, INC. VATES PETROLEUM CORPORATION VATES PETROLEUM CORPORATION	HOLLYNOCK LTW LODEWICK, LANA PATRICIA LODEWICK, LANA PATRICIA WICO INDUSTRIES, INC. MEARBURG EXPLORATION COMPANY SUCRAMENTO PATTNERS LIMITED STPRAL, INC. VATES PETROLEUM CORPORATION	CONE, KATHLEN TRUST, DECTD (BOC) CONE, KATHLEN TRUST, DECTD (BOC) CONE, IERWETH (G. CONE, IERWETH (G. CONE, TOW R. EPPLOREUS FETROLEIM CORP. INVERSIGNED FETROLEIM CO. HANNEY E. VITES COMPANY MULTEND CORPORATION COME, CATHE COME CARE EXPLOREMENT COME, CATHE COME CARE EXPLOREMENT COME, CARDENT COME, CARDENT CARE EXPLOREMENT COME, CORPORATION VITES PETROLEIM CORPORATION	AND PERCENTIO PARTINERS LIMITED SPIRAL, INC. VATES ENERGY CORPORATION VATES PETROLEUM CORPORATION
3.286611 (OPEATING 0.004139 SECTION 20: SZ 0.004129 SECTION 20: SZ 0.004129 (01-202.A 4-16-1875 0.05122 1.171875 0.527343 0.527343 0.527343 0.527343 0.527343 0.527343	0.625000 (OPEATING 2.08330) ROSS EG FED COM #10 2.08330) ROSS EG FED COM #10 2.08330) SECTION 18: NE/4 3.125000 (0+202-P 6-1-1992 6.250000 6.250000 0.025000 0.025000 0.025000	0.625000 (OPENATING 2.063340 ACREEMENT 2.063340 ACREEMENT 2.063340 RCSE G FED COM #10 2.063340 RCSE G FED COM #10 2.06330 RCTCON 18: NE44 3.125000 401-202-P 6-1-1982 6.256000 6.256000 0.0225000 0.0225000 0.0225000	0.625000 (OPERATING 2.083540 (OPERATING 2.08330) RCSS EG FED COM #10 2.08330 (SECTION 18. NE4 3.128300 (4)-202.P 6-1-1982 7.50000 6.250000 6.250000 6.250000 69.375000 69.375000	2.083301 ACREMENT 2.083301 ACSE 66 FED COM #10 2.083301 ROSS E67 FED COM #10 2.083301 ROSS E67 FED COM #10 2.083301 ROSS E67 FED COM #10 2.083301 ACREMENT 8.250000 0.025000 0.025000 0.025000 0.025000	0.284096 (CREATING 0.189379 (ACREATING 0.284070 SECTION 18: SW/4 0.084689 (AS-1110-A 11-1-1982 0.284070 1.425680 0.355080 0.355080 0.355080 0.286770 1.425680 0.286770 0.286770 1.425680 0.286770 0.286770 1.425680 1.425680 1.425680 1.425680 1.425680 1.425680 1.425680 1.425680 1.425680 1.425680 1.425680 1.425680 1.425680 1.425680 1.425680 1.425680 1.425680 1.425680 1.425680 1.425680 1.425680 1.425680 1.425680 1.425680 1.425680 1.425680 1.425680 1.425680 1.425680 1.425680 1.425680 1.425680 1.425680 1.425680 1.425680 1.425680 1.425680 1.425680 1.425680 1.425680 1.425680 1.425680 1.425680 1.425680 1.425680 1.425680 1.425680 1.425680 1.425680 1.425680 1.425680 1.425680 1.425680 1.425680 1.425680 1.425680 1.425680 1.425680 1.425680 1.425680 1.425680 1.425680 1.425680 1.425680 1.425680 1.425680 1.425680 1.425680 1.425680 1.425680 1.425680 1.425680 1.425680 1.425680 1.425680 1.425680 1.425680 1.425680 1.425680 1.425680 1.425680 1.425680 1.425680 1.425680 1.425680 1.425680 1.425680 1.425680 1.425680 1.425680 1.425680 1.425680 1.425680 1.425680 1.425680 1.425680 1.425680 1.425680 1.425680 1.425680 1.425680 1.425680 1.425680 1.425680 1.425680 1.425680 1.425680 1.425680 1.425680 1.425680 1.425680 1.425680 1.425680 1.425680 1.425680 1.425680 1.425680 1.425680 1.425680 1.425680 1.425680 1.425680 1.425680 1.425680 1.425680 1.425680 1.425680 1.425680 1.425680 1.425680 1.425680 1.425680 1.425680 1.425680 1.425680 1.425680 1.425680 1.425680 1.425680 1.425680 1.425680 1.425680 1.425680 1.425680 1.425680 1.425680 1.425680 1.425680 1.425680 1.425680 1.425680 1.425680 1.425680 1.425680 1.425680 1.425680 1.425680 1.425680 1.425680 1.425680 1.425680 1.425680 1.425680 1.425680 1.425680 1.425680 1.425680 1.425680 1.425680 1.425680 1.425680 1.425680 1.425680 1.425680 1.425680 1.425680 1.425680 1.425680 1.425680 1.425680 1.425680 1.425680 1.425680 1.425680 1.425680 1.425680 1.425680 1.425680 1.425680 1.425680 1.425680 1.425680 1.425680 1.425680 1.425680 1.425680 1.425680 1.425680 1.425680 1.425680 1.425680 1.425680 1.425680 1.425680 1.42568	

ACTES OF LANDS	ACRES SERVILINUMBER AND EXPROSTING DATE	LESSEE OF RECORD AND PERCENTAGE	BASIC ROYALTY AND PERCENTAGE	AND FREENDAGE AND ALL T
	15.000000 NEW MEDBICCO OSAGE COOP	VATES DRILLING COMPANY VATES, JOHN A. ABO PETROLEUM CORPORATION	33 333333 ROSS FAMILY LIVING TRUST 8.333334 ROSS, BERT & & OLETA F. 16.888887 ROSS, GARY	PROBANDI W TRADANIETTEAU - SAN RESEARCH POPERUS ANIETTEAU - SAN RESEARCH ATES ELTITO ETIMI CONDICIENTIAL - SAN RESEARCH ATES ELTITO ETIMI CONDICIENTIAL - SAN RESEARCH
	FEE - 1997	SHARBROOLLIMITED COMPANY TRUST Q UNIO PEGGY A YATES ESTATE OF LILLE M. YATES YATES DRILLING COMPANY YATES, JOHN A	16,666667 ROSS, J. T. 8,333331 ROSS, JOE E. 16,666668 ROSS, RALPH 33,333331 ROSS, ROBERT 8,333334 ROSS, ROMAD	
	1.666667 (LENA WE MENDYT, ETAL NMA 403-40740C FEE - 1999	ABO PETROLE IN CORPORATION SWARDO OIL LIMITED COMPANY ITRUST Q LIMIO PEGGY A YATES ESTATE OF LILLE M YATES YATES DRILLING COMPANY YATES, JOHNA	16 SWEART ROSS, WILLIAM 16 SORGERT SHEETS, ELIZABETH RUTH NIXON 8 333333 WEDDERBURN PROPERTIES, LLC 8 333333 WEDDERBURN PROPERTIES, LLC 33 333333	
	0.833333 JOE E. WENSS / ROGER HANKS NH . 403-407 FE FEE - HEP	ABO PETROLEUM CORPORATION SWARRO OLL NANTED COMPANY TRUST Q LIVNO PEGGY A YATES ESTATE OF LILLE M. YATES YATES DRILLING COMPANY YATES, JOHN A.	16,666666 16,6666667 18,6666667 13,333333 18,666667 33,333334 33,333334	SCHUMAN E ROUT SCHUMAN E ROUT SCHUMAN ADOLPH P. SCHUMAN ADOLPH P. SACE BULDING CORPORATION TRUST O LUMO PEOGY A YATES
	0,60333 AL TOWERDESS / ROCCER HANKS NM-403-487-03 FEE - New	JABO PETRICLENA CORPORATION SHARBRO OIL LIMITED COMPANY TRUST GLIWNO PEGGY A YATES ESTATE OF LILLE M. YATES YATES DRILLING COMPANY YATES, JOHNA	16.6400000 16.6400000 8.3333333 9.3333333 9.3333333 9.3333333	A CALL AND
	0,83333 BONNEEPONYELL / ROGER HANKS NN-403-497-141 FEE - 1497	ABO PETROLEUM CORPORATION SHARBRO DEL INMITE DE COMPANY TRUST Q UNIO PEGGY A YATES ESTATE OF LILUE M, YATES YATES ARLING COMPANY YATES JOHNA	15,04040000 15,04040000 13,033333 13,333333 13,333333 14,333333 14,344040000 14,344040000 14,344040000 14,344040000 14,344040000 14,344040000 14,344040000 14,344040000 14,344040000 14,344040000 14,344040000 14,344040000 14,344040000 14,344040000 14,344040000 14,344040000 14,344040000 14,34400000 14,34400000 14,34400000 14,34400000 14,34400000 14,34400000 14,34400000 14,34400000 14,34400000 14,34400000 14,34400000 14,34400000 14,34400000 14,34400000 14,34400000 14,34400000 14,34400000 14,34400000 14,3440000000 14,344000000 14,344000000 14,3440000000000000000000000000000000000	
:		ABD PETROLEUM CORPORATION SHARBRO OUL IMITED COMPANY TRUST Q UNIO PEGGY A YATES ISTATE OF LILLIE M. YATES YATES BULKING COMPANY YATES JOHNA	16,066666 16,066666 8,333333 16,066667 13,33333 16,066667 13,33333 16,066667	
- <u></u>	0.85334 (MYRTUE188440) / ROGER HANKS FEE - 1889 FEE - 1889	ABO PETROLEUM CROCKATION SHARRO OLI LIMITED COMPANY TRUST Q UNIO PEGGY A. YATES ESTATE OF LILLIE M. YATES YATES DRILLING COMPANY YATES, JOHN A.	10,000000 16,666667 8,333333 16,666667 33,333334 33,333334 33,333334	
	0.83334 C. R. MANDAL, ETUX / ROGER HANKS MM-403-400-4X FEE - NED	ABO PETROLENA CORPORATION SWAEBRO OLL LIMITED COMPANY TRUST OLWNO PEGGY A TATES ISTATE OF LILLE M. YATES YATES OFLILLIG COMPANY YATES, JOHN A.	16,6666686 16,6656687 8,333333 18,353333 19,353333 19,353333 19,353333 19,353333 19,353333 19,35333 19,35333 19,35333 19,35333 19,35333 19,35333 19,35333 19,35333 19,35333 19,35333 19,35333 19,35333 19,35333 19,35333 19,35333 19,35333 19,35333 19,35333 19,35333 19,35333 19,35333 19,35333 19,35333 19,35333 19,35333 19,35333 19,35333 19,35333 19,35333 19,35333 19,35333 19,35333 19,35333 19,35333 19,35333 19,35333 19,35333 19,35333 19,35333 19,35333 19,35333 19,35333 19,35333 19,35333 19,35333 19,35333 19,35333 19,35333 19,35333 19,35333 19,35333 19,35333 19,35333 19,35333 19,35333 19,35333 19,35333 19,35333 19,35333 19,35333 19,35333 19,35333 19,35333 19,35333 19,35333 19,35333 19,35333 19,35333 19,35333 19,35333 19,35333 19,35333 19,35333 19,35333 19,35333 19,35333 19,35333 19,35333 19,35333 19,35333 19,35333 19,35333 19,35333 19,35333 19,35333 19,35333 19,3533 19,3533 19,3533 19,3533 19,3533 19,3533 19,3533 19,3533 19,3533 19,3533 19,3533 19,3533 19,3533 19,3533 19,3533 19,3533 19,3533 19,3533 19,3533 19,3533 19,3533 19,3533 19,3533 19,3533 19,3533 19,3533 19,3533 19,3533 19,3533 19,3533 19,3533 19,3533 19,3533 19,3533 19,3533 19,3533 19,3533 19,3533 19,3533 19,3533 19,3533 19,3533 19,3533 19,3533 19,3533 19,3533 19,3533 19,3533 19,3533 19,3533 19,3533 19,3533 19,3533 19,3533 19,3533 19,3533 19,3533 19,3533 19,3533 19,3533 19,3533 19,3533 19,3533 19,3533 19,3533 19,3533 19,3533 19,3533 19,3533 19,3533 19,3533 19,3533 19,3533 19,3533 19,3533 19,3533 19,3533 19,3533 19,3533 19,3533 19,3533 19,3533 19,3533 19,3533 19,3533 19,3533 19,3533 19,3533 19,3533 19,3533 19,3533 19,3533 19,3533 19,3533 19,3533 19,3533 19,3533 19,3533 19,3533 19,3533 19,3533 19,3533 19,3533 19,3533 19,3533 19,3533 19,3533 19,3533 19,3533 19,3533 19,3533 19,3533 19,3533 19,3533 19,3533 19,3533 19,3533 19,35333 19,35333 19,35333 19,35333 19,35333 19,35333 19,35333 19,35333 19,35333 19,35333 19,35333 19,35333 10,35333 10,35333 10,35333 10,35333 10,35333 10,35333 10,35333 10,35333 10,3533 10,35333 10,35333 10,35333 10,35333 10,35333 10,35333 10,	
	2.500000 MARSHILL SWINSTON, INC. 2.5000000 FEE - HBD 5.000000 ATLANCE BED FIELD COMPANY	VATES PETROLEUM CORPORATION		
	FEE - HER	VATES PETROLEUM CORPORATION		
40.00 TOWNSHIP 19 SOUTH, RANGE 25 EAST, NAIPM SECTION 20: SWIASE/4	5.833333 CARL E. 805355 / ROGER HANKS NM-403-609 FEE - H839	JABO PETROLEJIA CORPORATION SHARBRO OIL LIMTED COMPANY ITRUST G LIMVO PEGGY A YATES ESTATE OF LILLE M, YATES YATES DRILLING COMPANY YATES, JOHNA	MAN HOR	
	2.500001 DOWNER BLWARDRISCN / READING & NM-403-437-44 FEE - HERF	ABO PETROLEUM CORPORATION SWABBRO DUL LIMITED COMPANY TRUST G UNWO PEGGY A. YATES ESTATE OF LILLIE M. YATES YATES DRILLING COMPANY YATES, JOHNA.	ARBURG EXP NHANDLE RO WELL, BONNI SS FAMILY LI SS, BERT A. I SS, GARY	0.731/200 Hardwards for Schutz,
		ABD PETROLEUM CORPORATION SHARBRO OLL LIMITED COMPANY TRUST Q LIMITE DEGGY A YATES ESTATE OF LILLIE M. YATES YATES DRULING COMPANY YATES, JOHN A	Ross J T. Ross Joe E. Ross Ralph Ross Rober Ross Rober Ross Robal	
	1,666671 LENA W MACIOTI, ETAL (NM-403-482-47) FEE - H82*	ABO PETROLEUM CORPORATION SHARBRO OIL LIMITED COMPANY TRUST O LIMIO PEGGY A. YATES ESTATE OF LILLIE M. YATES YATES DRILLING COMPANY	16.666667 (SHEETS, ELIZAPETH RUTH NIXON) 18.66667 WEDDERBURN PROPERTIES, LLC 8.333333 19.566666 19.566666	0 130000 REAL 0 130000 REAL 10000E SANFORD J. II 10000E SANFORD J. III 10000E SANFORD J. III

TR TRACT DESCRIPTION # ACRES OF LANDS						·····				22 40.00 TOWNSHI RANGE 25 SECTION :				
ON ACRES SERIAL NUMBER AND EDEPRIATIONSMATE	0.823334	0.653334 JAL TOON ROESJ PROCEER HANNES PRE - HBP PRE - HBP	0.833333 80064NiE PC00821 7804-403-45728 7FEE - HBP	0.823333 EFWELL HUTAN	0.83333 SAVATTLE HEMAND 9464-403-497-3 9FEE - HBP	0.553333 C. R. NIXONJER Man-403-487.4. FEE - HBP	3,750000(COLL PROZEET) 1944-403-4978 FEE - HBP	1.2500001111144.Httessee 1944-403-49748 FEE - HBP	2:500000 WAARSHALL & WY MA-403-1788 FIEL - HSP 2:500000 FIEL - HSP 2:500000 FIEL - HSP 2:500000 FIEL - HSP		2.500000 BOOM-NEH 18038 1904-4/03-445-445-445 FEE - Hisp	15.000000 NEW NEXODO2534GE COOP NM-403-497-8 FEE - HBP	1.888867 LENA, W. HEISH, JETAL NGL403-497-C FEE - HBP	0.83333 JOE E. ROSS/HEDJOER HANKS MAL-103-1974E FEE - HBP
			SOCIAVILE POWERLL / ROGER HAVKS SHA MAA 403 45778 IRU FREE - HISP IRU FREE - HISP IRU	ERWELL WITHIN / ROCER WANKS 400			R HANKS	HALLAN HIMMERCOOLL, TRUSTEE SHAD HAL403-49748 TRU FEE - HBP SEE TRU YAT	MUNRO		DING &			
LESSEE OF RECORD AND PERCENTAGE	ABO PETROLEUM CORPORATION SWARBRO OIL LIMITED CONPANY TRUST Q LIMIO PEGGY A. YATES ESTATE OF LILLE M. YATES STATE OF LILLE M. YATES DELLING COMPANY YATES JOHN A	ABO PETROLEUM CORPORATION SUARBRO OL LIMITED COMPANY TRUST OL WID PEGGY A. VATES ESTATE OF LILLIE M. VATES VATES DRILLING COMPANY VATES, JOHLAG COMPANY	AGO PETROLEUM CORPORATION SHARBRO OLL LIMITED COMPANY TRUST OLUWIN PEGGY A. YATES ESTATE OF LILLE M. YATES VATES DRILLING COMPANY YATES, JOHN & COMPANY	ABO PETROLEUM CORPORATION SHARBRO OL LIMITED COMPANY TRUST OL UNO PEGGY A. VATES ESTATE OF ULLUE M. VATES YATES DRILLING COMPANY YATES, JOHLA G.	ABO PÉTROLÉLIAI CORPORATION SHARBRO OL LIMITEO COMPANY TRUST QUWO PEGGY A YATES ESTATE OF LILLE M, YATES YATES DRILLING COMPANY YATES, JOHN A.	AGO PETROCIELIM CORPORATION SHARBRO OIL LIMITED COMPANY TRUST O LUMYO PEGGY A. YATES ESTATE OF LILLIE M. YATES YATES DRILLING COMPANY YATES, JOHN A.	ABO PETROLEUM CORPORATION SHAGBRO OLL UNITED COMPANY TRUST Q U/W/O PEGGY A. YATES ESTATE OF ULLUE M. YATES VATES DRILLING COMPANY YATES, JOHNA.	ABO PETROLEUM CORPORATION SHARBRO OIL LUMITED COMPANY TRUST O LUMYO PEGGY A. YATES ESTATE OF LILLIE M. YATES YATES DRILLING COMPANY YATES JORLA GOMPANY	VATES PETROLEUM CORPORATION	ABO PETROLEUM CORPORATION SHARBRO OIL LIMITED COMPANY TRUST OI ULWID PEGGY A. YATES ESTATE OF LILLIE M. YATES YATES DRILLIDE GOMPANY YATES, JOHN A.	ARD PETROLEUM CORPORATION SWARBRO OIL LIMITED COMPANY TRUST QLIVNO PEGGY A. YATES ESTATE OF LILLE M. YATES VATES DRILLING COMPANY YATES, JOHN A.	ABO PETROLEUM CORPORATION SHARBRO OIL LIMITED COMPANY TRUST Q UNIVO PEGGY A. YATES ESTATE OF LILLIE M. YATES YATES DRILLING COMPANY YATES, JOHLA A.	ABO PETROLEUM CORPORATION SHARBRO OIL LIMITO ECOMPANY TRUST Q UNVIO PEGGY A VATES ESTATE OF LILLIE M. VATES ESTATE OF LILLIE M. VATES VATES DRILLING COMPANY	ABO FETROLEUM CORPORATION SHARBRO OIL UMITED COMPANY TRUST O ULWIO PEGEY A.: YATES ESTATE OF ULLIE M. YATES
BASIC ROYALTY AND PERCENTAGE	10.666666 9.323333 9.252334 9.252334 9.252334	18.555555	16.6666666 16.6666666 3.333333 3.3333334 3.3333334 3.3333334	16,6666667 8,35656667 9,355553 9,355553 9,355555 9,355555 9,355555 9,355555 9,355555 9,355555 9,355555 9,355555 9,355555 9,355555 9,355555 9,355555 9,355555 9,355555 9,355555 9,355555 9,355555 9,355555 9,355555 9,355555 9,355555 9,355555 9,355555 9,355555 9,355555 9,355555 9,355555 9,355555 9,355555 9,355555 9,355555 9,355555 9,355555 9,355555 9,355555 9,355555 9,355555 9,355555 9,355555 9,355555 9,355555 9,355555 9,355555 9,355555 9,355555 9,355555 9,355555 9,355555 9,355555 9,355555 9,355555 9,355555 9,355555 9,355555 9,355555 9,355555 9,355555 9,355555 9,355555 9,355555 9,355555 9,355555 9,355555 9,355555 9,355555 9,355555 9,355555 9,355555 9,355555 9,355555 9,355555 9,355555 9,355555 9,355555 9,355555 9,355555 9,355555 9,355555 9,355555 9,355555 9,355555 9,355555 9,355555 9,355555 9,355555 9,355555 9,355555 9,355555 9,355555 9,355555 9,355555 9,355555 9,355555 9,355555 9,355555 9,355555 9,355555 9,355555 9,355555 9,355555 9,355555 9,355555 9,355555 9,355555 9,355555 9,355555 9,355555 9,355555 9,355555 9,355555 9,355555 9,355555 9,355555 9,355555 9,355555 9,355555 9,355555 9,355555 9,355555 9,355555 9,355555 9,355555 9,355555 9,355555 9,355555 9,355555 9,355555 9,355555 9,355555 9,355555 9,355555 9,355555 9,355555 9,355555 9,355555 9,355555 9,355555 9,355555 9,355555 9,355555 9,355555 9,355555 9,3555555 9,35555555555	16,6666896 16,6666896 8,353553 8,353553 3,353553 4,353553 8,353553	16.6666866 16.6666866 8.33333 8.333334 3.333334 3.333334	16 B696080 16 E696687 19 333333 19 5696677 19 3333333 19 333333 19 3596677 19 333333 19 3596677 19 35 19 35 10 35 10 10 10 10 10 10 10 10 10 10 10 10 10 10 10 10 1	16 6866677 18 68666877 19 33 333334 19 33 333334	100.000000	16.565555 DEVON ENERGY PRODUCTION CO., LP 16.565557 GOOD EARTH MINEPALS, LLC 5.33333 (HEARD, MYRTLE 16.565567 DEVAM, LEVELT, 16.565567 DEVAM, LEVELT, 15.33333 (MEARBURG EXPLORATION COMPANY 8.33333 (MEARBURG EXPLORATION COMPANY	PANHANDI POWELL, B ROSS, FAM ROSS, BER ROSS, GAP	ROCRO	16.666667 WEDDERBURN PROPERTIES, LLC 16.666667 16.6666666 16.6666666	16.0000066 16.0000066 16.0000667 16.0000667
OVERRIDING ROYALTY						2 8				1.1771600 0.300000 0.300000 0.300000 0.300000 0.300000 0.300000 0.300000 0.300000 0.300000 0.300000 0.300000 0.300000 0.300000 0.300000 0.300000 0.300000 0.300000 0.300000 0.300000 0.300000 0.300000 0.300000 0.300000 0.300000 0.300000 0.300000 0.300000 0.300000 0.300000 0.300000 0.300000 0.300000 0.300000 0.300000 0.300000 0.300000 0.300000 0.300000 0.300000 0.300000 0.300000 0.300000 0.300000 0.300000 0.300000 0.300000 0.300000 0.300000 0.300000 0.300000 0.300000 0.300000 0.300000 0.300000 0.300000 0.300000 0.300000 0.300000 0.300000 0.300000 0.300000 0.300000 0.300000 0.300000 0.300000 0.300000 0.300000 0.300000 0.300000 0.300000 0.300000 0.300000 0.300000 0.300000 0.300000 0.300000 0.300000 0.300000 0.300000 0.300000 0.300000 0.300000 0.300000 0.300000 0.300000 0.300000 0.300000 0.300000 0.300000 0.300000 0.300000 0.300000 0.300000 0.30000 0.300000 0.300000 0.300000 0.300000 0.300000 0.300000 0.300000 0.300000 0.300000 0.300000 0.300000 0.300000 0.300000 0.300000 0.300000 0.300000 0.300000 0.300000 0.300000 0.300000 0.300000 0.300000 0.300000 0.300000 0.300000 0.300000 0.300000 0.300000 0.3000000 0.300000 0.300000 0.300000 0.300000 0.300000 0.300000 0.300000 0.300000 0.300000 0.300000 0.300000 0.300000 0.300000 0.300000 0.300000 0.300000 0.300000 0.300000 0.300000 0.300000 0.300000 0.300000 0.300000 0.300000000	A67500 (HUMANGYA KERERAY A A087500 (HEXUANES AK KERERAY 0.001500 (CEXUANE ELEXABETH J 0.000500 (CEXUAN ELEX	0.330022 V.U.S.SE INCLUMICOV 0.455440 0.355460 0.355460 0.355460 0.455648 0.4554 0.456648 0.4554 0.456648 0.4554 0.130020	0.190720	
ow set to set	2228 2222 2222 2222 2222 2222 2222 222													NVd Providence State
WORKING INTEREST	OLVER, WILLIAM B. TRUST PANHANDLE MOVALTY COMPANY SCHUMAN, ADOLPH P. SHARBRO OL LIMITED COMPANY SHARBRO OL LIMITED COMPANY SHARE BUILDING CORPORATION TRUST O LIMIO DEGGY A. YATES	VAN VRANKEN, FREDERICK, JR VATES DRILING CONPANY VATES PETROLEUM CORPORATION VATES, JOHN A								ABO PETROLEUM CORPORATION BROLLO, ERNIE BROWN BROTHERS HARRIMAN TRUST BUNN, ROBERT B. BUNN, ROBERT B. BUNN, ROBERT B. BUNN, ROBERT B. COLL, CHARLES H.	COLL MAX W. II COLL YON E. COLT YON E.	U COLL, SALLY RODGERS DETEMPEL, MELAVIE COLL ESTATE OF ILLLE M. YATES GENDRON, J. W. GENDRON, J. DAVID	DEL JOSEPH R. JEL SANFORD J., III JEL SANFORD J., III ASAKI, DR. ISAAC A. ER BETSY H. ER BETSY H. DE CALLE IS OF CONTINC	D INDÚSTRIES, INC. ER, WILLIAM B. TRUST WNIDLE ROYALTY COMPANY MAN, ADOLPH P.
REFERENCE	0.004122 9.375000 0.004123 1.319445 0.010322 1.949302	0.004129 6.50722 68.015313 1.049308								3.819445 OPERATING 0.004129 AGREEMENT 0.004129 AGREEMENT 0.004129 AGREEMENT 0.004129 AGREEMENT 0.004129 0.004125 0.004125 0.004125 1.171075	0.5277443 0.5277443 0.0684871 0.0684871 0.0684875 0.016756	0.48750 0.018750 0.002065 1.527776 0.006194 0.006194	0.000689 0.000688 0.004128 0.002065 3.425000	4 583333 0.004130 9.375000 0.004129

# ACRES OF LANDS	ACRES SEBAL NUMBER_AND DISSUSS AUXION ROSS I PROBER HAVKS 0.833333 AUXION ROSS I PROBER HAVKS FIEL HEP 0.833334 OUTBALE POWELL_PROGER HAVKS FIEL HEP 0.833334 CHER. HEP 0.833334 CHER. HEP 0.833334 HEE. HEP 0.833334 HEE. HEP 0.833334 HEE. HEP	LESSEE OF RECORD MD PERCENTAGE INTES_JOHNA SHARBRO OLLIMITED COMPANY SHARBRO OLLIMITED COMPANY SHARBRO OLLIMITED COMPANY IRUST Q UNIO PEGGY A VATES ESTATE OF LILLE M, VATES SHARBRO OLLIMITED COMPANY IRUST Q UNIO PEGGY A VATES ESTATE OF LILLE M, VATES ESTATE OF LILLE M, VATES ESTATE OF LILLE M, VATES SHARBRO OLLIMITED COMPANY IRUST Q UNIO PEGGY A VATES STATES DELLING COMPANY VATES DELLING COMPANY IRUST Q UNIO PEGGY A VATES ESTATE OF LILLE M, VATES INTES DELLING COMPANY IRUST Q UNIO PEGGY A VATES ESTATE OF LILLE M, VATES INTES DELLING COMPANY
	1.250000 FLAG REDFERNIOL COMPANY / MUNRO 5.00000 FLAG REFERNIOL COMPANY / MUNRO	
222 40.00 TOWNSHIP 19 SOUTH, RANGE 25 EAST, NAPM SECTION 20: SWASW/4	5.83333 CME, E ROSS / RINGER HAVKS 5.83333 CME, E ROSS / RINGER HAVKS REE. HEP REE. HEP REE. HEP REE. HEP REE. HEP REE. HEP	ABO PETROLEUM CORPORATION SHARBRO ON LUMITED COMPANY TRUST O LIVID PEGOY A VATES ESTATE OF LULUE M VATES VATES DRILLING COMPANY YATES, JOHNA MO PETROLEUM CORPORATION SHARBRO ON LUMITED COMPANY
	15.00000 NEW MEXAD	YATES, JOHNA ISAO PEERGUENI CORPORATION SHABBRO ON LUNTED COMPANY TRUST OL UNIVO PEGGY A YATES ESTATE OF LILLE M, YATES YATES, DRILING COMPANY YATES, UNIA
	1,666667 (12904, W), HILDY, EDAL 1004-003-497-C FEE-HEP	JABO PETROLELIN CORPORATION SHARBRO OIL LIMITED COMPANY TRUST Q UW/O PEGGY A VATES ESTATE OF LILLE M, VATES YATES DRILLING COMPANY YATES, JOHNA.
	0.833333 JOE E. ROSS / RODGER HANKS Nal-407-E FEE - HEP	ABO PÉTROLEUM CORPORATION SHARBRO OIL LIMITED COMPANY TRUST Q UMVO PEGGY A VATES ESTATE OF LILLIE M, YATES YATES DRILLING COMPANY
	0.833333 ALTON ROSS / REDGER HANKS	YATES, JOHN A.

				25 40.00 TOWNSHIP 19 SOUTH, RANGE 25 EAST, NMPM SECTION 21: SW/4NE/4	24 40.00 TOWNSHP 18 SOUTH, RANGE 25 EAST, NNPM SECTION 21: SE/ANE/4				23 40.00 I LOWNSHIP TA SOUTH, RANGE 25 EAST, NAPM SECTION 21: NE/ANE/A								# ACRES OF LANDS
0.83333) RODES, JAL TON / ROBERT HANKS NOR-4021-497-6 FEE- HEBP		1,866667 HELST, LLENA W., ELENA Nal-ERED-487-C FEE-860P	5.85353 GAME PROSS PROMETER PRINKS FEE-HEP		20.00000 JEanin, & Lester Multinky 20.00000 Hand Elvink Commo	7 500000 RAISHINIX, JR. 7.500000 SATA C. GARRE 1510M	5,000000 KENNANCEE CONFURATION 2,500000 WILLING E, FARMA TRUST	2.500000 /R.B.JARDDKE Nal-4000-1832 FEE-HEBP	FEE-MEDP			S.J.SOUND (JEELEHANGOOCH INNELINNG, JANGGEN FRANK) New (1999-1971) FEEL-Hillipp	0.83333 C. REJAKION, ETURERROGER HANKS FEE-HEBP	UUSSSSSI MARKAILE TEA-VILVAMINALER TAVINA PERE-MEDP PERE-MEDP			EXPRESSATION DATE
ABO PETROLEUN CORPORATION SHARBRO OLL'UNTED COMPANY TRUST Q LUMO PEGGYA, VATES ESTATE OF LULE M, VATES VATES DRILLING COMPANY VATES, JOHNA	AND VE INCOLEMI CONCORATION SHARRO OLL LIMED COMPANY TRUST Q UNIVO PEGGY A YATES ESTATE OF LILLE M. YATES YATES DRILLING COMPANY YATES, JOHN A	YATES PETROLEUM CORPORATION	AD FEINCULAR CORVENIENT SHARRO OLL LAR CORVENIENT TRUST QUAND PEGGY A. YATES ESTATE OF LULE M. YATES YATES DRULING COMPANY YATES, JOHNA	SACKAMENTO PARTNERS SACKAMENTO PARTNERS OIL LIMITED COMPANY ESTATE OF LILLE M. YATES	NEARBURG EXPLORATION COMPANY NEARBURG EXPLORATION COMPANY	NEARBURG EXPLORATION COMPANY NEARBURG EXPLORATION COMPANY	NEARBURG EXPLORATION COMPANY NEARBURG EXPLORATION COMPANY	ABO PETROLEUM COMPORATION MYCO INDUSTRIES, INC. YATES DRILLING COMPANY YATES PETROLEUM CORPORATION	MYCO I INVITAMI ON CONTANT MYCO INDUSTRIES, INC. YATES DRILLING COMPANY YATES PETROLEUM CORPORATION	1	JAGO PETROLEUM CORPORATION GUARGRO OL LUNED COMPANY TRUST QUMMO PEGGY A. YATES ISTATE OF LULE M. YATES INTES DRILLING COMPANY VATES, JOHN A.		AND PETROLEUM CORPORATION SHARBRO OIL LUMIC DOMPANY TRUST Q LUMO PEGGY A YATES ESTATE OF LULIE M. YATES YATES DIRLUM COMPANY YATES JOHN A	SWARRO OK LAMITED COMPANY SWARRO OK LAMITED COMPANY TRUST Q UNVO PEGGY A. YATES ESTATE OF LULE M. YATES YATES BORLING COMPANY YATES, JOHN A.	AS PETROLEUM CORPORATION SHARBRO OIL LUNED COMPANY TRUST O LUNIO PEGGY A YATES ESTATE OF LULE M. YATES YATES BIRLLING COMPANY YATES, JOHN A.	SWARBRO OLL LIMITED COMPANY TRUST OL UMNO PEGGYA YATES ESTATE OF LLLEE M. VATES YATES DRILLING COMPANY YATES, JOHN A	AND PERCENTAGE
16 666660 SHEETS, ELIZABETH RUTH NIXON 16 666667 WEDDERBURN PROPERTIES, LLC 8.33333 16 66667 33 333334 8.333334	ROSS, JO ROSS, RO ROSS, RO ROSS, RO ROSS, RO	ROSS FAMILY LIV ROSS, BERT A & ROSS, GARY	10.000000 PEANU, MTINUE 19.606067 INATLOOK MINEPALS LIMITED COMPANY 19.606067 INEARBURG EXPEDIATION COMPANY 33.33334 PANHAIDER ROYALTY COMPANY 8.333335 POWELL BONNIE	25.000000 DEVON ENERGY PRODUCTION CO., LP 25.000000 DEVON ENERGY PRODUCTION CO., LP 25.000000 GOOD EARTH MINERALS, LLC	100,000000 CRUBS, MARY ELANE, TRASTRE		100.000000 PTICH ENERGY CORPORATION	GARRETS LACEY, LIN MCKINNIS, PANHANDI			16.666666 16.655667 8.333333 16.666667 33.33333	10.000000 16.066667 16.066667 33.333334 8.333335	16.6666666 16.6666667 16.6666687 19.333333 16.6666687 19.3333333	16,666667 6,666667 16,866667 16,866667 13,333334 33,333334 33,333334	15,666666 16,666667 8,333333 16,666667 33,333333 8,333333	8.353333 16.666667 13.353334 33.35334 8.353333	AND PERCENTAGE
A Constant of Cons	0.223000 0.223000 0.223000 0.23000 0.23000 0.23000 0.23000 0.23000 0.23000 0.23000 0.23000 0.23000 0.23000 0.23000 0.23000 0.23000 0.23000 0.23000 0.23000 0.23000 0.23000 0.23000 0.23000 0.23000 0.23000 0.23000 0.23000 0.23000 0.23000 0.23000 0.23000 0.23000 0.23000 0.23000 0.23000 0.23000 0.23000 0.23000 0.23000 0.23000 0.23000 0.23000 0.23000 0.23000 0.23000 0.23000 0.23000 0.23000 0.23000 0.23000 0.23000 0.23000 0.23000 0.23000 0.23000 0.23000 0.23000 0.23000 0.23000 0.23000 0.23000 0.23000 0.23000 0.23000 0.23000 0.23000 0.23000 0.23000 0.23000 0.23000 0.23000 0.23000 0.23000 0.23000 0.23000 0.23000 0.23000 0.23000 0.23000 0.23000 0.230000000000	0.401040 FOW BROWN INC 5.5 K	0.280 1.074 7.031 0.280	1.074240 CLARK EXCEPTION CONTRACTOR CONTRACT			3.515640 5000 400 400 400 400 400 400 400 400	0.312400 0.312400 0.312400 7.031250	0.312460 COM BROWNING: 10.324 0.156280 COM BROWNING: 10.324 0.156280 COM BROWNING: 10.324								
			1000 PEARONA EVALUATION COMPANY 2012/2013 SECAMENTO PARTNERS LIMITED 2014/2013 SHARBRO OLI, LIMITED COMPANY 2012/2017 VATES PETROLEUM CORPORATION 2012/2017				VATES PETROLEUM CORPORATION										AND PERCENTAGE
			LM(TED 0.2004;FAV) LM(TED 0.2004;1401-202-X 8-23-1994 APANY 0.130210 7 7 2.197500 27(ATICN 46.822911	2.187500 0.130210 2.187500	VATION 2.887500 (DERATING 0.1302/10/GREEMENT 2.187500 (ALTO AOL COM #1 0.2804/10/SECTION 21: NE/4 UPANY 30.739750 (SECTION 21: NE/4 0.2804/10/CO2X 8-23-1994 UMITED 0.2804/10 (401-202-X 8-23-1994 UMANY 0.1302/10 (401-202-X 8-23-1994 VEANY 0.1302/10 (2000) 1 V 0.1302/10 (2000) 1 VEANY 0.1302/10 (2000) 1 VEANY 0.1302/10 (2000) 1		ORATION 46.822911	0.260411 0.130211 15.36000 2.18750	0, 130210 ALTO AOL COM #1 0, 130210 ALTO AOL COM #1 2, 187500 ALTO AOL COM #1 30,733750 SECTION 21: NE/4								

				26 80.00 TOWNSHIP 18 SOUTH, RANGE 25 EAST, NMPM SECTION 21: E2XWV4		
5.00000 BEDFRISON BEDWIE H. CROSS TIMBERS THE - H91A THE - H81 5.000000 FRANKUCE BEDWAL TY COMPANY THE - H81 5.00000 BEDFRE-MICCHE COMPORATION S.00000 BEDFRE-MICCHE COMPORATION S.00000 BEDFRE-MICCHE COMPORATION S.00000 BEDFRE-MICCHE COMPORATION S.00000 BEDFRE-MICCHE COMPORATION BEDFRE-H812 5.00000 BEDFRE-MICCHE COMPORATION BEDFRE-H812 5.00000 BEDFRE-MICCHE COMPORATION	1,000000 MILLIXAN, JEWIEL / ROGER HANKS FRE - HBP 1.00007 MEATO, MATTILE/ROGER HANKS 7000-407-40 702E - HBP	Contraction of the local data and the local data an	3 XXXXX BEDT I LEWNE, BTA BER-103-107 C 1.66660 BEDSS, JOE E JANDOGER HANKS BER-107 E BER-148P BER-148P	2.200000000000000000000000000000000000	1.25000 BELANA (), MARTINE H, CROSS TIMBERS 1.25000 BELANA (), HERMANE H, CROSS TIMBERS 1.25000 BELANA (), 1914A 1.25000 BELANA (), 1914A 1.250000 BELANA (), 1914A 1.2500000 BELANA (), 1914A 1.250000 BELANA (), 1914A 1.25000000000000000000000000000000000000	1 10 11 11 11 11 11 11 11 11 11 11 11 11
VATES PETROLEUN CORPORATION ABO PETROLEUN CORPORATION MICO INDUSTRIES, INC. VATES DETROLEUN CORPORATION VATES PETROLEUN CORPORATION VATES PETROLEUN CORPORATION NEARBURG EXPLORATION COMPANY INEARBURG EXPLORATION COMPANY	ABO PETROLEUM CORPORATION SHARBRO OL LIMATED COMPANY TRUST O LIMATE OCMPANY YATES DRILLING COMPANY YATES, JOHNA BAG PETROLEUM CORPORATION SHARBRO OIL LIMATED COMPANY SHARBRO OIL LIMATED COMPANY TRUST O LIMATED COMPANY YATES DRILLING COMPANY	SHARERO OL LUMITED COMPANY SHARERO OL LUMITED COMPANY ITRUST O LUMIO PEGGY A YATES ESTATE OF LULIE M YATES YATES DELLING COMPANY YATES DELLING COMPANY TRUST O LUMIO PEGGY A YATES ESTATE OF LULIE M YATES YATES DELLING COMPANY YATES JUNIA	ABO PETROLEUM CORPORATION ABO PETROLEUM CORPORATION SHABBRO OL LUMITED CORPORATION SHABBRO OL LUMITED CORPORATION STATES DRILLING COMPANY YATES DRILLING COMPANY YATES DRILLING COMPANY	NEARBURG EXPLORATION COMPANY SACRAMENTO PARTNERS UMITED SHARBRO OL LIMITED COMPANY ESTIATE OF LIALE M. YATES ABO PETROLEUM CORPORATION SHARBRO OL LIMITED COMPANY SHARBRO OL LIMITED COMPANY SHARBRO OL LIMITED COMPANY ATTES DEL LIMITED COMPANY	SAUGH FE INCLUME CONFORMATION SAUGH FE INCLUME CONFORMATION TRUST Q UMMO PEGGY A, YATES ESTATE OF ULLIE M, YATES STATES PETROLEMA COMPORATION YATES PETROLEMA COMPORATION MICO NUCLINE COMPORATION MICO NUCLINE COMPORATION VITES PETROLEMA COMPORATION YATES PETROLEMA COMPORATION YATES PETROLEMA COMPORATION YATES PETROLEMA COMPORATION YATES PETROLEMA COMPORATION YATES PETROLEMA COMPORATION YATES PETROLEMA COMPORATION	ABO PETROLEUM CORPORATION SHARBRO OLL LIMITED COMPANY TRUST Q LIMITED COMPANY TRUST Q LIMITED COMPANY YATES DEILLIME COMPANY YATES DEILLIME COMPANY SHARBRO OLL LIMITED COMPANY SHARBRO OL LIMITED COMPANY HATES DEILLIMG COMPANY YATES DEILLIMG COMPANY YATES DEILLIMG COMPANY YATES DEILLIMG COMPANY
	10.000000 10.000000 10.000000 10.000000 10.000000 10.000000 10.000000 10.000000 10.000000 10.000000 10.000000 10.000000 10.000000 10.000000 10.000000 10.000000 10.000000 10.000000 10.000000 10.000000 10.000000 10.000000 10.000000 10.000000 10.000000 10.000000 10.000000 10.000000 10.000000 10.000000 10.000000 10.000000 10.000000 10.000000 10.000000 10.000000 10.000000 10.000000 10.000000 10.000000 10.000000 10.000000 10.000000 10.000000 10.000000 10.000000 10.000000 10.000000 10.000000 10.000000 10.000000 10.000000 10.000000 10.000000 10.000000 10.000000 10.000000 10.000000 10.000000 10.000000 10.000000 10.000000 10.000000 10.000000 10.000000 10.000000 10.000000 10.000000 10.000000 10.000000 10.0000000 10.000000 10.000000 10.000000 10.000000 10.000000 10.000000 10.000000 10.0000000 10.000000 10.000000 10.0000000 10.00000000		ROSS FA ROSS FA ROSS A ROSS A ROSS A ROSS RO ROSS RO ROSS RO ROSS RO ROSS RO	100.000000 25.000000 25.000000 16.666667 16.666667 16.666667 16.666667 16.666667 16.666667		16.6666666 16.6666667 16.666667 16.666667 16.666667 16.666667 16.666667 16.666667 16.833333 16.833333
				1.56550 SAMPLESTOLLEDENNU SUM 0.53710 SAMPLESTOLLEDENNU SUM 0.53710 SAMPLESTOLLEDENNU SUM 0.53710 SAMPLESTOLLET NESSAUL 1.55550 SAMPLESTOLLET NESSAUL 1.55550 SAMPLESTOLLET NESSAUL 1.55550 SAMPLESTOLLET NESSAUL 1.55550 SAMPLESTOLLET NESSAUL 1.55550 SAMPLESTOLLET NESSAUL 1.55550 SAMPLESTOLLET NESSAUL		
		MEARBURG EXPLORATION COMPANY PICH EVERCY CORPORATION SUCRAMENTO PARTNERS LIMITED SUCRAMENTO PARTNERS LIMITED SUCRAMENTO PARTNERS LIMITED SPERAL NC. YATES DEILLING COMPANY YATES PETROLEUM CORPORATION	A LINE COLL, MAX W. II ALSO COLL, MAX W. II ALSO COLL MAX W. II ALSO COLL MAX W. II ALSO COLL MAX W. II COLL SULVENCIAL COLL RELATED REITH COLL SULV PROCERS DETEMPLE. MELVIE COLL DETIMPLE. MELVIE COLL DETIMPLE. MELVIE COLL DETIMPLE. MELVIE COLL DETIMPLE. MELVIE COLL LOCEWICK, LUIRA PATRICIA MYCO ROUSTINES, MC.	ABO PETROLEUM CORPORATION BLANTON, KIMBERLY STEWART U.S. OLL, CHARLES H. U.S. OLL, CHARLES H. U.S. OLL, CLARKE C. T. S. OLL, ENC. J. U.S. D. OLL, ENC. J. U.S. M. D. OLL, LON F. II D. OLL, DOLL, LON F. II		
				7.50000 OPERATING 0.260417 AGREEMENT 1.562500 HOOPER AND #2 0.260417 SECTION 21: NN/4 0.703125 403-497-U2 4-14-1993 0.710325 0.371975 0.270418		

	28 120.00	28 40,08	27 40.00	TR TRACT # ACRES
	0 TOWNSHIP 19 SOUTH, RANGE 25 EAST, NAPM SECTION 21: NW/ASW/4, EZSW/4	FONCE 25 EAST, NAPH SECTION 21: SW/AWV/4	SECTION 21: NV/ANV/4	ST DESCRIPTION
5.00000 HILDT, LEBAA W., ETAL IFLE, HAR 2.500000 ROSS, ARTIC: ROGER HANKS NM-403-88763 FEE - HEP 2.500000 POWELL, BEDNNE / ROGER HANKS FEE - HEP FEE - HEP	2.50000 NIXON .C. ER., JR. ETAL N.L. 103386 FEE - HBP FEE - HBP FEE - HBP	5.00000 COOPEL INATRICIA JOHNSON NALADA 2023 FEE - H87 5.000000 UOHNSTIE, S. P. III & BARBARA TRUST NALADA 2023A FEE - H87 10.000000 UALEXETTANING FALS 1.000000 UALEXETTANING FALS	2.500001 (N.N.E.S.B. MANNEFALS 40.000001 (M.R.F.Y. IBE.LINKES NIL-1405 BBBB FEE - HBP	ACRES SERVILIMIAMERA AND EXPRIVATION DATE
VATES PETROLEUM CORPORATION VATES PETROLEUM CORPORATION SHARBRO OIL LIMITED COMPANY TRUST O LIMITED COMPANY VATES DRILLING COMPANY	SACRAMENTO PARTNERS LIMITED SHARBRO OLL LIMITED COMPANY ESTATE OF LILLE M. YATES ABO FETROLEUM COMPORATION SHARBRO OLL LIMITED COMPANY SHARBRO OLL LIMITED COMPANY ATTES DELLIALE M. YATES ESTATE OF LILLE M. YATES	ABO PETROLEUM CORPORATION MYCO INDUSTRES, INC. TATES PETLUNG COMPANY ABO PETROLEUM CORPORATION MYCO INDUSTRES, INC. YATES PETROLEUM CORPORATION S. P. YATES RICHARD B. LODEWICK JOINT LODEWICK JOINT LODEWICK JUNIN LODEWICK JUNIN LODEWICK JUNIN LODEWICK JUNIN LODEWICK JUNIN LODEWICK		
B.3XXXXXXI FO 100.000000 RO RO RO R	50.000000 DE 25.000000 DE 25.000000 BE 25.000000 BE 25.000000 BE 25.000000 BE 25.000000 BE 25.000000 BE 25.000000 BE 25.000000 DE 25.0000000 DE 25.000000 DE 25.000000 DE 25.000000 DE 25.000000 DE 25.000000 BE 25.000000 BE 25.00000 BE 25.0000 BE 25.00000 BE 25.00000 BE 25.000000 BE 25.00000 BE 25.00000 BE 25.00000 BE 25.00000 BE 25.00000 BE 25.0000000 BE 25.00000000 BE 25.0000000 BE 25.000000000000000000000000000000000000	CONTRACTOR CONTRACTOR CONTRACTOR CONTRACTOR CONTRACTOR CONTRACTOR CONTRACTOR CONTRACTOR CONTRACTOR CONTRACTOR CONTRACTOR CONTRACTOR CONTRACTOR CONTRACTOR CONTRACTOR CONTRACTOR CONTRACTOR CONTRACTOR CONTRACTOR CONTRACTOR CONTRACTOR CONTRACTOR CONTRACTOR CONTRACTOR CONTRACTOR CONTRACTOR CONTRACTOR CONTRACTOR CONTRACTOR CONTRACTOR CONTRACTOR CONTRACTOR CONTRACTOR CONTRACTOR CONTRACTOR CONTRACTOR CONTRACTOR CONTRACTOR CONTRACTOR CONTRACTOR CONTRACTOR CONTRACTOR CONTRACTOR CONTRACTOR CONTRACTOR CONTRACTOR CONTRACTOR CONTRACTOR CONTRACTOR CONTRACTOR CONTRACTOR CONTRACTOR CONTRACTOR CONTRACTOR CONTRACTOR CONTRACTOR CONTRACTOR CONTRACTOR CONTRACTOR CONTRACTOR CONTRACTOR CONTRACTOR CONTRACTOR CONTRACTOR CONTRACTOR CONTRACTOR CONTRACTOR CONTRACTOR CONTRACTOR CONTRACTOR CONTRACTOR CONTRACTOR CONTRACTOR CONTRACTOR CONTRACTOR CONTRACTOR CONTRACTOR CONTRACTOR CONTRACTOR CONTRACTOR CONTRACTOR CONTRACTOR CONTRACTOR CONTRACTOR CONTRACTOR CONTRACTOR CONTRACTOR CONTRACTOR CONTRACTOR CONTRACTOR CONTRACTOR CONTRACTOR CONTRACTOR CONTRACTOR CONTRACTOR CONTRACTOR CONTRACTOR CONTRACTOR CONTRACTOR CONTRACTOR CONTRACTOR CONTRACTOR CONTRACTOR CONTRACTOR CONTRACTOR CONTRACTOR CONTRACTOR CONTRACTOR CONTRACTOR CONTRACTOR CONTRACTOR CONTRACTOR CONTRACTOR CONTRACTOR CONTRACTOR CONTRACTOR CONTRACTOR CONTRACTOR CONTRACTOR CONTRACTOR CONTRACTOR CONTRACTOR CONTRACTOR CONTRACTOR CONTRACTOR CONTRACTOR CONTRACTOR CONTRACTOR CONTRACTOR CONTRACTOR CONTRACTOR CONTRACTOR CONTRACTOR CONTRACTOR CONTRACTOR CONTRACTOR CONTRACTOR CONTRACTOR CONTRACTOR CONTRACTOR CONTRACTOR CONTRACTOR CONTRACTOR CONTRACTOR CONTRACTOR CONTRACTOR CONTRACTOR CONTRACTOR CONTRACTOR CONTRACTOR CONTRACTOR CONTRACTOR CONTRACTOR CONTRACTOR CONTRACTOR CONTRACTOR CONTRACTOR CONTRACTOR CONTRACTOR CONTRACTOR CONTRACTOR CONTRACTOR CONTRACTOR CONTRACTOR CONTRACTOR CONTRACTOR CONTRACTOR CONTRACTOR CONTRACTOR CONTRACTOR CONTRA	100 0000000 20 0000000 HIN 40 000000 HIN 40 000000 HIN 50 St 51 St 51St 51 St 51 St	100.000000
POWELL POWNE ROSS FAMILY LUNNG TRUST ROSS, BERT & & OLETA F ROSS, AUF E ROSS, ROJERT ROSS, ROBERT ROSS, ROBERT ROSS, ROBERT ROSS, ROBERT ROSS, ROBERT ROSS, ROMALD ROSS, ROMALD ROSS, ROMALD ROSS, ROMALD ROSS, ROMALD ROSS, WILLIAMETH RUTH NUXON WEDDERBURN PROPERTIES, LLC	DEVON ENERGY PRODUCTION CO., LP DO DEVON ENERGY PRODUCTION CO., LP DO DEVOD EARTH MINEFALS, LLC DO HEAVED, MYRTLE DI HEAVED, MYRTLE, LLC DI HEAVED, EVELOFATION, INC. COMPANY DI MATAGOX MINEFALS, LIMITED COMPANY DI MEAVED E COVICIATION COMPANY DI MEAVED E COVICIATION COMPANY DI MEAVED E COVICIATION COMPANY	ADOPERION S. P. III & BAABAAA J. PAC LUMITED PARTINERSHIP SPIRAL, INC.	TIG 000000 70.000000 HINKE, MADISON M. 20.000000 INUEVO SEIS, LIMITED 40.000000 SCHERTZ, MORRIS E. SCHERTZ, MORRIS E.	AND PERCENTAGE
0.2004/17 0.2004/17 0.2004/17 0.22004/17 0.22004/17 0.22004/17 0.22004/17 0.22004/17 0.22004/17 0.22004/17 0.22004/17 0.22004/17 0.22004/17 0.22004/17 0.22004/17 0.22004/17 0.22004/17 0.22004/17 0.22004/17 0.22004/17 0.22004/17 0.22004/17 0.22004/17 0.22004/17 0.22004/17 0.22004/17 0.22004/17 0.22004/17 0.22004/17 0.22004/17 0.22004/17 0.22004/17 0.22004/17 0.22004/17 0.22004/17 0.22004/17 0.22004/17 0.22004/17 0.22004/17 0.22004/17 0.22004/17 0.22004/17 0.22004/17 0.22004/17 0.22004/17 0.22004/17 0.22004/17 0.22004/17 0.22004/17 0.22004/17 0.22004/17 0.22004/17 0.22004/17 0.22004/17 0.22004/17 0.22004/17 0.22004/17 0.22004/17 0.22004/17 0.22004/17 0.22004/17 0.22004/17 0.22004/17 0.22004/17 0.22004/17 0.22004/17 0.22004/17 0.22004/17 0.22004/17 0.22004/17 0.22004/17 0.22004/17 0.22004/17 0.22004/17 0.22004/17 0.22004/17 0.22004/17 0.22004/17 0.22004/17 0.22004/17 0.22004/17 0.22004/17 0.22004/17 0.22004/17 0.22004/17 0.2004/17 0.2004/17 0.2004/17 0.2004/17 0.2004/17 0.2004/17 0.2004/17 0.2004/17 0.2004/17 0.2004/17 0.2004/17 0.2004/17 0.2004/17 0.2004/17 0.2004/17 0.2004/17 0.2004/17 0.2004/17 0.2004/17 0.2004/17 0.2004/17 0.2004/17 0.2004/17 0.2004/17 0.2004/17 0.2004/17 0.2004/17 0.2004/17 0.2004/17 0.2004/17 0.2004/17 0.2004/17 0.2004/17 0.2004/17 0.2004/17 0.2004/17 0.2004/17 0.2004/17 0.2004/17 0.2004/17 0.2004/17 0.2004/17 0.2004/17 0.2004/17 0.2004/17 0.2004/17 0.2004/17 0.2004/17 0.2004/17 0.2004/17 0.2004/17 0.2004/17 0.2004/17 0.2004/17 0.2004/17 0.2004/17 0.2004/17 0.2004/17 0.2004/17 0.2004/17 0.2004/17 0.2004/17 0.2004/17 0.2004/17 0.2004/17 0.2004/17 0.2004/17 0.2004/17 0.2004/17 0.2004/17 0.2004/17 0.2004/17 0.2004/17 0.2004/17 0.2004/17 0.2004/17 0.2004/17 0.2004/17 0.2004/17 0.2004/17 0.2004/17 0.2004/17 0.2004/17 0.2004/17 0.2004/17 0.2004/17 0.2004/17 0.2004/17 0.2004/17 0.2004/17 0.2004/17 0.2004/17 0.2004/17 0.2004/17 0.2004/17 0.2004/17 0.2004/17 0.2004/17 0.2004/17 0.2004/17 0.2004/17 0.2004/17 0.2004/17 0.2004/17 0.2004/17 0.2004/17 0.2004/17 0.2004/17 0.2004/17 0.2004/17 0.2004/17 0.20	117718800 0.141799 0.260417 0.260417 0.260417 0.260417 0.1562500 1.562500 0.141879 0.141879 0.141879 0.141879 0.141879 0.141879 0.141870 0.141870 0.141870 0.141870 0.141870 0.141870 0.141870 0.141870 0.141870 0.141870 0.141870 0.141870 0.141870 0.141870 0.141870 0.141870 0.141870 0.141870 0.141870 0.141870 0.141870 0.141870 0.141870 0.141870 0.141870 0.141870 0.141870 0.141870 0.141870 0.141870 0.141870 0.141870 0.141870 0.141870 0.141870 0.141870 0.141870 0.141870 0.141870 0.141870 0.141870 0.141870 0.141870 0.141870 0.141870 0.141870 0.141870 0.141870 0.141870 0.141870 0.141870 0.141870 0.141870 0.141870 0.141870 0.141870 0.141870 0.141870 0.141870 0.141870 0.141870 0.141870 0.141870 0.141870 0.141870 0.141870 0.141870 0.141870 0.141870 0.141870 0.141870 0.141870 0.141870 0.141870 0.141870 0.141870 0.141870 0.141870 0.141870 0.141870 0.141870 0.141870 0.141870 0.141870 0.141870 0.141870 0.141870 0.141870 0.141870 0.141870 0.141870 0.141870 0.141870 0.141870 0.141870 0.141870 0.141870 0.141870 0.141870 0.141870 0.141870 0.141870 0.141870 0.141870 0.141870 0.141870 0.141870 0.141870 0.141870 0.141870 0.141870 0.141870 0.141870 0.141870 0.141800 0.141800 0.141800 0.141800 0.141800 0.141800 0.141800 0.141800 0.141800 0.141800 0.141800 0.141800 0.141800 0.141800 0.141800 0.141800 0.141800 0.141800 0.141800 0.141800 0.141800 0.14180000000000000000000000000000000000	1.250000 3.000000 3.1/250000 3.1/250000	1.875000 1.875000 3.750000 3.750000 3.750000	
	And the second s			AND PERCENTAGE
J COLL, MAX W II GOLL, MAX W II S COLL, MAX W II S COLL, MAX W II S COLL, MAX W II S COLL, SALLY RODGERS DEFINITE, MEANIE COLL DEFON ENALISE COLL SALLY RODGERS DEFON ENALISE E. G. L. PESOURCES, INC. E. G. L. PESOURCES, INC. DEFOND, L. W. M. YATES GEODRON, J. W. M. YATES GEODRON	VATES DELLING COMPANY VATES DELING COMPANY ABD PETROLEUM CORPORATION DELLO, ENNIE BROWN BROTHERS HARRIMAN TRUST BLUR, FRANCES B. BLUR, FRANCES H. COLL, CHARLES H. COLL, CHARLES H. COLL, CHARLES H.	BANDON KINGERU STEWART COLL CHARGENY STEWART COLL CHARGENY STEWART COLL CHARGENY STEWART COLL CHARGEN COLL ANNE C. COLL ANNE C. COLL MAX W. II COLL MOVAEL T. COLL MOVAEL T	ABO PETROLEUM CORPORATION BLANTON, KINBERLY STEWART COLL, CHARKES H. COLL, CHARKE C. COLL, CHARKE C. COLL, CHARKE C. COLL, CHARKE C. COLL, MICHAEL T. COLL, MIC	AND PERCENTAGE
1.4072550 1.4072550 0.0335250 0.0335250 0.0355250 0.0355250 0.0355250 0.0355250 0.0355250 0.0355250 0.0355250 0.0355250 0.0027550 0.0027550 0.0027550 0.0027550 0.0027550 0.0027550 0.0027550 0.0027550 0.0027550 0.0027550 0.0027550 0.0027550 0.0027550 0.0027550 0.0027550 0.0027550 0.0027550 0.0027550 0.0027550 0.0027550 0.0027550 0.0027550 0.0027550 0.0027550 0.0027550 0.0027550 0.0027550 0.0027550 0.0027550 0.0027550 0.0027550 0.0027550 0.0027550 0.0027550 0.0027550 0.0027550 0.0027550 0.0027550 0.0027550 0.0027550 0.0027550 0.0027550 0.0027550 0.0027550 0.0027550 0.0027550 0.0027550 0.0027550 0.0027550 0.0027550 0.0027550 0.0027550 0.0027550 0.0027550 0.0027550 0.0027550 0.0027550 0.0027550 0.0027550 0.0027550 0.0027550 0.0027550 0.0027550 0.0027550 0.0027550 0.0027550 0.0027550 0.0027550 0.0027550 0.0027550 0.0027550 0.0027550 0.0027550 0.0027550 0.0027550 0.0027550 0.0027550 0.0027550 0.0027550 0.0027550 0.0027550 0.0027550 0.0027550 0.0027550 0.0027550 0.0027550 0.0027550 0.0027550 0.0027550 0.0027550 0.0027550 0.0027550 0.0027550 0.0027550 0.0027550 0.0027550 0.0027550 0.0027550 0.0027550 0.0027550 0.0027550 0.0027550 0.0027550 0.0027550 0.0027550 0.0027550 0.0027550 0.0027550 0.0027550 0.0027550 0.0027550 0.0027550 0.0027550 0.0027550 0.0027550 0.0027550 0.0027550 0.0027550 0.0027550 0.0027550 0.0027550 0.0027550 0.0027550 0.0027550 0.0027550 0.0027550 0.0027550 0.0027550 0.0027550 0.0027550 0.0027550 0.0027550 0.0027550 0.0027550 0.0027550 0.0027550 0.0027550 0.0027550 0.0027550 0.0027550 0.0027550 0.0027550 0.0027550 0.0027550 0.0027550 0.0027550 0.0027550 0.0027550 0.0027550 0.0027550 0.0027550 0.0027550 0.0027500 0.0027500 0.0027500 0.0027500 0.0027500 0.0027500 0.0027500 0.0027500 0.0027500 0.0027500 0.0027500 0.0027500 0.0027500 0.0027500 0.0027500 0.0027500 0.0025500 0.002550000000000000000000	1.50000 1.50000 3.125000 DPERATING 0.016520 AGREENENT 0.016520 AGREENENT 0.016520 AGREENENT 0.016520 SECTION 21: SW14 2.343750 03-497-U 2-19-1983 1.05-4890 1.05-4890 2.343750	7.50000 (OPEIATING 0.20017) (OPEIATING 1.552200) (HOOPEIA NAP #2 0.20017) (SCIENCIAL 2: NIVI4 0.70125 (IG-497-UZ 4:14:1983 0.27197) 0.270416 0.22244 0.22244 0.22244 0.22244 0.22244 0.22244 0.22244 0.22244 0.22244 0.22244 0.22244 0.22244 0.22244 0.22244 0.22244 0.22244 0.22244 0.22244 0.22244 0.22244 0.22244 0.22244 0.22244 0.22244 0.22244 0.22244 0.22244 0.22244 0.22244 0.22244 0.22244 0.22244 0.22244 0.22244 0.22244 0.22244 0.22244 0.22244 0.22244 0.22244 0.22244 0.22244 0.22244 0.22244 0.22244 0.22244 0.22244 0.22244 0.22244 0.22244 0.22244 0.22244 0.22244 0.22244 0.22244 0.22244 0.22244 0.22244 0.22244 0.22244 0.22244 0.22244 0.22244 0.22244 0.22244 0.22244 0.22244 0.22244 0.22244 0.22244 0.22244 0.22244 0.22244 0.22244 0.22244 0.22244 0.22244 0.22244 0.22244 0.22244 0.22244 0.22244 0.22244 0.22244 0.22244 0.22244 0.22244 0.22244 0.22244 0.22244 0.22244 0.22244 0.22244 0.22244 0.22244 0.22244 0.22244 0.22244 0.22244 0.22244 0.22244 0.22244 0.22244 0.22244 0.22244 0.22244 0.22244 0.22244 0.22244 0.22244 0.22244 0.22244 0.22244 0.22244 0.22244 0.22244 0.22244 0.22244 0.22244 0.22244 0.22244 0.22244 0.22244 0.22244 0.22244 0.22244 0.22244 0.22244 0.22244 0.22244 0.22244 0.22244 0.22244 0.22244 0.22244 0.22244 0.22244 0.22244 0.22244 0.22244 0.22244 0.22244 0.22244 0.22244 0.22244 0.22244 0.22244 0.22244 0.22244 0.22244 0.22244 0.22244 0.22244 0.22244 0.22244 0.22244 0.22244 0.22244 0.22244 0.22244 0.22244 0.22244 0.22244 0.22244 0.22244 0.22244 0.22244 0.22244 0.22244 0.22244 0.22244 0.22244 0.22244 0.22244 0.22244 0.22244 0.22244 0.22244 0.22244 0.22244 0.22244 0.22244 0.22244 0.22244 0.22244 0.22244 0.22244 0.22244 0.22244 0.22244 0.22244 0.22244 0.22244 0.22244 0.22244 0.22244 0.22244 0.22244 0.22244 0.22244 0.22244 0.22244 0.22244 0.22244 0.22244 0.22244 0.22244 0.22244 0.22244 0.22244 0.22244 0.22244 0.22244 0.22244 0.22244 0.22244 0.22244 0.22244 0.22244 0.22244 0.22244 0.22244 0.22244 0.22244 0.22244 0.22244 0.22244 0.22244 0.22244 0.22244 0.22244 0.22244 0.22244 0.22244 0.22244 0.22244 0.22244 0.22244 0	7.500000 OPERATING 0.260417 JASREEMENT 1.562300 (HOOPERA MP #2 0.260417) Science (1) 0.271473 403-497-UZ 4-14-1983 0.3714979 0.3714979 0.325446 0.325347 0.226446 0.325344 0.325446 0.325444 0.325444 0.325444 0.325444 0.325444 0.325444 0.325444 0.325444 0.325444 0.325444 0.325444 0.325444 0.325444 0.325444 0.325444 0.325444 0.325444 0.325444 0.325444 0.325444 0.325444 0.325444 0.325444 0.325444 0.325444 0.325444 0.325444 0.325444 0.325444 0.325444 0.325444 0.325444 0.325444 0.325444 0.325444 0.325444 0.325444 0.325444 0.325444 0.325444 0.325444 0.325444 0.325444 0.325444 0.325444 0.325444 0.325444 0.325444 0.325444 0.325444 0.325444 0.325444 0.325444 0.325444 0.325444 0.325444 0.325444 0.325444 0.325444 0.325444 0.325444 0.325444 0.325444 0.325444 0.325444 0.325444 0.325444 0.325444 0.325444 0.325444 0.325444 0.325444 0.325444 0.325444 0.325444 0.325444 0.325444 0.325444 0.325444 0.325444 0.325444 0.325444 0.325444 0.325444 0.325444 0.325444 0.325444 0.325444 0.325444 0.325444 0.325444 0.325444 0.325444 0.325444 0.325444 0.325444 0.325444 0.325444 0.325444 0.325444 0.325444 0.325444 0.325444 0.325444 0.325444 0.325444 0.325444 0.325444 0.325444 0.325444 0.325444 0.325444 0.325444 0.325444 0.325444 0.325444 0.325444 0.325444 0.325444 0.325444 0.325444 0.325444 0.325444 0.325444 0.325444 0.325444 0.325444 0.325444 0.325444 0.325444 0.325444 0.325444 0.325444 0.325444 0.325444 0.325444 0.325444 0.325444 0.325444 0.325444 0.325444 0.325444 0.325444 0.325444 0.325444 0.325444 0.325444 0.325444 0.325444 0.325444 0.325444 0.325444 0.325444 0.325444 0.325444 0.325444 0.325444 0.325444 0.325444 0.325444 0.325444 0.325444 0.325444 0.325444 0.325444 0.325444 0.325444 0.325444 0.325444 0.325444 0.325444 0.325444 0.325444 0.325444 0.325444 0.325444 0.325444 0.325444 0.325444444444444444444444444444444444444	

3		TR
20.00 TOW SEC AN		ACRES OF U
TOWNSHIP 19 SOUTH, RANCE 25 EAST, NMIPM SECTION 21: SZSW/ASW/A	TOWNSHIP 19 SOUTH RANCE 25 EAST, NAEMA SECTION 21: NZSWIASWIA	DESCRIPTION OF LANDS
TH NPM NASW/4	ASWA ASWA	
e.333334 11.6666677	2.500000 7.500000 7.500000 3.750000 3.750000 3.750000 2.500000 2.500000 5.000000 2.500000 1.668847 0.833333 1.668867 1.668867 1.668867	ACRES
4 WIGHERNS, ANDREA C. MINETRALS MIREPALS NUMERICALS INTACTION FEE-MED FEE-MED	2.500000 HIGBER, J.E.VELLIPROGER HANKS FEE_HERP 1.500000 HIGBER, H. CROSS TIMBERS 1.500000 HIGBER, TOTAL TY COMPANY FEE_HERP 1.500000 HIGBERS E DIVERSION NC. 1.500000 HIGBERS I DIVERSION NC. 1.500000 HIGBERS DIVERSION NC. 1.	EXTERNATION DAVE
EVE / COQUINA	EFROGER HA	
▶	A A TR	
ABO PETR MYCO IND VATES DR VATES PE		AND PERCENTAGE
VATES PETROLEUM CORPORATION ABO PETROLEUM CORPORATION MYCO INDUSTRIES, INC. YATES DELLING COMPANY YATES PETROLEUM CORPORATION	VATES, JOHNA, VATES, JOHNA, ABO PETROLEUM CORPORATION SHABBRO CILLIMITED COMPANY SHABBRO CILLIMITED COMPANY VATES DRILLING COMPANY	ENTAGE
OFATION OFATION PORATION	YATES, JOHNA ABO PETROLEUM CORPORATION SANDRO DL LIMITED COMPANY TRUST O LUMO PEGCY A YNTES ESTATE OF LILLE M, YATES ESTATE OF LILLE M, WORPORATION VATES PETROLEUM CORPORATION YATES PETROLEUM CORPORATION <	
100.000000 25.000000 25.000000 25.000000 25.000000	6.333333 16.666666 18.666666 18.666666 18.666667 18.566667 18.53333 18.666667 18.53333 18.666667 19.000000 10.000000 10.000000 10.000000 10.000000 10.000000 10.000000 10.000000 10.000000 10.000000 10.000000 10.000000 10.000000 10.000000 10.000000 10.000000 10.000000 10.000000 10.000000 10.000000 10.000000 10.000000 10.000000 10.000000 10.000000 10.000000 10.000000 10.000000 10.000000 10.000000 10.000000 10.000000 10.000000 10.000000 10.000000 10.000000 10.000000 10.000000 10.000000 10.000000 10.000000 10.000000 10.000000 10.000000 10.000000 10.000000 10.000000 10.000000 10.000000 10.000000 10.000000 10.000000 10.000000 10.000000 10.000000 10.000000 10.000000 10.000000 10.000000 10.000000 10.000000 10.000000 10.000000 10.000000 10.000000 10.000000 10.000000 10.000000 10.000000 10.000000 10.000000 10.000000 10.000000 10.000000 10.0000000 10.000000 10.000000 10.000000 10.000000 10.000000 10.000000 10.000000 10.000000 10.000000 10.000000 10.0000000 10.000000 10.000000 10.000000 10.000000 10.000000 10.000000 10.000000 10.000000 10.000000 10.0000000 10.0000000 10.0000000 10.0000000 10.00000000	
NEARD NATEST	10,00,00,00,00,00,00,00,00,00,00,00,00,0	AND PERCENTAGE
EXECTAVION COMPANY		NTAGE
OR THE COMPANY		
4,002,400	0.2250000 3.000000 3.1250000	
		AND PER
		ENTAGE
1000 C		No. of the Action
BELLO, ERNIELU BELLO, ERNIELU BROWN BROTHE BUNK FRANCES COLL, CHARVES COLL, CHARVES COLL, JONF, F COLL, JONF, I COLL, JONF, I COLL, JONF, I COLL, SALLY RO COLL, SALLY RO DE TEMPIE, MEL ESTATE OF LILLI ESTATE OF LILLI ESTATE OF LILLI ESTATE OF LILLI ESTATE OF LILLI	PRICHE RUELA PRICH ENERGY SACRAMENTO F SACRAMENTO F SACRAMENTO F SPACE BUILDIN SPACE BUILD	AND PE
JABO PERIOLELMI CORPORATION JELLO, ERNE BROWN BROTHERS HARRIMAN TRU COLL, CHARACES H. COLL, CHARACE C. COLL, JON F. II COLL, JON F. II COLL, JON F. II COLL, JON F. II COLL, JAN F. II	CULVER, WILLIAM B. TRUST PICTE ENERGY CORPORATION SUCRAMENTO VORPORATION SUCRAMENTO VORPORATION SPACE BUILDING CORPORATION SPACE BUILDING CORPORATION SELLO, ERNIE BUINN, FRANCES IN COLL, CHARLES H COLL,	AND PERCENTAGE
BELD, ERVIE BROWN BROTHERS HARRIMAN TRUST BROWN BROTHERS HARD COLL, CHARLES H. COLL, CHARLES H. COLL, JONF, E. COLL, JONF, E. COLL, JONF, E. COLL, JONF, E. COLL, JONF, E. COLL, MAX W. III COLL, MAX W. III COLL, MAX W. III COLL, MAX W. III COLL, SALLY ROOGERS COLL, SALLY ROOGERS COLL, SALLY ROOGERS COLL, SALLY ROOGERS COLL, SALLY ROOGERS COLL, SALLY RESUME COLL E.S. L. RESOURCES, INC. ELSIE G. HOLDEN, TESTMENTARY ESTATE OF LILLE M. YATES SCHOROW, J. W. SCORWOW, DAVID	PTICH EVERTAL WILLIAM B. TRUST PTICH EVERTAL VORPORATION SCRUMAN, ADDUPHP, SHAREN (INITED COMPANY SPRAL, INC. UNITED DELLING CORPORATION SPRAL, INC. UNITES DRILLING CORPORATION AND PETROLEUM CORPORATION VATES PETROLEUM CORPORATION SPRAL, INC. UNITES DRILLING COMPANY VATES PETROLEUM CORPORATION BROWN BROTHERS INGRIMANI TRUST BROWN BROTHERS INGRIGA COLL CHARGES IN COLL CHARGES INC. COLL CHARGES INC. COLL CHARGES INC. COLL AND F. I COLL AND F	
SI	مه	
3.125000 (OPERATING 0.016517) AGREEMENT 0.016517 HOOPER AM 0.016517 ISECTION 2 2.343750 403-497-U 1.024687 1.024687 2.343750 0.06751 2.343750 0.06750 0.063517 0.062517 0.062517 0.062517	66666666666	
000FERATING AGREEMENT 7 HOOPER AMP #1 7 SECTION 21: SW14 7 4G-497-U 7 219 1983 7 10 7 10 7 10 7 10 7 10 7 10 7 10 7 10	OPERATING AGREEMENT SECTION 21: SW4 403-497-U 2:19:1993	
<u>گ</u>	8	

. •

		322 40.00 TOWNSHIP 19 SOUTH, RANGE 25 EAST, NMPM SECTION 21: SW/4SE/4,							· <u>···</u> ································	······································			32 80.00 TOWNSHIP 19 SOUTH, RANGE 25 EAST, NMPM SECTION 21: N/2SE/4,	3	ACRES OF LANDS
1,550557 HILDT, LENA W., ETAL NM-402-497-C FEE - HOR 0.833333 ROSS, JOE E. / ROGER HANKS	5.83334 IPOSS, CARL E / ROGER HANKS INI-403-497 FEE - HEEP	0.833334 NIXON, C. R., JR. ETAL NM-105-246 FEE - HBP	2.780000 MORRSON, BONNE H. 10.000000 ATLANTIC RICHFIELD COMPANY 5.000000 KEERANCGEE CORPORATION	PEE-HBP	7.220000 MORRISON, BOINNE H.	1.66667 HEARD, MRYTLE / ROGER HWWKS HAA-409-497-J FEE - HEIP	1.888867 HICKAW, JEWEL/ ROGER HANKS NN-4/32-497-1 FEE - HBP	1,88887 POWELL, BONNE / ROGER HANKS NAL402-497-H FEE - HBP	1.66667 (ROSS, ALTON / ROGER HAVAS FEE - HBP			11.696969 ROSS, CARL E./ROGER HANKS NM-402-497 FEE - HBP			EXPRIATION DATE
YATES PETROLEUM CORPORATION ABO PETROLEUM CORPORATION	ABO PETROLEUM CORPORATION SHARRO OLL LIMITED COMPANY TRUST QUIVNO PEGGY A. YATES ESTATE OF LILLIE M. YATES YATES DRILLING COMPANY YATES, JOHN A.	SACRAMENTO PARTNERS LIMITED SHARBRO OIL LIMITED COMPANY ESTATE OF LILLE M. YATES	NEARBURG EXPLORATION COMPANY NEARBURG EXPLORATION COMPANY	MYCO TE INCLEME CAN CAN THE MYCO MOUSTRES, INC. YATES DRILLING COMPANY YATES PETROLEUM CORPORATION	UNION PACIFIC RESOURCES COMPANY CROSS TIMBERS OIL COMPANY, LP	SHARRO PETROLELINI COPPORATION SHARRO OIL LIMITED COMPANY TRUST QI UWYO PEGGY A YATES ESTATE OF ULLE M. YATES YATES DRILLING COMPANY YATES, DRILLING COMPANY	ABO PETROLEUM CORPORATION SHARRO OLL LIMITED COMPANY TRUST OL UNITO PEGGY A YATES ESTATE OF ULLIE M. YATES YATES DRULING COMPANY YATES DRULING COMPANY	ABO PETROLEUN CORPORATION SHARBO OLL LIMITED COMPANY TRUST OL UNYO PEGGY A VATES ESTATE OF LILLE M. VATES VATES, DRILING COMPANY VATES, JOHNA	ABO PE INCLUSION CONFORMATION SHARBO OLL LINIED COMPANY TRUST Q LUWIO PEGGY A. YATES ESTATE OF LILLIE M. YATES YATES DRILLING COMPANY YATES, JOHN A.	ABO PETROLEUM CORPORATION SHARBO OLL LUNTED COMPANY TRUST OLUWIO PEGGY A. YATES ESTATE OF LULLE M. YATES YATES, JOHN A. COMPANY YATES, JOHN A.	VATES PETROLEUM CORPORATION	ABO PETIKULLAM CONDUKATION SHARBO OLI, LIMIED COMPANY TRUST Q LUWO PEGGY A. YATES ESTATE OF LILLIE M. YATES YATES DRILLING COMPANY YATES, JOHN A.	SALAGAMENTO FASTINEAS LAMITED SHARBRO OL LIMITED COMPANY ESTATE OF LILLIE M. VATES		AND PERCENTAGE
100,000000 ROSS FAMILY LIVING TRUST ROSS, BERT A, & OLETA F. ROSS, GARY 16,666866 ROSS, J, T.	HEARD, N HICKAM, MATLOCK NEARBUF PANHANU PANHANU	50.00000 25.00000 25.00000	100.000000	. 4	34,815306	•	16.666666 8.333333 18.666667 8.333333 8.333333 8.333333 8.333333	16 666666 16 666667 8.33333 8.33333 18.53333 8.33333 8.33333 19.53333 19.53333 19.53333 19.53333 19.5333 19.5333 19.533 19.533 19.533 19.533 19.533 19.53 19.53 19.55 19.55 19.55 19.55 19.55 19.55 19.55 19.55 19.55 19.55 19.55 19.55 19.55 19.55 19.55 19.55 19.55 19.55 19.55 19.55 19.55 19.55 19.55 19.55 19.55 19.55 19.55 19.55 19.55 19.55 19.55 19.55 19.55 19.55 19.55 19.55 19.55 19.55 19.55 19.55 19.55 19.55 19.55 19.55 19.55 19.55 19.55 19.55 19.55 19.55 19.55 19.55 19.55 19.55 19.55 19.55 19.55 19.55 19.55 19.55 19.55 19.55 19.55 19.55 19.55 19.55 19.55 19.55 19.55 19.55 19.55 19.55 19.55 19.55 19.55 19.55 19.55 19.55 19.55 19.55 19.55 19.55 19.55 19.55 19.55 19.55 19.55 19.55 19.55 19.55 19.55 19.55 19.55 19.55 19.55 19.55 19.55 19.55 19.55 19.55 19.55 19.55 19.55 19.55 19.55 19.55 19.55 19.55 19.55 19.55 19.55 19.55 19.55 19.55 19.55 19.55 19.55 19.55 19.55 19.55 19.55 19.55 19.55 19.55 19.55 19.55 19.55 19.55 19.55 19.55 19.55 19.55 19.55 19.55 19.55 19.55 19.55 19.55 19.55 19.55 19.55 19.55 19.55 19.55 19.55 19.55 19.55 19.55 19.55 19.55 19.55 19.55 19.55 19.55 19.55 19.55 19.55 19.55 19.55 19.55 19.55 19.55 19.55 19.55 19.55 19.55 19.55 19.55 19.55 19.55 19.55 19.55 19.55 19.55 19.55 19.55 19.55 19.55 19.55 19.55 19.55 19.55 19.55 19.55 19.55 19.55 19.55 19.55 19.55 19.55 19.55 19.55 19.55 19.55 19.55 19.55 19.55 19.55 19.55 19.55 19.55 19.55 19.55 19.55 19.55 19.55 19.55 19.55 19.55 19.55 19.55 19.55 19.55 19.55 19.55 19.55 19.55 19.55 19.55 19.55 19.55 19.55 19.55 19.55 19.55 19.55 19.55 19.55 19.55 19.55 19.55 19.55 19.55 19.55 19.55 19.55 19.55 19.55 19.55 19.55 19.55 19.55 19.55 19.55 19.55 19.55 19.55 19.55 19.55 19.55 19.55 19.55 19.55 19.55 19.55 19.55 19.55 19.55 19.55 19.55 19.55 19.55 19.55 19.55 19.55 19.55 19.55 19.55 19.55 19.55 19.55 19.55 19.55 19.55 19.55 19.55 19.55 19.55 19.55 19.55 19.55 19.55 19.55 19.55 19.55 19.55 19.55 19.55 19.55 19.55 19.55 19.55 19.55 19.55 19.55 19.55 19.55 19.55 19.55 19.55 19.55 19.55 19.55 19.55 19.55 19.55 19.55 19.55 19.55 19.55 19.55 19.55 19.55 19.55 19	WEDDERBUIN PROPERTIES, LLC	ROSS, JOE E ROSS, RALPH ROSS, ROBERT ROSS, ROBERT ROSS, WILLIAM	ROSS FAMILY LIVING TRUST ROSS, BERT A & OLETA F. ROSS, GARY	HICKAM, JEWEL HICKAM, JEWEL IN THORY MATLOCK MINERALS LIMITED COMPANY MATLOCK MINERALS LIMITED COMPANY MISARBURG EXPLORATION COMPANY PANEMADLE ROYALTY COMPANY POWELL BOAND	NERGY PRODUCTION CO., LP RTH MINERALS, LLC		IAND PERCENTAGE
0.401002 (BROBAND) W. T. & BEARETTE 3.00 0.200417 ROBERTS, MIKE H 0.200979 0.200979	0.200417 DANGGAYNEAK UAMBERDY	3 125000 CHAMBERS LOUID DEFAURIESS 1.562500 CHAMBERS ROBERT F. JR 0.889757 CURRA' FLORENCE MESSION U.							0.185315		0.401042 [POROSELS 30 FF STE AVE TEAU 0.200417 [POROSELS 30 FF STE AVE TEAU 0.200819 [J]	0.20041 ESSIMA AND SALARAMES SALARA 0.20041 ESSIMA AND SALARAMES SALARA 0.809751 ESEANA AND SALARAMES SALARA 0.701250 ENVIOLENTIAL AND SALARAMES SALARAMES 7.701250 ENVIOLENTIAL AND SALARAMES SALAR	0.869757 URAC EXPERIENCE IN ESSAND		AND PERCENTAGE AND A STATE
4 JOOTT SACRAMENTO PARTNERS LIMITED BASSAN SHARRO OIL LIMITED COMPANY FATES DRILLING COMPANY	A STATE MOORE, MCHAEL HARRISON A STATE MOORE, RCHAED L A STATE MOORE, STEPHEN SCOTT, ESTATE A STATE MOORE, STEPHEN SCOTT, STATE A STATE A STATE A STATE A STATE A STATE A STATE A STATE A STATE A STATE A STATE A STATE A STATE A STATE A STATE A STATE A STATE A STATE A STATE A STATE A STATE A STATE A STATE A STATE A STATE A STATE A STATE A STATE A STATE A STATE A STATE A STATE A STATE A STATE A STATE A STATE A STATE A STATE A STATE A STATE A STATE A STATE A STATE A STATE A STATE A STATE A STATE A STATE A STATE A STATE A STATE A STATE A STATE A STATE A STATE A STATE A STATE A STATE A STATE A STATE A STATE A STATE A STATE A STATE A STATE A S	ALE								YATES PETROLEUM CORPORATION	ACRAMENTO PARTNERS LIMITED	ELECTION MOORE, MICHAEL HARRISON ELECTION MOORE, RICHARD L CELEMA MOORE, STEPHEN SCOTT, ESTATE EQUARD MICO INCUSTINES, INC. EQUARDI NEARURG EXPLORATION COMPANY EXECUTION NEARURG EXPLORATION COMPANY	AND PETROLEM CONTRACTOR	HODGE SANFORD J. III HOLLYHOCK, LTW AWAXSMO DR. ISAAC A LODEWICK, JOHN WI. LODEWICK, UAURA PATRICIA MOORE, CWARLES CLIME MICO. INDUSTRIES, INC. MICO. INTERCO. INDUSTRIES, INC. MICO. INTERCENT. MICO. INTERCENT. M	
0.781250 0.390650 3.437600	0.520830 0.520830 0.520830 3.437500 23.139880 2.343750 2.343750	3.4375001 OPERATING 4.4270801 AGREEMENT 0.3906301 SECTION 21: SE/4								56.051790	0.781250 0.380630 3.437500	0.520830 0.520830 3.437500 23.139880 2.343750		1.0416763 1.041670 0.0108259 1.041670 0.0108259 1.041670 0.0108259 1.041670 0.0108275 0.0108275 0.0108275 0.010827 0.010827 0.010827 0.010827 0.010827 0.010827 0.010827 0.010827 0.010827 0.010827 0.010827 0.010827 0.010827 0.010827 0.010827 0.010827 0.010827 0.010827 0.010827 0.010827 0.010827 0.010827 0.010827 0.010827 0.010827 0.010827 0.010827 0.010827 0.010827 0.010827 0.010827 0.010827 0.010827 0.008259 0.008259 0.008259 0.008259 0.008259 0.008259 0.008259 0.008259 0.008259 0.008259 0.008259 0.008259 0.008259 0.008259 0.008259 0.008259 0.008259 0.008259 0.008259 0.008259 0.008259 0.008259 0.008259 0.008259 0.008259 0.008259 0.008259 0.008259 0.008259 0.008259 0.008259 0.008259 0.008259 0.008259 0.008259 0.008259 0.008259 0.008259 0.008259 0.008259 0.008259 0.008559 0.008559 0.008559 0.008559 0.001657 0.001657 0.001657 0.001657 0.001657 0.001657 0.001657 0.001657 0.001657 0.001657 0.001657 0.001657 0.001657 0.001657 0.001657 0.001657 0.001657 0.001657 0.001657 0.001657 0.001657 0.001657 0.001657 0.001657 0.001657 0.001657 0.001657 0.001657 0.001657 0.001657 0.001657 0.001657 0.001657 0.001657 0.001657 0.001657 0.001657 0.001657 0.001657 0.001657 0.001657 0.001657 0.001657 0.001657 0.001657 0.001657 0.001657 0.001657 0.001657 0.001657 0.001657 0.001657 0.001657 0.001657 0.001657 0.001657 0.001657 0.001657 0.001657 0.001657 0.001657 0.001657 0.001657 0.001657 0.001657 0.001657 0.001657 0.001657 0.001657 0.001657 0.001657 0.001657 0.001657 0.001657 0.001657 0.001657 0.001657 0.001657 0.001657 0.001657 0.001657 0.001657 0.001657 0.001657 0.001657 0.001657 0.001657 0.001657 0.001657 0.001657 0.001657 0.001657 0.001657 0.001657 0.001657 0.001657 0.001657 0.001657 0.001657 0.001657 0.001657 0.001657 0.001657 0.001657 0.001657 0.001657 0.001657 0.001657 0.001657 0.001657 0.001657 0.001657 0.001657 0.001657 0.001657 0.001657 0.001657 0.001657 0.001657 0.001657 0.001657 0.001657 0.001657 0.001657 0.001657 0.001657 0.001657 0.001657 0.001657 0.001657 0.001657 0.001657 0.001657 0.001657 0.001657 0.001657 0.001657 0.000	

,

		35 80.00		34 20.00		33 20.00									# ACRES
. ,		TOWNSHIP 19 SOUTH, RANGE 25 EAST, NMPM SECTION 28: E/2NE/4		TOWNSHIP 19 SOUTH, RANGE 25 EAST, NMPM SECTION 21: E/2SE/4SE/4		TOWNSHIP 19 SOUTH, RANGE 25 EAST, NMPM SECTION 21: W/2SE/4SE/4		· · · · · · · · · · · · · · · · · · ·				NOSS, ALTOM / ROCER HANKS YATES DRILLING COMPANY 33.3344 ROSS, ALTOM / ROCER HANKS ABO PETROLEIN COMPANY 33.3340 RHA-032-4976 SHARRO OLL LING COMPANY 16.666667 FEE-HBP ESTATE OF LILLING COMPANY 16.666667 FOMELL, BOMNIE / ROCER HANKS SHARRO OLL LINU OPEGGY A. YATES 10.66667 FOMELL, BOMNIE / ROCER HANKS NAND PEGGY A. YATES 10.66667 FEE-HBP ESTATE OF LILLING COMPANY 6.33333 FEE-HBP ESTATE OF LILLING COMPANY 6.33333 FEE-HBP SHARBO OL LIMEED COMPANY 6.33333 FEE-HBP ESTATE OF LILLING COMPANY 6.33333 FEE-HBP SHARBO OL LIMED COMPANY 6.33333 FEE-HBP SHARBO OL LIME COMPANY 6.33333 FEE-HBP SHARBO OL LIME COMPANY 6.33333 FEE-HBP FIGUEST OLIVO PEGGY A. YATES 6.333333 FEE-HBP FIGUEST OLIVO PEGGY A. YATES 6.333333 FEE-HBP FIGUEST OLIVO PEGGY A. YATES 6.333333 FEE-HBP		OF LANDS	
40,000000 WM 20,000000 MA	10.000000 RO		10.000000 MU	10,000000 SE	2.500000 UB	17.142800 TO	1 390000 M0 5 000000 A11 2 500000 KE	15.000000 PM		0.833333 HBJ FEB	0.833333 HEO FER			FEE	EX
WILLIAM H. MARTIN, ETAL Nil 403497-n Fee - HBp Murshall & Winston, Inc.	Rolla Roberts Hinkle, Trust 194-103-118 Fee - HBP	cuarence e. Hinkle, etux Nii-103-117 Fee - HBP	Marviil, Frice Sellweyer	SELLMEYER, JOHN S., ETUX NNI 403-1729 FEE - HBP	UNATEASED MANERALS	OMOCN, NAMICY P. ETAL 18-403-353 12 - HBP	10 MORRISON, BOWNIE H. 10 ATLANTIC RECHFELD COMPANY 10 KEER ANCREE CORPORATION	NM-00-1170 NM-00-1170 Fee-HBP	MORPHISON, BOWNIE H.	NB4482-493-J Fee-Hep	Hackman, Jennel / Roger Haarks Nel-489-4914 Free - Habp	:- Hibp MB-40 (44)	- Hibp 483-49746 - Hibp	NNI-400 -497 & FEE-1 10 P	EXTRANTIONSTATE
ABO PETROLEUM CORPORATION MYCO INDUSTRIES, INC. YATES DETROLEUM CORPORATION ABO PETROLEUM CORPORATION MYCO NUDUSTRIES, INC. YATES DELLING COMPANY YATES PETROLEUM CORPORATION	SACRAMENTO PARTNERS LIMITED SHARBRO OIL LIMITED COMPANY ESTATE OF ULLLE M. YATES YATES PETROLEIM CORPORATION	SACRAMENTO PARTNERS LIMITED SHARBRO OIL LIMITED COMPANY ESTATE OF LILLE M. VATES YATES PETROLEUM CORPORATION	NEARBURG EXPLORATION COMPANY	ABO PETROLEUM CORPORATION MYCO INDUSTRIES, INC. YATES DRILLING COMPANY YATES PETROLEUM CORPORATION	ESTATE OF STEPHEN SCOTT MOORE RICHARD LYONS MOORE MICHAEL HARRISON MOORE	VATES PETROLEUM CORPORATION	NEARBURG EXPLORATION COMPANY NEARBURG EXPLORATION COMPANY NEARBURG EXPLORATION COMPANY	ABO PETROLEUM CORPORATION MYCO INDUSTRIES, INC. YATES DRILING COMPANY YATES PETROLEUM CORPORATION	UNION PACIFIC RESOURCES COMPANY CROSS TIMBERS OIL COMPANY, LP	ABO PETROLEUM CORPORATION SHARBRO OL LIMITED COMPANY TRUST Q LIMIVO PEGGY A. YATES ESTATE OF LILLE M. YATES YATES DEILLING COMPANY YATES, JOHNA.	ABO FE INCLEMM CORPORATION SWARBRO OLLIMATED COMPARY TRUST OLUWIO PEGGY A. YATES ESTATE OF LILLE M. YATES YATES JOHN A.	ABO PE INCLEMM CORPORATION SHARBRO OLLIMMTED COMPARY TRUST Q LIMVO PEGGY A. YATES ESTATE OF LILLE M. YATES YATES OF LILLE M. YATES YATES JOHN A.	ABO PE INCLEMM COMPOSATION SHARBRO OLLIMMED COMPANY TRUST OLUWIO PEGGY A YATES ESTATO DE LILLE M. YATES YATES DRILLING COMPANY YATES, JOHN A	SHARBRO OIL LIMITED COMPANY TRUST O UWIO PEGGY A. YATES ESTATE OF LILLIE M. YATES YATES DRILLING COMPANY YATES, JOHN A.	AND PERCENTAGE
25,000000 25,000000 25,000000 25,000000 25,000000 25,000000 25,000000	33.333334 16.6666667 16.6666666 33.3333333	33 333334 16.666667 16.866666 33 333333		10.000000 10.000000 10.000000 70.000000	33,330000 33,340000 33,330000	100.000000	100.000000	<u> </u>			16, 666667 16, 666667 16, 666667 16, 666667 19, 566667 19, 566667 19, 566667 19, 566667 19, 566667 19, 5666667 19, 566667 19, 56667 19, 56667 19, 56667 19, 5667 19, 5667 19, 5667 19, 5667 19, 5677 19, 56777 19, 56777 19, 56777 19, 56777 19, 567777 19, 5677777 19, 56777777777777777777777777777777777777	18 586567 8 333333 18 6868667 18 6868667 33 333334 8 3333334	16.000000 16.000007 16.000007 18.000007 33.333333 8.3333333	16.666667 8.333333 16.666667 33.333334 8.3333334	
JUDSCON, LINDA S. DIAJ CORPORATION IMARTINI UNING TRUST MACQUIDDY COMM: & EVERGY, INC. DR. CHUIDDY COMM: & EVERGY, INC. DISARTORI, JENNA HINKLE DISARTORI, JENNA HINKLE DISIGMAR, INC.	HINCE, JAMES LISLE HINCLE, KRISTEN LUDSON, DONALD H.	AARLAND, INC. BOWEN, BETTIANNE H., LIVING HINKLE LIVING TRUST HINKLE, CHARLES, E.		MU,VHILL, FLICE SELLMEVER SELLMEYER, JOHN SLADE	TOWKIN, MANCY P. REVOCABLE	(CUTJER, NANCY T. REVOCABLE LINLEY T. SOLARI REVOCABLE PODPECHAN, FRANK W. REVOCABLE SCHELRO, LTD							MEDDERBURN PROPERTIES, LLC	I ROSS, ROBERT ROSS, ROBERT ROSS, ROMALD ROSS, ROMALD ROSS, ROMALD	AND PERCENTAGE
2.777780 8.25000 2.083300 1.171880 1.171880 1.171880 0.072540 4.188670 4.188670	0.292970 0.073240 2.777780 2.777770	2 083330 DF 0.878900 MW 0.476910 YM 0.446490		9.375000 NO	9.375000	3.348214 Mg 3.348214 0.223215							0. 195312	0.200417 0.236979 0.236979 0.236979 0.236979 0.236979	
															J PERCENTAGE
HODGE, SANFORD J., II JALAPENG CORFORATION MACO INDUSTRES, INC. DIVERRUNG EXPLORATION COMPANY OLIVER, WILLIAM B. TRUST SACRAMENTO DARTINERS LIMITED SACRAMENTO PARTINERS LIMITED SACRAMENTO PARTINERS LIMITED SARARRO OIL LIMITED COMPANY UNIT PETROLEUM COMPANY VAN YRANIKEN, FREDERICK, JR. VAN YRANIKEN, FREDERICK, JR.	BUNN, FRANCES B. DEVON ENERGY PRODUCTION CO., LP ESTATE OF LILLIE M. YATES HARVEY E. YATES COMPANY	ABO PETROLEUM CORPORATION BELLO, ERNIE BERCIN, PRODUCTION COMPANY BROWN BROTHERS HARRIMAN TRUST	MOORE, RICHARD L MOORE, STEPHEN SOOTT, ESTATE MYCO INDUSTRIES, INC. NEARBURG EXPLORATION COMPANY PITCH ENERGY COMPORATION SUCRAMENTO PARTNERS LMITED SUCRAMENTO PARTNERS LMITED SUCREATED COMPANY YATES DRILLING COMPORATION	ABO PETROLEUM CORPORATION E. G. L. RESOURCES, INC. ESTATE OF LILLIE M. YATES MOCRE, MICHAEL HARRISON	EMOORE, RICHARD L MOORE, STEPHEN SCOTT, ESTATE MOORE, STEPHEN SCOTT, ESTATE MICO INDUSTRES, INC. PITCH ENERGY CORPORATION SACRAMENTO PARTINERS SHARENO OIL LIMITED COMPANY VIATES DRILLING COMPANY VIATES DRILLING COMPANY	ABO PE INCLEMENT CONCORATION E.G. L. RESOURCES, INC. ESTATE OF LILLIE M. YATES MOORE. MICHAEL HARRISON									AND PERCENTAGE
0.0014445 0.0014445 0.1550600 15.222076 0.006810 7.422813 2.1622472 1.562645 1.562645 1.562645 1.562645 1.562645 1.562645 1.5226076	0.008610 403-497-Y 1-11-1978 0.175781 2.182472 1.049965	OPERATING AGREEMENT ROSS IZ #1 SECTION 28: W2		3.437500 (DERATING 4.427080 AGREENT 0.390430 (SECTION 21: SE/4 0.520430 (403-497-1) 8-23-1994		3.437500 OPERATING 4.427080 AGREEMENT 0.390630 SECTION 21: SE/4 0.520830 403-497-11 8-23-1994		μ							

	\$ 8		TR TRACT # ACRES
O TOWNSHUP 19 SOUTH SECTION 28: NW/ANNYA SECTION 28: NW/ANNYA	o Trowns-IIP 19 Sourn-I SECTION 28: NE/41WW/4 Section 28: NE/41WW/4		CT [DESCRIPTION ES OF LANDS
40.000000 PERSONALE / COCULINA PERSONALE / LORENE / COCULINA PERSONALE / HOP	10,00000 UMBER AND INVESTIGATING OUVER ETUX 1,00007 UMBER AND INVESTIGATING OUVER ETUX 3,33333 UMBER AND INVESTIGATING OUVER ETUX 3,33333 UMBER AND INVESTIGATING OUVER ETUX 1,000000 UMBER AND INVESTIGATING OUVER ETUX 10,000000 UMBER AND INVESTIGATING OUVER ETUX	10.000000 GUMBENVZE FHINKLE, ETUX MB-HR0-117 FIEL - HBP 10.000000 REALLA ROBERTS HINKLE, TRUST MB-HR0-169 HTEL - HBP 20.000000 NADESHALL & WINSTON, INC.	ACRES STRAAL MEASURER AND EMPRICATION DATE
ABO RETICULEUM CORPORATION MYCO INDISTRES, INC. YATES PETROLEUM CORPORATION YATES PETROLEUM CORPORATION	LODEWICK ENERGY, NC. JOHN W. LODEWICK LAURA B. LODEWICK LAURA PATRICA LODEWICK SACRAMENTO PARTNERS LIMITED SPIRAL, INC.	SACRAMENTO PARTNERS LIMITED SHARBRO OK, LIMITED COMPANY ESTATE OF LILLE M, VATES YATES PETROLEIM CORPORATION SACRAMENTO PARTNERS, UMITED SHARBRO OK, LIMITED COMPANY ESTATE OF LILLE M, VATES YATES PETROLEIM CORPORATION MOTO INFOLEIM CORPORATION ABO PETROLEIM CORPORATION ABO PETROLEIM CORPORATION VATES DELLING COMPANY YATES PETROLEIM CORPORATION YATES PETROLEIM CORPORATION	LÉSSEE OF RECORD AND PERCENTAGE
25.000000 VIESABUIG EVECOATION COLUMANY 25.000000 VIES PETROLENI CONPOSITION 25.000000	SPIRAL INC.	33.33354 APRCAID, NC. 16.65667 BOWEN, BETTUNNEH, LIVING 16.65666 HINRLE LIVING TRUST 33.33334 HINRLE, LIVING TRUST 16.66666 JUDSON, DUNDH, LIVING TRUST 25.00000 JUDSON, JUDTHL 25.00000 JUDSON, JUDTHL 25.00000 JUDSON, JUDTHL 25.00000 JUDSON, JUDTHL 25.00000 JUDSON, JUDTHL 25.00000 JUSON, JUDTHL 25.00000 R. R. HINRLE COMPANY, INC. 25.00000 R. R. HINRLE COMPANY, INC. 25.00000 R. R. HINRLE COMPANY, INC. 25.00000 SIGMAR, INC.	BASIC ROYALTY AND PERCENTAGE
		2.2003330 0.6776910 0.6776910 0.6776910 0.0775400 2.27777780 2.27777780 2.27777780 2.27777780 2.27777780 2.27777780 2.27777780 2.27777780 2.27777780 2.2777780 2.2777780 2.2777780 2.2777780 2.2777780 2.2777780 2.2777780 2.2777780 2.2777780 2.2777780 2.2777780 2.2777780 2.2777780 2.2777780 2.2777780 2.2777780 2.2777780 2.2777780 2.2777780 2.2777780 2.2777780 2.2777780 2.2777780 2.2777780 2.2777780 2.2777780 2.2777780 2.2777780 2.2777780 2.2777780 2.2777780 2.2777780 2.2777780 2.2777780 2.2777780 2.2777780 2.2777780 2.2777780 2.2777780 2.2777780 2.2777780 2.2777780 2.2777780 2.2777780 2.2777780 2.2777780 2.2777780 2.2777780 2.2777780 2.2777780 2.2777780 2.2777780 2.2777780 2.2777780 2.2777780 2.2777780 2.2777780 2.2777780 2.2777780 2.2777780 2.2777780 2.2777780 2.2777780 2.2777780 2.2777780 2.2777780 2.2777780 2.2777780 2.2777780 2.2777780 2.2777780 2.2777780 2.2777780 2.2777780 2.2777780 2.2777780 2.2777780 2.2777780 2.2777780 2.2777780 2.2777780 2.2777780 2.2777780 2.2777780 2.2777780 2.2777780 2.2777780 2.2777780 2.2777780 2.2777780 2.2777780 2.2777780 2.2777780 2.2777780 2.2777780 2.2777780 2.2777780 2.2777780 2.2777780 2.2777780 2.2777780 2.2777780 2.2777780 2.2777780 2.2777780 2.2777780 2.2777780 2.2777780 2.2777780 2.2777780 2.2777780 2.2777780 2.2777780 2.2777780 2.2777780 2.2777780 2.2777780 2.2777780 2.2777780 2.2777780 2.2777780 2.2777780 2.2777780 2.2777780 2.2777780 2.2777780 2.2777780 2.2777780 2.2777780 2.2777780 2.2777780 2.2777780 2.2777780 2.2777780 2.2777780 2.2777780 2.2777780 2.2777780 2.2777780 2.2777780 2.2777780 2.2777780 2.2777780 2.2777780 2.2777780 2.2777780 2.2777780 2.2777780 2.2777780 2.2777780 2.2777780 2.2777780 2.2777780 2.2777780 2.2777780 2.2777780 2.2777780 2.2777780 2.2777780 2.2777780 2.2777780 2.2777780 2.2777780 2.2777780 2.2777780 2.2777780 2.2777780 2.2777780 2.2777780 2.2777780 2.2777780 2.2777780 2.2777780 2.2777780 2.2777780 2.2777780 2.2777780 2.2777780 2.2777780 2.2777780 2.2777780 2.2777780 2.2777780 2.2777780 2.2777780 2.2777780 2.2777780 2.2777780 2.2777780 2.27777	I I I I I I I I I I I I I I I I I I I
CONTRACT OF ANTONIA TO ANTONIA COUPLIA			OVERBIDING ROVALTY AS A STATE STATE OVERAL AND PERCENTAGE
0.007527 KOREEMENT 0.007527 KORSE 2 #1 0.007527 KORSE 2 #1 0.007527 0.017526 0.007527 0.017526 0.007527 0.017526 0.007527 0.01818 1.35507 0.01818 1.35507 0.512565 0.007527 1.55019 0.555019 0.007527		90.751796 15.278059 GPEFATING 0.006802 GREENENT 1.562500 ROSS 12.41 0.006802 403-487.Y 1.1040022 1.040022 1.040022 1.040022 1.040022 1.040022 1.040022 1.040022 1.040022 1.040022 1.040022 1.040022 1.040022 1.040022 1.040022 1.040022 1.040022 1.040022 1.040022 1.040022 1.040022 1.040022 1.040022 1.040022 1.040022 1.040022 1.040022 1.040022 1.040022 1.040022 1.040022 1.040022 1.040022 1.040022 1.040022 1.040022 1.040022 1.040022 1.040022 1.040022 1.040022 1.040022 1.040022 1.040022 1.040022 1.040022 1.040022 1.040022 1.040022 1.040022 1.040022 1.040022 1.040022 1.040022 1.040022 1.040022 1.040022 1.040022 1.040022 1.040022 1.040022 1.040022 1.040022 1.040022 1.040022 1.040022 1.040022 1.040022 1.040022 1.040022 1.040022 1.040022 1.040022 1.040022 1.040022 1.040022 1.040022 1.040022 1.040022 1.040022 1.040022 1.040022 1.040022 1.040022 1.040022 1.040022 1.040022 1.040022 1.040022 1.040022 1.040022 1.040022 1.040022 1.040022 1.040022 1.040022 1.040022 1.040022 1.040022 1.040022 1.040022 1.040022 1.040022 1.040022 1.040022 1.040022 1.040022 1.040022 1.040022 1.040022 1.040022 1.040022 1.040022 1.040022 1.040022 1.040022 1.040022 1.040022 1.040022 1.040022 1.040022 1.040022 1.040022 1.040022 1.040022 1.040022 1.040022 1.040022 1.040022 1.040022 1.040022 1.040022 1.040022 1.040022 1.040022 1.040022 1.040022 1.040022 1.040022 1.040022 1.040022 1.040022 1.040022 1.040022 1.040022 1.040022 1.040022 1.040022 1.040022 1.040022 1.040022 1.040022 1.040022 1.040022 1.040022 1.040022 1.040022 1.040022 1.040022 1.040022 1.040022 1.040022 1.040022 1.040022 1.040022 1.040022 1.040022 1.040022 1.040022 1.040022 1.040022 1.040022 1.040022 1.040022 1.040022 1.040022 1.040022 1.040022 1.040022 1.040022 1.040022 1.040022 1.040022 1.040022 1.040022 1.040022 1.040022 1.040022 1.040022 1.04002 1.04002 1.04002 1.04002 1.04002 1.04002 1.04002	REFERENCE

		382 20.00 TOWNSHIP 19 SOUTH, RANGE 25 EAST, NMPM SECTION 28: W/2SE/4NW/4																											RANGE 25 EAST, NMPM SECTION 28: SW/4NW/4				- 1 1	# ACRES OF LANDS
0.833333 HALDY, LENA W, ETAL NB-4028-497-C	2.916667	0.416656		5.000000 HUNDAD OIL & GAS COMPANY	1728-4809-497-V 2722 - H48P	2.500000 PLAC-REDFERN OIL COMPANY	NE408-497-S FER - 1989	2.500000 MODRHESON, BONNIE H. / READING	HE AND AN AND AND AND AND AND AND AND AND	A ADDAR NEW BIT XICO OSAGE COOP / COOL	2.500000 (AMBSHALL & WINSTON, INC. / TXO MB-403-497-P IFEE - H49P	, in the second s	0,833333; HEARD , MRYTLE / ROGER HANKS NG 4075-497-J			0.833333 HEDRAMA JEWEL/ROGER HANKS		0.833333 POTAVELL, BONNE / ROGER HANKS			0.833333 POISS, ALTON / ROGER HANKS			0.833334 PERS JOE E. / ROGER HANKS	1.500007 / 2430-14, ELIVA W., ETAL 1.4403-497-C 1977- Juny	_	FTEE - WIDP	5.833333 FRISS, CARLE. / ROGER HANKS		NITH 0 R33334 NAMPANA C. R. JR. ETAL				EREPRIATION DATE
YATES PETROLEUM CORPORATION	ABO PERPOLEUM CORPORATION SHARBRO OLL UNITED COMPANY TRUST Q UNITO PEGGY A VATES ESTATE OF LILLE M YATES VATES DRILLING COMPANY VATES, JOHNA	SACRAMENTO PARTNERS LIMITED SHARBRO ON, LIMITED COMPANY ESTATE OF LILLIE M, YATES	YATES DRILLING COMPANY YATES PETROLEUM CORPORATION ARCO PERMIAN	ABO PETROLEUM CORPORATION MYCO INDUSTRIES, INC.	MYCO INDUSTRIES, INC. YATES DRILLING COMPANY	ABO PETROLEUM CORPORATION	MYCO INDUSTRIES, INC. YATES DRILLING COMPANY	ABO PETROLEUM CORPORATION			ABO PETROLEUM CORPORATION MYCO INDUSTRIES, INC. YATES DRILLING COMPANY	ESTATE OF LILLIE M. YATES YATES DRILLING COMPANY YATES, JOHN A	ABO PETROLEUM CORPORATION SHARBRO OL LIMITED COMPANY TRUST Q'UMY/O PEGGY A, YATES	YATES DRILLING COMPANY YATES, JOHN A.	SHARBRO OIL LIMITED COMPANY TRUST Q UW/O PEGGY A VATES	VATES, JOHN A ABO PETROLEUM CORPORATION	ESTATE OF LILLIE M. YATES	ABO PETROLEUM CORPORATION SHARBRO OIL LIMITED COMPANY	YATES DRILLING COMPANY YATES, JOHN A	TRUST Q UNIXO PEGGY A. YATES	ABO PETROLEUM CORPORATION SHARBRO OIL LIMITED COMPANY	VATES DRILLING COMPANY	TRUST Q UNIO PEGGY A. YATES	ABO PETROLEUM CORPORATION SHARBRO ON LIMITED COMPANY		YATES DRILLING COMPANY YATES JOHN A	TRUST Q UNIO PEGGY A. YATES	ABO PETROLEUM CORPORATION SHARBRO OAL LIMITED COMPANY	SHARBRO OIL LIMITED COMPANY ESTATE OF LILLIE M. YATES	SACRAMENTO PARTNERS LIMITED				MAD LENGTINGE
1 1 1	16.666666 (HEARD, MYRTLE 16.666667 (HICXAN, EWELT 16.666667 (HICXAN, EWELT 16.666667 (MARSHALL & WINSTON, INC. 16.666667 (MARSHALL & WINSTON, INC. 16.666667 (MARSHALL) 16.666667 (MARSHALL) 16.66667 (MARSHALL) 16.6667 (MARSHALL) 16.6667 (MARSHALL) 16.6667 (MARSHALL) 16.6667 (MARSHALL) 16.6667 (MARSHALL) 16.6667 (MARSHALL) 16.6667 (MARSHALL) 16.6667 (MARSHALL) 16.667 (MARSHALL) 16.667 (MARSHALL) 16.667 (MARSHALL) 16.667 (MARSHALL) 16.677 (MARSHALL) 16.6777 (MARSHALL) 16.677 (MARSHALL) 16.6777 (M	50 000000 BE AMERICA PRODUCTION CONTANT 25.000000 DEVON ENERGY PRODUCTION CO., LP 25.000000 GOOD EARTH MINERALS, LLC		12.500000		+		+		25,00000	25.000000	16.666667 33.333334 8.333334	10.0506067 8.333333	33.333334 8.3333333	16.666667 8.333333 16.666667	16.866868	16.866087 33.333334	16.66666 18.868667 8.33333	33,333334 8,333333		SH R	_	88	16.6666667 ROSS GARY	ROSS FAMILY LIVING TRUST	33.33333 PANHANDLE EVELOFATION COMPANY 8.333333 PANHANDLE ROYALTY COMPANY	MAT	Į Į		8				IVAN LEVICHIVAE
0.260417 NIORMAN, ELIZABETH V, TRUSTEE 0.401042 OSCURA RESOURCES INC	0.25041/1 UKV SA NEV, A UMBEL 0.25041/1 EVOA ENERGY FRODUCTON COLO 1.502500 ESSUAV ANTELH 0.3506053 REFUND ALCE ANN UNIVE 0.5006053 UNIVERSITY PREPARA 0.5006053 UNIVERSITY PREPARA 0.5006054 0.500654 0.500654 0.500654 0.500654 0.500654 0.500654 0.500654 0.500654 0.500654 0.500654 0.500654 0.500654 0.500654 0.500654 0.500654 0.500654 0.500654 0.500654 0.500654 0.500654 0.500654 0.500654 0.500654 0.500654 0.500654 0.500654 0.500654 0.500654 0.500654 0.500654 0.500654 0.500654 0.500654 0.500654 0.500654 0.500654 0.500654 0.500654 0.500654 0.500654 0.500654 0.500654 0.500654 0.500654 0.500654 0.500654 0.500654 0.500654 0.500654 0.500654 0.500654 0.500654 0.500654 0.500654 0.500654 0.500654 0.500654 0.500654 0.500654 0.500654 0.500654 0.500654 0.500654 0.500654 0.500654 0.500654 0.500654 0.500654 0.500654 0.500654 0.500654 0.500654 0.500654 0.500654 0.500654 0.500654 0.500654 0.500654 0.500654 0.500654 0.500654 0.500654 0.500654 0.500654 0.500654 0.500654 0.500654 0.500654 0.500654 0.500654 0.500654 0.500654 0.500654 0.500654 0.500654 0.500654 0.500654 0.500654 0.500654 0.500654 0.500654 0.500654 0.500654 0.500654 0.500654 0.500654 0.500654 0.500654 0.500654 0.500654 0.500654 0.500654 0.500654 0.500654 0.500654 0.500654 0.500654 0.500654 0.500654 0.500654 0.500654 0.500654 0.50	0.781250 OVANJBERS FOBERTET UR 0.381250 OVANJBERS FOBERTET UR 0.300625 DURFY FUBPENCE WESSBUR																		0.195312	0.186312	0.236979	0.280417	0.236979 ROBERTS MIRCHAR 32 8 8 8 8 9 9 9 9 9 9 9 9 9 9 9 9 9 9 9	0.401042 05218048555016033104 0.280417 04019401331011821801811910	0.520031 HUUINA AVECAUMA AVEC	0.300223 FLEETADIA UGE AVIJAUSS SU	0.200417 DEVOIE NERGY (PEAK) TO KOOV	0.781250 CHAMPERS ROBERT ES INC. 0.390825 CURRY FURENCE & ESSAMPLE	1.502500 PHANBERS KOTHEDTE KING ESTA				
0208333 JALAPENO CORPORATION	20 TOBS BOWN REVOLUTES TWO WAY TOUST 20 TOBS BUNN, REVOLUTES TWO WAY TO 32 TOBS BUNN, REVOLUTE WAY 32 TOBS BUNN, REV E 'YTES COMPANY 20 100 JG HOOGE, JOSEPH R. 20 40 JG HOOGE, JANFORD J., III	DOMONIA BELLO, ERVIE	A A AND A AN																YATES ENERGY CORPORATION	UNIT PETROLEUM COMPANY VAN VRANKEN, FREDERICK, JR.	SHARBRO OIL LIMITED COMPANY SPIRAL, INC.	PJC UMITED PARTNERSHIP	CALCER AND A COMPANY CARGE AND A COMPANY	AND	DEGUSSE JOHNSON, S. P. III & BARBARA J. QGZZ/77 LODEWICK, JOHN W.	DURATING AND A PROVINCE, SAME OND 4, III		TO THE DELAY OF THE PARTY OF TH	032500 BP AMERICA PRODUCTION COMPANY	VATES PETROLEUM CORPORATION	VAN VRANKEN, FREDERICK, JR. YATES DRILLING COMPANY YATES ENERGY CORPORATION	SPIRAL, INC.	SHARBRO OIL LIMITED COMPANY	
2.083333 0.145082 3.125000		0.007527 AGREEMENT 1.367168 ROSS IZ #1	13 375030 DEERATING															1 70 MAR	0.304509	5.575020	1.909662 1.368444	3.125000 6.5562111					0.918719		0.007534 AGREEMEN	26.883129 13.328067 OPERATING	0.007527 13.315837 0.304230	1.367188 5.569904	1.907910	

`1

.

# ACRES OF LANDS											30 20:00 TOWNSHIP 19 SOUTH, RANCE 25 EAST, MAPM SECTION 28: E7SEANW/A	· · · · · · · · · · · · · · · · · · ·				
	0.416666 ENDESS, JOPEE / HROGER HANKS ENDEL-03-4597E FREE - HBP	0.416667 MADES, AL NEW FROGER HANKS MEL-103-458-7 FRE HBP	0.418007 SUCKVELL BEDWARE / ROGER HANKS STEEL - HBP	0.416667 DREAKAW, REMEALI/ ROGER HAVINS DREAT HISP STREE - HISP	0.410007 DEFARD, NORTHEE / ROGER HANKS Man 403-499-9 STEE - HOP	1.250000 INDURSHALL JEAVENISTON, INC. / TXO IND-403-4977 FEE - HBP	MENN MEXICA Mail-403-49738 FRE - HBP	1.250000 WEDRARIS COLUMNIE H. / READING WH-403-4875 FREE - HBP	1,250000 (FLAG: REUTATION OIL COMPANY 1459-403-487-9/ 1762: - HBP	2.50000190000 CRLEAGAS COMPANY 1984 403-497 201 FREE - HBP	8,750000 MOSS, CLARGE J/RÖGER HANKS MB4-403-497 FEE - HBP	1.25000 PDSS, JOEE, JAROGER HANKS 1984-403-487-E FRE - HBP	1.2500001905S, ALJERNY FROGER HANKS 1984-403-452-55 1962 - HBP	1,250000 POWELL, 800448E / ROGER HANKS 984-403-497-49 FEE - HBP	1.250000 HACKAM, JERRELL / ROGER HANKS	1.250000 HEARD, MRITILE / ROGER HANKS
AND PERCENTAGE	ABO PETROLEUN CORPORATION SHARBRO OIL LIMITED COMPANY TRUST O LIMIO PEGGY A YATES ESTATE OF LILLE M, YATES YATES DEILLING COMPANY YATES, JOHNA.	ABO PETROLEJM CORPORATION SHARBRO OLLUMTED COMPANY TRUST O LWNO PEGGY A YATES ESTATE OF LILLING COMPANY YATES, DRILLING COMPANY YATES, DRILLING COMPANY	ABO PETROLEUM CORPORATION SWABRO OLL LIMITED COMPANY TRUST OLLWYD PEGGY A VATES ESTATE OF LILLIE M. VATES STATES DRILLING COMPANY VATES IDRILLING COMPANY VATES IDRILLING COMPANY	ABO PETROLEUM CORPORATION SHARBRO OLL LIMITED COMPANY TRUST OLLIMITED COMPANY TRUST OLLILE M. YATES YATES DRILLING COMPANY YATES, DRILLING COMPANY YATES, DRILLING COMPANY	ABO PETROLEUM CORPORATION SHARBRO OIL LIMITED COMPANY TRUST OLIVINO PEGGY A, VATES ESTATE OF LILLIE M, VATES STATES DRILLING COMPANY VATES, DRILLING COMPANY VATES, UPUNA	ABO PETROLEUM CORPORATION MYCO INDUSTRIES, INC. YATES DRILLING COMPANY YATES PETROLEUM CORPORATION	ABO PETROLEUM CORPORATION MYCO INDUSTRIES, INC. YATES DETROLEUM CORPORATION YATES PETROLEUM CORPORATION	ABO PETROLEUM CORPORATION MYCO INDUSTRIES, INC. YATES DRILING COMPANY YATES PETROLEUM CORPORATION	ABO PETROLEUM CORPORATION MYCO INDUSTRIES, INC. YATES DRULING COMPANY YATES PETROLEUM CORPORATION	ABO PETROLEUM CORPORATION MYCO INDUSTRIES, INC YATES DRILLING COMPANY YATES PETROLEUM CORPORATION ARCO PERMIAN	ABO PETROLEUM CORPORATION SHARBRO OLLUMTED COMPANY TRUST O UMVO PEGGY A. YATES ESTATE OF LULUE M. YATES YATES DRULING COMPANY YATES JOHN A.	ABO PETROLEUM CORPORATION SHARBRO OL LIMITED COMPANY TRUST OLUWIO PEGGY A. YATES ESTIATE OF LILLEM. YATES YATES JOHIA. YATES, JOHIA.	ABO FETROLEUM CORPORATION SHARBRO OLLIMITED COMPANY TRUST Q UMVO PEGGY A. YATES ESTATE OF LILLIE M. YATES YATES DEILLING COMPANY YATES, JOHNA.	ABO PETROLEUM CORPORATION SHARBRO OLL UMITED COMPANY TRUST O UMVO PEGGY A. YATES ESTATE OF ULLUE M. YATES YATES DRULLING COMPANY YATES DRULLING COMPANY	AGO PETROLEJÁN CÓRPOPATION SHARBRO OIL LIMITED COMPANY TRUST O LIMUO PEGGY A. YATES ESTATE OF LILLIE M. YATES STATES DRILLING COMPANY YATES IDRILLING COMPANY	ABO PETROLEUM CORPORATION SHARBRO OIL LIMITED COMPANY
AND PERCENTAGE	16 60606 (ROSS, GARY 16 686867 (ROSS, J.T. 8.333533 (ROSS, RALPH 13.333334 (ROSS, ROBERT 8.333333 (ROSS, ROBERT 8.333333) (ROSS, ROBERT	ROSS	16.0000007 9.33000007 16.33000007 16.33000007 16.33000007 19.33000007	16,0000000 16,0000007 18,333333 23,333334	16 6000000 16 50000007 16 50000007 16 50000007 16 50000007 18 5333333 18 50000007	25.000000 25.000000 25.000000	25.000000 25.000000 25.000000	25.000000 25.000000 25.000000	25.000000 25.000000 25.000000	r -	HEARD, HEARD, HICKAM, HICKAM, MARSHA MARSHA MATLOC	16.666669 (ROSS FAMILY LIVING TRUST 16.66667 (ROSS BERT & OLETA F 8.33333 (ROSS CARY 16.66667 (ROSS LOF E 8.33334 (ROSS, RALPH 8.33334 (ROSS, RALPH	16.666666 ROSS, ROBERT 16.666667 ROSS, WILLIAM 16.666667 ROSS, WILLIAM 13.33333	16 666666 16 666666 18 33333 18 33333 18 33333 18 33333 18 33333 18 33333 18 33333 18 33333 18 33333 18 3333 18 3333 18 3333 18 333 18 33 18 33 18 33 18 33 18 33 18 33 18 33 18 33 18 33 18 34 18 34	16.666666 16.6666667 9.333333 18.6666667 33.333334 9.3333334	16.866666
ANDPERCENTAGE	0.236979 [DOEEN] S. WKE H	2 2 2 2 2 2 2 2 2 2 2 2 2 2 2 2 2 2 2										2000.00 2000.00 2000.00 2000.00 2000.00 2000.00 2000.00 2000.00 2000.00 2000.00 2000.00 2000.00 2000.00 2000.00 2000.00 2000.00 2000.00 2000.00 2000.00 2000.00 2000.00 2000.00 2000.00 2000.00 2000.00 2000.00 2000.00 2000.00 2000.00 2000.00 2000.00 2000.00 2000.00 2000.00 2000.00 2000.00 2000.00 2000.00 2000.00 2000.00 2000.00 2000.00 2000.00 2000.00 2000.00 2000.00 2000.00 2000.00 2000.00 2000.00 2000.00 2000.00 2000.00 2000.00 2000.00 2000.00 2000.00 2000.00 2000.00 2000.00 2000.00 2000.00 2000.00 2000.00 2000.00 2000.00 2000.00 2000.00 2000.00 2000.00 2000.00 2000.00 2000.00 2000.00 2000.00 2000.00 2000.00 2000.00 2000.00 2000.00 2000.00 2000.00 2000.00 2000.00 2000.00 2000.00 2000.00 2000.00 2000.00 2000.00 2000.00 2000.00 2000.00 2000.00 2000.00 2000.00 2000.00 2000.00 2000.00 2000.00 2000.00 2000.00 2000.00 2000.00 2000.00 2000.00 2000.00 2000.00 2000.00 2000.00 2000.00 2000.00 2000.00 2000.00 2000.00 2000.00 2000.00 2000.00 2000.00 2000.00 2000.00 2000.00 2000.00 2000.00 2000.00 2000.00 2000.00 2000.00 2000.00 2000.00 2000.00 2000.00 2000.00 2000.00 2000.00 2000.00 2000.00 2000.00 2000.00 2000.00 2000.00 2000.00 2000.00 2000.00 2000.00 2000.00 2000.00 2000.00 2000.00 2000.00 2000.00 2000.00 2000.00 2000.00 2000.00 2000.00 2000.00 2000.00 2000.00 2000.00 2000.00 2000.00 2000.00 2000.00 2000.00 2000.00 2000.00 2000.00 2000.00 2000.00 2000.00 2000.00 2000.00 2000.00 2000.00 2000.00 2000.00 2000.00 2000.00 2000.00 2000.00 2000.00 2000.00 2000.00 2000.00 2000.00 2000.00 2000.00 2000.00 2000.00 2000.00 2000.00 2000.00 2000.00 2000.00 2000.00 2000.00 2000.00 2000.00 2000.00 2000.00 2000.00 2000.00 2000.00 2000.00 2000.00 2000.00 2000.00 2000.00 2000.00 2000.00 2000.00 2000.00 2000.00 2000.00 2000.00 2000.00 2000.00 2000.00 2000.00 2000.00 2000.00 2000.00 2000.00 2000.00 2000.00 2000.00 200				
AND PERCENTAGE	DOEWICK, JOHN W. DOEWICK, JURA PATRICIA MYCO NDUSTRIES, INC. NE-ABURG EXPLORATION COMPANY NE-ABURG EXPLORATION COMPANY SACRAMENTO PARTNERS LIMITED	SHAREN OLL LIMITED COMPANY SPIRAL, NC. UNIT PETROLEUM COMPANY VAN VRANKEN, FREDERICK, JR. VAN VRANKEN, FREDERICK, JR. VATES DRILLING COMPANY VATES ENERGY CORPORATION	VATES PETROLEUM CORPORATION								AD DEFINITION CORPORATION P Just BELLO, ERNIE UNITION OF AMERICA PRODUCTION COMPANY OF ADD BROWN BROTHERS HARRIMAN TRUST TO STAND BUN, FRANCES B. TO STAND BUN, FRANCES B. TO STAND BETATE OF LULE M. YAITES	A LA LA HONGE, LEGENR BULLS, HONGE, SANFORD J., III BULLS, HOUGE, SANFORD J., III BULLMOOC, LTD BULLMOOC, LTD BULLMOOC, S. P. III & BARBARA J.	LODEWICK, JOHN AT LODEWICK, LURA, PATHICIA MYCO INDUSTRIES, INC. INEARBURG EXPLORATION COMPANY PLEATINERS LIMITED SACRAMENTO PARTNERS LIMITED	STANDARD OIL LIMITED COMPANY SPIPAL, INC. UNIT PETROLEUM COMPANY VAN VRANKEN, FREDERICK, JR. VAN VRANKEN, FREDERICK, JR. VATES DREIGY CORPORATION	VATES PETROLEUM CORPORATION	
	2,08333 2,08334 13,375800 0,356867 3,125000 5,550185	1.607810 1.367188 5.568900 0.007527 13.375520 0.304222	26.943223				e.				13,375930 (OPERATING 0,007227 (AREEMENT 1.367188 ROSS IZ #1 0,007227 (SECTON 28: N2 0,007227 (SECTON 28: N2 1,907510 1,907517 (SECTON 28: N2	0.0917876 0.0917855 0.0017255 2.0093333 2.0455952 3.1250002 3.1250002	2.083333 2.083334 13.375680 0.356887 0.356887 8.550186 8.550186	1.3877910 5.569800 0.007527 0.307520 0.3007229		

		42 8		41	ŝ		\$			TR TR A
		80,00 TTOWNSHP 19 SOUTH, RANGE 25 EAST, NMPM SECTION 29: EZNE/4		180,00 TOWNSHIP 19 SOUTH, RANGE 25 EAST, NAPM SECTION 28: SE/4			40.00 TOWNSHIP 16 SOUTH FANGE 25 EAST, NMPM SECTION 28 NW/4SW/4			TRACT DESCRIPTION ACRES OF LANDS
1.660687 JOE E. FIOSS NM-403-487-E FEE - HBP 1.660687 ALTON ROSS	3.333333 LENA W. HILDT NNH-403-497-C	11.666666 CAPL E ROSS NM-402-487 FEE - HBP	80.000000 MELTON, HELEN B.			40,00000 KA-008-642, FME 30'S OIL & GAS & COMOCO STATE +1889	40.000000 K-6008-542, FNE 30'S OIL & GAS & CONOCO STATE - Hap	1 250000 (MORRISON, BONNE H. / READING NM-403-697-S FEE - HBP 2.500000 (HONDO CE, & GAS COMPANY NH-403-467-W FEE - HBP	FEE - HBP 1-250000 MARSHALL & WINSTON, INC. / TXO NMA-403-494-P FEE - HBP	ACRES SERIAL MUMBER AND EXPRIATION DATE
ABO PETROLEUM CORPORATION SHARBRO OL LIMITED COMPANY TRUST OLIMIO PEGGYA, YATES ESTATE OF LILLEN YATES URLING COMPANY YATES, JOHN A. ABO PETROLEUM CORPORATION	VATES PETROLEUM CORPORATION	ABO PETROLEUM CORPORATION SHARBRO CIL LIMITED COMPANY TRUST Q LUMO PEGGY A. YATES ESTATE OF LILLE M. YATES YATES DRILLING COMPANY YATES. JOHN A	NEARBURG EXPLORATION COMPANY	ABO PETROLEUM CORPORATION MYCO NUDUSTRIES, INC. YATES DRILLING COMPANY YATES PETROLEUM CORPORATION				AND PETROLEUM CORPORATION MYCO INDUSTRES, INC. YATES PETROLEUM CORPORATION AND PETROLEUM CORPORATION MYCO INDUSTRES, INC. INTES PREINCLEUM CORPORATION YATES PETROLEUM CORPORATION ARCO PERMILINE COMPORATION	TRUST O LWMO PEGGY A YATES ESTATE OF LILLE M. YATES YATES DRILLING COMPANY ABO PETROLEUM CORPORATION MYCO INDUSTRIES. INC. YATES DRILLING COMPANY YATES DRILLING COMPANY YATES DRILLING COMPANY	LESSEE OF RECORD AND PERCENTAGE
16.666666 PORVEL, BONNE 16.666667 ROSS FAMILY LIVING TRUST 8.333333 ROSS FAMILY LIVING TRUST 19.666667 ROSS GARY 33.33334 ROSS JT 8.333334 ROSS JT 16.666668 ROSS JOE E 16.6666688 ROSS RALPH	100.000000 MATLOCK MINERALS LIMITED COMPANY NEARBURG EXPLORATION COMPANY PANHANDLE BOYALTY COMPANY	16.66666 BP AMERICA, PRODUCTION COMPANY 16.66667 BPA AMERICA, PRODUCTION CO., LP 8.333333 GOOD EARTH AMERALS, LLC 16.66667 [FEARD MYRTLE 33.33334 [HICKW, EWELT] 8.333334 [HICKW, EWELT]	100,00000 RANKIN, MARGIE BOND RUNAN, BARGKA JANE REV. TRUST TACRITT, KAREN WILLIAMS, JOHN FINLAY, FOR LIFE, REMAN WILLIAMS, ROSEMARY,	25.00000 JSOND, ELEANCH MARGARET 25.000000 JEWIS CATHERINE P 25.000000 JEWIS CATHERINE P 25.000000 PETERSON KARLA BOND			100,000000 COMMINISSIONER OF PUBLIC LANIOS		8 333333 16 685857 31 31 685857 25 000000 25 000000 25 000000	BASIC ROYALTY AND PERCENTAGE
0.200411 BORMAN ELECARE THU STRUSSEE	- Jactine Statester	3 (2000) SAVABERS ROLLE ALE ON ANY ANY ANY ANY ANY ANY ANY ANY ANY AN	2.083143 1.927093.94 0.224975.90 1.197917 1.197917 0.729187 0.729187 0.0761/25				12.5000 SALTER NATE OF STATES OF STA			OVERRUIDING ROYALING ANDRE RISE NYAGEL
MYCO NUCKTRIES, INC. 1920 NUCER WILLIAM B TRUST 2020 SACRAMENTO PARTNERS LIMITED 2020 SPIRAL, INC. 2020 TRANSREPUBLIC RESOURCES, LTD 2020 SPIRAL, INC.	ANTO HOLLYHOCK, LTD 12220 LODEWICK, JOHN W. 25380 LODEWICK, LALIPA PATRICIA	AND AD PETROLEUM CORPORATION AND BELLO, ERNE AND BROWN BROTHERS HARRIMAN TRUST AND AND AND AND AND AND AND AND AND AND AND AND AND AND AND AND AND AND AND AND AND AND AND AND AND AND AND AND AND AND AND AND AND AND AND AND AND AND AND AND AND AND AND AND AND	AN VINIAGE PETROLEUM CORPORATION	MEMBOLAE CONFORMENT MEMBOLARE CONFORMENT MEARBURG EXPLORATION COMPANY MEARBURG EXPLORATION COMPANY	LANGDALE CORPORATION MEMPOURNE, CURTIS W. MIEARBURG EXPLORATION COMPANY RUTHEL REFUNCUES, FED N. RUTHEL, NC. MINTAGE RETROLEUM, INC. MINTAGE RETROLEUM, CORPORATION YATES PETROLEUM CORPORATION	A INTERVIEW PROVIDED AND A PROVIDED AND A PROVIDED AND A PROVINCE AND A PROVIDED AND A PROVIDADA PROVIDADA PROVIDADA PROVIDADA PROVIDADA PROVIDA PROVIDADA PROVIDADA PROVIDADA PROVIDADA P	MEANSOME CORPORATION MEANSURG EXPLORATION COMPANY RUTHEA, INC. YATES PETHOLEUM CORPORATION			AND PERCENTAGE
1.063750 0.037745 6.250000 6.250000 0.185181 0.185181 0.077463	2.06334 2.063333 2.063333	1.03736) (DPEATING 0.03746) AGREEMENT 0.03746) ASECTION 28. NE4 4.39855 403-1553-E 1-12-1993 0.031549	50,00000000000000000000000000000000000	2.50000 ARREAKT 33.750000 SECTION 28: S2 0.655000 402-4622-8 1-15-1975	0.625000 AGREENAENT 2.50000 SECTION 28: S2 28.44400 402-4822-8 1-15-1975 3.63000 0.625000 12.50000 50.000000	2.50000 (JCEEMENT 2.50000 (JCEEMENT 24.500000 (JCECTION 28: SZ 0.625000 (JC2-4622-8 1-15:1975 8.820000) 50.00000 50.00000	0.714280 (OPERATING 2.857143 (SEEMENT 38.571428 SECTION 28: S/2 0.714286 402-4622-8 1-15-1975 57.142867			REFERENCE

# ACRES OF LANDS									· · · · · ·			423 20.00 TOWN RANG SECT						
NOS												TOWNSHP 19 SOUTH, RANGE 25 EAST, NAPM SECTION 28: W/2SW/4NE/4						
STATES STATES	NE-403-497-G FEE - HBP	1,666687 BOLDENIE POWEEL NEL-403-497-11 FEE - HEP	1.666607 ETWEELL HICKNE 1955-4803-4974 1955 - HBP	1.600037 1000431LE HEAR 1980-407-497-4 1992 - HBP	30,000000 WEXI MEXIO 301,000000 WEXIO 303,403,4974 WEE - HBP	0.833333 C. R. AIXXON, S Not. 4033-1553 PEE - HBP	5.000000 SOCIATIVIE H. 14000 1423-4003-1553-A 1762E - HBP	5,000000 192308-1 4003-1553 1924-4003-1553 1925 - 1939	5.000000 1000 551411 2 100 100-155 1 5 100-15515	0.833333 WAREJIAM H. 1 1906-403-1553 1976-1980		380	0.833333418947A W. HILLST 3488-4003-497-C 1742E - HBP	0.419897 JUE IE ROSS HEI-003-187-E FRE-HBP	0.416667 #1.900N ROSS 199-403-497-6 7472 - HBP	0,416667,20040,11E POPURELL 1006-403-497-49 14465 - HBP	0.416667 #2904ELL HICTOR	0.416667 NUMPRILE HEARD
	U,	Ť P			397 MEXIODOGSAGE COOP 1403-497-80 E - HBP	P		HERRE-MCGEE CORPORATION	abuseton, INC.	erijam H. Nordvinestate 6-4103-1553-1 72 - HBP	AD ANTIC ROUTROLD COMPANY NB-400-1553-4 FEE - HBP	24	ពផ្ល	mv	6) v7			8
AND PERCENTAGE	SHARBRO O'L LIMITED COMPANY TRUST Q LIMIO PEGGY A YATES ESTATE OF LILLE M. YATES VATES DRILLING COMPANY YATES, JOHN A.	ABO PETROLEUM CORPORATION SHARGRO OIL LIMITED COMPARY TRUST OF UNIVO PEGGYA YATES ESTATE OF ULLIE M. YATES YATES DRILLING COMPARY YATES. JOHN A.	ABO PETROLENA CORPORATION SHARBRO OLLUMITED COMPANY ITRUST OLUMITE COMPANY ITRUST OLUMI PEGONA VATES DRILLING COMPANY VATES, JOHNA	ABO PETROLEUM CORPORATION SHARBRO OLL LMITED COMPANY ITRUST Q LIMO PEGGY A VATES ESTATE OF LILLEM, VATES YATES DRILLING COMPANY VATES, JOHN A.	ABO PETROLEUM CON MYCO INDUSTRIES, IN YATES DRILLING COM YATES PETROLEUM C	ABO PETROLEUM CORPORATION MYCO INDUSTRIES, INC. YATES DRILLING COMPANY YATES PETROLEUM CORPORATION	ABO PETROLEUM CORPORATION MYCO INDUSTRUES, INC. YATES DRILLING COMPANY YATES PETROLEUM CORPORATION	YATES PETROLEUM O	YATES PETROLEUM CORPORATION	YATES PETROLEUM CORPORATION	YATES PETROLEUM CORPORATION	ABO PETROLEUM CORPORATION SHARBRO CUL LIMITED COMPANY TRUST O LUNIO PEGGY A. YATES ESTATE OF ILLUE M. YATES YATES DRULING COMPANY YATES JOHN A.	YATES PETROLEUM C	ABO PETROLENA CORPORATION SHARENO OLL LIMITED COMPANY TRUST O LIMITE D COMPANY FESTATE OF LILLE M. VATES YATES DRULING COMPANY YATES, JOHN A	ABD PETROLEMA CORPORATION SHARBRO OF LIMITED COMPANY TRUST O LIMITE DEGGY A. YATES FESTATE OF LILLIE M. YATES YATES DRILLING COMPANY YATES, JOHNA	ABO PETROLEUM CORPOR SHARBRO OLL LIMITED COM TRUST Q UMIO PEGGY A \ ESTATE OF LILLE M. YATES YATES DRILLING COMPANY YATES, JOHN A	ABO PETROLEUM CORPORATION SHARBRO OIL LIMITED COMPANY TRUST Q UMYO PEGGY A. YATES ESTATE OF LILLIE M. YATES VATES DRILLING COMPANY	ABO PETROLEUM CORPORATION
												<u> </u>						
AND	ROS		16.666666 16.666667 16.666667 16.666667 16.666667 33.33333 33.33334 33.333334	16.6666667 16.666667 16.866667 16.866967 33.333333 8.3333333	25.000000 25.000000 25.000000	20.000000 20.000000 20.000000 40.000000	10.000000 10.000000 10.000000	100.000000	100.000000	100.000000	3	16.66666 BP ANERICA PR 18.86867 DEVON ENERGY 8.33333 GCOOD EARTH M 16.66667 HEARD, MYRTLE 33.33334 HICKAM, JEWEL 8.333333 MARSHALL & WI	NEAR	NELL, I SS, BEI SS, CAU SS, JOH	ME RORR		16.666666 16.666667 16.666667 16.666667 33.333334	16.6866666
Ĕ	S, ROBERT S, RONALD S, WILLIAM ETS, ELIZABETH RUTH NIXON KDERBURN PROPERTIES, LLC									•		AMERICA PRODUCTION COMPANY ON ENERGY PRODUCTION CO. LP COD EARTH MINEPALS. LLC NOD. MYRTLE KAM, LEWELT, KAM, LEWELT, SHALL & WINISTON, INC.	OCK MINERALS LIMITED COMPANY BURG EXPLORATION COMPANY ANDLE ROYALTY COMPANY	EFL, BONNE SFAMILY LYNNG TRUST S, BERT A & OLETAF S, BART S, JOE E S, JOE E	SS, RALPH SS, ROUALD SS, WILLIAM ETS, ELIZABETH RUTH NIXON DEFENJIEN PROPERTIES, LLC			
AND 236976	0.236976 0.236976 0.236976 0.195310 0.195310		- Topar	den 1		6. (S. 197				1. 1. Seb		1244日日本市民で活中289	es es insta	0.280417 VORU 0.40108 VSU 0.280418 ROSU 0.280418 ROSE 0.23682 SPAC 0.280418 - 4	in en se	ALC: NO.		State of the second sec
ROENTAGE		engela a res terior e a su terior e a su te										The contract of the second sec	CHARTES GAND	Annual Enzaerati Junister Sula regularati No. Serre Migera Serre Miger				
													dina di Angle					
AND PERCENTAGE	YATES DRILING COMPANY YATES PETROLEUM CORPORATION											GADU PE INVLUMU UNVUVAITAN BELLO, EINNE BROWN BROTHERS HARRIMAN TRUST BRUNN, FRANCES B. ELSIE G. HOLDEN, TESTAMENTARY GENDRON, J. W.	GOODNOW, DAVID HODGE, JOSEPH R	DI HODGE, SANFORD J. III DI HOLLYHOOK, LTD DI KALINASAKI, DR. ISANC A DI KELLER, BETSY H. BLODEWICK, JAURA PATRICIA LODEWICK, JAURA PATRICIA	MTCU MUUS INESS INC. BOLVER, WILLM B. TRUST SACRAMENTO PARTNERS LIMITED SCHUMAN, ADOLPH P. ESPIRAL, NO. ESPIRAL, NO. ESPIRAL, NO.	UNIT PE IRCLEUM COMPANY VIAN VRANKEN, FREDERICK, JR VATES PETIROLEUM CORPORATION VATES PETROLEUM CORPORATION		
APANY	CORPORATION										DOBATION	ARRIMAN TRUST STAMENTARY			UST ERS LIMITED OURCES, LTD	RICK, JR. PÄNY ORPORATION		
1.093750	1.093750 54.883079				- 	<u> </u>				<u>-</u>	4 009750 ODEDATINO	1.0537301/0PEKA11NG 0.037164 AGREEMENT 0.008291 BINGER AKU 0.037164 SECTION 29: 0.018582 403-1553-E 0.055745	4.399054 0.037164 0.001549	2,083334 2,083334 0,037164 0,018582 2,083333 2,083333	1.053/50 0.037183 6.250000 0.037183 6.250000 6.250000 0.185181	18.332942 0.037163 1.093750 54.682465	. <u></u>	
												- 1 #1 1 №/4 1-12-1993						

10.000000 HARVEY E. VATES
166667 UNLEASED MINERALS
5,000000 UNLEASED MINERALS
NM-403-1724-A FEE - HBP
SON. III TRUST
5.00000 PA INCA JORNOVI COULEN
7.500000 NEW MEXICO OSAGE COOP / COOLUNA AND PETROLEUM CORPORATION
WILLIAM H. NIXON ESTATE NM-403-1553-1 FEE - H8P
NM-403-1553-D FEE - HBP
NAA-403-1553-A FEE - HBP
INA-402 EIN CORPORATION
0.83334 LENA W. HILDT VATES PETROLEUM CORPORATION REALING AND CORPORATION
FIELD COMPANY
VESTATE
MARSHALL & WINSTON, INC. NM-403-1553-D FEE - HBP
KERR-MCGEE CORPORATION NM-403-1553-C FEE - HBP
NK-403-1553 FEE - HBP
C. R. NIXON JR. ABO PETROLEUM CORPORATION
MEXICO OSAGE COOP
ESTATE OF LILLE M. VATES YATES JOHN A. VATES JOHN A.

52	\$	ş	500	\$6 2	500	Se	502	
81.37 T	40,00 모 편 외 편	120.00 문 동	41.35 당원 51	121.33 TC	40 80 SE 70	40.88 유민 유민	80.00 RA SE	ACRES OF
TOWNSHIP 19 SOUTH, RANGE 25 EAST, NMPM SECTION 30: LOT 3 (NW/ASW/4), NE/ASW/4	TOWNSHIP 19 SOUTH, PANGE 25 EAST, NAPM SECTION 30: SW/4SE/4	TOWNSHIP 18 SOUTH, RANCE 25 EAST, NAPM SECTION 37: NZSE4, SE4SE4	TOWNSHIP 18 SOUTH, RANCE 25 EAST, NMPM SECTION 30: LOT 2 (SW/ANW/4)	TOWNSHIP 18 SOUTH, RANCE 25 EAST, NMPM SECTION 30: LOT NMPM EZNW/4	TOWNSHIP 19 SOUTH, RANGE 25 EAST, NAPPM SECTION 30: SW/ANE/4	TOWNSHIP 18 SOUTH, RANGE 25 EAST, NAPM SECTION 30: NW/ANE/4	TOWNSHIP 19 SOUTH, RANGE 25 EAST, NMPM SECTION 29: SZSW/4	OF LANDS
B1.370000	40,000000	120.00000	41,350000	121.330000	40.000000	40.000000	80.000000	ACRES
<mark>15. P. Johasony</mark> , III, etal N B-403-72 Fee - HBP	FEDUERAL - 4887P	1944-905(9)75, WEITTY A. ASP'DEN FIDUERAL, - 1930 FEDUERAL, - 1939	NAL-405-9175, METTY A. ASPDEN NUL-401-190 FEDLERAL - Harr	New 0559175, WETTY A. ASPOEN New 01-190 FEDIERAL - HEMP	NGL-40:597政, 2017TY A. ASPDEN NGL-401-199 FEDIERAL - 昭朝2	NAL-0659175, AMETTY A. ASPDEN NAL-001-199 FEDERAL-AMEP	ND-4055917K、照日TTY A. ASPDEN ND-401-193 FEDERAL - 和野P	SGERAL NUMBER AND EXPERIATION
CATHIE CONE MCCOWN AUVENSHINE CHILDRENS KATHLEEN CONE TRUST DOUGLAS L. CONE	NEARBURG EXPLORATION COMPANY	YATES PETROLEUM CORPORATION	VATES PETROLEUM CORPORATION	YATES PETROLEUM CORPORATION	YATES PETROLEUM CORPORATION	VATES PETROLEUM CORPORATION	VATES PETROLEUM CORPORATION	LESSEE OF RECORD AND PERCENTAGE
2.142224 1.142225 1.142224 1.142224	100,000000	100.000000	100.000000	100.000000	100.000000	100.000000	100.000000	
4 JOHNSON, S. P. III & EARBARA J. 5 PJC LIMITED PARTNERSHIP 4 4 4		MINERALS MANAGEMENT	IMINERALS MANAGEMENT SERVICE	MINERALS	MINERALS	MINERALS	MINERALS MANAGEMENT SERVICE	AND PERCENTAGE
9.375000	12.500000	12:500000	12.500000	12.500000	12.500000	12.500000	12.500000	
			And Andrewski an			A state to compare the state of		
GACADE AVAENASHINE CHILDREN'S BADASI COME, KATHLEEN TRUST, DEC'D (1800) BADASI COME, KATHLEEN TRUST, DEC'D (16GC) BADASI COME, KENNETH G.	COME INSTITUENT RUST, DECD (ROC) COME, INSTITUENT RUST, DECD (ROC) COME, RANNETH G. COME, RENNETH G. COME, RENNETH G. COME, TOM R. COME, TOM R. COME, COME DETROLEUM CO. HAISONAMORRIDE PETROLEUM CO. MACOMIC, CATHLE COME NEARBURG EXPLORATION COMPANY SERIAL, INC. YATES PETROLEUM CORPORATION	COME, INSTINE CHILDRENS COME, INATHLEIN TRUST, DECD (KGC) SAT COME, INATHLEIN TRUST, DECD (KGC) COME, RUNNY LEE COME, RUNNY LEE COME, TOM R DIG HAKONACCRIDE PETROLEUM CO. NG MICCOM, CATHLE COME NECOME, COPILORATION COMPANY NEARBURG EXPLORATION COMPANY NEARBURG EXPLORATION COMPANY NATES PETROLEUM CORPORATION	COME, KATHLEEN TRUST, DECO (800) COME, KATHLEEN TRUST, DECO (800) SALANDALEEN TRUST, DECO (800) SALANDALEN TRUST, DECO (800) SALANDALENTO LEE COME, TOM R. COME, TOM R. SALANDALENTO PARTNERS UMITED SPIRAL, INC.	COME, KATHLEEN TRUST, DECTO (800) SAG COME, KATHLEEN TRUST, DECTO (800) SAG COME, KENNETHG. COME, TOM R. COME, COME, COMPORATION VATES PETROLEUM CORPORATION	COME, KATHLEN TRUST, DECD (800) DOME, KATHLEN TRUST, DECD (800) DOME, KATHLEN TRUST, DECD (800) DOME, KENNETH G. COME, TOM R. DOME, TOM	DAVENSINE CHLDRENS COME, KATHLEN TRUST, DEC'D (BOO) COME, KATHLEN TRUST, DEC'D (KGC) COME, RANDY LEE KANSON KUCKRIDE PETROLEUM CO. DEN ANGRAMENTO PARTNERS LIMITED SIRKAL, INC. SIRKAL, INC. MATES FETROLEUM CORPORATION	YATES PETROLEUN CORPORATION NEARBURG EXPLORED COMPANY YATES PETROLEUM CORPORATION	NEARBURG EXPLORATION COMPANY SACCAMENTO PARTNERS LIMITED SACCAMENTO PARTNERS LIMITED VOIGT. WILLIA EVELYN YATES DRILLING COMPANY
0.599601 OPERATING 0.399734 AGREEMENT 0.599601 DAGGER ZW #1 0.599601 SECTION 30: SW/4		0.312742 (OPEEATING 0.20405) ACREEMENT 0.312742 CONOCO INC. 0.312740 SECTION 30: SE/4 0.104247 (401-180,F 0.312740 0.332740 0.332740 0.332140 0.332110 0.334110 0.334110 0.334110 0.334110		1.104964 0.736643 1.104964 0.386820 0.386820 1.104870 1.381210 1.381210 1.381210 1.381230 1.382430 1.392430 1.392430	1.104494 0.178944 1.104894 1.1048960 0.386321 1.104870 1.1381210 1.1381210 1.138240 1.138240 1.138240 1.138240	1:59056 0.770705 1:159058 0.385553 1:445020 1:445020 1:445020 1:445020 1:445020 1:445020 1:445020 1:445020	48.229167 25.000000 [OFERATING 75.000000 AGREEMENT 5.000000 AGREEMENT SECTION 28: SWI4 402-104-E	25.000000 3.125000 3.125000 12.50000 0.537500

# ACRES OF LANDS	ACRES SERVAL MAANBER AND Exprix Tide Date	LESSEE OF RECORD AND PERCENTAGE CLIFFORD COME CLIFFORD COME FAMILY TRUST TOM R COME KENNETH G. COME KENNETH G. COME KATHLEN COME TRUST D C TRUST, MARLYN J. COME MARATHOW OIL COMPANY SACRAMENTO PARTNERS LIMITED	
53 61.39 TOWNSHIP 18 SOUTH, RANGE SE AST, NMPM SECTION 30: LOT 4 (SWIASWIA), SELASWIA	ž	CATHLE CORE MCCOMM CATHLE CORE MCCOMM ALT/ENSINE CHLDRENS IATHLEEN COME TRUST DOUGLAS L COME CLIFFORD COME CLIFFORD COME ICLIFFORD COME ICLIF	
	40, 685000 MINERALS NM-404-4 B, COMERT, RUTH K.	VATES PETROLEUM CORPORATION OTTIES SERVICE OIL & GAS CORPORATIO	
	18.31/200 MINEKALS 9.158375 MINERALS NAM-404-4.B. COMERT, RUTH K.	MARATHON OIL COMPANY	

EXHIBIT C

SCHEDULE SHOWING UNIT PARTICIPATION OF EACH WORKING INTEREST OWNER PAGE 1 OF 2

OWNER NAME	UNIT PARTICIPATION
ABO PETROLEUM CORPORATION	1.535016
BP AMERICA PRODUCTION COMPANY	0.060826
MCCOWN, CATHIE CONE	0.083703
AUVENSHINE CHILDREN'S	0.100862
CONE, KATHLEEN TRUST, DEC'D (BOO)	0.067243
BELLO, ERNIE	0.005115
BLANTON, KIMBERLY STEWART	0.014039
BROWN BROTHERS HARRIMAN TRUST	0.004346
BUNN, FRANCES B.	0.005115
BUNN, ROBERT B.	0.002608
COLL, CLARKE C.	0.090069
COLL, ERIC J.	0.090069
COLL, CHARLES H.	0.200151
COLL, CHRISTOPHER DALE	0.014039
COLL, KENNETH JAMES	0.014039
COLL, MICHAEL T.	0.014039
COLL, RICHARD KEITH	0.014039
COLL, SALLY RODGERS	0.080057
COLL, JON F.	0.115922
COLL, JON F. II	0.028329
COLL, MAX W. II	0.120090
COLL, MAX W. III	0.002864
CONE, RANDY LEE	0.033621
CONE, TOM R.	0.076537
CONE, KENNETH G.	0.095039
CONE, KATHLEEN TRUST, DEC'D (KGC)	0.100862
COLUMBIA RIVER RESOURCES, INC.	0.074243
DETEMPLE, MELANIE COLL	0.002864
DEVON ENERGY PRODUCTION CO., LP	0.026739
E. G. L. RESOURCES, INC.	0.117871
EXPLORERS PETROLEUM CORP.	0.067241
F & J ENERGY PARTNERS, LTD.	0.080543
FIRST ROSWELL COMPANY	0.055737
OLIVER, WILLIAM B. TRUST	0.005077
GFB ACQUISITION - 1, LP	0.114987
GENDRON, J. W.	0.003210
GOODNOW, DAVID	0.002159
HANSON-MCBRIDE PETROLEUM CO.	0.104975
HODGE, JOSEPH R.	0.000269
HODGE, SANFORD J. III	0.000576
ELSIE G. HOLDEN, TESTAMENTARY	0.001319
HOLLYHOCK, LTD	0.325241
JALAPENO CORPORATION	0.101898
JOHNSON, S. P. III & BARBARA J.	0.067337
KAWASAKI, DR. ISAAC A.	0.002106
KELLER, BETSY H.	0.001319
LANGDALE CORPORATION	0.040393
LODEWICK, JOHN W.	0.325242

EXHIBIT C

SCHEDULE SHOWING UNIT PARTICIPATION OF EACH WORKING INTEREST OWNER PAGE 2 OF 2

OWNER NAME	UNIT PARTICIPATION
LODEWICK, LAURA PATRICIA	0.325242
MARKS OIL INC.	0.075691
MARSHALL & WINSTON, INC.	0.074708
MEWBOURNE, CURTIS W.	0.161573
MOORE, CHARLES CLINE	0.004128
MOORE, MICHAEL HARRISON	0.012154
MOORE, RICHARD L.	0.012154
MOORE, STEPHEN SCOTT ESTATE	0.012154
MYCO INDUSTRIES, INC.	1.625054
NEARBURG EXPLORATION COMPANY	9.436103
OZARK EXPLORATION, INC.	0.525327
OZARK (GAS) / ALTURA (OIL)	0.530185
PJC LIMITED PARTNERSHIP	0.067337
PANHANDLE ROYALTY COMPANY	0.434066
PITCH ENERGY CORPORATION	0.127640
REYNOLDS, FRED N.	0.080543
RUTHEA, INC.	0.040393
SACRAMENTO PARTNERS LIMITED	2.229919
SCHUMAN, ADOLPH P.	0.002138
SHARBRO OIL LIMITED COMPANY	0.414960
SOUTHWEST ROYALTIES, INC.	1.690908
SPACE BUILDING CORPORATION	. 0.005803
SPIRAL, INC.	1.086602
TOM BROWN, INC.	0.790735
TRANSREPUBLIC RESOURCES, LTD	0.004842
UNIT PETROLEUM COMPANY	2.432449
VINTAGE PETROLEUM, INC.	0.736598
VOIGT, WILMA EVELYN	0.334424
VAN VRANKEN, FREDERICK, JR.	0.004574
YATES ENERGY CORPORATION	0.213674
TRUST Q U/W/O PEGGY A. YATES	0.298393
HARVEY E. YATES COMPANY	0.507310
ESTATE OF LILLIE M. YATES	0.414960
YATES DRILLING COMPANY	2.131806
YATES, JOHN A.	0.298400
YATES PETROLEUM CORPORATION	68.367068
TOTAL	100.000000

FEBRUARY 2004

EXHIBIT D

SCHEDULE OF REMAINING PRIMARY RESERVES ALLOCABLE TO EACH WORKING INTEREST OWNER PAGE 1 OF 2

OWNER NAME	BOE RESERVES, STBOE
ABO PETROLEUM CORPORATION	10127.0
BP AMERICA PRODUCTION COMPANY	53.2
MCCOWN, CATHIE CONE	342.6
AUVENSHINE CHILDREN'S	342.7
CONE, KATHLEEN TRUST, DEC'D (BOO)	228.3
BELLO, ERNIE	21.1
BLANTON, KIMBERLY STEWART	200.8
BROWN BROTHERS HARRIMAN TRUST	17.1
BUNN, FRANCES B.	21.1
BUNN, ROBERT B.	7.7
COLL, CLARKE C.	770.9
COLL, ERIC J.	770.9
COLL, CHARLES H.	1713.3
COLL, CHRISTOPHER DALE	200.8
COLL, KENNETH JAMES	200.8
COLL, MICHAEL T.	200.8
COLL, RICHARD KEITH	200.8
COLL, SALLY RODGERS	685.3
COLL, JON F.	508.3
COLL, JON F. II	323.2
COLL, MAX W. II	1028.2
COLL, MAX W. III	24.4
CONE, RANDY LEE	114.3
CONE, TOM R.	301.9
CONE, KENNETH G.	342.6
CONE, KATHLEEN TRUST, DEC'D (KGC)	342.7
COLUMBIA RIVER RESOURCES, INC.	270.0
DETEMPLE, MELANIE COLL	24.4
DEVON ENERGY PRODUCTION CO., LP	169.2
E. G. L. RESOURCES, INC.	420.1
EXPLORERS PETROLEUM CORP.	233.3
F & J ENERGY PARTNERS, LTD.	1006.1
FIRST ROSWELL COMPANY	321.7
OLIVER, WILLIAM B. TRUST	21.1
GFB ACQUISITION - 1, LP	618.4
GENDRON, J. W.	8.4
GOODNOW, DAVID	5.5
HANSON-MCBRIDE PETROLEUM CO.	294.5
HODGE, JOSEPH R.	0.3
HODGE, SANFORD J. III	1.7
ELSIE G. HOLDEN, TESTAMENTARY	4.4
HOLLYHOCK, LTD	2666.2
JALAPENO CORPORATION	336.9
JOHNSON, S. P. III & BARBARA J.	113.2
KAWASAKI, DR. ISAAC A.	5.5
KELLER, BETSY H.	4.4
LANGDALE CORPORATION	 340.8
LODEWICK, JOHN W.	2666.2
LODEWICK, LAURA PATRICIA	2666.2
	2000.2

EXHIBIT D

SCHEDULE OF REMAINING PRIMARY RESERVES ALLOCABLE TO EACH WORKING INTEREST OWNER PAGE 2 OF 2

OWNER NAME	BOE RESERVES, STBOE
MARKS OIL INC.	422.2
MARSHALL & WINSTON, INC.	280.2
MEWBOURNE, CURTIS W.	1363.4
MOORE, CHARLES CLINE	7.4
MOORE, MICHAEL HARRISON	40.0
MOORE, RICHARD L.	40.0
MOORE, STEPHEN SCOTT ESTATE	40.0
MYCO INDUSTRIES, INC.	10566.5
NEARBURG EXPLORATION COMPANY	74426.6
OZARK EXPLORATION, INC.	1971.8
OZARK (GAS) / ALTURA (OIL)	54.7
PJC LIMITED PARTNERSHIP	113.2
PANHANDLE ROYALTY COMPANY	1359.7
PITCH ENERGY CORPORATION	951.7
REYNOLDS, FRED N.	1006.1
RUTHEA, INC.	340.8
SACRAMENTO PARTNERS LIMITED	12351.1
SCHUMAN, ADOLPH P.	5.5
SHARBRO OIL LIMITED COMPANY	2181.4
SOUTHWEST ROYALTIES, INC.	19994.2
SPACE BUILDING CORPORATION	12.4
SPIRAL, INC.	8438.3
TOM BROWN, INC.	13480.2
TRANSREPUBLIC RESOURCES, LTD	26.1
UNIT PETROLEUM COMPANY	10931.5
VINTAGE PETROLEUM, INC.	6816.6
VOIGT, WILMA EVELYN	1930.7
VAN VRANKEN, FREDERICK, JR.	21.1
YATES ENERGY CORPORATION	706.5
TRUST Q U/W/O PEGGY A. YATES	1682.5
	1654.5
ESTATE OF LILLIE M. YATES	2181.4
YATES DRILLING COMPANY	13492.0
YATES, JOHN A.	1682.5
YATES PETROLEUM CORPORATION	459540.9

TOTAL

681403.0

EXHIBIT E

SCHEDULE OF VALUES OF REMAINING PRIMARY RESERVES ALLOCABLE TO EACH WORKING INTEREST OWNER FOR WITHDRAWAL FROM UNIT PURSUANT TO PARAGRAPH 17.1 PAGE 1 OF 2

	VALUE OF RESERVES, DOLLARS
ABO PETROLEUM CORPORATION	9,277
BP AMERICA PRODUCTION COMPANY	838
	832
AUVENSHINE CHILDREN'S	997
CONE, KATHLEEN TRUST, DEC'D (BOO)	665
BELLO, ERNIE	57
BLANTON, KIMBERLY STEWART	307
BROWN BROTHERS HARRIMAN TRUST	51
BUNN, FRANCES B.	57
BUNN, ROBERT B.	23
COLL, CLARKE C.	1,973
COLL, ERIC J.	1,973
COLL, CHARLES H.	4,383
COLL, CHRISTOPHER DALE	307
COLL, KENNETH JAMES	307
COLL, MICHAEL T.	307
COLL, RICHARD KEITH	307
COLL, SALLY RODGERS	1,753
COLL, JON F.	2,539
COLL, JON F. İI	620
COLL, MAX W. II	2,630
COLL, MAX W. III	63
CONE, RANDY LEE	332
CONE, TOM R.	750
CONE, KENNETH G.	941
CONE, KATHLEEN TRUST, DEC'D (KGC)	997
COLUMBIA RIVER RESOURCES, INC.	416
DETEMPLE, MELANIE COLL	63
DEVON ENERGY PRODUCTION CO., LP	257
E. G. L. RESOURCES, INC.	1,627
EXPLORERS PETROLEUM CORP.	695
F & J ENERGY PARTNERS, LTD.	1,111
FIRST ROSWELL COMPANY	535
OLIVER, WILLIAM B. TRUST	57
GFB ACQUISITION - 1, LP	999
GENDRON, J. W.	34
GOODNOW, DAVID	23
HANSON-MCBRIDE PETROLEUM CO.	1,044
HODGE, JOSEPH R.	3
HODGE, SANFORD J. III	3
ELSIE G. HOLDEN, TESTAMENTARY	15
HOLLYHOCK, LTD	6,784
JALAPENO CORPORATION	1,045
JOHNSON, S. P. III & BARBARA J.	1,475
KAWASAKI, DR. ISAAC A.	24
KELLER, BETSY H.	15
LANGDALE CORPORATION	557
	501

EXHIBIT E

SCHEDULE OF VALUES OF REMAINING PRIMARY RESERVES ALLOCABLE TO EACH WORKING INTEREST OWNER FOR WITHDRAWAL FROM UNIT PURSUANT TO PARAGRAPH 17.1 PAGE 2 OF 2

OWNER NAME LODEWICK, JOHN W.	VALUE OF RESERVES, DOLLARS
LODEWICK, LAURA PATRICIA	6,784
MARKS OIL INC.	6,784
MARKS OIL INC. MARSHALL & WINSTON, INC.	1,658
·	1,636
MEWBOURNE, CURTIS W.	2,230
MOORE, CHARLES CLINE	46
MOORE, MICHAEL HARRISON	266
MOORE, RICHARD L.	266
MOORE, STEPHEN SCOTT ESTATE	266
MYCO INDUSTRIES, INC.	9,644
NEARBURG EXPLORATION COMPANY	24,675
OZARK EXPLORATION, INC.	5,407
OZARK (GAS) / ALTURA (OIL)	8,460
PJC LIMITED PARTNERSHIP	1,475
PANHANDLE ROYALTY COMPANY	5,990
PITCH ENERGY CORPORATION	1,762
REYNOLDS, FRED N.	1,111
RUTHEA, INC.	557
SACRAMENTO PARTNERS LIMITED	40,820
SCHUMAN, ADOLPH P.	23
SHARBRO OIL LIMITED COMPANY	. 3,886
SOUTHWEST ROYALTIES, INC.	12,980
SPACE BUILDING CORPORATION	71
SPIRAL, INC.	13,620
TOM BROWN, INC.	6,131
TRANSREPUBLIC RESOURCES, LTD	42
UNIT PETROLEUM COMPANY	26,615
VINTAGE PETROLEUM, INC.	10,165
VOIGT, WILMA EVELYN	4,615
VAN VRANKEN, FREDERICK, JR.	51
YATES ENERGY CORPORATION	2,192
TRUST Q U/W/O PEGGY A. YATES	3,485
HARVEY E. YATES COMPANY	5,193
ESTATE OF LILLIE M. YATES	3,887
YATES DRILLING COMPANY	16,197
YATES, JOHN A.	3,484
YATES PETROLEUM CORPORATION	599,500

TOTAL

882,042

KREADER 601, TULSA 74101

COPAS - 1974

Recommended by the Council of Petroleum Accountants.Societies of North America

EXHIBIT "F" Accounting Procedure

ACCOUNTING PROCEDURE JOINT OPERATIONS

I. GENERAL PROVISIONS

1. Definitions

"Joint Property" shall mean the real and personal property subject to the agreement to which this Accounting Procedure is attached.

"Joint Operations" shall mean all operations necessary or proper for the development, operation, protection and maintenance of the Joint Property.

"Joint Account" shall mean the account showing the charges paid and credits received in the conduct of the Joint Operations and which are to be shared by the Parties.

"Operator" shall mean the party designated to conduct the Joint Operations.

"Non-Operators" shall mean the parties to this agreement other than the Operator.

"Parties" shall mean Operator and Non-Operators.

"First Level Supervisors" shall mean those employees whose primary function in Joint Operations is the direct supervision of other employees and/or contract labor directly employed on the Joint Property in a field operating capacity.

"Technical Employees" shall mean those employees having special and specific engineering, geological or other professional skills, and whose primary function in Joint Operations is the handling of specific operating conditions and problems for the benefit of the Joint Property.

"Personal Expenses" shall mean travel and other reasonable reimbursable expenses of Operator's employees.

"Material" shall mean personal property, equipment or supplies acquired or held for use on the Joint Property.

"Controllable Material" shall mean Material which at the time is so classified in the Material Classification Manual as most recently recommended by the Council of Petroleum Accountants Societies of North America.

2. Statement and Billings

Operator shall bill Non-Operators on or before the last day of each month for their proportionate share of the Joint Account for the preceding month. Such bills will be accompanied by statements which identify the authority for expenditure, lease or facility, and all charges and credits, summarized by appropriate classifications of investment and expense except that items of Controllable Material and unusual charges and credits shall be separately identified and fully described in detail.

3. Advances and Payments by Non-Operators

Unless otherwise provided for in the agreement, the Operator may require the Non-Operators to advance their share of estimated cash outlay for the succeeding month's operation. Operator shall adjust each monthly billing to reflect advances received from the Non-Operators.

Each Non-Operator shall pay its proportion of all bills within fifteen (15) days after receipt. If payment is not made within such time, the unpaid balance shall bear interest monthly at the rate of twelve percent (12%) per annum or the maximum contract rate permitted by the applicable usury laws in the state in which the Joint Property is located, whichever is the lesser, plus attorney's fees, court costs, and other costs in connection with the collection of unpaid amounts.

4. Adjustments

Payment of any such bills shall not prejudice the right of any Non-Operator to protest or question the correctness thereof; provided, however, all bills and statements rendered to Non-Operators by Operator during any calendar year shall conclusively be presumed to be true and correct after twenty-four (24) months following the end of any such calendar year, unless within the said twenty-four (24) month period a Non-Operator takes written exception thereto and makes claim on Operator for adjustment. No adjustment favorable to Operator shall be made unless it is made within the same prescribed period. The provisions of this paragraph shall not prevent adjustments resulting from a physical inventory of Controllable Material as provided for in Section V.

5. Audits

A. Non-Operator, upon notice in writing to Operator and all other Non-Operators, shall have the right to audit Operator's accounts and records relating to the Joint Account for any calendar year within the twenty-four (24) month period following the end of such calendar year; provided, however, the making of an audit shall not extend the time for the taking of written exception to and the adjustments of accounts as provided for in Paragraph 4 of this Section I. Where there are two or more Non-Operators, the Non-Operators shall make every reasonable effort to conduct joint or simultaneous audits in a manner which will result in a minimum of inconvenience to the Operator. Operators shall bear no portion of the Non-Operators' audit cost incurred under this paragraph unless agreed to by the Operator.

6. Approval by Non-Operators

Where an approval or other agreement of the Parties or Non-Operators is expressly required under other sections of this Accounting Procedure and if the agreement to which this Accounting Procedure is attached contains no contrary provisions in regard thereto, Operator shall notify all Non-Operators of the **Operator's** proposal, and the agreement or approval of a majority in interest of the Non-Operators shall be controlling on all Non-Operators.

IL DIRECT CHARGES

Operator shall charge the Joint Account with the following items:

1. Rentals and Royalties

Lease rentals and royalties paid by Operator for the Joint Operations.

2. Labor

- A. (1) Salaries and wages of Operator's field employees directly employed on the Joint Property in the conduct of Joint Operations.
 - (2) Salaries of First Level Supervisors in the field.
 - (3) Salaries and wages of Technical Employees directly employed on the Joint Property if such charges are excluded from the Overhead rates.
- B. Operator's cost of holiday, vacation, sickness and disability benefits and other customary allowances paid to employees whose salaries and wages are chargeable to the Joint Account under Paragraph 2A of this Section II. Such costs under this Paragraph 2B may be charged on a "when and as paid basis" or by "percentage assessment" on the amount of salaries and wages chargeable to the Joint Account under Paragraph 2A of this Section II. If percentage assessment is used, the rate shall be based on the Operator's cost experience.
- C. Expenditures or contributions made pursuant to assessments imposed by governmental authority which are applicable to Operator's costs chargeable to the Joint Account under Paragraphs 2A and 2B of this Section II.
- D. Personal Expenses of those employees whose salaries and wages are chargeable to the Joint Account under Paragraph 2A of this Section II.

3. Employee Benefits

Operator's current costs of established plans for employees' group life insurance, hospitalization, pension, retirement, stock purchase, thrift, bonus, and other benefit plans of a like nature, applicable to Operator's labor cost chargeable to the Joint Account under Paragraphs 2A and 2B of this Section II shall be Operator's actual cost not to exceed twenty per cent (20%).

4. Material

Material purchased or furnished by Operator for use on the Joint Property as provided under Section IV. Only such Material shall be purchased for or transferred to the Joint Property as may be required for immediate use and is reasonably practical and consistent with efficient and economical operations. The accumulation of surplus stocks shall be avoided.

5. Transportation

Transportation of employees and Material necessary for the Joint Operations but subject to the following limitations:

- A. If Material is moved to the Joint Property from the Operator's warehouse or other properties, no charge shall be made to the Joint Account for a distance greater than the distance from the nearest reliable supply store,
- recognized barge terminal, or railway receiving point where like material is normally available, unless agreed to by the Parties.
- B. If surplus Material is moved to Operator's warehouse or other storage point, no charge shall be made to the Joint Account for a distance greater than the distance to the nearest reliable supply store, recognized barge terminal, or railway receiving point unless agreed to by the Parties. No charge shall be made to the Joint Account for moving Material to other properties belonging to Operator, unless agreed to by the Parties.
- C. In the application of Subparagraphs A and B above, there shall be no equalization of actual gross trucking cost of \$200 or less excluding accessorial charges.

6. Services

The cost of contract services, equipment and utilities provided by outside sources, except services excluded by Paragraph 9 of Section II and Paragraph 1. ii of Section III. The cost of professional consultant services and contract services of technical personnel directly engaged on the Joint Property if such charges are excluded from the Overhead rates. The cost of professional consultant services or contract services of technical personnel not directly engaged on the Joint Property shall not be charged to the Joint Account unless previously agreed to by the Parties.

7. Equipment and Facilities Furnished by Operator

- A. Operator shall charge the Joint Account for use of Operator owned equipment and facilities at rates commensurate with costs of ownership and operation. Such rates shall include costs of maintenance, repairs, other operating expense, insurance, taxes, depreciation, and interest on investment not to exceed eight per cent (8%) per annum. Such rates shall not exceed average commercial rates currently prevailing in the immediate area of the Joint Property.
- B. In lieu of charges in Paragraph 7A above, Operator may elect to use average commercial rates prevailing in the immediate area of the Joint Property less 20%. For automotive equipment, Operator may elect to use rates published by the Petroleum Motor Transport Association.

8. Damages and Losses to Joint Property

All costs or expenses necessary for the repair or replacement of Joint Property made necessary because of damages or losses incurred by fire, flood, storm, theft, accident, or other cause, except those resulting from Operator's gross negligence or willful misconduct. Operator shall furnish Non-Operator written notice of damages or losses incurred as soon as practicable after a report thereof has been received by Operator.

9. Legal Expense

- A. Expense of handling, investigating and settling litigation or claims, discharging of liens, payment of judgments and amounts paid for settlement of claims incurred in or resulting from operations under the agreement or necessary to protect or recover the Joint Property, except that no charge for services of Operator's legal staff or fees or expense of outside attorneys shall be made unless previously agreed to by the Parties. All other legal expense is considered to be covered by the overhead provisions of Section III unless otherwise agreed to by the Parties, except as provided in Section I, Paragraph 3.
- B. Expenses incurred by Operator in representing the Joint Property at hearings or proceedings before state or federal regulatory or administrative agencies. ____2___

10. Taxes

All taxes of every kind and nature assessed or levied upon or in connection with the Joint Property, the operation thereof, or the production therefrom, and which taxes have been paid by the Operator for the benefit of the Parties.

11. Insurance

Net premiums paid for insurance required to be carried for the Joint Operations for the protection of the Parties. In the event Joint Operations are conducted in a state in which Operator may act as self-insurer for Workmen's Compensation and/or Employers Liability under the respective state's laws, Operator may, at its election, include the risk under its self-insurance program and in that event, Operator shall include a charge at Operator's cost not to exceed manual rates.

12. Other Expenditures

Any other expenditure not covered or dealt with in the foregoing provisions of this Section II, or in Section III, and which is incurred by the Operator in the necessary and proper conduct of the Joint Operations.

III. OVERHEAD

1. Overhead - Drilling and Producing Operations

- i. As compensation for administrative, supervision, office services and warehousing costs, Operator shall charge drilling and producing operations on either:
 - (XX) Fixed Rate Basis, Paragraph 1A, or
 - () Percentage Basis, Paragraph 1B.

Unless otherwise agreed to by the Parties, such charge shall be in lieu of costs and expenses of all offices and salaries or wages plus applicable burdens and expenses of all personnel, except those directly chargeable under Paragraph 2A, Section II. The cost and expense of services from outside sources in connection with matters of taxation, traffic, accounting or matters before or involving governmental agencies shall be considered as included in the Overhead rates provided for in the above selected Paragraph of this Section III unless such cost and expense are agreed to by the Parties as a direct charge to the Joint Account.

ii. The salaries, wages and Personal Expenses of Technical Employees and/or the cost of professional consultant services and contract services of technical personnel directly employed on the Joint Property shall () shall not (XX) be covered by the Overhead rates.

A. Overhead - Fixed Rate Basis

- (1) Operator shall charge the Joint Account at the following rates per well per month:
 - Drilling Well Rate \$ 5400.00 Producing Well Rate \$ 540.00
- (2) Application of Overhead Fixed Rate Basis shall be as follows:
 - (a) Drilling Well Rate
 - [1] Charges for onshore drilling wells shall begin on the date the well is spudded and terminate on the date the drilling or completion rig is released, whichever is later, except that no charge shall be made during suspension of drilling operations for fifteen (15) or more consecutive days.
 - [2] Charges for offshore drilling wells shall begin on the date when drilling or completion equipment arrives on location and terminate on the date the drilling or completion equipment moves off location or rig is released, whichever occurs first, except that no charge shall be made during suspension of drilling operations for fifteen (15) or more consecutive days
 - [3] Charges for wells undergoing any type of workover or recompletion for a period of five (5) consecutive days or more shall be made at the drilling well rate. Such charges shall be applied for the period from date workover operations, with rig, commence through date of rig release, except that no charge shall be made during suspension of operations for fifteen (15) or more consecutive days.
 - (b) Producing Well Rates
 - [1] An active well either produced or injected into for any portion of the month shall be considered as a one-well charge for the entire month.
 - [2] Each active completion in a multi-completed well in which production is not commingled down hole shall be considered as a one-well charge providing each completion is considered a separate well by the governing regulatory authority.
 - [3] An inactive gas well shut in because of overproduction or failure of purchaser to take the production shall be considered as a one-well charge providing the gas well is directly connected to a permanent sales outlet.
 - [4] A one-well charge may be made for the month in which plugging and abandonment operations are completed on any well.
 - [5] All other inactive wells (including but not limited to inactive wells covered by unit allowable, lease allowable, transferred allowable, etc.) shall not qualify for an overhead charge.
- (3) The well rates shall be adjusted as of the first day of April each year following the effective date of the agreement to which this Accounting Procedure is attached. The adjustment shall be computed by multiplying the rate commently in use by the percentage increase or decrease in the average weekly earnings of Crude Petroleum and Gas Production Workers for the last calendar year compared to the calendar year preceding as shown by the index of average weekly earnings of Crude Petroleum and Gas Fields Production Workers as published by the United States Department of Labor, Bureau of Labor Statistics, or the equivalent Canadian index as published by Statistics Canada, as applicable. The adjusted rates shall be the rates currently in use, plus or minus the computed adjustment.

B. Overhead - Percentage Basis

(1) Operator shall charge the Joint Account at the following rates:

(a) Development

Percent (%) of the cost of Development of the Joint Property exclusive of costs provided under Paragraph 9 of Section II and all salvage credits.

(b) Operating

Percent (%) of the cost of Operating the Joint Property exclusive of costs provided under Paragraphs 1 and 9 of Section II, all salvage credits, the value of injected substances purchased for secondary recovery and all taxes and assessments which are levied, assessed and paid upon the mineral interest in and to the Joint Property.

(2) Application of Overhead - Percentage Basis shall be as follows:

For the purpose of determining charges on a percentage basis under Paragraph 1B of this Section III, development shall include all costs in connection with drilling, redrilling, deepening or any remedial operations on any or all wells involving the use of drilling crew and equipment; also, preliminary expenditures necessary in preparation for drilling and expenditures incurred in abandoning when the well is not completed as a producer, and original cost of construction or installation of fixed assets, the expansion of fixed assets and any other project clearly discernible as a fixed asset, except Major Construction as def.ned in Paragraph 2 of this Section III. All other costs shall be considered as Operating.

2. Overhead - Major Construction

To compensate Operator for overhead costs incurred in the construction and installation of fixed assets, the expansion of fixed assets, and any other project clearly discernible as a fixed asset required for the development and operation of the Joint Property, Operator shall either negotiate a rate prior to the beginning of construction, or shall charge the Joint Account for Overhead based on the following rates for any Major Construction project in excess of \$25,000,00.

A. <u>5</u> % of total costs if such costs are more than \$<u>25,000.00</u> but less than \$<u>100,000.00</u>; plus B. <u>3</u> % of total costs in excess of \$<u>100,000.00</u> but less than \$1,000,000; plus

 $C_{1} = \frac{2}{3}$ % of total costs in excess of \$1,000,000.

Total cost shall mean the gross cost of any one project. For the purpose of this paragraph, the component parts of a single project shall not be treated separately and the cost of drilling and workover wells shall be excluded.

3. Amendment of Rates

The Overhead rates provided for in this Section III may be amended from time to time only by mutual agreement between the Parties hereto if, in practice, the rates are found to be insufficient or excessive.

IV. PRICING OF JOINT ACCOUNT MATERIAL PURCHASES, TRANSFERS AND DISPOSITIONS

Operator is responsible for Joint Account Material and shall make proper and timely charges and credits for all material movements affecting the Joint Property. Operator shall provide all Material for use on the Joint Property; however, at Operator's option, such Material may be supplied by the Non-Operator. Operator shall make timely disposition of idle and/or surplus Material, such disposal being made either through sale to Operator or Non-Operator, division in kind, or sale to outsiders. Operator may purchase, but shall be under no obligation to purchase, interest of Non-Operators in surplus condition A or B Material. The disposal of surplus Controllable Material not purchased by the Operator shall be agreed to by the Parties.

1. Purchases

Material purchased shall be charged at the price paid by Operator after deduction of all discounts received. In case of Material found to be defective or returned to vendor for any other reason, credit shall be passed to the Joint Account when adjustment has been received by the Operator.

2. Transfers and Dispositions

Material furnished to the Joint Property and Material transferred from the Joint Property or disposed of by the Operator, unless otherwise agreed to by the Parties, shall be priced on the following bases exclusive of cash discounts:

- A. New Material (Condition A)
 - (1) Tubular goods, except line pipe, shall be priced at the current new price in effect on date of movement on a maximum carload or barge load weight basis, regardless of quantity transferred, equalized to the lowest published price f.o.b. railway receiving point or recognized barge terminal nearest the Joint Property where such Material is normally available.
 - (2) Line Pipe
 - (a) Movement of less than 30,000 pounds shall be priced at the current new price, in effect at date of movement, as listed by a reliable supply store nearest the Joint Property where such Material is normally available.
 - (b) Movement of 30,000 pounds or more shall be priced under provisions of tubular goods pricing in Paragraph 2A (1) of this Section IV.
 - (3) Other Material shall be priced at the current new price, in effect at date of movement, as listed by a reliable supply store or f.o.b. railway receiving point nearest the Joint Property where such Material is normally available.
- B. Good Used Material (Condition B)
 - Material in sound and serviceable condition and suitable for reuse without reconditioning:
 - (1) Material moved to the Joint Property
 - (a) At seventy-five percent (75%) of current new price, as determined by Paragraph 2A of this Section IV.

- 4 ---

- (2) Material moved from the Joint Property
 - (a) At seventy-five percent (75%) of current new price, as determined by Paragraph 2A of this Section IV, if Material was originally charged to the Joint Account as new Material, or

(b) at sixty-five percent (65%) of current new price, as determined by Paragraph 2A of this Section IV, if Material was originally charged to the Joint Account as good used Material at seventy-five percent (75%) of current new price.

The cost of reconditioning, if any, shall be absorbed by the transferring property.

C. Other Used Material (Condition C and D)

(1) Condition C

Material which is **not** in sound and serviceable condition and not suitable for its original function until after reconditioning shall be priced at fifty percent (50%) of current new price as determined by Paragraph 2A of this Section IV. The cost of reconditioning shall be charged to the receiving property, provided Condition C value plus cost of reconditioning does not exceed Condition B value.

(2) Condition D

All other Material, including junk, shall be priced at a value commensurate with its use or at prevailing prices. Material no longer suitable for its original purpose but usable for some other purpose, shall be priced on a basis comparable with that of items normally used for such other purpose. Operator may dispose of Condition **D** Material under procedures normally utilized by the Operator without prior approval of Non-Operators.

D. Obsolete Material

Material which is serviceable and usable for its original function but condition and/or value of such Material is not equivalent to that which would justify a price as provided above may be specially priced as agreed to by the Parties. Such price should result in the Joint Account being charged with the value of the service rendered by such Material.

E. Pricing Conditions

- (1) Loading and unloading costs may be charged to the Joint Account at the rate of fifteen cents (15φ) per hundred weight on all tubular goods movements, in lieu of loading and unloading costs sustained, when actual hauling cost of such tubular goods are equalized under provisions of Paragraph 5 of Section II.
- (2) Material involving erection costs shall be charged at applicable percentage of the current knocked-down price of new Material.

3. Premium Prices

Whenever Material is not readily obtainable at published or listed prices because of national emergencies, strikes or other unusual causes over which the Operator has no control, the Operator may charge the Joint Account for the required Material at the Operator's actual cost incurred in providing such Material, in making it suitable for use, and in moving it to the Joint Property; provided notice in writing is furnished to Non-Operators of the proposed charge prior to billing Non-Operators for such Material. Each Non-Operator shall have the right, by so electing and notifying Operator within ten days after receiving notice from Operator, to furnish in kind all or part of his share of such Material suitable for use and acceptable to Operator.

4. Warranty of Material Furnished by Operator

Operator does not warrant the Material furnished. In case of defective Material, credit shall not be passed to the Joint Account until adjustment has been received by Operator from the manufacturers or their agents.

V. INVENTORIES

The Operator shall maintain detailed records of Controllable Material.

1. Periodic Inventories, Notice and Representation

At reasonable intervals, Inventories shall be taken by Operator of the Joint Account Controllable Material. Written notice of intention to take inventory shall be given by Operator at least thirty (30) days before any inventory is to begin so that Non-Operators may be represented when any inventory is taken. Failure of Non-Operators to be represented at an inventory shall bind Non-Operators to accept the inventory taken by Operator.

2. Reconciliation and Adjustment of Inventories

Reconciliation of a physical inventory with the Joint Account shall be made, and a list of overages and shortages shall be furnished to the Non-Operators within six months following the taking of the inventory. Inventory adjustments shall be made by Operator with the Joint Account for overages and shortages, but Operator shall be held accountable only for shortages due to lack of reasonable diligence.

3. Special Inventories

Special Inventories may be taken whenever there is any sale or change of interest in the Joint Property. It shall be the duty of the party selling to notify all other Parties as quickly as possible after the transfer of interest takes place. In such cases, both the seller and the purchaser shall be governed by such inventory.

4. Expense of Conducting Periodic Inventories

The expense of conducting **periodic** Inventories shall not be charged to the Joint Account unless agreed to by the Parties.

5 ----

EXHIBIT "G"

Insurance Provisions

ADDITIONAL INSURANCE PROVISIONS

Operator, during the term of this agreement, shall carry insurance for the benefit and at the expense of the parties hereto, as follows:

- (A) Workman's Compensation Insurance as contemplated by the state in which operations will be conducted, and Employer's Liability Insurance with limits of not less than \$1,000,000.00 per employee.
- (B) Public Liability Insurance:

Bodily Injury and Property Damage - \$1,000,000.00 single limit each occurrence.

(C) Automobile Public Liability Insurance:Bodily Injury \$500,000.00 each person.

\$1,000,000.00 each occurrence.

Property Damage - \$500,000.00 each accident.

(or)

Bodily Injury and Property Damage - \$1,000,000.00 combined single limit.

(D) Control of Well and Extra Expense - \$10,000,000.00 - Limit of Liability

Except as authorized by this Exhibit "D", Operator shall not make any charge to the joint account for insurance premiums. Losses not covered by Operator's insurance (or by insurance required by this agreement to be carried for the benefit and at the expense of the parties hereto) shall be charged to the joint account.

EXHIBIT "H"

EQUAL EMPLOYMENT OPPORTUNITY PROVISION

During the performance of this contract, the Operator agrees as follows:

- (1) The Operator will not discriminate against any employee or applicant for employment because of race, color, religion, national origin or sex. The Operator will take affirmative action to ensure that applicants are employed, and that employees are treated during employment, without regard to their race, color, religion, national origin or sex. Such action shall include, but not be limited to the following: employment, upgrading, demotion, or transfer, recruitment or recruitment advertising; layoff or termination; rates of pay or other forms of compensation; and selection for training, including apprenticeship. The Operator agrees to post in conspicuous places, available to employees and applicants for employment notices to be provided for the contractcing officer setting forth the provisions of this non-discrimination clause.
- (2) The Operator will, in all solicitations or advertisements for employees placed by or on behalf of the Operator, state that all qualified applicants will receive consideration for employment without regard to race, color, religion, national origin or sex.
- (3) The Operator will send to each labor union or representative of workers with which it has a collective bargaining agreement or other contract or understanding, a notice to be provided by the agency contracting officer, advising the labor union or workers' representative of the Operator's commitments under Section 202 of Executive Order 11246 of September 24, 1965, and shall post copies of the notice in conspicuous places available to employees and applicants for employment.
- (4) The Operator will comply with all provisions of Executive Order 11246 of September 24, 1965, and of the rules, regulations, and relevant orders of the Secretary of Labor.
- (5) The Operator will furnish all information and reports required by Executive Order 11246 of September 24, 1965, and by the rules, regulations, and orders of the Secretary of Labor, or pursuant thereto, and will permit access to its books, records, and accounts by the contracting agency and the Secretary of Labor for purposes of investigation to ascertain compliance with such rules, regulations, and orders.
- (6) In the event of the Operator's non-compliance with the non-discrimination clauses of this contract or with any of such rules, regulations, or orders, this contract may be canceled, terminated or suspended in whole or in part and the Operator may be declared ineligible for further Government contracts in accordance with procedures authorized in Executive Order 11246 of September 24, 1965, and such other sanctions may be imposed and remedies invoked as provided in Executive Order 11246 of September 24, 1965, or by rule, regulation, or order of the Secretary of Labor, or as otherwise provided by law.

(7) The Operator will include the provisions of Paragraphs (1) through (7) in every subcontract or purchase order unless exempted by rules, regulations, or orders of the Secretary of Labor issued pursuant to Section 204 of Executive Order 11246 of September 24, 1965, so that such provisions will be binding upon each subcontractor or vendor. The Operator will take such action with respect to any subcontract or purchase order as the contracting agency may direct as a means of enforcing such provisions including sanctions for non-compliance: Provided, however, that in the event the Operator becomes involved in, or is threatened with, litigation with a subcontractor or vendor as a result of such direction by the contracting agency, the Operator may request the United States to enter into such litigation to protect the interests of the United States.

Operator acknowledges that it may be required to file Standard Form 100 (EEO-I) promulgated jointly by the Office of Federal Contract Compliance, the Equal Employment Opportunity Commission and Plans for Progress with Joint Reporting Committee, Federal Depot, Jeffersonville, Indiana, within thirty (30) days of the date of contract award if such report has not been filed for the current year and otherwise comply with or file such other compliance reports as may be required under Executive Order 11246, as amended and Rules and Regulations adopted thereunder.

Operator further acknowledges that he may be required to develop a written affirmative action compliance program as required by the Rules and Regulations approved by the Secretary of Labor under authority of Executive Order 11246 and supply Non-Operators with a copy of such program if they so request.

CERTIFICATION OF NON-SEGREGATED FACILITIES

Operator assures Non-Operators that it does not and will not maintain or provide for its employees any segregated facilities at any of its establishments, and that it does not and will not permit its employees to perform their services at any location, under its control, where segregated facilities are maintained. For this purpose, it is understood that the phrase "segregated facilities" includes facilities which are in fact segregated on a basis of race, color, religion, or national origin, because of habit; local custom or otherwise. It is further understood and agreed that maintaining or providing segregated facilities for its employees or permitting its employees to perform their services at any location under its control where segregated facilities are maintained is a violation of the equal opportunity clause required by Executive Order]1246 of September 24, 1965.

Operator further understands and agrees that a breach of the assurance herein contained subjects it to the provisions of the Order at 41 CFR Chapter 60 of the Secretary of Labor dated May 21, 1968, and the provisions of the equal opportunity clause enumerated in contracts between the United States of America and Non-Operators.

Whoever knowingly and willfully makes any false, fictitious or fraudulent representation may be liable to criminal prosecution under 18 U. S. C. - 1001.