	2-2015	SUSPENSE	ENGINEER	LOGGED IN	Түре		5357 4 11 44
ט' ט	2015		IEXICO OIL CO - Enginee	ove this line for Division use only ONSERVATION D Pring Bureau - Drive, Santa Fe, NM 8			TIGER # 2071 Case 1545
2-	<u>~</u>	ADMI	NISTRATIV		DN CHECK	LIST	
	cation Acro [NSL-No [DHC	onyms: n-Standard Lo -Downhole Co PC-Pool Comm [WFX-Wa	WHICH REQUIRE PRO cation] [NSP-Non mmingling] [CT ingling] [OLS - (iterflood Expansio	······································	LEVEL IN SANTA FE nit] [SD-Simulta] [PLC-Pool/Le [OLM-Off-Lease Jaintenance Exp	neous Dedi ease Commi Measureme eansion]	ication] ingling]
	(EOF	-	-		PR-Positive Prod	uction Res	
[1]		A] Locatio		se Which Apply for [A Simultaneous Dedicat] SD	ion -MA	Hado. Umpa	r Production ny
		B] Commi	ly for [B] or [C] ingling - Storage - HC [] CTB [] PLC [] PC [] ols 🗌 d	DLM U	937
	[C] Injectio	on - Disposal - Pres FX [] PMX [ssure Increase - Enhanc	ed Oil Recovery	PPR L	ger 14-245-28. 13 #20744
	[D] Other:	Specify			- -	-015-43503 P001
[2]				heck Those Which Ap Overriding Royalty In			- CHEbra BLAPF' GOLFER SOUTH (CAS)
	(B] 🛛 O	ffset Operators, Le	aséholders or Surface (Owner		South (GAS)
	ĺ	C] 🗌 A	pplication is One V	Vhich Requires Publish	ned Legal Notice		75750
	[D] [] No U.S	ntification and/or C . Bureau of Land Manageme	Concurrent Approval by ent - Commissioner of Public Lands	y BLM or SLO		
	[E] 🗌 Fo	or all of the above,	Proof of Notification o	r Publication is A	Attached, an	d/or,

£г.

1

٠

[4] **CERTIFICATION:** I hereby certify that the information submitted with this application for administrative approval is **accurate** and **complete** to the best of my knowledge. I also understand that **no action** will be taken on this application until the required information and notifications are submitted to the Division.

Note: Statement must be completed by an individual with managerial and/or supervisory capacity.

Jennifer Bradfute	Signature - 57	Attorney	<u>12/22/2015</u>
Print or Type Name		Title	Date
		ilb@modrall.com e-mail Address	



December 22, 2015

Jennifer L. Bradfute 505.848.1845 Fax: 505.848.1882 jib@modrall.com

David Catanach Oil Conservation Division New Mexico Department of Energy, Minerals and Natural Resources 1220 South Saint Francis Drive Santa Fe, New Mexico 87505

Re: Application of Matador Production Company for administrative approval of unorthodox well location for its Tiger 14-24S-28E RB #207H well located in the S/2 of Section 14, Township 24 South, Range 28 East, N.M.P.M., Eddy County, New Mexico.

Dear Mr. Catanach:

Matador Production Company (OGRID No. <u>228937</u>) seeks administrative approval of an unorthodox well location for its Tiger 14-24S-28E RB #207H well (API No. 30-015-43503) to be completed within the Culebra Bluff, Wolfcamp, South (Gas) pool (Pool Code 75750) underlying the S/2 of Section 14, Township 24S; Range 28E, Eddy County, New Mexico. Attached as **Exhibit A** is C-102 for the well. This is a horizontal well that will be drilled as follows:

Tiger 14-24S-28E RB #207H

- <u>Surface Hole Location</u>: 1,578 feet from the South line and 330 feet from the East line of Section 14, Township 24 South, Range 28 East;
- <u>First Perforation Point</u>: 1,650 feet from the South line and 330 feet from the East line of Section 14;
- <u>Last Perforation Point</u>: 1,650 feet from the South line and 330 feet from the West line of Section 14; and
- <u>Bottom Hole Location</u>: 1,650 feet from the South line and 240 feet from the West line of Section 14.

Matador Production Company is requesting this NSL in order to efficiently produce its interests in Section 14. This well is producing from the Culebra Bluff, Wolfcamp, South (Gas) pool (Pool Code 75750). There are no

Modrall Sperling Roehl Harris & Sisk P.A.

Bank of America Centre 500 Fourth Street NW Suite 1000 Albuquerque, New Mexico 87102

PO Box 2168 Albuquerque, New Mexico 87103-2168

Page 2

special pool rules for this pool, and thus the setback requirements under Rule 19.15.15.10(B) of 660' apply. As a result, the completed interval for this well is closer than 660' from the boundary of the project area. The unorthodox location will encroach towards the S/2 of Section 13 and the S/2 of Section 15. **Exhibit B** is list showing the surrounding ownership and the project area for the proposed Tiger 14-24S-28E RB #207H well in relation to adjoining units.

Exhibit C is a list of the parties affected by the encroachment. Each of these parties have been provided notice of this application by certified mail, return receipt requested, advising them that if they have any objection to this well, it must be filed with the New Mexico Oil Conservation Division within 20 days of the mailing of this notice. In addition, a copy of this application has also been provided to the New Mexico State Land Office.

Your attention to this matter is appreciated.

Sincerely,

Sennifer D. Bradfute Attorney for Matador Production Company

cc: New Mexico State Land Office Post Office Box 1148 Santa Fe, New Mexico 87504 District 1 (525 N, French Dr., Hobbs, NM 88240 Phone: (575) 393-6161 Fax: (575) 393-6720 District II 811 S. First St., Artesin, NM 88210 Phone: (575) 748-1283 Fax: (575) 748-9720 District III (1000 Rio Brazos Road, Aztec, NM 87410 Phone: (505) 334-6178 Fax: (505) 334-6170 District IV (2205 S.). Francis Dr., Sante Fe, NM 87505 Phone: (505) 476-3460 Fax: (505) 476-3462

State of New Mexico Energy, Minerals & Natural Resources Department OIL CONSERVATION DIVISION 1220 South St. Francis Dr. Sante Fe, NM 87505


FORM C-102 Revised August 1, 2011 Submit one copy to appropriate Dístrict Office

AMENDED REPORT

WELL LOCATION AND ACREAGE DEDICATION PLAT

API Number		r		¹ Pool Code ¹ Pool Name						
			7575	50	CL	ILEBRA BLU	IFF; WOLFO	CAMP; SOU	TH (GAS)	
⁴ Property C	løde	⁵ Property Name TIGER 14-24S-28E RB							Well Number #207H	
⁷ OGRID No. 228937			M	IATADOR	Operator Name TADOR PRODUCTION COMPANY				⁹ Elevation 2973'	
					¹⁰ Surface Loc	ation		· ·		
UL or lot no. I	Section 14	Township 24–S	Range 28-E	Lot Ide	Feet from the 1578 ^{4.}	North/South line SOUTH	Feet from the 330'	East/West line EAST	County	
UL or lot no.	Section	Township	Range	Lot Idn	Feet from the	North/Senth line	Feet from the	East/West line	County	
L	14	24-S	28-E	-	1650'	SOUTH	240'	WEST	EDDY	
¹ Dedicated Acres 320	¹³ Joint or 1	nbil p"Co	nsolidation Code	e ¹⁸ Order	· No.					

No allowable will be assigned to this completion until all interests have been consolidated or a non-standard unit has been approved by the division.



TIGER # 2071



LAWYERS

December 22, 2015

. .

÷. ;

VIA CERTIFIED MAIL RETURN RECEIPT REQUESTED

Case 15457

Jennifer L. Bradfute 505.848.1845 Fax: 505.848.1882 jib@modrall.com

TO AFFECTED PARTIES

Re: Application of Matador Production Company for administrative approval of unorthodox well location for its Tiger 14-24S-28E RB #207H well located in the S/2 of Section 14, Township 24 South, Range 28 East, N.M.P.M., Eddy County, New Mexico.

Ladies and Gentlemen:

Enclosed in this notice is a copy of the above referenced application filed with the New Mexico Conservation Division on this date. Any objections that you have to this application must be filed in writing with the New Mexico Oil Conservation Division, 1220 South St. Francis Drive, Santa Fe, New Mexico 87505, within twenty (20) days from the date the Division receives the above referenced application. If no objections are received within twenty days, this application may be administratively approved by the Division.

If you have any questions concerning this application, please contact:

Chris Carleton, RPL Matador Production Company 5400 LBJ Freeway, Suite 1500 Dallas, TX 75240 Phone: 972-371-5430

If you have no objection to this application, please sign the waiver as indicated below and return the original. Your assistance and cooperation in this matter are appreciated.

Sincerely,

Jennife L. Bradfute Attorney for Matador Production Company

Modrall Sperling Roehl Harris & Sisk P.A.

Bank of America Centre 500 Fourth Street NW Suite 1000 Albuquerque, New Mexico 87102

PO Box 2168 Albuquerque, New Mexico 87103-2168

•

.

¢

<u>WAIVER</u>

hereby waives objection to the above referenced Application for Unorthodox Location for the Tiger 14-24S-28E RB #207H well, underlying the S/2 of Section 14, Township 24S, Range, 28E, Eddy County, New Mexico.

Dated:

Signature

DATE IN	SUSPENSE	ENGINÉER	LOGGED IN	туре	APP NO.

ABOVE THIS LINE FOR DMISION USE ONLY

NEW MEXICO OIL CONSERVATION DIVISION

- Engineering Bureau -

1220 South St. Francis Drive, Santa Fe, NM 87505



ADMINISTRATIVE APPLICATION CHECKLIST

Tł	HIS CHECKLIST IS MA	NDATORY FOR ALL ADMINISTRATIVE APPLICATIONS FOR EXCEPTIONS TO DIVISION RULES AND REGULATIONS WHICH REQUIRE PROCESSING AT THE DIVISION LEVEL IN SANTA FE
Applic	ation Acronyms	1
	[DHC-Down [PC-Poo]	dard Location] [NSP-Non-Standard Proration Unit] [SD-Simultaneous Dedication] hole Commingling] [CTB-Lease Commingling] [PLC-Pool/Lease Commingling] of Commingling] [OLS - Off-Lease Storage] [OLM-Off-Lease Measurement] WFX-Waterflood Expansion] [PMX-Pressure Maintenance Expansion] [SWD-Salt Water Disposal] [IPI-Injection Pressure Increase] fied Enhanced Oil Recovery Certification] [PPR-Positive Production Response]
[1]	TYPE OF API [A]	PLICATION - Check Those Which Apply for [A] Location - Spacing Unit - Simultaneous Dedication NSL NSP SD
	Check [B]	One Only for [B] or [C] Commingling - Storage - Measurement DHC CTB PLC PC OLS OLM
	[C]	Injection - Disposal - Pressure Increase - Enhanced Oil Recovery
	[D]	Other: Specify
[2]	NOTIFICATI [A]	ON REQUIRED TO: - Check Those Which Apply, or Does Not Apply Working, Royalty or Overriding Royalty Interest Owners
	[B]	Offset Operators, Leascholders or Surface Owner
	[C]	Application is One Which Requires Published Legal Notice
	[D]	Notification and/or Concurrent Approval by BLM or SLO U.S. Bureau of Land Management - Commissioner of Public Lands, State Land Office
	[E]	For all of the above, Proof of Notification or Publication is Attached, and/or,
	[F]	Waivers are Attached

[3] SUBMIT ACCURATE AND COMPLETE INFORMATION REQUIRED TO PROCESS THE TYPE OF APPLICATION INDICATED ABOVE.

[4] **CERTIFICATION:** I hereby certify that the information submitted with this application for administrative approval is **accurate** and **complete** to the best of my knowledge. I also understand that **no action** will be taken on this application until the required information and notifications are submitted to the Division.

Note: Statement must be completed by an individual with managerial and/or supervisory capacity.

Jennifer Bradfute	Rang	Attorney	12/22/2015
Print or Type Name	Signature 5	Title	Date
		_jlb@modrall.com	
		e-mail Address	



LAWYERS

December 22, 2015

Jennifer L. Bradfute 505.848.1845 Fax: 505.848.1882 jlb@modrall.com

David Catanach Oil Conservation Division New Mexico Department of Energy, Minerals and Natural Resources 1220 South Saint Francis Drive Santa Fe, New Mexico 87505

Re: Application of Matador Production Company for administrative approval of unorthodox well location for its Tiger 14-24S-28E RB #207H well located in the S/2 of Section 14, Township 24 South, Range 28 East, N.M.P.M., Eddy County, New Mexico.

Dear Mr. Catanach:

Matador Production Company (OGRID No. <u>228937</u>) seeks administrative approval of an unorthodox well location for its Tiger 14-24S-28E RB #207H well (API No. 30-015-43503) to be completed within the Culebra Bluff, Wolfcamp, South (Gas) pool (Pool Code 75750) underlying the S/2 of Section 14, Township 24S, Range 28E, Eddy County, New Mexico. Attached as **Exhibit A** is C-102 for the well. This is a horizontal well that will be drilled as follows:

Tiger 14-24S-28E RB #207H

- <u>Surface Hole Location</u>: 1,578 feet from the South line and 330 feet from the East line of Section 14, Township 24 South, Range 28 East;
- <u>First Perforation Point</u>: 1,650 feet from the South line and 330 feet from the East line of Section 14;
- <u>Last Perforation Point</u>: 1,650 feet from the South line and 330 feet from the West line of Section 14; and
- <u>Bottom Hole Location</u>: 1,650 feet from the South line and 240 feet from the West line of Section 14.

Matador Production Company is requesting this NSL in order to efficiently produce its interests in Section 14. This well is producing from the Culebra Bluff, Wolfcamp, South (Gas) pool (Pool Code 75750). There are no

Modrall Sperling Roehl Harris & Sisk P.A.

Bank of America Centre 500 Fourth Street NW Suite 1000 Albuquerque, New Mexico 87102

PO Box 2168 Albuquerque, New Mexico 87103-2168

special pool rules for this pool, and thus the setback requirements under Rule 19.15.15.10(B) of 660' apply. As a result, the completed interval for this well is closer than 660' from the boundary of the project area. The unorthodox location will encroach towards the S/2 of Section 13 and the S/2 of Section 15. **Exhibit B** is list showing the surrounding ownership and the project area for the proposed Tiger 14-24S-28E RB #207H well in relation to adjoining units.

Exhibit C is a list of the parties affected by the encroachment. Each of these parties have been provided notice of this application by certified mail, return receipt requested, advising them that if they have any objection to this well, it must be filed with the New Mexico Oil Conservation Division within 20 days of the mailing of this notice. In addition, a copy of this application has also been provided to the New Mexico State Land Office.

Your attention to this matter is appreciated.

Sincerely,

Bradfute

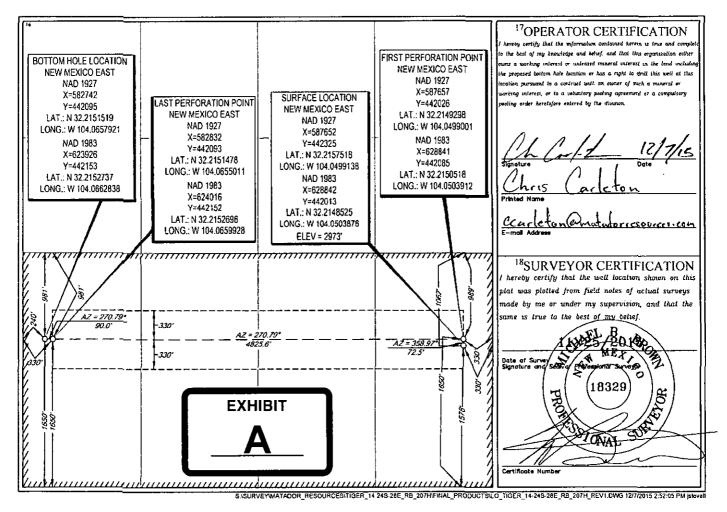
Attorney for Matador Production Company

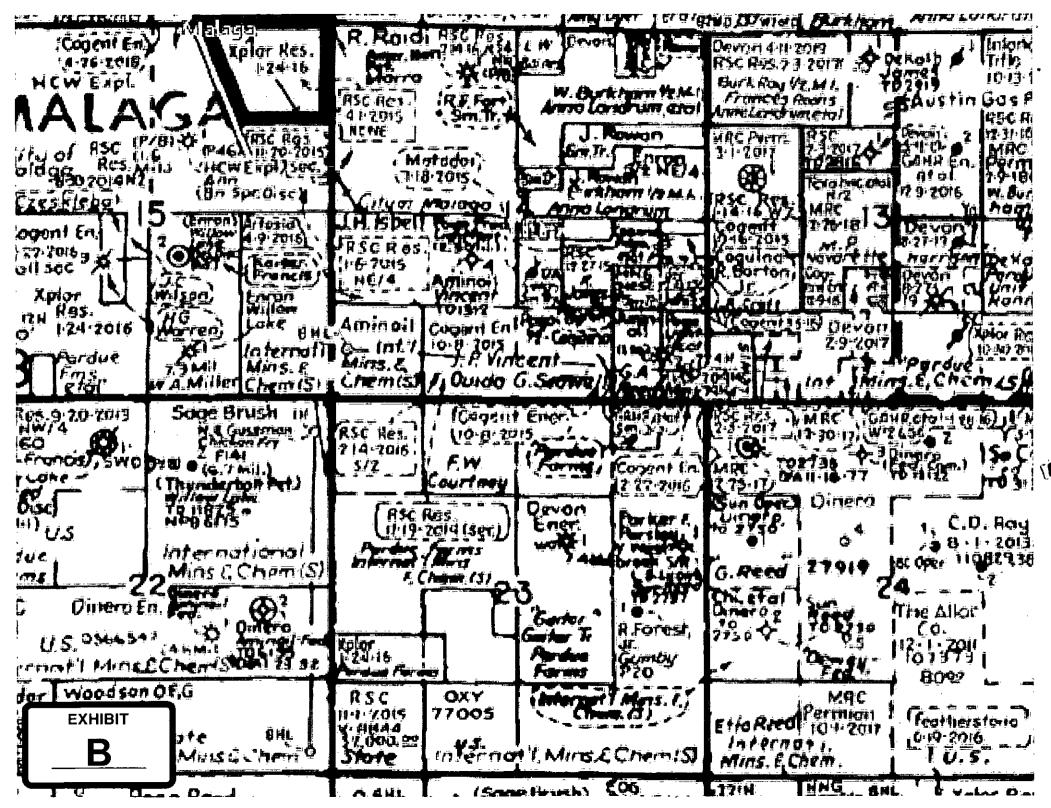
cc: New Mexico State Land Office Post Office Box 1148 Santa Fe, New Mexico 87504 District 1 1625 N. French Dr., Hobbs, NM 88240 Phone. (573) 393-6161 Fax: (575) 393-0720 District 11 811 S. First SL, Artesia, NM 88210 Phone: (575) 748-1283 Fax: (575) 748-9720 District 111 1000 Rio Hrazos Road, Aztec, NM 87410 Phone: (505) 334-6178 Fax: (505) 334-6170 District IV 1220 S. St. Francis Dr., Sante Fe, NM 87505 Phone: (505) 476-3460 Fax: (505) 476-3462 State of New Mexico Energy, Minerals & Natural Resources Department OIL CONSERVATION DIVISION 1220 South St. Francis Dr. Sante Fe, NM 87505 FORM C-102 Revised August 1, 2011 Submit one copy to appropriate District Office

AMENDED REPORT

			ELL LO	CATION	N AND ACRE	EAGE DEDICA	TION PLAT				
	^I API Number	er ¹ Pool Code				^J Pool Name					
			7575	0	CU	JLEBRA BLU	FF; WOLFC	CAMP; SOUT	TH (GAS)		
⁴ Property C	Code		³ Property Name					•We	*Well Number		
				TIG	ER 14-245	5–28E RB		#	207H		
⁷ OGRID	No.				⁸ Operator Na	me		°E	⁹ Elevation		
228937			М	MATADOR PRODUCTION COMPANY			2	2973'			
					¹⁰ Surface Loc	cation	-				
UL or lot no.	Section	Township	Range	Lot Ida	Feet from the	North/South line	Feet from the	East/West line	County		
I	14	24-S	28-E	- [1578'	SOUTH	330'	EAST	EDDY		
UL or lot no.	- Sonti	Township	Bauad	Lot Idn	Feet from the	North/Sputh line	Fret from the	East/West line	Count		
L	14	24-S	Rauge 28-E	—	1650'	SOUTH	240'	WEST	EDDY		
Dedicated Acres 320	¹³ Joint or l	[n6]] ^{[4} Co	nsolidation Code	³⁸ Order	r No.	•					

No allowable will be assigned to this completion until all interests have been consolidated or a non-standard unit has been approved by the division.







LAWYERS

EXHIBIT C:

. . .

List of Affected Persons for the Application of Matador Production Company for administrative approval of unorthodox well location for its Tiger 14-24S-28E RB #207H well located in the S/2 of Section 14, Township 24S, Range, 28E, N.M.P.M., Eddy County, New Mexico.

Dinero Operating Company P.O. Box 10505 Midland, Texas 79702 ALT Address: 1004 N Big Spring St Midland, TX 79701

EOG Resources P.O. Box 2267 Midland, Texas 79702

The Conquistador Council Boy Scouts of America 2603 North Aspen Avenue Roswell, New Mexico 88201

PPC Operating Company LLC P.O. Box 10505 Midland, Texas 79702

The Allar Company 735 Elm St. Graham, Texas 76450

XPLOR Resources LLC 1104 N Shore Dr. Carlsbad, NM 88220

Robert H. Forrest Jr. Oil, LLC 609 Elora Drive Carlsbad, NM 88220

Devon Energy Production Company, L.P. P.O. Box 108838 Oklahoma City, Oklahoma 73101-8838 Nadel and Gussman Permian, LLC 601 N. Marienfeld St. Midland, Texas 79701 Saber Oil & Gas Ventures, LLC 400 West Illinois Street, Suite 950 Midland, Texas 79701

Kaiser-Francis Oil Company P.O. Box 21468 Tulsa, Oklahoma 74121-1468

Guardian Operating Corporation 6824 Island Circle Midland, Texas 79707 Jennifer L. Bradfute 505.848.1845 Fax: 505.848.1882 jlb@modrall.com

Modrall Sperling Roehl Harris & Sisk P.A.

Bank of America Centre 500 Fourth Street NW Suite 1000 Albuquerque, New Mexico 87102

PO Box 2168 Albuquerque, New Mexico 87103-2168