| DATE IN • | SUSPENSE | ENGINEER | LOGGED IN | TYPE | APP NO |
|-----------|----------|----------|-----------|------|--------|
| | | | | | |

ABOVE THIS LINE FOR DIVISION USE ONLY

NEW MEXICO OIL CONSERVATION DIVISION

- Engineering Bureau -



| | | | is Drive, Santa Fe, NM | 87505 | | |
|-----|--|---|--|---|--|------------------|
| | | ADMINISTRATI | VE APPLICAT | ION CHECKL | IST | |
| | cation Acronyms [NSL-Non-Stal [DHC-Dow | ndard Location] [NSP-No nhole Commingling] (C | OCESSING AT THE DIVISION -Standard Proration TB-Lease Commingli -Off-Lease Storage] | N LEVEL IN SANTA FE Unit] [SD-Simultane ng] [PLC-Pool/Leas | oous Dedication] se Commingling] sasurement] | |
| | [EOR-Qua | (SWD-Sait Water Dis lifled Enhanced Oil Reco | sposal] [IPI-Injectio very Certification] | · - | | |
| [1] | TYPE OF AF | PPLICATION - Check The Location - Spacing Unit | - Simultaneous Dedic | | | |
| | Check [B] | One Only for [B] or [C] Commingling - Storage DHC CTB | - Measurement | ⊠ ols ⊠ ol | М | |
| | [C] | Injection - Disposal - Pr | essure Increase - Enha | | 'R | |
| | [D] | Other: Specify | | | | |
| [2] | NOTIFICAT [A] | ION REQUIRED TO: - (Working, Royalty of | Check Those Which A or Overriding Royalty | | t Apply | |
| | [B] | Offset Operators, L | easeholders or Surfac | e Owner | | |
| | [C] | Application is One | Which Requires Publ | ished Legal Notice | | |
| | [D] | Notification and/or U.S. Bureau of Land Manager | Concurrent Approval | by BLM or SLO nds, State Land Office | | |
| | [E] | For all of the above | e, Proof of Notification | or Publication is Att | ached, and/or, | |
| | [F] | ☐ Waivers are Attach | ed | | | |
| [3] | | CURATE AND COMPL ATION INDICATED AB | | ON REQUIRED TO | PROCESS THE | E TYPE |
| | val is <mark>accurate</mark> a | TION: I hereby certify the and complete to the best of equired information and no | my knowledge. I also | understand that no a | | |
| | Note | : Statement must be complete | d by an individual with ma | nagerial and/or supervise | ory capacity. | |
| | LOR STILLMAN or Type Name | N Signature | stillers. | PRODUCTION E | NGINEER I | (4/30/16 Date |
| | | EXH | IBIT | TAYLOR_STILLM. e-mail Address | AN@OXY.COM | |

<u>District I</u> 1625 N. French Drive, Hobbs, NM 88240 District II 811 S. First St., Artesia, NM 88210 District III
1000 Rio Brazos Road, Aztec, NM 87410
District IV
1220 S. St Francis Dr., Santa Fe, NM
87505

State of New Mexico Energy, Minerals and Natural Resources Department

Form C-107-B Revised August 1, 2011

OIL CONSERVATION DIVISION

1220 S. St Francis Drive Santa Fe, New Mexico 87505

Submit the original application to the Santa Fe office with one copy to the appropriate District Office.

| APPLICATION I | OR SURFACE O | COMMINGLING | (DIVERSE | OWNERSHIP) | | | | | |
|--|--|---|-----------------------|---|---------|--|--|--|--|
| OPERATOR NAME: OXY US | | | | | | | | | |
| OPERATOR ADDRESS: PO BOX 4294 HOUSTON, TX 77210 | | | | | | | | | |
| APPLICATION TYPE: | | | | | | | | | |
| ☐ Pool Commingling ☐ Lease Commingling ☐ Pool and Lease Commingling ☐ Off-Lease Storage and Measurement (Only if not Surface Commingled) | | | | | | | | | |
| LEASE TYPE: Fee State Federal | | | | | | | | | |
| Is this an Amendment to existing Order? Yes No If "Yes", please include the appropriate Order No. Have the Bureau of Land Management (BLM) and State Land office (SLO) been notified in writing of the proposed commingling Yes No | | | | | | | | | |
| (A) POOL COMMINGLING Please attach sheets with the following information | | | | | | | | | |
| (1) Pool Names and Codes | Gravities / BTU of Non-Commingled Production | Calculated Gravities / BTU of Commingled Production | | Calculated Value of Commingled Production | Volumes | | | | |
| SEE ATTACHED | | | | | | | | | |
| | | | | | | | | | |
| | | | | | | | | | |
| | | | | | | | | | |
| (2) Are any wells producing at top allowables? Yes | | | | | | | | | |
| | | SE COMMINGLIN s with the following it | | | | | | | |
| (1) Pool Name and Code. (2) Is all production from same source of s (3) Has all interest owners been notified by (4) Measurement type: Metering | certified mail of the prop | | □Yes □N | 0 | | | | | |
| | , , | LEASE COMMIN | | | | | | | |
| (1) Complete Sections A and E. | riease attach sneet | s with the following in | iormation | | | | | | |
| Z-V | | | | | | | | | |
| (Ľ | | ORAGE and MEA | | | | | | | |
| (1) Is all production from same source of s (2) Include proof of notice to all interest of | upply? 🔲 Yes 🔲 N | | | | | | | | |
| (E) ADDITIONAL INFORMATION (for all application types) Please attach sheets with the following information | | | | | | | | | |
| (1) A schematic diagram of facility, include | · · · · · · · · · · · · · · · · · · · | | | ······································ | | | | | |
| (2) A plat with lease boundaries showing a (3) Lease Names, Lease and Well Number | • | ons. Include lease numbe | ers if Federal or Sta | ate lands are involved. | | | | | |
| I hereby certify that/the information above is | true and complete to the | best of my knowledge an | d belief. | | | | | | |
| SIGNATURE: Jaylon Sta | | TLE: PRODUCTION EN | | DATE: 6/30/1 | 6 | | | | |
| TYPE OR PRINT NAME: TAYLOR STILL | MAN TELEPHONE | NO.: 713-366-5945 | | | т | | | | |

E-MAIL ADDRESS: Taylor_Stillman@oxy.com

APPLICATION FOR POOL LEASE COMMINGLE, OFF-LEASE MEASUREMENT, SALES, & STORAGE,

Commingling proposal for Cedar Canyon 23-3H Satellite

OXY USA INC is requesting approval for Pool Lease Commingle, and Off-lease Measurement, Storage & Sales for wells located on the attached spreadsheet. A map showing surface hole locations and laterals for each of the wells is also attached.

Oil & Gas metering:

Incoming wells will be routed to the 3 phase production separator at the satellite facility located at Cedar Canyon 23-3H well pad at 32.202503,-103.963914. The production separator will be equipped with a gas orifice meter (S/N^*) , oil turbine meter with prover loops (S/N^*) and water turbine (S/N^*) meters. There will also be a test separator at the satellite facility equipped with a gas orifice meter (S/N^*) , oil turbine meter with prover loops (S/N^*) and water turbine (S/N^*) meters.

Oxy proposes to allocate production by well test. The wells are located on multiple Federal leases and CA's that are all 12.5% royalty. There is diverse WI & ORRI amongst some of the wells as outlined on the attached ownership list spreadsheet. Notice will be provided to all affected parties as per attached notice list. Wells are expected to decline below their top allowable within the first 4 months of production. Furthermore, the estimated percent of decline after 6 months is between 54-65%.

Gas meter on production separator S/N* & on test separator S/N*located at the satellite facility will serve as custody transfer point (Facility Measurement Point) for the purposes of royalty payment. Gas production from the 23-3H satellite facility will then be routed to Enterprise sales meter (S/N: 68841), located at 32.222, -103.974.

Oil production from the 23-3H satellite facility will be further metered off-lease, through a Coriolis meter (S/N*), located at the Cedar Canyon 22 central satellite facility. This Coriolis meter will serve as custody transfer point (FMP) for the purposes of Federal royalty payment.

Water production will be routed to the Cedar Canyon 22 CTB and then sent to the Cedar Canyon Salt Water Disposal Distribution system, where it will flow to the nearest SWD which has capacity to accept water. Salt Water Disposals tied to this SWD include the Cedar Canyon 28 Federal 4 SWD, Cedar Canyon 15 SWD. Riverbend Federal 8 SWD, Harroun 15-3 SWD and Cedar Canyon 16-3.

Meters will be proved and calibrated according to current API, NMOCD and BLM standards.

Process and Flow Descriptions:

The flow of production is shown in detail on the enclosed facility diagram. Also enclosed is a map detailing the lease boundaries, well surface hole locations and laterals. Commingling this production is the most effective means of producing the reserves and will not result in reduced royalty or improper measurement of production.

OXY USA INC understands the requested approval will not constitute the granting of any right-of-way or construction rights not granted by the lease instrument. These applications will be submitted separately for approval per NMOCD and BLM regulations.

The working interest, royalty interest and overriding royalty interest owners have been notified of this proposal by certified mail (see attached).

Printed Name: Vaylor Stillman

Title: Production Engineer Date: 06/30/2016

Additional data for EC transaction #343669 that would not fit on the form

5. Lease Serial No., continued

NMNM13996 NMNM81586

Wells/Facilities, continued

| Agreement | Lease | Well/Fac Name, Number API Number | Location |
|-----------|-----------|--|--|
| NMNM81586 | NMNM81586 | CEDAR CANYON 22 FEDERAL 2180-015-43642-00-X1 | Sec 22 T24S R29E NESE 2540FSL 260FEL 32.202504 N Lat. 103.964108 W Lon |
| NMNM81586 | NMNM81586 | CEDAR CANYON 22 FEDERAL COM-616-43708-00-X1 | Sec 22 T24S R29E NESE 2540FSL 260FEL |
| NMNM81586 | NMNM81586 | CEDAR CANYON 23 FEDERAL 4HB0-015-43281-00-S1 | Sec 22 T24S R29E SENE 1352FNL 195FEL 32,206393 N Lat. 103,963894 W Lon |
| NMNM81586 | NMNM81586 | CEDAR CANYON 23 FEDERAL 5H80-015-43282-00-S1 | Sec 22 T24S R29E NENE 1317FNL 195FEL 32,206490 N Lat. 103,963894 W Lon |
| NMNM81586 | NMNM81586 | CEDAR CANYON 23 FEDERAL COM-6H5-43290-00-X1 | Sec 22 T24S R29E NESE 2540FSL 200FEL |
| NMNM13996 | NMNM13996 | CEDAR CANYON 22 FEDERAL COM-6H5-43758-00-X1 | Sec 22 T24S R29E SWSW 1120FSL 207FWL |
| NMNM81586 | NMNM81586 | CEDAR CANYON 23 FED COM 33H | Sec 23 T24S R29E NWSW 2552FSL 285FWL |
| NMNM81586 | NMNM81586 | CEDAR CANYON 23 FED COM 6H | Sec 23 T24S R29E NWSW 2552FSL 255FWL |

10. Field and Pool, continued

PIERCE CROSSING-BONE SPRING UNKNOWN

32. Additional remarks, continued

Oxy proposes to allocate production by well test. The wells are located on multiple Federal leases and CA?s that are all 12.5% royalty. There is diverse WI & ORRI amongst some of the wells as outlined on the attached ownership list spreadsheet. Notice will be provided to all affected parties as per attached notice list. Wells are expected to decline below their top allowable within the first 4 months of production. Furthermore, the estimated percent of decline after 6 months is between 54-65%.

Gas meter on production separator S/N* & on test separator S/N*located at the satellite facility will serve as custody transfer point (Facility Measurement Point) for the purposes of royalty payment. Gas production from the 23-3H satellite facility will then be routed to Enterprise sales meter (S/N: 68841), located at 32.222, -103.974.

Oil production from the 23-3H satellite facility will be further metered off-lease, through a Coriolis meter (S/N*), located at the Cedar Canyon 22 central satellite facility. This Coriolis meter will serve as custody transfer point (FMP) for the purposes of Federal royalty payment.

Water production will be routed to the Cedar Canyon 22 CTB and then sent to the Cedar Canyon Salt Water Disposal Distribution system, where it will flow to the nearest SWD which has capacity to accept water. Salt Water Disposals tied to this SWD include the Cedar Canyon 28 Federal 4 SWD, Cedar Canyon 15 SWD. Riverbend Federal 8 SWD, Harroun 15-3 SWD and Cedar Canyon 16-3.

Meters will be proved and calibrated according to current API, NMOCD and BLM standards.

Process and Flow Descriptions:

The flow of production is shown in detail on the enclosed facility diagram. Also enclosed is a map detailing the lease boundaries, well surface hole locations and laterals. Commingling this production is the most effective means of producing the reserves and will not result in reduced royalty or improper measurement of production.

OXY USA INC understands the requested approval will not constitute the granting of any right-of-way or construction rights not granted by the lease instrument. These applications will be submitted separately for approval per NMOCD and BLM regulations.

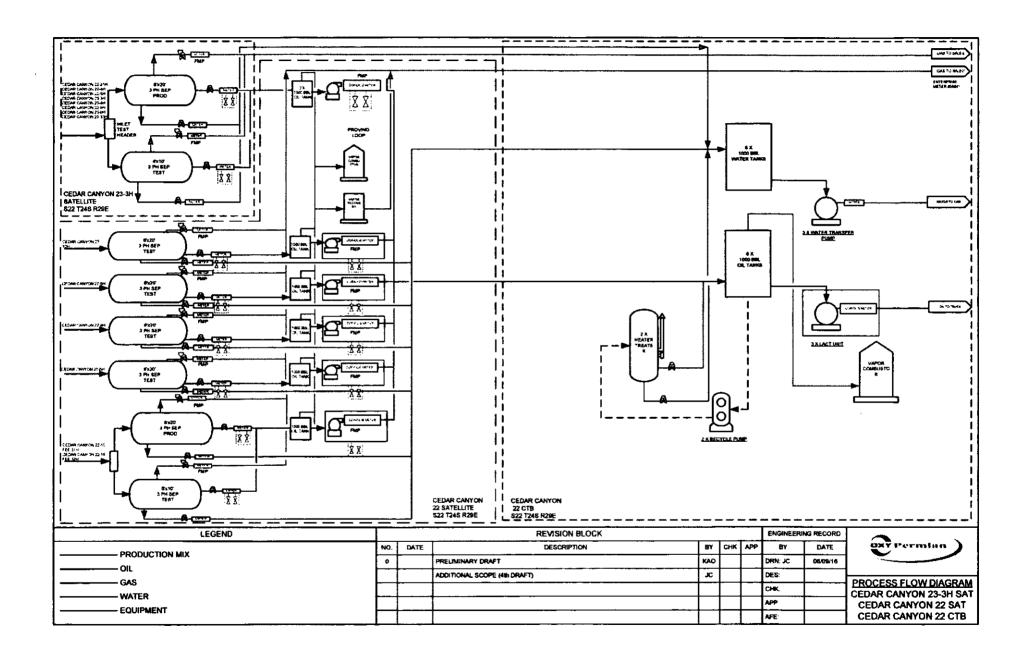
The working interest, royalty interest and overriding royalty interest owners have been notified of this proposal by certified mail (see attached).

Cedar Canyon 23-3H Satellite Well List

All Federal wells have 12.5% royalty rate

| Lease Number | CA# | Well Name | API | Surface Location | Pool | Oil (bpd) | Gravity | Gas (MSCFD) | BTU/d | Water (bpd) |
|--|---------|-----------------------------|---------------|-----------------------|--------------------------------|-----------|---------|-------------|-------|-------------|
| NMNM 081586 | | Cedar Canyon 22 Fed 21H | 30-015-43642 | Sec 22, T 24S, R 29 E | Pierce Crossing; Bone Spring E | 1327* | 41 | 1991* | 1000 | 796* |
| NMNM 013996 NMNM081586 | Pending | Cedar Canyon 22 Fed Com 4H | 30-015-43708 | Sec 22, T 24S, R 29 E | Pierce Crossing; Bone Spring E | 1327* | 41 | 1991* | 1000 | 796* |
| NMNM 013996 NMNM081586 | Pending | Cedar Canyon 22 Fed Com 5H | 30-015-43758 | Sec 22, T 24S, R 29 E | Corral Draw Bone Spring | 1327* | 41 | 1991* | 1000 | 796* |
| NMNM 081586 | | Cedar Canyon 23 Fed 3H | 30-015-43290 | Sec 22, T 245, R 29 E | Pierce Crossing; Bone Spring E | 1503* | 41 | 2792* | 1000 | 902* |
| NMNM 081586 | | Cedar Canyon 23 Fed 4H | 30-015-43281 | Sec 22, T 24S, R 29 E | Pierce Crossing; Bone Spring E | 762 | 42.2 | 1898 | 1000 | 875 |
| NMNM 081586 | | Cedar Canyon 23 Fed 5H | 30-015-43282 | Sec 22, T 24S, R 29 E | Pierce Crossing; Bone Spring E | 664 | 43.3 | 1555 | 1000 | 728 |
| NMNM 081586 NMNM093477 NMNM 088138 | Pending | Cedar Canyon 23 Fed Com 6H | Not yet filed | Sec 23, T 24S, R 29 E | Pierce Crossing; Bone Spring E | 1503* | 41 | 2792* | 1000 | 902* |
| NMNM 081586 NMNM093477 NMNM 088138 | Pending | Cedar Canyon 23 Fed Com 33H | Not yet filed | Sec 23, T 24S, R 29 E | Pierce Crossing; Bone Spring E | 807* | 46.5 | 1776* | 1000 | 2422* |

^{*}Represents wells not yet drilled, values are esimated



| | | | Township 24 South, Rang Eddy County, New Me | | |
|--|-------------|-----------------------------|--|--|--------|
| | | 16 | Coder Caryon 22 12 Pee S1H | 14 T24S R29E | 13 |
| 20 | CAS Pending | Poderal Lease NMNM 08908 | Ceder Cenyon 22 Fed #21H Foderal Lease NMNM 081586 Ceder Cenyon 22 Fed Com | Cacter Canyon 23 Fed #3H | 24 |
| | | Canyon 21 Fed Com #5H | ederal Lease CA# Pending CC 23-34 BHNN 013996 CC 22 Sereitte Cedar Canyon 22 Fed Com | H Setolike Ceder Canyon 23 Fed #8H Federal Lease CA# Pending MANN 093477 | |
| | Fee Acreage | Fee Acreage | CAS Pending | GH Foderal Loane NHRM 088138 | |
| | 44.30 | | Coder Conyon 27 State Com # State Lease Pee Acreage V039833 CA# Pending | 204 | |
| | | 28 | Codar Camyon 27 Fed Com #5H CAS MMHM 126644 | 26 | 25 |
| Occidental Petroleum 50sessey Peru, Hosten, 12 770d North American Optum 1927 Last Updated June 14, 2016 Author A Corda | | eral Lease IN 094651 | | | • Well |
| File Debr Conyer 22 CTS_2CNR(h)5 | | | | | |

Cedar Canyon 23-3H Satellite Ownership

All Federal wells have 12.5% royalty rate

| Lease Number | CA# | Well Name | API | Surface Location | Pool | Oil (bpd) | Gravity | Gas (MSCFD) | BTU/cf | Water (bpd) | Ownership |
|---|----------|-----------------------------|---------------|-----------------------|--------------------------------|-----------|---------|-------------|----------|-------------|-----------|
| NMNM 081586 | | Cedar Canyon 22 Fed 21H | 30-015-43642 | Sec 22, T 24S, R 29 E | Pierce Crossing; Bone Spring E | 1327* | 41 | 1991* | 1000 | 796* | Identical |
| | | | | | <u> </u> | | | | | | Ι |
| NMNM | | 0.1.0 | 20 045 42700 | 5 - 72 T 245 B 20 F | Di | | ۱ | 1991* | 1000 | 796* | |
| 013996 | Pending | Cedar Canyon 22 Fed Com 4H | 30-015-43708 | Sec 22, 1 243, K 29 E | Pierce Crossing; Bone Spring E | 1327* | 41 | 1331 | 1000 | 750 | |
| NMNM081586 | | | | | | | | | | | Identical |
| NMNM | . | Codes Course 33 End Com Ell | 20.015.42750 | C 22 T 24C D 20 C | Court Ducky Bone Spring | 1327* | 41 | 1991* | 1000 | 796* | |
| 013996 | Pending | Cedar Canyon 22 Fed Com 5H | 30-015-43/58 | Sec 22, 1 245, K 29 E | Corral Draw Bone Spring | 132/ | 41 | 1991. | 1000 | 1 /36 | |
| NMNM081586 | | | | | | <u> </u> | L | | <u> </u> | | l |
| NMNM 081586 | | Cedar Canyon 23 Fed 3H | 30_015_43290 | Sec 22 T 245 R 29 F | Pierce Crossing; Bone Spring E | 1503* | 41 | 2792* | 1000 | 902* | I |
| NMNM 081586 | | | | | Pierce Crossing: Bone Spring E | 762 | 42.2 | 1898 | 1000 | 875 | Identical |
| NMNM 081586 | | | | | Pierce Crossing: Bone Spring E | 664 | 43.3 | 1555 | 1000 | 728 | |
| 141111111111111111111111111111111111111 | | CCad. Carryon 23 (CC 31) | 50 013 45202 | 00022, 1210, 1122 | | | | | | | _ |
| NMNM | | | | | | | | | | | |
| 081586 | | | | | | | | | | | |
| NMNM093477 | Pending | Cedar Canyon 23 Fed Com 6H | Not yet filed | Sec 23, T 24S, R 29 E | Pierce Crossing; Bone Spring E | 1503* | 41 | 2792* | 1000 | 902* | |
| NMNM | | | | | | | | | | | 1 |
| 088138 | | | | | | <u> </u> | L | | | | Identical |
| NMNM | | | | | - | | ŀ | | 1 | | locilocal |
| 081586 | | | | | | | | Ì | l | | |
| NMNM093477 | Pending | Cedar Canyon 23 Fed Com 33H | Not yet filed | Sec 23, T 24S, R 29 E | Pierce Crossing; Bone Spring E | 807* | 46.5 | 1776* | 1000 | 2422* | 1 |
| MMNM | | | ! | | | | | | | | |
| 088138 | | | | | | | | | | | l |

^{*}Represents wells not yet drilled, values are esimated



OXY USA Inc. 80x 27570, Houston, TX 77227-7570

Phone (713) 350-4816 Fax (713) 985-4942 Jeresty_Hurphrey@cxy.com

June 27, 2016

RE:

Commingle Application for: Cedar Canyon 22 CTB

To Whom It May Concern:

OXY USA Inc., as Operator, will be filing applications with the New Mexico Oil Conservation Division and the Bureau of Land Management for approval of the above mentioned commingle project.

This letter serves as notice that the operator and interest owners are identical for the wells listed below in the North Half of the South Half of Section 22, Township 24 South, Range 29 East, Eddy County, New Mexico:

Cedar Canyon 22 Fed Com #4H Cedar Canyon 22 Fed Com #5H

Best Regards

OXY USA Inc.



OXY USA Inc. Box 27570, Houston, TX 77227-7570

Jeremy D. Murphrey, CPL Land Regotiator Sr. Phone (713) 350-4816 Fax (713) 985-4942 Jeremy_Murphrey@oxy.com

June 27, 2016

RE:

Commingle Application for: Cedar Canyon 22 CTB

To Whom It May Concern:

OXY USA Inc., as Operator, will be filing applications with the New Mexico Oil Conservation Division and the Bureau of Land Management for approval of the above mentioned commingle project.

This letter serves as notice that the operator and interest owners are identical for the wells listed below in the North Half of Section 23 and the Northwest Quarter of Section 24, Township 24 South, Range 29 East, Eddy County, New Mexico:

Cedar Canyon 23 Fed #3H Cedar Canyon 23 Fed #4H

Cedar Canyon 23 Fed #5H

Best Regards

OXY USA Inc.



OXY USA Inc. Box 27570, Houston, TX 77227-7570

Jeremy D. Murphrey, CPL Land Negotiator Sr. Phone (713) 350-4816 Fax (713) 985-4942 Jeremy_Hurphrey@oxy.com

June 27, 2016

AE:

Commingle Application for: Cedar Canyon 22 CTB

To Whom It May Concern:

OXY USA Inc., as Operator, will be filing applications with the New Mexico Oil Conservation Division and the Bureau of Land Management for approval of the above mentioned commingle project.

This letter serves as notice that the operator and interest owners are identical for the wells listed below in the North Half of the South Half Section 23 and the North Half of the Southwest Quarter of Section 24, Township 24 South, Range 29 East, Eddy County, New Mexico:

Cedar Canyon 23 Fed Com #6H Cedar Canyon 23 Fed Com #33H

Best Regards

OXY USA Inc.



5 Greenway Plaza, Suite 110, Houston, Texas 77046 P.O. Box 4294, Houston, Texas 77210-4294 Direct: 713.366.5945 Cell:: 832.744.1256 Taylor_Stillman@oxy.com

June 30, 2016

CERTIFIED MAIL RETURN RECEIPT REQUESTED

Re: Request for Pool Lease Commingling and Off-lease Oil Measurement, Sales & Storage for the following wells and leases:

| Lease Number | Well Name |
|--------------------------------------|-----------------------------|
| NMNM 081586 | Cedar Canyon 22 Fed 21H |
| NMNM 013996, NMNM081586 | Cedar Canyon 22 Fed Com 4H |
| NMNM 013996, NMNM081586 | Cedar Canyon 22 Fed Com 5H |
| NMNM 081586 | Cedar Canyon 23 Fed 3H |
| NMNM 081586 | Cedar Canyon 23 Fed 4H |
| NMNM 081586 | Cedar Canyon 23 Fed 5H |
| NMNM 081586, NMNM093477, NMNM 088138 | Cedar Canyon 23 Fed Com 6H |
| NMNM 081586, NMNM093477, NMNM 088138 | Cedar Canyon 23 Fed Com 33H |

To Whom It May Concern:

This is to advise you that OXY USA INC is filing an application with the Bureau of Land Management (BLM) and New Mexico Oil Conservation Division (NMOCD) seeking approval for Pool Lease Commingling and Off-lease Oil Measurement, Sales & Storage for the above mentioned wells.

A copy of the application submitted to the Division is attached.

Mor Stillman

Any objections or requests for a hearing regarding this application must be submitted to the New Mexico Oil Conservation Division Santa Fe Office within 20 Days from the date of this letter.

Respectfully,

Taylor Stillman

Production Engineer

Certified Mail Tracking No.

| Entity Name | Address | СПҮ | STATE | ZIP | Tracking No |
|---------------------------------------|-----------------------------|--------------|-------|-------|----------------------|
| Mobil Producing | PO BOX 951027 | DALLAS | тх | 77252 | 70141820000027150066 |
| GD McKinney INVESTMENTS LP | 300 N MARIENFELD SUITE 1100 | MIDLAND | тх | 79701 | 70141820000007323008 |
| Wayne/Linda Newkumet | PO BOX 11330 | MIDLAND | TX | 79702 | 70141820000007323015 |
| B. Jack Reed | 506 CHARISMATIC | MIDLAND | ΤX | 79705 | 70141820000007323022 |
| Gerald A. Hancock | 4200 FAIRWOOD | MIDLAND | ΤX | 79707 | 70141820000007323039 |
| DRW Energy, LLC | 4107 TANFORAN | MIDLAND | TX | 79707 | 70141820000007323046 |
| Beryl Oil & Gas, LP | 6707 PEBBLE COURT | MIDLAND | ΤX | 79707 | 70141820000007323053 |
| M'Lissa L .McKinney Schoening | 300 N MARIENFELD SUITE 1100 | MIDLAND | TX | 79701 | 70141820000007323060 |
| Sharbro Oil Ltd. Co. | PO BOX 840 | ARTESIA | NM | 88211 | 70141820000007323077 |
| Rutter Wilbanks Corp. | PO BOX 3186 | MIDLAND | TX | 79701 | 70141820000007323084 |
| Fina Oil and Chemical Company | PO BOX 301105 | DALLAS | TX | 75303 | 70141820000007323091 |
| Curtis A .Anderson & Edna I .Anderson | 9314 CHERRY BROOK LANE | FRISCO | TX | 75033 | 70141820000007323107 |
| John S .Tittl | 7304 VALENCIA GROVE COURT | FORT WORTH | TX | 76132 | 70141820000007323121 |
| Michael A. Kulenguski | 279 JONES MT ROAD | MADISON | VA | 22727 | 70141820000007323114 |
| MAP000+NET | P.O. BOX 268946 | OKLAHOMA CIT | ОК | 73126 | 70141820000007323138 |
| The Roach Foundation | 777 TAYLOR ST PII-J | FORT WORTH | TX | 76102 | 70141820000007323145 |
| Kimbell Art Foundation | 301 COMMERCE ST SUITE 2300 | FORT WORTH | ΤX | 76102 | 70141820000007323152 |
| Bill Burton* | 301 COMMERCE ST SUITE 2900 | FORT WORTH | тх | 76102 | 70141820000007323169 |
| Ben J. Fortson, III, Children's Trust | P O BOX 29 | FORT WORTH | TX | 76101 | 70141820000007323176 |
| Robert C .Grable | 201 MAIN STREET | FORT WORTH | ΤX | 76102 | 70141820000007323183 |
| MWB 1998 Trust | 301 COMMERCE ST STE 2900 | FORT WORTH | TX | 76102 | 70141820000007323190 |
| CCB 1998 Trust | 301 COMMERCE STREET | FORT WORTH | TX | 76102 | 70141820000007323206 |
| DCB 1998 Trust | 301 COMMERCE STREET | FORT WORTH | тх | 76102 | 70141820000007323213 |
| Sundance Minerals I | P O BOX 17744 | FORT WORTH | TX | 76102 | 70141820000007323220 |
| BOYT,ERIC D | P O BOX 2602 | MIDLAND | ΤX | 79702 | 70141820000007323237 |
| HANTTULA, JUDITH GENE | 3704 SAN GABRIEL AVENUE | FRISCO | TX | 75033 | 70141820000007323244 |
| HARROUN IRREV TRUST, DOROTHY S | P O BOX 3480 | OMAHA | NE | 68103 | 70141820000007323251 |
| HARROUN REV TRUST, D STUART | 515 TRES LAGUNAS LANE NE | ALBUQUERQUE | NM | 87113 | 70141820000007321578 |
| J M MINERAL & LAND CO INC | P O BOX 1015 | MIDLAND | ΤX | 79702 | 70141820000007321585 |
| KEENE,TARA L | 18700 COLLINS STREET | TARZANA | CA | 91356 | 70141820000007321592 |
| MAGNOLIA ROYALTY COMPANY INC | P O BOX 10703 | MIDLAND | TX | 79702 | 70141820000007321608 |
| NEAL,JEFFREY CASWELL | 1311 DOEPP DRIVE | CARLSBAD | NM | 88220 | 70141820000007321615 |
| NELMS,PIPER L | 18706 COLLIN ST | TARZANA | CA | 91356 | 70141820000007321622 |
| SOFTSEARCH INVESTMENT LP | P O BOX 89 | ABILENE | TX | 79604 | 70141820000007321639 |
| SOFTVEST MANAGEMENT LP | P O BOX 89 | ABILENE | ΤX | 79604 | 70141820000007321646 |

Certified Mail Tracking No.

| VOGT TRUST, ANDREW AND JANET | 13404 PIEDRA GRANDE PLACE NE | ALBUQUERQUE | NM | 87111 | 70141820000007321653 |
|--|------------------------------|---------------|----|-------|----------------------|
| WALKER III, HERMAN CLIFFORD | P O BOX 10135 | MIDLAND | TX | 79702 | 70141820000007321660 |
| ANDERSON AND, CURTIS A | 9314 CHERRY BROOK LANE | FRISCO | TX | 75033 | 70141820000007321677 |
| BURTON, WILLIAM K | 301 COMMERCE ST SUITE 2900 | FORT WORTH | ΤX | 76102 | 70141820000007321684 |
| FORTSON III CHILDRENS TRUST,BEN J | P O BOX 29 | FORT WORTH | ΤX | 76101 | 70141820000007321691 |
| GRABLE,ROBERT C | 201 MAIN STREET | FORT WORTH | ΤX | 76102 | 70141820000007321707 |
| MAPOO-NET TX GENERAL PARTNERSH | P.O. BOX 268946 | OKLAHOMA CITY | ок | 73126 | 70141820000007321714 |
| PENROC OIL CORPORATION | P O BOX 2769 | HOBBS | NM | 88241 | 70141820000007321721 |
| ROACH FOUNDATION INC | 777 TAYLOR ST PII-J | FORT WORTH | ΤX | 76102 | 70141820000007321738 |
| RUTTER & WILBANKS CORPORATION | BOX 3186 | MIDLAND | TX | 79701 | 70141820000007321745 |
| BERYL OIL AND GAS LP | 6707 PEBBLE COURT | MIDLAND | ΤX | 79707 | 70141820000007321752 |
| DRW ENERGY LLC | 4107 TANFORAN | MIDLAND | ΤX | 79707 | 70141820000007321769 |
| LEOPARD PETROLEUM LP | 4200 FAIRWOOD PL | MIDLAND | TX | 79707 | 70141820000007321776 |
| MOBIL PRODUCING TEXAS & | 4500 DACOMA ST. CORP-BH3-212 | HOUSTON | TX | 77092 | 70141820000007321783 |
| NEWKUMET, WAYNE & LINDA | PO BOX 11330 | MIDLAND | TX | 79702 | 70141820000007321790 |
| REED,B JACK | 506 CHARISMATIC | MIDLAND | TX | 79705 | 70141820000007321806 |
| SCHOENING,M'LISSA M | 300 N MARIENFELD STE 1100 | MIDLAND | ΤX | 79701 | 70141820000007321813 |

Cedar Canyon 23-3H Satellite Production Data

CEDAR CANYON 23 FEDERAL #004H (API 30-015-43281)

| Month | Oil (bbls) | Gas (MCF) | Water (bbls) |
|-------|------------|-----------|--------------|
| Jan | 5020 | 0 | 0 |
| Feb | 49414 | 50169 | 53306 |
| Mar | 35454 | 55485 | 53073 |
| Apr | 20333 | 29356 | 40604 |

CEDAR CANYON 23 FEDERAL #005H (API 30-015-43282)

| Month | Oil (bbls) | Gas (MCF) | Water (bbls) |
|-------|------------|-----------|--------------|
| Jan | 4312 | 0 | 0 |
| Feb | 41602 | 45713 | 50533 |
| Mar | 38433 | 60660 | 63727 |
| Apr | 22926 | 36089 | 50855 |

CONTROL CO., SINGS, NO. DESCRIPTION OF THE PROPERTY OF THE PRO

State of New Mexico Energy, Minerals & Natural Resources Department OIL CONSERVATION DIVISION 1220 South St. Francis Dr. Santa Fe, NM 87505

Form C-102 Revised August 1, 2011 Submit one copy to appropriate District Office

AMENDED REPORT

100 1510271L-8 (Rev

| Paration in | | 2 | 5 | | | | | | | 4 | 14641474 | |
|-----------------------|-------------------|---------------|--|--|-----------------------|---------------------------|----------------------|-----------------|-------------|---|---------------------|-----------------|
| | | | И | ELL LOCA | TION AND | ACR | EAGE D | EDICATIO | ON PLA | T | | |
| ſ <u></u> | | Numbe | | | Life Carlo | | | _ | fool (| | | |
| 30.0 | 7 (5)- | 74 | 642 | 4 5 | 6143 | Pegperty | | Chos | Sives | <u> </u> | | Eust |
| 3/5 | 24 | 2 | | CEL | AR CAN | | | ERAL | | | | ÜH . |
| | | | | | | Operator: | Name | | | | | Decades |
| 166 | ۹ (۲ | | | | | USA | | | | | 2 | 958.4' |
| UL or let no. | Sector | T. | طفور | , Res | | les Lo | CADOS Fee Sup the | North Stand Ha | Port Box | the East V | res law | Comp |
| 1 | 22 | | SOUTH | RO EAST, | <i>М.И.Р.И.</i> | | 2540 | SOUTH | 230 | ' EA | S 7 | EDDY |
| | | | | Bottom I | fole Locati | on If D | Different I | างต Surfa | ce | | | <u> </u> |
| U.orbine. | [| | end p | Res | 15 | | Feet Resp the | Abroa Souds En | e Post Bost | 1 | in las | Comp |
| E | 22 | 24 | SOUTH | 29 EAST, | | \perp | 1830' | NORTH | 180 | N/E | S7 | EDDY |
| Dedicates | Acres | | or hall | Cataolidades Car | b Challer No. | | | | | | | |
| <u> </u> | | | لم | | | | | 41.0 | | 4 4 6 5 | 3 . a.a - | |
| No ellour division | ible iri | U bo e | trigued to | this completion | a magil all fale | rests Aai | re peca coa | solidated or i | 1 000-2761 | عمل انجها ليدمك | occu abb | HOVES OF LOC |
| | | | | | | | | | | | | |
| } | | | 1 | | 1 | _ | | | 11 | OPERATOR | | |
| | | | | | | ĺ | 100 100 | | | گونا مادهای خواهی موجود در جاری دیدار ماده در جماع | | |
| ! | | | | | | | | 題用 | 112 | | | |
| 93 | | | | | j | 14 | | 1000 | 3 | بشاعداها باو دروه | د استسهام بله ج | مرجوسية فعا مصد |
| 2 2 | | | 13 | | 1 | | } | (3 | س ال | لت بدلان د باید د | | |
| | | 14/1252 | i Namen | ZARAKA KARAKA | muommik | | mhanni | maurin | , de | - | | |
| B. I | | | 330 | ' <u>l</u> | 1 | | ı | , | موسالاً \ | *** | * | |
| | .,,,,,,, | | | Z = 270'01'35 | | 0 · DY .A | | | | 6. I. | | 12/15/15 |
| | | | T | | 1 | <u>ann</u> | A COL | | | | | <u> </u> |
| | // | | 1 | | PRODUC | ING AREA | | | 53 # | - C | Jack C | Jaka Mari |
| | mzn | Zinni. | <i>130777172</i> 130 | | NONONNINNI BBOS | <i>PININI</i> | nnumm | gummu | 1 3 + | <u> </u> | المعدن | BENT CELL |
| annerse. | WHEED | | min | Samuella sa | <u>esometiciii</u> ii | 1000000 | uuryku | <u> </u> | | | | |
| | | | ــــــــــــــــــــــــــــــــــــــ | | | | _1 | ı | / 6 | SURVEYOR | TARRE | DON. |
| BOTTOM I | | CATION AST | #8 | | 100 MB | PERF. ICO EAST VEST | - 1; | - 1 | 1" 4 | and and | あべ | Arena |
| Y:128 | 33.2 | 4 样 | | CHINE | | 14X KA F | Ŧ l | - / | 1 13 | | No. | 474F |
| roug: 6 | 11.73 | | 1 1000 | · VIII WIE | Land W | ill mi | | 1 | " | -181 | (15078) | 151 |
| § . | | • | 1 | | , | | | | | (A) (B) | | eouh\$ |
| H — | | | | | - | | | | | \%\ | | /3/ |
| | | | l | | 1 | | MON MONTH | CATION | 9 7 | With the last | 1233CH | |
| 1 | | | 1 | | 1 | ĺ | 2-14144-T | 7 22 A | | | | |
| | | | 1 | | | | | 10 M | | 7 | | 12/3/245 |
| ł | | | | |] . | _ | | | 1 9 | Jeny/ | M | 143/542 |

Dentify Committee Control of Cont

State of New Mexico Energy, Minerals & Natural Resources Department OIL CONSERVATION DIVISION 1220 South St. Francis Dr. Santa Fe, NM 87505

Form C-102 Revised August 1, 2011 Submit one copy to appropriate District Office

☐ AMENDED REPORT

| A | | | | 8 | | | | | | | u | MINEIT | ided refort |
|----------|------------------|----------------|-----------------|-------------------|---|------------------------|--|-------------|---------------------|--------------------|------------------|---|----------------------|
| Γ | | | f Numba | | VELL LOCAT | TON AND . | T . | | | Fool Name | | | |
| L | 30 | 2015- | | | 964 | | | nce (| _ | ine Bon | <u>e 50y</u> | 1200 | Est_ |
| | | reporty Cod | | | CEDAR | CANYON | reporty Name "22" FE | DERAL | COM | | | | Nell Hamber 4H |
| | | CFIC. | | | | | pentur Name USA INC | | | | | | Elevation 958.4° |
| | | | | | | Surfe | ce Location | o | | | | | |
| U | i. er lei J | 22 | 1 | malip 50UTH | Renge 29 EAST; A | | et His Part Se 254 | | 2 South Abo OUTH | Fact Data the 280° | Ent We | | EDDY |
| Ļ | | | <u> </u> | | Bottom He | le Location | Tf Differ | ent Fron | o Surfac | 1 @ | | | |
| ľ | | ac. Section | l | ende | Range | | | an also Non | South Hor | Pear does che | Aug/W | | Chemby |
| L | L | 22 and Ages | | SOUTH or had | 29 EAST, A | C.M.P.M. | 257 | | - 73E | 80' | I/ES | T | EDDY |
| | _ | | | , ,,,,,, | | N | | | عرات. الحصاف | Axirous | 101 | 2211 | , <u> </u> |
| Ļ | | | | | this completion (| | | | | | | | |
| | vo au livisio | | 10 pe 2 | raffiner m | ons completion (| Ditti en 10kale | 20 teres | a constant | Mapy of H | ada entrata e | (HIN 145) (| ices eldi | HUVES by 1911 |
| ľ | A-SAMMIN | | | 1 | | | | | | a | PERATOR (| an tric | ATION |
| l | | | | i | 1 | | 1 | | | 12-4-0 | ببقيد مادامان أو | | dienienal |
| ı | | | | 1 | | | l l | | | | | . • | Agadilata |
| į | | | | 1 | į | | 1 | | | - | | ر البوديد اليان الي الأران اليان ا | len ishinine |
| | | | | ! | · · | | , | | | 1 | _ | | |
| | | | | 1 | | | | | | | منيد به انتظام د | ad proceeding | ****** |
| ľ | | | | 1 | | | | | | 8 | | | |
| | BOTT | M HOLE (| OCATION EAST | | PERF. | TOP PO | B PAST 1 | HEEK (| PF POINT | | | | 12/3/15 |
| | | | 日子 | 11 3-8 | 超過 | 7:4776 | 1988年 | <u>}</u> | 批选证计 | 1 | | | |
| I | | # 1888 | 91320 | 1 | 1 10174126. | LONG. IL TO | 3843207 | | | | مماك | eet | Selentu. |
| I | 334' | | | مد | l | | 4 | | _ 3 | المحلق الكان | <u>4.56</u> | ع)عم | المعر، رصد |
| k | | eo tunu | | | 27111120172172172 2 = 265-56-43 | nanajuni | ngagal | nakani | | | | | |
| P | | 200000 | | GRID A LAULULU | z = 269766437 <u>(////////////////////////////////////</u> | 5135.75 WWW.WWW | NICOLOGIA POR ALL | | mund | o su | VEYOR | | TON. |
| | | | | ţ | | | GRID AL | | n. 1 | /4 | - | | Secretary 1 |
| | | | | 1 | | | ľ | | /8 | | 经增 | 75 | |
| | | mmm | ,,,,,,,,, | | osmannann. | nun annin | himmo | mm | and i | | | (15079 | |
| ľ | | | | | recommenda | | | | للسلسا | 15-27 | | N.EZ./ | 15 108 C |
| I | | 200 | |] | | | PLEASE AND THE PLEASE | T LOCKIO | | | | - Operati | N. S. |
| | | 44 | | i i | | ! | 1000 | 6 1937 FAS | | | | - OGIV | |
| | | | | | | | | | | 1 | | A | 1 , , |
| | | | | i | • | | L WHAT Y | , ,9225711 | = | الم | wold. | Hack | 4/5/015 |
| | | | | 1 | | | 1 1 | | | Carlle | 777 | | 15079 |
| ı | 1 | t | | _l | | L | <u> </u> | | | | | Q 15102 | 2746-0 (Nov. A) (00) |

Plantics I.
1423 N. Franch Dr., Hobbin, Not 82340
1423 N. Franch Dr., Hobbin, Not 82340
Phone: (575) 393-4161 Par. (775) 393-4720
Districs II.
871 S. Frest St., Astrania, Not 82110
Phone: (775) 745-1221 Par. (775) 745-9720
Districs III.
1000 Rive Branne Roud, Azinci, Not 87410
Phone: (782) 334-6170 Par.: (503) 334-6170
District IV.
1220 S. S. Francici Dr., Sauto Pa, Not 87505
Phone: (363) 476-3460 Par.: (503) 476-3462

State of New Mexico Energy, Minerals & Natural Resources Department OIL CONSERVATION DIVISION 1220 South St. Francis Dr. Santa Fe, NM 87505

WELL LOCATION AND ACREAGE DEDICATION PLAT

Form C-102 Revised August 1, 2011 Submit one copy to appropriate District Office

☐ AMENDED REPORT

| API Number | Pool Code Pool N | | | | Pool Name | | | | | |
|--|---------------------------------|---|------------------------------------|--|-----------------------|--|-------------------------|--|---|--------------------|
| Property Code | | | | operty Name | | | | | | Number |
| | | CEDAR | CANYON | | | RAL COM | | | | H |
| OGRID No. | | | | erstor Nam | | | | | | evation |
| | | | | USA II | | | | | 293 | 39.7' |
| | | | | e Locat | | | | | | |
| UL or lot no. Section Tow | nship | Range | L | idn Feet | | North/South line | Feet from the | East/We | st inc | County |
| M 22 24 S | OUTH 2 | 29 EAST, N | I.M.P.M. | 1 | 120' | SOUTH | 207' | WES | T | <i>EDDY</i> |
| | | Bottom He | ole Location | If Diff | erent F | rom Surfac | e | | <u>1</u> - | |
| UL or lot no. Section Tow | nship | Range | Li | ot Idn Feet | from the | North/South line | Feet from the | East/We | st line | County |
| 1 22 24 S | OUTH 2 | 29 EAST, N | V. M. P. M. | 1 | 690' | SOUTH | 250' | EAS | i r | <i>EDDY</i> |
| Dedicated Acres Joint of | r Infill Cons | solidation Code | Order No. | | | <u> </u> | <u> </u> | | | |
| | | | | | | | | | | |
| No allowable will be ass division. | tigned to this | completion (| ıntil all interes | ts have be | een con: | solidated or a i | non-standard | unit bas b | been appro | ved by the |
| | | | | | <u> </u> | | OF | PERATOR (| CERTIFICAT | ION |
| | l | ĺ | | | ı | | /Acrety curt | سناسد ماه مساد دا | nation continued he | nata se desar anal |
| | TOP PE | RF | | | | | i i | | white and halig! | |
| | NEW MEXICO | D EAST | | | 1 | | H | | ring somes of an | |
| l t | Y=436731.89 X=609511.75 | 8 K8 FT | | | | | . I | | the proposed better | |
| | LAT.: N 32.20 LONG.: W 103. | 001974' .9792932' | | | | | l l | - | skir Acetten pursu | |
| | | 3 | | | | | <u> </u> | | ns/ or working inter | |
| <u> </u> | | | | - — | <u>'</u> — | | | - | or a computary po | |
| | | | | | | | | erred by the allele | | |
| NICK OFF BOINT | CURENCE | LOCATION | BOTTOM DE | oc] | 90770 | | | | / | |
| KICK OFF POINT NEW MEXICO EAST NAD 1927 | SURFACE I NEW MEXIC NAD 1 | CO EAST | BOTTOM PE NEW MEXICO NAD 192 | EAST | NE | M HOLE LOCATIO W MEXICO EAST NAD 1927 | Sumature | | | Desc |
| X=436731.81 US FT | Y=436162.0 X=609380 | 路 ほ F () | Y=436736.29 | K F | Y=4 | 36736.38 US FT | | | | |
| LAT.: N 32.2001993' LONG: W 103.9802307 | LAT.: N 32. LONG.: W 10 | .1986327 3.9797236 | LAT: N 32.200 LONG: W 103.9 | 1868° 843692 | LAT. | N 32.2001662 W 103 9640782 | Province Marrie | l | | |
| | 7 | 1 | | | | | E-mail Address | | | |
| gumunung f | 330' | ummu m | PROJECT I | V///////////////////////////////////// | N/X | mmun un u | 73 | | | |
| y yanafafafar | unnitani | uuuun | PRODUCING | ////////////////////////////////////// | | Denning . | SUR | | KTIFICHTION | |
| | | 1 | PAODOCING | ANEX | | | / Aereby c | | | shown on this |
| 340 | | 1 | | | | 1 | Plat was p | The state of the s | र्वेदार्थ विवर्धक के के गुरुवाकादण स्थापिक | cata/gamentos |
| | GRID AZ = | 89*56'43" | 4996.37 1 | V <i>ALL</i> | İ | | Same is by | Dald comf | ct to the best of | Markey . |
| Antominina de la composición della composición d | .7 | ininini | mmmm | mini | mm | mmin 1 | | ਜ । \ | 15079) | \$ \$ |
| Descumentarion | 330' | ,,,,,,,,,,,,,,,,,,,,,,,,,,,,,,,,,,,,,,, | (2)(1)(8)(8)(2)(2)(2)(1) | | | | - Al | Atl Marie | | - |
| 3HA (YL 1 | | | LI () LELLE / I LELLE | Ge/LELEL) | <i>122222</i> 77. | recent de la constante de la c | ,24 | 18 | | ? / |
| GRID AZ = 344° | | | | | | | Signature Profession | und Schröde, uni Survivor. | SIONALLA | |
| .069 | | 1 | | | ı | .069 | | | - | |
| 9 9 | ' I | | | | | 1690 | | | - ^ - | 1 |
| 1120 | | į | | , | | | Certificate | My Nymber | lal 15 | 414/2016 |
| | | | Bahna Bahanan | ./ | | | | / // wo _i | / 1511 09W L | -o (Rev. B) (KU) |

District I.
1627 N. Franch Dv., Bobbs, NM 12240
Flower, (1710) 285-6467 Par. (1710) 383-8720
Flowing II.
267 S. Franz St., Arreck, NM 68210
Flower (1710) 743-1220 Par. (1710) 748-8720
Flower (1710) 743-1220 Par. (1710) 748-8720
Flower (1710) 743-1220 Par. (1710) 743-8720
Flower (1710) 131-6172 Par. (1710) 331-6172
Flower (1710) 131-6172 Par. (1710) 331-6172
Flower (171)
Flower (1711) 131-6172 Par. (1710) 331-6172
Flower (1711) 131-6172 Par. (1710) 331-6172

State of New Mexico Energy, Minerals & Natural Resources Department OIL CONSERVATION DIVISION 1220 South St. Francis Dr. Santa Fe, NM 87505

Form C-102 Revised August 1, 2011 Submit one copy to appropriate District Office

AMENDED REPORT

WO 131211WL-0 (Rev. A) (W)

12.

| 10 K & Pranch Many (1021) 474- |) Du., SECO 1 3440 Res: (5 | 20 43434 20 43434 | | | | | | | | السامار ال | DED KEFUI |
|-----------------------------------|--|----------------------|-------------|---------------------------------------|--------------------------|----------------------------|---------------|---|---------------------------------------|--|--|
| | · . | Numbe | | ELL LOCA | TION ANI. |) ACR | EAGE D | BDICATIO | N PLAT | <u> </u> | |
| 30-01 | | 43 | 290 | | 173 | | Pierc | e Choss | | e Spring. | E. |
| | ************************************** | _ | | | AR CAN | Property ! | Name | DERAL | <u></u> _ | | ell Number 3H |
| 00 | RID No. | ۔ يو | | . 022 | MI OMIL | Operator 2 | | | Elevation | | |
| 16 | 494 | | | | OXY | ' USA | INC. | | | 2 | 957.1' |
| | -3 | | | ····· | Surf | ace Lo | cation | | | | |
| IL or lot no. | Section | 70 | waship | Rang | - | Lot lets | Feet from the | North/South line | | East/West line | County |
| 1 | 22 | 24 | SOUTH | 29 EAST, | N. W. P. M. | | 2540' | SOUTH | 200' | EAST | EDDY |
| | | | | Bottom H | iole Locati | on If D |)ifferent l | From Surfac | ž | | |
| /L or lot so. | Section | | wasip | Reng | .= | Lot lds | | North/South line | | Sast/West line | County |
| K | 24 | 24 | SOUTH | 29 EAST, | N. M. P. M. | | 2260' | SOUTH | 2460' | West | EDDY |
| Dedicated | | John | t or Infili | Consolidation Code | Order No. | | | | | | |
| 240 | っ | <u> </u> | 7 | | | | | | | | |
| livision. | | | T | · | | | | | <u> </u> | PERATOR CERTIFICA | ATTON |
| | | | | 1 | <u>'</u> | | ŀ | | | | |
| | 1 | | | | l 1 | | į | 1 | | ji) dar dir hjörnasjar ensisten de best glass bonduğu gad hal | |
| | <u> </u> | | - | | <u>' l</u> | | _ | | N . | ather over a vertice himself | • |
| | 1 | | | | 1 1 | | ŀ | | Attract to the | - - had including the proposed he | sten Joh bestim er |
| | 1 | | | i | 1 . | | ļ | l | و مانيان د روند | مر سينومية خانة كه إليب ينك الأبار. | raupi is e ambur |
| | | 16 | 5 14 | | | | 14 13 | | | r q/sush e adversi er veridig k | • |
| | | 2 | 23 | 1 | 1 . | | 23 24 | 1 | | oling agreement or a apaquation; | r production of the last of th |
| formula (%), ex | +- | | - | TOP PERF. | · | | | | | | 1.1.4 |
| I NEW M | Z LOCAT | NON UST | | MEDICO EAST MAD 1927 =437309.18 | BOTTOM NEW MEXI | CO EAST | BOTT | OM HOLE LOCATIO EW MEXICO EAST NAO 1927 | | 174 | Die Control |
| | 0 1927 1738 B | | الجيدية (1 | # 101.8622017 | NAG 1 | | П | NAD 1927 X=437342-97 X=622221-77 | الم: ٢٠ | Stavent Se | Ra.Abo. |
| LONG: W | 32 2025 103.963 | 037 9143 | 1 | V | LAT.: N 32 LONG: W 10 | 2017577 3 3 3 3 6 7 6 2 | المن | H 32.2017555 W 103.638183 | J. Harris | stavaste | 2044 COM |
| | | | 1/ | A <u>X = 117°36°20°</u> 7 500.01 | | | 4 | | Bad Add | | |
| | | 7 | Jungi | mp mmmm | | 39- | mi mmi | Marie Linner | 71 | | |
| | | | | GRID AZ = 8 | 9-11-28 | 7426. | 89 | 2310 | eta sur | VEYOR CERTIFICAT | ION |
| | • | | سسط | | | 720 | | ma mmi | /Acres | A PARY LAS | Contract on the |
| | - | <u>\$</u> | T E | ingerieerii | 2222.722.1 | Military 1 | | | A state of | plate from the second | A rest for the |
| | 1 | i | | , | , i l | | | " | · · · · · · · · · · · · · · · · · · · | 8 (15079) | 1 |
| | ı | 22 | 9.0 | | ! | | 28 24 | ٠, ١ | | | POIDS . |
| | + | 1 | 28 | <u> </u> | | | | | Date of S | 181 | /§/ |
| | | 27 | 20 | _ | | | 36 35 | | Signature Profession | Warnes of the last | ·\$-/ |
| | 1 | | 1 | · | ı 1 | | | 1 | 77000310 | Convin | |
| | | | . | ᆚ — ᆜ | <u> </u> | | _ | <u>- 1</u> | | 000 | |
| | 1 | | 1 | 1 3 | ı ! | | 1 | | روا | الأما / [/ أن | 8/11/1018 |
| | ı | | ľ | | ! | | | ı | Gertificati | | 15070 |

4. 5.

::

Control 1 (1997)

AM Number

State of New Mexico Energy, Minerals & Natural Resources Department OIL CONSERVATION DIVISION 1220 South St. Francis Dr. Santa Fe. NM 87505

Form C-102
Revised August 1, 2011
Submit one copy to appropriate
District Office

☐ AMENDED REPORT

| WEL. | WELL LOCATION AND ACREAGE DEDICATION PLAT | | | | | | | | | |
|------|---|----------------------------------|--|--|--|--|--|--|--|--|
| | Pool Code | Pool Name | | | | | | | | |
| | 96473 | Pierce Crossing Bone Spring . E. | | | | | | | | |

| 30.015. | 96473 | Pierce Crossing | Bone Spri | سم . ا |
|---------------|-------------|-----------------|-----------|-------------------|
| Property Code | | porty Name | | Well Munber |
| 39439 | CEDAR CANYO | | | 4 <i>H</i> |
| OGRED No. | - v | rein Name | | Elevation |
| 16696 | OXY U | ISA INC. | | 2941.7' |

Surface Location

Uil. or let no. Section Township Rungs Lot life Peet from the North-Seath line Feet from the East-West line County

H 22 24 SOUTH 29 EAST, N.M.P.M. 1415' NORTH 155' EAST EDDY


Bottom Hole Location If Different From Surface

UL or lot no. Section Township Range Lot life Feet from the Host Feet from the Bast West line County

F 24 24 SOUTH 29 EAST, N. M.P. M. 1700' NORTH 2460' WEST EDDY

Doctionand Acres Joint or Infill Consolidation Code Order No.

No allowable will be assigned to this completion until all interests have been consolidated or a non-standard unit has been approved by the division.



State of New Mexico Energy, Minerals & Natural Resources Department OIL CONSERVATION DIVISION

Form C-102 Revised August 1, 2011 Submit one copy to appropriate

WOF 131211ML-d (Rev. A) (N)

| 120 / Same (| - | MARK | ! | | 1220 Sou | | | Dr. | | District Office | | | |
|--|-------------------------|---------|---------------|--------------------|---|--------------------------|-------------|--|-------------------------|---------------------|----------------|---|--|
| Prince (NO) 474 1207 E. Princi Prince (NO) 474 | | | | Santa Fe, NM 87505 | | | | | | | AMENDED REPORT | | |
| • | • | • | | LL LOCAT | ION AND | ACREA | GE D | EDICATIO | N PLAT | | | | |
| | API | / Namb | | | I Code | | | | Pool Nume | , | | | |
| 30-0 | | | | 96 | (73 | 1 | کم ویدور | e Cross | sing Bo | ne Sp | NING | <u>, E . </u> | |
| | ony Code | | | | | Property Name | | | | | Well Manber | | |
| | -(ን <u>~</u> #23 86 | | | CEDA | R CANYO | JN 23 Documentor Name | | ERAL | | | 5H | | |
| | 694 | | | | | USA I | • | | | | | Elevation 941.5' | |
| 1 6 | <u>6-1 4</u> | | | | | ce Local | | | | | | 941.0 | |
| UL or lot on. | Section | 72 | - | Renge | | | | North/South line | Feet from the | Best/W | est Mass | County | |
| A | 22 | | SOUTH | 29 EAST, N | - 1 | | 305' | NORTH | 155' | EAS | | EDDY | |
| | | | | Bottom Ho | | | | | | | | | |
| UL or lot po | | | wards | Range | | | | Narth/South line | _ | Bast/W | | Chungy | |
| C | 24 | 24 | SOUTH | 29 EAST, N | Д.Р.И. | | 940' | NORTH | 2460' | 1728 | T. | EDDY | |
| Deficated | Acres | John | er India C | Consolidation Code | Order No. | _ | | | | | | | |
| 24 | 0 | 12 | | | <u> </u> | | | | _ | | | | |
| No allowe | tble wi | li be a | ssigned to th | is completion u | ntil all intere | sts have b | eca coas | olidated or a s | on-standard | unit bas l | ocen app | roved by the | |
| ZIVISIOL. | | | | | | | | | | | | | |
| | T | | | | | | | | 0 | PERATOR (| CERTURC | ATTON | |
| į | 1 | | | 1 1 | | | | i | /Arrity and | وطون مادرساد این | مشادع سالعه | America de Como anal | |
| | 1 | | \ | TOP PERF. | ٦ l | | | FROM PERF | . حسب | - | - | lig and place like | |
| | -! | | ┥~┤╵ | NOV MEDICO EAST | \vdash \dashv | | 11 | 1027 | H | - | - | reduced short | |
| | | | 1 1. | | | | | 13311 | | ر پیشندی ایسان | - | | |
| | ! | | 1 - | L V TATABLE | <u>.</u> 1 | | LONG | 10103000 |) America | - | - | | |
| | ļ | 18 | 14 | <u>'</u> | <u> </u> | | 13 | | | r g'aust a subsu | | | |
| l | | 22 | 25 marie | ************ | HEY MEN | 1 | Steere | | [] | والمحددي والأد | فبجيفه ده | parting state | |
| | | Ä | 到 . | 1 1 | | | يب المسار | 2400 | | | | dulat | |
| | : | | K Stanner | 1870 - 42 . F. AS | | | | manna) | | JA | | 114/14 | |
| | Τ. | | GREA | 02.40 07.4001 | *************************************** | er leeren | ******** | 1310 / / 2222/0 | # 7 | ۵., | ې بىد | 50 P- ALS | |
| SUFAC | LOCAN | | 1 ' | 107.10 | | | Bonto | HOLE LOCATIO | THE STATE OF | - 7 70 1 | - | <u> </u> | |
| Y-41 | 7335 T | " | Į | , , | | | 1 | MEDICO EAST 840 1927 142411 35 1622112 50 | | <u>_5leu</u> | 4 | Dxy. Com | |
| LONG. W | | at. | | | | | u. | # 32.2075235 W 101.8382002 | . | | | | |
| Library II. | 113,433 | 907 | | · • 1 | , | | | W 100.39.2013 | — 4 | EYOR CE | PTERCATI | nn | |
| | ı | | | † 1 | ł | 1 | | ţ | 1 | | مفرلية | | |
| | \vdash | | | + | · | | | | / Acrety c | Z/N | | (gram) shadha Dùmha on ma | |
| | 1 | | | 1 | | | | J | mate day in | 533 | | | |
| | | | j | 1 1 | 1 |] | • | 1 | | 翼 7 | 15078 | ` \\$ | |
| | 1 | 22 | 25 | 1 | | 23 | 24 | | 7 | | | 01/5/ | |
| | 1 | 27 | 26 | j I | 1 | 26 | 28 | - | | [B] | | | |
| | • | · | 1 | 1 1 | 1 | | | i . | Significa Production | | Ban ath | | |
| | | | Î | 1 1 | 1 | 1 | - Jan - | ŀ | 1 cape 1 may 1 can 1 | | | - | |
| | <u>—</u> | | | ↓ ↓ | | | | _ | | • ^ | 11 | , , | |
| Ī | 1 | | í | i 1 | | - 1 | | 1 | | | [| - 1 1 | |


Patricel I.
1423 N. Francis Dr., Hobbs, NAI 82340
Plenne: 1573) 393-6161 Fax: (575) 393-6720
Plenne: B.
811 S. Figir St., Ariana, NAI 82210
Plenne: 1573) 748-1280 Fax: (575) 748-9720
Destrice III.
1000 Rio Braurie Road, Anton, NAI 87410
Plenne: (505) 334-4178 Fax: (505) 334-4170
Destrici IV.
1220 S. S. Francis Dr., Sairia Fa, NAI 87505
Plenne: (505) 476-3440 Fax: (505) 476-3442

State of New Mexico Energy, Minerals & Natural Resources Department OIL CONSERVATION DIVISION 1220 South St. Francis Dr. Santa Fe, NM 87505

Form C-102 Revised August 1, 2011 Submit one copy to appropriate District Office

☐ AMENDED REPORT

| | API | Numbe | 7 | | | Pool (| Code | | | | Pool Name | | | |
|-----------------------|----------|-------------|------------|---------|------------|--------|----------------|----------------|---------------|------------------|---------------|-------------------|-----------------|---------------------|
| Рторе | rty Code | | | | CEDAI | ? 0 | 'ANYON | Property 1 "23 | | RAL COM | | | | ell Number 6H |
| OGR | LID No. | | | | | | | Operator | Name | | | | E | levation |
| | | | | | | | <i>0X</i> } | ' USA | INC. | | | | 29 | 48.7' |
| | | | | | | | Surf | ace Lo | ocation | | | | | |
| L or lot no. | Section | To | waship | | Ras | ge | • | Lot Ida | Feet from the | North South line | Feet from the | Eust/We | st line | County |
| I | 22 | 24 | SOUTH | 29 | EAST, | N. J | <i>I.P.M</i> . | | 2329' | SOUTH | 1173' | EAS | T | <i>EDDY</i> |
| | | | | Bo | ottom l | Hole | Locati | on If I | Different I | From Surfac | e | | - 1 | |
| L or lot no. | Section | To | wnship | | Ran | | | | | North/South line | | East/We | st line | County |
| K | 24 | 24 | SOUTH | 29 | EAST, | N. A | И.Р.М. | | 2100' | SOUTH | 2460' | WES | T | EDD Y |
| Dedicated | Acres | Joint | or lafili | Consoli | dation Cod | ic | Order No. | <u> </u> | <u> </u> | ı | L | | · | |
| lo allowa ivision. | ble wil | l be a | ssigned to | this co | mpletio | uni | ril all inter | rests ha | ve been con | solidated or a | non-standard | unit has b | een appro | oved by the |
| | T | | T | | | Τ | | | | | Oi | ERATOR C | ERTIFICA | TION |
| | • | | | ' | | 1 | 1 | | | 1 | / hereby care | g star ste sylven | cion contained | hereos us inner and |
| | 1 | | | - 1 | | 1 | 1 | | 1 | | | - | وكمة اسد براهار | |



Detolet I
1621 N. French Dr. Hobba, Ndd 81340
Florate (575) 393-4161 Faz: (575) 393-0720
Detolet II
811 S. Fiett St., Ariman, Ndd 82310
Florate (737) 748-1231 Fez: (373) 748-9770
Detolet II
1000 Nr. Branco Rond, Astron, Ndd 87410
Florate (735) 334-4170 Faz: (505) 334-6170
Detolet IV
1230 S. Frences Dr., Santo Fa, Ndd 87505
Florate: (505) 476-3460 Faz: (505) 476-3462

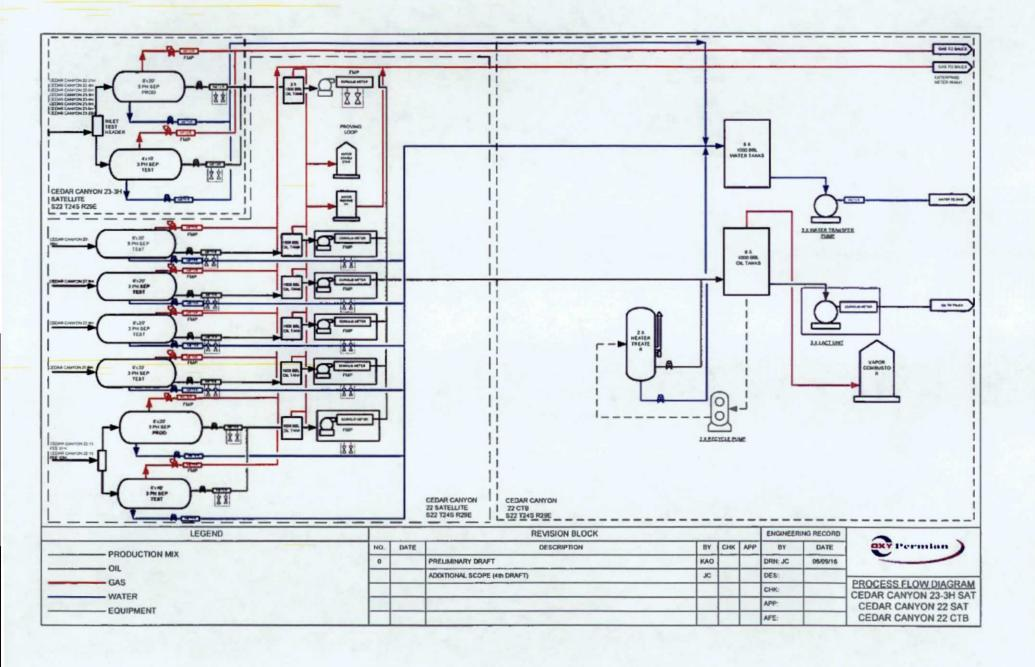
State of New Mexico Energy, Minerals & Natural Resources Department OIL CONSERVATION DIVISION 1220 South St. Francis Dr. Santa Fe, NM 87505

Form C-102 Revised August 1, 2011 Submit one copy to appropriate District Office

☐ AMENDED REPORT

WO# 160223WL-b (KA)

| API Number Pool Code | | | | | | | ACREAGE DEDICATION PLAT Pool Name | | | | | | | |
|---|---|----------------------------|--|---|---------------------------------------|-----------------------|---|--|--|---|--|--|--|--|
| | | | | | | | | | | | | | | |
| Рторе | rty Code | | | | | Property Na | | | | | | /ell Number | | |
| | | | | CEDA. | R CANYO | N "23" | FEDE | RAL COM | | | | 33H | | |
| OGR | ZID No. | | | | | Operator Na | | | | | | Elevation | | |
| | | | | | OX. | Y USA . | INC. | | | | 28 | 947.9' | | |
| | | | | | Sur | face Loca | ation | | | | - | | | |
| L or lot no. | Section | Tov | raship | Ra | og¢ | Lot Idn Fe | et from the | North/South line | Feet from the | East/W | st line | County | | |
| I | 22 | 24 5 | BOUTH | 29 EAST, | N.M.P.M. | | 2344' | SOUTH | 1199' | EAS | T | EDDY | | |
| | <u></u> | | | Bottom | Hole Locat | ion If Di | fferent . | From Surfac | e | | | | | |
| . or lot no. | Section | Tor | ruship | Rei | nge | Lot Idn Fe | et from the | North/South line | Feet from the | East We | et line | Сошну | | |
| K | 24 | 24 5 | SOUTH | 29 EAST, | N. M. P. M. | | 2270' | SOUTH | 2460' | WES | T. | EDDY | | |
| Dedicated | Acres | Joint | or Infili | Consolidation Co | de Order No. | | | | | | | | | |
| | | | | | | | | | | | | | | |
| | | | | | | | | | | | | | | |
| | ble will | be as | signed to | this completio | n until all inte | rests bave | been cor | nsolidated or a | non-standard | unit has l | осси аррі | roved by the | | |
| vision. | | | | | | | | | | | | | | |
| | 7 | | | | | | | | | | | | | |
| | 1 | | | | | | | | 0 | PERATOR | CERTIFIC/ | ATION | | |
| | 1 | | | ı | 1 | ı | i | ı | / Acrety cost | if that the auton | naPér continue | d hours is true and | | |
| | | | | 1 | | | | | | من او د او العبد ا | and the section | hoj, and that the | | |
| | : | — | | | ' - | ' | - | | | | ring maray o | r understad mingraf | | |
| | 1 | | | | | | | | materies an ale | وتأساعه اسط | de proposad da | ه بعضوط خاط هجه | | |
| | 1 | | ļ | 1 | ŀ | j | 1 | ı, | Aur a region | केरों का जाते व | that becation pa | essent in a contract | | |
| | 1 | 15 | 14 | | | 1 , | 4 13 | | - 120 er con | م فاعد و خاند | War werking s | niereni ar to a | | |
| | | | 23 | | - | | 23 24 | | | ing agramme. | _ | | | |
| | 1 | 44 | 2.5 | - 1 | ı | ~ | 24 | 1 | Acceptor of | arread by the dive | nec. | | | |
| SURFAC | E LOCATIO | 366 |] <u>_</u> | j. | | | | | | | | | | |
| | | | 11 1 | JO DEDE | ŧ l | l | BOT | TOU HOLE LOCATIO | | | | | | |
| NEW ME | EXICO EAS | | NEW | OP PERF. MEXICO EAST | | | BOT | TOM HOLE LOCATION | N | | · · · · · · · · · · · · · · · · · · · | - K | | |
| NA(| 3 1927 | डा | NEW N | MEXICO EAST IAD 1927 | | | N | IEW MEXICO EAST | | | | Dect | | |
| NAI Y=43738 X=61320 | 1927 19.73 US 17.27 US | ਸ ਜ | NEW Y=437 X=614 | MEXICO EAST IAD 1927 I318-33 US FT I806-57 US FT | | | Y. | IEW MEXICO EAST NAD 1927 1437353.02 US FT 1622222.77 US FT | N Service | | | Descr | | |
| NA(| 1927 19.73 US 17.27 US | ਸ ਜ | NEW Y=437 X=614 | MEXICO EAST IAD 1927 | | - | Y. | IEW MEXICO EAST | N Service | | | Destr | | |
| NAI Y=43738 X=61320 | 1927 19.73 US 17.27 US | ਸ ਜ | NEW N Y=437 X=614 LAT.: N LONG.: V | MEXICO EAST IAD 1927 I318-33 US FT I806-57 US FT | | - | X- LGN | IEW MEXICO EAST NAD 1927 437353.02 US FT 622222.77 US FT T.: N 32.201783! G: W 103.938193 | N Spinor | | | Detr | | |
| NAI Y=43738 X=61320 | 1927 19.72 US 57.27 US 32.20197 103.9671 | ਸ ਜ | NEW Y=437 X=614 | MEXICO EAST IAD 1927 I318-33 US FT I806-57 US FT | , , , , , , , , , , , , , , , , , , , | | ×××××××××××××××××××××××××××××××××××××× | IEW MEXICO EAST NAD 1927 1937353 02 US FT 62222227 US FT T.: N 32.2017831 G.: W 103.938193 | N Supression Printed Name | | | Detr | | |
| NAI Y=43738 X=61320 | 1927 19.72 US 57.27 US 32.20197 103.9671 | FT FT 12 449 1189' | NEW Y=437 X=614 UAT:: N LONG:: 1 | MEXICO EAST IAD 1927 I318-33 US FT I806-57 US FT | 13'55" 7723 | | X- LON | IEW MEXICO EAST NAD 1927 1937353 02 US FT 622222.77 US FT 7: N 32.2017831 G: W 103.938193 | N Supration Printed Nam E-mail Address | | RTIFICAT | | | |
| NAI Y=43738 X=61320 | 1927 19.72 US 57.27 US 32.20197 103.9671 | FT FT 12 449 | NEW Y=437 X=614 UAT:: N LONG:: 1 | MENICO EAST MED 1927 318.31 US FT 1806.37 US FT | RODUCING AREA | 32' IN AL | X- LON | IEW MEXICO EAST NAD 1927 1937353 02 US FT 62222227 US FT T.: N 32.2017831 G.: W 103.938193 | N Supration Printed Nam E-mail Address SUR | VEYOR CE | | <i>TON</i> | | |
| NAC Y=43738 X=61320 | 1927 19.72 US 57.27 US 32.20197 103.9671 | FT FT 12 449 1189' | NEW Y=437 X=614 UAT:: N LONG:: 1 | MENICO EAST MED 1927 318.31 US FT 1806.37 US FT | RODUCING AREA | 32' IN AL | X- LON | IEW MEXICO EAST NAD 1927 1937353 02 US FT 622222.77 US FT 7: N 32.2017831 G: W 103.938193 | N Supration Printed Name E-mail Address SUR | VEYOR CE | YJAO | TON | | |
| Y=43738 X=6132 | 1927 1947 1972 US 1972 US 1972 US 32.20197 103.9671 | FT FT 12 449 1189' | NEW N Y=437 X=614 | MENICO EAST MED 1927 318.31 US FT 1806.37 US FT | 1 | 32' IN AL | X- LON | IEW MEXICO EAST MAD 1927 1837353 02 US FT 1822227 VIS FT 1822017831 G: W 103.938193 | Printed Nam E-mail Addr SUR / hareby of plat was made by it | VEYOR CE | ALCONO. | TON tog Shown on this factual morneys by, and shat the | | |
| NAC Y=43738 X=61320 | 1927 19.72 US 57.27 US 32.20197 103.9671 | FT FT 12 449 1189' | NEW N Y=437 X=614 LONG.: 1 | MENICO EAST MED 1927 318.31 US FT 1806.37 US FT | RODUCING AREA | 32' IN AL | Y X= LON | IEW MEXICO EAST NAD 1927 1437133.02 US FT 1. N 32.2017831' 0. W 103.938193 | Printed Name E-mail Address SUR I hereby of play was play was play was same if p | VEYOR CE | Sale of the sale o | TON | | |
| Y=43738 X=6132 | 1927 1947 1972 US 1972 US 1972 US 32.20197 103.9671 | 117 449 | NEW NEW AND A STATE OF THE STAT | MENICO EAST MED 1927 318.31 US FT 1806.37 US FT | RODUCING AREA | 32' IN AL | Y X= LON | IEW MEXICO EAST MAD 1927 1837353 02 US FT 1822227 VIS FT 1822017831 G: W 103.938193 | Printed Nam E-mail Addin SUR / hereby o plat was made by in some it p | VEYOR CE | y Judio ny special si to be 5079 | TON by Shown on the faction serves of the fact the case of | | |
| Y=43738 X=6132 | 1927 1947 1972 US 1972 US 1972 US 32.20197 103.9671 | 117 449 | NEW N Y=437 X=614 | MENICO EAST MED 1927 318.31 US FT 1806.37 US FT | RODUCING AREA | 1.32° IN AI | Y X= LON | IEW MEXICO EAST MAD 1927 1837353 02 US FT 1822227 VIS FT 1822017831 G: W 103.938193 | Printed Nam E-mail Address SUR I hareby a plat was made by a same it by | VEYOR CE | 5079 Y 28 | TON by blown on the facult serves for any visit the in any builty. | | |
| Y=43738 X=6132 | 1927 1947 1972 US 1972 US 1972 US 32.20197 103.9671 | 117 449 | NEW NY #431 A LONG: 1 | MENICO EAST MED 1927 318.31 US FT 1806.37 US FT | RODUCING AREA | 32' IN AI | V V X X X X X X X X X X X X X X X X X X | IEW MEXICO EAST MAD 1927 1837353 02 US FT 1822227 VIS FT 1822017831 G: W 103.938193 | Printed Nam E-mail Address SUR I hareby a plat was made by a same it by | VEYOR CE | 5079 Y 28 | TON by blown on this faculat nerves to another the control of the | | |
| Y=43734 X=61321 LAT: N LONG: W | 3 1927 19 27 US 57 27 US 32 20197 103 9671 | 112 112 1449 189' | NEW N 1 4 4 3 7 1 1 1 1 1 1 1 1 1 1 1 1 1 1 1 1 1 1 | MENICO EAST MD 1927 318 33 US FI 4906.37 US FI W 103.9921693 | RODUCING AREA | 32' IN AI | N Vw LA LON | EW MEXICO EAST NAD 1927 1837353.02 US FT 182222227 US FT 18 N 32.2017831 19 N 103.938193 2311 | Printed Nam E-mail Address SUR I hareby a plat was made by a same it by | VEYOR CE | 5079 Y 28 | TON by blown on this faculat nerves to another the control of the | | |
| Y=03734 X=61322 LAT: N LONG: W | 3 1927 19 27 US 57 27 US 32 20 197 103 9671 | 112 112 1449 189' | NEW NY #437 X #4 | MENICO EAST JUNE 1932 US FT VI 32.2017804* VI 103.8621693* MENICO EAST MENICO EAST MENICO EAST | RODUCING AREA | 32' IN AI | N Yw X LA LON | EW MEXICO EAST NAD 1927 1-837353-02 US FT 1: N 32-2017831' G: W 103-938193 23311 23311 | Printed Nam E-mail Address SUR I hareby a plat was made by a same it by | VEYOR CE Selection of the selection of | 5079 SIONAL | TON by blown on the faculal surveys co and that the in a political surveys co and that the in a political surveys construction of the surveys of the sur | | |
| Y=03734 X=61322 LAT: N LONG: W | 3 1927 19 27 US 57 27 US 32 20197 103 9671 | 112 112 1449 189' | NEW NY #437 X #4 | MENICO EAST MENICO EAST MAIN TO THE STATE OF THE STATE | RODUCING AREA | 32' IN AI | X X X X X X X X X X X X X X X X X X X | EW MEXICO EAST NAD 1927 1437353.02 US FT 6222222 79 US FT 7. N 32 2017831 G. W 103.938193 | Printed Name E-mail Addin SUR I hereby of play was parties if parties in p | VEYOR CE Selection of the selection of | 5079 SIONAL | TON by blown on this faculat nerves to another the control of the | | |



Cedar Canyon 23-3H Satellite Well List

All Federal welfs have 12.5% royalty rate

| Lease Number | CA# | Well Name | API | Surface Location | Pool | Oil (bpd) | Gravity | Gas (MSCFD) | BTU/cf | Water (bpd) |
|--|---------|-----------------------------|---------------|-----------------------|--------------------------------|-----------|---------|-------------|--------|-------------|
| NMNM 081586 | | Cedar Canyon 22 Fed 21H | 30-015-43642 | Sec 22, T 24S, R 29 E | Pierce Crossing; Bone Spring E | 1327* | 41 | 1991* | 1000 | 796* |
| NMNM 013996 NMNM081586 | Pending | Cedar Canyon 22 Fed Com 4H | 30-015-43708 | Sec 22, T 24S, R 29 E | Pierce Crossing; Bone Spring E | 1327* | 41 | 1991* | 1000 | 796* |
| NMNM 013996 NMNM081586 | Pending | Cedar Canyon 22 Fed Com 5H | 30-015-43758 | Sec 22, T 24S, R 29 E | Corral Draw Bone Spring | 1327* | 41 | 1991* | 1000 | 796* |
| NMNM 081586 | | Cedar Canyon 23 Fed 3H | 30-015-43290 | Sec 22, T 24S, R 29 E | Plerce Crossing; Bone Spring E | 1503* | 41 | 2792* | 1000 | 902* |
| NMNM 081586 | | Cedar Canyon 23 Fed 4H | 30-015-43281 | Sec 22, T 24S, R 29 E | Pierce Crossing; Bone Spring E | 762 | 42.2 | 1898 | 1000 | 875 |
| NMNM 081586 | | Cedar Canyon 23 Fed 5H | 30-015-43282 | Sec 22, T 245, R 29 E | Plerce Crossing; Bone Spring E | 664 | 43.3 | 1555 | 1000 | 728 |
| NMNM 081586 NMNM093477 NMNM 088138 | Pending | Cedar Canyon 23 Fed Com 6H | Not yet filed | Sec 23, T 24S, R 29 E | Pierce Crossing; Bone Spring E | 1503* | 41 | 2792* | 1000 | 902* |
| NMNM 081586 NMNM093477 NMNM 088138 | | Cedar Canyon 23 Fed Com 33H | Not yet filed | Sec 23, T 245, R 29 E | Pierce Crossing; Bone Spring E | 807* | 46.5 | 1776* | 1000 | 2422* |

^{*}Represents wells not yet drilled, values are esimated

District 1 1625 N. French Drive, Hobbs, NM 88240 District II 811 S. First St., Artesia, NM 88210

District III
1000 Rio Brazos Road, Aztec, NM 87410
District IV
1220 S. St Francis Dr., Santa Fe, NM
87305

State of New Mexico Energy, Minerals and Natural Resources Department

Form C-107-B Revised August 1, 2011

OIL CONSERVATION DIVISION

1220 S. St Francis Drive Santa Fe, New Mexico 87505

Submit the original application to the Santa Fe office with one copy to the appropriate District Office.

| APPLICATION I | <u>FOR SURFACE (</u> | COMMINGLING | (DIVERSE | OWNERSHIP) | |
|---|------------------------------|--|-----------------------------------|---------------------------------------|---------------|
| OPERATOR NAME: OXY US | A INC | | | | |
| OPERATOR ADDRESS: PO BOX | 4294 HOUSTON, TX | 77210 | | | |
| APPLICATION TYPE: | | | | | |
| ☐ Pool Commingling ☐ Lease Commingling | g Pool and Lease Cor | numingling Off-Lease | Storage and Measur | ement (Only if not Surfac | e Commingled) |
| LEASE TYPE: Fee | State | | | | |
| Is this an Amendment to existing Order | | | | | |
| Have the Bureau of Land Management | (BLM) and State Land | office (SLO) been no | tified in writing o | of the proposed comm | ingling |
| <u> </u> | | L COMMINGLIN s with the following in | | | |
| | Gravities / BTU of | Calculated Gravities / | | Calculated Value of | |
| (1) Pool Names and Codes | Non-Commingled Production | BTU of Commingled Production | | Commingled Production | Volumes |
| SEE ATTACHED | | | | | |
| | | 1 | | | |
| | |] | | | |
| | | | | | |
| | | [| | | |
| (3) Has all interest owners been notified b (4) Measurement type: Metering (5) Will commingling decrease the value of | Other (Specify): ALLC | CATION BY WELL TE | ⊠Yes □No ST be why comming! | ing should be approved | |
| | | SE COMMINGLINGS with the following in | | · · · · · · · · · · · · · · · · · · · | |
| (1) Pool Name and Code. (2) Is all production from same source of a | weeks Tyer This | | | | - |
| (2) Is all production from same source of s(3) Has all interest owners been notified by | | | □Yes □N | 0 | |
| (4) Measurement type: Metering | | | | | |
| | (C) POOL and | LEASE COMMIN | GLING | | |
| ! | Please attach sheets | with the following it | oformation | | |
| (1) Complete Sections A and E. | | | | | |
| <u></u> |) OFF-LEASE ST | ODACE and MEA | CHDEMENT | | |
| γ. | | ORAGE and MEA is with the following | | | |
| (1) Is all production from same source of s | | | | | |
| (2) Include proof of notice to all interest or | wners. | | | | |
| (F) AT | DITIONAL INFO | RMATION (for all | application to | mes) | |
| (2) AL | | with the following is | | | |
| (1) A schematic diagram of facility, include | ling legal location. | | | | |
| (2) A plat with lease boundaries showing a | | ons. Include lease numbe | ers if Federal or Sta | te lands are involved. | |
| (3) Lease Names, Lease and Well Number | s, and API Numbers. | | | | |
| I hereby certify that/the information above is | true and complete to the | best of my knowledge an | d belief. | | |
| SIGNATURE: Yaylor St | 50 a | TLE: PRODUCTION EN | | ATE: 6/30/1 | 6 |
| TYPE OR PRINT NAME: TAYLOR STILL | MAN TELEPHONE | NO.: 713-366-5945 | | • | • |

E-MAIL ADDRESS: Taylor_Stillman@oxy.com



OXY USA inc. Box 27670, Houston, TX 77227-7570

Phone (713) 350-4816 Fax (713) 985-4942 Jeremy_Hurphrey@oxy.com

Jeremy D. Murphrey, CPL Land Regotistor Sr.

June 27, 2018

RE:

Commingle Application for: Cedar Canyon 22 CTB

To Whom It May Concern:

OXY USA Inc., as Operator, will be filing applications with the New Mexico Oil Conservation Division and the Bureau of Land Management for approval of the above mentioned commingle project.

This letter serves as notice that the operator and interest owners are identical for the wells listed below in the North Half of the South Half Section 23 and the North Half of the Southwest Quarter of Section 24, Township 24 South, Range 28 East, Eddy County, New Mexico:

Cedar Canyon 23 Fed Com #6H Cedar Canyon 23 Fed Com #33H

Best Regards

OXY USA Inc.

APPLICATION FOR POOL LEASE COMMINGLE, OFF-LEASE MEASUREMENT, SALES, & STORAGE, Comminging proposal for Cedar Canyon 23-3H Satellite

OXY USA INC is requesting approval for Pool Lease Commingle, and Off-lease Measurement, Storage & Sales for wells located on the attached spreadsheet. A map showing surface hole locations and laterals for each of the wells is also attached.

Oil & Gas metering:

Incoming wells will be routed to the 3 phase production separator at the satellite facility located at Cedar Canyon 23-3H well pad at 32.202503,-103.963914. The production separator will be equipped with a gas orifice meter (S/N*), oil turbine meter with prover loops (S/N*) and water turbine (S/N*) meters. There will also be a test separator at the satellite facility equipped with a gas orifice meter (S/N*), oil turbine meter with prover loops (S/N*) and water turbine (S/N*) meters.

Oxy proposes to allocate production by well test. The wells are located on multiple Federal leases and CA's that are all 12.5% royalty. There is diverse Wi & ORRI amongst some of the wells as outlined on the attached ownership list spreadsheet. Notice will be provided to all affected parties as per attached notice list. Wells are expected to decline below their top allowable within the first 4 months of production. Furthermore, the estimated percent of decline after 6 months is between 54-65%.

Gas meter on production separator S/N* & on test separator S/N*located at the satellite facility will serve as custody transfer point (Facility Measurement Point) for the purposes of royalty payment. Gas production from the 23-3H satellite facility will then be routed to Enterprise sales meter (S/N: 68841), located at 32.222, -103.974.

Oil production from the 23-3H satellite facility will be further metered off-lease, through a Coriolis meter (5/N*), located at the Cedar Canyon 22 central satellite facility. This Coriolis meter will serve as custody transfer point (FMP) for the purposes of Federal royalty payment.

Water production will be routed to the Cedar Canyon 22 CTB and then sent to the Cedar Canyon Salt Water Disposal Distribution system, where it will flow to the nearest SWD which has capacity to accept water. Salt Water Disposals tied to this SWD include the Cedar Canyon 28 Federal 4 SWD, Cedar Canyon 15 SWD. Riverbend Federal 8 SWD, Harroun 15-3 SWD and Cedar Canyon 16-3.

Meters will be proved and calibrated according to current API, NMOCD and BLM standards.

Process and Flow Descriptions:

The flow of production is shown in detail on the enclosed facility diagram. Also enclosed is a map detailing the lease boundaries, well surface hole locations and laterals. Commingling this production is the most effective means of producing the reserves and will not result in reduced royalty or improper measurement of production.

OXY USA INC understands the requested approval will not constitute the granting of any right-of-way or construction rights not granted by the lease instrument. These applications will be submitted separately for approval per NMOCD and BLM regulations.

The working interest, royalty interest and overriding royalty interest owners have been notified of this proposal by certified mail (see attached).

Signed:

Printed Name: Paylor Stillma
Title: Production Engineer

Date: 06/30/2016

Form 3160-5 (August 2007)

UNITED STATES DEPARTMENT OF THE INTERIOR BUREAU OF LAND MANAGEMENT

FORM APPROVED OMB NO. 1004-0135 Expires: July 31, 2010

| SUNDRY Do not use the abandoned we | | Lease Serial No. MultipleSee Attached If Indian, Allottee or Tribe Name | | | | | |
|--|--|---|---|--|---|---|--|
| SUBMIT IN TRI | PLICATE - Other instruc | tions on rev | erse side. | | 7. If Unit or CA/Agre MultipleSee A | ement, Name and/or No. ttached | |
| 1 Type of Well | | | | | 8. Well Name and No. MultipleSee Atta | | |
| ✓ Oil Well ☐ Gas Well ☐ Oth 2 Name of Operator | | TAYLOR ST | II I BAA NI | | 9. API Well No. | | |
| OXY USA INCORPORATED | E-Mail: Taylor_Still | man@oxy.con | icelvian | | MultipleSee A | ttached | |
| 3a. Address 5 GREENWAY PLAZA SUITE HOUSTON, TX 77046-0521 | 110 | 3b. Phone No Ph: 713-36 | . (include area code) 6-5945 | | 10. Field and Pool, or MultipleSee A | Exploratory ttached | |
| 4. Location of Well (Footage, Sec., T | ., R., M., or Survey Description) | | | | 11. County or Parish, | and State | |
| Multiple—See Attached | | | | | EDDY COUNT | /, NM | |
| 12. CHECK APPI | ROPRIATE BOX(ES) TO | INDICATE | NATURE OF 1 | NOTICE, R | EPORT, OR OTHE | R DATA | |
| · TYPE OF SUBMISSION | | | TYPE OI | F ACTION | | | |
| ✓ Notice of Intent | ☐ Acidize | □ Dee | pen | ☐ Produc | tion (Start/Resume) | ☐ Water Shut-Off | |
| | ☐ Alter Casing | ☐ Frac | ture Treat | □ Reclam | ation | □ Well Integrity | |
| ☐ Subsequent Report | □ Casing Repair | □ New | Construction | □ Recom | plete | Other | |
| ☐ Final Abandonment Notice | ☐ Change Plans | Plug | and Abandon | □ Tempor | rarily Abandon | Surface Commingling | |
| | ☐ Convert to Injection ☐ Plug Back ☐ Water Disposal | | | | | | |
| 13. Describe Proposed or Completed Ope If the proposal is to deepen directions Attach the Bond under which the wor following completion of the involved testing has been completed. Final Attach the site is ready for following completion of the involved testing has been completed. Final Attach the site is ready for following the lateral for wells in case of the wells is Oil & Gas metering: Incoming wells will be routed that Cedar Canyon 23-3H well provided the graph of the wells as orifice meter (S/N*) (S/N*) meters. There will also orifice meter (S/N*), oil turbine | ally or recomplete horizontally, it will be performed or provide to operations. If the operation respondent Notices shall be file inal inspection.) pproval for Pool Lease Constructed attached spreadsheet. And also attached. To the 3 phase production and at 32,202503,-103,963, oil turbine meter with probe a test separator at the element of the service of the serv | give subsurface the Bond No. or ults in a multiple d only after all commingle, an map showing separator at 3914. The pr over loops (S satellite facil (S/N*) and wa | locations and measurable file with BLM/BIA completion or recoverequirements, included Off-lease Measurface hole location separation separation and water turbine (S/Nitable). | ired and true vi. Required su Required su mpletion in a ing reclamatio surement, S cations and ity located ity located tor will be even a gas *) meters. | ertical depths of all pertin beequent reports shall be new interval, a Form 316 n, have been completed, Storage & | ent markers and zones. filed within 30 days 0-4 shall be filed once | |
| | #2 Electronic Submission For OXY USA nmitted to AFMSS for proce | INCORPORA | TED, sent to the SCILLA PEREZ or | Carlsbad | (16PP1614SE) | | |
| Signature (Electronic S | | | Date 06/30/2 | 016 | | | |
| Organico (Electronic S | THIS SPACE FO | R FEDERA | | | SE | | |
| | - | | | | | | |
| _Approved By_DUNCAN WHITLOC | K | | TitleTECHNIC/ | AL LPET. | | Date 08/25/2016 | |
| Conditions of approval, if any, are attached certify that the applicant holds legal or equivalent would entitle the applicant to conduct the conduction of t | itable title to those rights in the | | Office Carlebac | | | | |

Title 18 U.S.C. Section 1001 and Title 43 U.S.C. Section 1212, make it a crime for any person knowingly and willfully to make to any department or agency of the United States any false, fictitious or fraudulent statements or representations as to any matter within its jurisdiction.

Cedar Canyon 23-3H Satellite Ownership

All Federal wells have 12.5% royalty rate

| Lease Number | CA# | Well Name | API | Surface Location | Pool | Oil (bpd) | Gravity | Gas (MSCFD) | BTU/cf | Water (bpd) | Ownership |
|--------------|---------|-----------------------------|---------------|-----------------------|--------------------------------|-----------|---------|-------------|--------|-------------|-----------|
| NMNM 081586 | | Cedar Canyon 22 Fed 21H | 30-015-43642 | Sec 22, T 245, R 29 E | Pierce Crossing: Bone Spring E | 1327* | 41 | 1991* | 1000 | 796° | Identical |
| | | | | | | | | | | • | |
| NMNM | | | | | | | | | į | | |
| 013996 | Pending | Cedar Canyon 22 Fed Com 4H | 30-015-43708 | Sec 22, T 245, R 29 E | Pierce Crossing; Bone Spring E | 1327* | 41 | 1991* | 1000 | 796* | |
| NMNM081586 | | | | | | | | | | : | l |
| NMNM | | | | | | | | | | | Identical |
| 013996 | Pending | Cedar Canyon 22 Fed Com 5H | 30-015-43758 | Sec 22, T 245, R 29 E | Corral Draw Bone Spring | 1327* | 41 | 1991* | 1000 | 796* | |
| NMNM081586 | | | | | - | | |] | | | |
| | | | | | | | | | • | | |
| NMNM 081586 | | Cedar Canyon 23 Fed 3H | 30-015-43290 | Sec 22, T 24S, R 29 E | Pierce Crossing; Bone Spring E | 1503° | 41 | 2792* | 1000 | 902* | <u> </u> |
| NMNM 081586 | | Cedar Canyon 23 Fed 4H | 30-015-43281 | Sec 22, T 24S, R 29 E | Pierce Crossing: Bone Spring E | 762 | 42.2 | 1898 | 1000 | 875 | Identical |
| NMNM 081586 | | Cedar Canyon 23 Fed 5H | 30-015-43282 | Sec 22, T 245, R 29 E | Pierce Crossing; Bone Spring E | 664 | 43.3 | 1555 | 1000 | 728 | 1 |
| | | | | | | | | | • | | <u> </u> |
| NMNM | | | | | | | | | | | |
| 081586 | | | | | | | | | | | |
| NMNM093477 | Pending | Cedar Canyon 23 Fed Com 6H | Not yet filed | Sec 23, T 24S, R 29 E | Pierce Crossing; Bone Spring E | 1503* | 41 | 2792* | 1000 | 902* | |
| NMNM | | | | | | | | | | | ŀ |
| 088138 | | | | | | | | | | | |
| MMMM | | | | | | | | | | | Identical |
| 081586 | | | | | | | | | | | ł |
| NMNM093477 | Pending | Cedar Canyon 23 Fed Com 33H | Not yet filed | Sec 23, T 24S, R 29 E | Pierce Crossing; Bone Spring E | 807* | 46.5 | 1776* | 1000 | 2422* | 1 |
| MMMM | | | | | · - | | | | | | |
| 088138 | | | | | | l | | | [| | |

^{*}Represents wells not yet drilled, values are esimated

(MASS) Serial Register Page

01 02-25-1920;041STAT0437;30USC181ETSEQ

Case Type 311211: O&G LSE SIMO PUBLIC LAND Commodity 459: OIL & GAS

11/12/2015

Case Disposition: AUTHORIZED

Run Date:

Total Acres

Serial Number

12:33 PM

Page 1 of 3

1,400.000 NMNM- - 094651

Run Time:

Serial Number: NMNM -- 094651

| Name & Address | | - X - X - X - X - X - X - X - X - X - X | Int Rel | % Interest |
|----------------------|--------------------------|---|------------------|---------------|
| OXY USA INC | PO BOX 27570 | HOUSTON TX 772277570 | LESSEE | 100.000000000 |
| OXY USA INC | PO BOX 27570 | HOUSTON TX 772277570 | OPERATING RIGHTS | 0.000000000 |
| OXY USA INC | 5 GREENWAY PLZ #110 | HOUSTON TX 770460521 | OPERATING RIGHTS | 0.000000000 |
| PHILLIPS 66 NAT GAS | 4001 PENBROOK #324 | ODESSA TX 79762 | OPERATING RIGHTS | 0.000000000 |
| PXP PRODUCING CO LLC | 717 TEXAS ST STE 2100 | HOUSTON TX 770022753 | OPERATING RIGHTS | 0.000000000 |
| RIVERHILL ENERGY CO | PO BOX 2726 | MIDLAND TX 797022726 | OPERATING RIGHTS | 0.000000000 |
| SIETE OIL & GAS CORP | BOX 2523 | ROSWELL NM 882022523 | OPERATING RIGHTS | 0.000000000 |
| SM ENERGY CO | 1775 SHERMAN ST STE 1200 | DENVER CO 802031100 | OPERATING RIGHTS | 0.000000000 |

Serial Number: NMNM -- - 094651

| Mer Twp Rng Sec | STyp | SNr Suff Subdivision | District/Field Office | County | Mgmt Agency |
|--------------------|------|----------------------|-----------------------|--------|---------------------|
| 23 02405 0290E 017 | ALIQ | 525W,NESE: | CARLSBAD FIELD OFFICE | EDDY | BUREAU OF LAND MGMT |
| 23 02405 0290E 027 | ALIQ | SWNE,S2NW,S2; | CARLSBAD FIELD OFFICE | EDDY | BUREAU OF LAND MGMT |
| 23 02405 0290E 028 | ALIQ | S2NE,W2.SE; | CARLSBAD FIELD OFFICE | EDDY | BUREAU OF LAND MGMT |
| 23 02405 0290E 029 | ALIQ | SENE.W2NE,NW; | CARLSBAD FIELD OFFICE | EDDY | BUREAU OF LAND MGMT |

Serial Number: NMNM-- - 094651

| Act Date | Code | Action | Action Remark | Pending Office |
|------------|------|--------------------------|------------------------|----------------|
| 09/24/1972 | 387 | CASE ESTABLISHED | SPAR54; | |
| 09/25/1972 | 998 | DRAWING HELD | | |
| 12/01/1972 | 496 | FUND CODE | 05;145003 | |
| 12/01/1972 | 530 | RLTY RATE - 12 1/2% | | |
| 12/01/1972 | 868 | EFFECTIVE DATE | | |
| 01/23/1995 | 553 | CASE CREATED BY ASGN | OUT OF NMMM172241 | |
| 01/23/1995 | 932 | TRF OPER RGTS FILED | SIETE/POGO | |
| 01/23/1995 | 974 | AUTOMATED RECOPD VERIF | 9CO/JV | |
| 02/08/1995 | 600 | RECORDS NOTED | | |
| 02/23/1995 | 963 | CASE MICROFILMED/SCANNED | JDS | |
| 04/19/1995 | 933 | TRF OPER RGTS APPROVED | EFF 02/01/95; | |
| 04/19/1995 | 974 | AUTOMATED RECORD VERIF | MV/MV | |
| 09/20/1995 | 575 | APD FILED | | |
| 10/03/1995 | 575 | APD FILED | | |
| 10/19/1995 | 575 | APD FILED | | |
| 11/13/1995 | 084 | PENTAL RECEIVED BY ONRR | \$700.00;21/0000000283 | |
| 11/13/1995 | 576 | APD APPROVED | #1 CEDAR CANYON "28" | |
| 11/13/1995 | 576 | APD APPROVED | #2 CEDAR CANYON "27" | |
| 11/13/1995 | 576 | APD APPROVED | #2 CEDAR CANYON "28" | |
| 11/13/1995 | 576 | APD APPROVED | #3 CEDAR CANYON "29" | |
| 11/29/1995 | 576 | APD APPROVED | 1 FEDERAL 17 | |
| 12/29/1995 | 650 | HELD BY PROD - ACTUAL | /1/ | |
| 03/06/1996 | 576 | APD APPROVED | 3-CEDAP CANYON 27 FED | |
| 03/07/1996 | 576 | APD APPROVED | 1-CEDAP CANYON 29 FED | |
| 05/13/1996 | 643 | PRODUCTION DETERMINATION | /1/ | |
| 05/13/1996 | 658 | MEMO OF 1ST PROD-ACTUAL | /1/1; | |
| 07/08/1996 | 932 | TRF OPER PGTS FILED | SIETE/ST MARY LAND | |

| DATEIN | SUSPENSE | ENGINEER | LOGGED IN | TYPE | АРР НО. |
|--------|----------|----------|-----------|------|---------|
| | | | | | |

ABOVE THIS LINE FOR DIVISION USE ONLY

NEW MEXICO OIL CONSERVATION DIVISION

- Engineering Bureau -1220 South St. Francis Drive, Santa Fe. NM 87505



| | | 1220 South | St. Francis Dr | ive, Santa Fe, NM | 87505 | | |
|-------|---------------------|---|--|--|---|---|------------|
| | | ADMINIS' | TRATIVE | APPLICAT | ION CHE | CKLIST | |
| 7 | THIS CHECKLIST IS M | | | E APPLICATIONS FOR SSING AT THE DIVISIO | | DIVISION RULES AND R | EGULATIONS |
| Appli | [DHC-Down (PC-Po | ici indard Location) inhole Comming iol Commingling [WFX-Waterfloo [SWD-Salt | [NSP-Non-Str ling] [CTB-L j] [OLS - Off id Expansion] Water Dispos | andard Proration .ease Comminglir -Lease Storage] [PMX-Pressure ai] [IPI-Injection | Unit] [SD-Sir lg] [PLC-Po [OLM-Off-Lo Maintenanco n Pressure In | nuitaneous Dedicat ol/Lease Commingli pase Measurement] p Expansion] | ing] |
| [1] | TYPE OF AP | | | Which Apply for | • • | | |
| | [A] | | acing Unit - Si | multaneous Dedic SD | ation | | |
| | | One Only for [| | | | | |
| | [B] | | - Storage - Me | PLC PC | ⊠ ols (| ⊠ OLM | |
| | [C] | | | re Increase - Enha SWD IPI | | | |
| | [D] | Other: Specify | <i></i> | | | | |
| [2] | NOTIFICAT: [A] | | | k Those Which A erriding Royalty | | | |
| | [B] | Offset O | perators, Lease | holders or Surface | Owner | | |
| | [C] | Applicat | ion is One Whi | ch Requires Publi | shed Legal N | otice | |
| | [D] | . Notificat | ion and/or Con | current Approval | by BLM or Si ds, State Land Office | LO | |
| | (E) | ⊠ For all of | the above, Pro | of of Notification | or Publicatio | n is Attached, and/or | , |
| | [F] | ☐ Waivers | are Attached | | | | |
| [3] | | CURATE AND ATION INDICA | | | N REQUIRI | ED TO PROCESS 1 | ГНЕ ТҮРЕ |
| | oval is accurate a | nd complete to | the best of my | | understand ti | is application for adm nat no action will be ion. | |
| | Note | : Statement must i | pe completed by a | en Individual with ma | n agerial and/or : | supervisory capacity. | |
| | LOR STILLMAN | | Tayler _ | Steeman | PRODUCT | TION ENGINEER | 4/30/14 |
| rant | or Type Name | Sig | indie (| | • | STILLMAN@OXY.CO | M |



OXY USA Inc. Box 27570, Houston, TX 77227-7570

Jeremy D. Nurphrey, CPL Phone (713) 350-4816
Land Negotiator Sr. Fax (713) 985-4942
Jeremy_Musphrey@exp.com

June 27, 2016

RE:

Commingle Application for: Cedar Canyon 22 CTB

To Whom It May Concern:

OXY USA Inc., as Operator, will be filing applications with the New Mexico Oil Conservation Division and the Bureau of Land Management for approval of the above mentioned commingle project.

This letter serves as notice that the operator and interest owners are identical for the wells fisted below in the North Half of Section 23 and the Northwest Quarter of Section 24, Township 24 South, Range 29 East, Eddy County, New Mexico:

Cedar Canyon 23 Fed #3H Cedar Canyon 23 Fed #4H Cedar Canyon 23 Fed #5H

Best Regards

OXY USA Inc.



OXY USA Inc. 80x 27570, Houston, TX 77227-7570

Phone (713) 350-4816 Fax (713) 985-4942 Jerenty_Murphrey@cxy.com

June 27, 2016

RE:

Commingle Application for: Cedar Canyon 22 CTB

To Whom It May Concern:

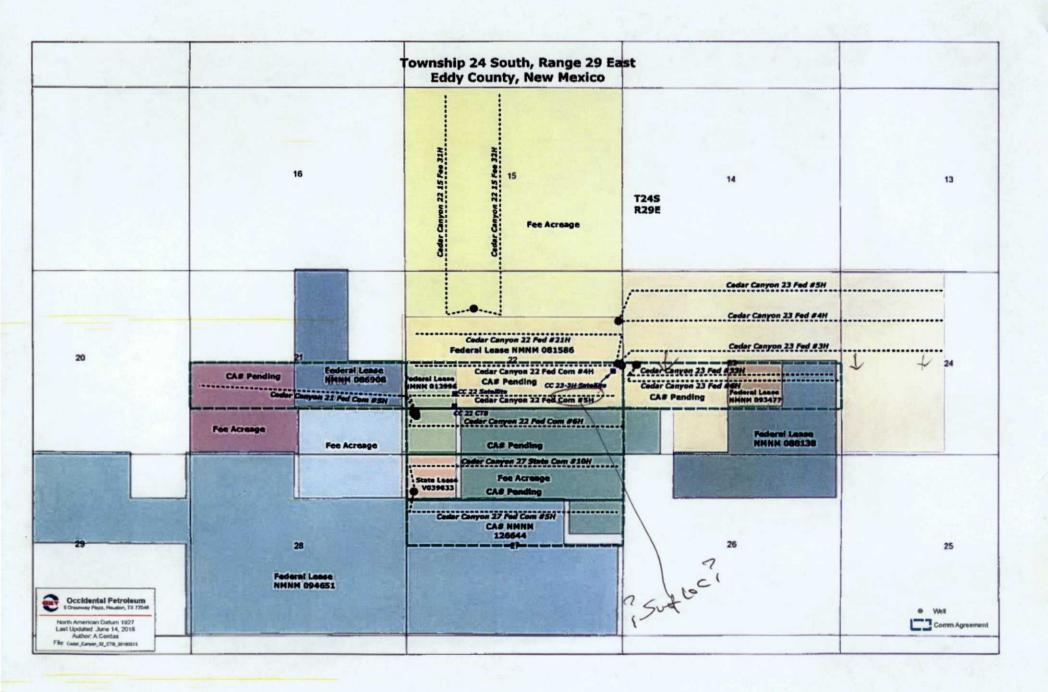
OXY USA Inc., as Operator, will be filing applications with the New Mexico Oil Conservation Division and the Bureau of Land Management for approval of the above mentioned commingle project.

This letter serves as notice that the operator and interest owners are identical for the wells listed below in the North Half of the South Half of Section 22, Township 24 South, Range 29 East, Eddy County, New Mexico:

Cedar Canyon 22 Fed Com #4H Cedar Canyon 22 Fed Com #5H

Best Regards

OXY USA Inc.



Certified Mail Tracking No.

| Entity Name | Address | CITY | STATE | ZIP | Tracking No |
|---------------------------------------|-----------------------------|--------------|-------|-------|----------------------|
| Mobil Producing | PO BOX 951027 | DALLAS | ΤX | 77252 | 70141820000027150066 |
| GD McKinney INVESTMENTS LP | 300 N MARIENFELD SUITE 1100 | MIDLAND | ΤX | 79701 | 70141820000007323008 |
| Wayne/Linda Newkumet | PO BOX 11330 | MIDLAND | ΤX | 79702 | 70141820000007323015 |
| B. Jack Reed | 506 CHARISMATIC | MIDLAND | ΤX | 79705 | 70141820000007323022 |
| Gerald A. Hancock | 4200 FAIRWOOD | MIDLAND | TX | 79707 | 70141820000007323039 |
| DRW Energy, LLC | 4107 TANFORAN | MIDLAND | TX | 79707 | 70141820000007323046 |
| Beryl Oil & Gas, LP | 6707 PEBBLE COURT | MIDLAND | TX | 79707 | 70141820000007323053 |
| M'Lissa L .McKinney Schoening | 300 N MARIENFELD SUITE 1100 | MIDLAND | TX | 79701 | 70141820000007323060 |
| Sharbro Oil Ltd. Co. | PO BOX 840 | ARTESIA | NM | 88211 | 70141820000007323077 |
| Rutter Wilbanks Corp. | PO BOX 3186 | MIDLAND | TX | 79701 | 70141820000007323084 |
| Fina Oil and Chemical Company | PO BOX 301105 | DALLAS | TX | 75303 | 70141820000007323091 |
| Curtis A .Anderson & Edna I .Andersoi | 9314 CHERRY BROOK LANE | FRISCO | TX | 75033 | 70141820000007323107 |
| John S .Tittl | 7304 VALENCIA GROVE COURT | FORT WORTH | ΤX | 76132 | 70141820000007323121 |
| Michael A. Kulenguski | 279 JONES MT ROAD | MADISON | VA | 22727 | 70141820000007323114 |
| MAP000+NET | P.O. BOX 268946 | OKLAHOMA CIT | ОК | 73126 | 70141820000007323138 |
| The Roach Foundation | 777 TAYLOR ST PII-J | FORT WORTH | TX | 76102 | 70141820000007323145 |
| Kimbell Art Foundation | 301 COMMERCE ST SUITE 2300 | FORT WORTH | TX | 76102 | 70141820000007323152 |
| Bill Burton* | 301 COMMERCE ST SUITE 2900 | FORT WORTH | TX | 76102 | 70141820000007323169 |
| Ben J. Fortson, III, Children's Trust | P O BOX 29 | FORT WORTH | ΤX | 76101 | 70141820000007323176 |
| Robert C .Grable | 201 MAIN STREET | FORT WORTH | TX | 76102 | 70141820000007323183 |
| MWB 1998 Trust | 301 COMMERCE ST STE 2900 | FORT WORTH | TX | 76102 | 70141820000007323190 |
| CCB 1998 Trust | 301 COMMERCE STREET | FORT WORTH | TX | 76102 | 70141820000007323206 |
| DCB 1998 Trust | 301 COMMERCE STREET | FORT WORTH | тх | 76102 | 70141820000007323213 |
| Sundance Minerals I | P O BOX 17744 | FORT WORTH | TX | 76102 | 70141820000007323220 |
| BOYT,ERIC D | P O BOX 2602 | MIDLAND | TX | 79702 | 70141820000007323237 |
| HANTTULA, JUDITH GENE | 3704 SAN GABRIEL AVENUE | FRISCO | TΧ | 75033 | 70141820000007323244 |
| HARROUN IRREV TRUST, DOROTHY S | P O BOX 3480 | OMAHA | NE | 68103 | 70141820000007323251 |
| HARROUN REV TRUST, D STUART | 515 TRES LAGUNAS LANE NE | ALBUQUERQUE | NM | 87113 | 70141820000007321578 |
| J M MINERAL & LAND CO INC | P O BOX 1015 | MIDLAND | TX | 79702 | 70141820000007321585 |
| KEENE,TARA L | 18700 COLUNS STREET | TARZANA | CA | 91356 | 70141820000007321592 |
| MAGNOLIA ROYALTY COMPANY INC | P O BOX 10703 | MIDLAND | ΤX | 79702 | 70141820000007321608 |
| NEAL, JEFFREY CASWELL | 1311 DOEPP DRIVE | CARLSBAD | NM | 88220 | 70141820000007321615 |
| NELMS,PIPER L | 18706 COLLIN ST | TARZANA | CA | 91356 | 70141820000007321622 |
| SOFTSEARCH INVESTMENT LP | P O BOX 89 | ABILENE | TX | 79604 | 70141820000007321639 |
| SOFTVEST MANAGEMENT LP | P O BOX 89 | ABILENE | TX | 79604 | 70141820000007321646 |

Certified Mail Tracking No.

| VOGT TRUST, ANDREW AND JANET | 13404 PIEDRA GRANDE PLACE NE | ALBUQUERQUE | NM | 87111 | 70141820000007321653 |
|------------------------------------|------------------------------|--------------|------|-------|----------------------|
| WALKER III,HERMAN CLIFFORD | P O BOX 10135 | MIDLAND | TX | 79702 | 70141820000007321660 |
| ANDERSON AND, CURTIS A | 9314 CHERRY BROOK LANE | FRISCO | TX . | 75033 | 70141820000007321677 |
| BURTON, WILLIAM K | 301 COMMERCE ST SUITE 2900 | FORT WORTH | TX : | 76102 | 70141820000007321684 |
| FORTSON III CHILDRENS TRUST, BEN J | P O BOX 29 | FORT WORTH | TX _ | 76101 | 70141820000007321691 |
| GRABLE, ROBERT C | 201 MAIN STREET | FORT WORTH | TΧ | 76102 | 70141820000007321707 |
| MAPOO-NET TX GENERAL PARTNERSH | P.O. BOX 268946 | OKLAHOMA CIT | ОК | 73126 | 70141820000007321714 |
| PENROC OIL CORPORATION | P O BOX 2769 | HOBBS | NM | 88241 | 70141820000007321721 |
| ROACH FOUNDATION INC | 777 TAYLOR ST PII-J | FORT WORTH | TX | 76102 | 70141820000007321738 |
| RUTTER & WILBANKS CORPORATION | BOX 3186 | MIDLAND | TΧ | 79701 | 70141820000007321745 |
| BERYL OIL AND GAS LP | 6707 PEBBLE COURT | MIDLAND | TX | 79707 | 70141820000007321752 |
| DRW ENERGY LLC | 4107 TANFORAN | MIDLAND | ΤX | 79707 | 70141820000007321769 |
| LEOPARD PETROLEUM LP | 4200 FAIRWOOD PL | MIDLAND | TX | 79707 | 70141820000007321776 |
| MOBIL PRODUCING TEXAS & | 4500 DACOMA ST. CORP-BH3-212 | HOUSTON | TX | 77092 | 70141820000007321783 |
| NEWKUMET,WAYNE & LINDA | PO BOX 11330 | MIDLAND | TX | 79702 | 70141820000007321790 |
| REED,B JACK | 506 CHARISMATIC | MIDLAND | ΤX | 79705 | 70141820000007321806 |
| SCHOENING,M'LISSA M | 300 N MARIENFELD STE 1100 | MIDLAND | TΧ | 79701 | 70141820000007321813 |
| | | | | | |

Run Time: 12:12 PM

Page 1 of 3

Run Date:

11/12/2015

01 12-22-1987;101STAT1330;30USC181 ET SE

(MASS) Serial Register Page

Total Acres

Serial Number

Case Type 312021: O&G LSE COMP PD -1987

Commodity 459: OIL & GAS Case Disposition: AUTHORIZED 1,040.000 NMNM--- 081586

Serial Number: NMNM -- - 081586

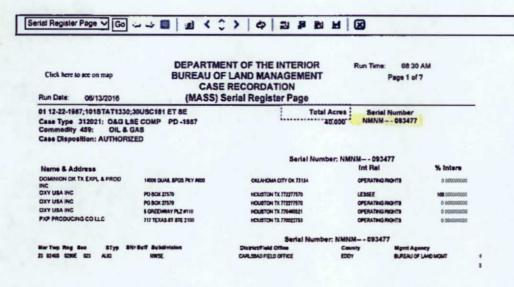
| Name & Address | | | Int Rel | % Interest |
|-----------------------------------|---------------------------|-------------------------|------------------|---------------|
| DOMINION OK TX EXPL & PROD INC | 14000 QUAIL SPGS PKY #600 | OKLAHOMA CITY OK 73134 | OPERATING RIGHTS | 0.000000000 |
| FORTSON OIL CO | 301 COMMERCE #3301 | FORT WORTH TX 761024133 | OPERATING RIGHTS | 0.000000000 |
| OXY USA INC | PO BOX 27570 | HOUSTON TX 772277570 | LESSEE | 100.000000000 |
| OXY USA INC | PO BOX 27570 | HOUSTON TX 772277570 | OPERATING RIGHTS | 0.000000000 |
| OXY USA INC | 5 GREENWAY PLZ #110 | HOUSTON TX 770460521 | OPERATING RIGHTS | 0.000000000 |
| PXP PRODUCING CO LLC | 717 TEXAS ST STE 2100 | HOUSTON TX 770022753 | OPERATING RIGHTS | 0.000000000 |

Serial Number: NMNM -- - 081586

| Mer Twp Rng Sec | STyp | SNr Suff Subdivision | District/Field Office | County | Mgmt Agency |
|--------------------|------|----------------------|-----------------------|--------|---------------------|
| 23 02405 0290E 022 | ALIQ | S2N2,NESW,N2SE; | CARLSBAD FIELD OFFICE | EDDY | BUREAU OF LAND MGMT |
| 23 02405 0290E 023 | ALIQ | N2,N2SW,SESW; | CARLSBAD FIELD OFFICE | EDDY | BUREAU OF LAND MGMT |
| 23 02405 0290E 024 | ALIQ | W2; | CARLSBAD FIELD OFFICE | EDDY | BUREAU OF LAND MGMT |

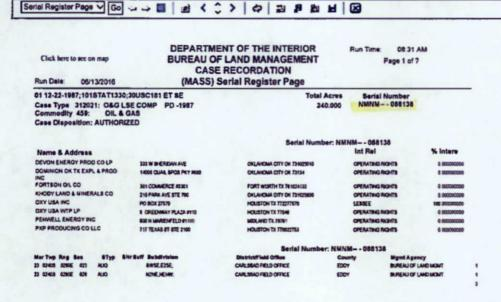
Serial Number: NMNM- - 081586

| Act Date | Code | Action | Action Remark | Pending Office |
|------------|------|--------------------------|-----------------------|----------------|
| 04/18/1989 | 387 | CASE ESTABLISHED | PARCEL #227 | |
| 04/19/1989 | 191 | SALE HELD | | |
| 04/19/1999 | 267 | BID RECEIVED | \$260000.00; | |
| 04/19/1989 | 392 | MONIES RECEIVED | \$2080.00; | |
| 04/20/1989 | 111 | RENTAL RECEIVED | \$1560.00;1YR/89-90 | |
| 04/20/1989 | 392 | MONIES RECEIVED | \$257920.00; | |
| 05/23/1989 | 237 | LEASE ISSUED | | |
| 05/23/1989 | 974 | AUTGMATED RECORD VERIF | MLO/LO | |
| 06/01/1989 | 496 | FUND CODE | 05;145003 | |
| 06/01/1999 | 530 | RLTY RATE - 12 1/2% | | |
| 06/01/1989 | 868 | EFFECTIVE DATE | | |
| 06/01/1989 | 909 | BOILD ACCEPTED | EFF 07/24/78;WY0405 | |
| 06/14/1989 | 600 | RECORDS NOTED | | |
| 06/14/1989 | 963 | CASE MICROFILMED/SCANNED | CNUM 566,665 | |
| 05/07/1990 | 111 | RENTAL RECEIVED | \$1560.00:21/2765 | |
| 11/07/1990 | 932 | TRF OPER PGTS FILED | COLLINS&WARE/FORTSON | |
| 11/08/1990 | 899 | TRF OF ORR FILED | (1) | |
| 11/08/1990 | 899 | TRE OF ORP FILED | (2) | |
| 01/28/1991 | 933 | TRE OPER RGTS APPROVED | EFF 12/01/90; | |
| 01/28/1991 | 974 | AUTOMATED RECORD VERIF | MRR/JLV | |
| 03/25/1991 | 932 | TRF OPER RGTS FILED | CORTEZ/COLLINS & WARE | |
| 04/12/1991 | 111 | PENTAL RECEIVED | \$1560.00;21/4774 | |
| 05/22/1991 | 933 | TRF OPER RGTS APPROVED | EFF 04/01/91; | |
| 05/22/1991 | 974 | AUTOMATED PECORD VERIF | ST/CG | |
| 08/19/1991 | 899 | TRF OF ORR FILED | | |
| 05/17/1993 | 111 | PENTAL RECEIVED | \$1560.00;21/1117 | |
| 03/10/1994 | 575 | APD FILED | COLLINS & WARE INC | |
| 04/11/1994 | 084 | PENTAL RECEIVED BY ONRR | \$2080.00;21/1013 | |
| 04/26/1994 | 575 | APD FILED | POGO PROD CO | |



| | | | Serial Nu | mber: NMNM 093477 | | | |
|--------------|------|---------------------------|-----------------------|-------------------|------|------|-----|
| Act Date | Code | Action | Action Remar | Pending Offic | | | |
| GITTE BLATTE | 261 | Charles And And And | 7407040 | | 1994 | 07 | 19 |
| 07/20/1994 | 191 | SALE WELD | | | 1996 | 0.7 | 20 |
| 07/20/1994 | 247 | BID RECEIVED | 331600.00/ | | 1794 | 07 | 20 |
| 07/20/1994 | 392 | HONIES RECEIVED | A31400.00; | | 1914 | 27 | 20 |
| 08/17/1994 | 237 | LEASE ISSUED | | | 1996 | 0.8 | 17 |
| 06/17/1994 | 978 | AUTOHNIED RECORD VEXIF | ME | | 1994 | 0.0 | 17 |
| 08/30/1994 | 600 | RECORDS HOTED | | | 1994 | 17.5 | 30 |
| 09/01/1994 | 476 | FLNIO CODE | 05 /145/03 | | 1994 | 59 | 01 |
| 09/01/1994 | 530 | BLTY WATE - 12 1/24 | | | 1994 | 0.9 | 03 |
| 09/01/3994 | 848 | EFFECTIVE DATE | | | 1994 | 29 | 03 |
| 09/20/1994 | 111 | RENTAL RECEIVED | AGE. GO: 11/PWITIPLE | | 1994 | 09 | 20 |
| 10/20/1994 | 762 | CASE HICRGFILMED/SCANNED | | | 1994 | 10 | 20 |
| 01/11/1995 | 140 | ASON TILED | TORRANS & CO/POGO/ | | 1995 | 01 | 1.1 |
| 01/30/1995 | 912 | TRP OPER HOTS FILED | POOD/COLLINS & MARE | | 1995 | 01 | 35 |
| 02/06/1999 | 899 | TRE OF DER FILED | | | 1995 | 0.7 | 0.6 |
| 04/13/1995 | 923 | TRE GPER RGTS AFFROVED | EFF 02/01/95/ | | 1995 | 0.6 | 1.2 |
| 04/13/1995 | 574 | AUTOMATED RECORD VERIF | dsv | | 1993 | :01 | 13 |
| 05/23/1995 | 129 | ASD/ APERCYED | ETT 02/01/99; - | | 1995 | 45 | 23 |
| 05/23/1995 | 971 | AUTOPATED RECORD VERTE | SSR | | 1991 | 05 | 23 |
| 08/14/1995 | 084 | RENTAL RECEIVED BY CHIRA | #60.00/23/0000000013 | | 1993 | 0.6 | 2.4 |
| 08/12/1994 | 064 | RENTAL RECEIVED BY OWR | \$60.00/21/0000000001 | | 1996 | 0 m | 1.2 |
| 82/81/1997 | 246 | LEASE CONNECTED TO CA | 1099094527/ | | 1997 | 02 | 01 |
| 02/28/1997 | 932 | THE GPER HOTS FILED | COLLINGARGUE/DRETTUS | | 1997 | 03 | 28 |
| 04/14/1997 | 933 | TRE CPER ROTS APPROVED | EFF 04/01/97; | | 1997 | 0.1 | 2.6 |
| 04/14/1997: | 974 | TICEY CROSSE GETWOTHA | 387.007 | | 1997 | .04 | 1.6 |
| 08/04/1997 | 084 | MENTAL RECEIVED BY CHICA | 860.00;21/0000000000 | | 1997 | 0.0 | 01 |
| 07/29/1998 | 084 | RENTAL RECEIVED BY CHER | #40.00/21/0000000007 | | 1798 | 07 | 29 |
| 01/31/1909 | 522 | CA TERHINATED | 1049/94527/ | | 1399 | 01 | 31 |
| 08/09/1999 | \$64 | ADDITAL MECELVED BY CHICK | #80.00;21/0099000000 | | 1999 | 0.0 | 0.9 |
| 09/07/2000 | 261 | RENTAL RELEIVED BY CHIRP | ##0.00/21/11 | | 2000 | 09 | 07 |
| 08/13/2001 | 811 | RESTAL RECEIVED BY CHRIS | \$80,00,21/13 | | 2001 | CS | 13 |
| 12/12/2001 | 817 | PERCER RECOGNIZED | L DRETFUS/DOMINION | | 2001 | 12 | 12 |

NO WARRANTY IS MADE BY BLM FOR USE OF THE DATA FOR PURPOSES NOT INTENDED BY BLM



| | | | Serial Numi | ber: NMNM 088138 | | | |
|------------|------|-------------------------|-------------------------|------------------|------|-----|-----|
| Act Date | Code | Action | Action Remar | Pending Offic | | | |
| -10-10190- | 317 | CON LITABLIFIED | \$242740 | | 1992 | 01 | 21 |
| 01/22/1992 | 191 | SALE RELD | | | 1992 | 01 | 22 |
| 01/22/1992 | 247 | SID RECEIVED | 89400.00/ | | 1992 | 03 | 22 |
| 01/27/1992 | 312 | MENTER RECEIVED | 8490.00; | | 1997 | 01 | 72 |
| 02/04/1992 | 392 | HOWERS RECEIVED | \$7920.00) | | 1992 | 02 | 0.8 |
| 02/20/1992 | 237 | LEASE ISSUED | | | 1992 | 0.2 | 28 |
| 02/20/1992 | 974 | AUTORATED AGCORD VEALE | AT/LING | | 1992 | 0.2 | 28 |
| 03/01/1993 | 496 | FLATO CODE | 05/145003 | | 1992 | 03 | 61 |
| 03/01/1992 | 530 | ALTY RATE - 12 1/21 | | | 1992 | 0.3 | 01 |
| 03/01/1992 | 248 | EFFECTIVE DATE | | | 1992 | 0.3 | 01 |
| 03/18/1992 | 111 | RENTAL RECEIVED | #140.00;21/01[#712143 | | 1992 | 0.3 | 1.6 |
| 04/14/1992 | 403 | RECURDS NOTED | | | 1992 | 0.0 | 11 |
| 02/14/1993 | 111 | RESTAL RECEIVED | #340.00/23/3814 | | 1993 | 0.2 | 16 |
| 04/28/1993 | 922 | THE OPER ROTS ESLED | COLLINE/FORTEON GIL | | 1993 | 04 | 28 |
| 09/28/1993 | 922 | THE OPEN HOTE APPROVED | EFT 01/01/93/ | | 1993 | 29 | 28 |
| E9/28/1993 | 971 | AUTOHATED RECORD VERIF | AVX / KDLP | | 1991 | 22 | 18 |
| 10/08/1993 | 963 | CASE HECKSPICHED/ECANED | DER \$49,711 US | | 1991 | 10 | 0.0 |
| 22/18/1994 | 111 | RENTAL RECEIVED | #380.05#21/1347 | | 1994 | 07 | 18 |
| 27/21/1994 | 215 | TRF OF ORM FILED | (3) | | 1994 | 0.7 | 21 |
| 67/21/1994 | 572 | THE OF ONR FILED | 12) | | 1994 | 97 | 21 |
| 09/19/1994 | 912 | THE GREA ROTS FILED | FORTSON-POSC FROD CO | | 1994 | 09 | 1,9 |
| 10/17/1994 | 140 | ASON FILED | COLLINAMINE / POGO PROG | | 1994 | 10 | 17. |
| 10/17/1994 | 952 | THE OPER HOTE FILED | COLLING HANGE / POSG | | 1994 | 10 | 17 |
| 12/15/1994 | 932 | THE OPER ROTE FILED | FORTSON CIL/POCO PACO | | 1994 | 12 | 25 |
| 12/22/1994 | 084 | ADMINE RECEIVED BY GOLD | #340.00;21/0000000015 | | 1994 | 12 | 22 |
| 12/28/1994 | 923 | THE OPER RUTS APPROVED | EFF 10/01/94) | | 1994 | 17 | 76 |
| 12/28/1994 | 933 | THE OPER BUTS APPROVED | ETF 11/01/94: | | 1994 | 12 | 20 |
| 12/28/1994 | 974 | AUTOHATED RECORD VEHIT | 800 | | 1994 | 12 | 28 |

NO WARRANTY IS MADE BY BLM FOR USE OF THE DATA FOR PURPOSES NOT INTENDED BY BLM

Run Time: 12:14 PM Page 1 of 2

Run Date:

11/12/2015

01 02-25-1920;041STAT0437;30USC181ETSEQ

(MASS) Serial Register Page

Total Acres

Serial Number

Case Type 311211: O&G LSE SIMO PUBLIC LAND Commodity 459: OIL & GAS

199.710 NMNM--013996

Case Disposition: AUTHORIZED

Serial Number: NMNM- - 013996

| Name & Address | | | Int Rel | % Interest |
|-----------------------|----------------------------|----------------------|------------------|---------------|
| APACHE CORP | 2000 POST OAK BLVD STE 100 | HOUSTON TX 770564400 | OPERATING RIGHTS | 0.000000000 |
| EAGLE-K PROD CO | PO BOX 80451 | MIDLAND TX 79708 | OPERATING RIGHTS | 0.000000000 |
| OCCIDENTAL PERMIAN LP | 5 E GREENWAY PLAZA #110 | HOUSTON TX 770460521 | LESSEE | 100.000000000 |
| OXY USA INC | 5 GREENWAY PLZ #110 | HOUSTON TX 770460521 | OPERATING RIGHTS | 0.000000000 |
| OXY USA INC | PO BOX 27570 | HOUSTON TX 772277570 | OPERATING RIGHTS | 0.000000000 |
| PG & E RESOURCE CO | 6688 N CENTRAL EXPY | DALLAS TX 75206 | OPERATING RIGHTS | 0.000000000 |

Serial Number: NMNM-- - 013996

| Mer Twp Rng Sec | STyp | SNr Suff Subdivision | District/Field Office | County | Mgmt Agency |
|--------------------|------|----------------------|-----------------------|--------|---------------------|
| 23 02405 0290E 006 | ALIQ | E25W; | CARLSBAD FIELD OFFICE | EDDY | BUREAU OF LAND MGMT |
| 23 0240S 0290E 006 | LOTS | 7; | CARLSBAD FIELD OFFICE | EDDY | BUREAU OF LAND MGMT |
| 23 02405 0290E 022 | ALIQ | W2SW; | CARLSBAD FIELD OFFICE | EDDY | BUREAU OF LAND MGMT |

Serial Number: NMNM -- 013996

| Act Date | Code | Action | Action Remark | Pending Office |
|------------|------|--------------------------|-----------------------|----------------|
| 05/23/1971 | 387 | CASE ESTABLISHED | SPARGE; | |
| 05/24/1971 | 888 | DRAWING HELD | | |
| 06/15/1971 | 237 | LEASE ISSUED | | |
| 07/01/1971 | 496 | FUND CODE | 05:145003 | |
| 07/01/1971 | 530 | RLTY RATE - 12 1/24 | | |
| 07/01/1971 | 868 | EFFECTIVE DATE | | |
| 05/22/1981 | 246 | LEASE COMMITTED TO CA | SCR93 EFF 4/1/81 | |
| 04/27/1982 | 500 | GEOGRAPHIC NAME | MALAGA FLD; | |
| 04/27/1982 | 500 | GEOGPAPHIC NAME | WILDCAT MAPROW; | |
| 04/27/1982 | 510 | KMA CLASSIFIED | | |
| 04/27/1982 | 660 | MEMO OF 1ST PROD-ALLOC | SCR-93 | |
| 08/02/1982 | 102 | NOTICE SENT-PROD STATUS | | |
| 02/21/1984 | 522 | CA TEPMINATED | SCR-93 | |
| 02/24/1984 | 246 | LEASE COMMITTED TO CA | NMNM94448; | |
| 02/24/1984 | 660 | MEMO OF 1ST PROD-ALLOC | NMNM94448; | |
| 08/07/1985 | 512 | KMA EXPANDED | | |
| 09/21/1987 | 974 | AUTOMATED RECORD VERIF | KAT/K | G . |
| 10/03/1988 | 963 | CASE MICROFILMED/SCANNED | CNUM 108,268 | |
| 04/09/1991 | 940 | NAME CHANGE RECOGNIZED | TEXACO PROD/EXPLEPRO | D |
| 08/14/1991 | 932 | TRF OPER PGTS FILED | AMOCO PROD/MW PETRO | |
| 10/16/1991 | 933 | TRF OPER PGTS APPROVED | EFF 09/01/91; | |
| 10/16/1991 | 974 | AUTOMATED RECOPD VERIF | ST/VHG | |
| 10/03/1994 | 899 | TRF OF ORP FILED | | |
| 11/18/1994 | 932 | TRE OPER PGTS FILED | MW PETRO/PG&E RES CO | |
| 02/03/1995 | 933 | TRF OPER RGTS APPROVED | EFF 12/01/94; | |
| 02/03/1995 | 974 | AUTOMATED RECORD VERIF | ANI | N . |
| 10/31/1995 | 522 | CA TEPMINATED | NRRIM94449; | |
| 02/01/1996 | 235 | EXTENDED | THRU 10/31/97; | |
| 02/01/1996 | 974 | AUTOMATED PECOPD VERIF | SSP | |
| 06/17/1996 | 084 | RENTAL RECEIVED BY ONRR | \$99.86;23/0000026443 | |

Run Time: 11:34 AM

Page 1 of 3

Run Date: 05/09/2016

(MASS) Serial Register Page

01 12-22-1987;101STAT1330;30USC181 ET SE Case Type 312021: O&G LSE COMP PD -1987 Total Acres

Serial Number 160.000 NMNM-- - 086908

Commodity 459: OIL & GAS Case Disposition: AUTHORIZED

Serial Number: NMNM-- - 086908

| Name & Address | | | Int Rei | % Interest |
|--------------------------------|---------------------------|----------------------------|------------------|---------------|
| BRAZOS LP | PO BOX 911 | BRECKENRIDGE TX 76424 | OPERATING RIGHTS | 0.000000000 |
| CLAIBORNE LP | 500 COMMERCE ST STE 600 | FORT WORTH TX 761025477 | OPERATING RIGHTS | 0.000000000 |
| CONOCOPHILLIPS CO | PO BOX 7500 | BARTLESVILLE OK 740057500 | OPERATING RIGHTS | 0.000000000 |
| DEVON ENERGY PROD CO LP | 333 W SHERIDAN AVE | OKLAHOMA CITY OK 731025010 | LESSEE | 100.000000000 |
| DEVON ENERGY PROD CO LP | 333 W SHERIDAN AVE | OKLAHOMA CITY OK 731025010 | OPERATING RIGHTS | 0.000000000 |
| DOMINION OK TX EXPL & PROD INC | 14000 QUAIL SPGS PKY #600 | OKLAHOMA CITY OK 73134 | OPERATING RIGHTS | 0.000000000 |
| EAGLE-K PROD CO | PO BOX 80451 | MIDLAND TX 79708 | OPERATING RIGHTS | 0.000000000 |
| OXY USA INC | 5 GREENWAY PLZ #110 | HOUSTON TX 770460521 | OPERATING RIGHTS | 0.000000000 |
| OXY USA INC | PO BOX 27570 | HOUSTON TX 772277570 | OPERATING RIGHTS | 0.000000000 |
| PXP PRODUCING CO LLC | 717 TEXAS ST STE 2100 | HOUSTON TX 770022753 | OPERATING RIGHTS | 0.000000000 |
| WAGNER BRYAN C | 301 COMMERCE ST #3400 | FORT WORTH TX 76102 | OPERATING RIGHTS | 0.000000000 |
| WAGNER OIL CO | 500 COMMERCE ST #600 | FORT WORTH TX 76102 | OPERATING RIGHTS | 0.000000000 |
| WAGNER OIL CO | 301 COMMERCE ST #3400 | FORT WORTH TX 76102 | OPERATING RIGHTS | 0.000000000 |

Serial Number: NMNM -- - 086908

| Mer Twp Rng Sec | STyp | 5Nr Suff Subdivision | District/Field Office | County | Mgmt Agency |
|--------------------|------|----------------------|-----------------------|--------|---------------------|
| 23 02405 0290E 021 | ALIQ | W2NE,N2SE; | CARLSBAD FIELD OFFICE | EDDY | BUREAU OF LAND MGMT |

Serial Number: NMNM-- - 086908

| Act Date | Code | Action | Action Remark | Pending Office |
|------------|------|-------------------------|------------------------|----------------|
| 07/16/1991 | 387 | CASE ESTABLISHED | 9107106 | |
| 07/17/1991 | 191 | SALE HELD | | |
| 07/17/1991 | 267 | BID RECEIVED | \$13600.00; | |
| 07/17/1991 | 392 | MONIES RECEIVED | \$320.00; | |
| 07/24/1991 | 111 | RENTAL RECEIVED | \$240.00;21/0376711124 | |
| 07/26/1991 | 392 | MONIES RECEIVED | \$13280.00; | |
| 08/23/1991 | 237 | LEASE ISSUED | | |
| 08/23/1991 | 974 | AUTOMATED RECOPD VERIF | AT/JG | |
| 09/01/1991 | 496 | FUND CODE | 05;145003 | |
| 09/01/1991 | 530 | RLTY RATE - 12 1/2% | | |
| 09/01/1991 | 868 | EFFECTIVE DATE | | |
| 09/24/1991 | 600 | RECORDS NOTED | | |
| 07/06/1993 | 111 | PENTAL RECEIVED | 5240.00;21/40961 | |
| 07/11/1994 | 111 | RENTAL RECEIVED | \$240.00;21/43505 | |
| 05/16/1995 | 575 | APD FILED | | |
| 06/19/1995 | 576 | APD APPROVED | 1-MITCHELL"Z1" FED | |
| 07/10/1995 | 084 | RENTAL RECEIVED BY ONER | \$240.00;21/0000000458 | |
| 09/20/1995 | 650 | HELD BY PROD - ACTUAL | /1/ | |
| 10/03/1995 | 575 | APD FILED | | |
| 11/01/1995 | 576 | APD APPROVED | 2-MITCHELL 21 FED | |
| 11/07/1995 | 576 | APD APPROVED | 1-ARCO 6 FED | |
| 11/07/1995 | 576 | APD APPROVED | 3-MITCHELL 21 FED | |
| 01/18/1996 | 932 | TRF OPER RGTS FILED | MITCHELL/POGO ETAL | |
| 01/26/1996 | 658 | MEMO OF LST PROD-ACTUAL | /1/MITCHELL 21 FED 1; | |
| | | | | |

NO WARRANTY IS MADE BY BLM FOR USE OF THE DATA FOR PURPOSES NOT INTENDED BY BLM