


Yates Petroleum Corporation, Bobwhite 'BBH' Deep Federal Com. #1 Location: Unit M, Sec. 3, Township 6 South, Range 26 East, NMPM Completed 8/19/03 in the Pennsylvanian formation.

Top of perforations: 5070'.




Mewbourne Oil Company, Federal 'OO' #2

Location: Unit C, Sec. 18, Township 21 South, Range 27 East, NMPM

Completed 04/15/99 in the Cisco-Canyon formation.

Top of perforations: 9844'.




Marbob Energy Corporation, Fair '17' Federal #1

Location: Unit E, Sec. 17, Township 17 South, Range 31 East, NMPM

Completed 09/12/03 in the Strawn formation.

Top of perforations: 10,537'.




Yates Petroleum Corporation, Biplane Unit #1


Location: Unit A, Sec. 16, Township 6 South, Range 27 East, NMPM

Completed 09/10/03 in the Mississippian formation.

Top of perforations: 6228'.



Yates Petroleum Corporation, Leslie Spring Federal 'HJ' #13 Location: Unit D, Section 31, Township 6 South, Range 26 East, NMPM Completed 08/04/03 in the Wolfcamp formation. Top of perforations: 4816'.




Yates Drilling Company, Tropicana Federal Com. #1

Location: Unit I, Sec. 12, Township 20 South, Range 26 East, NMPM

Completed 07/10/03 in the Morrow formation.

Top of perforations: 10,200'.




Yates Petroleum Corporation, Grynberg 'LZ' State #7

Location: Unit B, Sec. 36, Township 5 South, Range 24 East, NMPM

Completed 09/22/03 in the Pennsylvanian formation.

Top of perforations: 5168'.




Lynx Petroleum Consultants, Inc., Airport Grace #1

Location: Unit K, Sec. 36, Township 22 South, Range 26 East, NMPM

12

Completed 09/18/03 in the Canyon formation.

Top of perforations: 9862'.

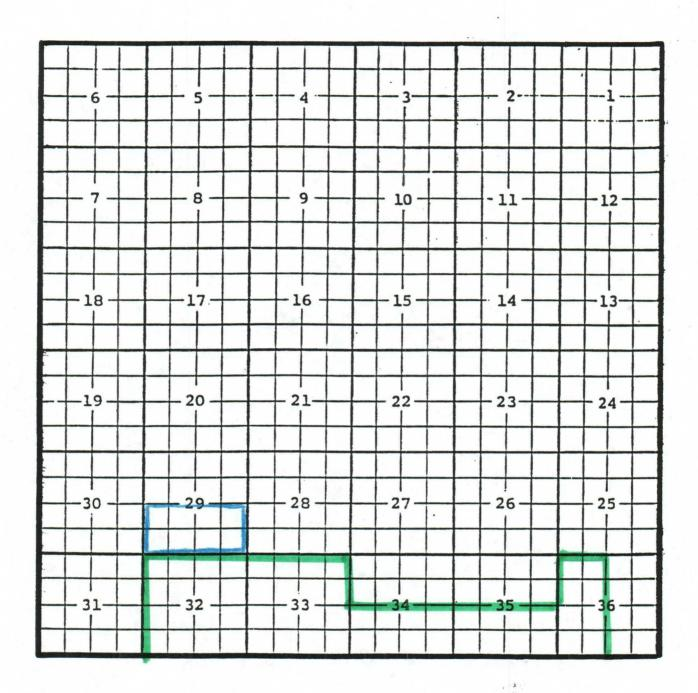


Devon Energy Production Company, L.P., HB '2' State # 4

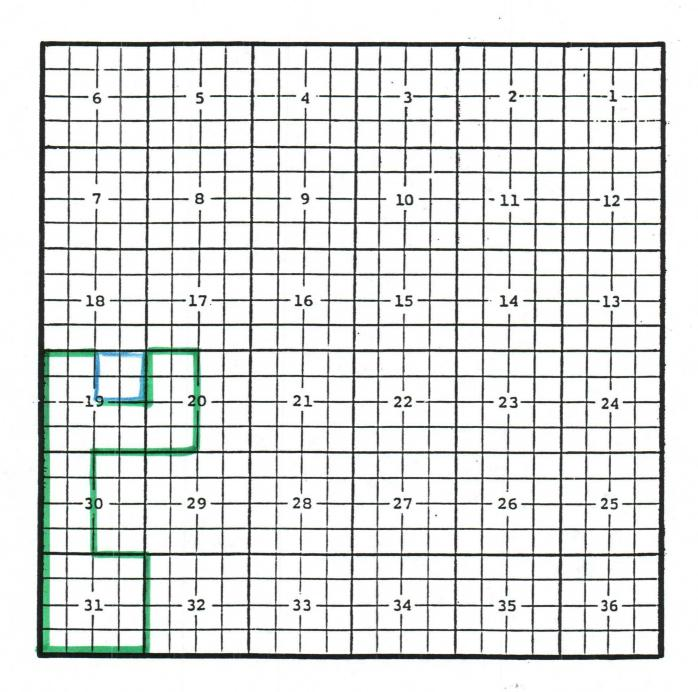
Location: Unit N, Sec. 2, Township 24 South, Range 29 East, NMPM

Completed 08/23/03 in the Bone Spring formation.

Top of perforations: 8005'.



OXY USA WTP Limited Partnership, OXY Doc Slawin Federal # 2 Location: Unit I, Section 29, Township 17 South, Range 31 East. NMPM Completed on 07/09/03 in the Morrow formation. Top of perforations: 11,642'.

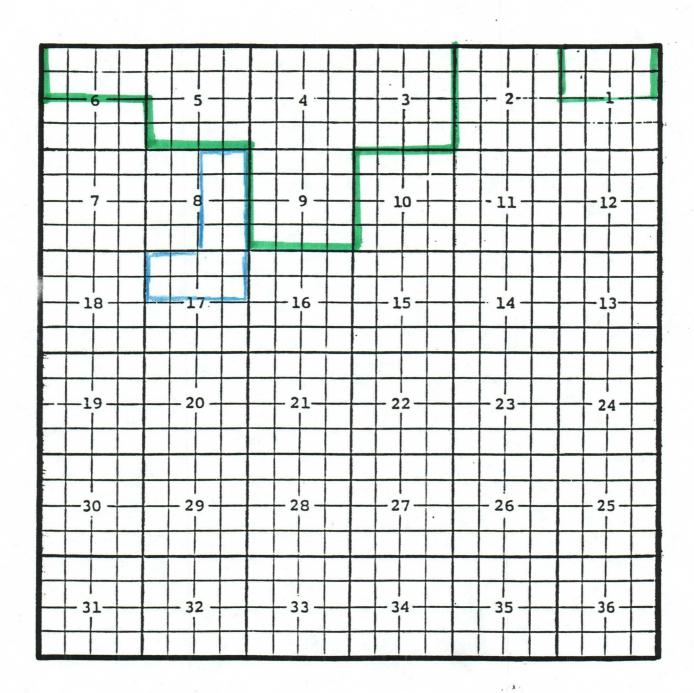


Yates Petroleum Corporation, Lorreta 'BBO' State # 2

Location: Unit G, Sec. 19, Township 10 South, Range 27 East, NMPM

Completed 08/04/03 in the Wolfcamp formation

Top of perforations: 5734'.

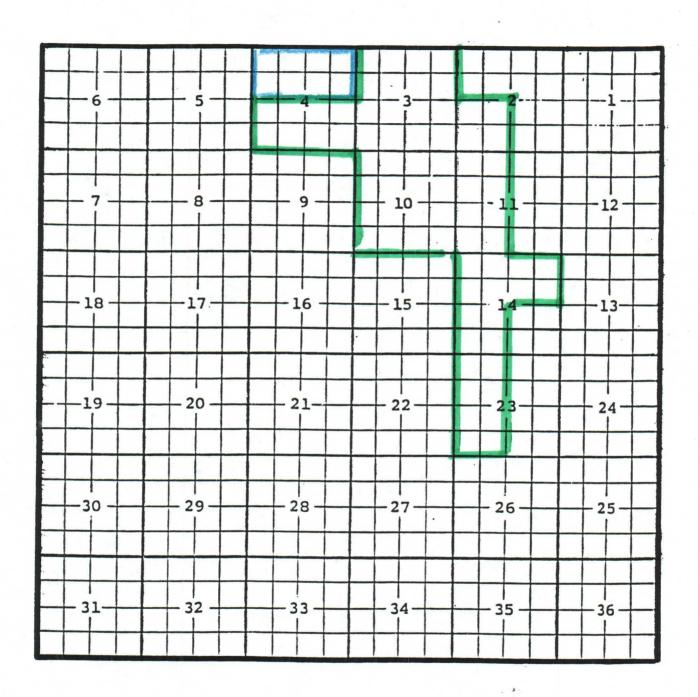


Yates Petroleum Corporation, Electrolux 'BCE' State #1

Location: Unit D, Sec. 17, Township 10 South, Range 26 East, NMPM

Completed 06/09/03 in the Siluro-Devonian formation.

Top of perforations: 5858'.

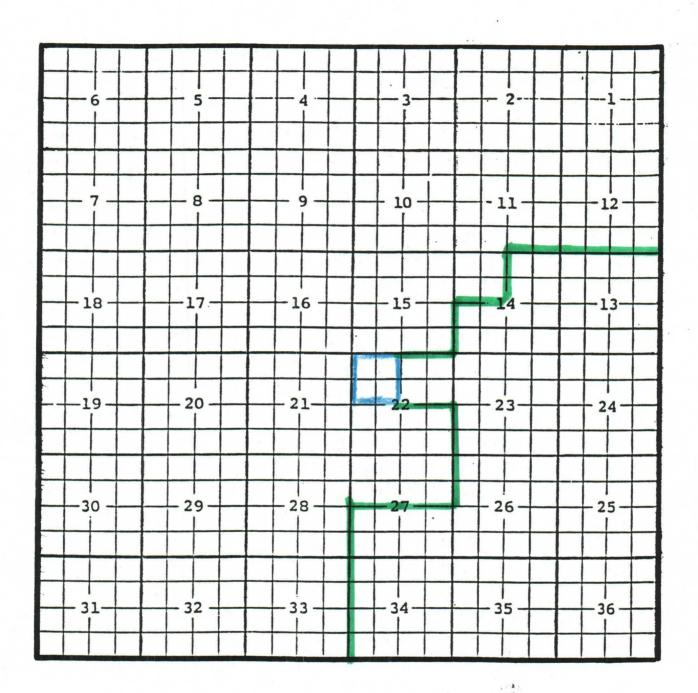


Yates Petroleum Corporation, Salem Com. # 4

Location: Unit H, Sec. 4, Township 8 South, Range 26 East, NMPM

Completed 07/24/03 in the Cisco formation.

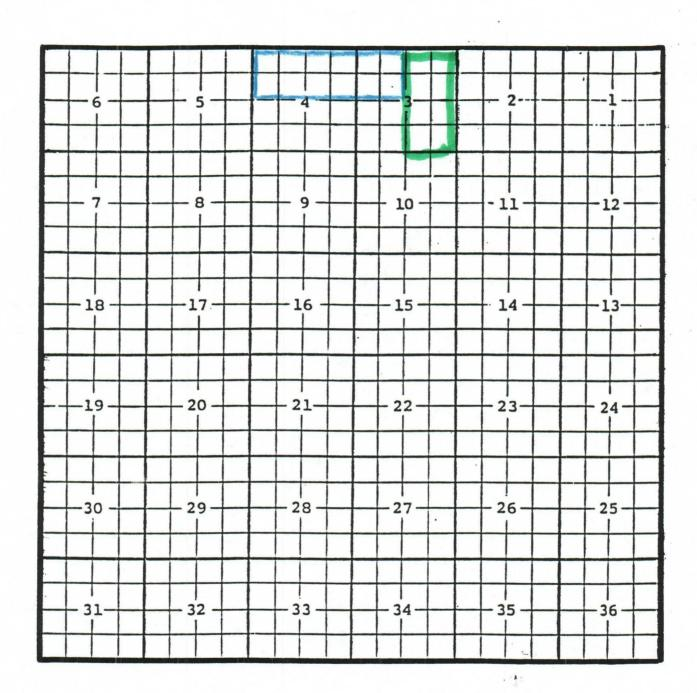
Top of perforations: 5261'.



Devon Energy Production Company, L.P., Todd '22' Federal # 6 Location: Unit F, Sec. 22, Township 23 South, Range 31 East, NMPM

Completed 09/17/03 in the Delaware formation.

Top of perforations: 7452'.

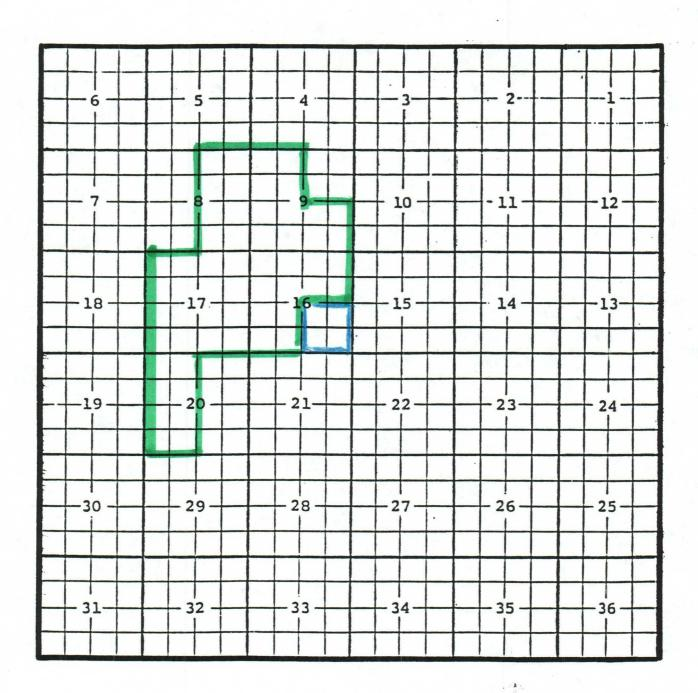


Yates Petroleum Corporation, Salem Com. #4

Location: Unit H, Sec. 4, Township 8 South, Range 26 East, NMPM

Completed 09/01/03 in the Wolfcamp formation.

Top of perforation: 5157'.

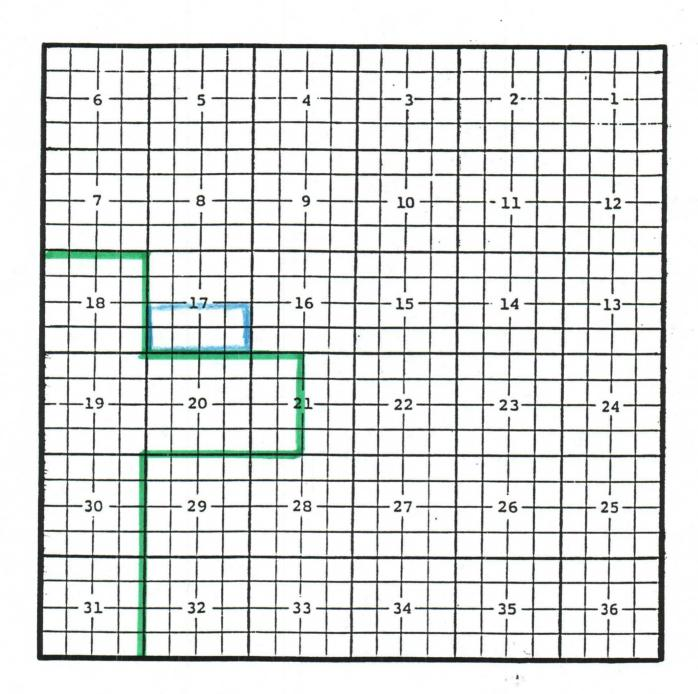


Yates Petroleum Corporation, Medano 'VA' State #7

Location: Unit O, Sec. 16, Township 23 South, Range 31 East, NMPM

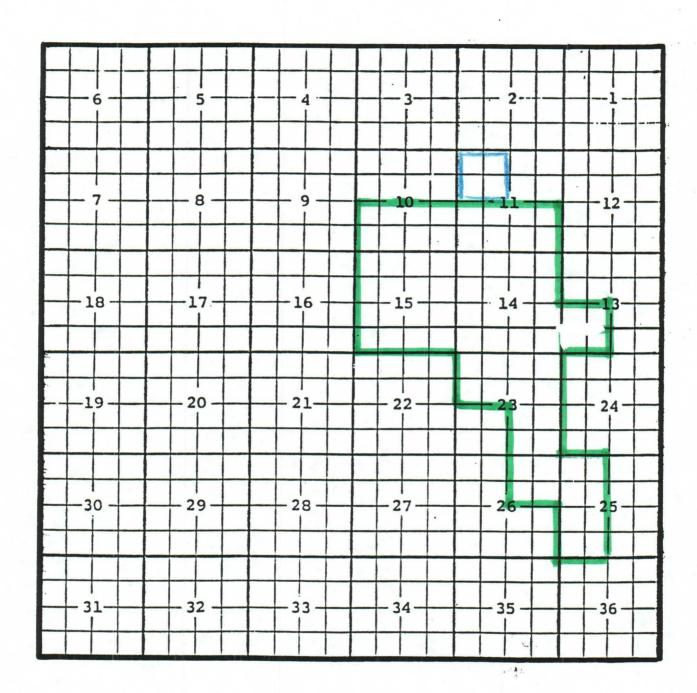
Completed 08/12/03 in the Delaware formation.

Top of perforations: 7812'.



Yates Petroleum Corporation, Bonanza 'AZQ' State Com. #1 Location: Unit P, Sec. 17, Township 18 South, Range 25 East, NMPM Completed 03/01/03 in the Permo-Pennsylvanian formation.

Top of perforations: 6984'.




Devon Energy Production Company, L.P., HB '11' Federal # 5

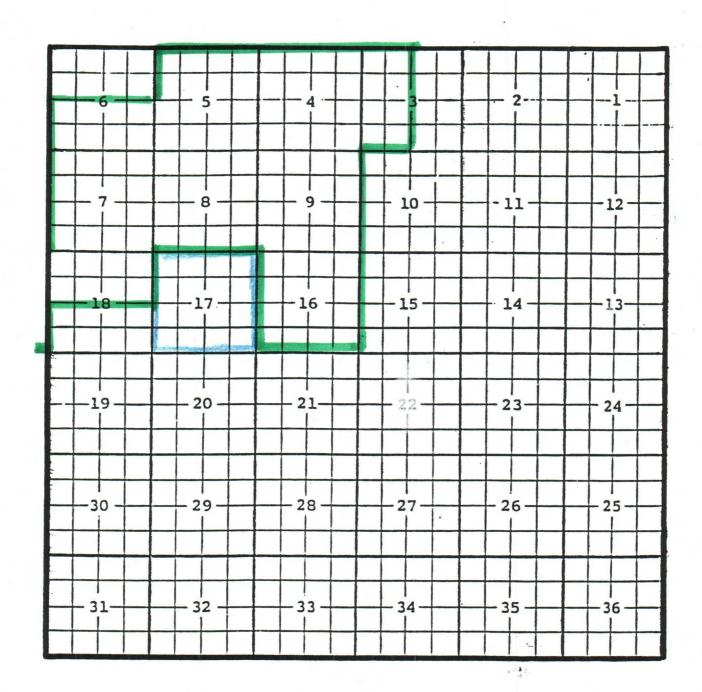
Location: Unit C, Sec. 11, Township 24 South, Range 29 East, NMPM

Completed 09/10/03 in the Bone Spring formation.

Top of perforations: 7956'.



Devon Energy Production Company, L.P., Apache '25' Federal # 3 Location: Unit A, Sec. 25, Township 22 South, Range 30 East, NMPM Completed 08/10/03 in the Delaware formation. Top of perforations: 7636'.




Yates Petroleum Corporation, Bonanza 'AZQ' State Com. #1

Location: Unit P, Sec. 17, Township 18 South, Range 25 East, NMPM

Completed 03/01/03 in the Morrow formation.

Top of perforations: 8168'.



Mewbourne Oil Company, Freedom '31' Federal Com. # 2

Location: Unit N, Sec. 31, Township 20 South, Range 29 East, NMPM.

Completed 07/16/03 in the Morrow formation.

Top of perforations: 11,788'.