OIL CONSERVATION COMMISSION

P. O. BOX 2088 SANTA FE NEW MEXICO 87501

Jim 4/20

September 8, 1975

Northwest Pipeline Corporation One Fark Central, Suite 1487 Denver, Colorado 80202

Attention: Betty R. Burnett

Supplemental 1975 Drilling Re: Program, San Juan 32-7 Unit, San Juan County, New Mexico

Gentlemen:

This is to advise that the New Mexico Oil Conservation Commission has this date approved the supplement to the Drilling Program for the calendar year 1975 providing for the drilling of two additional Mesaverde wells for the San Juan 32-7 Unit, San Juan County, New Mexico, subject to like approval by the United States Geological Survey and the Commissioner of Public Lands of the State of New Mexico.

Two approved copies of the program are returned herewith.

Very truly yours,

JOE D. RAMEY Secretary-Director

JDR/JEK/oq

United States Geological Survey - Roswell cc: Commissioner of Public Lands - Santa Fe

OIL CONSERVATION COMMISSION

P. O. BOX 2088

1-14 2 1

Sarteniar 8, 1975

Northwork Pipeline Corporation one Park Central, Suite 1437 Denver, Colorado 80302

Attontion Betty R. Eurnett

Res Supriemental 1975 Drilling Program, San Jnan 32-7 Unit, San Juan County, New Maxico

Gentleren.

This is to advice that the Www Waico Oil Conservation Corrission has this date approved the applement to the Prilling Program for the calendar year 1975 providing for the drilling of two additional Assaverde wells for the San Juan C2-7 Unit, San Juan County, New Yexico, subject to like approval by the united States Geological Survey and the Commissioner of Public Lands of the State of New Vexico.

Two approved copies of the program are returned herewith.

Very braly yours,

JOE D. RAMEY Secrebary-Director

JUS/JEK/00

co: United States Geological Survey - Roswell Commissioner of Sublic Lands - Santa Fe



PHIL R. LUCERO COMMISSIONER State of New Mexico



Commissioner of Public Lands

September 3, 1975



Informa D

P. O. BOX 1148 SANTA FE, NEW MEXICO 87501

Northwest Pipeline Corporation One Park Contral-Suize 1487 Denver. Colorado 80202

> Ne: San Juan 32-7 Wait San Juan County, New Mexico Supplemental 1975 Drilling Program

ATTENTION: Betty R. Burnett

Gentlemen:

The Conmissioner of Public Lands bas this date approved your Supplemental 1975 Drilling Program whereby you propose to drill wells No. 29 and 30 in addition to the the one Dahota well for the year 1975, for the San June 32-7 Unit, San Juan County, New Mexico. This approval is subject to like approval by the United States Geological Survey and the Oil Conservation Countsion.

Enclosed is one approved copy of the plan.

Please remit a Three (\$3.00) Dollar filing fee.

Very truly yours,


FRIL R. LUCHAO CONCLUSIONER OF FUBLIC LANDS

BY: BAY D. GRABAM, Director Oil and Gas Division

PAL/RDG/s ensl. ct:

UBOS-Roswell, New Mexico





1935.030 13 2049 asina), gereiny

seed her Wester



مى ئەركىيى بىرى ئەركىيى ئەركىي ئەركىيى ئەركىيى

Antonio de la caracterio de la caracteri

180 A.R. 14 A. a the the case allow get a figure

> and attack and a for the second The and the states of the second states of the seco

建水金属 医外外 医静脉 建合物 化合数 where the state of the state of the and the set of the state of the set of the set

THE STREET

And the way way that is not all and the man with the the second the the the the the managere and an and the second and and and and the second and and the i de tre se trave **lanegalante a** catalan den ante que éxem cangos selés par sur como se

and the second and the second state and the second s

with the second of the states where

Andre Pierre i ma

A REAL OF CARS and a state of the second second

t al en la tradición de la companya de la companya

and the Aling of Anna and the second an eanai seo teo teo

* 1115

Northwest Pipeline Corporation



ONE PARK CENTRAL SUITE 1487 DENVER, COLORADO 80202 303-623-9303

August 26, 1975

Mr. Carl C. Traywick Acting Area Oil and Gas Supervisor United States Geological Survey Post Office Drawer 1857 Roswell, New Mexico 88201

Mr. Ray D. Graham Commissioner of Public Lands State of New Mexico Post Office Box 1148 Santa Fe, New Mexico 87501

Mr. Joe Ramey Oil Conservation Commission State of New Mexico Post Office Box 2088 Santa Fe, New Mexico 87501

> Re: San Juan 32-7 Unit #14-08-001-441 San Juan County, New Mexico Supplemental 1975 Drilling Program

Gentlemen:

By letter dated February 10, 1975, Northwest Pipeline, Unit Operator, filed a Drilling Program for the calendar year 1975 providing for the drilling of one test well.

Northwest Pipeline Corporation has contacted the Working Interest Owners and has received the necessary concurrence to propose the drilling of the following additional wells during 1975:

Well Number	Drilling Block	Formation
#29	E/2 Section 18-32N-7W	Mesaverde
#30	E/2 Section 21-32N-7W	Mesaverde

Both of these wells will be drilled outside the Mesaverde Participating Area, and the initial cost of drilling these wells will be borne by Northwest Pipeline Corporation as owner of the drilling blocks on which they are located.

In addition to the #29 and #30 Wells, Northwest Pipeline Corporation, as Unit Operator, will drill any offset wells required to prevent drainage of unitized substances and any other wells deemed necessary by the Unit Operator and Working Interest Owners. San Juan 32-7 Unit #14-08-001-441 San Juan County, New Mexico

Page 2

August 26, 1975

If this revised Drilling Program is acceptable, please signify your approval, as required under Section 10 of the Unit Agreement, in the space provided on the attached sheet and return an approved copy to this office.

Copies of this letter are being sent to the Working Interest Owners shown on the attached sheet.

Very truly yours,

Usnit Elly .

Betty R. Burnett Supervisor of Contracts & Units

BRB/mll

Enclosures

cc: Working Interest Owners

SAN JUAN 32-7 UNIT

Working Interest Owners

Mr. J. Glenn Turner 1700 Mercantile Bank Building Dallas, TX 75201

General American Oil Company of Texas Attention: Mr. L. E. Dooley Meadows Building Dallas, TX 75206

El Paso Natural Gas Company Attention: James R. Permenter P. O. Box 1492 El Paso, TX 79978

Phillips Petroleum Company Attention: N. N. Beckner 1000 Security Life Building Denver, CO 80202 Mrs. Iris Gerber Damson 25 Mamaroneck Road Scarsdale, N.Y. 10583

Amoco Production Company Attention: Mr. T. M. Curtis Security Life Building Denver, CO 80202

Mr. Edward Gerber P. O. Box 234, Gracie Station New York, NY 10028

APPROVED:	DATE :
_	Area Oil and Gas Supervisor United States Geological Survey Subject to like approval by the
	Commissioner of Public Lands and the Oil Conservation Commission
APPROVED:_	DATE:
	Commissioner of Public Lands Subject to like approval by the United States Geological Survey
	and the Oil Conservation Commission
APPROVED:_	DATE: DATE: Dept 8 1975
,	Subject to like approval by the
t'	United States Geological Survey and The Commissioner of Public Lands
	The Commissioner of Public Lands

The foregoing approvals are for the Supplemental 1975 Drilling Program for the San Juan 32-7 Unit #14-08-001-441, San Juan County, New Mexico. Northwest Pipeline Corporation



ONE PARK CENTRAL, SUITE (457 DENVER, COLORADO 80202 303-623-9303

JOHN M. PARKER

May 1, 1975

Mr. Carl C. Traywick Acting Area Oil and Gas Supervisor P.O. Drawer 1857 Roswell, New Mexico 88201

Commissioner of Public Lands State of New Mexico Attention: Mr. Ray D. Graham P.O. Box 1148 Santa Fe, New Mexico 87501

Oil Conservation Commission State of New Mexico Attention: Mr. A.L. Porter, Jr. P.O. Box 2088 Santa Fe, New Mexico 87501

Gentlemen:

Re: San Juan 32-7 Unit #14-08-001-441 San Juan County, New Mexico

This is to advise the 1975 Drilling Program that the San Juan 32-7 Unit was approved by the Regulatory Agencies on the following dates:

Commissioner of Public Lands	February 13, 1975
Oil Conservation Commission	February 17, 1975
United States Geological Survey	April 29, 1975

Copies of this letter are being sent to the working interest owners shown on the attached sheet.

Very truly yours,

Betty R. Burnett Supervisor of Contracts & Units

BRB:m11

Attachment



United States Department of the Interior

GEOLOGICAL SURVEY Drawer 1857 Roswell, New Mexico 88201

April 29, 1975

420

Northwest Pipeline Corporation Attention: Ms. Betty R. Burnett Suite 1487, One Park Central Denver, Colorado 80202

Gentlemen:

The 1975 plan of development submitted for the San Juan 32-7 unit area, San Juan County, New Mexico, was approved on this date subject to like approval by the appropriate State officials.

Such plan proposes the drilling of unit well No. 42 to the Dakota on lands outside the existing Dakota participating area.

One approved copy is enclosed.

Sincerely yours,

and the second of the second s

CARL C. TRAYWICK Acting Area Oil and Gas Supervisor

cc: Durango (w/cy plan) N.M.O.C.C., Santa Fe (ltr. only) Com. Pub. Lands, Santa Fe (ltr. only)

JAGillham:1h





e de la compañía

OIL CONSERVATION COMMISSION P. O. BOX 2088 SANTA FE NEW MEXICO 87501

Pebruary 17, 1975

Northwest Pipeline Corporation OHe Park Central, Suite 1487 Denver, Colorado 80202

Attention: Betty R. Burnett

Re: 1975 Drilling Program San Juan 32-7 Unit, San Juan County, New Mexico

Gentlemon:

This is to advise that the New Mexico Oil Conservation Commission has this date approved the Drilling Program providing for the drilling of one Dakota well during the calendar year 1975 for the San Juan 32-7 Unit, San Juan County, New Mexico, subject to like approval by the United States Geological Survey and the Commissioner of Public Lands of the State of New Mexico.

Two approved copies of the program are returned herewith.

Very truly yours,

A. L. PORTER, Jr. Secretary-Director

ALP/JEK/og

cc: Commissioner of Public Lands Santa Fe, New Mexico

> United States Geological Survey Roswell, New Mexico

OIL CONSERVATION COMMISSION

P. O. BOX 2086 SANTA FE NEW MEXICO 87501

Sebruary 17, 1975

Bertisses: Pipeline Corporation One Tark Central, Suite 1437 Denver, Colorado 30202

Atamatica: Batty 9. Anrastt

Rer 1975 Brilling Program Can Juan 32-7 Chit, San Juan County, New Mexico

:compilee?

This is to advite that the few doulds oil conservation formission as this late approved the brilling Frogram providing for the drilling of one to ota well during the calentar year 1975 for the San Juan 32-7 thit, San Juan County, for Mexico, subject to the approval by the Jointod Ctates Goological Survey and the formissioner of Public Lands of the State of Vev lexico.

Two approved doning of the program are returned increwith.

Yere traily yours,

A. 5. PORTA, Jr. "corotary-Siractor

"LIP/JER/ng

ce: Comaissioner of Public Lanis Senta Re, New Merico

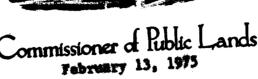
United States Goological Survey Reswell, New Nexico

State of New Mexico

TELEPHONE 505-827-2748

ŧ





PHIL R. LUCERO COMMISSIONER

P. O. BOX 1148 SANTA FE, NEW MEXICO 87501

Northwest Pipeline Corporation One Park Central-Suite 1487 Denver, Colorado 80202

> Re: San Juan 32-7 Unit San Juan County, New Mexico 1975 DRILLING PROGRAM

ATTENTION: Betty R. Burnett

Gentlemen:

The Commissioner of Public Lands has this date approved your 1975 Drilling Program for the San Juan 32-7 Unit, San Juan County, New Mexico. This program proposes the drilling of one Dakota well during 1975. This approval is subject to like approval by the United States Geological Survey and the Oil Conservation Commission.

Enclosed is one approved copy of the plan.

Please remit a Three (\$3.00) Dollar filing fee.

Very truly yours,

PHIL R. LUCERO COMMISSIONER OF PUBLIC LANDS

BT :

RAY D. GRAHAM, Director Oil and Gas Division

PEL/RDG/s encls. 6Ĉ1

3

USGS-Reswell, New Mexico OCC- Santa Fe, New Mexico



State of New Mexico

TELEPHONE 505-827-2743





ommissioner of Public Lands

PHIL R. LUCERO COMMISSIONER

February 13, 1975

P. O. BOX 1148 SANTA FE, NEW MEXICO 87501

> Morthwest Pipelins Corporation One Fart Cantral-Suite :467 Desver, Coloredo 50202

and T-SE paul and take San Juan County, New Mexico LOTS DRILLING PRINCIPAL

ATTENTION: Betty R. Burnsett

Cent lames:

The Countratoner of Public Lands has this date approved your 1975 Drilling Program for the San Juan 32-7 Mait, San Juan County, New Mexico. This program proposes the drilling of one Dakots well during 1975. This approval is subject to like approval by the United States Geological Euryey and the Oil Concervation Countesion.

Enclosed is one suproved copy of the plan.

Please readt a Three (\$3.(0) Dollar faiths fee,

dery truly yours.

CHILR. INCRED COMPACENTS TO A STRLLO LANDS

18

MAY D. GRAHAM, Director oil and cas Division

> PRL/RDG/a .slons USG8-Reswell, New Nextco :00 OCC- Santa Fe, New Nex1co -

Northwest Pipeline Corporation



JOHN M. PARKER DIRECTOR OF EXPLORATION

ONE PARK CENTRAL SUITE 1487 DENVER, COLORADO 80202 303-623-9303

February 10, 1975

Mr. Carl C. Traywick Acting Area Oil and Gas Supervisor United States Geological Survey الم 1 - الم 1 - الم Post Office Drawer 1857 OIL CONSERVATION Roswell, New Mexico 88201

Mr. Ray D. Graham Commissioner of Public Lands State of New Mexico Post Office Box 1148 Santa Fe, New Mexico 87501

Mr. A. L. Porter, Jr. Oil Conservation Commission State of New Mexico Post Office Box 2088 Santa Fe, New Mexico 87501

> San Juan 32-7 Unit #14-08-001-441 Re: San Juan County, New Mexico 1975 Drilling Program

= q 12

Santa 🥍

Gentlemen:

By letter dated January 23, 1974, El Paso Natural Gas Company, then Unit Operator of the captioned Unit, filed a drilling program for the calendar year 1974 providing for no wells. Northwest Pipeline Corporation, as successor Unit Operator, on May 30, 1974, filed a Revised Drilling Program providing for the drilling of two (2) Mesaverde wells. On August 29, 1974, Northwest Pipeline Corporation filed a Supplemental 1974 Drilling Program providing for two (2) additional Mesaverde wells. All four of these wells were timely drilled.

Expansions of the Mesaverde Participating Area were occasioned by the drilling of these wells as set out below:

> Well No. 25 -- Fourteenth Expansion Well No. 26 -- Fifteenth Expansion Wells No. 27 and 28 -- Sixteenth Expansion

With the completion of the above-described wells, the total number of wells in the San Juan 32-7 Unit is:

Acting Area Oil d Gas Supervisor Commissioner of Public Lands Oil Conservation Commission February 10, 1975 Page 2

Fruitland, Commercial	2
Pictured Cliffs, Plugged and Abandoned	1
Mesaverde, Commercial	17
Mesaverde, Non-Commercial	l
Mesaverde, Plugged and Abandoned	2
Mesaverde-Dakota Dual:	
Commercial	1
Plugged Back to Mesaverde	1
Non-Commercial in Dakota	2
Dakota, Commercial	4
TOTAL	31

Pursuant to Section 10 of the San Juan 32-7 Unit Agreement, Northwest Pipeline Corporation, as Unit Operator, has contacted all of the working interest owners and has received the necessary concurrence to propose the drilling of the following well during the calendar year 1975:

Well No.	Drilling Block	Formation
42	N/2 Sec. 17 - 32N - 7W	Dakota

Well No. 42 will be drilled on a spacing unit presently not within the existing Dakota Participating Area.

In addition to this well, Northwest Pipeline Corporation, as Unit Operator, will drill any offset wells that may be required to prevent drainage of the unitized substances and any other wells deemed necessary or desirable by Unit Operator and the working interest owners.

If this Drilling Program is acceptable, please signify your approval, as required under Section 10 of the Unit Agreement, in the space provided on the attached sheet and return an approved copy to this office.

Copies of this letter are being sent to the working interest owners shown on the attached list.

Very truly yours,

ates K urn Betty R. Burnett

Supervisor of Contracts and Units

BRB:cak Enclosure cc: Working Interest Owners

APPROVED: DATE: Area Oil and Gas Supervisor United States Geological Survey Subject to like approval by the Commissioner of Public Lands and the Oil Conservation Commission APPROVED: DATE: Commissioner of Public Lands Subject to like approval by the United States Geological Survey and the Qil Conservation Commission DATE: February 17, 1975 APPROVED: Oil Conservation Commission Subject to like approval by the United States Geological Survey and

The Commissioner of Public Lands

New Mexico.

The foregoing approvals are for the San Juan 32-7 Unit #14-08-001-441 1975 Drilling Program, San Juan County,

and the second second

TELEPHONE 505-827-2748



State of New Mexico



Commissioner of Public Lands

PHIL R. LUCERO COMMISSIONER

January 3, 1975

P. O. BOX 1148 SANTA FE, NEW MEXICO 87501

Northwest Pipeline Corporation One Park Central-Suite 1487 Denver, Colorado 80202

> Re: San Juan 32-7 Unit San Juan County, New Mexico FOURTERNTH EXPANDED PARTICIPATING AREA, Mesaverde Formation Effective September 1, 1974

> > FIFTRENTH EXPANDED PARTICIPATING AREA, Mesaverde Formation Effective October 1, 1974

> > SIXTERNTH EXPANDED PARTICIPATING AREA, Mesaverde Formation Effective November 1, 1974

ATTENTION: Mr. John M. Parker

Gentlemen:

This will acknowledge receipt of your letter dated December 26, 1974, together with Schedules XVI, XVII, and XVIII respectively showing the Fourteenth, Fifteenth and Sixteenth Expanded Participating Area for the Mesaverde formation of the San Juan 32-7 Unit Area.

Since it needs no official approval we have this date filed it for record purposes. This is subject to like acceptance by the United States Geological Survey.

We are retaining the one copy for our files.

Very truly yours.

RAY D. GRAHAM, Director 011 and Gas Department

PRL/RDG/s cc:

USGS-Roswell, New Mexico OCC- Santa Fe, New Mexico

State of New Mexico

TELETRONE 505-327-2748



PHIL R. LUCERO

COMMISSIONER



Commissioner of Public Lands

January 3, 1975

P. O. BOX 1148 SANTA FE, NEW MEXICO 87501

> Monthwest Pipeline Corporation One Fark Centrel-Suite 1467 Denver, Colorado 80202

Re: San Juan 52-7 Unit San Juan County, New Mexico FOURTENTH EXPENDED PARTICLESTING AREA, Messverde Formation Effective September 1, 1974

FIFTEENTH EXPANDED FARTICIEATING AREA, Massvorde Formation Effective October 1, 1974

SIXTERNTH EXPANDED PARTICIPATING AREA, Messaverde Formation Effective November 1, 1974

ATTENTION: MC. John M. Parker

seatlemen:

This will acknowledge receipt of year latter dated December 26, 1934, tegether with Schedulas XVI, XVII, and XVIII respectively showing the Fourteenth, Fifteenth and Sinteenth Ergended Serviceparing Area for the Meseverie formation of the San Juan 32-7 Unit Area.

Since it needs no official approval we have this date filed it for secord purposes. This is subject to like acceptance by the United States Coological Burvey.

de are reteining the one copy fur out files.

very truly yours,

PAY D. GRASSAM, Director . 041 and Cas Department

> SLIFENSIS cc: (SGS-Roswell, New Nexico (NCS- Santa Fe. New Mexico 🛩

Northwest Pipeline Corporation





JOHN M. PARKER DIRECTOR OF EXPLORATION

December 26, 1974

ONE PARK CENTRAL, SUITE 1487 DENVER, COLORADO 80202 303-623-9303

Mr. Carl C. Traywick Acting Area Oil and Gas Supervisor United States Geological Survey Post Office Drawer 1857 Roswell, New Mexico 88201

Commissioner of Public Lands State of New Mexico Attention: Mr. Ray D. Graham Post Office Box 1148 Santa Fe, New Mexico 87501

Oil Conservation Commission State of New Mexico Attention: Mr. A. L. Porter, Jr. Post Office Box 2088 Santa Fe, New Mexico 87501

Re:

: San Juan 32-7 Unit #14-08-001-441 San Juan County, New Mexico FOURTEENTH EXPANDED PARTICIPATING AREA, Mesaverde Formation Effective September 1, 1974

FIFTEENTH EXPANDED PARTICIPATING AREA, Mesaverde Formation Effective October 1, 1974

SIXTEENTH EXPANDED PARTICIPATING AREA, Mesaverde Formation Effective November 1, 1974

Gentlemen:

Pursuant to Section 11(a) of the San Juan 32-7 Unit Agreement, Northwest Pipeline Corporation, as Unit Operator, determined on the dates indicated below that the following wells capable of producing unitized substances in paying quantities from the Mesaverde formation has been completed upon acreage committed to this Unit and the Participating Area for the Mesaverde formation should be expanded as follows:

Acting Area Oil and Gas Supervisor Commissioner of Public Lands Oil Conservation Commission December 26, 1974 Page 2

FOURTEENTH EXPANDED PARTICIPATING AREA--Effective September 1, 1974

Drilling Block	Acres	Well No.
$\frac{T-32-N, R-7-W}{Sec. 36: E/2}$	320.00	San Juan 32-7 Unit Well #25

Pertinent data on this well is as follows:

The San Juan 32-7 Unit #25 Well, located 795' from the north line and 1680' from the east line of Section 36, Township 32 North, Range 7 West, N.M.P.M., was spudded July 31, 1974, and completed on August 14, 1974 at a total depth of 5890'. The Mesaverde Formation in the intervals between 5570'-5578'; 5588'-5596'; 5676'-5684'; 5720'-5728'; 5738'-5746'; 5756'-5772'; and 5805'-5824' was treated with a sand-water fracturing process on August 14, 1974. The well was shut-in on August 16, 1974, and after being shut-in for the seven (7) days the Mesaverde Formation was tested on August 23, 1974, and after a three-hour blow down period the well gauged 3958 MCF/d through a 3/4 inch choke and 5920 MCF/d by the calculated absolute open-flow method, with a SIPC of 1218 psia and a SIPT of 1218 psia. The determination that this well is capable of producing unitized substances in paying quantities from the Mesaverde Formation was made on August 23, 1974.

FIFTEENTH EXPANDED PARTICIPATING AREA--Effective October 1, 1974

Drilling Block	Acres	Well No.
<u>T-32-N, R-7-W</u> Sec. 35: E/2	320.00	San Juan 32-7 Unit Well #26

Pertinent data on this well is as follows:

The San Juan 32-7 Unit #26 Well, located 1060' from the north line and 950' from the east line of Section 35, Township 32 North, Range 7 West, N.M.P.M., was spudded August 15, 1974, and completed on August 28, 1974 at a total depth of 6160'. The Mesaverde Formation in the intervals between 5836'-5848'; 5860'-5868'; 5886'-5898'; 5984'-6000'; and 6012'-6036' was treated with a sand-water fracturing process on August 28, 1974. Acting Area Oil and Gas Supervisor Commissioner of Public Lands Oil Conservation Commission December 26, 1974 Page 3

> The well was shut-in on August 29, 1974, and after being shut-in for seven (7) days the Mesaverde Formation was tested on September 6, 1974, and after a three-hour blow down period the well gauged 2511 MCF/d through a 3/4 inch choke and 3178 MCF/d by the calculated absolute open-flow method, with a SIPC of 1115 psia and a SIPT of 1036 psia. The determination that this well is capable of producing unitized substances in paying quantities from the Mesaverde Formation was made on September 6, 1974.

SIXTEENTH EXPANDED PARTICIPATING AREA--Effective November 1, 1974

Drilling Block	Acres	Well No.
<u>T-32-N, R-7-W</u> Sec. 36: W/2	320.00	San Juan 32-7 Unit Well #27

Pertinent data on this well is as follows:

The San Juan 32-7 #27 Well, located 1850' from the west line and 1830' from the south line of Section 36, Township 32 North, Range 7 West, N.M.P.M., was spudded August 31, 1974, and completed on October 4, 1974 at a total depth of 6150'. The Mesaverde Formation in the intervals between 5778'-5786'; 5828'-5836'; and 5960'-5976' was treated with a sand-water fracturing process on September 14, 1974. The well was shut-in on September 26, 1974, and after being shut-in for seven (7) days the Mesaverde Formation was tested on October 4, 1974, and after a three-hour blow down period the well gauged 3001 MCF/d through a 3/4 inch choke and 3885 MCF/d by the calculated absolute open-flow method, with a SIPC of 1172 psia and a SIPT of 1172 psia. The determination that this well is capable of producing unitized substances in paying quantities from the Mesaverde Formation was made on October 4, 1974.

SIXTEENTH EXPANDED PARTICIPATING AREA--Effective November 1, 1974

Drilling Block	Acres	Well No.
<u>T-32-N, R-7-W</u> Sec. 35: W/2	320.00	San Juan 32-7 Unit Well #28

Pertinent data on this well is as follows:

The San Juan 32-7 Unit #28 Well, located 1700' from the west line and 1560' from the south line of Section 35,

Acting Area Oil and Gas Supervisor Commissioner of Public Lands Oil Conservation Commission December 26, 1974 Page 4

> Township 32 North, Range 7 West, N.M.P.M., was spudded September 16, 1974, and completed on October 9, 1974 at a total depth of 6020'. The Mesaverde Formation in the intervals between 5664'-5676'; 5724'-5732'; 5777'-5789'; 5818'-5842'; 5858'-5866'; 5878'-5884'; and 5916'- 5928' was treated with a sand-water fracturing process on September 29, 1974. The well was shut-in on October 1, 1974, and after being shut-in for seven (7) days the Mesaverde Formation was tested on October 9, 1974, and after a three-hour blow down period the well gauged 3164 MCF/d through a 3/4 inch choke and 4367 MCF/d by the calculated absolute open-flow method, with a SIPC of 1088 psia and a SIPT of 1085 psia. The determination that this well is capable of producing unitized substances in paying quantities from the Mesaverde Formation was made on October 9, 1974.

Attached are Schedules XVI, XVII, and XVIII respectively showing the Fourteenth, Fifteenth and Sixteenth Expanded Participating Area for the Mesaverde formation of the San Juan 32-7 Unit Area. These describe the Expanded Participating Area and show the percentage of unitized substances allocated to each unitized tract. Inasmuch as this needs no official approval, no provision is made therefor; and in the absence of disapproval, the expansions will become effective as follows:

Fourteenth Expanded Participating Area -- September 1, 1974 Fifteenth Expanded Participating Area --- October 1, 1974 Sixteenth Expanded Participating Area --- November 1, 1974

Copies of this letter and schedules are being sent to the working interest owners shown on the attached sheet.

Very truly yours,

John M. Parker Director of Exploration

BB:cak Attachments

SAN JUAN 32-7 UNIT

Working Interest Owners

Mr. J. Glenn Turner 1700 Mercantile Bank Building DaMas, TX 75201

General American Oil Company of Texas Attention: Mr. L. E. Dooley Meadows Building Dallas, TX 75206

El Paso Natural Gas Company Attention: James R. Permenter P. O. Box 1492 El Paso, TX 79978

Phillips Petroleum Company Attention: N. N. Beckner 1000 Security Life Building Denver, CO 80202 Mrs. Iris Gerber Damson 25 Mamaroneck Road Scarsdale, N.Y. 10583

Amoco Production Company Attention: Mr. T. M. Curtis Security Life Building Denver, CO 80202

Mr. Edward Gerber P. O. Box 234, Gracie Station New York, NY 10028

Northwest Pipelíne Corporation



JOHN M. PARKER DIRECTOR OF EXPLORATION ONE PARK CENTRAL SUITE 1487 DENVER, COLORADO 80202 303- 623-9303

September 18, 1974

Acting Area Oil & Gas Supervisor United States Geological Survey Drawer 1857 Roswell, New Mexico 88201

Commissioner of Public Lands State of New Mexico P.O. Box 1148 Santa Fe, New Mexico 87501

Oil Conservation Commission State of New Mexico P.O. Box 2088 Santa Fe, New Mexico 87501

Gentlemen:

OIL. CONS لأبار للجرير أربري Saria Fe

Re: San Juan 32-7 Unit #14-08-001-441 San Juan County, New Mexico Supplemental 1974 Drilling Program

The 1974 Supplemental Drilling Program dated August 29, 1974 for the SJ 32-7 Unit was approved by the regulatory bodies on the following dates:

United States Geological Survey	September	5,	1974
Commissioner of Public Lands	September	4,	1974
0il Conservation Commission	September	16,	1974

Copies of this letter are being sent to the working interest owners as shown on the attached sheet.

Very truly yours,

}

Bétty R. Burnett Supervisor of Contracts and Units

BB:cf

SAN JUAN 32-7 UNIT

Working Interest Owners

Mr. J. Glenn Turner 1700 Mercantile Bank Building Dallas, TX 75201

General American Oil Company of Texas Attention: Mr. L. E. Dooley Meadows Building Dallas, TX 75206

El Paso Natural Gas Company Attention: James R. Permenter P. O. Box 1492 El Paso, TX 79978

Phillips Petroleum Company Attention: N. N. Beckner 1000 Security Life Building Denver, CO 80202 Mrs. Iris Gerber Damson 366 Madison Avenue New York, NY 10017

Amoco Production Company Attention: Mr. T. M. Curtis Security Life Building Denver, CO 80202

Mr. Edward Gerber P. O. Box 234, Gracie Station New York, NY 10028

)

OIL CONSERVATION COMMISSION P. O. BOX 2088 SANTA FE NEW MEXICO 87501

September 16, 1974

Northwest Pipeline Corporation One Park Central, Suite 1487 Denver, Colorado 80202

Attention: Betty Burnett

Re: Supplemental 1974 Drilling Program, San Juan 32-7 Unit, San Juan County, New Mexico.

Gentlemen:

This is to advise that the New Mexico Oil Conservation Commission has this date approved the Supplemental 1974 Drilling Program providing for the drilling of two Mesaverde wells for the San Juan 32m7 Unit, San Juan County, New Mexico, subject to like approval by the United States Geological Survey and the Commissioner of Public Lands of the State of New Mexico.

One approved copy of the program is returned herewith.

Very truly yours,

A. L. PORTER, Jr. Secretary-Director

ALP/JEK/og

cc: United States Geological Survey Box 1857 Roswell, New Mexico

> Commissioner of Public Lands Santa Fe, New Mexico

OIL CONSERVATION COMMISSION PLOLBOX 2088 SANTA FE NEW MEXICO 87501

September 16, 1974

Lordinest Pipeline Corporation The Park Central, Fuite 1437 Denver, Colurado 30202

. stention: fetty Burnett

Re: Supplemental 1976 Orilling Program San Juan 32-7 Unit, San Juan County, Saw Mexico.

anexelsach

This is to advise that the few Mexico Dil Conservation Hommission has this date approved the Capelemental 1974 Drilling Program providing for the drilling of two Generate wells for the Sam Juan 32+7 built, for Juan County, Jew Hexico, subject to like approval by the United States for Device Forwey and the Tormissioner of Fublic Lende of the Tatte of New Yexico.

has approved copy of the program is rearned herewith.

Serv truit yours,

// L. PreteR, Jr. recretary--irector

DOVIEU ACC

co: United States Hoolegical Survey Box 1837 Coswell, How Sekico

Poweissioner of Public Lands Santa Fe, New Nexico

El Paso Natural Gas Company

El Paso, Texas 79978

September 12, 1974

Regional Oil & Gas Supervisor United States Geological Survey Drawer 1857 Roswell, New Mexico 88201

Commissioner of Public Lands State of New Mexico Post Office Box 1148 Santa Fe, New Mexico 87501

Oil Conservation Commission State of New Mexico Post Office Box 2088 Santa Fe, New Mexico 87501

> Re: San Juan 32-7 Unit Second Revision Dakota Participating Area Effective October 1, 1973 San Juan County, New Mexico

Gentlemen:

The referenced expansion of the San Juan 32-7 Unit Dakota Participating Area was approved by the Regulatory Agencies on the following dates:

United States Geological Survey	August 28, 1974
Commissioner of Public Lands	July 15, 1974
Oil Conservation Commission	July 16, 1974

Copies of this notice are being sent to the working interest owners of the San Juan 32-7 Unit.

Yours very truly, on Walnus

Don Wadsworth Landman Land Department Energy Resource Development

DW:sn S.J. 32-7, 5.0



United States Department of the Interior

GEOLOGICAL SURVEY

Drawer 1857 Roswell, New Mexico 88201

September 5, 1974

Northwest Pipeline Corporation Attention: Ms. Betty Burnett Suite 1487, One Park Central Denver, Colorado 80202

Gentlemen:

One approved copy of your supplemental 1974 plan of development for the San Juan 32-7 unit area, San Juan County, New Mexico, proposing the drilling of two Mesaverde wells on unit lands outside the existing Mesaverde participating area, is enclosed. Such plan was approved on this date subject to like approval by the appropriate officials of the State of New Mexico.

Sincerely yours,

(ORIG. SGD.) N. O. FREDERICK

N. O. FREDERICK Area Oil and Gas Supervisor

cc: Durango (w/cy plan) NMOCC, Santa Fe (ltr only) Com. Pub. Lands, Santa Fe (ltr only)

JAGillham:ds

State of New Mexico





Commissioner of Public Lands September 4, 1974

ALEX J. ARMIJO COMMISSIONER

P. O. BOX 1148 SANTA FE, NEW MEXICO

Northwest Pipeline Corporation One Park Central Suite 1487 Denver, Colorado 80202

> Re: San Juan 32-7 Unit San Juan County, New Mexico Supplemental 1974 Drilling Program

ATTENTION: Betty Burnett

Gentlemen:

The Commissioner of Public Lands has this date approved your Supplemental 1974 Drilling Program for the San Juan 32-7 Unit, San Juan County, New Mexico. This supplemental Drilling Program provides for the drilling of two additional Mesaverde wells.

Our approval is subject to like approval by the United States Geological Survey and the Oil Conservation Commission.

Enclosed is one approved copy of the plan.

Please remit a three (\$3.00) Dollar filing fee.

Very truly yours,


RAY D. GRAHAM, Director Oil and Gas Department

AJA/RDG/s encls. cc: USGS-Roswell, New Mexico OCC-Santa Fe, New Mexico

State of New Mexico







Commissioner of Public Lands

ALEX J. ARMIJO

P. O. BCX 1143 SANTA FE, NEW MEXICA

> Horzhwest Pipeliae Corporation One Fark Central Suite 1487 Seaver, Colorado 80202

Se: San Juan 32-7 Unit San Juan County, New Mex.co Supplemental 1974 Brilling Program

ATTATION: Letty Larpest

naueitne"

The Commissioner of Public Lands ass this date approved your supplemental 1974 Orilling Program for the Saw Juan 32-7 Unit, San Juan County, New Mexico. This supplemental Drilling Frogram provider for the culling of two auditional Meseverde wells.

Set approval to subject to like approval by the United States Gaorockets Survey and the Oil Conservation Completion.

Staloasd is one approved copy of the plan.

Please rents a three (93.00) Boliar follog fee.

ంజనులు దేవికుని భూపికి

AAT D. GRAJAM, Director Juli and Cas Department

uncs-karaili, new heaten Dec-Seuts Fe, new heaten Northwest Pipeline Corporation



JOHN M. PARKER DIRECTOR OF EXPLORATION ONE PARK CENTRAL SUITE 1487 DENVER, COLORADO 80202 303- 623-9303

August 29, 1974

Mr. Carl C. Traywick (3) Acting Area Oil & Gas Supervisor United States Geological Survey Drawer 1857 Roswell, New Mexico 88201

Commissioner of Public Lands (3) State of New Mexico Attn: Mr. Ray D. Graham P. O. Box 1148 Santa Fe, New Mexico 87501

Oil Conservation Commission (2) State of New Mexico Attn: Mr. A. L. Porter Jr. P. O. Box 2088 Santa Fe, New Mexico 87501

Gentlemen:

RE: San Juan 32-7 Unit #14-08-001-441 San Juan County, New Mexico Supplemental 1974 Drilling Program

On May 30, 1974, Northwest Pipeline Corporation, as Unit Operator, iiled a drilling program providing for the drilling of two Mesaverde test wells.

Northwest Pipeline Corporation now desires, and with the concurrence of a necessary majority of the Unit Working Interest owners, to amend this 1974 Program and provide for the drilling of the following additional wells during 1974:

Well No.	Drilling Block	Formation
#27	W/2 Section 36-32N-7W	Mesaverde
#28	W/2 Section 35-32N-7W	Mesaverde

Northwest Pipeline Corporation



Regional Oil & Gas Supervisor Commissioner of Public Lands Oil Conservation Commission August 29, 1974 Page Two

These wells will be drilled by Northwest Pipeline Corporation, as Unit Operator, on a spacing unit which is not presently within the existing Mesaverde Participating Area.

In addition to these wells, as Unit Operator, we will drill any offset wells required to prevent drainage of unitized substances, and any other wells deemed necessary by the Unit Operator and the working interest owners.

If this Supplemental Drilling Program is acceptable, please signify your approval as required under Section 10 of the Unit Agreement in the space provided on the attached sheet and return an approved copy to this office.

Copies of this letter are being sent to the working interest owners shown on the attached sheet.

Very truly yours,

Betty Rumert

Betty Burnett Supervisor of Contracts & Units

BB:dms

Enclosures

APPROVED:	Area Oil and Gas Supervisor United States Geological Survey Subject to like approval by the Commissioner of Public Lands and the Oil Conservation Commission	DATE:
APPROVED:	Commissioner of Public Lands Subject to like approval by the United States Geological Survey and the Oil Conservation Commission Oil Conservation Commission Subject to like approval by the United States Geological Survey and The Commissioner of Public Lands	DATE: DATE: Depr 16, 1974

The foregoing approvals are for the 1974 Drilling Program (Revised August 29, 1974) San Juan 32-7 Unit, No. 14-08-001-441, San Juan County, New Mexico.

.

SAN JUAN 32-7 UNIT

Working Interest Owners

Mr. J. Glenn Turner 1700 Mercantile Bank Building Dallas, TX 75201

General American Oil Company of Texas Attention: Mr. L. E. Dooley Meadows Building Dallas, TX 75206

El Paso Natural Gas Company Attention: James R. Permenter P. O. Box 1492 El Paso, TX 79978

Phillips Petroleum Company Attention: N. N. Beckner 1000 Security Life Building Denver, CO 80202 Mrs. Iris Gerber Damson 366 Madison Avenue New York, NY 10017


Amoco Production Company Attention: Mr. T. M. Curtis Security Life Building Denver, CO 80202

Mr. Edward Gerber P. O. Box 234, Gracie Station New York, NY 10028



UNITED STATES DEPARTMENT OF THE INTERIOR GEOLOGICAL SURVEY

Drawer 1857 Roswell, New Mexico 88201



August 28, 1974

El Paso Natural Gas Company Attention: Mr. James R. Permenter P.O. Box 1492 El Paso, Texas 79999

Gentlemen:

The second revision of the Dakota participating area of the San Juan 32-7 unit agreement, San Juan County, New Mexico, I-Sec. No. 14-08-001-441, was approved on August 28, 1974, by the Acting Area Oil and Gas Supervisor, U. S. Geological Survey, effective as of October 1, 1973.

The second Dakota revision adds 320.00 acres described as the S_2^1 of section 22, T. 32 N., R. 7 W., N.M.P.M, thereby enlarging the Dakota participating area to 938.38 acres. Such revision is based on information obtained by the completion of unit well No. 44 located in the SE4SW% of section 22 as a commercial well. Unit well No. 44 was completed on October 4, 1973, for a calculated absolute open flow potential of 2,682 MCFGPD from the Dakota interval 8,038 to 8,156 feet.

Copies of the approved application are being distributed to the appropriate Federal offices and three copies are returned herewith. You are requested to furnish the State of New Mexico and all interested parties with appropriate evidence of this approval.

Sincerely yours,

CAPIL C. TRAYWICK

CARL C. TRAYWICK Acting Area Oil and Gas Supervisor

cc:

BLM, Santa Fe (ltr only) MMOCC, Santa Fe (ltr only) Com. Pub. Lands, Santa Fe (ltr only)

Durango (w/cy appln)

ARStall:ds



-

OIL CONSERVATION COMMISSION P. O. BOX 2088 SANTA FE, NEW MEXICO 87501

July 16, 1974

Jem

El Paso Natural Gas Company P. O. Box 1492 El Paso, Texas 79978

Attention: Mr. James R. Permenter

Re: Second Expanded Participating Area, Dakota Formation, San Juan 32-7 Unit, San Juan County, New Mexico.

Gentlemen:

. . . .

This is to advise that the New Mexico Oil Conservation Commission has this date approved the Second Expanded Participating Area, Dakota Formation for the San Juan 32-7 Unit, San Juan County, New Mexico, subject to like approval by the United States Geological Survey and the Commissioner of Public Lands of the State of New Mexico.

Five approved copies of the application are being forwarded to the United States Geological Survey, Roswell, New Maxico, and two copies are returned to the Commissioner of Public Lands.

Very truly yours,

A. L. PORTER, Jr. Secretary-Director

ALP/JEK/og

cc: Oil Conservation Commission Artesis, Aztec, Hobbs

State of New Mexico



<u>TELEPHONE</u> 505-827-2748

P. O. BOX 1148

SANTA FE, NEW MEXICO

Commissioner of Public Lands

July 15, 1974

ALEX J. ARMIJO COMMISSIONER

> El Paso Natural Gas Company P. O. Box 1492 El Paso, Texas 79999

> > Re: San Juan 32-7 Unit San Juan County, New Mexico SECOND EXPANDED PARTICIPATING AREA, DAKOTA FORMATION Effective October 1, 1974

Attention Mr. James R. Permenter

Centlemen:

The Commissioner of Public Lands has this date approved the Second Expanded Participating Area for the Dakota Formation for the San Juan 32-7 Unit in San Juan County, New Mexico. This approval is subject to like approval by the United States Geological Survey and the Oil Conservation Commission.

We are handing eight (8) copies of the application to the Oil Conservation Commission requesting them to forward five (5) copies to the United States Geological Survey in Roswell, New Mexico for their consideration. Two (2) copies to be returned to the Commissioner of Public Lands and one (1) copy must be retained by the Oil Conservation Commission. After this application has been approved and signed by the United States Geological Survey, two (2) copies should be returned to El Paso Natural Gas Company.

Very truly yours,

RAY D. GRAHAM, DIRECTOR OIL AND GAS DIVISION

AJA: RDG:rz cc: OCC-Santa Fe, New Mexico (copy of letter & 8 copies of application) USGS-Roswell, New Mexico (copy of letter only)

State of New Mexico



Commissionar d'Ruble Lands

CLEAD ARMINO

* • • • • • • • • • • • • • • •

14. 0, 80% * 43 SAND 또로, NEW MEXES

an Para Saun Leonard Araba (Leonard) - y - sha - s - saun - saun - s

ుడు ప్రధానికి కొండినికి కొండిని కొండి సంగాణ **చెందుకోళ్ళ**ు సంగార్ధించి కోలినికి ప్రధిణ్యంత్ ప్రధిణ్యుల్ కోలినికి కారించిని జార్యండు 1, ప్రధిత్ త్రిపించిని జారించింది జార్యండు 1, ప్రధిత్

The state of the second state of the second second

. 🛃 (1968) (1970) (1970)

المنتك والاعتقادة بعد الله عند أن المحاد أن المحادية والتمع والتمع الأعلى ويهويهو الروام الروام. استنباذ المعادلية المحادة بعد أن عاد أن المحاد أن المحادية والمحالية المحادية والمحادية والمحادية الروام الروام الرواد الرحاد المعادلية العادي المحادية أن علم المحادة المحافظية والمحادية والمحادية والمحادية والمحادية الروام الم الرواح المحادية العادية المحادية المحادية المحادية المحادية المحادية والمحادية والمحادية والمحادية المحادية الم الرواح المحادية العادية المحادية المحادية المحادية المحادية المحادية المحادية المحادية المحادية المحادية ال

(a) State and the analysis of the second of the spicit contract of the second of th

and a state of Abad™r and Aba State of the Abad State of the

r forsen de la

్లు ప్రతిష్టులు ఉంది. ఈ మూలిల్ సినియా ఉంది సంవర్ణ సౌకర్ణ సౌకర్ణ సౌకర్ణ సౌకర్ణ సౌకర్ణ సౌకర్ణ సౌకర్ణ సౌకర్ణ సౌకర్ - గ్రామంత్రిని, మొదలు గుడుగుడు గ్రామంలు గ్రామంలో సౌకర్ణను ముడ్రాంగ్ El Paso Natural Gas Company

El Paso, Jexas 79978

July 9, 1974

Regional Oil and Gas Supervisor United States Geological Survey Post Office Drawer 1857 Roswell, New Mexico 88201

Commissioner of Public Lands State of New Mexico Post Office Box 1148 Santa Fe, New Mexico 87501

Oil Conservation Commission State of New Mexico Post Office Box 2088 Santa Fe, New Mexico 87501

JHL 15 3 US AH, TU

Re: San Juan 32-7 Unit #14-08-001-441 San Juan County, New Mexico SECOND EXPANDED PARTICIPATING AREA, Dakota Formation Effective October 1, 1973

Gentlemen:

ء مہ

Pursuant to Section 11(b) of the San Juan 32-7 Unit Agreement, #14-08-001-441, approved December 16, 1952, El Paso Natural Gas Company, as Unit Operator, determined on the date indicated below that one (1) additional well capable of producing unitized substances in paying quantities from the Dakota Formation has been completed upon acreage committed to this Unit, and the Participating Area for the Dakota Formation should be expanded as follows:

SECOND EXPANDED	PARTICIPATING	AREA -	Effective	October	1,	1973
Drilling Block		Acres		Well	No.	-
T-32-N, R-7-W Sec. 22: S/2	:	320.00		San J Unit		32-7

Pertinent data on this well is as follows:

The San Juan 32-7 Unit #44 Well, located 1150' from the South line and 1800' from the West line of Section 22, Township 32 North, Range 7 West, N.M.P.M., was spudded on September 4, 1973, and completed on September 20, 1973 at a total depth of 8211'. The Dakota Formation at the intervals of 8038', 8076', 8080', 8084', 8100', 8138', 8156' was treated with a sand-water fracturing process on September 18, 1973. The well was shut-in on September 20, 1973, and after Regional Oil and Gas Supervisor Commissioner of Public Lands Oil Conservation Commission Page Two

> being shut-in for fourteen (14) days the Dakota Formation was tested on October 4, 1973, and after a three-hour blow down period the well gauged 2617 MCF/D through a 3/4" choke and 2682 MCF/D by the calculated absolute open-flow method, with an SIPC of 2564 psia and an SIPT of 2483 psia. The determination that this well is capable of producing unitized substances in paying quantities from the Dakota Formation was made on October 4, 1973.

In support of this application, the following listed Exhibits are made a part hereof:

EXHIBIT "A"

Ownership map reflecting the boundaries of the Unit and the proposed Second Expansion of the Dakota Participating Area.

EXHIBIT "B"

Geological report on the Second Expansion of the Participating Area within the San Juan 32-7 Unit.

EXHIBIT "C"

Plate No. 1: San Juan 32-7 Unit Subsurface Structure Contour Map. Plate No. 2: San Juan 32-7 Unit Isopachous Map.

EXHIBIT "D"

Schedule of Dakota Area Production.

Attached is Schedule III, which shows the proposed Second Expanded Participating Area for the Dakota Formation in the San Juan 32-7 Unit Area. This schedule described the Expanded Participating Area, shows the percentages of unitized substances allocated to each unitized tract, and the percentages of ownership in each tract.

If this Second Expanded Participating Area of the Dakota Formation meets with your approval, please indicate such approval in the space provided on the attached sheet and return an approved copy hereof for our files.

6.

Regional Oil and Gas Supervisor Commissioner of Public Lands Oil Conservation Commission Page Three

Copies of this letter are being sent to the working interest owners shown on the attached sheet.

Yours very truly,

James R. Permenter

€ -

Supervising Landman Land Department Energy Resource Development

JRP:RGC:1j Enclosures SJ 32-7 Unit 4.3

cc: Mr. Antonio Martinez Executive Director New Mexico Oil & Gas Accounting Commission Post Office Box 2308 Santa Fe, New Mexico 87501 **APPROVED:**

Regional Oil & Gas Supervisor United States Geological Survey Subject to like approval by the Commissioner of Public Lands and the Oil Conservation Commission

APPROVED:

Commissioner of Rublic Lands Subject to like approval by the United States Geological Survey and the Oil Conservation Commission

APPROVED:

Oil Conservation Commission Subject to like approval by the United States Geological Survey and the Commissioner of Public Lands

DATE:_____

DATE: July 15, 1974

Luy 16, 1974 DATE:

The foregoing approvals are for the Second Expanded Participating Area of the Dakota Formation for the San Juan 32-7 Unit, #14-08-001-441, San Juan County, New Mexico.

61

SAN JUAN 32-7 UNIT Working Interest Owners

Amoco Production Company (3)

Mrs. Iris Gerber Damson

General American Oil Company of Texas

.

Mr. Edward Gerber

Northwest Pipeline Corporation

Phillips Petroleum Company

Mr. J. Glenn Turner

El Paso Natural Gas Company

El Paso, Jexas 79978

July 9, 1974

Commissioner of Public Lands State of New Mexico Post Office Box 1148 Santa Fe, New Mexico 87501

> Re: San Juan 32-7 Unit #14-08-001-441 San Juan County, New Mexico SECOND EXPANDED PARTICIPATING AREA, Dakota Formation Effective October 1, 1974

Gentlemen:

We are enclosing for your approval eight (8) copies of an Application for Approval of the Second Expanded Participating Area of the Dakota Formation for the referenced Unit.

If this Application meets with your approval, please execute all copies and forward them to the Oil Conservation Commission for its approval and execution. After this Application has been signed by the Commissioner of Public Lands and the Oil Conservation Commission, the Commissioner of Public Lands should retain two (2) copies for his file and the Oil Conservation Commission should retain one (1) copy for its file, and five (5) copies should be forwarded to the United States Geological Survey in Roswell, New Mexico, for its approval and further handling. After this Application has been approved and signed by the United States Geological Survey, two (2) copies should be returned to El Paso.

Yours very truly,

James R. Permenter

James R. Permenter Supervising Landman Land Department Energy Resource Development

JRP:RCG:lj Attachments SJ 32-7 4.3

cc: Regional Oil and Gas Supervisor United States Geological Survey Drawer 1857 Roswell, New Mexico 88201 Oil Conservation Commission State of New Mexico Post Office Box 2088 Santa Fe, New Mexico 87501





ONE PARK CENTRAL SUITE 1487 DENVER, COLORADO 80202 303- 623-9303

JOHN M. PARKER DIRECTOR OF EXPLORATION

July 2, 1974

Area Oil & Gas Supervisor United States Geological Survey Drawer 1857 Roswell, New Mexico 88201

Commissioner of Public Lands State of New Mexico P. O. Box 1148 Santa Fe, New Mexico 87501

Oil Conservation Commissioner State of New Mexico P. O. Box 2088 Santa Fe, New Mexico 87501

111

RE: San Juan 32-7 Unit No. 14-08-001-441 San Juan County, New Mexico 1974 Drilling Program (Revised)

Gentlemen:

The 1974 Revised Drilling Program dated May 30, 1974, for the San Juan 32-7 Unit was approved by the regulatory bodies on the following dates:

Commissioner of Public Lands	June 5, 1974
Oil Conservation Commission	June 18, 1974
United States Geological Survey	June 28, 1974

Copies of this letter are being sent to the working interest owners as shown on the attached sheet.

Very truly yours,

etty curnet

Betty Burnett Supervisor of Units and Contracts

cak Attachment cc: Working Interest Owners SAN JUAN 32-7 UNIT Working Interest Owners

Mrs. Iris Gerber Damson 366 Madison Avenue New York, New York 10017

General American Oil Company of Texas Meadows Building Dallas, Texas 75206

Mr. Edward Gerber P. O. Box 234 Gracie Station New York, New York 10028

Phillips Petroleum Company 1300 Security Life Building Denver, Colorado 80202

Mr. J. Glenn Turner 1700 Mercantile Bank Building Dallas, Texas 75201


.



United States Department of the Interior

GEOLOGICAL SURVEY

Drawer 1857 Roswell, New Mexico 88201



June 28, 1974

Northwest Pipeline Corporation Attention: Ms. Betty Burnett Suite 1487, One Park Central Denver, Colorado 80202

On this date, your revised 1974 plan of development for the San Juan 32-7 unit area, San Juan County, New Mexico, wherein you propose the drilling of two unit Mesaverde wells, was approved. Such approval is subject to like approval by the appropriate officials of the State of New Mexico.

One approved copy of the plan is enclosed.

Sincerely yours,

ORIG. SGD.) CARL C. TRAYWICK CARL C. TRAYWICK Acting Area Oil & Gas Supervisor

cc: Durango (w/cy plan) NMOCC, Santa Fe (ltr. only)√ Com. of Pub. Lands, Santa Fe (ltr. only)

JAG:td



ORIG. SGD. CARL C. TRAYWICK

OIL CONSERVATION COMMISSION P. O. BOX 2088 SANTA FE, NEW MEXICO 87501

gen 14-20

June 18, 1974

Northwest Pipeline Corporation One Park Central, Suite 1487 Denver, Colorado 80202

Attention: Betty Burnett

Re: 1974 Drilling Program (Revised) San Juan 32-7 Unit, San Juan County, New Mexico

Gentlemen:

This is to advise that the New Mexico Oil Conservation Commission has this date approved the Revised Drilling Program for the calendar year 1974 providing for the drilling of two Mesaverde wells for the San Juan 32-7 Unit, San Juan County, New Mexico, subject to like approval by the United States Geological Survey and the Commissioner of Public Lands of the State of New Mexico.

Two approved copies of the program are returned herewith.

Very truly yours,

A. L. PORTER, Jr. Secretary-Director

ALP/JEK/og

cc: Commissioner of Public Lands - Santa Fe United States Geological Survey - Roswell

OIL CONSERVATION COMMISSION P. O. BOX 2088 SANTA FE, NEW MEXICO 87501

June 13, 1974

Cortinest Pipeline Corporation One Park Central, Suite 1407 Denver, Colorado 80262

Attention: Setty Burnett

Re: 1974 Drilling Program (Revised)
San Juar 35+7 Unit, Sar Juan
County, Vew Mexico

Scatlemen:

This is to advise that the Vew Verico Oil Conservation Commission has this date approved the Revised Drilling Program for the calendar year 1974 providing for the drilling of two Mesaverde wells for the San Juan 32-7 Unit, San Juan County, New Mexico, subject to like approval by the United States Geological Survey and the Commissioner of Public Lands of the State of New Mexico.

Two approved copies of the program are returned herewith.

Very truly yours,

A. L. PORTER, Jr. Secretary-Ofrector

ALP / JUK/ 0g

cc: Commissioner of Public Lands - Santa Fe
United States Geological Survey - Roswell

State of New Mexico



Commissioner of Public Lands

June 5, 1974

a Africa de la composición de	an Array
Strain L.	
TER	HOME
505-82	7-2748
42	<u> </u>

P. O. BOX 1148 SANTA FE. NEW MEXICO

Northwest Pipeline Corporation One Park Central Suite 1487 Denver, Colorado 80202

> Re: San Juan 32+7 Unit San Juan County, New Mexico 1974 Drilling Program (Revised)

Attention Setty Burnett

Gentlomen:

The Commissioner of Public Lands has this date approved your Revised 1974 Drilling Program dated Hay 30, 1974, and provides for the drilling of wells 25 and 26 during the year 1974. This plan is for the San Juan 32-7 Unit, San Juan County, New Mexico this approval is subject to like approval by the United States Geological Survey and the Oil Conservation Coumission.

Enclosed is one approved copy of the plan.

Please remit a three (\$3.00) dollar filing fee.

Very truly yours,

RAY D. GRAHAM, DIRECTOR OIL & GAS DIVISION

AJA/RDG/rr Enclosure cc:

USGS-	Roswel	11,	New 1	Maxico	
-220	Santa	Ze,	New	Mexico	



ALEX J. ARMIJO Commissioner

State of New Mexico





36

Commissioner of Public Lands

P. O. BUX 1142 SNMA FE, NEW MEXICC

ப்பட்ட பட்டார். இன்றி பிருதிய பிராமா காதி பிரிகள் பிருதியாக பிர சித்திக்கிய பிருதியாக துக்கப்பிக்கிகள் திக்கி

and the second second second second

· · · · · ·

ು ಸಂಭಾಸವಾಗಿದೆ ಮಾಡಿದ್ದಾರೆ. ಇಲ್ಲಾರು ಮಾಡಲಾಗಿ ಮುಂದಿಗೆ ಮುಂದಿ ಸಾಮಾನ್ಯ ಸ್ಪಾರ್ಥಿ ಮಾಡಲ್ ತಾಡು ತಾಡುತ್ತದೆ. ಹಿಂದಿಗಳು ಸಂಧಿತಿ ಮಾಡಲಾಗಿ ಸಾಮಾನ್ ಸಾಗಿದ್ದು ಬೇಗಿ ಸಿಲ್ಲಿ ಬಗ್ಗೆ ಬೇಕಿದ್ದು ಮಾಡಿ ಸಿರ್ಧಾರ್ಶ ಮಾಡಿ ಸಾಮಾನ್ ಮಾಡಿ ತಾಡುತ್ತಿದೆ. ತಿಂದಿ ಸಂಧಾನಿ ಬೇಗಿ ಸಿರ್ಧಾರ್ಶ ಸಾಮಾನ್ ಸಿಲ್ಲಿ ಬೇಕಿಸುವ ಸಿರ್ಧಿಸ್ ಮಾಡಿಗೂ ತೊಂದಿ ಮಾಡಿ ಮಾಡಿ ಮಾಡಿ ಮಾಡಿತು. ಬೇಕಿ ಸಿರ್ಧಾರ್ಶ ಮಾಡಿಗೆ ಸಾಮಾನ್ ಸಾಮಾನ್ ಸಿರ್ಧಾರ್ಶ ಸಿರ್ಧಿಸಿ ಸಿರ್ಧಾರ್ಶ ಮಾಡಿ ಮಾಡಿ ಮಾಡಿ ಮಾಡಿ ಮಾಡಿ ಮಾಡಿತು. ಸಿರ್ಧಾರ್ಶ ಸಿರ್ಧಾರ್ಶ್ ಸಾಮಾನ್ ಸಿರ್ಧಾರ್ಶ್ ಸಿರ್ಧಾರ್ಶ ಸಿರ್ಧಾರ್ಶ ಸಿರ್ಧಾರ್ಶ ಸಿರ್ಧಾರ್ಶ ಸಿರ್ಧಾರ್ಶ ಸಿರ್ಧಾರ್ಶ ಸಿರ್ಧಾರ್ಶ ಸಿರ್ಧಿಗಳು ಸಿರ್ಧಾರ್ಶ್ ಸಿರ್ಧಾರ್ಶ್ ಸಿರ್ಧಾರ್ಶ ಸಿರ್ಧಾರ್ಶ ಸಿರ್ಧಾರ್ಶ ಸಿರ್ಧಾರ್ಶ ಸಿರ್ಧಾರ್ಶ ಸಿರ್ಧಾರ್ಶ ಸಿರ್ಧಾರ್ಶ ಸಿರ್ಧಾರ್ಶ

化合物化合物 化化合物 化化合物 法批判规定 网络小学家 化过度输出分词

and a walk matches (it as a second a about shear a

atter strad

an Multing Statistics and Alexandress 2011 In Statistics and Alexandress and Alexandress and Alexandress and Alexandress and Alexandress and Alexandr

> ನಾನ ನಿರ್ಮಾರಣ ಸಾಧಾರಿನ ಮನ್ನು ಕಾರ್ಯ ಪ್ರಿಕಿಷ್ಠಿಕ ಸ್ಪೋತಿಹಾಡ್ಯಿನ ನಿರ್ಧಾಮದ ನಿರ್ಧಾಮ ಗತ್ತನ್ನೇ ಕ್ರೇರ್ಷನ ನಡೆಗೆ ಹೇಳಿದ ನಡೆಗೆ ಹೇಳಿದ್ದರೆ ಕ್ರೈಲ್ಯಾನ್

Northwest Pipeline Corporation



JUN 2 8 1974 DELVER, COLORADO 80202 S. CONSERVATION

JOHN M. PARKER DIRECTOR OF EXPLORATION

May 30, 1974

Mr. N.O. Frederick Area Oil & Gas Supervisor United States Geological Survey Drawer 1857 Roswell, New Mexico 88201

Commissioner of Public Lands State of New Mexico Atten: Ray D. Graham P.O. Box 1148 Santa Fe, New Mexico 87501

Oil Conservation Commission State of New Mexico Atten: A. L. Porter, Jr. P. O. Box 2088 Santa Fe, New Mexico 87501

Re: San Juan 32-7 Unit #14-08-001-441 San Juan County, New Mexico 1974 Drilling Program (Revised)

Gentlemen:

By letter dated January 23, 1974, El Paso Natural Gas Company, the then Unit Operator, filed a drilling program providing for no wells.

Northwest Pipeline Corporation has been in touch with the working interest owners and has received the necessary concurrence to propose the drilling of the following wells during 1974:

Well No.	Drilling Block	Formation
25	E/2 Sec. 36-32N-7W	Mesaverde
26	E/2 Sec. 35-32N-7W	Mesaverde

Northwest Pipeline Corporation



Regional Oil & Gas Supervisor Commissioner of Public Lands Oil Conservation Commission May 30, 1974 Page Two

Northwest Pipeline Corporation, as Unit Operator, will drill any offset wells that may be required to prevent drainage of unitized substances, and any other wells subsequently deemed necessary or which are requested by the Unit Operator and the working interest owners.

If this Drilling Program is acceptable, please signify your approval as required under Section 10 of the Unit Agreement in the space provided on the attached sheet and return an approved copy to Northwest Pipeline Corporation.

Copies of this Drilling Program are being sent to the working interest owners as shown on the attached sheet.

Very truly yours,

Betty Burnett Supervisor of Contracts & Units

BB:hc Enclosures

APPROVED:		DATE:	
	Area Oil and Gas Supervisor United States Geological Survey Subject to like approval by the Commissioner of Public Lands and the Oil Conservation Commission		
APPROVED:	Commissioner of Public Lands	DATE:	. <u></u>
	Subject to like approval by the United States Geological Survey and the Oil Conservation Commission		
APPROVED:	Oil Conservation Commission Subject to like approval by the United States Geological Survey and The Commissioner of Public Lands	DATE: _	<u>+ una 18,19</u> 74

The foregoing approvals are for the 1974 Drilling Program (Revised May 30, 1974) San Juan 32-7 Unit, No. 14-08-001-441, San Juan County, New Mexico.

El Paso Natural Gas Company

El Paso, Jexas 79978

May 30, 1974

Regional Oil and Gas Supervisor United States Geological Survey Drawer 1857 Roswell, New Mexico 88201

Commissioner of Public Lands State of New Mexico Post Office Box 1148 Santa Fe, New Mexico 87501

Oil Conservation Commission State of New Mexico Post Office Box 2088 SantaF e, New Mexico 87501

> Re: San Juan 32-7 Unit #14-08-001-441 San Juan County, New Mexico NOTICE OF COMPLETION OF NON-COMMERCIAL WELLS, Dakota Formation

WIX

Gentlemen:

El Paso Natural Gas Company, as Unit Operator, has concluded that the following described wells, which were drilled by El Paso, as Unit Operator, are not capable of producing unitized substances in paying quantities from the Dakota Formation:

The San Juan 32-7 Unit #34 Well is located 1080' from the North line and 1190' from the East line of Section 27, T-32-N, R-7-W, N.M.P.M. This well was spudded on October 6, 1973 and completed on October 25, 1973 at a total depth of 8243'. The Dakota Formation at the intervals of 8110', 8120', 8161', 8170', 8172', 8184' and 8208' was treated with a sand-water fracturing process on October 19, 1973, and after being shut-in for fourteen (14) days the Dakota Formation was tested on November 8, 1973 and following a three (3) hour blow down period gauged 1081 MCF/D through a 3/4" choke and 1088 MCF/D by the calculated absolute openflow method with an SIPC of 2610 psia and an SIPT of 44] psia. The determination that this well is not capable of producing unitized substances in paying quantities from the Dakota Formation was made on November 8, 1973.

May 30, 1974

Regional Oil and Gas Supervisor Commissioner of Public Lands Oil Conservation Commission Page Two

> The San Juan 32-7 Unit #43 Well is located 1060' from the North line and 1660' from the East line of Section 21, Township 32 North, Range 7 West, N.M.P.M. This well was spudded on September 20, 1973 and completed on October 6, 1973 at a total depth of 7993'. The Dakota Formation in the intervals between 7827'-7839', 7872'-7884', 7894'-7900', 7910'-7916', 7930'-7936', and 7946'-7952' was treated with a sand-water fracturing process on October 2, 1973. The Dakota Formation was shut-in on October 7, 1973, and after being shut-in for ten (10) days, the Dakota Formation was tested on October 17, 1973 and following a three (3) hour blow down period gauged 974 MCF/D through a 3/4" choke and 987 MCF/D by the calculated absolute open-flow method, with an SIPC of 2772 psia and an SIPT of 1384 psia. The determination that this well is not capable of producing unitized substances in paying quantities from the Dakota Formation was made on October 17, 1973.

Inasmuch as this needs no official approval, pursuant to Section 11 of the San Juan 32-7 Unit Agreement, no provision is made therefore, and in the absence of disapproval, these determinations shall be effective as of the dates the subject wells were tested.

Copies of this letter are being sent to the working interest owners as shown on the attached sheet.

Yours very truly,

James & lemmen E

James R. Permenter for Supervising Landman Land Department Energy Resource Development

JRP:RGC:1j SJ 32-7 Unit 4.3.1

SAN JUAN 32-7 UNIT Working Interest Owners

Amoco Production Company (3)


۰.

Mrs. Iris Gerber Damson General American Oil Company of Texas Mr. Edward Gerber Phillips Petroleum Company Mr. J. Glenn Turner Northwest Pipeline Corporation





505-827-2748



Commissioner of Public Lands

March 27, 1974

ALEX J. ARMIJO COMMISSIONER

P. O. BOX 1148 SANTA FE, NEW MEXICO

El Paso Natural Gas Company P. O. Box 1492 El Paso, Texas 79999

> Re: RESIGNATION AND DESIGNATION OF UNIT OPERATOR Cox Canyon Unit San Juan 29-5 Unit San Juan 29-6 Unit San Juan 30-5 Unit San Juan 31-6 Unit San Juan 32-7 Unit San Juan 32-8 Unit

ATTENTION: Mr. James R. Permenter

Gentlemen:

The Commissioner of Public Lands has this date approved the resignation of El Paso Natural Gas Company as Unit Operator and the designation of Northwest Pipeline Corporation to succeed El Paso as Unit Operator of the captioned Units.

Your letter states that you are submitting the Resignation and Designation for the San Juan 32-5 Unit. However, it was not enclosed with the rest of the instruments. Please submit the proper instruments for this particular unit.

Two approved copies of the instrument are returned herewith.

Very truly yours,

RAY D. GRAHAM, Director Oil and Gas Department

AJA/RDG/s encls. cc: USGS-Roswell, New Mexico OCC- Santa Fe, New Mexico

> Northwest Pipeline Corporation P. O. Box 1526 Salt Lake City, Utah 87111



OIL CONSERVATION COMMISSION P. O. BOX 2088 SANTA FE, NEW MEXICO 87501

March 25, 1974

41)

El Paso Natural Gas Company P. O. Box 1492 El Paso, Texas 79978

Attention: Mr. T. W. Bittick

Re: Change of Unit Operator San Juan 32-7 Unit, San Juan County, New Mexico

Gentlemen:

This is to advise that the New Mexico Oil Conservation Commission has this date approved the resignation of El Paso Natural Gas Company as Unit Operator and the designation of Northwest Pipeline Corporation to succeed El Paso as Unit Operator of the San Juan 32-7 Unit, San Juan County, New Mexico, subject to like approval by the United States Geological Survey and the Commissioner of Public Lands of the State of New Mexico.

Two approved copies of the instrument are returned herewith.

Very truly yours,

A. L. PORTER, Jr. Secretary-Director

ALP/JEK/og

Hickory

cc: Commissioner of Public Lands - Santa Fe
U. S. Geological Survey - Rosvell

Northwest Pipeline Corporation (With Attachments) P. O. Box 1526 Salt Lake City, Utah 84111

OIL CONSERVATION COMMISSION P. D. BOX 2088 SANTA FE. NEW MEXICO 87501

4701 .80 James

N **Peso Vatural Gas Comman** P. C. Box 1492 N Paso C. ma**s 7**9978

Hitembian N. T. N. Rittin

coinners of M Ressearch nel joint 7 M and roll opines was unionel one

tasrelasso

Note is to advise that the New Yould's will be servation for dealer has this uses approved the restraction of Prior Satural New Scopany as Unit Operator and the defination of Southwese Constice Corporation to success "Lines or out Societary of the San Jun 32-7 Patty San Juan Course Joy Servation and action to approve by the United States Geological Survey and the Southers of Public Lands of the Sector of New Sation

"to approved copies of the institute to control leproch.

Leave triant vas?

Secretary- Srector

ALE/JEK/Og

cc: Commissioner of Public Lands - Santa Mo. U. S. Geological Survey - Koswell

.

Morthwest FigeLine Corporation (Eith Attachments) P. O. Box 1526 Salt Lake City, Ftab 34111

El Paso Matural Gas Company 420

El Paso, Texas 79978

March 8, 1974

Regional Oil & Gas Supervisor United States Geological Survey Drawer 1857 Roswell, New Mexico 88201

Commissioner of Public Lands State of New Mexico Post Office Box 1148 Santa Fe, New Mexico 87501

Oil Conservation Commission State of New Mexico Post Office Box 2088 Santa Fe, New Mexico 87501

Re: San Juan 32-7 Unit #14-08-001-441 San Juan County, New Mexico 1974 DRILLING PROGRAM

Gentlemen:

This is to advise that the captioned Drilling Program was approved by the Regulatory Agencies on the following dates:

United States Geological Survey - February 12, 1974 Commissioner of Public Lands - January 31, 1974 Oil Conservation Commission - January 29, 1974

Copies of this letter are being sent to the working interest owners of the San Juan 32-7 Unit.

Yours very truly,

Herander Mars / Alan Alexander

Landman Land Department Energy Resource Development

AA:mcv SJ 32-7, 3.0

SAN JUAN 32-7 Working Interest Owners

Amoco Production Company (3)

Mrs. Iris Gerber Damson

General American Oil Company of Texas

Mr. Edward G. Gerber

Northwest Pipeline Corporation

;

-

Phillips Petroleum Company

Mr. J. Glenn Turner

El Paso Natural Gas Company

El Paso, Jexas 79978

February 25, 1974

Regional Oil and Gas Supervisor United States Geological Survey Post Office Drawer 1857 Roswell, New Mexico 88201

Commissioner of Public Lands State of New Mexico Post Office Box 1148 Santa Fe, New Mexico 87501

Oil Conservation Commission State of New Mexico Post Office Box 2088 Santa Fe, New Mexico 87501

> Re: San Juan 32-7 Unit #14-08-001-441 San Juan County, New Mexico THIRTEENTH EXPANDED PARTICIPATING AREA, Mesaverde Formation Effective January 1, 1974

Gentlemen:

Pursuant to Section 11(a) of the San Juan 32-7 Unit Agreement, #14-08-001-441, approved December 16, 1952, El Paso Natural Gas Company, as Unit Operator, determined on the date indicated below that one (1) additional well capable of producing unitized substances in paying quantities from the Mesaverde Formation has been completed upon acreage committed to this unit and the Participating Area for the Mesaverde Formation should be expanded as follows:

THIRTEENTH EXPANDED PARTIC	IPATING AREA - Effective Ja	inuary 1, 1974
Drilling Block	Acres	Well No.
<u>T-32-N, R-7-W</u> Sec. 7: Lots 2,3,4,5,6, E/2 SW/4, W/2 SE/4	293.11	San Juan 32-7 #41

Pertinent data on this well is as follows:

The San Juan 32-7 Unit #41 well, located 1090' from the North line and 2820' from the East line of Section 7, Township 32 Regional Oil and Gas Supervisor Commissioner of Public Lands Oil Conservation Commission Page Two

> North, Range 7 West, N.M.P.M., was spudded on August 17, 1973, and completed on November 16, 1973 at a total depth of 5903'. The Mesaverde Formation in the intervals between 5576'-5584', 5596'-5608', 5622'-5634', 5658'-5670', 5698'-5706', 5720'-5732', 5810'-5818' was treated with a sand-water fracturing process on November 14, 1973. The well was shut-in on November 16, 1973, and after being shut-in for sixteen (16) days the Mesaverde Formation was tested on December 3, 1973, and after a three-hour blow down period the well gauged 3280 MCF/D through a 3/4" choke and 4355 MCF/D by the calculated absolute open-flow method, with an SIPC of 1212 psia and an SIPT of 905 psia. The determination that this well is capable of producing unitized substances in paying quantities from the Mesaverde Formation was made on December 3, 1973.

Attached is Schedule XV showing the Thirteenth Expanded Participating Area for the Mesaverde Formation of the San Juan 32-7 Unit Area. This describes the Expanded Participating Area and shows the percentage of unitized substances allocated to each unitized tract. Inasmuch as this needs no official approval, no provision is made therefor, and in the absence of disapproval this Thirteenth Expanded Participating Area will become effective as of January 1, 1974.

Copies of this letter and schedule are being sent to the working interest owners shown on the attached sheet.

Yours very truly,

ames R lemen to

James R. Permenter Supervising Landman Land Department Energy Resource Development

JRP:AA:1j Attachments

cc: Mr. Antonio Martinez Executive Director New Mexico Oil & Gas Accounting Commission Post Office Box 2308 Santa Fe, New Mexico 87501 SAN JUAN 32-7 UNIT Working Interest Owners

.

Amoco Production Company (3)

Mrs. Iris Gerber Damson

General American Oil Company of Texas

. . .

5

Mr. Edward Gerber

Phillips Petroleum Company

Mr. J. Glenn Turner

Form 21-71 (2-72)	UNIT AREA EXPANSION SCHEDULE - SAN JUAN BASIN	El Paso Natural Gas Company

SCHEDULE XV THIRTEENTH EXPANDED PARTICIPATING AREA FOR THE MESAVERDE FORMATION

	_	NUMBER	NUMBER DRILLING BLOCK	DRILLING BLOCK			PRESENT ACTU/
	DESCRIPTION	OF ACRES	OWNERSHIP		PERCENTAGE	COMMITTED	PARTICIPATION
				TRACT 1			
r 078459	<u>T-32-N, R-7-W</u> Sec. 22: E/2	320.00	Royalty;		12.50%	12.50%	5.465760%
	· .		ORRI; ORRI; OTA	Co.; TOTAL	82.50% 5.00% 100.00%	82.50% 5.00% 100.00%	
	х. ¹			TRACT 2			
- 078460	T-32-N, R-7-W Sec. 7: Lots 4,5, SF/4 SW/2	1333.10 ,6,	Royalty; Working Interest:		12.50%	12.50%	22.770013%
	Sec. 8: SE/4 SE/4 Sec. 17: All Sec. 20: N/2, N/2 SW/4, SE/4 SW/4, W/2 SE/4	1 SW/4, 1, W/2	El Paso Natural Gas Co.; ORRI; TOTA	Co.; TOTAL	82.50% 5.00% 100.00%	82.50% 5.00% 100.00%	
				TRACT 3			
= 078472		560.00	Royalty;		12.50%	12.50%	<u>9.565079%</u>
	Sec. 28: NE/4 Sec. 29: NE/4 NW/4, Sec. 29: SE/4 SW/4	9 9 9	ORRI; ORRI; ORRI;	Co.; TOTAL	82.50% 5.00% 100.00%	82.50% 5.00% 100.00%	

[•]fective January 1, 1974

,

⁻ orm 21-71 (2-72)	JNIT AREA EXPANSION SCHEDULE - SAN JUAN BASIN	I Paso Natural Gas Company
	UAN BASIN	

SCHEDULE XV

ERIAL NUMBER	DESCRIPTION	NUMBER OF ACRES	OWNERSHIP	BLOCK PERCENT AGE	PERCENTAGE COMMITTED
			TRACT 5		
)78542 J	T-32-N, R-7-W Sec. 28: SE/4	160.00	Royalty;	12.50%	12.50%
			ORRI; ORRI; ORRI;	80.00% 7.50% 100.00%	80.00% 7.50% 100.00%
			TRACT 6		·
ว78543 नु	<u>T-32-N, R-7-W</u> <u>Sec. 27: SW/</u> 4	160.00	Royalty;	12.50%	12.50%
			ORRI;	82.50% 5.00%	82.50% 5.00%
			TRACT 10		
ر ع 128996 و	T-31-N, R-7-W 964.81 Sec. 4: Lots 6,7,8,	964.81 7,8,	Royalty;	12.50%	12.50%
	5, SW/4,	NW/4	Morsing Interest. El Paso Natural Gas Co.; NEDT:	82.50%	82.50%
(0)	Sec. 5: Lots 6,		TOTAL	100.00%	100.00%
(0	Sec. 8: E/2	+ /WC 2			

ective January 1, 1974

.

El Paso Natural Gas Company UNIT AREA EXPANSION SCHEDULE SAN JUAN BASIN Form 21-71 (2-72)	DULE SAN JUAN B					
		SCHE	SCHEDULE XV			
SERIAL NUMBER DESCRIPTION			DRILLING BLOCK		PERCENTAGE	PRESENT ACTU
	OF ACKES	ES OWNERSHIP		PERCENTAGE		PARTICIPATION
			TRACT 11			
078998 T-31-N, R-7-W Sec. 17: All	-W 640.00	Royalty;		12.50%	12.50%	10.931519%
		Working Interest: El Paso Natural Gas ORRI;	s Co.; Total	82.50% 5.00% 100.00%	82.50% <u>5.00%</u> 100.00%	
			TRACT 15			
05540 <u>T-32-N, R-7</u> <u>Sec. 9: S</u>	T-32-N, R-7-W 40.00 Sec. 9: SW/4 SW/4			12.50%	12.50%	.683220%
		El Paso Natural Gas Co.; ORRI; TOTA	s Co.; Total	82.50% 5.00% 100.00%	82.50% 5.00% 100.00%	
			TRACT 16			
178-4 <u>T-32-N, R-7-W</u> <u>Sec. 16: W/2</u> W/2	-W 160.00 72 W/2	Royalty;		12.50%	12.50%	2.732880%
		N.B. & B.R. Gerber; ORRI;	; TOTAL	87.50% 0.00% 100.00%	87.50% 0.00% 100.00%	
active lanuary 1 1071						

[•]ective January 1, 1974

-

e T-32-N, R-7-W 559.22 Royalty; 12.50% 12.50% 9.55 Sec. 7: Lots 1,2, Working Interest: Ne/4 Working Interest: 12.50% 12.50% 12.50% 9.55 Sec. 8: Lots 1,2,3, ORRI; ORRI; 0.00%	TRACT 21	El Paso Natural Gas Co.; 82.50% 82.50% ORRI; TOTAL 100.00% 100.00%	12.50% 12.50%	TRACT 17-A	El Paso Natural Gas Co.; ORRI; TOTAL 55.625% 55.625% 21.875% 100.000%	12.500% 12.500%	TRACT 17	SERIAL NUMBER DESCRIPTION OF ACRES OWNERSHIP PERCENTAGE COMMITTED PARTICIP	IN SCHEDULE XV
<u>9.551756%</u>			2.732880%			2.732880%		PRESENT ACTO PARTICIPATION	

fective January 1, 1974

1:366440%	12.50% 87.50% 0.00% 100.00%	12.50% 87.50% 100.00%	TRACT 23 Royalty; Working Interest: El Paso Natural Gas Co.; ORRI; TOTAL	T-32-N, R-7-W Sec. 20: E/2 SE/4 80.00	• T-32-N, R Sec. 20:
5.074445%	12.50% 84.50% <u>3.00%</u>	12.50% 84.50% <u>3.00%</u>	Royalty; Working Interest: El Paso Natural Gas Co.; ORRI; TOTAL	R-7-W 297.09 : 17.09 acres out of E/2 SE/4 : SW/4 SW/4 : NW/4 NW/4, S/2 NW/4, N/2 SW/4, SW/4 SW/4, SW/4 SW/4	• T- <u>32-N, R</u> Sec. 7: Sec. 20: Sec. 29:
.017080%	12.50% 87.50% 0.00%	12.50% 87.50% 0.00% 100.00%	Royalty; Working Interest: El Paso Natural Gas Co.; ORRI; TOTAL TRACT 22	R-7-W 1 acre out of SW/4 SE/4 SE/4	3 T-32-N, R Sec. 7:
			TRACT 21-A		
PRESENT ACTUA PARTICIPATION	PERCENTAGE	OK PERCENTAGE	OWNERSHIP	DESCRIPTION NUMBER	SERIAL NUMBER DESC
			SCHEDULE XV	El Faso Natural Gas Company UNIT AREA EXPANSION SCHEDULE — SAN JUAN BASIN Form 21-71 (2-72)	EI Faso Natural Gas Company UNIT AREA EXPANSION SC Form 21-71 (2-72)

ective January 1, 1974

-

3	·					
<u>1.697972%</u>	12.50% 87.50% 0.00%	12.50% 87.50% 0.00%	Royalty; Working Interest: El Paso Natural Gas Co.; ORRI; TOTAL	99.41 4/4	T-32-N, R-7-W Sec. 8: Lot 4, W/2 SW/4	e Se
<u>2.732880%</u>	12.50% 0.00% <u>100.00%</u>	12.50% 87.50% 0.00%	Royalty; Working Interest: El Paso Natural Gas Co.; ORRI; TOTAL	/2 /2	T-32-N, R-7-W Sec. 32: W/2 W/2	e Se
			TRACT 24			
PRESENT ACTU	PERCENTAGE COMMITTED	OCK PERCENT AGE	OWNERSHIP	NUMBER OF ACRES	DESCRIPTION	SERIAL NUMBER
			SCHEDULE XV	El Paso Natural Gas Company UNIT AREA EXPANSION SCHEDULE – SAN JUAN BASIN Form 21-71 (2-72)	MDANY VSION SCHEDULE	El Paso Natural Gas Company UNIT AREA EXPANSION Form 21-71 (2-72)

fective January 1, 1974

.

Form 21-71 (2-72)	UNIT AREA EXPANSION SCHEDULE - SAN JUAN BASIN	El Paso Natural Gas Company
-------------------	---	-----------------------------

SCHEDULE XV

	NUMBER	DRILLING BLOCK	q	PERCENTAGE	PRESENT ACTUA
	OF ACRES	PERCENTAG		COMMITTED	PARTICIPA TION
		RECAPITULATION			
<u>,</u>	Township 31 North, F Section 4: Lots 6, Section 5: Lots 5, Section 8: E/2 Section 17: All	Range 7 Mest, N.M.P.M. 6,7,8, SW/4, NW/4 SE/4 5,6,7,8, SE/4, E/2 SW/4			
	Township 32 North, Ran Section 7: (Frac.) Al Section 8: (Frac.) A Section 9: (Frac.) M Sections 17,20: All Sections 16,27,29,32: Sections 22,28: E/2 Section 23: SW/4	Range 7 West, N.M.P.M. All All W/2 W/2 2 2 W/2 2			
	Total Number of Acres Total Number of Acres	es in Participating Area: es Committed to Participating Area:	5,854.63 5,854.36		
	Percentage of Workir Percentage of Basic Percentage of ORRI (Working Interest Committed: Basic Royalty Committed: ORRI Committed:	100.00% 100.00% 100.00%		ŗ



United States Department of the Interior

GEOLOGICAL SURVEY Drawer 1857 Roswell, New Mexico 88201

February 12, 1974

420

El Paso Natural Gas Company Attention: Mr. D. N. Canfield P.O. Box 1492 El Paso, Texas 79978

Gentlemen:

Three approved copies of your 1974 plan of development for the San Juan 32-7 unit area, San Juan County, New Mexico, proposing a program of no additional drilling, are enclosed. Such plan was approved on this date subject to like approval by the appropriate officials of the State of New Mexico.

Sincerely yours,

CARL C. TRAYWICK Acting Area Oil and Gas Supervisor

cc: ~ NMOCC, Santa Fe (ltr only) Com. Pub. Lands, Santa Fe (ltr only) Durango (w/cy plan)

JAGillham:ds

:

1 . . . 11

al de la companya de

and a contract of the second second

 $1 = 2 \sum_{i=1}^{n} \left(\left(\frac{1}{2} + \frac{1}{2} + \frac{1}{2} \right) \right)^{-1} + \left(\left(\frac{1}{2} + \frac{1$

• · · · ·


no. 10.20 (1020 (1020 020)) 3001 (1000 (1020 00 (1020 −20)) 1220 (1000 (1020))



United States Department of the Interior

GEOLOGICAL SURVEY

Drawer 1857 Roswell, New Mexico 88201



February 5, 1974

El Paso Natural Gas Company Attention: Mr. James R. Permenter P.O. Box 1492 El Paso, Texas 79978

420

Gentlemen:

Four copies of your 1973 plan of development for the San Juan 32-7 unit area, San Juan County, New Mexico, were received by this office on January 14, 1974. Such plan proposed the drilling of three Dakota wells. Our records show these three Dakota wells have already been drilled and completed during October and November, 1973. Our records further show that unit Well No. 41 located in the NWX of sec. 7, T. 32 N., R. 7 W., N.M.P.M., was completed in the Mesaverde on December 3, 1973, as a unit protection well preventing drainage of unitized substances. Your plan does not account for this well.

Although the 1973 development plan is after the fact, such plan is approved on this date as a matter of necessary procedure and three copies are returned herewith.

Sincerely yours,

CARL C. TRAYWICK Acting Area Oil and Gas Supervisor

cc: NMOCC, Santa Fe (1tr only) Com. Pub. Lands, Santa Fe (1tr only) Durango (w/cy plan)

JAGillham:ds



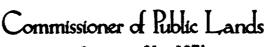
:

erre 1997 - Die Landon (1997 - 1997) 1997 - Landon (1997 - 1997) 1997 - Landon (1997 - 1997) 1997 - Landon (1997 - 1997)

State of New Mexico







January 31, 1974

ALEX J. ARMIJO COMMISSIONER P. O. BOX 1148 SANTA FE, NEW MEXICO

El Paso Matural Gas Company P. O. Box 1492 El Paso, Texas 79999

> Re: San Juan 32-7 Unit San Juan County, New Mexico 1974 DEILLING PROGRAM

ATTENTION: Mr. D. N. Canfield

Gentlemen:

The Coumissioner of Fublic Lands has this data approved your 1974 Drilling Program dated January 23, 1974, and provides for the drilling of no wells during the year 1974. This plan is for the San Juan 32-7 Unit, San Juan County, New Mexico, this approval is subject to like approval by the United States Geological Survey and the Oil Conservation Commission.

Enclosed is one approved copy of the plan.

Please remit a three (\$3.00) Dollar filing fee.

Very truly yours,

MAY D. GRAHAM, Director 011 and Ges Division

AJA/RDG/s encls. cc: USGS-Roswall, New Mexico OCC- Sents Fe, New Mexico and the second



n an an Arrange an Arr Arrange an Ar

NUMERA – LUN MBR STEELE NUM

中、台、銀かにする) 白毛田橋 中心に知った PF- としゆ

an Statistica (Statistica) and Statistica (Statistica) and Statistica (Statistica) and Statistica (Statistica)

and the first state of the state

n na sa Siterra

(1.6) A consistent of the line of the line of the line of the line of the term of the line of the l

· 14月1日:19月間:19月1日:1月1日:1月1日:1月1日:19月1日:19月1日:19月1日:19月1日:19月1日:19月1日:19月1日:19月1日:19月1日:19月1日:19月1日:19月1日:19月1日

그 도로 소리는 가지 않는

an an an tha Tha an tha an

> ತಿಯಲ್ಲಿ ಸಾಗ್ರೆಸ್ತ್ರಿ ಸಾರ್ಥಿನ ಸ್ಥಾನ - ಗ್ರೇಷ್ಟ್ ಮುಂಗಿ ಮುಂಗಿ ಮತ್ತು ಸಹಿತಿ ಸಂಗ್ರೆಸ್ತು ಸ್ಥಾನ ಗ್ರೇಷ್ಟ್ ಹಿತ್ತಾಯಿಗೆ ಸ್ಥಾನ ಮಾಡಲ್ಲಿ ಸೇರಿ ಸ್ಥಾನಿಯಲ್ಲಿ ಸ್ಥಾನ

OIL CONSERVATION COMMISSION P. O. BOX 2088 SANTA FE, NEW MEXICO 87501

January 29, 1974

420

El Paso Natural Gas Company P. O. Box 1492 El Paso, Texas 79978

-

Attention: Mr. D. N. Canfield

Re: 1974 Drilling Program San Juan 32-7 Unit, San Juan County, New Mexico

Gentlemen:

This is to advise that the New Mexico Oil Conservation Commission has this date approved the Drilling Program for the calendar year 1974 providing for the drilling of no wells for the San Juan 32-7 Unit, San Juan County, New Mexico, subject to like approval by the United States Geological Survey and the Commissioner of Public Lands of the State of New Mexico.

One approved copy of the program is returned herewith.

Very truly yours,

A. L. PORTER, Jr. Secretary-Director

ALP/JEK/og

cc: Commissioner of Public Lands Santa Fe, New Mexico

> U. S. Geological Survey Roswell, New Mexico



OIL CONSERVATION COMMISSION P. O. BOX 2088 SANTA FE, NEW MEXICO 87501

Januart 25. 1971

13 Peep Ma<mark>tural</mark> (un Contany) 7. J. Pox 1493 1. D.To, Catas 79073

Lichard Black March 12010-1001

.20 1971 STARS PROTRAM San Juan 37-7 Unit. Lan Juan Schryv, ev jerfee

11105 (JUCA)

(2) is to sivial that the started of lates will be served as consisting that the dest of sprages the spritter theorem for all oblights that is a sprage the spritter of started for the data for a the server that for the source of sellar the the formation of the server that the sellar formation of the formation.

. La Provinci de Company de la Report de la 1995 dona devicare de 1995

to in Section 20. Secondary Secondary

710 \ 1. 6 \ Lat

Constantes of Public Sards
 Sante F. See Mexico

C. S. Geological Sarvey Forwell, Ver Lexico

El Paso Matural Gas Company

El Paso, Texas 79978

January 23, 1974

Regional Oil and Gas Supervisor United States Geological Survey Drawer 1857 Roswell, New Mexico 88201

Commissioner of Public Lands State of New Mexico P. O. Box 1148 Santa Fe, New Mexico 87501

Oil Conservation Commission State of New Mexico P. O. Box 2088 Santa Fe, New Mexico 87501

Re: San Juan 32-7 Unit #14-08-001-441 San Juan County, New Mexico 1974 DRILLING PROGRAM

Gentlemen:

By letter dated January 10, 1974, El Paso Natural Gas Company, as Unit Operator, filed a Drilling Program on the captioned Unit for the calendar year 1973. Said Program provided for the drilling of three Dakota wells during 1973. Said Dakota wells have been completed upon acreage which is outside of the existing Dakota Participating Area.

As of this date, the total number of wells drilled in the San Juan 32-7 Unit on acreage committed to the Unit is as follows:

Fruitland, Commercial	2
Pictured Cliffs, Plugged and Abandoned	1
Mesaverde, Commercial	13
Mesaverde, Non-Commercial	1
Mesaverde, Plugged and Abandoned	2
Mesaverde-Dakota Dual	
(Commercial)	1

January 23, 1974

Regional Oil and Gas Supervisor Commissioner of Public Lands Oil Conservation Commission Page Two

(Plugged back to Mesaverde)	1
(Non-Commercial in Dakota)	2
Dakota, Commercial (includes #34,	
#43, #44 wells)	4
	27

Pursuant to Section 10 of the San Juan 32-7 Unit Agreement, El Paso Natural Gas Company, as Unit Operator, hereby respectfully requests the approval of a Drilling Program for the calendar year 1974, providing for the drilling of no wells during the calendar year.

All working interest owners have been contacted and this Drilling Program reflects their desires. El Paso Natural Gas Company, as Unit Operator, and the working interest owners believe that all current obligations have been satisfied.

El Paso Natural Gas Company, as Unit Operator, will drill any offset wells that may be required to prevent drainage of unitized substances, and any other wells subsequently deemed necessary or which are requested by the Unit Operator and the working interest owners.

If this Drilling Program is acceptable, please signify your approval as required under Section 10 of the Unit Agreement in the space provided on the attached sheet and return an approved copy to El Paso Natural Gas Company.

Copies of this Drilling Program are being sent to the working interest owners as shown on the attached sheet.

Yours very truly,

D. N. Canfield Manager Land Department Energy Resource Development

DNC: AA: sv Enclosures S.J. 32-7 Unit, 3.0

APPROVED:	DATE:
	Regional Oil and Gas Supervisor
	United States Geological Survey Subject to like approval by the
	Commissioner of Public Lands and
	the Oil Conservation Commission
APPROVED:	DATE:
	Commissioner of Public Lands
	Subject to like approval by the
	United States Geological Survey and the Oil Conservation Commission
•	\sim
APPROVED:	1. L. Jacker DATE: January 29,1911
	Oil Conservation Commission
	Subject to like approval by the
	United States Geological Survey and
	The Commissioner of Public Lands

The foregoing approvals are for the 1974 Drilling Program for the San Juan 32-7 Unit, #14-08-001-441, San Juan County, New Mexico.

SAN JUAN 32-7 UNIT Working Interest Owners

Amoco Production Company (3)

Mrs. Iris Gerber Damson

General American Oil Company of Texas

Mr. Edward Gerber

Northwest Pipeline Corporation

Phillips Petroleum Company

Mr. J. Glenn Turner

State of New Mexico

TELEPHONE 505-827-2748



Commissioner of Public Lands January 22, 1974



ALEX J. ARMIJO COMMISSIONER P. O. BOX 1148 SANTA FE, NEW MEXICO

El Paso Natural Gas Company P. O. Box 1492 El Paso, Texas 79999

> Re: San Juan 32-7 Unit San Juan County, New Maxico 1973

ATTENTION: Mr. James R. Permenter

Gentlemen:

The Commissioner of Public Lands has this date approved your 1973 Drilling Program dated January 10, 1974, and provides for the drilling of three Dakota wells for the San Juan 32-7 Unit, San Juan County, New Mexico. This approval is subject to like approval by the United States Geological Survey and the Oil Conservation Commission.

Enclosed is one approved copy of the plan.

Please remit a three (\$3.00) Dollar filing fee.

Very truly yours,

MAY D. GRAHAM, Director Oil and Gas Division

AJA/RDG/s encl. cc: USGS-Roswell, New Mexico OCC- Santa Fe, New Mexico

- and the second



t - Standard Standard - Standard



abread add h isnobulining

n in the second seco

the Apple of A

A Description of the State

and the second second second second second second

a de la seconda de la composición de la La composición de la c

n an air an Airte Anna Airte Anna Airte Airte Airte Airte

OIL CONSERVATION COMMISSION P. O. BOX 2088 SANTA FE, NEW MEXICO 87501

January 16, 1974

El Paso Natural Gas Company P. O. Box 1492 El Paso, Texas 79978

Attention: Mr. James R. Permenter

Re: 1973 Drilling Program, San Juan 32-7 Unit, San Juan County, New Mexico

Gentlemen:

This is to advise that the New Mexico Oil Conservation Commission has this date approved the 1973 Drilling Program dated January 10, 1974, and providing for the drilling of three Dakota wells for the San Juan 32-7 Unit, San Juan County, New Mexico, subject to like approval by the United States Geological Survey and the Commissioner of Public Lands of the State of New Mexico.

One approved copy of the program is returned herewith.

Very truly yours,

A. L. PORTER, Jr. Secretary-Director

ALP/JEK/og

cc: Commissioner of Public Lands - Santa Fe United States Geological Survey - Roswell

OIL CONSERVATION COMMISSION P. O. BOX 2088 SANTA FE, NEW MEXICO 87501

Januar 26, 1974

41 Dado Satural Gas Company 1. J. Box 1492 31 Feco. Texas 79970

Attention: Mr. James H. Fermonter

% i973 iviliting Proceam, dam Jian 32-7 Unit, fan Juan County, lew Merico

in gama fitter?

This is to style that the let sailed 011 Sourcevision Sourceston has take date approved the 1973 Friller Proceen dated January 10, 1974, and providing for the artilling of three Dateds wells for the Can Juan 32-7 Chit, San Juan County, See Scaled and the approval by the Jaited States Sectorical Survey and the Countssioner of Public Leris of the State of Sec Mexico.

The approved sopy of the program is returned herewith.

Vern Srulp Sours.

A. L. PORTER, Jr. Socretary-Director

JO/XEU/ALA

ee: Commissioner of Public Lends - Janta Fe United States Geological Survey - Roswell

El Paso Natural Gas Company

El Paso, Jexas 79978 January 10, 1974

Regional Oil and Gas Supervisor United States Geological Survey Drawer 1857 Roswell, New Mexico 88201

Commissioner of Public Lands State of New Mexico P. O. Box 1148 Santa Fe, New Mexico 87501

Oil Conservation Commission State of New Mexico P. O. Box 2088 Santa Fe, New Mexico 87501

Re: San Juan 32-7 Unit #14-08-001-441 San Juan County, New Mexico 1973 DRILLING PROGRAM

Gentlemen:

By letter dated January 17, 1972, El Paso Natural Gas Company, as Unit Operator, filed a Drilling Program on the captioned Unit for the calendar year 1972. Said Program provided for the drilling of no wells and none were drilled in subject Unit during 1972.

As of this date, the total number of wells drilled in the San Juan 32-7 Unit on acreage committed to the Unit is as follows:

Fruitland, Commercial	2
Pictured Cliffs, Plugged and Abandoned	1
Mesaverde, Commercial	13
Mesaverde, Non-Commercial	1
Mesaverde, Plugged and Abandoned	2
Mesaverde-Dakota Dual	
(Commercial)]
(Plugged back to Mesaverde)	1
(Non-Commercial in Dakota)	2
Dakota, Commercial	4
	27

January 10, 1974

United States Geological Survey Commissioner of Public Lands Oil Conservation Commission Page Two

Pursuant to Section 10 of the San Juan 32-7 Unit Agreement, El Paso Natural Gas Company, as Unit Operator, hereby respectfully requests the approval of a Drilling Program for the calendar year 1973, providing for the drilling of the following wells during the year.

Well No.	Drilling Block	Formation
San Juan 32-7 Unit #34	N/2 Sec. 27 T-32-N, R-7-W	Dakota
San Juan 32-7 Unit #43	E/2 Sec. 21 T-32-N, R-7-W	Dakota
San Juan 32-7 Unit #44	S/2 Sec. 22 T-32-N, R-7-W	Dakota

All working interest owners have been contacted and this Drilling Program reflects their desires. El Paso Natural Gas Company, as Unit Operator, and the working interest owners believe that all current obligations have been satisfied.

El Paso Natural Gas Company, as Unit Operator, will drill any offset wells that may be required to prevent drainage of unitized substances, and any other wells subsequently deemed necessary or which are requested by the Unit Operator and the working interest owners.

If this Drilling Program is acceptable, please signify your approval as required under Section 10 of the Unit Agreement in the space provided on the attached sheet and return an approved copy to El Paso Natural Gas Company.

Copies of this Drilling Program are being sent to the working interest owners as shown on the attached sheet.

Yours very truly,

James & plumen ten

James R. Permenter Supervising Landman Land Department Energy Resource Development

JRP:AEA:sn Enclosures S.J. 32-7 Unit, 3.0 APPROVED:

DATE:

DATE:

Regional Oil and Gas Supervisor United States Geological Survey Subject to like approval by the Commissioner of Public Lands and The Oil Conservation Commission

APPROVED:

Commissioner of Public Lands Subject to like approval by the United States Geological Survey and The Oil Conservation Commission

APPROVED: 0il Conservation Commission

DATE: January 16, 1474

Subject to like approval by the United States Geological Survey and The Commissioner of Public Lands

The foregoing approvals are for the 1973 Drilling Program for the San Juan 32-7 Unit, #14-08-001-441, San Juan County, New Mexico.

SAN JUAN 32-7 UNIT Working Interest Owners

Amoco Production Company (3) Mrs. Iris Gerber Damson General American Oil Company of Texas Mr. Edward Gerber Northwest Pipeline Corporation Phillips Petroleum Company Mr. J. Glenn Turner

El Paso Natural Gas Company

El Paso; Jexas 714178

December 7, 1973

El Paso Natural Gas Company Post Office Box 1492 El Paso, Texas 79978 Northwest Pipeline Corporation Post Office Box 1526 Salt Lake City, Utah 84111

TO ALL WORKING INTEREST OWNERS

Re: San Juan 32-7 Unit

Gentlemen:

On June 16, 1972, the United States District Court for the District of Colorado, in Civil Action C-2626, ordered that certain assets and properties of El Paso Natural Gas Company ("El Paso") be divested to Northwest Pipeline Corporation ("Northwest"). This order was affirmed by the United States Supreme Court on March 5, 1973. On September 21, 1973, the Federal Power Commission issued an order authorizing Northwest to acquire and operate the assets and properties to be divested and recognizing Northwest as successor to El Paso's interests in these assets. On October 19, 1973, the District Court entered its final order directing that the divestiture be completed forthwith. The properties and assets consist primarily of El Paso's Northwest Division gas system, much of which was formerly owned by Pacific Northwest Pipeline Corporation.

Among the properties to be divested are those lands in the captioned Unit which El Paso acquired from Pacific Northwest Pipeline Corporation. In conjunction with this divestment El Paso wishes to resign as Unit Operator and Northwest wishes to succeed El Paso as Unit Operator. Upon obtaining working interest owner consent Northwest will request to be approved by the Director and the Commissioner as Successor Unit Operator.

While neither El Paso nor Northwest is certain as to specifically when Northwest will be able to replace El Paso as Unit Operator, we are both hopeful that this can be accomplished within from 60 to 90 days. For

December 7, 1973

To All Working Interest Owners San Juan 32-7 Unit Page Two

this reason El Paso respectfully requests that you waive the six (6) months waiting period called for in Paragraph 4 of the Unit Agreement and further consent to the Successor Unit Operator replacing El Paso as Unit Operator immediately upon qualification and approval.

Northwest respectfully requests your consent to succeed El Paso as Unit Operator. Please evidence your agreement to these requests by signing and returning a copy of this letter to each of the undersigned.

EL PASO NATURAL GAS COMPANY

BY: , W Attorney-in-Fact

AGREED TO this 1-2 day of _____, 1978.4

annen Pr

BY:

the Addornay in Foot

NORTHWEST PIPELINE CORPORATION

men BY:

1

December 7, 1973

To All Working Interest Owners San Juan 32-7 Unit Page Two

· · · .

this reason El Paso respectfully requests that you waive the six (6) months waiting period called for in Paragraph 4 of the Unit Agreement and further consent to the Successor Unit Operator replacing El Paso as Unit Operator immediately upon qualification and approval.

Northwest respectfully requests your consent to succeed El Paso as Unit Operator. Please evidence your agreement to these requests by signing and returning a copy of this letter to each of the undersigned.

EL PASO NATURAL GAS COMPANY

BY: . 6. Attorney-in-Fact

NORTHWEST PIPELINE CORPORATION

I memilia BY:

AGREED TO this 12兀 day of) from , 1973.

t

PHILLIPS PERCENDIGM COMPANY

Orch BY;___

December 7, 1973

To All Working Interest Owners San Juan 32-7 Unit Page Two

this reason El Paso respectfully requests that you waive the six (6) months waiting period called for in Paragraph 4 of the Unit Agreement and further consent to the Successor Unit Operator replacing El Paso as Unit Operator immediately upon qualification and approval.

Northwest respectfully requests your consent to succeed El Paso as Unit Operator. Please evidence your agreement to these requests by signing and returning a copy of this letter to each of the undersigned.

EL PASO NATURAL GAS COMPANY BY: . L.

Attorney-in-Fact

ŁΟ EED TO this dav of BY;

۱.

NORTHWES & PIPELINE CORPORATION

BY:

RESIGNATION OF UNIT OPERATOR AND DESIGNATION OF SUCCESSOR UNIT OPERATOR

WHEREAS, on September 8, 1952, that certain Unit Agreement for the Development and Operation of the San Juan 32-7 Unit Area located in San Juan County, New Mexico, was entered into by parties owning interests in the acreage embraced in said Unit Area, and, thereafter, said Unit Agreement was duly approved by the Commissioner of Public Lands of the State of New Mexico on October 15, 1952, by the Oil Conservation Commission of the State of New Mexico on October 20, 1952 and by the United States Geological Survey on December 16, 1952; and

WHEREAS, on December 31, 1959, Pacific Northwest Pipeline Corporation was merged with and into El Paso Natural Gas Company, and El Paso Natural Gas Company, as the surviving corporation accepted and assumed the duties of Successor Unit Operator in accordance with the provisions of the Unit Agreement; and

WHEREAS, on June 16, 1972, the United States District Court for the District of Colorado, in Civil Action C-2626, ordered that certain assets and properties of El Paso Natural Gas Company which had been acquired by El Paso Natural Gas Company from Pacific Northwest Pipeline Corporation be divested to Northwest Pipeline Corporation, and included in said properties were certain lands and interests in the San Juan 32-7 Unit. The District Court Order was affirmed by the United States Supreme Court on March 5, 1973. On September 21, 1973, the Federal Power Commission issued an order authorizing Northwest Pipeline Corporation to acquire and operate the assets and properties to be divested and recognizing Northwest Pipeline Corporation as successor in interest to El Paso Natural Gas Company as to such assets and properties. On October 19, 1973, the District Court entered its final order directing that the divestiture be completed forthwith; and

WHEREAS, by instruments dated January 31, 1974, El Paso Natural Gas Company did transfer and convey unto Northwest Pipeline Corporation certain assets and properties including lands and interests within the San Juan 32-7 Unit; and

WHEREAS, in accordance with the terms and provisions of the San Juan 32-7 Unit Agreement, El Paso Natural Gas Company has procured the necessary consent from interest owners in the San Juan 32-7 Unit to resign as Unit Operator and Northwest Pipeline Corporation has procured the necessary consent from said owners to replace El Paso Natural Gas Company as Operator of the San Juan 32-7 Unit, and evidence of such consent is attached hereto.

NOW THEREFORE, this instrument evidences the following:

1. Effective January 31, 1974, at 11:59 P.M. Mountain Daylight Saving Time, El Paso Natural Gas Company does hereby resign as Operator under the Unit Agreement for the Development and Operation of the San Juan 32-7 Unit Area, San Juan County, New Mexico, and agrees to settle and discharge all liabilities, obligations and responsibilities, if any, incurred by it as Unit Operator prior to the date and time of resignation.

2. Effective January 31, 1974, at 11:59 P.M. Mountain Daylight Saving Time, Northwest Pipeline Corporation does hereby accept and assume the duties and responsibilities of Unit Operator of the San Juan 32-7 Unit and agrees to serve in such capacity until its designation as Unit Operator shall be terminated in accordance with said Unit Agreement.

IN WITNESS WHEREOF, the parties hereto have executed this instrument effective as of 11:59 P.M. Mountain Daylight Saving Time, January 31, 1974.

> UNIT OPERATOR AND WORKING INTEREST OWNER EL PASO NATURAL GAS COMPANY

Attorney-in-Fac

SUCCESSOR UNIT OPERATOR AND WORKING INTEREST OWNER

NORTHWEST PIPELINE CORPORATION

Secretary-Director

NEW MEXICO OIL CONSERVATION COMMISSION

ATTEST:

MECEIVED MAR 1 5 1972 El Paso Matural Gas Companying CONSERVATION COMM.

El Poro, Texas 79978

March 8, 1972

420

Regional Oil & Gas Supervisor United States Geological Survey Drawer 1857 Roswell, New Mexico 88201

Oil Conservation Commission State of New Mexico Post Office Box 2088 Santa Fe, New Mexico 87501

Commissioner of Public Lands State of New Mexico Post Office Box 1148 Santa Fe, New Mexico 87501

> Re: 1972 DRILLING PROGRAM Rio Arriba and San Juan Counties, New Mexico

Gentlemen:

The 1972 Drilling Programs for the following Units were approved by the Regulatory Bodies on the dates indicated:

	Unit	USGS	CPL	000
	Lindreth I Sec. No. 713	3-2-72	1-21-72	2-11-72
	San Juan 30-4 #14-08-001-1056	3-2-72	None Required	2-11-72
	San Juan 31-6 #14-08-001-464	3-2-72	1-21-72	2-11-72
	San Juan 32-5 #14-08-001-534	3-2-72	1-21-72	2-11-72
\checkmark	San Juan 32-7 #14-08-001-441	3-2-72	1-21-72	2-11-72

Page Two

Copies of this letter are being sent to the working interest owners of the above-described Units.

Yours very truly,

James & Verme E

James R. Permenter Supervising Landman Land Department Energy Resource Development

JP:CTR:khs Lindreth S.J. 30-4, 3.0 S.J. 31-6, 3.0 S.J. 32-5, 3.0 S.J. 32-7, 3.0



NICEIWE DEFER TO:

MA: - 7 1972 DEPARTMENT OF THE INTERIOR " CONSERVATION COMM.

GEOLOGICAL SURVEY Roswell, New Mexico 88201

UNITED STATES

March 2, 1972

420

El Paso Natural Gas Company P.O. Box 1492 21 Paso, Texas 79978

Attention: Mr. T. W. Bittick

Centlemen:

Your 1972 plan of development for the San Juan 32-7 unit area, San Juan County, New Mexico, proposing the drilling of no additional wells, has been approved on this date subject to like approval by the appropriate State officials.

Two approved copies of the plan are enclosed.

Sincerely yours.

105 -

N. C. PREDERICK Regional 011 and Gas Supervisor

cc: Washington (w/cy plan) Durango (w/cy plan) VMOCC, Santa Fe (ltr only) Com. Pub. Lands, Santa Fe (ltr only)

DEVENED

MM¹ Constant of the second second



n an de services normente de la services norme da Norma de la services

Solar State (1)
 Solar State (1)

OIL CONSERVATION COMMISSION P. O. BOX 2088 SANTA FE, NEW MEXICO 87501

420

February 11, 1972

El Paso Natural Gas Company Box 1492 El Paso, Texas 79978

Attention: Mr. T. W. Bittick

Re: 1972 Drilling Program San Juan 32-7 Unit San Juan County, New Mexico

Gentlemen:

This is to advise that the New Mexico Oil Conservation Commission has this date approved the Drilling Program for the calendar year 1972 for the San Juan 32-7 Unit, San Juan County, New Mexico, subject to like approval by the United States Geological Survey and the Commissioner of Public Lands of the State of New Mexico.

One approved copy of the program is returned herewith.

Very truly yours,

A. L. PORTER, Jr. Secretary-Director

ALP/JEK/og

cc: United States Geological Survey - Roswell Commissioner of Public Lands - Santa Fe

OIL CONSERVATION COMMISSION P. O. BOX 2088 SANTA FF, NEW MEXICO 37501

February 11, 1972

El Paso Natural Gas Company Boy 1492 El Paso, Texas 79978

Attention: Mr. T. W. Bittick

Re: 1972 Drilling Program
San Juan 32-7 Unit
San Juan County,
New Mexico

Gertlemen:

This is to advise that the New Mexico Oil Conservation Commission has this date approved the Drilling Program for the calendar year 1972 for the San Juan 32-7 Unit, Sar Juan County, New Mexico, subject to like approval by the United States Geological Survey and the Commissigner of Public Lands of the State of New Mexico.

One approved copy of the program is returned herewith.

Very truly yours,

A. L. PORTER, Jr. Secretary-Director

ALL /JEK/09

cc: United States Geological Survey - Roswell Commissioner of Public Lands - Santa Fe A LE Maria and a second and and a second and a

January 21, 1972

El Paso Natural Gas Company P. O. Box 1492 El Paso, Texas 79999

> Re: San Juan 32-7 Unit San Juan County, New Mexico 1972 DRILLING PROGRAM

ATTENTION: Mr. T. W. Bittick

Gentlemen:

.

We are enclosing one approved copy of your 1972 Drilling Program for the San Juan 32-7 Unit Area, San Juan County, New Mexico.

The Commissioner of Public Lands approved this plan as of January 21, 1972. This approval is subject to like approval by the United States Geological Survey and the Oil Conservation Commission.

Please remit a Three (\$3.00) Dollar filing fee.

Very truly yours,

RAY D. GRAHAM, DIRECTOR Oil and Gas Department

AJA/RDG/s encls. cc: USGS_Roswell, New Mexico OCC- Santa Fe, New Mexico ·李字经】 《建筑》等《西班拉梅花

i è ko katarañ (ak √empeny) al n <u>Dar }492</u>

·21、12、120。 学校校会会 学习分析会

Rei San Jang 32-7 Dolt San Juan County, New Menico (972 DRILING PPCGRAM

ATTACT N. . M. . T. . MOLTATTA

29900 (PET TAP)

We are anoint to approved copy of your 1972. Net can freque for the dec. San 12-2 Unit Area. Sea "set Courts, see Sevice.

The Counteerchar of Fublic Lands approved this plan to (Sounary 3), 1972. This approved is subject to the Opprove) by the Fulted states Corlogical Furvey and the tile costration Countaston.

LOOP PRILET INFLUE (UP. FF) STUDY & STRAND STRAD

Latin Lint traff

AAY D. GRAHAS, DIRLCTOR, OL) and Ges Department

3 N (2) 1 1 1 1 1 1 1 1 1

USGS_ROSECI1, New Maxico
 USC+ Santa Fe, Eer Seriaco

El Paso Natural Gas Company

El Paso, Texas 79999

January 17, 1972

Regional Oil & Gas Supervisor United States Geological Survey Drawer 1857 Roswell, New Mexico 88201

Commissioner of Public Lands State of New Mexico P. O. Box 1148 Santa Fe, New Mexico 87501

Oil Conservation Commission State of New Mexico P. O. Box 2088 Santa Fe, New Mexico 87501

> Re: San Juan 32-7 Unit #14-08-001-441 San Juan County, New Mexico 1972 DRILLING PROGRAM

Gentlemen:

By letter dated January 6, 1971, El Paso Natural Gas Company, as Unit Operator, filed a Drilling Program on the captioned Unit for the calendar year 1971. Said Program provided for the drilling of no wells and none were drilled in subject Unit during 1971.

As of this date, the total number of wells drilled in the San Juan 32-7 Unit on acreage committed to the Unit is as follows:

Fruitland, Commercial	2
Pictured Cliffs, Plugged and Abandoned	1
Mesaverde, Commercial	13
Mesaverde, Noncommercial	1
Mesaverde, Plugged and Abandoned	2
Mesaverde-Dakota Dual	
(Commercial)	1
(Plugged back to Mesaverde)	1
(Noncommercial in Dakota)	2
Dakota, Commercial	_1
	24

January 17, 1972

United States Geological Survey Commissioner of Public Lands Oil Conservation Commission Page Two

Pursuant to Section 10 of the San Juan 32-7 Unit Agreement, El Paso Natural Gas Company, as Unit Operator, hereby respectfully requests the approval of a Drilling Program for the calendar year 1972, providing for the drilling of no wells during the year.

All working interest owners have been contacted and this Drilling Program reflects their desires. El Paso Natural Gas Company, as Unit Operator, and the working interest owners believe that all current obligations have been satisfied.

El Paso Natural Gas Company, as Unit Operator, will drill any offset wells that may be required to prevent drainage of unitized substances, and any other wells subsequently deemed necessary or which are requested by the Unit Operator and the working interest owners.

If this Drilling Program is acceptable, please signify your approval as required under Section 10 of the Unit Agreement in the space provided on the attached sheet and return an approved copy to El Paso Natural Gas Company.

Copies of this Drilling Program are being sent to the working interest owners as shown on the attached sheet.

Yours very truly,

Lands and Administration Energy Resource Development

TWB:CTR:1j Enclosures S.J. 32-7 Unit, 3.0 APPROVED:

Regional Oil and Gas Supervisor United States Geological Survey Subject to like approval by the Commissioner of Public Lands and the Oil Conservation Commission

APPROVED:

Commissioner of Public Lands Subject to like approval by the United States Geological Survey and the Oil Conservation Commission

APPROVED: 4 Oil Conservation Commission

L. 11. 1972 DATE:

Oil Conservation Commission Subject to like approval by the United States Geological Survey and the Commissioner of Public Lands

The foregoing approvals are for the 1972 Drilling Program for the San Juan 32-7 Unit, #14-08-001-441, San Juan County, New Mexico.

DATE:

DATE:

El Paso Matural Gas Company

El Paso, Texas 79999

January 29, 1971

420

Regional Oil & Gas Supervisor United States Geological Survey Drawer 1857 Roswell, New Mexico 88201

Commissioner of Public Lands State of New Mexico Post Office Box 1148 Santa Fe, New Mexico 87501

Oil Conservation Commission State of New Mexico Post Office Box 2088 Santa Fe, New Mexico 87501

> Re: 1971 DRILLING PROGRAMS San Juan and Rio Arriba Counties, New Mexico

 \mathbf{Q}_{i}

. . .

Gentlemen:

The 1971 Drilling Programs for the following Units were approved by the Regulatory Bodies on the dates indicated.

Unit	USGS	CPL	OCC
San Juan 28-4 Unit #14-08-001-933	1-26-71	None Required	1-15-71
San Juan 28-5 Unit #14-08-001-949	1-26-71	None Required	1-15-71
San Juan 29-4 Unit #14-08-001-1055	1-26-71	None Required	1-13-71
San Juan 30-5 Unit #14-08-001-346	1-26-71	1-12-71	1-14-71
San Juan 32-7 Unit #14-08-001-441	1-26-71	1-13-71	1-14-71

Copies of this letter are being sent to the working interest owners of the above described Units.

Yours very truly,

2010 Charles Higgins

Supervising Landman Land Department

CH:CTR:khs S.J. 28-4 Unit 3.0 S.J. 28-5 Unit 3.0 S.J. 29-4 Unit 3.0 S.J. 30-5 Unit 3.0 S.J. 32-7 Unit 3.0



UNITED STATES DEPARTMENT OF THE INTERIOR R GEOLOGICAL SURVEY Drawer 1857 Roswell, New Merico 88201

January 26, 1971

420

2

El Paso Natural Gas Company P.O. Box 1492 El Paso, Texas 79999

Gentlemen:

Your 1971 plan of development for the San Juan 32-7 unit area, San Juan County, New Mexico, proposing the drilling of no additional wells, has been approved on this date subject to like approval by the appropriate State officials.

Two approved copies of the plan are enclosed.


Sincerely yours,

(ORIG. SED.) N. O. FREDERIK

N. O. FREDERICK Regional Oil and Gas Supervisor

cc: Washington (w/cy plan) Durango (w/cy plan) NMOCC, Santa Fe (ltr. only) Com. Pub. Lands, Santa Fe (ltr. only)

, Kreatter de la tradición de la companya de la comp YELLS HAN BURNES



· · ·

 $\frac{1}{2} = \frac{1}{2} \frac{$: · · · ·

• :

OIL CONSERVATION COMMISSION

P. O. BOX 2088

SANTA FE, NEW MEXICO 87501

January 14, 1971

420

El Paso Natural Gas Company P. O. Box 1492 El Paso, Texas 79999 Attention: Mr. T. W. Bittick

> Re: 1971 Drilling Program San Juan 32-7 Unit San Juan County, New Mexico

Gentlemen:

This is to advise that the New Mexico Oil Conservation Commission has this date approved the Drilling Program for the calendar year 1971 providing for the drilling of no wells during the year for the San Juan 32-7 Unit, San Juan County, New Mexico, subject to like approval by the United States Geological Survey and the Commissioner of Public Lands of the State of New Mexico.

One approved copy of the program is returned herewith.

Very truly yours,

A. L. PORTER, Jr. Secretary-Director

ALP/JEK/og

cc: United States Geological Survey Drawer 1857 Roswell, New Mexico 79999

> Commissioner of Public Lands P. O. Box 1148 Santa Fe, New Mexico 87501

OIL CONSERVATION COMMISSION

PLICLEDX 2088 SANTA FEL NEVY MEXICO 87501

January 14, 1971

1 Fase Satural Cas Company
 7. C. EC 1422
 81 Fase, Seras 79930
 1
 4
 4
 4
 4
 4
 4
 4
 4
 4
 4
 4
 4
 4
 4
 4
 4

%e: 1971 Trilling Program San Juan 32-7 Unit Far Juan County, New Mexico

ļ,

This is to advice that the New Merico Gil Conservation Commersion has thus date approved the Drilling Program for the dalendar year 1971 provident for the drilling of no wells during the year for the Sau Juan 32-7 Unit, San Juan County New the cool subject to like approval by the United States Geolegical Survey and the Commissioner of Public Lands of the State on New Mexico.

One approved copy of the program is returned herewith.

REPART OF AURINE AURINE

a. E. FORBER, Jr. Rescebary-Director

ALE/GER, NO

Cr: Un: ed States Ceological (nrvey Erador 1857 & Setall: New Morico 76939 Contasioner of Public Lands F. C. Now 1142 Easta Fe, New Mesico 67501

~ \odot : ____ •--• --

January 13, 1971

El Paso Natural Gas Company P. O. Box 1492 El Paso, Texas 79999

> Re: San Juan 32-7 Unit San Juan County, New Mexico 1971 DRILLING PROGRAM

ATTENTION: Mr. T. W. Bittick

Gentlemen:

We are enclosing one approved copy of your 1971 Drilling Program for the San Juan 32-7 Unit Area, San Juan County, New Mexico.

The Commissioner of Public Lands approved this plan as of January 13, 1971. This approval is subject to like approval by the United States Geological Survey and the Oil Conservation Commission.

Please remit a Three (\$3.00) Dollar filing fee.

Sincerely yours,

GORDON G. MARCUM, II, Director Oil and Gas Department

AJA/GGM/s encl. USGS-Roswell, New Mexico CC : OCC- Santa Fe, New Mexico enter ante entertais

and in the antices and the disk of the form the state state is a first of the first

a and a state 200 a terator and a termory, Personales Na andrasia, a encentres 20

Non-State Sciences and a contract of a source approvement bings of sources and sources of a source and sources and sources

and the second second

Let be the states the

金融合成 一方

n oliver de gardenderden in de Nation de gardender in de stationer

El Paso Natural Gas Company

El Paso, Jexas 79999

January 6, 1971

Regional Oil & Gas Supervisor United States Geological Survey Drawer 1857 Roswell, New Mexico 88201

Commissioner of Public Lands State of New Mexico P. O. Box 1148 Santa Fe, New Mexico 87501

Oil Conservation Commission State of New Mexico P. O. Box 2088 Santa Fe, New Mexico 87501

> Re: San Juan 32-7 Unit #14-08-001-441 San Juan County, New Mexico 1971 DRILLING PROGRAM

Gentlemen:

By letter dated January 6, 1970, El Paso Natural Gas Company, as Unit Operator, filed a Drilling Program on the captioned Unit for the calendar year 1970. Said Program provided for the drilling of no wells and none were drilled in subject Unit during 1970.

As of this date, the total number of wells drilled in the San Juan 32-7 Unit on acreage committed to the Unit is as follows:

Fruitland, Commercial	2
Pictured Cliffs, Plugged and Abandoned	1
Mesaverde, Commercial	13
Mesaverde, Noncommercial	1
Mesaverde, Plugged and Abandoned	2
Mesaverde-Dakota Dual	
(Commercial)	1
(Plugged back to Mesaverde)	1
(Noncommercial in Dakota)	2
Dakota, Commercial	1
	$\overline{24}$

Pursuant to Section 10 of the San Juan 32-7 Unit Agreement, El Paso Natural Gas Company, as Unit Operator, hereby respectfully requests the approval of a Drilling Program for the calendar year 1971, providing for the drilling of no wells during the year.

January 6, 1971

Regional Oil & Gas Supervisor Commissioner of Public Lands Oil Conservation Commission Page Two

All working interest owners have been contacted and this Drilling Program reflects their desires. El Paso Natural Gas Company, as Unit Operator, and the working interest owners believe that all current obligations have been satisfied.

El Paso Natural Gas Company, as Unit Operator, will drill any offset wells that may be required to prevent drainage of unitized substances, and any other wells subsequently deemed necessary or which are requested by the Unit Operator and the working interest owners.

If this Drilling Program is acceptable, please signify your approval as required under Section 10 of the Unit Agreement in the space provided on the attached sheet and return an approved copy to El Paso Natural Gas Company.

Copies of this Drilling Program are being sent to the working interest owners as shown on the attached sheet.

Yours very truly,

T. W. Bittick Manager Land Department

TWB:AT:ec Enclosures SJ 32-7, 3.0 APPROVED:

DATE:

DATE:

Regional Oil and Gas Supervisor United States Geological Survey Subject to like approval by the Commissioner of Public Lands and the Oil Conservation Commission

APPROVED:

Commissioner of Public Lands Subject to like approval by the United States Geological Survey and the Oil Conservation Commission

APPROVED:

Gel Conservation Commission Subject to like approval by the United States Geological Survey and the Commissioner of Public Lands

1971 DATE: *Ahi*

The foregoing approvals are for the 1971 Drilling Program for the San Juan 32-7 Unit, #14-08-001-441, San Juan County, New Mexico.

SAN JUAN 32-7 UNIT Working Interest Owners

Mrs. Iris Gerber Damson

General American Oil Company of Texas

Mr. Edward Gerber

Pan American Petroleum Corporation (3)

Phillips Petroleum Company

Mr. J. Glenn Turner

El Paso Natural Gas Company

El Paso, Texas 79999 H February 26, 1970

420

Regional Oil & Gas Supervisor United States Geological Survey Drawer 1857 Roswell, New Mexico 88201

Oil Conservation Commission State of New Mexico P. O. Box 2088 Santa Fe, New Mexico 87501

Commissioner of Public Lands State of New Mexico P. O. Box 1148 Santa Fe, New Mexico 87501

> Re: 1970 DRILLING PROGRAM, San Juan 32-7 Unit, #14-08-001-441, San Juan County, New Mexico

Gentlemen:

The 1970 Drilling Program for the referenced Unit was approved by the Regulatory Bodies on the dates indicated:

United States Geological Survey	February 19, 1970
Oil Conservation Commission	January 22, 1970
Commissioner of Public Lands	January 15, 1970

Copies of this letter are being sent to the working interest owners of the above described Unit.

Yours very truly,

all

Charles Higgins / Supervising Landman Land Department

CH:AT:sf S.J. 32-7, 3.0



United States Department of the Interior

GEOLOGICAL SURVEY

Drawer 1857 Roswell, New Mexico 88201

February 19, 1970

8

El Paso Natural Gas Company P. O. Box 1492 El Paso, Texas 79999

Gentlemen:

Your 1970 plan of development for the San Juan 32-7 unit agreement, San Juan County, New Mexico, proposing the drilling of no additional wells, has been approved on this date subject to like approval by the appropriate State officials.

Two approved copies of the plan are enclosed.

Sincerely yours,

(ORIG. SGD.) CARL C. TRAYWICK

CARL C. TRAYWICK Acting Oil and Gas Supervisor

cc: Washington (w/cy plan) Durango (w/cy plan) NMOCC, Santa Fe (ltr. only) Com. Pub. Lands, Santa Fe (ltr. only) OIL CONSERVATION COMMISSION P. O. BOX 2088

SANTA FE. NEW MEXICO 87501

January 22, 1970

El Paso Natural Gas Company P. O. Box 1492 El Paso, Texas 79999

Attention: Mr. T. W. Bittick

Re: 1970 Drilling Program San Juan 32-7 Unit, San Juan County, New Mexico

Gentlemen:

This is to advise that the New Mexico Oil Conservation Commission has this date approved the Drilling Program for the calendar year 1970 for the San Juan 32-7 Unit, San Juan County, New Mexico, subject to like approval by the United States Geological Survey and the Commissioner of Public Lands of the State of New Mexico.

One approved copy of the program is returned herewith.

Very truly yours,

A. L. PORTER, Jr. Secretary-Director

ALP/JEK/og Enclosure

cc: United States Geological Survey Roswell, New Mexico

> Commissioner of Public Lands Santa Fe, New Mexico

OIL CONSERVATION COMMISSION

STANIA FE, NEW MEXICO 87501

an de San Star Cart

en de la Constant de Constant de la Constant Constant de la Constant Constant de la Constant

1990 - Carl 1997 - 1997 - 1997 - 1997 - 1997 - 1997 - 1997 - 1997 - 1997 - 1997 - 1997 - 1997 - 1997 - 1997 - 1

.

(a) a set of the set of the set of the set of a set of a set of the set of

Landanian bar ina inana sa seria da sa sa sa sa sa sa sa

March 1991
 March 1991

en of Sates **dec**ión **e**s Sates partignes resteus

and the second of the second sec

JAN 19 1970

January 15, 1970

El Paso Natural Gas Company P. O. Box 1492 El ^Paso, Texas 79999

> Re: San Juan 32-7 Unit San Juan County, New Mexico 1970 DRILLING PROGRAM

ATTENTION: Mr. T. W. Bittick

Gentlemen:

Your 1970 Drilling Program for the San Juan 32-7 Unit, San Juan County, New Mexico, proposing to drill no additional wells, has been approved on this date subject to like approval by the United States Geological Survey and the Oil Conservation Commission.

One approved copy of the plan is enclosed.

Very truly yours,

Ted Bilberry, Director Oil and Gas Department

TB/ML/s encls. cc: USGS-Roswell, New Mexico OCC- Santa Fe, New Mexico Enclose and an enclose the state

and the special special

್ರಾಮ್ಸಲ್ ನಿನ್ನಾರಿಯಿಂದು ಮಾಡುವರೆಯನ್ನು ಸಂಸಂಭಾಗವನ್ನು ಸಂಸಂಭ ಕ್ರೇಕ್ರಿಯನ್ನು ಮುಂಗಳ ಸಂಸಂಭ ಕ್ರೀಕ್ರಿಸಿದ್ದಿ. ಮುಂಗಳ ಸಂಸಂಭ ಸಂಭ ಸಂಗ್ರಹ್ನ ಮುಂಗಾಯಿಂದ ಸಂಸಂಧ್ರಿಕಾರಿ ಕಂಗು ಸೇವಿ ಸೇವಿ ಸೇವಿ ಸಂಸಂಭ ಸಿಮಿಕ್ ಸಂಪರ್ ಸಿಮ್ಮಿ ಮುಂಗಳ ಸಾಹಿತಿ ಕ್ರೀಕ್ರಿಕ್ ಸಂಪರ್ಧಿ ಮೇಲ್ ಮಾಡುವ ಸೇವಿ ಕಾರ್ಯಕ್ರಿಯನ್ನು ಸಂಸಂಭ ಸಾಹಿತಿ ಸೇವಿ ಸಂಸ್ಥೆಯಾಡಿದ್ದರೆ. ಕ್ರೀತ್ರಿಯ ಸೇವಿ ಸಂಪರ್ಕಿಸುವ ಕ್ರೀಕ್ರಿಕ್ ಸಂಪರ್ಧಿ ಸಂಗ್ರಹಿಸಿದ್ದ ಸೇವಿ ಸ್ಥಾನಿಗಳು ಸಾಹಿತಿ ನಡೆಗೆ ಸಂಸ್ಥೆಯಾಡಿದ್ದರೆ. ಸೇವಿ ಸಂಸ್ಥೆ ಸಿಮಿಕ್ ಸಂಪರ್ಕಿಸಿದ್ದ ಸಂಪರ್ಕಿಸುವ ಸಂಸಂಭ ಸಂಸ್ಥೆ ಸಂಪರ್ಧಿಸಿದ್ದ ಸ್ಥಾನಿಯ ಸೇವಿ ಸಿಮಿಕಿ ಸಂಸಂಭ ಸಂಪರ್ಧಿಸುವ ಸಂಪರ್ ಸೇವಿ ಸಂಸ್ಥೆ ಸಿಮಿಕ್ ಸಂಪರ್ಕಿಸಿದ್ದ ಸಂಸ್ಥೆ ಸಿಮಿಕ್ ಸ್ಥಾನಿಯ ಸ್ಥಾನಿಯನ್ನು ಸಂಸ್ಥೆ ಸಿಮಿಕಿ ಸಂಸಂಭ ಸಿಮಿಕಿ ಸಂಸಂಭ ಸಂಸ್ಥೆ ಸಿಮಿಕ ಸೇವಿ ಸಂಸ್ಥೆ ಸಿಮಿಕ್ ಸಿಮಿಕ್ ಸಿಮಿಕ್ ಸಿಮಿಕ್ ಸಿಮಿಕ್ ಸಿಮಿಕ್ ಸಿಮಿಕ್ ಸಿಮಿಕಿ ಸಿಮಿಕಿ ಸಿಮಿಕ ಸಿಮಿಕಿ ಸಿಮಿಕಿ ಸಿಮಿಕಿ ಸಿಮಿಕಿ ಸಿ

📲 🐨 same stand state state og verse Skrendstate er s

an an a' su marsaille anna Anna an an ann anna 116

2. C. 42

El Paso Natural Gas Company

El Paso, Jexas 79999

January 6, 1970

Mr. John A. Anderson Regional Oil & Gas Supervisor United States Geological Survey Drawer 1857 Roswell, New Mexico 88201

Commissioner of Public Lands State of New Mexico P. O. Box 1148 Santa Fe, New Mexico 87501

Oil Conservation Commission State of New Mexico P. O. Box 2088 Santa Fe, New Mexico 87501

> Re: San Juan 32-7 Unit #14-08-001-441 San Juan County, New Mexico 1970 DRILLING PROGRAM

Gentlemen:

By letter dated January 6, 1969, El Paso Natural Gas Company, as Unit Operator, filed a Drilling Program on the captioned Unit for the calendar year 1969. Said Program provided for the drilling of no wells and none were drilled in subject Unit during 1969.

As of this date, the total number of wells drilled in the San Juan 32-7 Unit on acreage committed to the Unit is as follows:

Fruitland, Commercial	2
Pictured Cliffs, Plugged and Abandoned	. 1
Mesaverde, Commercial	13
Mesaverde, Noncommercial	1
Mesaverde, Plugged and Abandoned	2
Mesaverde-Dakota Dual	
(Commercial)	1
(Plugged back to Mesaverde)	1
(Noncommercial in Dakota)	2
Dakota, Commercial	1
	24

Pursuant to Section 10 of the San Juan 32-7 Unit Agreement, El Paso Natural Gas Company, as Unit Operator, hereby respectfully requests the approval of a Drilling Program for the calendar year 1970, providing for the drilling of no wells during the year.

January 6, 1970

Mr. John A. Anderson Commissioner of Public Lands Oil Conservation Commission Page 2

All working interest owners have been contacted and this Drilling Program reflects their desires. El Paso Natural Gas Company, as Unit Operator, and the working interest owners believe that all current obligations have been satisfied.

El Paso Natural Gas Company, as Unit Operator, will drill any offset wells that may be required to prevent drainage of unitized substances, and any other wells subsequently deemed necessary or which are requested by the Unit Operator and the working interest owners.

If this Drilling Program is acceptable, please signify your approval as required under Section 10 of the Unit Agreement in the space provided on the attached sheet and return an approved copy to El Paso Natural Gas Company.

Copies of this Drilling Program are being sent to the working interest owners as shown on the attached sheet.

Yours very truly,

T. W. Bittick Manager Land Department

TWB:AT:sf Enclosures San Juan 32-7, 3.0

APPROVED	:	DATE :
	Regional Oil and Gas Supervisor	
	United States Geological Survey	
	Subject to like approval by the	
	appropriate State officials.	
APPROVED	:	DATE :
	Commissioner of Public Lands	
	Subject to like approval by the United	
	States Geological Survey and the Oil	
	Conservation Commission.	
APPROVED	AUP A	DATE: <u>Canuary 26, 19</u> 76

- . -

The foregoing approvals are for the 1970 Drilling Program for the San Juan 32-7 Unit, #14-08-001-441, San Juan County, New Mexico.

SAN JUAN 32-7 UNIT Working Interest Owners

· «

·. ,

Mrs. Iris Gerber Damson

General American Oil Company of Texas

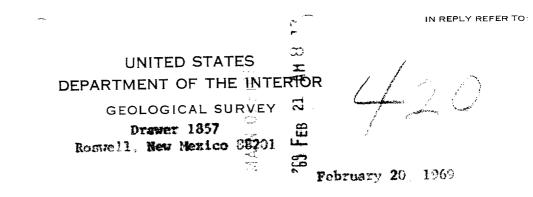
Mr. Edward Gerber

Pan American Petroleum Corporation (3)

Phillips Petroleum Company

Mr. J. Glenn Turner





El Paso Natural Gas Company P. O. Box 1492 El Paso, Texas 79999

Gentlemen:

Your 1969 plan of development for the San Juan 32-7 unit agreement, See Juan County, New Mexico, proposing to drill no additional wells. has been approved on this date subject to like approval by the appropriate State officials.

Two approved copies of the plan are enclosed.

Sincerely yours,

(JUIG. SOUN DELLY IN SHOOER

BILLY J. SHOGER Acting Oil and Gas Supervisor

cc: Washington (w/cy. plan) Durango (w/cy. plan) NMOCC, Santa Fe (ltr. only) Com. Pub. Lands, Santa Fe (ltr. only)

OIL CONSERVATION COMMISSION

P. O. BOX 2088

SANTA FE, NEW MEXICO 87501

January 23, 1969

O

Bl Paso Natural Gas Company P. O. Box 1492 El Paso, Texas 79999

Attention: Mr. T. W. Bittick

Re: 1969 Drilling Program San Juan 32-7 Unit, San Juan County, New Mexico

Gentlemen:

This is to advise that the New Mexico Oil Conservation Commission has this date approved the Drilling Program for the calendar year 1969 for the San Juan 32-7 Unit, San Juan County, New Mexico, subject to like approval by the United States Geological Survey and the Commissioner of Public Lands of the State of New Mexico.

One approved copy of the program is returned herewith.

Very truly yours,

A. L. PORTER, Jr. Secretary-Director

ALP/JEK/og

cc: Commissioner of Public Lands - Santa Fe United States Geological Survey - Roswell

DIL CONSERVATION COMMISSION CONSERVATION COMMISSION SANTA FE NEW MEXICO 81501

1	- /	• · · · · · · · · · · · · · · · · · · ·	÷
		.	
	·	•	

						1 -
	· .					
- ÷.		** *				
						· . ·
					*	

الم المالية المحقق . الم المحالية المحقق المحلي المحقق المحلية المحلية المحقق المحقق . الم المحقق المحالية المحلي المحقق المحلية المحالة المحلية المحلية .

MAIN OFFICE Com

January 8, 1969

El Paso Natural Gas Company P. O. Box 1492 El Paso, Texas 79999

> Re: San Juan 32-7 Unit San Juan County, New Mexico 1969 Drilling Program

ATTENTION: Mr. T. W. Bittick

Gentlemen:

Your 1969 Plan of development for the San Juan 32-7 Unit agreement, San Juan County, New Mexico, proposing to drill no additional wells, has been approved on this date subject to like approval by the United States Geological Survey and the Oil Conservation Commission.

One approved copy of the plan is enclosed.

Very truly yours,

ALEX J. ARMIJO COMMISSIONER OF PUBLIC LANDS

BY: Ted Bilberry, Director Oil and Gas Department

AJA/TB/ML/s

encl. cc: USGS-Roswell, New Mexico OCC- Santa Fe, New Mexico



jan an ang santa sa Santa S Santa Sant

and the second a second

and and a state of the state of the state and a state of the st and a state of the state of the

a da se de la seconda de la

కర్షలు ఉత్రవ్షింగా ఉంది. విధిన సర్వామించిన ఉందరి ఉందరి సంఘటనం సర్వామించింది. విజిని సంసాధి ఉందరి ఉందరి స్థితి స సముదారి కూటించింది ప్రత్యేషన్ సార్లు కారించి సంఘటనం సంఘటనం సార్లు సర్వామించాలు సంఘటనం సంఘటనం సార్లు సారక్షించిన ప్రత్యేషన్ ప్రత్యేషన్ సంఘటనం సంఘటనం సార్లు సర్వామించాలు సార్లు సర్వామించాలు ప్రత్యాప్ కార్లు ప్రత్యేషన్ ప్రత్యేషన్ సంఘటనం ప్రత్యాపించి ప్రత్యేషన్ సౌకర్లు ప్రత్యాప్ కార్లు ప్రత్యేషన్ కార్లు ప్రత్యేషన్ సంఘటనం ప్రత్యాపించి ప్రత్యేషన్ సౌకర్లు.

· No we have a strain the second s

A 1992 - 492 - 254

لیکی کار ایک بالا کار ایجاد از این بود جماع از ایک ورایا کار مطالعه کار

x 7750

- A TRANSFORM (1116-30) (1990) (1990) A TRANSFORM (1990) A TAN SATA

 \mathfrak{T} El Paso Natural Gas Company El Paso, Texas 79999 January 6, 1969

Mr. John A. Anderson Regional Oil and Gas Supervisor United States Geological Survey Drawer 1857 Roswell, New Mexico 88201

Commissioner of Public Lands State of New Mexico P. O. Box 1148 Santa Fe, New Mexico 87501

Oil Conservation Commission State of New Mexico P. O. Box 2088 Santa Fe, New Mexico 87501

> Re: San Juan 32-7 Unit #14-08-001-441 San Juan County, New Mexico 1969 DRILLING PROGRAM

Gentlemen:

By letter dated January 5, 1968, El Paso Natural Gas Company, as Unit Operator, filed a Drilling Program on the captioned Unit for the calendar year 1968. Said Program provided for the drilling of no wells and none were drilled in subject Unit during 1968.

As of this date, the total number of wells drilled in the San Juan 32-7 Unit on acreage committed to the Unit is as follows:

Fruitland, Commercial	2
Pictured Cliffs, Plugged and Abandoned	1
Mesaverde, Commercial	13
Mesaverde, Noncommercial	1
Mesaverde, Plugged and Abandoned	2
Mesaverde-Dakota Dual	
(Commercial)	1
(Plugged back to Mesaverde)	1
(Noncommercial in Dakota)	2
Dakota, Commercial	1
	24

Pursuant to Section 10 of the San Juan 32-7 Unit Agreement, El Paso Natural Gas Company, as Unit Operator, hereby respectfully requests the approval of a Drilling Program for the calendar year 1969, providing for the drilling of no wells during the year. All working interest owners have been contacted and this Drilling Program reflects their desires. El Paso Natural Gas Company, as Unit Operator, and the working interest owners believe that all current obligations have been satisfied.

El Paso Natural Gas Company, as Unit Operator, will drill any offset wells that may be required to prevent drainage of unitized substances, and any other wells subsequently deemed necessary or which are requested by the Unit Operator and the working interest owners.

If this Drilling Program is acceptable, please signify your approval as required under Section 10 of the Unit Agreement in the space provided on the attached sheet and return an approved copy to El Paso Natural Gas Company.

Copies of this Drilling Program are being sent to the working interest owners as shown on the attached sheet.

Very truly yours, . W

T. W. Bittick Manager Land Department

TWB:CTR:sf Attachments

San Juan 32-7 Unit, 3.0

APPROVED:	DATE:
Supervisor, United States Geological	
Survey, Subject to like approval by	
the appropriate State officials.	
APPROVED:	DATE:
Commissioner of Public Lands,	
Subject to like approval by the	
United States Geological Survey and	
and Oil Conservation Commission.	
APPROVED: A. J. Onten h	DATE: January 23, 1969
Oil Conservation Commission,	7
Subject to like approval by the	U U
United States Geological Survey and	
the Commissioner of Public Lands.	

-

The foregoing approvals are for the 1969 Drilling Program for the San Juan 32-7 Unit #14-08-001-441, San Juan County, New Mexico.

SAN JUAN 32-7 UNIT Working Interest Owners

General American Oil Company of Texas Attention: Mr. James W. Goss, Jr. Meadows Building Dallas, Texas 75206

_

Mr. Edward Gerber 120 Wall Street New York, New York 10005

Mrs. Iris Gerber Damson 366 Madison Avenue New York, New York 10017

Mr. J. Glenn Turner 1700 Mercantile Bank Building Dallas, Texas 75201

Phillips Petroleum Company Attention: Mr. R. A. Wolgast 1300 Security Life Building Denver, Colorado 80202

Pan American Petroleum Corporation (3) Attention: Mr. T. M. Curtis Security Life Building Denver, Colorado 80202 El Paso Natural Gas Company

El Paso, Texas 79999

May 2, 1968

Den.

Mr. John A. Anderson Regional Oil and Gas Supervisor Drawer 1857 Roswell, New Mexico 88201

Commissioner of Public Lands State of New Mexico Post Office Box 1148 Santa Fe, New Mexico 87501

Oil Conservation Commission State of New Mexico Post Office Box 2088 Santa Fe, New Mexico 87501

动种植 的名称过于

°68 MAY 6 AM 7 56

Re: 1968 DRILLING PROGRAMS San Juan and Rio Arriba Counties, New Mexico

Gentlemen:

The 1968 Drilling Programs for the following Units were approved by the regulatory bodies on the dates indicated:

1.	San Juan 30-4 Unit, #14-08-001-1056: United States Geological Survey Commissioner of Public Lands Oil Conservation Commission	January 29, 1968 None Required February 19, 1968
2.	San Juan 32-5 Unit, #14-08-001-534: United States Geological Survey Commissioner of Public Lands Oil Conservation Commission	February 2, 1968 February 5, 1968 February 19, 1968
3.	San Juan 32-7 Unit, #14-08-001-441: United States Geological Survey Commissioner of Public Lands Oil Conservation Commission	February 20, 1968 February 21, 1968 February 28, 1968
4.	San Juan 32-8 Unit, #14-08-001-446: United States Geological Survey Commissioner of Public Lands Oil Conservation Commission	February 19, 1968 February 20, 1968 February 27, 1968

Mr. John A. Anderson Commissioner of Public Lands Oil Conservation Commission Page Two

- 5. San Juan 32-9 Unit, #14-08-001-569: United States Geological Survey Commissioner of Public Lands Oil Conservation Commission
- 6. Rosa Unit, 1 Sec. No. 587: United States Geological Survey Commissioner of Public Lands Oil Conservation Commission

May 2, 1968

February 20, 1968 February 23, 1968 February 28, 1968

February 27, 1968 February 28, 1968 March 18, 1968

Copies of this letter are being sent to the working interest owners of the above described Units.

Yours very truly,

harles Higgins

Charles Higgins Supervising Landman Land Department

CH:CTR:ec

San Juan 30-4, 32-5, 32-7, 32-8, 32-9, Rosa Unit 3.0

OIL CONSERVATION COMMISSION P. O. BOX 2088 SANTA FE, NEW MEXICO 87501

420

February 27, 1968

El Paso Natural Gas Company P. O. Box 1492 El Paso, Texas 79999

Attention: Mr. T. W. Bittick

Re: 1968 Drilling Program San Juan 32-7 Unit, San Juan County, New Mexico

Gentlemen:

This is to advise that the New Mexico Oil Conservation Commission has this date approved the Drilling Program for the calendar year 1968 providing for the drilling of no wells for the San Juan 32-7 Unit, San Juan County, New Mexico, subject to like approval by the United States Geological Survey and the Commissioner of Public Lands of the State of New Mexico.

One approved copy of the program is returned herewith.

Very truly yours,

A. L. PORTER, Jr. Secretary-Director

ALP/JEK/og Enclosure

cc: United States Geological Survey Roswell, New Mexico

> Commissioner of Public Lands Santa Fe, New Mexico

OIL CONSERVATION COMMISSION P. O. BOX 2088 SANTA FE, NEW MEXICO 87501

and general in the Median fil

(1974-1987) 전 월 € Hollo (1974-1987) - 1 ⁴ - 1974 - 1 (1) - 1⁴ - 1984 - 1⁴ (1)

1

۴.

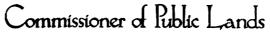
ුරු විසින්ත සිංහල සිංහල විසින් විසින් විසින් විසින් වෙන්න විසින් විසින් විසි පංෂකයකා මිසන සිංහල ප්රතින කරන්නේ සිරින් විසින් විසින් විසින් විසින් විසින් විසින් සිංහල සිංහල සිංහල ප්රතින කරන්නේ කරන්නේ කරන්නේ සිංහල සිංහල සිංහල විසින් කරන්න වස සිංහල කරන්න කරන්නේ කරන්නක් කරන්නේ විසින් සිංහල සිංහල සිංහල සිංහල සිංහල කරන්න කරන වෙන කරන්න කරන වෙන

and a literation of the second s

1997年(二月前1994年)(清美市19月1日)) 1997年(日本19月1日)(清美市市市大学部)

9**0**5.5 23 52 75. 1995 1. 1**98**7 7. 509**1**3 - 51. 1997 . State of New Mexico







P. O. BOX 1148 SANTA FE, NEW MEXICO

El Paso Natural Gas Company P. O. Box 1492 El Paso, Texas 79999

April Barrow

Re: San Juan 32-7 Unit San Juan County, New Mexico 1968 Plan of Development

ATTENTION: Mr. T. W. Bittick

Gentlemen:

The Commissioner of Public Lands has this date approved your 1968 Plan of Development for the San Juan 32-7 Unit, San Juan County, New Mexico, proposing the drilling of no additional wells.

This approval is subject to like approval by the United States Geological Survey and the Oil Conservation Commission.

One approved copy of the plan is enclosed herewith.

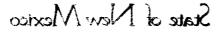
Very truly yours,

GUYTON B. HAYS COMMISSIONER OF FUBLIC LANDS

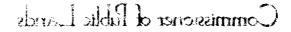
BY: Eddie Lopes, Supervisor Unit Division

GBH/TB/EL/s encl. 1. cc: USGS-Roswell, New Mexico OCC-Santa Fe, New Mexico

GUYTON B. HAYS COMMISSIONER







ANTOL & AAYS ASSISTER

February 21, 1968

81 Paen Datural Pau Company P. O. Box 1492 Al Daso, Taxas 79990

Me: Sat Jane Gir? Drit. San Jhan County, servisektruf () 1968 Plan of Development

APERTURA M. T. M. STUTTAR

Gantiemen:

The Commissionar of Subird Lands are this date approved your 1968 Fian of Sevence for the dat Stat 12-5 Unit, dat Juan County, New Mexico, preposing the drilling of no additional wells.

bechic and yn isvorges sill es issiden af isvorges sidl .echadas Ceologist Sarvey and the Oil Construction Countralisa

One approved copy of the plan is eaclosed herewish.

, area wints grov

SUTTON B. CAYS COMMENDATION OF AURILL AND

> bi: Eddis Lopes, Supervisor Unit Divisis:

> > CP8/32/9 coci. l.

opinoM woK "lisweos-2020 : op OCC-stie Se, Stw Mexico

IN REPLY REFER TO:



UNITED STATES DEPARTMENT OF THE INTERIOR

GEOLOGICAL SURVEY

Drawer 1857 Roswell, New Mexico 88201

February 20, 1968

El Paso Natural Gas Company P. O. Box 1492 El Paso, Texas 79999

Gentlemen:

Your 1968 plan of development for the San Juan 32-7 unit agreement, San Juan County, New Mexico, proposing to drill no additional wells, has been approved on this date subject to like approval by the appropriate State officials.

Two approved copies of the plan are enclosed.

Sincerely yours,

(DRIG. SOR) JOHN A. ANDERSON

JOHN A. ANDERSON Regional Oil and Gas Supervisor

cc: Washington (w/cy. plan) Farmington (w/cy. plan) NMOCC, Santa Fe (ltr. only) Com. Pub. Lands, Santa Fe (ltr. only)

°60 FEB 21 AH 8 36



and the second second

1,00011003

o maniana ary a j. – or ant i antipi e ar

CONTRACTOR STATES

atoria and a start and a start and a start a st

er: Digita (Messa (Messa) Electric (Messa Plac) Electric Te (Nessa Plac) Electric Te (Nessa (Messa Section))

El Paso Natural Gas Company

El Paso, Jexas 79999

January 5, 1968

Mr. John A. Anderson Regional Oil and Gas Supervisor United States Geological Survey Drawer 1857 Roswell, New Mexico 88201

Commissioner of Public Lands State of New Mexico P. O. Box 1148 Santa Fe, New Mexico 87501

Oil Conservation Commission State of New Mexico P. O. Box 2088 Santa Fe, New Mexico 87501 自我的 的复数形式

168 JAN 10 AH 8 40

Re: San Juan 32-7 Unit #14-08-001-441 San Juan County, New Mexico 1968 DRILLING PROGRAM

Gentlemen:

By letter dated February 13, 1967, El Paso Natural Gas Company, as Unit Operator, filed a Drilling Program on the captioned Unit for the calendar year 1967. Said Program provided for the drilling of no wells and none were drilled in subject Unit during 1967.

As of this date, the total number of wells drilled in the San Juan 32-7 Unit on acreage committed to the Unit is as follows:

Fruitland, Commercial	2
Pictured Cliffs, Plugged and Abandoned	1
Mesaverde, Commercial	13
Mesaverde, Noncommercial	1
Mesaverde, Plugged and Abandoned	2
Mesaverde-Dakota Dual	
(Commercial)	1
(Plugged back to Mesaverde)	1
(Noncommercial in Dakota)	2
Dakota, Commercial	1
	24

Pursuant to Section 10 of the San Juan 32-7 Unit Agreement, El Paso Natural Gas Company, as Unit Operator, hereby respectfully requests the approval of a Drilling Program for the calendar year 1968, providing for the drilling of no wells during the year.

All working interest owners have been contacted and this Drilling Program reflects their desires. El Paso Natural Gas Company, as Unit Operator, and the working interest owners believe that all current obligations have been satisfied.

El Paso Natural Gas Company, as Unit Operator, will drill any offset wells that may be required to prevent drainage of unitized substances, and any other wells subsequently deemed necessary or which are requested by the Unit Operator and the working interest owners.

If this Drilling Program is acceptable, please signify your approval as required under Section 10 of the Unit Agreement in the space provided on the attached sheet and return an approved copy to El Paso Natural Gas Company.

Copies of this Drilling Program are being sent to the working interest owners as shown on the attached sheet.

Very truly yours,

Butte

T. W. Bittick Manager Land Department

TWB:CTR:cjt Attachments

San Juan 32-7 Unit, 3.0

APPROVED:

DATE:____

Supervisor, United States Geological Survey, Subject to like approval by the appropriate State officials.

APPROVED:

Commissioner of Public Lands, Subject to like approval by the United States Geological Survey and the Oil Conservation Commission.

APPROVED: Oil Conservation Commission,

Subject to like approval by the United States Geological Survey and the Commissioner of Public Lands. DATE:_____

DATE: Jel 38, 1965

The foregoing approvals are for the 1968 Drilling Program for the San Juan 32-7 Unit #14-08-001-441, San Juan County, New Mexico.

SAN JUAN 32-7 UNIT Working Interest Owners

General American Oil Company of Texas Attention: Mr. James W. Goss, Jr. Meadows Building Dallas, Texas 75206

Mr. Edward Gerber 120 Wall Street New York, New York 10005

٦Ŧ

Mrs. Iris Gerber Damson 509 Madison Avenue New York, New York 10022

Mr. J. Glenn Turner 1700 Mercantile Bank Building Dallas, Texas 75201

Phillips Petroleum Company Attention: Mr. R. A. Wolgast 1300 Security Life Building Denver, Colorado 80202 OIL CONSERVATION COMMISSION P. O. BOX 2088 SANTA FE, NEW MEXICO

4:0

April 26, 1967

El Paso Natural Gas Company P. O. Box 1492 El Paso, Texas 79999

Attention: Mr. T. W. Bittick

Re: 1967 Drilling Program San Juan 32-7 Unit, San Juan County, New Mexico

Gentlemen:

This is to advise that the New Mexico Oil Conservation Commission has this date approved the 1967 Drilling Program dated February 13, 1967, for the San Juan 32-7 Unit, San Juan County, New Mexico, subject to like approval by the United States Geological Survey and the Commissioner of Public Lands of the State of New Mexico.

One approved copy of the program is returned herewith.

Very truly yours,

A. L. PORTER, Jr. Secretary-Director

ALP/JEK/og

cc: Commissioner of Public Lands - Santa Fe U. S. Geological Survey - Roswell

OIL CONSERVATION COMMISSION P. C. BOX 2088 SANTA FE, NEW MEXICO

Books it through the Adorpson and Ador State C. Park, Rokes (2003)

·通行过这些"第二编"。 编一法 人名哈拉

1999 - 1997 Brilling, Provens 2009 - 400 E**20−7** Unday, 800 459 - 100-400**9, 1**990 Berlin

i a se**tre**c


Mite is no eduine ins in a les de contra tradonutionicated transition dens contrat de le de contra trans contra fisherry, 14, 160 ; for the Brist Just (fritt, 1 - 200 Unite; the dexido, series to like sprovel by the dist. Totae Galeginal Skevy of any Contrationer of Maria (conetate Strue of New Worder.

Constraints for matrices are noted to really first encoded becoming a logic

CONTRACTOR MEDI

行人にしていて

and (1 ⁱctoshard) an<u>istic i sta</u>ra a incensa. S. (. Saaitrinki diamasa **a Tos**ucci



April 24, 1967

11 Fest Ve**tural Gas** Company 2. J. Go**n 1452** 51 Pase, funds

Accontion: w. T. V. Mitrick

Scatlemen:

Your 1967 Fiam of Development for the dan Juan 32-7 unit ores, done Just County, New Senice, proposing the drilling of no additional Wells, has been approved on this date subject to like approval by the appropriate State officials.

for letters of April 28, 1960, and August 4, 1960, requested inforestion concerning unit draining from the Mesoverski and Dakata formatical by fall and Cancroft's well bo. 7 in the NEW sec. 21, 7. 32 N., 3. 7 J., La Plata County, Colorada. We have not received a reply from you concerning this matter. The previously requested date should be substitud without weigy in order for this office to determine should be formal request for draining protection should be issued.

Tto approves capies of the plan are encloses.

Sincerely yours, [ORIG. SOD.] JOHN A. MULLISON

> Uchilo A. AMDERSON Standal Gil and Gas Superviour

cc: Washington (w/cy plan) Parmington (w/cy plan) MOCC, Santa Fe (ltr only) Com. Pub. Landa, Santa Fe (ltr only)

and the second second

en 1995 - Standard Grand, and an anna an 1997 - Standard Grand, anna an 1997 - Standard Grand, anna an an

الم المراجعة من المراجعة من المراجعة المعنى معنى من المراجعة المراجعة المراجعة المراجعة المراجعين المراجعين ال المحالة المراجعة المر المراجعة الم المراجعة الم

الم المحمد المحمد (2014)، ومن المحمد (2014)، ومن المحمد ومن المحمد ومن المحمد ومن المحمد ومن المحمد المحمد الم المحمد محمد المحمد (2014)، ومن المحمد المحمد المحمد المحمد المحمد المحمد ومن المحمد المحم المحمد المحم المحمد المحمد

والمراجع وال

and the second state of th

and a second s Second s

> با با د ۲۰۰۰ میگیه و میزان کی ایری ایک میزان به ۲۰۰۰ میلو ایک میکند با در میکند و میکند ۲۰۰۰ میزان کاری در ۲۰۰۰ میکند و میکند.



P. O. BOX 1148 SANTA FE, NEW MEXICO

GUYTON B. HAYS COMMISSIONER

replaty 23, 190

El Paso Natural Gas Company P. O. Box 1492 El Paso, Texas

> Re: San Juan 32-7 Unit San Juan County, New Mexico 1967 Drilling Program

ATTENTION: Mr. T. W. Bittick

Gentlemen:

The Commissioner of Public Lands has this date approved your 1967 Drilling Program for the captioned unit, subject to like approval by the United States Geological Survey and the Oil Conservation Commission.

One approved copy of the plan is enclosed.

Very truly yours,

GUYTON B. HAYS COMMISSIONER OF PUBLIC LANDS

BY: Ted Bilberry, Director Oil and Gas Department

GBH/MMR/s encl. 1. cc: USGS-Roswell OCC-Santa Fe

Sale of Mary Marico



Commissioner of Public Lands

NIAH - ROIDH SEVEN - REVER

Albert And States

and the second secon

الم المراجع ال المراجع المراجع

الماني. المانية ومن المانية م

الم الم الم الم المحمول المركبة (1000 مُحمد معرف من الم معرف المحمول الأمري المحمول المحمول المحمول المحمول ال المركب المحمول محمد المحمول المحمد المحمول المحمد المحم

An example of the set of the se

A CONTRACT OF A CONTRACT OF A

이 것들은 사람들은 것을 많은 것같은 것을 많았다.

ndekarer (j. 1997) - alemanik Santan Barris (j. 1997) - Karalar

and a 2012 Contract Contact of the the state of the second

an an Ela Romanda a contrato de

El Paso Natural Gas Company

El Paso, Texas 79999

February 13, 1967

Mr. John A. Anderson Regional Oil and Gas Supervisor United States Geological Survey Drawer 1857 Roswell, New Mexico 88201

Commissioner of Public Lands State of New Mexico P. O. Box 1148 Santa Fe, New Mexico 87501

Oil Conservation Commission State of New Mexico P. O. Box 2088 Santa Fe, New Mexico 87501

> Re: San Juan 32-7 Unit #14-08-001-441 San Juan County, New Mexico 1967 DRILLING PROGRAM

Gentlemen:

By letter dated December 22, 1966, El Paso Natural Gas Company, as Unit Operator, filed a Drilling Program for the captioned Unit for the calendar year 1966. Said program provided for the drilling of no wells and none were drilled in subject Unit during 1966.

As of this date, the total number of wells drilled in the San Juan 32-7 Unit on acreage committed to the Unit is as follows:

Fruitland, Commercial	2
Pictured Cliffs, Plugged and Abandoned	1
Mesaverde, Commercial	13
Mesaverde, Noncommercial	1
Mesaverde, Plugged and Abandoned	2
Mesaverde-Dakota Dual	
(Commercial)	1
(Plugged back to Mesaverde)	1
(Noncommercial in Dakota)	2
Dakota, Commercial	1
	24

El Paso Natural Gas Company El Paso, Texas 79999

January 30, 1967

Mr. John A. Anderson Regional Oil and Gas Supervisor United States Geological Survey P. O. Box 1857 Roswell, New Mexico 88201

Commissioner of Public Lands State of New Mexico P. O. Box 1148 Santa Fe, New Mexico 87501

Oil Conservation Commission State of New Mexico P. O. Box 2088 Santa Fe, New Mexico 87501

> San Juan 32-7 Unit #14-08-001-441 Re: San Juan County, New Mexico 1966 DRILLING PROGRAM

Gentlemen:

The 1966 Drilling Program for the San Juan 32-7 Unit was approved by the regulatory bodies on the following dates:

United States Geological Survey - January 4, 1967

Commissioner of Public Lands - January 18, 1967 State of New Mexico

Oil Conservation Commission - January 23, 1967 State of New Mexico

Copies of this letter are being sent to the working interest owners of the San Juan 32-7 Unit.

Very truly yours,

Supervising Landman Land Department

HG:CTR:sb

San Juan 32-7 Unit 3.0

OIL CONSERVATION COMMISSION P. O. BOX 2088

SANTA FE, NEW MEXICO

420

January 23, 1967

El Paso Natural Gas Company P. O. Box 1492 El Paso, Texas 799999

Attention: Mr. T. W. Bittick

Re: 1966 Drilling Program San Juan 32-7 Unit, San Juan County, New Mexico

Gentlemen:

This is to advise that the New Mexico Oil Conservation Commission has this date approved the 1966 Drilling Program dated December 22, 1966, for the San Juan 32-7 Unit, San Juan County, New Mexico, subject to like approval by the United States Geological Survey and the Commissioner of Public Lands of the State of New Mexico.

Two approved copies of the program are returned herewith.

Very truly yours,

A. L. PORTER, Jr. Secretary-Director

ALP/JEK/og

cc: Commissioner of Public Lands Santa Fe, New Mexico

> United States Geological Survey Drawer 1857 Roswell, New Mexico 88201

GIL CONSERVATION COMMISSION P OLBOX 2088 SANTA FE, NEW MEXICO

e the first states.

「家田」に招いたい。 いい しょうしょうせい

en (200 and 1120) Frojense Ser Itale (2**-7** Julit Der Itale (200 froj God (201 God

Thus is to savin this the two horses in a constraint value value. Consistion has this face colors of the institute Freezer do the December 29. 1964, for the San Fran 30- Philip for face Dourd, the hardon subject to 1960 app two in the Uniter States theringion Survey and the Doundering of Fullis in it of the Story of New Mexico.

. A critical Lottic discreption of the neuropean state in the votions and

GTANN CONTRACT

. M. Carano I. C.

Art & Sty of E

tor (and issocres of Polist 1, 26) Certs Polisker Parkson

(<u>bilites Status S**ecio**quati Andre</u>) 1978: and 1957 Reserving Physicaetaco 1970) January 18, 1967

1. J.S.

El Paso Natural Gas Company P. O. Box 1492 El Paso, Texas

· · ·

Re: San Juan 32-7 Unit Rio Arriba County, New Mexico

ATTENTION: Mr. T. W. Bittick

Gentlemen:

The Commissioner of Public Lands has approved as of this date your 1966 Plan of Development, dated December 22, 1966, for the San Juan 32-7 Unit Area, San Juan County, New Mexico, proposing the drilling of no additional wells.

We are returning one approved copy.

Very truly yours,

GUYTON B. HAYS COMMISSIONER OF PUBLIC LANDS BY:

Ted Bilberry, Director Oil and Gas Department

GBH/MMR/s encl. 1. cc: United States Geological Survey Roswell, New Mexico Oil Conservation Commission Santa Fe, New Mexico en ander sonder de sonder de Bartel (1995) 1995 - State State (1995) 1995 - State (1995) 1995 - State (1995)

in the second second

andra (Santa) The second and the second and the Santa Andre (Santa) and the second and and (Santa) and the second and the second and (Santa) and the second

The strate

e da ser la ser de la ser l La ser la ser

and a second second

a an thursday is start and the second

El Paso Natural Gas Company

El Paso, Texas 79999

December 22, 1966

Mr. John A. Anderson Regional Oil and Gas Supervisor United States Geological Survey Drawer 1857 Roswell, New Mexico

Commissioner of Public Lands State of New Mexico P. O. Box 1148 Santa Fe, New Mexico 87501

Oil Conservation Commission State of New Mexico P. O. Box 2088 Santa Fe, New Mexico 87501

> Re: San Juan 32-7 Unit #14-08-001-441 San Juan County, New Mexico 1966 DRILLING PROGRAM


Gentlemen:

By letter dated December 29, 1964, El Paso Natural Gas Company, as Unit Operator, filed a Drilling Program for the captioned Unit for the calendar year 1965. Said program provided for the drilling of no wells and none were drilled in subject Unit during 1965.

As of this date, the total number of wells drilled in the San Juan 32-7 Unit on acreage committed to the Unit is as follows:

Fruitland, Commercial	2
Pictured Cliffs, Plugged and Abandoned	1
Mesaverde, Commercial	13
Mesaverde, Noncommercial	1
Mesaverde, Plugged and Abandoned	1
Mesaverde, Temporarily Abandoned	1
Mesaverde-Dakota Dual	
(Commercial)	1
(Plugged back to Mesaverde)	
(Noncommercial in Dakota)	2
Dakota, Commercial	1
	24

Pursuant to Section 10 of the San Juan 32-7 Unit Agreement, El Paso Natural Gas Company, as Unit Operator, hereby respectfully requests the approval of a Drilling Program for the calendar year 1966, providing for the drilling of no wells during the year.



August 4, 1966

IN REPLY REFER TO:

El Paso Natural Gas Company P. O. Box 1492 El Paso, Texas 79999

Attention: Nr. T. W. Bittick

Centlemen:

One approved copy of your 1965 plan an development for the San Juan 32-7 unit area, San Juan County, New Mexico, proposing the drilling of no additional wells, is strached.

By letter of April 28, 1965, this office advised that the San Juan 32-7 unit area was subject to drainage from the Mesaverde and Dakota formations by Able and Bancroft's well No. 7 in the NE2 sec. 21, T. 32 N., E. 7 W., La Plata County, Colorado, and requested that either a supplemental 1965 plan of development proposing the drilling of a protective Mesaverde-Dakota well in sec. 7, T. 32 N., E. 7 W., or data justifying the emission of such well be furnished this office. We have not received a reply from you concerning this matter.


A 1966 plan of development for the San Juan 32-7 unit area should be filed with this office without delay. In addition, you are requested to furnish the data requested by our letter of April 28, 1965, in order for this office to determine whether a formal request for drainage protection should be issued.

Sincerely yours,

(ORIG. SCD.) JOINTE AL AND TISON

JCHN A. ANDERSON Regional Oil and Gas Supervisor

cc: Washington (w/cy appd. plan) Farmington (w/cy appd. plan) NMOCC, Santa Fe (ltr. only) Com. Pub. Lands, Santa Fe (ltr. only)





· :



UNITED STATES DEPARTMENT OF THE INTERIOR GEOLOGICATE SURVEY

-;

----!

Braver 1857 Roswell, New Maxico 88201

January 4, 1966

El Paso Natural Gas Company P. O. Box 1492 El Paso, Texas

Attention: Mr. T. V. Bittick

Gentlemen:

Your 1966 Plan of Development, dated December 22, 1966, for the San Juan 32-7 unit area, San Juan County, New Maxico, proposing the drilling of no additional wells, has been approved on this date subject to like approval by the appropriate State officials.

Two approved copies of the plan are enclosed.

Sincerely yours,

(ORIG. SED.) JOHN A. AMDERSON

JOHN A. ANDERSON Reglonal Oil and Gas Supervisor

cc: Washington Farmington NMOCC, Santa Fe Com. Pub. Lands, Santa Fe

P



.

420

OIL CONSERVATION COMMISSION P. O. BOX 2088 SANTA FE, NEW MEXICO

March 26, 1965

El Paso Natural Gas Company P. O. Box 1492 El Paso, Texas

Attention: Mr. Sam Smith

Re: 1965 Drilling Program San Juan 32-7 Unit, San Juan County, New Mexico

Gentlemen:

This is to advise that the New Mexico Oil Conservation Commission has this date approved the 1965 Drilling Program for the San Juan 32-7 Unit, San Juan County, New Mexico, subject to like approval by the United States Geological Survey and the Commissioner of Public Lands of the State of New Mexico.

One approved copy of the program is returned herewith.

Very truly yours,

A. L. PORTER, Jr., Secretary-Director

ALP/JEK/og cc: United States Geological Survey P. O. Drawer 1857 Roswell, New Mexico

Commissioner of Public Lands - Santa Pe

OIL CONSERVATION COMMISSION P 0. BOX 2088 SANTA FE, NEW MEXICO

ARI BU INTER

Ba fase as**ture) des C**ompanyo P. O. Pos 1**69**0 P. Celo, Messo

Provide Localler, Fragmer 20.5 Star 32 Config. - 6 20.5 Southers From Michiga

STREET ST

This is to sevise the devise the device weeks which a substant connection has this face approved reading the spilling process "at the samples of this approved by the School ded a solution for the she function of the sector tool for the and the formulationer of by the force of the state tool we factor.

There has a stand of a strange of the version with the

NO SHOUTH

don Vaken Alates Sepiogia, ander 9. **C. Vre**ver 135) admit, New Nexion

an aines - abuse ould ? in ronoiceimed

March 23, 1965

El Paso Natural Gas Company P. O. Box 1492 El Paso, Texas

Attention: Mr. Sam Smith

Re: San Juan 32-7 Unit San Juan County, New Mexico 1965 Drilling Program

Gentlemen:

1.1

The Commissioner of Public Lands approves as of March 23, 1965, your 1965 Drilling Program subject to like approval by the United States Geological Survey and Oil Conservation Commission.

This drilling program provides for no drilling during the calendar year 1965.

We are returning one approved copy of the plan.

Very truly yours,

GUYTON B. HAYS CONGLISSIONER OF PUBLIC LANDS

BY: (Mr.) Ted Bilberry, Director Oil and Gas Department

GBH/mmr/d Enclosures cc: United States Geological Survey P. O. Draver 1857, Roswell, New Mexico Attention: Mr. John A. Anderson Oil Conservation Commission P. O. Box 2068, Santa Fe, New Mexico RATCH 23, 1945

il Pago Metutal Gas Cospany. 2. O. Box 1492 El Caso, Toxag

Attention are and anothe

ast Lan Aran 32-7 Init Ban Juan County, Raw Serico 1965 Drilling Program

1 Manal Jacob

The Commences of Foblic Gacks spproves as co March 23, 1965, your 1965 Brilling Fregram surject to 1928 approval by the United States Geological Survey and Col Conservation Commission.

This drilling program provides for no criling define the colenser year 1965.

he are returning one approved topy of the plan.

1926**8**7 11093 323W

GIVYOR E. 8973 COMMENDER OF FORLIG LANDS

+ 1 6

released grandles bet (.u). Remárcase este bas 1.0

d\3mm\R8E

Anclesures con United states Goological Survey F. C. Drawer 1857, Reswell, New Sexico Attencion: Mr. John F. Anderson Oil Conservation Commission F. C. Box 3060, Senta Fe, New Nexico

El Paso Natural Gas Company

El Paso. Texas

December 29, 1964

Mr. John A. Anderson Regional Oil and Gas Supervisor United States Geological Survey Drawer 1857 Roswell, New Mexico

Commissioner of Public Lands State of New Mexico P. O. Box 1148 Santa Fe, New Mexico

Oil Conservation Commission State of New Mexico P. O. Box 2088 Santa Fe, New Mexico

> Re: San Juan 32-7 Unit #14-08-001-441 San Juan County, New Mexico 1965 DRILLING PROGRAM

Gentlemen:

By letter dated March 13, 1964, El Paso Natural Gas Company, as Unit Operator, filed a Drilling Program covering the captioned Unit for the calendar year 1964. Said Drilling Program provided for the drilling of no wells and no wells were drilled in subject Unit during the year.

As of this date, the total number of wells in the San Juan 32-7 Unit is as follows:

Fruitland	2
Mesaverde	14
Mesaverde-Dakota (Dual)	3 (2 Dakota Non-Commercial)
Dakota	1
Mesaverde, Non-Commercial	1
Plugged and Abandoned	3
	24

Pursuant to Section 10 of the San Juan 32-7 Unit Agreement, El Paso Natural Gas Company, as Unit Operator, hereby respectfully requests the approval of a Drilling Program for the calendar year of 1965 providing for the drilling of no wells during the year.

El Paso Natural Gas Company, as Unit Operator, will drill any offset wells required to prevent drainage of unitized substances and any other wells requested by the working interest owners. All of the working interest owners have been contacted and this Drilling Program reflects, insofar as possible, their desires. El Paso Natural Gas Company, as Unit Operator, and the working interest owners believe that all current unit obligations have been satisfied.

If this Drilling Program is acceptable, please signify your approval as required under Section 10 of the Unit Agreement in the space provided on the attached sheet and return an approved copy to El Paso Natural Gas Company.

Copies of this Drilling Program are being forwarded to the working interest owners shown on the attached sheet.

Very truly yours,

EL PASO NATURAL GAS COMPANY

Land Department

SS:KM:kp

-2-

APPROVED:

٠.

Supervisor, United States Geological Survey Subject to like approval by the appropriate State Officials.

APPROVED:

DATE:

DATE: 3 . 26 . 6 5

DATE:

Commissioner of Public Lands Subject to like approval by the United States Geological Survey and the Oil Conservation Commission.

Oil Conservation Commission

APPROVED:

Subject to like approval by the United States Geological Survey and the Commissioner of Public Lands.

The foregoing approvals are for the 1965 Drilling Program for the San Juan 32-7 Unit #14-08-001-441, San Juan County, New Mexico.

SAN JUAN 32-7 UNIT Working Interest Owners

^__;

. .

۰_

General American Oil Company of Texas Attention: Mr. James W. Goss, Jr. Meadows Building Dallas 6, Texas

'~

Mr. Edward Gerber 120 Wall Street New York 5, New York

Mrs. Iris Gerber Damson 315 East 72nd Street New York 21, New York

Mr. J. Glenn Turner 1900 Mercantile Dallas Building Dallas 1, Texas

El Paso Natural Gas Company MAIN OFFICE OCC 1964 JUN 16 AM 7159 El Paso, Texas June 11, 1964 4 2 ()

Mr. John A. Anderson Regional Oil and Gas Supervisor United States Geological Survey P. O. Box 1857 Roswell, New Mexico

Commissioner of Public Lands State of New Mexico P. O. Box 1148 Santa Fe, New Mexico

Oil Conservation Commission State of New Mexico P. O. Box 2088 Santa Fe, New Mexico

> Re: San Juan 32-7 Unit 1964 Drilling Program San Juan County, New Mexico

Gentlemen:

The 1964 Drilling Program for the San Juan 32-7 Unit was approved by the regulatory bodies on the following dates:

United States Geological Survey - May 15, 1964

Commissioner of Public Lands - May 20, 1964

Oil Conservation Commission - June 3, 1964

Copies of this letter are being sent to the working interest owners of the San Juan 32-7 Unit.

Very truly yours,

les D. Richarsbory

Charles T. Richardson Area Coordinator Land Department

CTR:MB:kp

SJ 32-7 (3.0)

OIL CONSERVATION COMMISSION P. O. BOX 871 SANTA FE, NEW MEXICO

June 3, 1964

El Paso Natural Gas Company P. O. Box 1492 El Paso, Texas

Attention: Mr. Sam Smith

Re: 1964 Drilling Program San Juan 32-7 Unit, San Juan County, New Mexico

Gentlemen:

This is to advise that the New Mexico Oil Conservation Commission has this date approved the 1964 Drilling Program for the San Juan 32-7 Unit, San Juan County, New Mexico, subject to like approval by the United States Geological Survey and the Commissioner of Public Lands of the State of New Mexico.

One approved copy of the plan is returned herewith.

Very truly yours,

A. L. PORTER, Jr., Secretary-Director

ALP/JEK/og

cc: Commissioner of Public Lands - Santa Fe
U. S. Geological Survey - Reswell

OIL CONSERVATION COMMISSION P. O. BOX 871 SANTA FE, NEW MEXICO

STELL CONT

21 - 450 Metausi Dek Coalenge 6. C. Low 2002 2. Peso, Coars

drie me in carlande

uka: Dies Fri Likng Program Gan Star (22-7 Br.t. San Tear Chanty, New Keri**co**

1999 Jus?

.

this is to advice that the device of the device of the construction Constants are accorded to the construction Constants for a construction for the accorded to the construction from the second of the construction of the construction of the construction of a structed of the structed.

ome al arover a state and the state of the contract of the erelate.

.ersey giure yer®

Solo National

ł;

230 M 20 M 3 17

May 20, 1984

Fl Tens Poterel See Company
F. C. For 1492
FD Comp, form

Be: Son Son 32-7 Unit Son Son Soundy, Low Mexico 1964 Drilling Program

Ittention: Mr. Sam Smith

Gontlemen:

The Coemissioner of To lip Lande approves at of Fay 70, 1964, your 1964 Trilling frogram for the San Suan 32-7 Unit, San Juan County, New Mexico, subject to like approval by the United States Seological Survey and the Oil Conservation Tompizsion.

We are returning one approved copy of this Program.

Very truly yours,

E. S. JOHNNY WALFER COMMISSIONER OF PUBLIC LANDS

BY :

(Mrs.) Marian M. Rhea, Supervisor Unit Division

ESJW/mmr/v

cc: United States Geological Survey Roswell, New Mexico

> Oil Conservation Commission Santa Fe, New Mexico

Drawer 1857 Roswell, New Maxico 88201

Key 15, 1964

El Paso Natural Gas Company P. C. Box 1492 El Paso, Texas

Attention: Mr. Sam Smith

Gentlemen:

Your 1964 plan of development dated March 13, 1964, for the San Juan 32-7 unit area, San Juan County, New Maxico, proposing the drilling of no additional wells has been approved on this date subject to like approval by the appropriate State officials.

By letter of March 13 you advise that Messverde and Dakota production rates from the Abel & Bencroft Southern Ute No. 7 well in the NEW sec. 21 and the El Paso No. 3 - Colorado well in NEW sec. 22, T. 32 N., E. 7 W., offsetting the unit area, have significantly declined during 1963 and additional time is needed in which to determine if a dual Messverde-Dakota well could be justified in the San Juan 32-7 unit area as an offset to the Abel & Bancroft No. 7 well. We will review the production history from these wells and request drainage protection, if justified, by a subsequent letter.

Two approved copies of your 1964 plan are enclosed.

Sincerely yours.

thing Sight GARL C. TRAYWICK

CARL C. TRAYWICK Acting Oil and Gas Supervisor

cc:

Washington (w/cy of plan & El Paso ltr.) Farmington (w/cy of plan & El Paso ltr.) NMOCC-Santa Fe (ltr. only) Com. of Pub. Lands - Santa Fe (ltr. only)

Praete 1957 Logisti, con reates Marth

ANT AT YES

- Paue Naturel Caa Corpany -- (. Box 1992 -) Paue, foxas

diame une and instants.

transition ...

but issues also or coverentent build corth the 1904, for the lon lond of and there, den loan Courty, how Herto, proposing the initial of no additional wells has been suproved on this care subject to or reproval by the appropriate office efficients.

(2) rether of March 1. you are for that Marver is the inducted present rice retes from the that & grosser of the reletation. 7 well to the second the officient of the reletation of the relation of the the second the officient of the unit erea, have significently related during 1963 and additional time is mouthed in which to second and the fact distributed the relation of the functified in the time of the relation of the relation of the fact for the the time if a dust headwards office is an official for the the time is a second office is a second of the the time is a second office is a second of the the relation of the production is a second of the fact of the relation, if production is a second office the fact of the relation.

. The state and the set for entropy the set

A BELLINE AND A STATE

and the state of a second and the se

. 17

Pashington (w/cy of plan & 11 Proc 101.) statisticn (w/cy of plan & 11 Pase 101.) MMCOP anta re (101. ouly) on. of Pub. Lands - 0 and re (101. ouly)

El Paso Natural Gas Company

El Paso, Texas

April 22, 1964

Commissioner of Public Lands State of New Mexico P. O. Box 1148 Santa Fe, New Mexico Attention: Mrs. Marian M. Rhea Gentfenen: Re: San Juan 32-7 Unit San Juan County, New Mexico 1964 Plan of Development Your letter of March 31, 1964, concerning approval of the 1964 Plan of Development for the San Juan 32-7 Unit by the United Your letter of March 31, 1964, concerning approval of the States Geological Survey has been referred to me for reply. By letter dated March 13, 1964, our reasons for not including a Mesaverde-Dakota well in Section 7, Township 32 North, Range 7 West was sent to the Regional Supervisor, United States Geological Survey. That letter has since been forwarded to their District Office in Farmington for review and comment, and to date no decision has been received. As soon as we have been advised of the action to be taken by the United States Geological Survey we will so advise you. Very truly yours, Original Signed by HARRY GEVERTZ Harry Gevertz Regional Landman Land Department HG:js United States Geological Survey cc: Roswell, New Mexico 011 Conservation Commission -Santa Fe, New Mexico SJ 32-7, 3.0

and an and an and a start of the second s

· · ·

and the second second

x

v

El Paso Natural Gas Company MAN (MICH 100

El Paso, Jexas April 22, 1964 1964 AFR 27 AM 11 00

Mr. John A. Anderson Regional Oil and Gas Supervisor United States Geological Survey P. O. Box 1837 Roswell, New Mexico

Commissioner of Public Lands State of New Mexico P. O. Box 1148 Santa Fe, New Mexico

Oil Conservation Commission State of New Mexico P. O. Box 2088 Santa Fe, New Mexico

> Re: San Juan 32-7 Unit Amended 1963 Drilling Program San Juan County, New Mexico

Gentlemen:

The Amended 1963 Drilling Program for the San Juan 32-7 Unit was approved by the regulatory bodies on the following dates:

United States Geological Survey - January 20, 1964

Commissioner of Public Lands - March 30, 1964

Oil Conservation Commission - April 6, 1964

Copies of this letter are being sent to the working interest owners of the San Juan 32-7 Unit.

Very truly yours,

Charles T. Pichanston

Charles T. Richardson Area Coordinator Land Department

CTR:MB:fsc

SJ 32-7 (3.0)

OIL CONSERVATION COMMISSION P. O. BOX 871 SANTA FE, NEW MEXICO

420

April 6, 1964

El Paso Natural Gas Company P. O. Box 1492 El Paso, Texas

Attention: Mr. T. W. Bittick

Re: Amended 1963 Drilling Program, San Juan 32-7 Unit, San Juan County, New Mexico

Gentlemen:

This is to advise that the New Mexico Oil Conservation Commission has this date approved the Amended 1963 Drilling Program, dated January 8, 1964, for the San Juan 32-7 Unit, San Juan County, New Mexico, subject to like approval by the United States Geological Survey and the Commissioner of Public Lands of the State of New Mexico.

One approved copy of the plan is returned herewith.

Very truly yours,

A. L. PORTER, Jr., Secretary-Director

ALP/JEK/og

cc: Commissioner of Public Lands - Santa Fe
United States Geological Survey
Roswell, New Mexico

OIL CONSERVATION COMMISSION P. G. BOX 871 GANTA FE, NEW MEXICO

F. SEE CONTELS OF CONCERSION
 F. Son Levis
 F. Son Levis

- 信頼記念 シュート (準定) (離一) にはほの かたかく

- Los Arres Arres (1933-1112) - Serres Arres (1935-19 - Henres Jack Hann (1935-19 - Los Arres

2.15ga⊅【1780)

Y LE 28 20 230 24 1 41 42 420 20 10 11. SLOOP2011 Contration List there some very the statement of the Distribution Program, Said there are some very the tes there is the Contrat, Said Scalety, Structures, and the tes there is the Contrat, Said Scalety, Structures, and the structure is the some Contration Condition Structures of the Scale of the some of the State of the State of the structure of the structure to the some of the State of the State of the structure of the structure.

, North Hard States and the states of the st

, a recent victor gues "

, ch.,231200 .1 .4 Veronizi ste**te**tos

1 - **1 - 1** - 1 - 1

b) Cormessioner of white menos - Jacks Me Lafeed States Geological Jurger Formall, New Mexico THE OFFICE OCC

1964 MAR 191 PM 1 # 25

as bela 32, 1961

el t de Hatural C s Company
D. O. Bux 1402
T F so, Texes

Re: San John 32-7 Unit San John County, New Movies 1964 Mian of Development

Sttention: Mr. Sam Smith

Gertlann:

To reviewing your 1964 Plan of Development for the manual 32-7 Unit Free, for Joan County, New Medice, we unterthat by litter to you dated January 20, 1964, the United States Geological Enrypy advised you that your 1964 Plan of Development should provide for the Brilling of a Mesaverde-Dakota well in Section 7, Township 32 North, Range 7 Mest or for you to justify the onmission of such well. Since you have not proposed a well to be drilled in Section 7 we assume you have justified this onmission may we be so advised.

Very troly yours,

E. S. JOHNNY WALKER COMMISSIONER OF PUBLIC LANDS

BY: (Mos.) Marian M. Rhea, Supervisor Unit Division

E Vame/v

c: : Gil Conservation Commission

United States Geological Survey

•

an an taon an t Taon an t

ೆಲ್ಲೇ ಕೆಲ್ಲಿ ಕೆಲ್ಲಾ ಸ್ಪರ್ಧ **ಪ್ರಾ**ಕ್ಷ್ ಮುಂದು ಕೊಂಡಿದ್ದ ಸ್ಪರ್ಧ ಸ್ಥಾನ ಸಂಕಾರ ಸಂಕಾರ ಸಂಕಾರ ಸಂಕಾರ ಸಂಕಾರ ಸಂಕಾರ ಸಂಕಾರ ಸಂಕಾರ ಸಂಕಾರ ಸ್ಥೇಖ ಸಂಕಾರ ಸಂಕಾ ಸಂಕಾರ ಸಂಕಾ

the apple description from the second of the second

MAIN OFFICE OCC

1964 MAR 31 FM 1125

March 31, 1964

El Paso Natural Gas Company P. O. Box 1492 El Paso, Texas

> Re: San Juan 32-7 Unit San Juan County, New Mexico 1963 Amended Drilling Program

Attention: Mr. T. W. Bittick

Gentlemen:

Your Amended 1963 Plan of Development dated January 8, 1964, for the San Juan 32-7 Unit Area, San Juan County, New Mexico, proposing to delete the proposed Mesaverde-Dakota well in Section 7, Township 32 North, Range 7 West, San Juan County, New Mexico, famme the 1963 Drilling Program, has been approved on March 30, 1964, by the Commissioner of Public Lands, subject to like approval by the United States Geological Survey and the Oil@Conservation Commission.

We are returning one approved copy of this Plan.

Very truly yours,

E. S. JOHRNY WALKER COMMISSIONER OF PUBLIC LANDS

BY: (Mrs.) Marian M. Rhea, Supervisor Unit Division

ESW/mmr/v

cc: Oil Conservation Commission

United States Geological Survey

مر المراجع الم المراجع المراجع

BBEL , L' ADREM

11 9450 Sotural Gus Company 9. 5. 507 1492 21 2850, **Texas**

Re: San Juan Du-7 Brit. Daa Suan Courty, Now Mexico 1963 Amerika Destitik, December.

Attaction: Mr. T. M. Bittee

: coms12.000

Your Amended 1963 Files of Revelopment Astad Jather, 7, 1964, for the San War the? Unit tree, San Juan Courts, 8 W M Noted, proposing to delate the proposed Mesavardo-10.00000 well in Section 5, Township 33 North. Rouge 5 and 8an Juan County, New Merico, fram the 1963 Orilling Scaper. 167 hees approved on March 30. 1964, by the Commissicate o Public Lands, subject to like approval by the Unit-o State: 840 Join Survey and the Offectors wetion Commission.

We are returning one approved copy of this Plan.

Landov Vierte Vad

F. S. JOHNY GALESF COMMISSIONER OF FUNCTO LATES

SY: (Morely Merican M. Riese, Supervisor Delt Division

V SMAR SHE

oc Oil Conservation Commission

United Issignifies addition for the

El Paso Natural Gas Company

and upper upp

El Paso, Jexas March 13, 1964

1964 MAR 1.J PM 1 : 25

Mr. John A. Anderson Regional Oil and Gas Supervisor United States Geological Survey Drawer 1857 Roswell, New Mexico

Commissioner of Public Lands State of New Mexico P. O. Box 791 Santa Fe, New Mexico

Oil Conservation Commission State of New Mexico P. O. Box 2088 Santa Fe, New Mexico 87501

> Re: San Juan 32-7 Unit #14-08-001-441 San Juan County, New Mexico 1964 DRILLING PROGRAM

Gentlemen:

By letter dated April 4, 1963, El Paso Natural Gas Company, as Unit Operator, filed a Drilling Program covering the captioned Unit for the calendar year 1963, providing for the drilling of two Mesaverde-Dakota dual wells. The San Juan 32-7 Unit #38 Well, to have been located in the W/2 and W/2 E/2 of Section 7, Township 32 North, Range 7 West, N.M.P.M., was subsequently deleted from our 1963 Drilling Program and the San Juan 32-7 Unit #39 Well, located in the W/2 of Section 23, Township 32 North, Range 7 West, N.M.P.M. was completed on acreage within both the Allison and San Juan 32-7 Units. The said San Juan 32-7 Unit #39 Well was found to be non-commercial in the Dakota Formation and such Non-Commercial Determination was separately submitted with the Twelfth Revision of the Mesaverde Participating Area within the San Juan 32-7 Unit.

As of January 1, 1964, the total number of wells in the San Juan 32-7 Unit was as follows:

Fruitland	2
Mesaverde	14
Mesaverde-Dakota (Dual)	3 (2 Dakota Non-commercial)
Dakota	1
Mesaverde, Non-Commercial	1
Plugged and Abandoned	3
	$\overline{24}$

APPROVED:

United States Geological Survey Subject to like approval by the appropriate State Officials.

APPROVED:

DATE:

Commissioner of Public Lands Subject to like approval by the United States Geological Survey and the Oil Conservation Commission.

~ Oil Conservation Commission

APPROVED:

Oil Conservation Commission Subject to like approval by the United States Geological Survey and the Commissioner of Public Lands.

~ 3,19 GX DATE:

The foregoing approvals are for the 1964 Drilling Program for the San Juan 32-7 Unit, #14-08-001-441, San Juan County, New Mexico.

SAN JUAN 32-7 UNIT Working Interest Owners

Amerada Petroleum Corporation Attention: Mr. F. W. Hulsizer P. O. Box 2040 Tulsa, Oklahoma

General American Oil Company of Texas Attention: Mr. James W. Goss, Jr. Meadows Building Dallas 6, Texas

Mr. Edward Gerber 120 Wall Street New York 5, New York

Mrs. Iris Gerber Damson 315 E. 72nd Street New York 21, New York

Pan American Petroleum Corporation Attention: Mr. T. M. Curtis P. C. Box 480 Farmington, New Mexico

Phillips Petroleum Company Attention: Mr. A. J. Hintze 402 Bank Building Bartlesville, Oklahoma

Phillips Petroleum Company Attention: Mr. C. W. Corbett 1200 Denver Club Building Denver 2, Colorado

Mr. J. Glenn Turner 1900 Mercantile Dallas Building Dallas 1, Texas

420

El Paso Matural Gas Company 1964 MARI Basan Friands

March 9, 1964

Mr. John A. Anderson Regional Oil and Gas Supervisor United States Geological Survey Drawer 1857 Roswell, New Mexico

Commissioner of Public Lands State of New Mexico P. O. Box 791 Santa Fe, New Mexico

Oil Conservation Commission State of New Mexico P. O. Box 2088 Santa Fe, New Mexico

> Re: San Juan 32-7 Unit #14-08-001-441, San Juan County, N.M. NOTICE OF DISCOVERY AND REQUEST FOR APPROVAL OF INITIAL AND FIRST EXPANDED PARTICIPATING AREA, DAKOTA FORMATION Effective May 13, 1963 and June 1, 1963, respectively

بع سر

Gentlemen:

The captioned Initial and First Expanded Participating Area, Dakota Formation, for the San Juan 32-7 Unit were approved by the regulatory bodies as follows:

1. United States Geological Survey - February 24, 1964

2. Commissioner of Public Lands - October 15, 1963

3. Oil Conservation Commission - October 28, 1963

Copies of this letter are being sent to the working interest owners of the San Juan 32-7 Unit.

Very truly yours,

Charles ? Michardson

Charles T. Richardson Area Coordinator Land Department

Hyp

MAIN OFFICE OCC

Drawer 1857 1964 MAR 5 AM 8:10 Roswell, New Maximo 88201

March 2, 1964

El Paso Natural Gas Company P. O. Box 1492 El Paso, Taxas

Attention: Mr. T. V. Bittick

Centlemen;

The initial Dekots participating area and first revision thereof for the San Juan 32-7 unit, San Juan County, New Mexico, were approved by the Acting Director, Geological Survey, on February 24, 1964, effective as of May 13 and June 1, 1963, respectively.

One approved copy of the application is enclosed. It is requested that you furnish the State of New Maxico and any other interested party with appropriate evidence of this approval.

Sincerely yours,

(ORIG. SGD.) JOHN A. ANDERSON

JOHN A. ANDERSON Regional Oil and Gas Supervisor

cc: Washington (ltr. only) Farmington (w/cy of appln.) NMOCC, Santa Fe (ltr. only) Com. of Pub. Lands, Santa Fe (ltr. only)

DOD BOISTO MAL

1991 Mar S AM B 10 Constant of the State

· ·

الله 1993 میں کے عوال کی اور اور اور اور ا دو افضا کی کے ایک 1996 میں اور اور

પિત્ર પ્રિયોગ્સ નામ્યાનું પ્રાથમિત પ્રાથમિત શાહાર આવિત્ર છે. કે દાઈ પ્રાથમિત પ્રથમ ગેમ માહે પ્રાથમ પ્રાથમિત પ્રાપ્ત ગામ છે. પ્રાથમ માંચનું પ્રિયોગ્સ છે. એમ સાથમાં માંચુક્ર ગયા સે દેવ લોખ છે છે. આ ગામમાં ગામ ગામમાં પ્રાથમિત છે. પ્રાથમિત કે સાથપાલ પ્રાયોગ્સ કે પ્રાયં પ્રોપ્ત છે. આ ગામમાં આવે ગામ ગામમાં પ્રાથમ ગેમ પ્રાથમિત કે હું કે પ્રાયં, પ્રોપ્તિન ગામ ગામમાં આવે છે. તે સાથમિ

වනයක් වෙන්නවේ සැක්වයක් වැඩි වැඩිවැඩිවෙන්නේ පොළුද්ද කිරීමට කරන්න වැඩිවැඩි. කිරීමට කරන්නේ ද වෙන්නවා විද්යාන් ලංකාව විද්යාන්තයක් කරන්න විද්යානයක් කරන්නේ කරන්නේ කරන්නේ වැඩිවෙන් වැඩිව විද්යාන්තය අන්තයක් ලංකාව වැඩිවෙන්නේ කරන්නේ දෙන්නේ දෙන්නේ කරන්නේ කරන්නේ කරන්නේ කරන්නේ කරන්නේ කරන්නේ කරන්නේ කරන්නේ කරන්නේ දෙන්නේ දෙන්නේ කරන්නේ කරන්නේ

(OBIG. SGD.) JOHN A. ANDERSON

and a state of the state of the

ari Aradaaqtoa (192. majy) Araamstoa (197. n. 2017.) Barat, Arabe Ara(12. majy) -Gare, Polare, Ande, March (201. majy)

420

Brawer 1857 Boawell, Hew Maxico 88201

January 23, 1964

194 P 1 8 3 M 12 8

El Paso Hatural Gas Company P. O. Box 1492 El Paso, Texas

Attention: Mr. T. W. Bittick

Gentlemen:

Your notice of January 8 advises that El Paso Hatural Gas Company as unit operator of the San Juan 32-7 unit, San Juan County, Hew Maxico, has determined unit well He. 39 in the SWk sec. 23, T. 32 H., R. 7 W., H.M.P.M., Federal lease SF 078472, to be incapable of producing unitized substances in paying quantities from the Dakots formation. This well was completed on August 14, 1963, for an initial open flow potential of 1,079 MCF of gas par day from the Dakots 8,096-8,222 feet.

We concur with your determination that San Juan 32-7 unit well No. 39 is incapable of producing unitized substances in paying quantities from the Dakota formation under existing conditions.

Sincarely yours,

(ORIG. SGD.) JOHN A. ANDERSON

JOHN A. ANDERSON Regional 011 and Gas Supervisor

cc: Washington (w/cy of motice) Farmington (w/cy of motice) NMOCC-Santa Fe (ltr. only) Com. of Pub. Lands-Santa Fe (ltr. only) Accounts Heaver 1957 Rossell, Now Measure 38:00

January 23, 1924

51 rajo Katal Cas (1998)/ 2. C. Box 1492 (1 Fase, Texes

Attantion: Sr. 7. Stitte

tana (de a

Sent police of January 3 anviates and all Pato Setural Gas Company as unit operator of the Sam Jung 57-7 unit, Sam Jung Courty, New Nexico, has determined unit - 11 No. 39 in the ST Dec. 23, T. 22 N. K. 7 H. K.M.P.M. Faderal Itake 37 078371, to be incapable of products, unitized substances in paying quantifies from the Gakors formation. This wall was completed an Sugast 14, 1963, for an initial open flow potential of 1,679 1301 of gas per day from the Dekots 8,096-8,223 reat.

an concur with your determination that the luan 32-7 unit well to. 39 is incapable of producing unities substances in paying quantities from the 3-2018 formation under thisting conditions.

LEARING LEADERED

Second Strange and Strange and Strange and Strange

HER A. AUMERSCH Regland OII and Gas Reputser

> c: eshington (w/cy of notics)
> e-mmington (v/cy of notics)
> MNOCC-Sinta re (ltr. ouls)*
> lon. of Fub. Louis-sance % (ltr. only)
> necounts

El Paso Natural Gas Company

El Paso, Texas

January 21, 1964

United States Geological Survey Drawer 1857 Roswell, New Mexico

Attention: Mr. Carl C. Traywick

Re: San Juan 32-7 Unit, #14-08-001-441 San Juan County, New Mexico TWELFTH EXPANDED PARTICIPATING AREA Mesaverde Formation Effective September 1, 1963

115 Mar

2

C:7

Ċ

Gentlemen:

On January 8, 1964, we furnished your office with four copies of the above captioned Twelfth Expansion, along with copies of four other instruments.

Please find enclosed four copies of the Exhibit "A" to accompany said Twelfth Expansion, which was inadvertently not attached thereto.

Very truly yours,

charles Q. Mikerdary

Charles T. Richardson Area Coordinator Land Department

CTR:MB:js Enclosures

cc/w/attachments:

Commissioner of Public Lands, Oil Conservation Commission

SJ 32-7, 4.2

.

.

•

. .