

# United States Department of the Interior



BUREAU OF LAND MANAGEMENT New Mexico State Office 301 Dinosaur Trail Santa Fe, New Mexico 87508 https://www.blm.gov/new-mexico

MAR 1 0 2021

In Reply Refer To:

NMNM141287 3105.2 (NM920)

Reference: Communitization Agreement Frizzle Fry 15 TB FED COM 1H Section 15: W2W2 Section 22: W2W2 T. 22 S., R. 32 E., N.M.P.M. Lea County, NM

Marathon Oil Permian LLC Attn: Travis Prewett 5555 San Felipe Houston, TX 77056

Mr. Prewett:

Enclosed is an approved copy of Communitization Agreement NMNM141287 involving 160 acres of Federal land in lease NMNM027805 and 160 acres of Federal land in lease NMNM077058, Lea County, New Mexico, which comprise a 320 acre well spacing unit.

The agreement communitizes all rights to all producible hydrocarbons from the Bone Spring formation beneath the W2W2 of Sec. 15 and the W2W2 of Sec. 22, T. 22 S., R. 32 E., NMPM, Lea County, NM, and is effective October 23, 2019. Approval of this agreement does not warrant or certify that the operator, thereof, and other working interest owners hold legal or equitable title to the leases which are committed hereto.

Approval of this agreement does not constitute an adjudication of any state, local government, or private interests, and does not constitute a warranty or certification that the information supplied by the party submitting this agreement regarding any private, state, or local government interests is accurate.

Copies of this approval letter are being distributed to the appropriate Federal agencies. You are requested to furnish all interested parties with the appropriate evidence of this approval. Any production royalties that are due must be reported and paid according to regulations set up by the Office of Natural Resources Revenue at 1-800-525-9167 or 303-231-3504.

INTERIOR REGION 6 · ARKANSAS-RIO GRANDE-TEXAS GULF Oklahoma, Texas If you have any questions regarding this approval, please contact Elizabeth Rivera at (505) 954-2162.

Please furnish all interested principals with appropriate evidence of this approval.

Sincerely,

Sheila Mallory Deputy State Director Division of Minerals

1 Enclosure:

1 - Communitization Agreement

cc:

ONRR, Denver NM Taxation & Revenue Dept. (Revenue Processing Div.) NMOCD NM (9200) NM (P0220-CFO, File Room) NMSO (NM925, File)

### Determination - Approval - Certification

Pursuant to the authority vested in the Secretary of the Interior under Section 17(j) of the Mineral Leasing Act of 1920, as amended (74 Stat. 784; 30 U.S.C. 226(j)), and delegated to the authorized officer of the Bureau of Land Management, I do hereby:

- A. Determine that the Federal lease or leases as to the lands committed to the attached agreement cannot be independently developed and operated in conformity with the well-spacing program established for the field or area in which said lands are located, and that consummation and approval of the agreement will be in the public interest. Approval of this agreement does not warrant or certify that the operator thereof and other holders of operating rights hold legal or equitable title to those rights in the subject leases which are committed hereto.
- B. Approve the attached Communitization Agreement covering the W2W2 of sec. 15 and the W2W2 of sec. 22, T. 22 S., R. 32 E., NMPM, as to all producible hydrocarbons from the Bone Spring formation. This approval will become invalid if the public interest requirements under section 3105.2-3 (c) are not met.
- C. Certify and determine that the drilling, producing, rental, minimum royalty and royalty requirements of the Federal lease or leases committed to said agreement are hereby established, altered, changed, or revoked to conform with the terms and conditions of the agreement.

Approved:

MAR 1 0 2021

Sheila Mallory

Deputy State Director Division of Minerals

Effective: October 23, 2019

Contract No.: Com. Agr. NMNM141287


Travis Prewett Senior Land Professional

Marathon Oil Permian, LLC 5555 San Felipe Street Houston, Texas 77056 Telephone: (713) 296 - 3696 THPrewett@marathonoil.com

January 3, 2020

Bureau of Land Management Land Law Examiner – Lauren Leib New Mexico State Office 301 Dinosaur Trail Santa Fe, NM 87508

NMNM 141287



BLM-NMSO

Re: Communitization Agreements Frizzle Fry Federal well Section 15 and 22, T22S-R32E Lea County, New Mexico

3002545887

Dear Lauren:

Please find enclosed six (6) executed Federal Communitization Agreements, three (3) for the Wolfcamp Formation and three (3) for the Bone Spring formation, that need to be filed on behalf of Marathon Oil Permian, LLC.

In addition, a copy of the Order of the Division, Order Nos. R-20697 (Amended R-20762) and R-20695 (Amended R-20761), has been attached to each respective copy of the Communitization Agreements in place of the signatures of Working Interest Owners included in the communitized area.

Once the filing process is complete, please mail a copy back to:

Marathon Oil Permian LLC Attn: Travis Prewett 5555 San Felipe Houston, TX 77056

Should you have any questions or need additional information, please do not hesitate to contact me at the above listed number or <u>THPrewett@marathonoil.com</u>

Sincerely,

Travis Prewett Land Professional – Permian Asset




District J 1025 N. French Dr., Hobks. NM 88240 Phone: (575) 393-6161 Fas: (575) 393-0720 District.]] 811 S. First SL. Artesia, NM 88210 Phone: 4575) 748-1283 Fas: (575) 748-9720 District.][] 1000 Ric Drazos Road, Aztec, NM 87410 Phone: (505) 334-6178 Fas: (505) 334-6170 District.IV 1220 S. SL. Francis Dr., Santa Fe, NM 87505 Phone: (505) 476-3466 Fas. (505) 476-3462

State of New Mexico Energy, Minerals & Natural Resources Department OIL CONSERVATION DIVISION 1220 South St. Francis Dr. Santa Fe, NM 87505 Form C-102 Revised August 1, 2011 Submit one copy to appropriate District Office

AMENDED REPORT

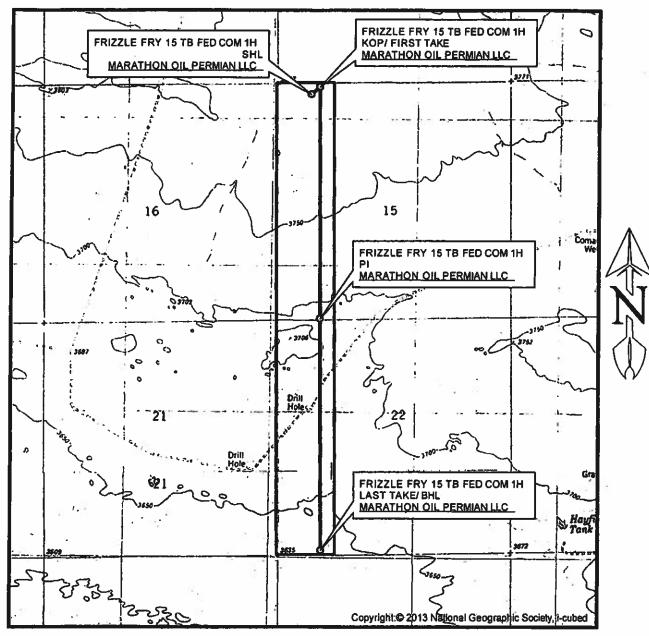
0	<u> </u>	VELL LO	<u>JCATIO</u>	N AND ACR	<u>EAGE DEDIC</u>	ATION PLA'	Γ	
API Number <sup>2</sup> Pool					<sup>3</sup> Pool Name			
5-49	51683				RED	D TANK (BONE SPRING)		
Code	<sup>5</sup> Property							Vell Number
971	_		FRIŻZ	ZLE FRY 15	TB FED COM			1H
No.	<sup>2</sup> Operator Name <sup>9</sup> Elevation					Elevation		
8	MARATHON OIL PERMIAN LLC 3791'			3791'				
				* Surface I	Location	-		
Section	Township	Range	Lot Idn	Feet from the	North/South line	Feet from the	East/West line	County
15	22S	32E		273	NORTH	792	WEST	LEA
		" Bo	ttom Hol	e Location If	Different From	Surface		
Section	Township	Range	Lot Ida	Feet from the	North/South line	Feet from the	East/West line	County
22	22S	32E		100	SOUTH	992	WEST	LEA
13 Joint or	Infill M	Consolidation	Code <sup>15</sup> Or	der No.		<b>-</b>	<b>·</b> ·	1
								1.5
	Section 22	API Number - 44 887 Code 471 No. 88 Section Touruship 15 22S Section Touruship 22 22S	API Number - 44887 Code 477 No. 88 Section Torruship Range 15 22S 32E * Bo Section Torruship Range 22 22S 32E	API Number <sup>3</sup> Pool Code 51683 Code <b>77</b> No. 8 Section Torruship Range Lot idn 15 22S 32E "Bottom Hol Section Torruship Range Lot idn 15 22S 32E Code Co	API Number 2 Pool Code 51683 Code 51683 Code 51683 Code 7 Property 5 FRIZZLE FRY 15 * Operator 8 MARATHON OIL * Surface I Section Torruship Range Lot Idn Feet from the 15 22S 32E 273 * Bottom Hole Location If Section Torruship Range Lot Idn Feet from the 22 22S 32E 100	API Number <sup>3</sup> Pool Code         51683       RED         Code <sup>5</sup> Property Name         FRIZZLE FRY 15 TB FED COM <sup>6</sup> Operator Name         No. <sup>6</sup> Operator Name         V8       MARATHON OIL PERMIAN LLO         Surface Location         Section         Section       Township         Range       Lot Idn         15       22S         32E       273         NORTH         "Bottom Hole Location If Different From         Section       Township         Range       Lot Idn         Feet from the       North/South line         22       32E       100	API Number <sup>3</sup> Pool Code <sup>3</sup> Pool Nam         S1683       RED TANK (BON         Code <sup>5</sup> Property Name         #7/       FRIZZLE FRY 15 TB FED COM         No. <sup>4</sup> Operator Name         18       MARATHON OIL PERMIAN LLC         * Surface Location         Section         15       22S         * Bottom Hole Location If Different From Surface         Section Township         Range       Lot Idn         ** Bottom Hole Location If Different From Surface         Section Township         22       32E         100       SOUTH         992	Section       Township       Range       Lot Idn       Feet from the       North/South line       Feet from the       East/West line         22       22S       32E       100       SOUTH       992       WEST

No allowable will be assigned to this completion until all interests have been consolidated or a non-standard unit has been approved by the division.



Distances/areas relative to NAD 83 Combined Scale Factor: 0.999957308 Convergence: 00°21'22.36285\*

# LOCATION VERIFICATION MAP



SEC. 15 TWP. 22-S RGE. 32-E SURVEY: N.M.P.M. COUNTY: LEA OPERATOR: MARATHON OIL PERMIAN LLC DESCRIPTION: 273' FNL & 792' FWL ELEVATION: 3791' LEASE: FRIZZLE FRY 15 FED COM U.S.G.S. TOPOGRAPHIC MAP: THE DIVIDE, NM.

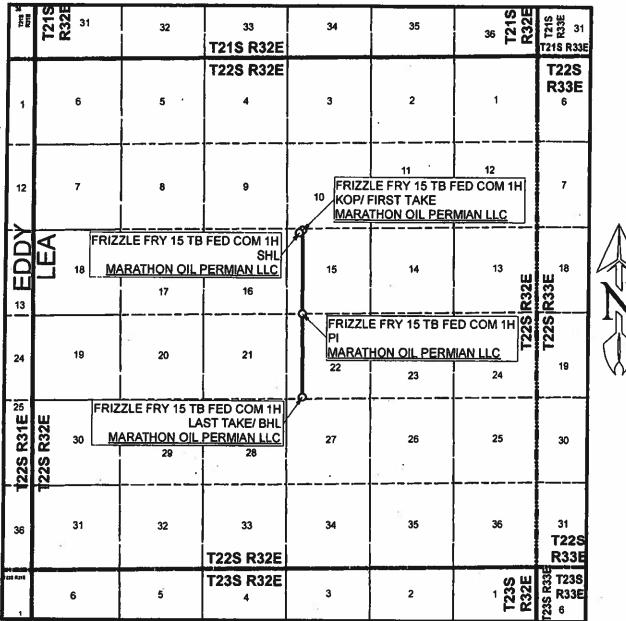
1 " = 2,000 ' CONTOUR INTERVAL = 10'



PREPARED BY: R-SQUARED GLOBAL, LLC 1309 LOUISVILLE AVENUE, MONROE, LA 71201 318-323-8960 OFFICE

JOB No. R3833\_001

# VICINITY MAP



SEC. 15 TWP. 22-S RGE. 32-E SURVEY: N.M.P.M. COUNTY: LEA **OPERATOR: MARATHON OIL PERMIAN LLC** DESCRIPTION: 273' FNL & 792' FWL ELEVATION: 3791' LEASE: FRIZZLE FRY 15 FED COM U.S.G.S. TOPOGRAPHIC MAP: THE DIVIDE, NM.

1"=1MILE



PREPARED BY: R-SQUARED GLOBAL, LLC 1309 LOUISVILLE AVENUE, MONROE, LA 71201 318-323-8690 OFFICE JOB No. R3833\_001

## Federal Communitization Agreement

# Contract No. NM NM 141287

THIS AGREEMENT, entered into as of the 23<sup>rd</sup> of October 2019, by and between the parties subscribing, ratifying, or consenting hereto, such parties being hereinafter referred to as "parties hereto."

### WITNESSETH:

WHEREAS, the Act of February 25, 1920 (41 Stat. 437), as amended and supplemented, authorizes communitization or drilling agreements communitizing or pooling a Federal oil and gas lease, or any portion thereof, with other lands, whether or not owned by the United States, when separate tracts under such Federal lease cannot be independently developed and operated in conformity with an established well-spacing program for the field or area and such communitization or pooling is determined to be in the public interest; and

WHEREAS, the parties hereto own working, royalty or other leasehold interests, or operating rights under the oil and gas leases and lands subject to this agreement which cannot be independently developed and operated in conformity with the well-spacing program established for the field or area in which said lands are located; and

WHEREAS, the parties hereto desire to communitize and pool their respective mineral interests in lands subject to this agreement for the purpose of developing and producing communitized substances in accordance with the terms and conditions of this agreement:

NOW, THEREFORE, in consideration of the premises and the mutual advantages to the parties hereto, it is mutually covenanted and agreed by and between the parties hereto as follows:

1. The lands covered by this agreement (hereinafter referred to as "communitized area") are described as follows:

Township 22 South, Range 32 East, N.M.P.M., Lea County, New Mexico: Section 15: W/2 W/2 Section 22: W/2 W/2

Containing 320.00 acres, more or less, and this agreement shall include only the Bone Spring Formation underlying said lands and the natural gas and associated liquid hydrocarbons or oil hereinafter referred to as "communitized substances," producible from such formation.

- 2. Attached hereto and made a part of this agreement for all purposes is Exhibit "A", a plat designating the communitized area and, Exhibit "B", designating the operator of the communitized area and showing the acreage, percentage and ownership of oil and gas interests in all lands within the communitized area, and the authorization, if any, for communitizing or pooling any patented or fee lands within the communitized area.
- 3. The Operator of the communitized area shall be Marathon Oil Permian LLC, 5555 San Felipe St., Houston, TX, 77056. All matters of operation shall be governed by the operator under and pursuant to the terms and provisions of this agreement. A successor operator may be designated by the owners of the working interest in the

communitized area and four (4) executed copies of a designation of successor operator shall be filed with the Authorized Officer.

- 4. Operator shall furnish the Secretary of the Interior, or his authorized representative, with a log and history of any well drilled on the communitized area, monthly reports of operations, statements of oil and gas sales and royalties, and such other reports as are deemed necessary to compute monthly the royalty due the United States, as specified in the applicable oil and gas regulations.
- 5. The communitized area shall be developed and operated as an entirety, with the understanding and agreement between the parties hereto that all communitized substances produced therefrom shall be allocated among the leaseholds comprising said area in the proportion that the acreage interest of leasehold bears to the entire acreage interest committed to this agreement.

All proceeds, 8/8ths, attributed to unleased Federal or Indian lands included within the CA area are to be paid into the appropriate Unleased Lands Account or Indian Trust Account by the designated operator until the land is leased or ownership is established.

- 6. The royalties payable on communitized substances allocated to the individual leases comprising the communitized area and the rentals provided for in said leases shall be determined and paid on the basis prescribed in each of the individual leases. Payments of rentals under the terms of leases subject to this agreement shall not be affected by this agreement except as provided for under the terms and provisions of said leases or as may herein be otherwise provided. Except as herein modified and changed, the oil and gas leases subject to this agreement shall remain in full force and effect as originally made and issued. It is agreed that for any Federal lease bearing a sliding-or-step-scale rate of royalty, such rate shall be determined separately as to production from each communitization agreement to which such lease may be committed, and separately as to any noncommunitized lease production, provided, however, as to leases where the rate of royalty for gas is based on total lease production per day such rate shall be determined by the sum of all communitized production allocated to such a lease plus any noncommunitized lease production.
- 7. There shall be no obligation on the lessees to offset any well or wells completed in the same formation as covered by this agreement on separate component tracts into which the communitized area is now or may hereafter be divided, nor shall any lessee be required to measure separately communitized substances by reason of the diverse ownership thereof, but the lessees hereto shall not be released from their obligation to protect said communitized area from drainage of communitized substances by a well or wells which may be drilled offsetting said area.
- 8. The commencement, completion, continued operation, or production of a well or wells for communitized substances on the communitized area shall be construed and considered as the commencement, completion, continued operation, or production on each and all of the lands within and comprising said communitized area, and operations or production pursuant to this agreement shall be deemed to be operations or production as to each lease committed hereto.
- 9. Production of communitized substances and disposal thereof shall be in conformity with allocation, allotments, and quotas made or fixed by any duly authorized person

or regulatory body under applicable Federal or State statutes. This agreement shall be subject to all applicable Federal and State laws or executive orders, rules, and regulations, and no party hereto shall suffer a forfeiture or be liable in damages for failure to comply with any of the provisions of this agreement if such compliance is prevented by, or if such failure results from, compliance with any such laws, orders, rules or regulations.

- 10. The date of this agreement is October 23, 2019 and it shall become effective as of this date or from the onset of production of communitized substances, whichever is earlier upon execution by the necessary parties, notwithstanding the date of execution, and upon approval by the Secretary of the Interior or by his duly authorized representative, and shall remain in force and effect for a period of 2 years and for as long as communitized substances are, or can be, produced from the communitized area in paying quantities: Provided, that prior to production in paying quantities from the communitized area and upon fulfillment of all requirements of the Secretary of the Interior, or his duly authorized representative, with respect to any dry hole or abandoned well, this agreement may be terminated at any time by mutual agreement of the parties hereto. This agreement shall not terminate upon cessation of production if, within 60 days thereafter, reworking or drilling operations on the communitized area are commenced and are thereafter conducted with reasonable diligence during the period of nonproduction. The 2year term of this agreement will not in itself serve to extend the term of any Federal lease which would otherwise expire during said period.
- 11. The covenants herein shall be construed to be covenants running with the land with respect to the communitized interests of the parties hereto and their successors in interest until this agreement terminates, and any grant, transfer, or conveyance of any such land or interest subject hereto, whether voluntary or not, shall be and hereby is conditioned upon the assumption of all obligations hereunder by the grantee, transferee, or other successor in interest, and as to Federal lands shall be subject to approval by the Secretary of the Interior, or his duly authorized representative.
- 12. It is agreed between the parties hereto that the Secretary of the Interior, or his duly authorized representative, shall have the right of supervision over all Fee and State mineral operations within the communitized area to the extent necessary to monitor production and measurement, and assure that no avoidable loss of hydrocarbons occur in which the United States has an interest pursuant to applicable oil and gas regulations of the Department of the Interior relating to such production and measurement.
- 13. This agreement shall be binding upon the parties hereto and shall extend to and be binding upon their respective heirs, executors, administrators, successors and assigns.
- 14. This agreement may be executed in any number of counterparts, no one of which needs to be executed by all parties, or may be ratified or consented to by separate instrument, in writing, specifically referring hereto and shall be binding upon all parties who have executed such a counterpart, ratification or consent hereto with the same force and effect as if all parties had signed the same document.

15. <u>Nondiscrimination</u>: In connection with the performance of work under this agreement, the Operator agrees to comply with all of the provisions of Section 202 (1) to (7) inclusive, of Executive Order 11246 (30 F.R. 12319), as amended which are hereby incorporated by reference in this agreement.

IN WITNESS WHEREOF, the parties hereto have executed this agreement as of the day and year first written and have set opposite their respective names the date of execution.

### **OPERATOR/WORKING INTEREST OWNER**

I, the undersigned, hereby certify, on behalf of Marathon Oil Permian LLC, Operator of this Communitization Agreement, that all working interest owners (i.e., lessees of record and operating rights owners) shown on Exhibit B attached to this Agreement are, to the best of my knowledge, the working interest owners of the leases subject to this Agreement, and that the written consents of all of the named owners have been obtained and will be made available to the BLM immediately upon request.

10/2 3/19 Date

By:

Matthew D. Brown, Attorney-in-fact

# ACKNOWLEDGEMENT

STATE OF <u>TEXAS</u>) ) ss. COUNTY OF <u>HARRIS</u>)

On this day of <u>Octobon</u>, 2019, before me, a Notary Public for the State of Texas, personally appeared Matthew D. Brown, known to me to be the Attorney-in-fact for **Marathon** Oil Permian LLC, the company that executed the foregoing instrument and acknowledged to me such company executed the same.

(SEAL)

1/23/2023 My Commission Expires

Notary Public

JESSICA GORMAN Notary Public, State of Texas Commission Expires 01-23-2023 Notary ID 13008780-4

### **LESSEE OF RECORD**

12/12/2019 Date


BJ GH By: Name: Attomet-in-Fact Title: \_

# ACKNOWLEDGEMENT

STATE OF \_\_\_\_\_\_ SS. COUNTY OF

On this day of MUMPU, 2019, before me, a Notary Public for the State of Texas, personally appeared day of Regard known to me to be found and Atomet in Fac of XTO Holdings LLC, the corporation that executed the foregoing instrument and acknowledged to me such corporation executed the same.

(SEAL)



My Commission Expires

Notary Public

Date

By: \_\_\_\_\_

Name: \_\_\_\_\_

Title: \_\_\_\_\_

# ACKNOWLEDGEMENT

STATE OF <u>TEXAS</u>) ) ss. COUNTY OF \_\_\_\_\_)

On this \_\_\_\_\_ day of \_\_\_\_\_\_, 2019, before me, a Notary Public for the State of Texas, personally appeared \_\_\_\_\_\_, known to me to be \_\_\_\_\_\_ for **EOG Resources, Inc.**, the corporation that executed the foregoing instrument and acknowledged to me such corporation executed the same.

(SEAL)

My Commission Expires

Date

By: \_\_\_\_\_

Name: \_\_\_\_\_

Title: \_\_\_\_\_

# ACKNOWLEDGEMENT

(SEAL)

My Commission Expires

11/21/19 7 By: Date nin K. Kinney. Be Name: V.P., Tiltex Co., L.L.C. **Managing Pariner** Title: ACKNOWLEDGEMENT STATE OF TEXAS .) COUNTY OF HARRIS ) ss. On this 11 day of November, 2019, before me, a Notary Public for the State of Texas, personally appeared <u>Then Kinney</u>, known to me to be <u>V.P.</u> for Roden Associates, Ltd., the corporation that executed the foregoing instrument and acknowledged to me such corporation executed the same. (SEAL) CINDY RUSSELL Notary ID #7766651 My Commission Expires May 30, 2021 5.30-2

My Commission Expires

Wildy Russell



11/21/19 Date By: Name: V.P., Tihex Co., L.L.C **Managing** Partner Title: ACKNOWLEDGEMENT STATE OF TEXAS ) COUNTY OF HRILIS ) ss. On this <u>21</u> day of <u>November</u>, 2019, before me, a Notary Public for the State of Texas, personally appeared <u>5ex Kinney</u>, known to me to be <u>vertice</u>, the State of Texas, for Roden Participants, Ltd., the corporation that executed the foregoing instrument and acknowledged to me such corporation executed the same. (SEAL) CINDY RUSSELL Notary ID #7766651 My Commission Expires ilder Russell

May 30, 2021

5.302

My Commission Expires



# WARWICK-ARTEMIS, LLC

By:

Name: Michael Brown

Title: <u>General Counsel</u>

# **ACKNOWLEDGEMENT**

**OKLAHOMA** STATE OF TEXAS )

) ss.

COUNTY OF OKLAHOMA

Warwick-Artemis, LLC

Oklahoma

On this On this \_\_\_\_\_ day of \_\_\_\_\_\_, 2019, before me, a Notary Public for the State of <del>Texas,</del> personally appeared <u>Michael Brown</u>, known to me to be <u>General Counsel</u> for Warwick Energy Group, the corporation that executed the foregoing instrument and acknowledged to me such corporation executed the same.

(SEAL)

My Commission Expires

Notary Public



Date

10-29-19

Date

/	DAIRIL O	
By:	Setting, your	
Name:	Betty R. Young	me
Title:	Executive VP	

# ACKNOWLEDGEMENT

STATE OF <u>New Mexico</u>) ) ss. COUNTY OF <u>Chaves</u>)

New Mexico

On this <u>29th</u> day of <u>October</u>, 2019, before me, a Notary Public for the State of **Texas**; personally appeared <u>Betty R. Young</u>, known to me to be <u>Executive VP</u> for **Read & Stevens**, **Inc.**, the corporation that executed the foregoing instrument and acknowledged to me such corporation executed the same.

(SEAL)

( T. )	OFFICIAL SEAL
	LYDIA L DOMINGUEZ
	NOTARY PUBLIC
	STATE OF NEW MEXICO
My Commission	Expires: 2-19-20

My Commission Expires

Dominquez Notary Public

<u>10/29/19</u> Date

By: Wallactor 

# **ACKNOWLEDGEMENT**

STATE OF <u>TEXAS</u> ) ss. COUNTY OF Tarrant

On this <u>29</u><sup>th</sup> day of <u>October</u>, 2019, before me, a Notary Public for the State of Texas, personally appeared <u>MA Hudson</u>, <u>T</u>, known to me to be <u>Managing Partner</u> for **Zorro Partners**, Ltd., the corporation that executed the foregoing instrument and acknowledged to me such corporation executed the same.

STACI GILBERG (SEAL) Notary Public, State of Texas Comm. Expires 08-15-2021 Notary ID 12952581-5

8-15-21

My Commission Expires

10/31/19 Date

By: E	=0	L	Dat	2		
Name:	E.	Re	Rel	Hus	las	11
Title: _	1	uP				

# ACKNOWLEDGEMENT

STATE OF <u>TEXAS</u> ) ) ss. COUNTY OF Tarrant

)

On this <u>31</u> day of <u>October</u>, 2019, before me, a Notary Public for the State of Texas, personally appeared <u>E. Randall Hud Son</u> <u>TT</u> known to me to be <u>Managing Partner</u> for **Javelina Partners**, <u>Jave</u> the corporation that executed the foregoing instrument and acknowledged to me such corporation executed the same.

STACI GILBERG Notary Public, State of Texas (SEA Comm. Expires 08-15-2021 Notary ID 12952581-5 8-15-21

My Commission Expires

Notary Public

11.12.19

By:

Name: Mills muPherrer

Title: Manal

# ACKNOWLEDGEMENT

STATE OF TEXAS ) ss. COUNTY OF Midland

On this 2 day of November 2019, before me, a Notary Public for the State of Texas, personally appeared Mills michaelen, known to me to be <u>A6 Manager</u> for MCM Permian, LLC, the corporation that executed the foregoing instrument and acknowledged to me such corporation executed the same.

(SEAL)

HANNAH SHERLOCK WHI. Notary Public, State of Texas Comm. Expires 01-10-2022 Notary ID 131403499 1.10.22

My Commission Expires

mark

Date

By: \_\_\_\_\_

Name: \_\_\_\_\_

# ACKNOWLEDGEMENT

STATE OF <u>TEXAS</u>) ) ss.

))
COUNTY OF \_\_\_\_\_)

On this \_\_\_\_\_ day of \_\_\_\_\_\_, 2019, before me, a Notary Public for the State of Texas, personally appeared \_\_\_\_\_\_, known to me to be \_\_\_\_\_\_\_ for **HighPoint Operating Corporation**, the corporation that executed the foregoing instrument and acknowledged to me such corporation executed the same.

(SEAL)

My Commission Expires

Date

By:

Francis Hill Hudson Trustee of Lindy's Living Trust

# ACKNOWLEDGEMENT

STATE OF <u>TEXAS</u>) ) ss. COUNTY OF \_\_\_\_\_)

On this \_\_\_\_\_ day of \_\_\_\_\_\_, 2019, before me, a Notary Public for the State of Texas, personally appeared Francis Hill Hudson, known to me to be Trustee of Lindy's Living Trust u/t/a July 8, 1994, the corporation that executed the foregoing instrument and acknowledged to me such corporation executed the same.

(SEAL)

My Commission Expires

Date

By: \_\_\_\_\_

Name: \_\_\_\_\_

# ACKNOWLEDGEMENT

STATE OF <u>TEXAS</u>) ) ss. COUNTY OF \_\_\_\_\_)

On this \_\_\_\_\_ day of \_\_\_\_\_\_, 2019, before me, a Notary Public for the State of Texas, personally appeared \_\_\_\_\_\_, known to me to be \_\_\_\_\_\_ for WPX Energy Permian, LLC on behalf of RKI Exploration & Production LLC, the corporation that executed the foregoing instrument and acknowledged to me such corporation executed the same.

(SEAL)

My Commission Expires

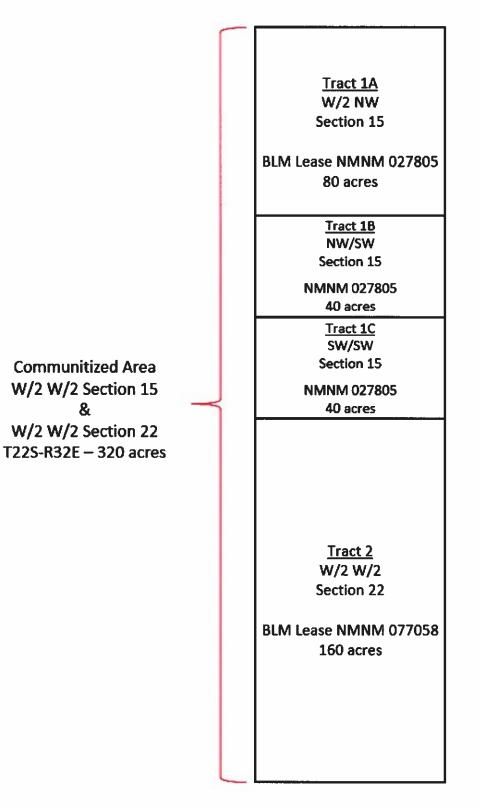
# EXHIBIT "A"

Attached to the Communitization Agreement dated October 23, 2019.

Plat of communitized area covering 320 acres in Township 22 South, Range 32 East, N.M.P.M., Lea County, New Mexico Section 15: W/2 W/2 Section 22: W/2 W/2

### WELL NAME/ NO.

- Frizzle Fry 15 TB Fed Com 1H



## EXHIBIT "B"

Attached to the Communitization Agreement dated October 23, 2019 embracing the W/2 W/2 of Section 15 and the W/2 W/2 of Section 22, Township 22 South, Range 32 East, N.M.P.M., Lea County, New Mexico.

# **OPERATOR OF COMMUNITIZED AREA:**

# **Marathon Oil Permian LLC**

# DESCRIPTION OF LEASES COMMITTED

# Tract No. 1A

Lease Serial No.:	NMNM 027805		
Lessor:	Bureau of Land Management		
Name of Lessee of Record:	XTO Holdings, LLC		
Description of Land Committed:	Township 22 South, Range 32 East, N.M.P.M. Section 15: W/2 NW Lea County, New Mexico		
Number of Acres:	80.00		
Name of Working Interest Owners:	Marathon Oil Permian LLC.       .57.69293%         HighPoint Operating Corporation.       .17.18750%         Warwick Energy Group.       .12.50000%         EOG Resources Inc.       .4.807070%         Read & Stevens, Inc.       .3.125000%         MCM Permian, LLC       .1.171875%         Francis Hill Hudson, Trustee of Lindy's Living Trust       1.171875%         Andes Energy, LLC.       .0.781255%         Zorro Partners, Ltd.       .0.781247%         Javelina Partners       .0.781248%		
Name of ORRI Owners:	Henry Mazorow.       1.500000%         Dennis Susaeta.       0.875000%         Wendy Susaeta.       0.875000%         Howard L. Mathie.       1.000000%         States Royalty Limited Partnership.       0.250000%         Alan Jochimsen.       0.250000%         Monthy D. McLane.       0.250000%         XTO Holdings, LLC.       3.634655%		

# Tract No. 1B

Lease Serial No.:	NMNM 027805		
Lessor:	Bureau of Land Management		
Name of Lessee of Record:	XTO Holdings, LLC		
Description of Land Committed:	Township 22 South, Range 32 East, N.M.P.M. Section 15: NW/SW Lea County, New Mexico		
Number of Acres:	40.00		
Name of Working Interest Owners:	Marathon Oil Permian LLC.38.993752%RKI Exploration & Production, LLC.34.324178%HighPoint Operating Corporation.17.187500%EOG Resources Inc.4.086009%MCM Permian LLC1.171875%Francis Hill Hudson, Trustee of Lindy's Living Trust.1.171875%Andes Energy, LLC.0.781255%Zorro Partners, Ltd.0.781247%Javelina Partners0.781248%Roden Participants, Ltd.0.600884%Roden Associates, Ltd.0.120177%100.00000%100.00000%		
Name of ORRI Owners:	Michael S. Richardson.0.250000%Dennis Susaeta.0.875000%Wendy Susaeta.0.875000%Howard L. Mathie.1.000000%States Royalty Limited Partnership.0.250000%Alan Jochimsen.0.250000%Monthy D. McLane.0.250000%Susan S. Murphy, Trustee of Susan S. Murphy Trust.2.170452%Mark B. Murphy, Trustee of Mark B. Murphy Irr Trust.2.170452%Frank S. Morgan and Robin L. Morgan.1.160067%Hutchings Oil Company.0.374214%Colony Resources, Inc.0.353743%Unknown successor of B&B Oil Ventures, Inc.1.518953%Strata Production Company.1.028756%Peter Balog, Trustee of Balog Family Trust.0.026425%Bane Bigbie and Melanie Bigbie.0.026425%Duane Brown and wife, Pilar Vaile.0.013212%Scott-Winn LLC.0.026425%Winn Investments, Inc.0.101470%Drusilla Cieszinski, Trustee of J.E. Cieszinski Trust.0.025367%Sealy Hutchings Cavin, Inc.0.937500%Westway Petro, Texas JV.0.234375%		

# Tract No. 1C

Lease Serial No.:	NMNM 027805		
Lessor:	Bureau of Land Management		
Name of Lessee of Record:	XTO Holdings, LLC		
Description of Land Committed:	Township 22 South, Range 32 East, N.M.P.M. Section 15: SW/SW Lea County, New Mexico		
Number of Acres:	40.00		
Name of Working Interest Owners:	Marathon Oil Permian LLC73.317930%HighPoint Operating Corporation.17.187500%EOG Resources Inc4.086009%MCM Permian LLC.1.171875%Francis Hill Hudson, Trustee of Lindy's Living Trust1.171875%Andes Energy, LLC0.781255%Zorro Partners, Ltd0.781247%Javelina Partners.0.781248%Roden Participants, Ltd0.600884%Roden Associates, Ltd0.120177%100.00000%		
Name of ORRI Owners:	Michael S. Richardson.0.250000%Dennis Susaeta.0.875000%Wendy Susaeta.0.875000%Howard L. Mathie.1.000000%States Royalty Limited Partnership.0.250000%Alan Jochimsen.0.250000%Monthy D. McLane.0.250000%Susan S. Murphy, Trustee of Susan S. Murphy Trust.0.853830%Frank S. Morgan and Robin L. Morgan.0.456356%Hutchings Oil Company.0.147211%Colony Resources, Inc.0.353743%Strata Production Company.2.860025%Peter Balog, Trustee of Balog Family Trust.0.046599%Bane Bigbie and Melanie Bigbie.0.046599%Duane Brown and wife, Pilar Vaile.0.089469%Wade P. Carrigan and Beth Carrigan.0.081172%James K. Lusk and Martha L. Lusk Trust.0.023299%Scott-Winn LLC0.046599%Winn Investments, Inc.0.178938%Drusilla Cieszinski, Trustee of J.E. Cieszinski Trust.0.093198%Warwick Energy Group.0.937500%Westway Petro, Texas JV.0.234375%		

# Tract No. 2

Lease Serial No.:	NMNM 077058		
Lessor:	Bureau of Land Management		
Name of Lessee of Record:	XTO Holdings, LLC		
Description of Land Committed:	Township 22 South, Range 32 East, N.M.P.M. Section 22: W/2 W/2 Lea County, New Mexico		
Number of Acres:	160.00		
Name of Working Interest Owners:	Marathon Oil Permian LLC100.00000%		
Name of ORRI Owners:	XTO Holdings, LLC10.305255%		

# **RECAPITULATION**

Tract numbers	Number of Acres Committed	Percentage of Interest in Communitized Area
Tract No. 1A	80.00	25.000%
Tract No. 1B	40.00	12.5000%
Tract No. 1C	40.00	12.5000%
Tract No. 2	160.00	50.0000%
Total	320.00	100.0000%

#### STATE OF NEW MEXICO ENERGY, MINERALS AND NATURAL RESOURCES DEPARTMENT OIL CONSERVATION DIVISION

### IN THE MATTER OF THE HEARING CALLED BY THE OIL CONSERVATION DIVISION FOR THE PURPOSE OF CONSIDERING:

CASE NO. 20055 ORDER NO. R-20761 (Nunc Pro Tunc to Order No. R-20695)

### APPLICATION OF MARATHON OIL PERMIAN LLC FOR APPROVAL OF A SPACING UNIT AND COMPULSORY POOLING, LEA COUNTY, NEW MEXICO.

#### **ORDER OF THE DIVISION**

#### **BY THE DIVISION:**

This case came on for hearing at 8:15 a.m. on November 15, 2018, at Santa Fe, New Mexico, before Examiner Michael A. McMillan.

On July 12, 2019, the Division Director issued Order No. R-20695 in this case.

NOW, on this 8th day of August, 2019, the Division Director

#### FINDS THAT:

(1) Exhibit A attached to Order No. R-20695 contains a clerical error, in that the bottom hole location within the legal description of the proposed well was inadvertently stated incorrectly.

#### **IT IS THEREFORE ORDERED THAT:**

(1) Exhibit A's description of the Frizzle Fry Federal Com 223215 TB Well No. 1H issued in Case No. 20055 on July 12, 2019, is hereby amended, *nunc pro tunc*, effective as of the date of this order, with the following correction:

"BHL: 330 feet from the South line" is hereby corrected to read "BHL: 100 feet from the South line"

(2) In all other respects, Order No. R-20695 shall remain in full force and effect as originally written.

(3) Jurisdiction of this case is retained for the entry of such further orders as the Division may deem necessary.

Case No. 20055 Order No. R-20761 *Nunc Pro Tunc* Page 2 of 2

DONE at Santa Fe, New Mexico, on the day and year hereinabove designated



STATE OF NEW MEXICO OIL CONSERVATION DIVISION

ADRIENNE SANDOVAL Director



#### STATE OF NEW MEXICO ENERGY, MINERALS AND NATURAL RESOURCES DEPARTMENT OIL CONSERVATION DIVISION

### IN THE MATTER OF THE HEARING CALLED BY THE OIL CONSERVATION DIVISION TO CONSIDER:

### CASE NO. 20055 ORDER NO. R-20695

## APPLICATION OF MARATHON OIL PERMIAN LLC FOR APPROVAL OF A SPACING UNIT AND COMPULSORY POOLING, LEA COUNTY, NEW MEXICO.

#### **ORDER OF THE DIVISION**

#### **BY THE DIVISION:**

This case came on for hearing at 8:15 a.m. on November 15, 2018, at Santa Fe, New Mexico, before Examiner Michael A. McMillan.

NOW, on this 12<sup>th</sup> day of July 2019, the Division Director, having considered the testimony, the record and the recommendations of the Examiner,

#### FINDS THAT

(1) Due public notice has been given and the Division has jurisdiction of this case and the subject matter.

(2) Applicant seeks approval of a Spacing Unit and to compulsory pool all uncommitted oil and gas interests within a spacing unit, as that unit is described in the attached Exhibit "A".

(3) Applicant seeks to dedicate the Proposed Well(s) detailed in Exhibit "A" to the Unit.

(4) ConocoPhillips Company entered an appearance in the case. No other party appeared or otherwise opposed this application.

(5) Applicant appeared at the hearing through counsel and presented evidence to the effect that:

(a) All completed well locations are expected to be standard or Applicant will apply administratively for approval of location exceptions.

- (b) Notice by certified mail was provided to all uncommitted interest owners in the proposed Unit whose interests were evidenced by a conveyance instrument, either of record or known to Applicant when the Application was filed, and to heirs known to Applicant of deceased persons who appear as owners in such instrument.
- (c) Notice to certain affected parties was posted in a newspaper of general circulation in the county as provided in Rule 19.15.4.12.B NMAC.

#### The Division finds and concludes that

(6) If the location of any of the Well(s) is unorthodox when the well is completed under the spacing rules then in effect and applicable to the well, the operator must obtain a non-standard location approval prior to producing the well.

(7) The request for approval of a Spacing Unit is no longer needed under the new horizontal well rules and should be dismissed.

(8) Two or more separately owned tracts are embraced within the Unit, and/or there are royalty interests and/or undivided interests in oil and gas minerals in one or more tracts included in the Unit that are separately owned.

(9) Applicant is owner of an oil and gas working interest within the Unit. Applicant has the right to drill and proposes to drill the Well(s) to a common source of supply within the Unit at the described depths and location(s). Applicant should be allowed a one year period to complete at least one of the Well(s) after commencing drilling of the Well(s).

(10) There are interest owners in the Unit that have not agreed to pool their interests.

(11) To avoid the drilling of unnecessary wells, protect correlative rights, prevent waste and afford to the owner of each interest in the Unit the opportunity to recover or receive without unnecessary expense a just and fair share of hydrocarbons, this application should be approved by pooling all uncommitted interests, whatever they may be, in the oil and gas in the pooled depth interval within the Unit.

(12) To ensure protection of correlative rights, any pooled working interest owner whose address is known, and who has elected to participate under the terms of this order should be notified before the Division grants any extension of the time provided herein for commencing drilling. Any such owner may file an application, with notice to the operator, requesting that the extension be denied.

(13) Infill wells within the Unit should be subject to Division Rules 19.15.13.9 NMAC through 19.15.13.10 NMAC, and to the terms and conditions of this order.

(14) Any pooled working interest owner who does not pay its share of estimated well costs of any well should have withheld from production from such well its share of reasonable

Case No. 20055 Order No. R-20695 Page 3 of 7

well costs plus an additional reasonable charge [see Exhibit "A"] for the risk involved in drilling the Well(s).

#### **IT IS THEREFORE ORDERED THAT**

(1) All uncommitted interests, whatever they may be, in the oil and gas within the spacing unit (or the portion thereof within the pooled vertical extent) described in Exhibit "A" are <u>hereby pooled</u>. Exhibit "A" hereto is incorporated herein by this reference and made a part of this order for all purposes.

(2) The Unit shall be dedicated to the proposed "Well(s)".

(3) If any of the Well(s) is completed at an unorthodox location under applicable rules in effect at the time such well is completed, the operator shall provide notice and apply administratively for a location exception prior to producing the well.

(4) The operator of the Unit shall commence drilling the Well(s) on or before the end of the month corresponding to the date of this order, in the year following the date of issuance of this order and shall thereafter continue drilling the Well(s) with due diligence to test the pooled formation or pooled vertical depths. The Well(s) shall be drilled approximately to the proposed true vertical and measured depths.

(5) In the event the operator does not commence drilling the Well(s) on or before the date provided in the foregoing paragraph, the compulsory pooling provision of this order shall be of no effect, unless the operator obtains a written time extension from the Division Director pursuant to a written request stating its reasons for such extension and attaching satisfactory evidence.

(6) In the event the operator does not commence completion operations within one year after commencement of drilling operations pursuant to this order, then the compulsory pooling provisions of this order shall be of no effect unless operator obtains a written time extension from the Division Director pursuant to a written request stating its reasons for such extension and attaching satisfactory evidence.

(7) The operator shall provide a copy of any request for extension of time to drill or complete any well filed with the Director pursuant to this order to each pooled working interest owner who has elected to participate in the drilling of any well that is the subject of the request. Such copy shall be sent at the same time the request is sent to the Director.

(8) Upon final plugging and abandonment of the Well(s) and any other well drilled on the Unit pursuant to Division Rule 19.15.13.9 NMAC, the pooled unit created by this order shall terminate unless this order has been amended to authorize further operations.

(9) Infill wells within the Unit shall be subject to Division Rule 19.15.13.9 NMAC and to the terms and conditions of this order.

(10) After pooling, uncommitted working interest owners are referred to as pooled working interest owners. ("Pooled working interest owners" are owners of working interests in the Unit, including unleased mineral interests, who are not parties to an operating agreement governing the Unit.) After the effective date of this order, the operator shall furnish the Division and each known pooled working interest owner in the Unit separate itemized schedules of estimated costs of drilling, completing and equipping each of the Well(s) ("well costs").

(11) Within 30 days from the date the schedule of estimated well costs for any well is furnished, any pooled working interest owner shall have the right to elect to pay its share of estimated well costs to the operator in lieu of paying its share of reasonable well costs out of production as hereinafter provided. Payment shall be rendered within 30 days after expiration of the 30-day election period and any such owner who pays its share of estimated well costs as provided above for any well shall remain liable for operating costs but shall not be liable for risk charges to the extent computed based on costs of such well. Pooled working interest owners who do not elect to pay their share of estimated well costs, or who do not render timely payment to the operator, as provided in this paragraph shall thereafter be referred to as "non-consenting working interest owners."

(12) The operator shall furnish the Division and each known pooled working interest owner (including non-consenting working interest owners) an itemized schedule of actual well costs of each well within 180 days following completion of the proposed well. If no objection to the actual well costs for any well is received by the Division, and the Division has not objected, within 45 days following receipt of the schedule for such well, the actual well costs shall be deemed to be the reasonable well costs. If there is an objection to actual well costs within the 45-day period, the Division will determine reasonable well costs for such well after public notice and hearing.

(13) Within 60 days following determination of reasonable well costs for any well, any pooled working interest owner who has paid its share of estimated costs of such well in advance as provided above shall pay to the operator its share of the amount that reasonable well costs exceed estimated well costs and shall receive from the operator the amount, if any, that the estimated well costs it has paid for such well exceed its share of reasonable well costs.

(14) The operator is hereby authorized to withhold the following costs and charges from each non-consenting working interest owner's share of production from each well:

(a) the proportionate share of reasonable well costs attributable to the non-consenting working interest owner; and

(b) as a charge for the risk involved in drilling the well, the percent (shown in Exhibit "A") of the above costs.

(15) During the cost recovery period, the operator shall furnish to the Division and to each known non-consenting pooled working interest owner, annually, and within 90 days after payout occurs, a schedule of all revenues attributable to each proposed well, and all charges for

Case No. 20055 Order No. R-20695 Page 5 of 7

supervision and operating costs charged against such revenues. Operating costs shall include all reasonable costs incurred for the maintenance and operation of the well, except for "well costs" reported pursuant to prior ordering paragraphs, that are properly chargeable to the joint account pursuant to COPAS procedures. If no objection to the operating costs is received by the Division, and the Division has not objected, within 45 days following receipt of any schedule, the costs shall be deemed to be the reasonable operating costs. If there is an objection to the accuracy or reasonableness of operating costs reported within the 45-day period, the Division will determine reasonable operating costs after public notice and hearing.

(16) The operator shall distribute the costs and charges withheld from production, proportionately, to the parties who advanced the well costs for such well.

(17) Reasonable charges for supervision (combined fixed rates) are hereby fixed at the rates shown in Exhibit "A" per month, per well, while drilling and while producing, provided that these rates shall be adjusted annually pursuant to the COPAS form titled "Accounting Procedure-Joint Operations." The operator is authorized to withhold from production from each well the proportionate share of both the supervision charges and the actual expenditures required for operating of such well, not more than what are reasonable, attributable to pooled working interest owners.

(18) Except as provided in the foregoing paragraphs, all proceeds from production from the Well(s) that are not disbursed for any reason shall be held for the account of the person or persons entitled thereto pursuant to the Oil and Gas Proceeds Payment Act (NMSA 1978 Sections 70-10-1 through 70-10-6, as amended). If not sooner disbursed, such proceeds shall be turned over to the appropriate authority as and when required by the Uniform Unclaimed Property Act (NMSA 1978 Sections 7-8A-1 through 7-8A-31, as amended).

(19) Any unleased mineral interest shall be considered a seven-eighths (7/8) working interest and a one-eighth (1/8) royalty interest for allocating costs and charges under this order. Any costs that are to be paid out of production shall be withheld only from the working interests' share of production, and no costs or charges shall be withheld from production attributable to royalty interests.

(20) Should all the parties to this compulsory pooling order reach voluntary agreement after entry of this order, this order shall thereafter be of no further effect.

(21) The operator of the wells and Unit shall notify the Division in writing of the subsequent voluntary agreement of any party subject to the compulsory pooling provisions of this order.

Case No. 20055 Order No. R-20695 Page 6 of 7

(22) Jurisdiction of this case is retained for the entry of such further orders as the Division may deem necessary.

DONE at Santa Fe, New Mexico, on the day and year hereinabove designated.



STATE OF NEW MEXICO OIL CONSERVATION DIVISION

ADRIENNE SANDOVAL Director

#### Exhibit "A"

# Applicant: Marathon Oil Permian LLC Operator: Marathon Oil Permian LLC (OGRID 372098)

Combined Cases: 20055, 20056, 20057. Separate orders being issued for each case.

Spacing Unit:Horizontal OilBuilding Blocks:quarter-quarter section equivalentsUnit Size:320 acres (more or less)Orientation of Unit:North/South

<u>Unit Description:</u> W/2 W/2 of Sections 15 and 22, Township 22 South, Range 32 East, NMPM, Lea County, New Mexico

Pooling this Vertical Extent: <u>Bone Spring Formation</u> Depth Severance? (Yes/No): <u>No</u>

Pool:	Red Tank; Bone Spring (Pool code 51683)
Pool Spacing Unit Size:	quarter-quarter sections
Governing Well Setbacks:	Horizontal Oil Well Rules
Pool Rules:	Latest Horizontal Rules Apply.

Proximity Tracts:None IncludedProximity Defining Well:None

Monthly charge for supervision: While drilling: \$8000 While producing: \$800 As the charge for risk, 200 percent of reasonable well costs.

#### **Proposed Well:**

#### Frizzle Fry Federal Com 223215 TB Well No. 1H, API No. 30-025-45887

SHL: 273 feet from the North line and 762 feet from the West line, (Unit D) of Section 15, Township 22 South, Range 32 East, NMPM. BHL: 330 feet from the South line and 330 feet from the West line, (Unit M) of Section 22, Township 22 South, Range 32 East, NMPM.

Completion Target: 3rd Bone Spring Sand at approx 11962 feet TVD and 22152 feet MD. Well Orientation: North to South Completion Location expected to be: standard

## Federal Communitization Agreement

## Contract No. NMNM141287

THIS AGREEMENT, entered into as of the 23<sup>rd</sup> of October 2019, by and between the parties subscribing, ratifying, or consenting hereto, such parties being hereinafter referred to as "parties hereto."

#### WITNESSETH:

WHEREAS, the Act of February 25, 1920 (41 Stat. 437), as amended and supplemented, authorizes communitization or drilling agreements communitizing or pooling a Federal oil and gas lease, or any portion thereof, with other lands, whether or not owned by the United States, when separate tracts under such Federal lease cannot be independently developed and operated in conformity with an established well-spacing program for the field or area and such communitization or pooling is determined to be in the public interest; and

WHEREAS, the parties hereto own working, royalty or other leasehold interests, or operating rights under the oil and gas leases and lands subject to this agreement which cannot be independently developed and operated in conformity with the well-spacing program established for the field or area in which said lands are located; and

WHEREAS, the parties hereto desire to communitize and pool their respective mineral interests in lands subject to this agreement for the purpose of developing and producing communitized substances in accordance with the terms and conditions of this agreement:

NOW, THEREFORE, in consideration of the premises and the mutual advantages to the parties hereto, it is mutually covenanted and agreed by and between the parties hereto as follows:

1. The lands covered by this agreement (hereinafter referred to as "communitized area") are described as follows:

Township 22 South, Range 32 East, N.M.P.M., Lea County, New Mexico: Section 15: W/2 W/2 Section 22: W/2 W/2

Containing 320.00 acres, more or less, and this agreement shall include only the Bone Spring Formation underlying said lands and the natural gas and associated liquid hydrocarbons or oil hereinafter referred to as "communitized substances," producible from such formation.

- 2. Attached hereto and made a part of this agreement for all purposes is Exhibit "A", a plat designating the communitized area and, Exhibit "B", designating the operator of the communitized area and showing the acreage, percentage and ownership of oil and gas interests in all lands within the communitized area, and the authorization, if any, for communitizing or pooling any patented or fee lands within the communitized area.
- 3. The Operator of the communitized area shall be Marathon Oil Permian LLC, 5555 San Felipe St., Houston, TX, 77056. All matters of operation shall be governed by the operator under and pursuant to the terms and provisions of this agreement. A successor operator may be designated by the owners of the working interest in the

communitized area and four (4) executed copies of a designation of successor operator shall be filed with the Authorized Officer.

- 4. Operator shall furnish the Secretary of the Interior, or his authorized representative, with a log and history of any well drilled on the communitized area, monthly reports of operations, statements of oil and gas sales and royalties, and such other reports as are deemed necessary to compute monthly the royalty due the United States, as specified in the applicable oil and gas regulations.
- 5. The communitized area shall be developed and operated as an entirety, with the understanding and agreement between the parties hereto that all communitized substances produced therefrom shall be allocated among the leaseholds comprising said area in the proportion that the acreage interest of leasehold bears to the entire acreage interest committed to this agreement.

All proceeds, 8/8ths, attributed to unleased Federal or Indian lands included within the CA area are to be paid into the appropriate Unleased Lands Account or Indian Trust Account by the designated operator until the land is leased or ownership is established.

- 6. The royalties payable on communitized substances allocated to the individual leases comprising the communitized area and the rentals provided for in said leases shall be determined and paid on the basis prescribed in each of the individual leases. Payments of rentals under the terms of leases subject to this agreement shall not be affected by this agreement except as provided for under the terms and provisions of said leases or as may herein be otherwise provided. Except as herein modified and changed, the oil and gas leases subject to this agreement shall remain in full force and effect as originally made and issued. It is agreed that for any Federal lease bearing a sliding-or-step-scale rate of royalty, such rate shall be determined separately as to production from each communitization agreement to which such lease may be committed, and separately as to any noncommunitized lease production, provided, however, as to leases where the rate of royalty for gas is based on total lease production per day such rate shall be determined by the sum of all communitized production allocated to such a lease plus any noncommunitized lease production.
- 7. There shall be no obligation on the lessees to offset any well or wells completed in the same formation as covered by this agreement on separate component tracts into which the communitized area is now or may hereafter be divided, nor shall any lessee be required to measure separately communitized substances by reason of the diverse ownership thereof, but the lessees hereto shall not be released from their obligation to protect said communitized area from drainage of communitized substances by a well or wells which may be drilled offsetting said area.
- 8. The commencement, completion, continued operation, or production of a well or wells for communitized substances on the communitized area shall be construed and considered as the commencement, completion, continued operation, or production on each and all of the lands within and comprising said communitized area, and operations or production pursuant to this agreement shall be deemed to be operations or production as to each lease committed hereto.
- 9. Production of communitized substances and disposal thereof shall be in conformity with allocation, allotments, and quotas made or fixed by any duly authorized person

or regulatory body under applicable Federal or State statutes. This agreement shall be subject to all applicable Federal and State laws or executive orders, rules, and regulations, and no party hereto shall suffer a forfeiture or be liable in damages for failure to comply with any of the provisions of this agreement if such compliance is prevented by, or if such failure results from, compliance with any such laws, orders, rules or regulations.

- 10. The date of this agreement is October 23, 2019 and it shall become effective as of this date or from the onset of production of communitized substances, whichever is earlier upon execution by the necessary parties, notwithstanding the date of execution, and upon approval by the Secretary of the Interior or by his duly authorized representative, and shall remain in force and effect for a period of 2 years and for as long as communitized substances are, or can be, produced from the communitized area in paying quantities: Provided, that prior to production in paying quantities from the communitized area and upon fulfillment of all requirements of the Secretary of the Interior, or his duly authorized representative, with respect to any dry hole or abandoned well, this agreement may be terminated at any time by mutual agreement of the parties hereto. This agreement shall not terminate upon cessation of production if, within 60 days thereafter, reworking or drilling operations on the communitized area are commenced and are thereafter conducted with reasonable diligence during the period of nonproduction. The 2year term of this agreement will not in itself serve to extend the term of any Federal lease which would otherwise expire during said period.
- 11. The covenants herein shall be construed to be covenants running with the land with respect to the communitized interests of the parties hereto and their successors in interest until this agreement terminates, and any grant, transfer, or conveyance of any such land or interest subject hereto, whether voluntary or not, shall be and hereby is conditioned upon the assumption of all obligations hereunder by the grantee, transferee, or other successor in interest, and as to Federal lands shall be subject to approval by the Secretary of the Interior, or his duly authorized representative.
- 12. It is agreed between the parties hereto that the Secretary of the Interior, or his duly authorized representative, shall have the right of supervision over all Fee and State mineral operations within the communitized area to the extent necessary to monitor production and measurement, and assure that no avoidable loss of hydrocarbons occur in which the United States has an interest pursuant to applicable oil and gas regulations of the Department of the Interior relating to such production and measurement.
- 13. This agreement shall be binding upon the parties hereto and shall extend to and be binding upon their respective heirs, executors, administrators, successors and assigns.
- 14. This agreement may be executed in any number of counterparts, no one of which needs to be executed by all parties, or may be ratified or consented to by separate instrument, in writing, specifically referring hereto and shall be binding upon all parties who have executed such a counterpart, ratification or consent hereto with the same force and effect as if all parties had signed the same document.

15. <u>Nondiscrimination:</u> In connection with the performance of work under this agreement, the Operator agrees to comply with all of the provisions of Section 202 (1) to (7) inclusive, of Executive Order 11246 (30 F.R. 12319), as amended which are hereby incorporated by reference in this agreement.

IN WITNESS WHEREOF, the parties hereto have executed this agreement as of the day and year first written and have set opposite their respective names the date of execution.

#### **OPERATOR/WORKING INTEREST OWNER**

I, the undersigned, hereby certify, on behalf of Marathon Oil Permian LLC, Operator of this Communitization Agreement, that all working interest owners (i.e., lessees of record and operating rights owners) shown on Exhibit B attached to this Agreement are, to the best of my knowledge, the working interest owners of the leases subject to this Agreement, and that the written consents of all of the named owners have been obtained and will be made available to the BLM immediately upon request.

10/23/19 Date

By: <u>Matthew D. Brown, Attorney-in-fact</u>

## ACKNOWLEDGEMENT

STATE OF <u>TEXAS</u>) ) ss. COUNTY OF <u>HARRIS</u>)

On this day of <u>October</u>, 2019, before me, a Notary Public for the State of Texas, personally appeared Matthew D. Brown, known to me to be the Attorney-in-fact for Marathon Oil Permian LLC, the company that executed the foregoing instrument and acknowledged to me such company executed the same.

(SEAL)

1/23/2023 My Commission Expires

Votary Public

**JESSICA GORMAN** Notary Public, State of Texas Commission Expires 01-23-2023 Notary ID 13008780-4

## **LESSEE OF RECORD**

BJ Name: <u>Edwin S. Ryan</u>, Jr. Title: <u>Agent and Attorney-in-Fact</u>

## ACKNOWLEDGEMENT

STATE OF TEXAS '\_\_\_) ss. COUNTY OF

On this day of d

(SEAL)

**DEDRALNUNEZ** AY PI Notary Public, State of Texas Comm. Expires 01-28-2024 Notary ID 12659101-9

My Commission Expires

Date

By: \_\_\_\_\_

Name: \_\_\_\_\_\_

Title:

## ACKNOWLEDGEMENT

STATE OF <u>TEXAS</u> \_) ) ss.

On this \_\_\_\_\_ day of \_\_\_\_\_\_, 2019, before me, a Notary Public for the State of Texas, personally appeared \_\_\_\_\_\_, known to me to be \_\_\_\_\_\_ for EOG Resources, Inc., the corporation that executed the foregoing instrument and acknowledged to me such corporation executed the same.

(SEAL)

My Commission Expires

Date

By: \_\_\_\_\_

Name: \_\_\_\_\_

Title:

## ACKNOWLEDGEMENT

STATE OF <u>TEXAS</u>) ) ss. COUNTY OF \_\_\_\_\_)

On this \_\_\_\_\_ day of \_\_\_\_\_\_, 2019, before me, a Notary Public for the State of Texas, personally appeared \_\_\_\_\_\_, known to me to be \_\_\_\_\_\_ for **Andes Energy, LLC**, the corporation that executed the foregoing instrument and acknowledged to me such corporation executed the same.

(SEAL)

My Commission Expires

112119 Date

	Aul.
Ву:	Ballun
Name: _	Benjamin K. Kinney

V.P., Tiltex Co., L.L.C. Title: Managing Pariner


### ACKNOWLEDGEMENT

STATE OF \_\_\_\_\_\_ ) COUNTY OF HAVIS ) ss.

On this <u>1</u> day of <u>November</u>, 2019, before me, a Notary Public for the State of Texas, personally appeared <u>Ben Kinney</u>, known to me to be <u>UP</u>. for Roden Associates, Ltd., the corporation that executed the foregoing instrument and acknowledged to me such corporation executed the same.

(SEAL) CINDY RUSSELL Notary ID #7766651 My Commission Expires May 30, 2021 50.0 My Commission Expl

indy Jussell




9

11/21/19	By: Fallhim
Date	Name: Benjamin K. Kinney, V.P., Tiltex Co., L.L.C.
	Title: Managing Partner
ACKNOV	VLEDGEMENT
STATE OF <u>TEXAS</u> )	
COUNTY OF HAVIIG) SS.	
On this 11 day of Notember, 2019 personally appeared Ben Kinger	n that executed the foregoing instrument and
(SEAL) 5-30-21	7766651

5-30-21 My Commission Expires

Notary Bublic





WARWICK-ARTEMIS, LLC

By:

Name: Michael Brown

Title: General Counsel

#### ACKNOWLEDGEMENT

**OKLAHOMA** STATE OF TEXAS )

) ss. COUNTY OF OKLAHOMA

Warwick-Artemis, LLC

Oklahoma

On this On this \_\_\_\_\_\_ day of \_\_\_\_\_\_, 2019, before me, a Notary Public for the State of <del>Texas,</del> personally appeared <u>Michael Brown</u>, known to me to be <u>General Counsel</u> for Warwick Energy Group, the corporation that executed the foregoing instrument and acknowledged to me such corporation executed the same.

(SEAL)

My Commission Expires

Notary Public



Date

10-29-19

Date

By:	Bettor /	Une
Name:	Betty R. Young	Ne
Title:	Executive VP	

### ACKNOWLEDGEMENT

STATE OF <u>New Mexico</u>) ) ss. COUNTY OF <u>Chaves</u>)

New Mexico

On this <u>29th</u> day of <u>October</u>, 2019, before me, a Notary Public for the State of **FEXES**, personally appeared <u>Betty R. Young</u>, known to me to be <u>Executive VP</u> for **Read & Stevens**, **Inc.**, the corporation that executed the foregoing instrument and acknowledged to me such corporation executed the same.

(SEAL OFFICIAL SEAL LYDIA L DOMINGUEZ NOTARY PUBLIC STATE OF NEW MEXICO **My Commission Expires** 

My Commission Expires

S. Dominguez Notary Public

10.29-19

Date

By:	Walter Do
Name:	W. A. Hudson, II
Title: _	MEP

## ACKNOWLEDGEMENT

STATE OF <u>TEXAS</u> \_) COUNTY OF Tarrant) ss.

On this 29<sup>th</sup> day of October, 2019, before me, a Notary Public for the State of Texas, personally appeared <u>W. N. Hudson, II</u>, known to me to be <u>Managing Pertur</u>, for Zorro Partners, Ltd., the corporation that executed the foregoing instrument and acknowledged to me such corporation executed the same.

STACI GILBERG Notary Public, State of Texas Comm. Expires 08-15-2021 Notary ID 12952581-5

8-15-21 My Commission Expires

Notary Public

10/31/19. Date

By: E	AODA-
	E. Rondall Herten To
Title:	MP

## ACKNOWLEDGEMENT

STATE OF <u>TEXAS</u>)

COUNTY OF Tarrant ) ss.

On this <u>31</u> day of <u>October</u>, 2019, before me, a Notary Public for the State of Texas, personally appeared <u>E Randell Hadson</u> <u>(1)</u> known to me to be <u>Man agong Parf-ner</u> for **Javelina Partners**, **(b)**, the corporation that executed the foregoing instrument and acknowledged to me such corporation executed the same.

(SEAL) SUMILIE PULL STACI GILBERG Notary Public, State of Texas Comm. Expires 08-15-2021 Notary ID 12952581-5 8-15-21

My Commission Expires

Notary Public

11.12.19 Date

By:

Name: Miles mightyren Title: Manager

## **ACKNOWLEDGEMENT**

STATE OF \_\_\_\_\_\_TEXAS ) ) ss.

COUNTY OF Midland

On this 12<sup>th</sup> day of <u>November</u>, 2019, before me, a Notary Public for the State of Texas, personally appeared <u>mills methods</u>, known to me to be <u>Manager</u> for **MCM Permian**, LLC, the corporation that executed the foregoing instrument and acknowledged to me such corporation executed the same.

(SEAL)

HANNAH SHERLOCK Notary Public, State of Texas Comm. Expires 01-10-2022 Notary ID 131403499

My Commission Expires

1022

Date

By: \_\_\_\_\_

Name: \_\_\_\_\_

Title:	
--------	--

## ACKNOWLEDGEMENT

STATE OF <u>TEXAS</u>) ) ss.

COUNTY OF \_\_\_\_\_)

On this \_\_\_\_\_ day of \_\_\_\_\_\_, 2019, before me, a Notary Public for the State of Texas, personally appeared \_\_\_\_\_\_, known to me to be \_\_\_\_\_\_ for **HighPoint Operating Corporation**, the corporation that executed the foregoing instrument and acknowledged to me such corporation executed the same.

(SEAL)

My Commission Expires

Date

By:

Francis Hill Hudson Trustee of Lindy's Living Trust

## ACKNOWLEDGEMENT

STATE OF <u>TEXAS</u>) ) ss. COUNTY OF \_\_\_\_\_)

On this \_\_\_\_\_ day of \_\_\_\_\_\_, 2019, before me, a Notary Public for the State of Texas, personally appeared Francis Hill Hudson, known to me to be Trustee of Lindy's Living Trust **u/t/a July 8, 1994,** the corporation that executed the foregoing instrument and acknowledged to me such corporation executed the same.

(SEAL)

My Commission Expires

Date

By: \_\_\_\_\_

Name: \_\_\_\_\_

Title:	
--------	--

## ACKNOWLEDGEMENT

STATE OF <u>TEXAS</u>) ) ss.

COUNTY OF \_\_\_\_\_)

On this \_\_\_\_\_ day of \_\_\_\_\_\_, 2019, before me, a Notary Public for the State of Texas, personally appeared \_\_\_\_\_\_\_, known to me to be \_\_\_\_\_\_ for WPX Energy Permian, LLC on behalf of RKI Exploration & Production LLC, the corporation that executed the foregoing instrument and acknowledged to me such corporation executed the same.

(SEAL)

My Commission Expires

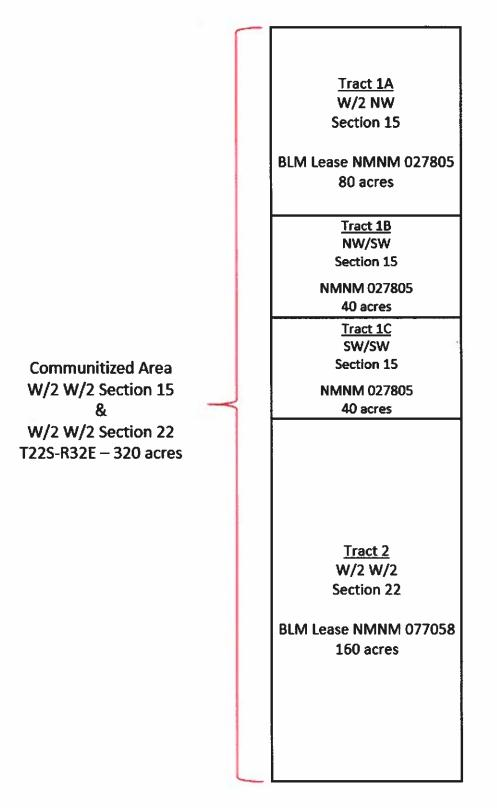
#### EXHIBIT "A"

Attached to the Communitization Agreement dated October 23, 2019.

Plat of communitized area covering 320 acres in Township 22 South, Range 32 East, N.M.P.M., Lea County, New Mexico Section 15: W/2 W/2 Section 22: W/2 W/2

#### WELL NAME/ NO.

- Frizzle Fry 15 TB Fed Com 1H



### EXHIBIT "B"

Attached to the Communitization Agreement dated October 23, 2019 embracing the W/2 W/2 of Section 15 and the W/2 W/2 of Section 22, Township 22 South, Range 32 East, N.M.P.M., Lea County, New Mexico.

#### **OPERATOR OF COMMUNITIZED AREA:**

## **Marathon Oil Permian LLC**

## DESCRIPTION OF LEASES COMMITTED

## Tract No. 1A

Lease Serial No.:	NMNM 027805
Lessor:	Bureau of Land Management
Name of Lessee of Record:	XTO Holdings, LLC
Description of Land Committed:	Township 22 South, Range 32 East, N.M.P.M. Section 15: W/2 NW Lea County, New Mexico
Number of Acres:	80.00
Name of Working Interest Owners:	Marathon Oil Permian LLC.       .57.69293%         HighPoint Operating Corporation.       .17.18750%         Warwick Energy Group.       .12.50000%         EOG Resources Inc.       .4.807070%         Read & Stevens, Inc.       .3.125000%         MCM Permian, LLC       .1.171875%         Francis Hill Hudson, Trustee of Lindy's Living Trust       1.171875%         Andes Energy, LLC       .0.781255%         Zorro Partners, Ltd.       .0.781247%         Javelina Partners
Name of ORRI Owners:	Henry Mazorow.       1.500000%         Dennis Susaeta.       0.875000%         Wendy Susaeta.       0.875000%         Howard L. Mathie.       1.000000%         States Royalty Limited Partnership.       0.250000%         Alan Jochimsen.       0.250000%         Monthy D. McLane.       0.250000%         XTO Holdings, LLC.       3.634655%

## Tract No. 1B

Lease Serial No.:	NMNM 027805
Lessor:	Bureau of Land Management
Name of Lessee of Record:	XTO Holdings, LLC
Description of Land Committed:	Township 22 South, Range 32 East, N.M.P.M. Section 15: NW/SW Lea County, New Mexico
Number of Acres:	40.00
Name of Working Interest Owners:	Marathon Oil Permian LLC38.993752%RKI Exploration & Production, LLC34.324178%HighPoint Operating Corporation17.187500%EOG Resources Inc4.086009%MCM Permian LLC.1.171875%Francis Hill Hudson, Trustee of Lindy's Living Trust1.171875%Andes Energy, LLC0.781255%Zorro Partners, Ltd0.781247%Javelina Partners.0.781248%Roden Participants, Ltd0.600884%Roden Associates, Ltd0.120177%100.00000%
Name of ORRI Owners:	Michael S. Richardson.0.250000%Dennis Susaeta.0.875000%Wendy Susaeta.0.875000%Howard L. Mathie.1.000000%States Royalty Limited Partnership.0.250000%Alan Jochimsen.0.250000%Monthy D. McLane.0.250000%Susan S. Murphy, Trustee of Susan S. Murphy Trust.2.170452%Mark B. Murphy, Trustee of Mark B. Murphy Irr Trust.2.170452%Frank S. Morgan and Robin L. Morgan.1.160067%Hutchings Oil Company.0.374214%Colony Resources, Inc.0.353743%Unknown successor of B&B Oil Ventures, Inc.1.518953%Strata Production Company.1.028756%Peter Balog, Trustee of Balog Family Trust.0.026425%Bane Bigbie and Melanie Bigbie.0.026425%Duane Brown and wife, Pilar Vaile.0.050735%Wade P. Carrigan and Beth Carrigan.0.046030%
	James K. Lusk and Martha L. Lusk Trust0.013212% Scott-Winn LLC0.026425% Winn Investments, Inc0.101470% Drusilla Cieszinski, Trustee of J.E. Cieszinski Trust0.025367% Sealy Hutchings Cavin, Inc0.052850% Warwick Energy Group0.937500% Westway Petro, Texas JV0.234375%

## Tract No. 1C

Lease Serial No.:	NMNM 027805
Lessor:	Bureau of Land Management
Name of Lessee of Record:	XTO Holdings, LLC
Description of Land Committed:	Township 22 South, Range 32 East, N.M.P.M. Section 15: SW/SW Lea County, New Mexico
Number of Acres:	40.00
Name of Working Interest Owners:	Marathon Oil Permian LLC
Name of ORRI Owners:	Michael S. Richardson.0.250000%Dennis Susaeta.0.875000%Wendy Susaeta.0.875000%Howard L. Mathie.1.000000%States Royalty Limited Partnership.0.250000%Alan Jochimsen.0.250000%Monthy D. McLane.0.250000%Susan S. Murphy, Trustee of Susan S. Murphy Trust.0.853830%Frank S. Morgan and Robin L. Morgan.0.456356%Hutchings Oil Company.0.147211%Colony Resources, Inc.0.353743%Strata Production Company.2.860025%Peter Balog, Trustee of Balog Family Trust.0.046599%Bane Bigbie and Melanie Bigbie.0.046599%Duane Brown and wife, Pilar Vaile.0.089469%Wade P. Carrigan and Beth Carrigan.0.081172%James K. Lusk and Martha L. Lusk Trust.0.023299%Scott-Winn LLC0.046599%Winn Investments, Inc.0.178938%Drusilla Cieszinski, Trustee of J.E. Cieszinski Trust.0.04734%Sealy Hutchings Cavin, Inc.0.937500%Westway Petro, Texas JV.0.234375%

## Tract No. 2

Lease Serial No.:	NMNM 077058
Lessor:	Bureau of Land Management
Name of Lessee of Record:	XTO Holdings, LLC
Description of Land Committed:	Township 22 South, Range 32 East, N.M.P.M. Section 22: W/2 W/2 Lea County, New Mexico
Number of Acres:	160.00
Name of Working Interest Owners:	Marathon Oil Permian LLC100.00000%
Name of ORRI Owners:	XTO Holdings, LLC10.305255%

## **RECAPITULATION**

Tract numbers	Number of Acres Committed	Percentage of Interest in Communitized Area
Tract No. 1A	80.00	25.0000%
Tract No. 1B	40.00	12.5000%
Tract No. 1C	40.00	12.5000%
Tract No. 2	160.00	50.0000%
Total	320.00	100.0000%

#### STATE OF NEW MEXICO ENERGY, MINERALS AND NATURAL RESOURCES DEPARTMENT OIL CONSERVATION DIVISION

#### IN THE MATTER OF THE HEARING CALLED BY THE OIL CONSERVATION DIVISION FOR THE PURPOSE OF CONSIDERING:

#### CASE NO. 20055 ORDER NO. R-20761 (Nunc Pro Tunc to Order No. R-20695)

#### APPLICATION OF MARATHON OIL PERMIAN LLC FOR APPROVAL OF A SPACING UNIT AND COMPULSORY POOLING, LEA COUNTY, NEW MEXICO.

#### **ORDER OF THE DIVISION**

#### **BY THE DIVISION:**

This case came on for hearing at 8:15 a.m. on November 15, 2018, at Santa Fe, New Mexico, before Examiner Michael A. McMillan.

On July 12, 2019, the Division Director issued Order No. R-20695 in this case.

NOW, on this 8<sup>th</sup> day of August, 2019, the Division Director

#### FINDS THAT:

(1) Exhibit A attached to Order No. R-20695 contains a clerical error, in that the bottom hole location within the legal description of the proposed well was inadvertently stated incorrectly.

#### **IT IS THEREFORE ORDERED THAT:**

(1) Exhibit A's description of the Frizzle Fry Federal Com 223215 TB Well No. 1H issued in Case No. 20055 on July 12, 2019, is hereby amended, *nunc pro tunc*, effective as of the date of this order, with the following correction:

"BHL: 330 feet from the South line" is hereby corrected to read "BHL: 100 feet from the South line"

(2) In all other respects, Order No. R-20695 shall remain in full force and effect as originally written.

(3) Jurisdiction of this case is retained for the entry of such further orders as the Division may deem necessary.

1.5

÷

Case No. 20055 Order No. R-20761 *Nunc Pro Tunc* Page 2 of 2

DONE at Santa Fe, New Mexico, on the day and year hereinabove designated



STATE OF NEW MEXICO OIL CONSERVATION DIVISION

ADRIENNE SANDOVAL Director

204 B

#### STATE OF NEW MEXICO ENERGY, MINERALS AND NATURAL RESOURCES DEPARTMENT OIL CONSERVATION DIVISION

#### IN THE MATTER OF THE HEARING CALLED BY THE OIL CONSERVATION DIVISION TO CONSIDER:

#### CASE NO. 20055 ORDER NO. R-20695

#### APPLICATION OF MARATHON OIL PERMIAN LLC FOR APPROVAL OF A SPACING UNIT AND COMPULSORY POOLING, LEA COUNTY, NEW MEXICO.

#### **ORDER OF THE DIVISION**

#### **BY THE DIVISION:**

This case came on for hearing at 8:15 a.m. on November 15, 2018, at Santa Fe, New Mexico, before Examiner Michael A. McMillan.

NOW, on this 12<sup>th</sup> day of July 2019, the Division Director, having considered the testimony, the record and the recommendations of the Examiner,

#### FINDS THAT

(1) Due public notice has been given and the Division has jurisdiction of this case and the subject matter.

(2) Applicant seeks approval of a Spacing Unit and to compulsory pool all uncommitted oil and gas interests within a spacing unit, as that unit is described in the attached Exhibit "A".

(3) Applicant seeks to dedicate the Proposed Well(s) detailed in Exhibit "A" to the Unit.

(4) ConocoPhillips Company entered an appearance in the case. No other party appeared or otherwise opposed this application.

(5) Applicant appeared at the hearing through counsel and presented evidence to the effect that:

(a) All completed well locations are expected to be standard or Applicant will apply administratively for approval of location exceptions.

- (b) Notice by certified mail was provided to all uncommitted interest owners in the proposed Unit whose interests were evidenced by a conveyance instrument, either of record or known to Applicant when the Application was filed, and to heirs known to Applicant of deceased persons who appear as owners in such instrument.
- (c) Notice to certain affected parties was posted in a newspaper of general circulation in the county as provided in Rule 19.15.4.12.B NMAC.

#### The Division finds and concludes that

(6) If the location of any of the Well(s) is unorthodox when the well is completed under the spacing rules then in effect and applicable to the well, the operator must obtain a non-standard location approval prior to producing the well.

(7) The request for approval of a Spacing Unit is no longer needed under the new horizontal well rules and should be dismissed.

(8) Two or more separately owned tracts are embraced within the Unit, and/or there are royalty interests and/or undivided interests in oil and gas minerals in one or more tracts included in the Unit that are separately owned.

(9) Applicant is owner of an oil and gas working interest within the Unit. Applicant has the right to drill and proposes to drill the Well(s) to a common source of supply within the Unit at the described depths and location(s). Applicant should be allowed a one year period to complete at least one of the Well(s) after commencing drilling of the Well(s).

(10) There are interest owners in the Unit that have not agreed to pool their interests.

(11) To avoid the drilling of unnecessary wells, protect correlative rights, prevent waste and afford to the owner of each interest in the Unit the opportunity to recover or receive without unnecessary expense a just and fair share of hydrocarbons, this application should be approved by pooling all uncommitted interests, whatever they may be, in the oil and gas in the pooled depth interval within the Unit.

(12) To ensure protection of correlative rights, any pooled working interest owner whose address is known, and who has elected to participate under the terms of this order should be notified before the Division grants any extension of the time provided herein for commencing drilling. Any such owner may file an application, with notice to the operator, requesting that the extension be denied.

(13) Infill wells within the Unit should be subject to Division Rules 19.15.13.9 NMAC through 19.15.13.10 NMAC, and to the terms and conditions of this order.

(14) Any pooled working interest owner who does not pay its share of estimated well costs of any well should have withheld from production from such well its share of reasonable

Case No. 20055 Order No. R-20695 Page 3 of 7

well costs plus an additional reasonable charge [see Exhibit "A"] for the risk involved in drilling the Well(s).

#### **IT IS THEREFORE ORDERED THAT**

(1) All uncommitted interests, whatever they may be, in the oil and gas within the spacing unit (or the portion thereof within the pooled vertical extent) described in Exhibit "A" are <u>hereby pooled</u>. Exhibit "A" hereto is incorporated herein by this reference and made a part of this order for all purposes.

(2) The Unit shall be dedicated to the proposed "Well(s)".

(3) If any of the Well(s) is completed at an unorthodox location under applicable rules in effect at the time such well is completed, the operator shall provide notice and apply administratively for a location exception prior to producing the well.

(4) The operator of the Unit shall commence drilling the Well(s) on or before the end of the month corresponding to the date of this order, in the year following the date of issuance of this order and shall thereafter continue drilling the Well(s) with due diligence to test the pooled formation or pooled vertical depths. The Well(s) shall be drilled approximately to the proposed true vertical and measured depths.

(5) In the event the operator does not commence drilling the Well(s) on or before the date provided in the foregoing paragraph, the compulsory pooling provision of this order shall be of no effect, unless the operator obtains a written time extension from the Division Director pursuant to a written request stating its reasons for such extension and attaching satisfactory evidence.

(6) In the event the operator does not commence completion operations within one year after commencement of drilling operations pursuant to this order, then the compulsory pooling provisions of this order shall be of no effect unless operator obtains a written time extension from the Division Director pursuant to a written request stating its reasons for such extension and attaching satisfactory evidence.

(7) The operator shall provide a copy of any request for extension of time to drill or complete any well filed with the Director pursuant to this order to each pooled working interest owner who has elected to participate in the drilling of any well that is the subject of the request. Such copy shall be sent at the same time the request is sent to the Director.

(8) Upon final plugging and abandonment of the Well(s) and any other well drilled on the Unit pursuant to Division Rule 19.15.13.9 NMAC, the pooled unit created by this order shall terminate unless this order has been amended to authorize further operations.

(9) Infill wells within the Unit shall be subject to Division Rule 19.15.13.9 NMAC and to the terms and conditions of this order.

(10) After pooling, uncommitted working interest owners are referred to as pooled working interest owners. ("Pooled working interest owners" are owners of working interests in the Unit, including unleased mineral interests, who are not parties to an operating agreement governing the Unit.) After the effective date of this order, the operator shall furnish the Division and each known pooled working interest owner in the Unit separate itemized schedules of estimated costs of drilling, completing and equipping each of the Well(s) ("well costs").

(11) Within 30 days from the date the schedule of estimated well costs for any well is furnished, any pooled working interest owner shall have the right to elect to pay its share of estimated well costs to the operator in lieu of paying its share of reasonable well costs out of production as hereinafter provided. Payment shall be rendered within 30 days after expiration of the 30-day election period and any such owner who pays its share of estimated well costs as provided above for any well shall remain liable for operating costs but shall not be liable for risk charges to the extent computed based on costs of such well. Pooled working interest owners who do not elect to pay their share of estimated well costs, or who do not render timely payment to the operator, as provided in this paragraph shall thereafter be referred to as "non-consenting working interest owners."

(12) The operator shall furnish the Division and each known pooled working interest owner (including non-consenting working interest owners) an itemized schedule of actual well costs of each well within 180 days following completion of the proposed well. If no objection to the actual well costs for any well is received by the Division, and the Division has not objected, within 45 days following receipt of the schedule for such well, the actual well costs shall be deemed to be the reasonable well costs. If there is an objection to actual well costs within the 45-day period, the Division will determine reasonable well costs for such well after public notice and hearing.

(13) Within 60 days following determination of reasonable well costs for any well, any pooled working interest owner who has paid its share of estimated costs of such well in advance as provided above shall pay to the operator its share of the amount that reasonable well costs exceed estimated well costs and shall receive from the operator the amount, if any, that the estimated well costs it has paid for such well exceed its share of reasonable well costs.

(14) The operator is hereby authorized to withhold the following costs and charges from each non-consenting working interest owner's share of production from each well:

(a) the proportionate share of reasonable well costs attributable to the non-consenting working interest owner; and

(b) as a charge for the risk involved in drilling the well, the percent (shown in Exhibit "A") of the above costs.

(15) During the cost recovery period, the operator shall furnish to the Division and to each known non-consenting pooled working interest owner, annually, and within 90 days after payout occurs, a schedule of all revenues attributable to each proposed well, and all charges for

Case No. 20055 Order No. R-20695 Page 5 of 7

supervision and operating costs charged against such revenues. Operating costs shall include all reasonable costs incurred for the maintenance and operation of the well, except for "well costs" reported pursuant to prior ordering paragraphs, that are properly chargeable to the joint account pursuant to COPAS procedures. If no objection to the operating costs is received by the Division, and the Division has not objected, within 45 days following receipt of any schedule, the costs shall be deemed to be the reasonable operating costs. If there is an objection to the accuracy or reasonableness of operating costs reported within the 45-day period, the Division will determine reasonable operating costs after public notice and hearing.

(16) The operator shall distribute the costs and charges withheld from production, proportionately, to the parties who advanced the well costs for such well.

(17) Reasonable charges for supervision (combined fixed rates) are hereby fixed at the rates shown in Exhibit "A" per month, per well, while drilling and while producing, provided that these rates shall be adjusted annually pursuant to the COPAS form titled "Accounting Procedure-Joint Operations." The operator is authorized to withhold from production from each well the proportionate share of both the supervision charges and the actual expenditures required for operating of such well, not more than what are reasonable, attributable to pooled working interest owners.

(18) Except as provided in the foregoing paragraphs, all proceeds from production from the Well(s) that are not disbursed for any reason shall be held for the account of the person or persons entitled thereto pursuant to the Oil and Gas Proceeds Payment Act (NMSA 1978 Sections 70-10-1 through 70-10-6, as amended). If not sooner disbursed, such proceeds shall be turned over to the appropriate authority as and when required by the Uniform Unclaimed Property Act (NMSA 1978 Sections 7-8A-1 through 7-8A-31, as amended).

(19) Any unleased mineral interest shall be considered a seven-eighths (7/8) working interest and a one-eighth (1/8) royalty interest for allocating costs and charges under this order. Any costs that are to be paid out of production shall be withheld only from the working interests' share of production, and no costs or charges shall be withheld from production attributable to royalty interests.

(20) Should all the parties to this compulsory pooling order reach voluntary agreement after entry of this order, this order shall thereafter be of no further effect.

(21) The operator of the wells and Unit shall notify the Division in writing of the subsequent voluntary agreement of any party subject to the compulsory pooling provisions of this order.

(22) Jurisdiction of this case is retained for the entry of such further orders as the Division may deem necessary.

DONE at Santa Fe, New Mexico, on the day and year hereinabove designated.



STATE OF NEW MEXICO OIL CONSERVATION DIVISION

ADRIENNE SANDOVAL Director

#### Exhibit "A"

# Applicant:Marathon Oil Permian LLCOperator:Marathon Oil Permian LLC (OGRID 372098)

Combined Cases: 20055, 20056, 20057. Separate orders being issued for each case.

Spacing Unit:Horizontal OilBuilding Blocks:quarter-quarter section equivalentsUnit Size:320 acres (more or less)Orientation of Unit:North/South

<u>Unit Description:</u> W/2 W/2 of Sections 15 and 22, Township 22 South, Range 32 East, NMPM, Lea County, New Mexico

Pooling this Vertical Extent: <u>Bone Spring Formation</u> Depth Severance? (Yes/No): <u>No</u>

Pool:	Red Tank; Bone Spring (Pool code 51683)
Pool Spacing Unit Size:	guarter-guarter sections
Governing Well Setbacks:	Horizontal Oil Well Rules
Pool Rules:	Latest Horizontal Rules Apply.

Proximity Tracts:None IncludedProximity Defining Well:None

Monthly charge for supervision: While drilling: \$8000 While producing: \$800 As the charge for risk, 200 percent of reasonable well costs.

#### Proposed Well:

#### Frizzle Fry Federal Com 223215 TB Well No. 1H, API No. 30-025-45887

SHL: 273 feet from the North line and 762 feet from the West line, (Unit D) of Section 15, Township 22 South, Range 32 East, NMPM. BHL: 330 feet from the South line and 330 feet from the West line, (Unit M) of Section 22, Township 22 South, Range 32 East, NMPM.

Completion Target: 3rd Bone Spring Sand at approx 11962 feet TVD and 22152 feet MD. Well Orientation: North to South Completion Location expected to be: standard

10 - 12

### Federal Communitization Agreement

# Contract No. NM NM 141287

THIS AGREEMENT, entered into as of the 23<sup>rd</sup> of October 2019, by and between the parties subscribing, ratifying, or consenting hereto, such parties being hereinafter referred to as "parties hereto."

#### WITNESSETH:

WHEREAS, the Act of February 25, 1920 (41 Stat. 437), as amended and supplemented, authorizes communitization or drilling agreements communitizing or pooling a Federal oil and gas lease, or any portion thereof, with other lands, whether or not owned by the United States, when separate tracts under such Federal lease cannot be independently developed and operated in conformity with an established well-spacing program for the field or area and such communitization or pooling is determined to be in the public interest; and

WHEREAS, the parties hereto own working, royalty or other leasehold interests, or operating rights under the oil and gas leases and lands subject to this agreement which cannot be independently developed and operated in conformity with the well-spacing program established for the field or area in which said lands are located; and

WHEREAS, the parties hereto desire to communitize and pool their respective mineral interests in lands subject to this agreement for the purpose of developing and producing communitized substances in accordance with the terms and conditions of this agreement:

NOW, THEREFORE, in consideration of the premises and the mutual advantages to the parties hereto, it is mutually covenanted and agreed by and between the parties hereto as follows:

1. The lands covered by this agreement (hereinafter referred to as "communitized area") are described as follows:

Township 22 South, Range 32 East, N.M.P.M., Lea County, New Mexico: Section 15: W/2 W/2 Section 22: W/2 W/2

Containing 320.00 acres, more or less, and this agreement shall include only the Bone Spring Formation underlying said lands and the natural gas and associated liquid hydrocarbons or oil hereinafter referred to as "communitized substances," producible from such formation.

- 2. Attached hereto and made a part of this agreement for all purposes is Exhibit "A", a plat designating the communitized area and, Exhibit "B", designating the operator of the communitized area and showing the acreage, percentage and ownership of oil and gas interests in all lands within the communitized area, and the authorization, if any, for communitizing or pooling any patented or fee lands within the communitized area.
- 3. The Operator of the communitized area shall be Marathon Oil Permian LLC, 5555 San Felipe St., Houston, TX, 77056. All matters of operation shall be governed by the operator under and pursuant to the terms and provisions of this agreement. A successor operator may be designated by the owners of the working interest in the

communitized area and four (4) executed copies of a designation of successor operator shall be filed with the Authorized Officer.

- 4. Operator shall furnish the Secretary of the Interior, or his authorized representative, with a log and history of any well drilled on the communitized area, monthly reports of operations, statements of oil and gas sales and royalties, and such other reports as are deemed necessary to compute monthly the royalty due the United States, as specified in the applicable oil and gas regulations.
- 5. The communitized area shall be developed and operated as an entirety, with the understanding and agreement between the parties hereto that all communitized substances produced therefrom shall be allocated among the leaseholds comprising said area in the proportion that the acreage interest of leasehold bears to the entire acreage interest committed to this agreement.

All proceeds, 8/8ths, attributed to unleased Federal or Indian lands included within the CA area are to be paid into the appropriate Unleased Lands Account or Indian Trust Account by the designated operator until the land is leased or ownership is established.

- 6. The royalties payable on communitized substances allocated to the individual leases comprising the communitized area and the rentals provided for in said leases shall be determined and paid on the basis prescribed in each of the individual leases. Payments of rentals under the terms of leases subject to this agreement shall not be affected by this agreement except as provided for under the terms and provisions of said leases or as may herein be otherwise provided. Except as herein modified and changed, the oil and gas leases subject to this agreement shall remain in full force and effect as originally made and issued. It is agreed that for any Federal lease bearing a sliding-or-step-scale rate of royalty, such rate shall be determined separately as to production from each communitization agreement to which such lease may be committed, and separately as to any noncommunitized lease production, provided, however, as to leases where the rate of royalty for gas is based on total lease production per day such rate shall be determined by the sum of all communitized production allocated to such a lease plus any noncommunitized lease production.
- 7. There shall be no obligation on the lessees to offset any well or wells completed in the same formation as covered by this agreement on separate component tracts into which the communitized area is now or may hereafter be divided, nor shall any lessee be required to measure separately communitized substances by reason of the diverse ownership thereof, but the lessees hereto shall not be released from their obligation to protect said communitized area from drainage of communitized substances by a well or wells which may be drilled offsetting said area.
- 8. The commencement, completion, continued operation, or production of a well or wells for communitized substances on the communitized area shall be construed and considered as the commencement, completion, continued operation, or production on each and all of the lands within and comprising said communitized area, and operations or production pursuant to this agreement shall be deemed to be operations or production as to each lease committed hereto.
- 9. Production of communitized substances and disposal thereof shall be in conformity with allocation, allotments, and quotas made or fixed by any duly authorized person

or regulatory body under applicable Federal or State statutes. This agreement shall be subject to all applicable Federal and State laws or executive orders, rules, and regulations, and no party hereto shall suffer a forfeiture or be liable in damages for failure to comply with any of the provisions of this agreement if such compliance is prevented by, or if such failure results from, compliance with any such laws, orders, rules or regulations.

- 10. The date of this agreement is October 23, 2019 and it shall become effective as of this date or from the onset of production of communitized substances, whichever is earlier upon execution by the necessary parties, notwithstanding the date of execution, and upon approval by the Secretary of the Interior or by his duly authorized representative, and shall remain in force and effect for a period of 2 years and for as long as communitized substances are, or can be, produced from the communitized area in paying quantities: Provided, that prior to production in paying quantities from the communitized area and upon fulfillment of all requirements of the Secretary of the Interior, or his duly authorized representative, with respect to any dry hole or abandoned well, this agreement may be terminated at any time by mutual agreement of the parties hereto. This agreement shall not terminate upon cessation of production if, within 60 days thereafter, reworking or drilling operations on the communitized area are commenced and are thereafter conducted with reasonable diligence during the period of nonproduction. The 2year term of this agreement will not in itself serve to extend the term of any Federal lease which would otherwise expire during said period.
- 11. The covenants herein shall be construed to be covenants running with the land with respect to the communitized interests of the parties hereto and their successors in interest until this agreement terminates, and any grant, transfer, or conveyance of any such land or interest subject hereto, whether voluntary or not, shall be and hereby is conditioned upon the assumption of all obligations hereunder by the grantee, transferee, or other successor in interest, and as to Federal lands shall be subject to approval by the Secretary of the Interior, or his duly authorized representative.
- 12. It is agreed between the parties hereto that the Secretary of the Interior, or his duly authorized representative, shall have the right of supervision over all Fee and State mineral operations within the communitized area to the extent necessary to monitor production and measurement, and assure that no avoidable loss of hydrocarbons occur in which the United States has an interest pursuant to applicable oil and gas regulations of the Department of the Interior relating to such production and measurement.
- 13. This agreement shall be binding upon the parties hereto and shall extend to and be binding upon their respective heirs, executors, administrators, successors and assigns.
- 14. This agreement may be executed in any number of counterparts, no one of which needs to be executed by all parties, or may be ratified or consented to by separate instrument, in writing, specifically referring hereto and shall be binding upon all parties who have executed such a counterpart, ratification or consent hereto with the same force and effect as if all parties had signed the same document.

15. <u>Nondiscrimination</u>: In connection with the performance of work under this agreement, the Operator agrees to comply with all of the provisions of Section 202 (1) to (7) inclusive, of Executive Order 11246 (30 F.R. 12319), as amended which are hereby incorporated by reference in this agreement.

IN WITNESS WHEREOF, the parties hereto have executed this agreement as of the day and year first written and have set opposite their respective names the date of execution.

#### **OPERATOR/WORKING INTEREST OWNER**

I, the undersigned, hereby certify, on behalf of Marathon Oil Permian LLC, Operator of this Communitization Agreement, that all working interest owners (i.e., lessees of record and operating rights owners) shown on Exhibit B attached to this Agreement are, to the best of my knowledge, the working interest owners of the leases subject to this Agreement, and that the written consents of all of the named owners have been obtained and will be made available to the BLM immediately upon request.

10/2 3/19 Date

By:

Matthew D. Brown, Attorney-in-fact

# ACKNOWLEDGEMENT

STATE OF <u>TEXAS</u>) ) ss. COUNTY OF <u>HARRIS</u>)

On this day of <u>Octobon</u>, 2019, before me, a Notary Public for the State of Texas, personally appeared Matthew D. Brown, known to me to be the Attorney-in-fact for **Marathon** Oil Permian LLC, the company that executed the foregoing instrument and acknowledged to me such company executed the same.

(SEAL)

1/23/2023 My Commission Expires

Notary Public

JESSICA GORMAN Notary Public, State of Texas Commission Expires 01-23-2023 Notary ID 13008780-4

#### **LESSEE OF RECORD**

12/12/2019 Date


BJ GH By: Name: Attomet-in-Fact Title: \_

# ACKNOWLEDGEMENT

STATE OF \_\_\_\_\_\_ SS. COUNTY OF

On this day of MUMPU, 2019, before me, a Notary Public for the State of Texas, personally appeared day of Regard known to me to be found and Atomet in Fac of XTO Holdings LLC, the corporation that executed the foregoing instrument and acknowledged to me such corporation executed the same.

(SEAL)



My Commission Expires

Notary Public

Date

By: \_\_\_\_\_

Name: \_\_\_\_\_

Title: \_\_\_\_\_

# ACKNOWLEDGEMENT

STATE OF <u>TEXAS</u>) ) ss. COUNTY OF \_\_\_\_\_)

On this \_\_\_\_\_ day of \_\_\_\_\_\_, 2019, before me, a Notary Public for the State of Texas, personally appeared \_\_\_\_\_\_, known to me to be \_\_\_\_\_\_ for **EOG Resources, Inc.**, the corporation that executed the foregoing instrument and acknowledged to me such corporation executed the same.

(SEAL)

My Commission Expires

Date

By: \_\_\_\_\_

Name: \_\_\_\_\_

Title: \_\_\_\_\_

# ACKNOWLEDGEMENT

(SEAL)

My Commission Expires

11/21/19 7 By: Date nin K. Kinney. Be Name: V.P., Tiltex Co., L.L.C. **Managing Pariner** Title: \_ ACKNOWLEDGEMENT STATE OF TEXAS .) COUNTY OF HARRIS ) ss. On this 11 day of November, 2019, before me, a Notary Public for the State of Texas, personally appeared <u>Then Kinney</u>, known to me to be <u>V.P.</u> for Roden Associates, Ltd., the corporation that executed the foregoing instrument and acknowledged to me such corporation executed the same. (SEAL) CINDY RUSSELL Notary ID #7766651 My Commission Expires May 30, 2021 5.30-2

My Commission Expires

Wildy Russell



11/21/19 Date By: Name: V.P., Tihex Co., L.L.C **Managing** Partner Title: ACKNOWLEDGEMENT STATE OF TEXAS ) COUNTY OF HRILIS ) ss. On this <u>21</u> day of <u>November</u>, 2019, before me, a Notary Public for the State of Texas, personally appeared <u>5ex Kinney</u>, known to me to be <u>vision</u>, the state of Texas, for Roden Participants, Ltd., the corporation that executed the foregoing instrument and acknowledged to me such corporation executed the same. (SEAL) CINDY RUSSELL Notary ID #7766651 My Commission Expires ilder Russell

May 30, 2021

5.302

My Commission Expires



# WARWICK-ARTEMIS, LLC

By:

Name: Michael Brown

Title: <u>General Counsel</u>

# **ACKNOWLEDGEMENT**

**OKLAHOMA** STATE OF TEXAS )

) ss.

COUNTY OF OKLAHOMA

Warwick-Artemis, LLC

Oklahoma

On this On this \_\_\_\_\_ day of \_\_\_\_\_\_, 2019, before me, a Notary Public for the State of <del>Texas,</del> personally appeared <u>Michael Brown</u>, known to me to be <u>General Counsel</u> for Warwick Energy Group, the corporation that executed the foregoing instrument and acknowledged to me such corporation executed the same.

(SEAL)

My Commission Expires

Notary Public



Date

10-29-19

Date

/	DAIRIL O	
By:	Setting, your	
Name:	Betty R. Young	me
Title:	Executive VP	

## ACKNOWLEDGEMENT

STATE OF <u>New Mexico</u>) ) ss. COUNTY OF <u>Chaves</u>)

New Mexico

On this <u>29th</u> day of <u>October</u>, 2019, before me, a Notary Public for the State of **Texas**; personally appeared <u>Betty R. Young</u>, known to me to be <u>Executive VP</u> for **Read & Stevens**, **Inc.**, the corporation that executed the foregoing instrument and acknowledged to me such corporation executed the same.

(SEAL)

( T. )	OFFICIAL SEAL
	LYDIA L DOMINGUEZ
	NOTARY PUBLIC
	STATE OF NEW MEXICO
My Commission	Expires: 2-19-20

My Commission Expires

Dominquez Notary Public

<u>10/29/19</u> Date

By: Wallactor 

# **ACKNOWLEDGEMENT**

STATE OF <u>TEXAS</u> ) ss. COUNTY OF Tarrant

On this <u>29</u><sup>th</sup> day of <u>October</u>, 2019, before me, a Notary Public for the State of Texas, personally appeared <u>MA Hudson</u>, <u>T</u>, known to me to be <u>Managing Partner</u> for **Zorro Partners**, Ltd., the corporation that executed the foregoing instrument and acknowledged to me such corporation executed the same.

STACI GILBERG (SEAL) Notary Public, State of Texas Comm. Expires 08-15-2021 Notary ID 12952581-5

8-15-21

My Commission Expires

10/31/19 Date

By: E	=0	L	Dat	2		
Name:	E.	Re	Rel	Hus	las	11
Title: _	1	uP				

# ACKNOWLEDGEMENT

STATE OF <u>TEXAS</u> ) ) ss. COUNTY OF Tarrant

)

On this <u>31</u> day of <u>October</u>, 2019, before me, a Notary Public for the State of Texas, personally appeared <u>E. Randall Hud Son</u> <u>TT</u> known to me to be <u>Managing Partner</u> for **Javelina Partners**, <u>Jave</u> the corporation that executed the foregoing instrument and acknowledged to me such corporation executed the same.

STACI GILBERG Notary Public, State of Texas (SEA Comm. Expires 08-15-2021 Notary ID 12952581-5 8-15-21

My Commission Expires

Notary Public

11.12.19

By:

Name: Mills mupherrer

Title: Manal

# ACKNOWLEDGEMENT

STATE OF TEXAS ) ss. COUNTY OF Midland

On this 2 day of November 2019, before me, a Notary Public for the State of Texas, personally appeared Mills michaelen, known to me to be <u>A6 Manager</u> for MCM Permian, LLC, the corporation that executed the foregoing instrument and acknowledged to me such corporation executed the same.

(SEAL)

HANNAH SHERLOCK WHI. Notary Public, State of Texas Comm. Expires 01-10-2022 Notary ID 131403499 1.10.22

My Commission Expires

mark

Date

By: \_\_\_\_\_

Name: \_\_\_\_\_

# ACKNOWLEDGEMENT

STATE OF <u>TEXAS</u>) ) ss.

))
COUNTY OF \_\_\_\_\_)

On this \_\_\_\_\_ day of \_\_\_\_\_\_, 2019, before me, a Notary Public for the State of Texas, personally appeared \_\_\_\_\_\_, known to me to be \_\_\_\_\_\_\_ for **HighPoint Operating Corporation**, the corporation that executed the foregoing instrument and acknowledged to me such corporation executed the same.

(SEAL)

My Commission Expires

Date

By:

Francis Hill Hudson Trustee of Lindy's Living Trust

## ACKNOWLEDGEMENT

STATE OF <u>TEXAS</u>) ) ss. COUNTY OF \_\_\_\_\_)

On this \_\_\_\_\_ day of \_\_\_\_\_\_, 2019, before me, a Notary Public for the State of Texas, personally appeared Francis Hill Hudson, known to me to be Trustee of Lindy's Living Trust u/t/a July 8, 1994, the corporation that executed the foregoing instrument and acknowledged to me such corporation executed the same.

(SEAL)

My Commission Expires

Date

By: \_\_\_\_\_

Name: \_\_\_\_\_

# ACKNOWLEDGEMENT

STATE OF <u>TEXAS</u>) ) ss. COUNTY OF \_\_\_\_\_)

On this \_\_\_\_\_ day of \_\_\_\_\_\_, 2019, before me, a Notary Public for the State of Texas, personally appeared \_\_\_\_\_\_, known to me to be \_\_\_\_\_\_ for WPX Energy Permian, LLC on behalf of RKI Exploration & Production LLC, the corporation that executed the foregoing instrument and acknowledged to me such corporation executed the same.

(SEAL)

My Commission Expires


## EXHIBIT "A"

Attached to the Communitization Agreement dated October 23, 2019.

Plat of communitized area covering 320 acres in Township 22 South, Range 32 East, N.M.P.M., Lea County, New Mexico Section 15: W/2 W/2 Section 22: W/2 W/2

#### WELL NAME/ NO.

- Frizzle Fry 15 TB Fed Com 1H



#### EXHIBIT "B"

Attached to the Communitization Agreement dated October 23, 2019 embracing the W/2 W/2 of Section 15 and the W/2 W/2 of Section 22, Township 22 South, Range 32 East, N.M.P.M., Lea County, New Mexico.

## **OPERATOR OF COMMUNITIZED AREA:**

## **Marathon Oil Permian LLC**

# DESCRIPTION OF LEASES COMMITTED

# Tract No. 1A

Lease Serial No.:	NMNM 027805
Lessor:	Bureau of Land Management
Name of Lessee of Record:	XTO Holdings, LLC
Description of Land Committed:	Township 22 South, Range 32 East, N.M.P.M. Section 15: W/2 NW Lea County, New Mexico
Number of Acres:	80.00
Name of Working Interest Owners:	Marathon Oil Permian LLC.       .57.69293%         HighPoint Operating Corporation.       .17.18750%         Warwick Energy Group.       .12.50000%         EOG Resources Inc.       .4.807070%         Read & Stevens, Inc.       .3.125000%         MCM Permian, LLC       .1.171875%         Francis Hill Hudson, Trustee of Lindy's Living Trust       1.171875%         Andes Energy, LLC.       .0.781255%         Zorro Partners, Ltd.       .0.781247%         Javelina Partners       .0.781248%
Name of ORRI Owners:	Henry Mazorow.       1.500000%         Dennis Susaeta.       0.875000%         Wendy Susaeta.       0.875000%         Howard L. Mathie.       1.000000%         States Royalty Limited Partnership.       0.250000%         Alan Jochimsen.       0.250000%         Monthy D. McLane.       0.250000%         XTO Holdings, LLC.       3.634655%

# Tract No. 1B

Lease Serial No.:	NMNM 027805
Lessor:	Bureau of Land Management
Name of Lessee of Record:	XTO Holdings, LLC
Description of Land Committed:	Township 22 South, Range 32 East, N.M.P.M. Section 15: NW/SW Lea County, New Mexico
Number of Acres:	40.00
Name of Working Interest Owners:	Marathon Oil Permian LLC.38.993752%RKI Exploration & Production, LLC.34.324178%HighPoint Operating Corporation.17.187500%EOG Resources Inc.4.086009%MCM Permian LLC1.171875%Francis Hill Hudson, Trustee of Lindy's Living Trust.1.171875%Andes Energy, LLC.0.781255%Zorro Partners, Ltd.0.781247%Javelina Partners0.781248%Roden Participants, Ltd.0.600884%Roden Associates, Ltd.0.120177%100.00000%100.00000%
Name of ORRI Owners:	Michael S. Richardson.0.250000%Dennis Susaeta.0.875000%Wendy Susaeta.0.875000%Howard L. Mathie.1.000000%States Royalty Limited Partnership.0.250000%Alan Jochimsen.0.250000%Monthy D. McLane.0.250000%Susan S. Murphy, Trustee of Susan S. Murphy Trust.2.170452%Mark B. Murphy, Trustee of Mark B. Murphy Irr Trust.2.170452%Frank S. Morgan and Robin L. Morgan.1.160067%Hutchings Oil Company.0.374214%Colony Resources, Inc.0.353743%Unknown successor of B&B Oil Ventures, Inc.1.518953%Strata Production Company.1.028756%Peter Balog, Trustee of Balog Family Trust.0.026425%Bane Bigbie and Melanie Bigbie.0.026425%Duane Brown and wife, Pilar Vaile.0.013212%Scott-Winn LLC.0.026425%Winn Investments, Inc.0.101470%Drusilla Cieszinski, Trustee of J.E. Cieszinski Trust.0.025367%Sealy Hutchings Cavin, Inc.0.937500%Westway Petro, Texas JV.0.234375%

# Tract No. 1C

Lease Serial No.:	NMNM 027805
Lessor:	Bureau of Land Management
Name of Lessee of Record:	XTO Holdings, LLC
Description of Land Committed:	Township 22 South, Range 32 East, N.M.P.M. Section 15: SW/SW Lea County, New Mexico
Number of Acres:	40.00
Name of Working Interest Owners:	Marathon Oil Permian LLC73.317930%HighPoint Operating Corporation.17.187500%EOG Resources Inc4.086009%MCM Permian LLC.1.171875%Francis Hill Hudson, Trustee of Lindy's Living Trust1.171875%Andes Energy, LLC0.781255%Zorro Partners, Ltd0.781247%Javelina Partners.0.781248%Roden Participants, Ltd0.600884%Roden Associates, Ltd0.120177%100.00000%
Name of ORRI Owners:	Michael S. Richardson.0.250000%Dennis Susaeta.0.875000%Wendy Susaeta.0.875000%Howard L. Mathie.1.000000%States Royalty Limited Partnership.0.250000%Alan Jochimsen.0.250000%Monthy D. McLane.0.250000%Susan S. Murphy, Trustee of Susan S. Murphy Trust.0.853830%Frank S. Morgan and Robin L. Morgan.0.456356%Hutchings Oil Company.0.147211%Colony Resources, Inc.0.353743%Strata Production Company.2.860025%Peter Balog, Trustee of Balog Family Trust.0.046599%Bane Bigbie and Melanie Bigbie.0.046599%Duane Brown and wife, Pilar Vaile.0.089469%Wade P. Carrigan and Beth Carrigan.0.081172%James K. Lusk and Martha L. Lusk Trust.0.023299%Scott-Winn LLC0.046599%Winn Investments, Inc.0.178938%Drusilla Cieszinski, Trustee of J.E. Cieszinski Trust.0.093198%Warwick Energy Group.0.937500%Westway Petro, Texas JV.0.234375%

# Tract No. 2

Lease Serial No.:	NMNM 077058
Lessor:	Bureau of Land Management
Name of Lessee of Record:	XTO Holdings, LLC
Description of Land Committed:	Township 22 South, Range 32 East, N.M.P.M. Section 22: W/2 W/2 Lea County, New Mexico
Number of Acres:	160.00
Name of Working Interest Owners:	Marathon Oil Permian LLC100.00000%
Name of ORRI Owners:	XTO Holdings, LLC10.305255%

# **RECAPITULATION**

Tract numbers	Number of Acres Committed	Percentage of Interest in Communitized Area
Tract No. 1A	80.00	25.000%
Tract No. 1B	40.00	12.5000%
Tract No. 1C	40.00	12.5000%
Tract No. 2	160.00	50.0000%
Total	320.00	100.0000%

#### STATE OF NEW MEXICO ENERGY, MINERALS AND NATURAL RESOURCES DEPARTMENT OIL CONSERVATION DIVISION

#### IN THE MATTER OF THE HEARING CALLED BY THE OIL CONSERVATION DIVISION FOR THE PURPOSE OF CONSIDERING:

CASE NO. 20055 ORDER NO. R-20761 (Nunc Pro Tunc to Order No. R-20695)

#### APPLICATION OF MARATHON OIL PERMIAN LLC FOR APPROVAL OF A SPACING UNIT AND COMPULSORY POOLING, LEA COUNTY, NEW MEXICO.

#### **ORDER OF THE DIVISION**

#### **BY THE DIVISION:**

This case came on for hearing at 8:15 a.m. on November 15, 2018, at Santa Fe, New Mexico, before Examiner Michael A. McMillan.

On July 12, 2019, the Division Director issued Order No. R-20695 in this case.

NOW, on this 8th day of August, 2019, the Division Director

#### FINDS THAT:

(1) Exhibit A attached to Order No. R-20695 contains a clerical error, in that the bottom hole location within the legal description of the proposed well was inadvertently stated incorrectly.

#### **IT IS THEREFORE ORDERED THAT:**

(1) Exhibit A's description of the Frizzle Fry Federal Com 223215 TB Well No. 1H issued in Case No. 20055 on July 12, 2019, is hereby amended, *nunc pro tunc*, effective as of the date of this order, with the following correction:

"BHL: 330 feet from the South line" is hereby corrected to read "BHL: 100 feet from the South line"

(2) In all other respects, Order No. R-20695 shall remain in full force and effect as originally written.

(3) Jurisdiction of this case is retained for the entry of such further orders as the Division may deem necessary.

Case No. 20055 Order No. R-20761 *Nunc Pro Tunc* Page 2 of 2

DONE at Santa Fe, New Mexico, on the day and year hereinabove designated



STATE OF NEW MEXICO OIL CONSERVATION DIVISION

ADRIENNE SANDOVAL Director

8" - E 12



#### STATE OF NEW MEXICO ENERGY, MINERALS AND NATURAL RESOURCES DEPARTMENT OIL CONSERVATION DIVISION

#### IN THE MATTER OF THE HEARING CALLED BY THE OIL CONSERVATION DIVISION TO CONSIDER:

#### CASE NO. 20055 ORDER NO. R-20695

#### APPLICATION OF MARATHON OIL PERMIAN LLC FOR APPROVAL OF A SPACING UNIT AND COMPULSORY POOLING, LEA COUNTY, NEW MEXICO.

#### **ORDER OF THE DIVISION**

#### **BY THE DIVISION:**

This case came on for hearing at 8:15 a.m. on November 15, 2018, at Santa Fe, New Mexico, before Examiner Michael A. McMillan.

NOW, on this 12<sup>th</sup> day of July 2019, the Division Director, having considered the testimony, the record and the recommendations of the Examiner,

#### FINDS THAT

(1) Due public notice has been given and the Division has jurisdiction of this case and the subject matter.

(2) Applicant seeks approval of a Spacing Unit and to compulsory pool all uncommitted oil and gas interests within a spacing unit, as that unit is described in the attached Exhibit "A".

(3) Applicant seeks to dedicate the Proposed Well(s) detailed in Exhibit "A" to the Unit.

(4) ConocoPhillips Company entered an appearance in the case. No other party appeared or otherwise opposed this application.

(5) Applicant appeared at the hearing through counsel and presented evidence to the effect that:

(a) All completed well locations are expected to be standard or Applicant will apply administratively for approval of location exceptions.

- (b) Notice by certified mail was provided to all uncommitted interest owners in the proposed Unit whose interests were evidenced by a conveyance instrument, either of record or known to Applicant when the Application was filed, and to heirs known to Applicant of deceased persons who appear as owners in such instrument.
- (c) Notice to certain affected parties was posted in a newspaper of general circulation in the county as provided in Rule 19.15.4.12.B NMAC.

#### The Division finds and concludes that

(6) If the location of any of the Well(s) is unorthodox when the well is completed under the spacing rules then in effect and applicable to the well, the operator must obtain a non-standard location approval prior to producing the well.

(7) The request for approval of a Spacing Unit is no longer needed under the new horizontal well rules and should be dismissed.

(8) Two or more separately owned tracts are embraced within the Unit, and/or there are royalty interests and/or undivided interests in oil and gas minerals in one or more tracts included in the Unit that are separately owned.

(9) Applicant is owner of an oil and gas working interest within the Unit. Applicant has the right to drill and proposes to drill the Well(s) to a common source of supply within the Unit at the described depths and location(s). Applicant should be allowed a one year period to complete at least one of the Well(s) after commencing drilling of the Well(s).

(10) There are interest owners in the Unit that have not agreed to pool their interests.

(11) To avoid the drilling of unnecessary wells, protect correlative rights, prevent waste and afford to the owner of each interest in the Unit the opportunity to recover or receive without unnecessary expense a just and fair share of hydrocarbons, this application should be approved by pooling all uncommitted interests, whatever they may be, in the oil and gas in the pooled depth interval within the Unit.

(12) To ensure protection of correlative rights, any pooled working interest owner whose address is known, and who has elected to participate under the terms of this order should be notified before the Division grants any extension of the time provided herein for commencing drilling. Any such owner may file an application, with notice to the operator, requesting that the extension be denied.

(13) Infill wells within the Unit should be subject to Division Rules 19.15.13.9 NMAC through 19.15.13.10 NMAC, and to the terms and conditions of this order.

(14) Any pooled working interest owner who does not pay its share of estimated well costs of any well should have withheld from production from such well its share of reasonable

Case No. 20055 Order No. R-20695 Page 3 of 7

well costs plus an additional reasonable charge [see Exhibit "A"] for the risk involved in drilling the Well(s).

## **IT IS THEREFORE ORDERED THAT**

(1) All uncommitted interests, whatever they may be, in the oil and gas within the spacing unit (or the portion thereof within the pooled vertical extent) described in Exhibit "A" are <u>hereby pooled</u>. Exhibit "A" hereto is incorporated herein by this reference and made a part of this order for all purposes.

(2) The Unit shall be dedicated to the proposed "Well(s)".

(3) If any of the Well(s) is completed at an unorthodox location under applicable rules in effect at the time such well is completed, the operator shall provide notice and apply administratively for a location exception prior to producing the well.

(4) The operator of the Unit shall commence drilling the Well(s) on or before the end of the month corresponding to the date of this order, in the year following the date of issuance of this order and shall thereafter continue drilling the Well(s) with due diligence to test the pooled formation or pooled vertical depths. The Well(s) shall be drilled approximately to the proposed true vertical and measured depths.

(5) In the event the operator does not commence drilling the Well(s) on or before the date provided in the foregoing paragraph, the compulsory pooling provision of this order shall be of no effect, unless the operator obtains a written time extension from the Division Director pursuant to a written request stating its reasons for such extension and attaching satisfactory evidence.

(6) In the event the operator does not commence completion operations within one year after commencement of drilling operations pursuant to this order, then the compulsory pooling provisions of this order shall be of no effect unless operator obtains a written time extension from the Division Director pursuant to a written request stating its reasons for such extension and attaching satisfactory evidence.

(7) The operator shall provide a copy of any request for extension of time to drill or complete any well filed with the Director pursuant to this order to each pooled working interest owner who has elected to participate in the drilling of any well that is the subject of the request. Such copy shall be sent at the same time the request is sent to the Director.

(8) Upon final plugging and abandonment of the Well(s) and any other well drilled on the Unit pursuant to Division Rule 19.15.13.9 NMAC, the pooled unit created by this order shall terminate unless this order has been amended to authorize further operations.

(9) Infill wells within the Unit shall be subject to Division Rule 19.15.13.9 NMAC and to the terms and conditions of this order.

(10) After pooling, uncommitted working interest owners are referred to as pooled working interest owners. ("Pooled working interest owners" are owners of working interests in the Unit, including unleased mineral interests, who are not parties to an operating agreement governing the Unit.) After the effective date of this order, the operator shall furnish the Division and each known pooled working interest owner in the Unit separate itemized schedules of estimated costs of drilling, completing and equipping each of the Well(s) ("well costs").

(11) Within 30 days from the date the schedule of estimated well costs for any well is furnished, any pooled working interest owner shall have the right to elect to pay its share of estimated well costs to the operator in lieu of paying its share of reasonable well costs out of production as hereinafter provided. Payment shall be rendered within 30 days after expiration of the 30-day election period and any such owner who pays its share of estimated well costs as provided above for any well shall remain liable for operating costs but shall not be liable for risk charges to the extent computed based on costs of such well. Pooled working interest owners who do not elect to pay their share of estimated well costs, or who do not render timely payment to the operator, as provided in this paragraph shall thereafter be referred to as "non-consenting working interest owners."

(12) The operator shall furnish the Division and each known pooled working interest owner (including non-consenting working interest owners) an itemized schedule of actual well costs of each well within 180 days following completion of the proposed well. If no objection to the actual well costs for any well is received by the Division, and the Division has not objected, within 45 days following receipt of the schedule for such well, the actual well costs shall be deemed to be the reasonable well costs. If there is an objection to actual well costs within the 45-day period, the Division will determine reasonable well costs for such well after public notice and hearing.

(13) Within 60 days following determination of reasonable well costs for any well, any pooled working interest owner who has paid its share of estimated costs of such well in advance as provided above shall pay to the operator its share of the amount that reasonable well costs exceed estimated well costs and shall receive from the operator the amount, if any, that the estimated well costs it has paid for such well exceed its share of reasonable well costs.

(14) The operator is hereby authorized to withhold the following costs and charges from each non-consenting working interest owner's share of production from each well:

(a) the proportionate share of reasonable well costs attributable to the non-consenting working interest owner; and

(b) as a charge for the risk involved in drilling the well, the percent (shown in Exhibit "A") of the above costs.

(15) During the cost recovery period, the operator shall furnish to the Division and to each known non-consenting pooled working interest owner, annually, and within 90 days after payout occurs, a schedule of all revenues attributable to each proposed well, and all charges for

Case No. 20055 Order No. R-20695 Page 5 of 7

supervision and operating costs charged against such revenues. Operating costs shall include all reasonable costs incurred for the maintenance and operation of the well, except for "well costs" reported pursuant to prior ordering paragraphs, that are properly chargeable to the joint account pursuant to COPAS procedures. If no objection to the operating costs is received by the Division, and the Division has not objected, within 45 days following receipt of any schedule, the costs shall be deemed to be the reasonable operating costs. If there is an objection to the accuracy or reasonableness of operating costs reported within the 45-day period, the Division will determine reasonable operating costs after public notice and hearing.

(16) The operator shall distribute the costs and charges withheld from production, proportionately, to the parties who advanced the well costs for such well.

(17) Reasonable charges for supervision (combined fixed rates) are hereby fixed at the rates shown in Exhibit "A" per month, per well, while drilling and while producing, provided that these rates shall be adjusted annually pursuant to the COPAS form titled "Accounting Procedure-Joint Operations." The operator is authorized to withhold from production from each well the proportionate share of both the supervision charges and the actual expenditures required for operating of such well, not more than what are reasonable, attributable to pooled working interest owners.

(18) Except as provided in the foregoing paragraphs, all proceeds from production from the Well(s) that are not disbursed for any reason shall be held for the account of the person or persons entitled thereto pursuant to the Oil and Gas Proceeds Payment Act (NMSA 1978 Sections 70-10-1 through 70-10-6, as amended). If not sooner disbursed, such proceeds shall be turned over to the appropriate authority as and when required by the Uniform Unclaimed Property Act (NMSA 1978 Sections 7-8A-1 through 7-8A-31, as amended).

(19) Any unleased mineral interest shall be considered a seven-eighths (7/8) working interest and a one-eighth (1/8) royalty interest for allocating costs and charges under this order. Any costs that are to be paid out of production shall be withheld only from the working interests' share of production, and no costs or charges shall be withheld from production attributable to royalty interests.

(20) Should all the parties to this compulsory pooling order reach voluntary agreement after entry of this order, this order shall thereafter be of no further effect.

(21) The operator of the wells and Unit shall notify the Division in writing of the subsequent voluntary agreement of any party subject to the compulsory pooling provisions of this order.

Case No. 20055 Order No. R-20695 Page 6 of 7

(22) Jurisdiction of this case is retained for the entry of such further orders as the Division may deem necessary.

DONE at Santa Fe, New Mexico, on the day and year hereinabove designated.



STATE OF NEW MEXICO OIL CONSERVATION DIVISION

ADRIENNE SANDOVAL Director

#### Exhibit "A"

# Applicant:Marathon Oil Permian LLCOperator:Marathon Oil Permian LLC (OGRID 372098)

Combined Cases: 20055, 20056, 20057. Separate orders being issued for each case.

Spacing Unit:Horizontal OilBuilding Blocks:quarter-quarter section equivalentsUnit Size:320 acres (more or less)Orientation of Unit:North/South

<u>Unit Description:</u> W/2 W/2 of Sections 15 and 22, Township 22 South, Range 32 East, NMPM, Lea County, New Mexico

Pooling this Vertical Extent: <u>Bone Spring Formation</u> Depth Severance? (Yes/No): <u>No</u>

Pool:	Red Tank; Bone Spring (Pool code 51683)
Pool Spacing Unit Size:	quarter-quarter sections
Governing Well Setbacks:	Horizontal Oil Well Rules
Pool Rules:	Latest Horizontal Rules Apply.

Proximity Tracts:None IncludedProximity Defining Well:None

Monthly charge for supervision: While drilling: \$8000 While producing: \$800 As the charge for risk, 200 percent of reasonable well costs.

#### **Proposed Well:**

#### Frizzle Fry Federal Com 223215 TB Well No. 1H, API No. 30-025-45887

SHL: 273 feet from the North line and 762 feet from the West line, (Unit D) of Section 15, Township 22 South, Range 32 East, NMPM. BHL: 330 feet from the South line and 330 feet from the West line, (Unit M) of Section 22, Township 22 South, Range 32 East, NMPM.

Completion Target: 3rd Bone Spring Sand at approx 11962 feet TVD and 22152 feet MD. Well Orientation: North to South Completion Location expected to be: standard

2

1. 1

.