Form C-141 Revised August 8, 2011

Oil Conservation Division 1220 South St. Francis Dr. Santa Fe, NM 87505 Submit 1 Copy to appropriate District Office in accordance with 19.15.29 NMAC.

1220 S. St. Francis Dr., Santa Fe, NM 87505	a Fe, NM 87505								
Release Notification and Corrective Action									
	OPERATOR	Initial Report Final Report							
Name of Company Enterprise Field Services LLC	Contact Alena Miro								
PO Box 4324, Houston, TX 77210	Telephone No. 575-628-6802	The 16							
Facility Name Pipeline ROW, Lateral A-1 2RP-3433	Facility Type: Gas Gathering	Pipeline							
Surface Owner Donald Sanders Mineral Own	er NA - Pipeline	Lease No. NA							
LOCAT	LOCATION OF RELEASE								
Unit LetterSectionTownshipRangeFeet from theNo N 723S27E370	orth/South Line Feet from the East South 456	st/West Line County East Eddy							
Latitude: <u>N32.3130</u>	01 Longitude: <u>W-104.230774</u>								
NATU	RE OF RELEASE								
Type of Release Natural Gas and Pipeline Liquids	Volume of Release: 158 MCF gas and 9bbl liquid (REVISED)	Volume Recovered: N/A							
Source of Release Pipeline Leak.	Date and Hour of Occurrence 11/30/2015 @ 11:15 MST	Date and Hour of Discovery 11/30/2015 @ 11:15 MST							
Was Immediate Notice Given?	If YES, To Whom?								
By Whom?	Date and Hour								
Was a Watercourse Reached?	If YES, Volume Impacting the Watercourse.								
If a Watercourse was Impacted, Describe Fully.*									
Describe Cause of Problem and Remedial Action Taken.*									
2RP-3433: Pipeline leak was detected by a pumper. Pipeline segmen of liquid was originally estimated, however, upon excavation and rem estimated to be about 9 bbls.	nt was isolated, blown down, and repai nediation of the affected soil, the total	ired following standard one-call. About 1 bbl volume of pipeline liquids released is							
Describe Area Affected and Cleanup Action Taken.*	· · · · · · · · · · · · · · · · · · ·								
A liquid spill of approximately 9bbls occurred as part of the leak. Res Response and Remediation Plan (March 9, 2015).	mediation actions followed the Enterp	rise Products, General Release Notification,							
I hereby certify that the information given above is true and complete to the best of my knowledge and understand that pursuant to NMOCD rules and regulations all operators are required to report and/or file certain release notifications and perform corrective actions for releases which may endanger public health or the environment. The acceptance of a C-141 report by the NMOCD marked as "Final Report" does not relieve the operator of liability should their operations have failed to adequately investigate and remediate contamination that pose a threat to ground water, surface water, human health or the environment. In addition, NMOCD acceptance of a C-141 report does not relieve the operator of responsibility for compliance with any other federal, state, or local laws and/or regulations.									
Signature: M. Turk	<u>OIL CONSER</u>	VATION DIVISION							
Printed Name: Jon E. Fields	Approved by District Supervisor:								
Title: Director, Field Environmental	Approval Date:	Expiration Date:							
E-mail Address: jefields@eprod.com	Conditions of Approval:	Attached							
Date: 11/8/2016 Phone: 713-381-6684									
ATTACH Additional Sheets It Negessen									

* Attach Additional Sheets If Necessary



CORRECTIVE ACTION REPORT

Property:

Lateral A-1 Release 32.313001 N, 104.230774 W SE ¼ SW ¼, S7 T23S R27E Eddy County, New Mexico NMOCD RP#: 2RP-3433

October 2016 Apex Project No. 7250715105

Prepared for:

Enterprise Field Services, LLC PO Box 4324 Houston, TX 77252 Attention: Dina Ferguson

Prepared by:

Karolanne Toby Project Manager

Liz Scaggs, P.G. Division Manager

Apex TITAN, Inc., a subsidiary of Apex Companies, LLC 12100 Ford Road, Suite 401, Dallas, TX 75234 T 469-365-1100 www.apexcos.com PG License No. 50296 PE License No. F14073

1.0	INTRODUCTION 1.1 Site Description & Background 1.2 Project Objective	.1
2.0	SITE RANKING	.2
3.0	RESPONSE ACTIONS.3.1Soil Excavation Activities.3.2Soil Sampling Program.3.3Laboratory Analytical Methods.	.2 .3
4.0	DATA EVALUATION 4.1 Confirmation Soil Samples 4.2 Stockpile Soil Samples	.4
5.0	FINDINGS AND RECOMMENDATIONS	.5
6.0	STANDARD OF CARE, LIMITATIONS, AND RELIANCE	.6
LICT		

LIST OF APPENDICES

Appendix A:	Figure 1 – Topographic Map
	Figure 2 – Site Vicinity Map
	Figure 3 – Site Map

- **Appendix B:** Photographic Documentation
- Appendix C: Analytical Table
- Appendix D: Laboratory Analytical Reports & Chain-of-Custody Documentation
- Appendix E: NMOCD C-141
- Appendix F: Waste Manifests



CORRECTIVE ACTION REPORT

Lateral A-1 Release

32.313001 N, 104.230774 W SE ¼ SW ¼, S7 T23S R27E Eddy County, New Mexico NMOCD RP#: 2RP-3433

Apex Project No. 7250715105

1.0 INTRODUCTION

1.1 Site Description & Background

The Lateral A-1 Release Site is located within the Enterprise Field Services, LLC (Enterprise) pipeline right-of-way (ROW) in the southeast (SE) ¼ of the southwest (SW) ¼ of Section 7 in Township 23 South and Range 27 East in rural Eddy County, New Mexico (32.313001 N, 104.230774 W), referred to hereinafter as the "Site" or "subject Site". The Site is located to the east of an unpaved road on private property. The Site is surrounded by native vegetation rangeland periodically interrupted with oil and gas production and gathering facilities, including the Lateral A-1 natural gas gathering pipeline (Lateral A-1 line). The pipeline traverses the Site from north to south.

On November 30, 2015, Enterprise was notified of a pipeline leak on the Lateral A-1 line. Immediate response action was taken based on the Enterprise *General Release Notification Response and Remediation Plan* (dated March 2015). The release was identified by Enterprise on the ground surface and occurred within the Enterprise pipeline ROW. Enterprise isolated the leak and the pipeline section was blown down to carry out repair activities. It was originally estimated that approximately one (1) barrel (bbl) of natural gas pipeline liquids (NGPL) was released from the leaking portion of the pipeline onto the ground surface. Emergency response activities were conducted at the Site in order to repair the leak and mitigate the impact of NGPL in the subsurface from November 30, 2015 through December 3, 2015, and remediation activities began on December 4, 2015. The release amount was later re-calculated based on the size of the final excavation to be approximately 8.8 bbls of NGLP.

A topographic map depicting the location of the Site is included as Figure 1, and a Site Vicinity Map is included as Figure 2 in Appendix A.

1.2 **Project Objective**

The primary objective of the corrective actions was to reduce the concentration of constituents of concern (COCs) in the on-Site soils to below the New Mexico Energy, Minerals, and Natural Resources Department (EMNRD), Oil Conservation Division (OCD) *Remediation Action Levels* using the New Mexico EMNRD OCD's *Guidelines for Remediation of Leaks, Spills and Releases* as guidance.



2.0 SITE RANKING

In accordance with the New Mexico EMNRD OCD's *Guidelines for Remediation of Leaks, Spills and Releases*, Apex TITAN, Inc. (Apex) utilized the general site characteristics obtained during the completion of corrective action activities and information available from the New Mexico Office of the State Engineer (OSE) to determine the appropriate "ranking" for the Site. The ranking criteria and associated scoring are provided in the following table:

Ranking Criteria	Ranking Criteria				
	<50 feet	20			
Depth to Groundwater	50 to 99 feet	10	10		
	>100 feet	0			
Wellhead Protection Area <1,000 feet from a water	Yes	20	0		
source, or; <200 feet from private domestic water source.	No	0	°		
	<200 feet	20			
Distance to Surface Water Body	200 to 1,000 feet	10	0		
	>1,000 feet 0				
Total Ranking Score	10				

Based on Apex's evaluation of the scoring criteria, the Site would have a maximum Total Ranking Score of "10". This ranking is based on the following:

- The approximate depth to the initial groundwater-bearing zone is between 50 to 99 feet.
- No water source wells (municipal/community wells) were identified within 1,000 feet of the Site. No private domestic water sources were identified within 200 feet of the Site.
- The distance to the nearest surface water body is greater than 1,000 feet.

Based on a Total Ranking Score of "10", cleanup goals for soils remaining in place include: 10 milligrams per kilogram (mg/Kg) for benzene, 50 mg/Kg for total benzene, toluene, ethylbenzene and xylene (BTEX), 1,000 mg/Kg for total petroleum hydrocarbons (TPH) and 500 mg/Kg for chloride.

3.0 **RESPONSE ACTIONS**

3.1 Soil Excavation Activities

On November 30, 2015, Enterprise personnel were notified of a leak on the Lateral A-1 line. The leak occurred within the boundaries of the pipeline ROW. The pipeline segment was immediately isolated and blown down to carry out repairs associated with the leak.

Following emergency response activities, remediation excavation activities were carried out between December 4, 2015 and June 23, 2016. Impacted soil was removed from below and surrounding the release point on the pipeline and extended vertically and horizontally based on visual, olfactory and photoionization detector (PID) evidence of impairment. The final excavation dimensions measured approximately 62 feet long by approximately eight (8) to 19 feet wide, with varying depths ranging to approximately five (5) feet to ten (10) feet below ground surface (bgs). Impacted soil was removed and collected into four (4) stockpiles (STP-1 through STP-4), placed on poly sheet liners adjacent to the excavation, pending laboratory analysis to determine suitability for on–Site reuse.



Subsequent to receipt of laboratory analytical data, the stockpiled soils from STP-2 were used as fill material on June 23, 2016. Backfill of the remaining portion of the excavation was completed on July 21, 2016 utilizing clean purchased fill material. Subsequent to completion of the excavation backfill, the area was compacted utilizing on-Site equipment and was graded to properly drain stormwater.

The stockpiled impacted soils from STP-1, STP-3 and STP-4 (a total of approximately 289 tons) were transported and disposed of at Lea Land Disposal facility located approximately 30 miles east of Carlsbad, New Mexico. Copies of the associated waste manifests are provided in Appendix F.

3.2 Soil Sampling Program

Apex utilized a PID capable of detecting volatile organic compounds (VOCs) to assist in determining the extent of potential contamination and the approximate depth of the soil sample locations.

On December 4, 2015, Apex's soil sampling program consisted of collecting six confirmation soil samples (CS-1 through CS-6) from each excavation sidewalls and the floor of the excavation for laboratory analysis. In addition, composite soil samples were collected from two of the stockpiled impacted material (STP-1 and STP-2). Based on PID field readings collected on-Site, it was determined that additional soil removal was required in the southern portion of the excavation.

Subsequent to the receipt of the laboratory analysis of the initial confirmation soil samples on the northern portion of the excavation, additional excavation was required in the vicinity of confirmation soil sample CS-2. Apex returned to the Site on January 21, 2016 and noted that portions of the excavation had been pre-maturely backfilled with material from STP-2. The backfilled material was subsequently removed and placed in a stockpile (STP-2).

Subsequent to the completion of additional excavation activities, on April 13, 2016, Apex's soil sampling program consisted of collecting a total of 11 confirmation soil samples (CS-1(RE) through CS-6(RE) and CS-7 through CS-11) from the excavation sidewalls and floor for laboratory analysis. Soil samples CS-1(RE) through CS-6(RE) were collected from the same locations as previously, which were in the areas where the excavation had been pre-maturely backfilled and subsequently re-excavated. Soil samples CS-7 through CS-11 were collected from the southern portion of the excavation. In addition, additional composite soil samples were collected from two of the stockpiled impacted material (STP-1 and STP-2).

Subsequent to the receipt of the laboratory analysis of the samples collected in April 2016, additional excavation was required in the vicinity of confirmation soil samples CS-2(RE), located along the center of the excavation floor, and CS-10, located along the southwest portion of the excavation sidewall. Laboratory analysis of the composite soil sample collected from stockpile STP-2 indicated the stockpiled material was suitable for on-Site reuse.

Subsequent to the completion of additional excavation activities, on June 23, 2016, Apex's soil sampling program consisted of collecting two confirmation soil samples, CS-2(RE-2) and CS01-(RE), from the portion of the excavation where additional soils had been removed. In addition, composite soil samples were collected from the two newly generated stockpiles (STP-3 and STP-4).

Figure 3 is a Site Map that indicates the approximate location of the confirmation soil samples in relation to pertinent land features and general Site boundaries (Appendix A).

The soil samples were collected and placed in laboratory prepared glassware, labeled/sealed using laboratory supplied labels, and placed on ice in a cooler, which was secured with a custody seal. The sample cooler and completed chain-of-custody forms were relinquished to Xenco Laboratories in Midland, TX for analysis.



3.3 Laboratory Analytical Methods

The soil samples were submitted for laboratory analysis of BTEX utilizing EPA SW-846 Method #8021B, TPH gasoline range organics (GRO) and diesel range organics (DRO) utilizing EPA SW-846 Method #8015, and chloride utilizing EPA Method 300.

Executed chain-of-custody form and laboratory data sheets are provided in Appendix D. All samples were analyzed within specified holding times.

4.0 DATA EVALUATION

The Site is subject to regulatory oversight by the New Mexico EMNRD OCD. To address activities related to condensate releases, the New Mexico EMNRD OCD utilizes the *Guidelines for Remediation of Leaks, Spills and Releases* as guidance, in addition to the OCD rules, specifically NMAC 19.15.29 *Remediation Plan.* These guidance documents establish investigation and abatement action requirements for sites subject to reporting and/or corrective action.

Apex compared the benzene, BTEX, TPH and chloride concentrations, or laboratory reporting limits (RLs), associated with the confirmation soil samples (CS-1 through CS-11) collected from the excavated area and the composite soil samples (STP-1, STP-2, STP-3 & STP-4) collected from the stockpile to the OCD *Recommended Remediation Action Levels* (RRALs) for sites having a total ranking score of "10".

4.1 Confirmation Soil Samples

The laboratory analyses of the confirmation soil samples collected from the final excavation (CS-1(RE), CS-2(RE-2), CS-3(RE), CS-4(RE), CS-5(RE), CS-6(RE), CS-7, CS-8, CS-9, CS-10(RE), and CS-11) exhibited benzene concentrations ranging from below the laboratory RLs to 0.0217 mg/Kg, which are below the applicable OCD RRAL of 10 mg/Kg.

The laboratory analyses of the confirmation soil samples collected from the final excavation (CS-1(RE), CS-2(RE-2), CS-3(RE), CS-4(RE), CS-5(RE), CS-6(RE), CS-7, CS-8, CS-9, CS-10(RE), and CS-11) exhibited total BTEX concentrations ranging from below the laboratory RLs to 0.864 mg/Kg, which are below the applicable OCD RRAL of 50 mg/Kg.

The laboratory analyses of the confirmation soil samples collected from the final excavation (CS-1(RE), CS-2(RE-2), CS-3(RE), CS-4(RE), CS-5(RE), CS-6(RE), CS-7, CS-8, CS-9, CS-10(RE), and CS-11) exhibited combined TPH GRO/DRO concentrations ranging from below the laboratory RLs to 80.4 mg/Kg, which are below the applicable OCD RRAL of 1,000 mg/Kg.

The laboratory analyses of the confirmation soil samples collected from the final excavation (CS-1(RE), CS-2(RE-2), CS-3(RE), CS-4(RE), CS-5(RE), CS-6(RE), CS-7, CS-8, CS-9, CS-10(RE), and CS-11) exhibited chloride concentrations ranging from 5.37 mg/kg to 441 mg/Kg, which are below the applicable OCD RRAL of 500 mg/Kg.

4.2 Stockpile Soil Samples

The laboratory analyses of the final composite soil sample collected from the stockpiled excavated soils contained in stockpile STP-2 did not exhibit benzene, total BTEX, TPH GRO/DRO or chloride concentrations above the laboratory RLs and/or the applicable OCD RRALs; therefore, the soils were suitable for on-Site reuse as backfill material.



The laboratory analyses of the final composite soil samples collected from the stockpiled excavated impacted soils contained in stockpile STP-1, STP-3 and STP-4 exhibited chloride, TPH GRO/DRO, and/or total BTEX concentrations in exceedance of the applicable OCD RRALs; therefore, the soils were not suitable for on-Site reuse.

The stockpiled impacted soils from STP-1, STP-3 and STP-4 were transported and disposed of at Lea Land Disposal facility located in Carlsbad, New Mexico.

Confirmation soil sample and composite soil stockpile sample results are provided in Table 1 in Appendix C.

5.0 FINDINGS AND RECOMMENDATIONS

The Lateral A-1 Release Site is located within the Enterprise Field Services, LLC (Enterprise) pipeline right-of-way (ROW) in the southeast (SE) ¼ of the southwest (SW) ¼ of Section 7 in Township 23 South and Range 27 East in rural Eddy County, New Mexico (32.313001 N, 104.230774 W). The Site is located to the east of an unpaved road on private property.

On November 30, 2015, Enterprise was notified of a pipeline leak on the Lateral A-1 line. Enterprise isolated the leaking portion and the pipeline section was blown down to carry out repair activities. It was originally estimated that approximately one (1) bbl of NGPL was released from the leaking portion of the pipeline onto the ground surface. The release was identified by Enterprise on the ground surface and occurred within the Enterprise pipeline ROW. Emergency response activities were conducted at the Site in order to repair the leak and mitigate the impact of NGPL in the subsurface from November 30, 2015 through December 3, 2015, and remediation activities began on December 4, 2015. The release amount was later re-calculated based on the size of the final excavation to be approximately 8.8 bbls of NGLP.

The primary objective of the corrective actions was to reduce the concentration of COCs in the on-Site soils to below the New Mexico EMNRD OCD RRALs using the New Mexico EMNRD OCD's *Guidelines for Remediation of Leaks, Spills and Releases* as guidance.

- The Site was excavated utilizing heavy equipment to remove surface soils affected by the release. The final excavation dimensions measured approximately 62 feet long by dominantly 8 feet wide, with varying depths ranging to approximately five (5) feet to ten (10) feet below ground surface (bgs).
- A total of eleven (11) final confirmation soil samples were collected from the final excavation. Based on laboratory analytical results, soils remaining in place do not exhibit COC concentrations above the applicable OCD *Remediation Action Levels* for a Site ranking of "10".
- Based on laboratory analytical data, the stockpiled excavated soils from stockpile STP-2 were suitable for on-Site reuse. Subsequent to receipt of all confirmation laboratory analytical data, the excavation was backfilled with the stockpiles soils from STP-2 and clean purchased fill material. The stockpiled impacted soils from stockpiles STP-1, STP-3 and STP-4 (a total of approximately 289 tons) were transported and disposed of at Lea Land Disposal facility located in Carlsbad, New Mexico.

Based on field observations and laboratory analytical results, no additional investigation or corrective action appears warranted at this time.



6.0 STANDARD OF CARE, LIMITATIONS, AND RELIANCE

Apex's services were performed in accordance with standards customarily provided by a firm rendering the same or similar services in the area during the same time period. Apex makes no warranties, expressed or implied, as to the services performed hereunder. Additionally, Apex does not warrant the work of third parties supplying information used in the report (e.g. laboratories, regulatory agencies, or other third parties). This scope of services was performed in accordance with the scope of work agreed with the client.

Findings, conclusions and recommendations resulting from these services are based upon information derived from the on-Site activities and other services performed under this scope of work and it should be noted that this information is subject to change over time. Certain indicators of the presence of hazardous substances, petroleum products, or other constituents may have been latent, inaccessible, unobservable, or not present during these services, and Apex cannot represent that the Site contains no hazardous substances, toxic materials, petroleum products, or other latent conditions beyond those identified during this scope of services. Environmental conditions at other areas or portions of the Site may vary from those encountered at actual sample locations. Apex's findings and recommendations are based solely upon data available to Apex at the time of these services.

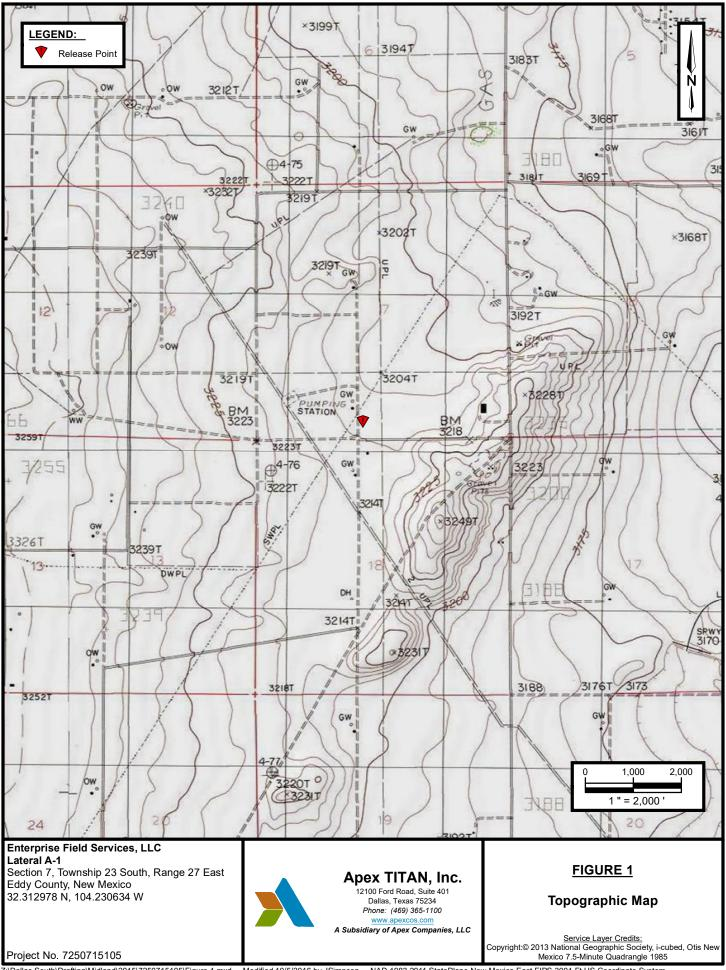
This report has been prepared for the exclusive use of Enterprise, and any authorization for use or reliance by any other party (except a governmental entity having jurisdiction over the Site) is prohibited without the expressed written authorization of Enterprise and Apex. Any unauthorized distribution or reuse is at the client's sole risk. Notwithstanding the foregoing, reliance by authorized parties will be subject to the terms, conditions and limitations stated in the proposal, the report, and Apex's Agreement. The limitation of liability defined in the agreement is the aggregate limit of Apex's liability to the client.



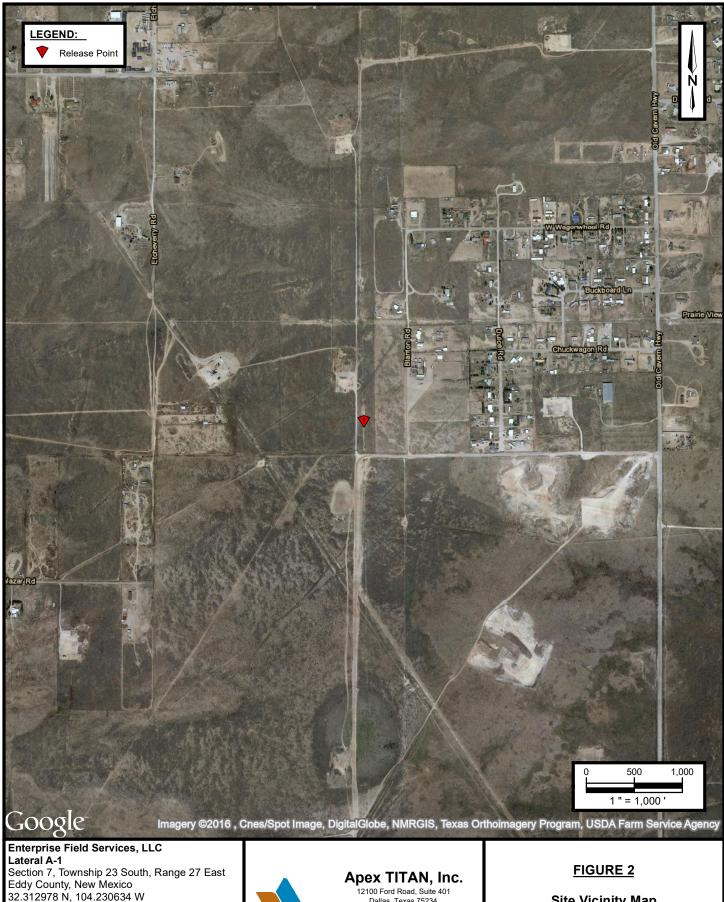


APPENDIX A

Figures



Z\Dallas South\Drafting\Midland\2015\7250715105\Figure 1.mxd Modified 10/5/2016 by JSimpson NAD 1983 2011 StatePlane New Mexico East FIPS 3001 Ft US Coordinate System



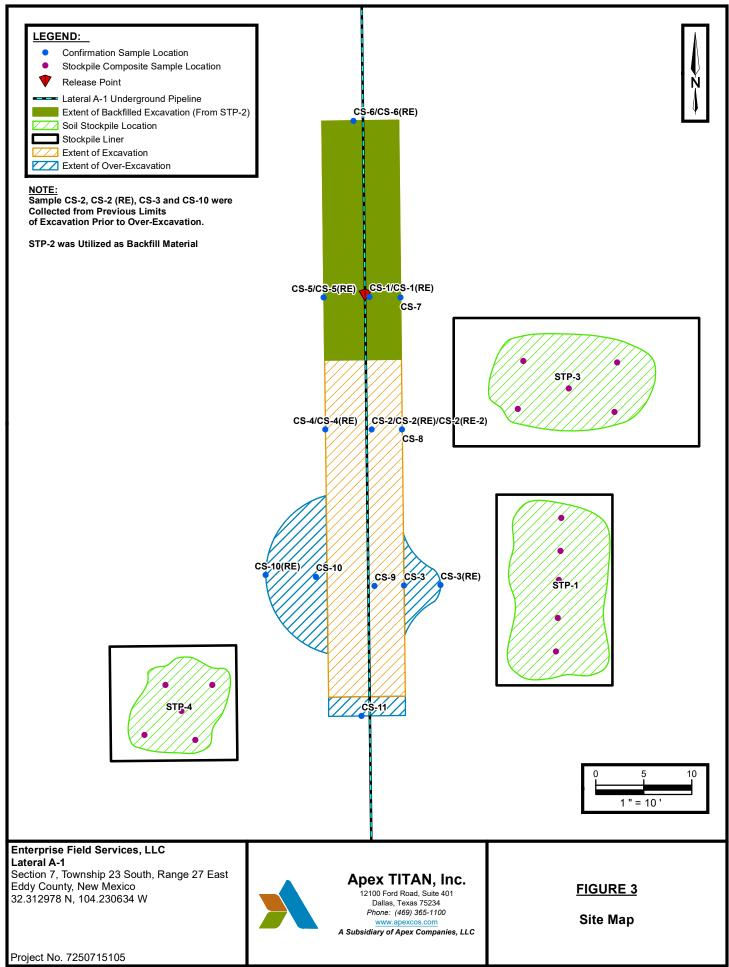
Project No. 7250715105

Apex TITAN, Inc. 12100 Ford Road, Suite 401 Dallas, Texas 75234 Phone: (469) 365-1100 .com A Subsidiary of Apex Companies, LLC

Site Vicinity Map

Service Layer Credits: Esri, HERE, DeLorme, MapmyIndia, © OpenStreetMap contributors, Aerial Photograph March 2016

P:\Drafting\Midland\2015\7250715105\Figure 2.mxd Modified 10/5/2016 by JSimpson NAD 1983 2011 StatePlane New Mexico East FIPS 3001 Ft US Coordinate System



P:\Drafting\Midland\2015\7250715105\Figure 3.mxd Modified 10/5/2016 by JSimpson NAD 1983 2011 StatePlane New Mexico East FIPS 3001 Ft US Coordinate System



APPENDIX B

Photo Documentation



View of initial excavation facing south



View of initial excavation facing north



View of initial excavation facing southeast in the vicinity of the release point



View of final excavation facing south



View of deeper portions of the final excavation facing southeast



View of final excavation facing north





APPENDIX C

Tables



					TABLE 1						
SOIL SAMPLE ANALYTICAL RESULTS Lateral A-1											
Sample I.D.	Sample Date	Sample Depth (feet BGS)	Benzene (mg/Kg)	Toluene (mg/Kg)	Ethylbenzene (mg/Kg)	Xylenes (mg/Kg)	BTEX (mg/Kg)	TPH GRO (mg/Kg)	TPH DRO (mg/Kg)	Total TPH (mg/Kg)	Chlorid (mg/K
ew Mexico Oil Conservation Division (NMOCD) Recomended Remediation Action Levels (RRALs) (Total Ranking Score: 10) New Mexico Oil Conservation Division (NMOCD) Recommended Remediation Action Level 10 NE NE 50 NE NE 1,000 500											
			EXCAVAT	ION CONFIRM	ATION SAMPLE A		SULTS				
CS-1	12/4/2015	4	<0.000990	<0.00198	<0.000990	<0.000990	<0.000990	<15.0	<15.0	<15.0	43.1
CS-1 (RE)	4/13/2016	5	<0.00150	<0.00200	<0.00200	<0.00200	<0.00150	<15.0	<15.0	<15.0	30.7
CS-2	12/4/2015	4	0.367	11.0	3.78	47.7	62.9	1,720	217	2,020	714
CS-2 (RE)	4/13/2016	5	<0.00149	<0.00199	<0.00199	0.00443	0.00433	<15.0	<15.0	<15.0	1,37
CS-2 (RE-2)	6/23/2016	10	NS	NS	NS	NS	NS	NS	NS	NS	41
CS-3	12/4/2015	3	<0.000998	0.00225	<0.000998	0.00661	0.00886	<15.0	<15.0	<15.0	95.
CS-3 (RE)	4/13/2016	4	<0.00150	0.113	0.0386	0.712	0.864	80.4	<15.0	80.4	18
CS-4	12/4/2015	3	<0.000990	<0.00198	<0.000990	0.00400	0.00400	<15.0	<15.0	<15.0	4.0
CS-4 (RE)	4/13/2016	4	<0.00149	<0.00199	<0.00199	<0.00199	<0.00149	<15.0	<15.0	<15.0	5.3
CS-5	12/4/2015	3	<0.00100	0.0102	<0.00100	0.0358	0.0460	<15.0	<15.0	<15.0	10.
CS-5 (RE)	4/13/2016	4	<0.00150	<0.00200	<0.00200	<0.00200	<0.00150	<15.0	<15.0	<15.0	6.4
CS-6	12/4/2015	3	<0.00172	<0.00345	<0.00172	<0.00172	<0.00172	<14.9	<14.9	<14.9	3.7
CS-6 (RE)	4/13/2016	4	<0.00149	<0.00198	<0.00198	<0.00198	<0.00149	<15.0	<15.0	<15.0	90.
CS-7	4/13/2016	4	<0.00150	<0.00200	<0.00200	<0.00200	<0.00150	<15.0	<15.0	<15.0	30
CS-8	4/13/2016	4	<0.00149	<0.00199	<0.00199	<0.00199	<0.00149	<15.0	<15.0	<15.0	44
CS-9	4/13/2016	6	<0.00150	<0.00200	<0.00200	<0.00200	<0.00150	<14.9	<14.9	<14.9	51.
CS-10	4/13/2016	4	0.0217	0.0262	<0.00200	0.0115	0.0594	29.4	<15.0	29.4	64
CS-10(RE)	6/23/2016	4	NS	NS	NS	NS	NS	NS	NS	NS	45.
CS-11	4/13/2016	4	0.00599	0.0216	<0.00198	0.0162	0.0438	15.2	<15.0	15.2	29
			ŝ	STOCKPILE SA	MPLE ANALYTIC	AL RESULTS					
STP-1	12/4/2015	NA	15.1	79.5	9.77	114	218	11,600	1,180	12,800	1,86
317-1	4/13/2016	NA	<0.00149	0.0278	<0.00199	0.103	0.131	85.1	592	667	2,86
STP-1 (RE)	6/23/2016	NA	<0.00150	0.0363	0.0162	0.188	0.241	46.5	106	153	1,9 1
STP-2	12/4/2015	NA	9.23	74.1	9.76	112	205	9,830	174	10,000	72
317-2	4/13/2016	NA	<0.00150	<0.0200	<0.0200	<0.0200	<0.00150	<15.0	<15.0	<15.0	23 [,]
STP-3	6/23/2016	NA	<0.0150	<0.0200	0.127	4.14	4.27	213	22.0	235	724
STP-4	6/23/2016	NA	<0.0750	14.5	3.67	49.8	68.0	1.860	699	2,560	1,93

- indicates overexcavation and/or resample

mg/Kg- milligrams per Kilogram

NE - Not Established

NA - Not Applicable

BGS - below ground surface



APPENDIX D

Laboratory Analytical Reports & Chain of Custody Documentation

Analytical Report 520627

for APEX/Titan

Project Manager: Karolanne Toby

Lateral A-1

7250715105

08-DEC-15

Collected By: Client





12600 West I-20 East Odessa, Texas 79765

Xenco-Houston (EPA Lab code: TX00122): Texas (T104704215-15-19), Arizona (AZ0765), Florida (E871002), Louisiana (03054) Oklahoma (9218)

Xenco-Atlanta (EPA Lab Code: GA00046): Florida (E87429), North Carolina (483), South Carolina (98015), Kentucky (85), DoD (L10-135) Texas (T104704477), Louisiana (04176), USDA (P330-07-00105)

> Xenco-Lakeland: Florida (E84098) Xenco-Odessa (EPA Lab code: TX00158): Texas (T104704400-TX) Xenco-Dallas (EPA Lab code: TX01468): Texas (T104704295-TX) Xenco Phoenix (EPA Lab Code: AZ00901): Arizona(AZ0757) Xenco-Phoenix Mobile (EPA Lab code: AZ00901): Arizona (AZM757) Xenco Tucson (EPA Lab code:AZ000989): Arizona (AZ0758)



08-DEC-15



Project Manager: **Karolanne Toby APEX/Titan** 505 N. Big Spring Ste. 301 A Midland, TX 79701

Reference: XENCO Report No(s): **520627** Lateral A-1 Project Address: TX and NM

Karolanne Toby:

We are reporting to you the results of the analyses performed on the samples received under the project name referenced above and identified with the XENCO Report Number(s) 520627. All results being reported under this Report Number apply to the samples analyzed and properly identified with a Laboratory ID number. Subcontracted analyses are identified in this report with either the NELAC certification number of the subcontract lab in the analyst ID field, or the complete subcontracted report attached to this report.

Unless otherwise noted in a Case Narrative, all data reported in this Analytical Report are in compliance with NELAC standards. The uncertainty of measurement associated with the results of analysis reported is available upon request. Should insufficient sample be provided to the laboratory to meet the method and NELAC Matrix Duplicate and Matrix Spike requirements, then the data will be analyzed, evaluated and reported using all other available quality control measures.

The validity and integrity of this report will remain intact as long as it is accompanied by this letter and reproduced in full, unless written approval is granted by XENCO Laboratories. This report will be filed for at least 5 years in our archives after which time it will be destroyed without further notice, unless otherwise arranged with you. The samples received, and described as recorded in Report No. 520627 will be filed for 60 days, and after that time they will be properly disposed without further notice, unless otherwise arranged with you. We reserve the right to return to you any unused samples, extracts or solutions related to them if we consider so necessary (e.g., samples identified as hazardous waste, sample sizes exceeding analytical standard practices, controlled substances under regulated protocols, etc).

We thank you for selecting XENCO Laboratories to serve your analytical needs. If you have any questions concerning this report, please feel free to contact us at any time.

Respectfully,

Huns Hoah

Kelsey Brooks Project Manager

Recipient of the Prestigious Small Business Administration Award of Excellence in 1994. Certified and approved by numerous States and Agencies. A Small Business and Minority Status Company that delivers SERVICE and QUALITY

Houston - Dallas - Odessa - San Antonio - Tampa - Lakeland - Atlanta - Phoenix - Oklahoma - Latin America







APEX/Titan, Midland, TX

Lateral A-1

Sample Id

Matrix

Date Collected

Sample Depth Lab Sa

Lab Sample Id



CASE NARRATIVE



Client Name: APEX/Titan Project Name: Lateral A-1

 Project ID:
 7250715105

 Work Order Number(s):
 520627

 Report Date:
 08-DEC-15

 Date Received:
 12/04/2015

Sample receipt non conformances and comments:

Sample receipt non conformances and comments per sample:

None



Project Id:7250715105Contact:Karolanne TobyProject Location:TX and NM

Certificate of Analysis Summary 520627

APEX/Titan, Midland, TX Project Name: Lateral A-1



Date Received in Lab:Fri Dec-04-15 05:41 pmReport Date:08-DEC-15Project Manager:Kelsey Brooks

	Lab Id:	520627-001		520627-002		520627-003		520627-004		520627-005		520627-006	
			/01										
Analysis Requested	Field Id:	CS-1		CS-2		CS-3		CS-4		CS-6		CS-5	
inalysis nequested	Depth:	4 ft		4 ft		3 ft		3 ft		3 ft		3 ft	
	Matrix:	SOIL		SOIL		SOIL	_	SOIL		SOIL	,	SOIL	
	Sampled:	Dec-04-15	13:15	Dec-04-15	13:17	Dec-04-15	13:24	Dec-04-15	13:43	Dec-04-15	14:01	Dec-04-15 13:45	
BTEX by EPA 8021B	Extracted:	Dec-07-15	09:00	Dec-07-15	09:00	Dec-07-15	09:00	Dec-07-15 09:00		Dec-07-15	09:00	Dec-07-15 09:00	
	Analyzed:	Dec-07-15	10:47	Dec-07-15	17:00	Dec-07-15	11:04	Dec-07-15	11:20	Dec-07-15	14:13	Dec-07-15 11:53	
	Units/RL:	mg/kg	RL	mg/kg	RL	mg/kg	RL	mg/kg	RL	mg/kg	RL	mg/kg	RL
Benzene		ND	0.000990	0.367	0.0998	ND	0.000998	ND	0.000990	ND	0.00172	ND	0.00100
Toluene		ND	0.00198	11.0	0.200	0.00225	0.00200	ND	0.00198	ND	0.00345	0.0102	0.00200
Ethylbenzene		ND	0.000990	3.78	0.0998	ND	0.000998	ND	0.000990	ND	0.00172	ND	0.00100
m,p-Xylenes		ND	0.00198	39.2	0.200	0.00516	0.00200	ND	0.00198	ND	0.00345	0.0293	0.00200
o-Xylene		ND	0.000990	8.51	0.0998	0.00145	0.000998	0.00400	0.000990	ND	0.00172	0.00648	0.00100
Total Xylenes		ND	0.000990	47.7	0.0998	0.00661	0.000998	0.00400	0.000990	ND	0.00172	0.0358	0.00100
Total BTEX		ND	0.000990	62.9	0.0998	0.00886	0.000998	0.00400	0.000990	ND	0.00172	0.0460	0.00100
Inorganic Anions by EPA 300/300.1	Extracted:	Dec-07-15	10:00	Dec-07-15 10:00		Dec-07-15 10:00		Dec-07-15 10:00		Dec-07-15 10:00		Dec-07-15 10:00	
	Analyzed:	Dec-07-15	15:19	Dec-07-15 16:05		Dec-07-15 16:27 Dec-07-15 16:5		16:50	Dec-07-15 17:13		Dec-07-15 17:36		
	Units/RL:	mg/kg	RL	mg/kg	RL	mg/kg	RL	mg/kg	RL	mg/kg	RL	mg/kg	RL
Chloride		43.1	10.0	714	40.0	95.6	10.0	4.08	2.00	3.78	2.00	10.1	2.00
TPH by SW 8015B	Extracted:	Dec-04-15	18:00	Dec-04-15	18:00	Dec-04-15 18:00		Dec-04-15 18:00		Dec-04-15 18:00		Dec-04-15 18:00	
	Analyzed:	Dec-05-15 17:29		Dec-05-15	18:01	Dec-05-15	18:40	Dec-05-15	19:14	Dec-05-15	19:48	Dec-05-15	20:28
	Units/RL:	mg/kg	RL	mg/kg	RL	mg/kg	RL	mg/kg	RL	mg/kg	RL	mg/kg	RL
C6-C10 Gasoline Range Hydrocarbons		ND	15.0	1720	15.0	ND	15.0	ND	15.0	ND	14.9	ND	15.0
C10-C28 Diesel Range Organics		ND	15.0	217	15.0	ND	15.0	ND	15.0	ND	14.9	ND	15.0
Total TPH		ND	15.0	2020	15.0	ND	15.0	ND	15.0	ND	14.9	ND	15.0

This analytical report, and the entire data package it represents, has been made for your exclusive and confidential use. The interpretations and results expressed throughout this analytical report represent the best judgment of XENCO Laboratories. XENCO Laboratories assumes no responsibility and makes no warranty to the end use of the data hereby presented. Our liability is limited to the amount invoiced for this work order unless otherwise agreed to in writing.

Houston - Dallas - San Antonio - Atlanta - Tampa - Boca Raton - Latin America - Odessa - Corpus Christi

Huns Boah

Kelsey Brooks Project Manager



Project Id:7250715105Contact:Karolanne TobyProject Location:TX and NM

Certificate of Analysis Summary 520627

APEX/Titan, Midland, TX Project Name: Lateral A-1



Date Received in Lab:Fri Dec-04-15 05:41 pmReport Date:08-DEC-15Project Manager:Kelsey Brooks

	Lab Id:	520627-0	007	520627-0	08		
Analysis Requested	Field Id:	STP-1		STP-2			
Thatysts Requested	Depth:						
	Matrix:	SOIL		SOIL			
	Sampled:	Dec-04-15	14:20	Dec-04-15 1	4:23		
BTEX by EPA 8021B	Extracted:	Dec-07-15	09:00	Dec-07-15 0	09:00		
	Analyzed:	Dec-07-15	17:16	Dec-08-15 1	2:47		
	Units/RL:	mg/kg	RL	mg/kg	RL		
Benzene		15.1	0.200	9.23	0.199		
Toluene		79.5	0.399	74.1	0.398		
Ethylbenzene		9.77	0.200	9.76	0.199		
m,p-Xylenes		88.0	0.399	89.4	0.398		
o-Xylene		25.7	0.200	22.6	0.199		
Total Xylenes		114	0.200	112	0.199		
Total BTEX		218	0.200	205	0.199		
Inorganic Anions by EPA 300/300.1	Extracted:	Dec-07-15	10:00	Dec-07-15 1	0:00		
	Analyzed:	Dec-07-15	18:44	Dec-07-15 1	9:06		
	Units/RL:	mg/kg	RL	mg/kg	RL		
Chloride		1860	100	722	40.0		
TPH by SW 8015B	Extracted:	Dec-04-15	18:00	Dec-04-15 1	8:00		
	Analyzed:	Dec-07-15 12:29		Dec-07-15 1	3:08		
	Units/RL:	mg/kg	RL	mg/kg	RL		
C6-C10 Gasoline Range Hydrocarbons		11600	75.0	9830	74.7		
C10-C28 Diesel Range Organics		1180	75.0	174	74.7		
Total TPH		12800	75.0	10000	74.7		

This analytical report, and the entire data package it represents, has been made for your exclusive and confidential use. The interpretations and results expressed throughout this analytical report represent the best judgment of XENCO Laboratories. XENCO Laboratories assumes no responsibility and makes no warranty to the end use of the data hereby presented. Our liability is limited to the amount invoiced for this work order unless otherwise agreed to in writing.

Houston - Dallas - San Antonio - Atlanta - Tampa - Boca Raton - Latin America - Odessa - Corpus Christi

Huns Roah

Kelsey Brooks Project Manager



Flagging Criteria



- X In our quality control review of the data a QC deficiency was observed and flagged as noted. MS/MSD recoveries were found to be outside of the laboratory control limits due to possible matrix /chemical interference, or a concentration of target analyte high enough to affect the recovery of the spike concentration. This condition could also affect the relative percent difference in the MS/MSD.
- **B** A target analyte or common laboratory contaminant was identified in the method blank. Its presence indicates possible field or laboratory contamination.
- **D** The sample(s) were diluted due to targets detected over the highest point of the calibration curve, or due to matrix interference. Dilution factors are included in the final results. The result is from a diluted sample.
- E The data exceeds the upper calibration limit; therefore, the concentration is reported as estimated.
- **F** RPD exceeded lab control limits.
- J The target analyte was positively identified below the quantitation limit and above the detection limit.
- U Analyte was not detected.
- L The LCS data for this analytical batch was reported below the laboratory control limits for this analyte. The department supervisor and QA Director reviewed data. The samples were either reanalyzed or flagged as estimated concentrations.
- **H** The LCS data for this analytical batch was reported above the laboratory control limits. Supporting QC Data were reviewed by the Department Supervisor and QA Director. Data were determined to be valid for reporting.
- **K** Sample analyzed outside of recommended hold time.
- JN A combination of the "N" and the "J" qualifier. The analysis indicates that the analyte is "tentatively identified" and the associated numerical value may not be consistent with the amount actually present in the environmental sample.
- ** Surrogate recovered outside laboratory control limit.
- **BRL** Below Reporting Limit.
- RL Reporting Limit

MDL Method Detection Limit	SDL Sample Detection Limit	LOD Limit of Detection
PQL Practical Quantitation Limit	MQL Method Quantitation Limit	LOQ Limit of Quantitation

- **DL** Method Detection Limit
- NC Non-Calculable
- + NELAC certification not offered for this compound.
- * (Next to analyte name or method description) = Outside XENCO's scope of NELAC accreditation

Recipient of the Prestigious Small Business Administration Award of Excellence in 1994.

Certified and approved by numerous States and Agencies.

A Small Business and Minority Status Company that delivers SERVICE and QUALITY

Houston - Dallas - San Antonio - Atlanta - Midland/Odessa - Tampa/Lakeland - Phoenix - Latin America

4143 Greenbriar Dr, Stafford, TX 77477
9701 Harry Hines Blvd , Dallas, TX 75220
5332 Blackberry Drive, San Antonio TX 78238
2505 North Falkenburg Rd, Tampa, FL 33619
12600 West I-20 East, Odessa, TX 79765
6017 Financial Drive, Norcross, GA 30071
3725 E. Atlanta Ave, Phoenix, AZ 85040

(214) 902 0300	(214) 351-9139
(210) 509-3334	(210) 509-3335
(813) 620-2000	(813) 620-2033
(432) 563-1800	(432) 563-1713
(770) 449-8800	(770) 449-5477
(602) 437-0330	

Phone

(281) 240-4200

Fax

(281) 240-4280



Form 2 - Surrogate Recoveries

Project Name: Lateral A-1

Work Orders : 520627,

Project ID: 7250715105

* Surrogate outside of Laboratory QC limits

** Surrogates outside limits; data and surrogates confirmed by reanalysis

*** Poor recoveries due to dilution

Surrogate Recovery [D] = 100 * A / B

All results are based on MDL and validated for QC purposes.



Project Name: Lateral A-1



Work Order #: 520627

Project ID: 7250715105

Relative Percent Difference RPD = $200^{*}|(C-F)/(C+F)|$ Blank Spike Recovery [D] = $100^{*}(C)/[B]$ Blank Spike Duplicate Recovery [G] = $100^{*}(F)/[E]$ All results are based on MDL and Validated for QC Purposes



Form 3 - MS Recoveries Project Name: Lateral A-1



Project ID: 7250715105

Matrix Spike Percent Recovery [D] = 100*(C-A)/BRelative Percent Difference [E] = 200*(C-A)/(C+B)All Results are based on MDL and Validated for QC Purposes

BRL - Below Reporting Limit



Work Order # : 520627

Form 3 - MS / MSD Recoveries

Project Name: Lateral A-1



Project ID: 7250715105

Matrix Spike Percent Recovery $[D] = 100^{*}(C-A)/B$ Relative Percent Difference RPD = $200^{*}|(C-F)/(C+F)|$ Matrix Spike Duplicate Percent Recovery [G] = 100*(F-A)/E

ND = Not Detected, J = Present Below Reporting Limit, B = Present in Blank, NR = Not Requested, I = Interference, NA = Not Applicable N = See Narrative, EQL = Estimated Quantitation Limit, NC = Non Calculable - Sample amount is > 4 times the amount spiked.

Matrix Container Relinguished by (Signature) Relinquished by (Signature) Relinquished by (Signature) Relinquished by (Signature) Turn around time 4 Matrix Sampler's Name 7250715105 Proj. No Project Manager Office Location Midlay 1201010 APEX They !! Date à ĩ WW - Wastewater VOA - 40 ml vial 1345 1315 1420 X 1324 1317 1423 X 1401 393 Time Normal Project Name 00Ea <u>م</u>-ه-25% Rush Naswane Date: Date: Date Date; W - Water S - Soil SD - Solid A/G - Amber / Or Glass 1 Liter CS-6 Identifying Marks of Sample(s) STP-, -50 STP-2 CJ-2 5-3 5-5 65-4 Time: -4-D 50% Rush Dr 00% Rush Time: Time: Time: Sampler's Signature Phone: PO/SO #: Contact: Address: Laboratory: Received by: (Sigperure) Received by: (Signature) Received by: (Signature) Received by/(Signature) Net Start Depth L - Liquid A - Air Bag 250 ml - Glass wide mouth Cy. a ĩ End S W 1 1 5 Depth VOA No/Type of Containers A/G 1 Lt. 250 ml Date: Date: Date: Glass Jar C - Charcoal tube P/O - Plastic or other P/0 HT ;H BTOX SOZIB TPH GROJORO Chilocide X Time: REQUESTED ANALYSIS Time: Time: SL - sludge NOTES: XNM samples to O - Oil CHAIN OF CUSTODY RECORD 510627 Lab Sample ID (Lab Use Only) Page. Lab use only Due Date: when received (C°): 3 Temp. of coolers N ω þ. 4

Apex TITAN, Inc. • 505 N. Big Springs Drive, Suite 301A • Midland, Texas 79701 • Office: 432-695-6016





Client: APEX/Titan

XENCO Laboratories Prelogin/Nonconformance Report- Sample Log-In



Client: APEX/Titan	Acceptable Temperature Range: 0 - 6 degC Air and Metal samples Acceptable Range: Ambient Temperature Measuring device used :					
Date/ Time Received: 12/04/2015 05:41:00 PM						
Work Order #: 520627						
Sample Recei	ot Checklist Comments					
#1 *Temperature of cooler(s)?	3.2					
#2 *Shipping container in good condition?	Yes					
#3 *Samples received on ice?	Yes					
#4 *Custody Seals intact on shipping container/ cooler?	N/A					
#5 Custody Seals intact on sample bottles?	N/A					
#6 *Custody Seals Signed and dated?	N/A					
#7 *Chain of Custody present?	Yes					
#8 Sample instructions complete on Chain of Custody?	Yes					
#9 Any missing/extra samples?	No					
#10 Chain of Custody signed when relinquished/ received?	Yes					
#11 Chain of Custody agrees with sample label(s)?	Yes					
#12 Container label(s) legible and intact?	Yes					
#13 Sample matrix/ properties agree with Chain of Custody?	Yes					
#14 Samples in proper container/ bottle?	Yes					
#15 Samples properly preserved?	Yes					
#16 Sample container(s) intact?	Yes					
#17 Sufficient sample amount for indicated test(s)?	Yes					
#18 All samples received within hold time?	Yes					
#19 Subcontract of sample(s)?	Νο					
#20 VOC samples have zero headspace (less than 1/4 inch b	oubble)? N/A					
#21 <2 for all samples preserved with HNO3,HCL, H2SO4? E samples for the analysis of HEM or HEM-SGT which are verifi analysts.	•					
#22 >10 for all samples preserved with NaAsO2+NaOH, ZnA	c+NaOH? N/A					

* Must be completed for after-hours delivery of samples prior to placing in the refrigerator

Analyst:

PH Device/Lot#:

Date: 12/04/2015

Checklist completed by: Carley Owens Checklist reviewed by: Kelsey Brooks

Date: 12/07/2015

Analytical Report 528471

for APEX/Titan

Project Manager: Karolanne Toby

Lateral A-1

7250715105

25-APR-16

Collected By: Client





1211 W. Florida Ave, Midland TX 79701

Xenco-Houston (EPA Lab code: TX00122): Texas (T104704215-15-19), Arizona (AZ0765), Florida (E871002), Louisiana (03054) Oklahoma (9218)

Xenco-Dallas (EPA Lab code: TX01468): Texas (T104704295) Xenco-Odessa (EPA Lab code: TX00158): Texas (T104704400) Xenco-San Antonio: Texas (T104704534-15-1) Xenco Phoenix (EPA Lab Code: AZ00901): Arizona (AZ0757) Xenco-Phoenix Mobile (EPA Lab code: AZ00901): Arizona (AZM757) Xenco-Atlanta (EPA Lab Code: GA00046): Florida (E87429), North Carolina (483), South Carolina (98015), Kentucky (85), DoD (L10-135) Texas (T104704477), Louisiana (04176), USDA (P330-07-00105)

Xenco-Lakeland: Florida (E84098)



25-APR-16



Project Manager: **Karolanne Toby APEX/Titan** 505 N. Big Spring Ste. 301 A Midland, TX 79701

Reference: XENCO Report No(s): **528471** Lateral A-1 Project Address: NM

Karolanne Toby:

We are reporting to you the results of the analyses performed on the samples received under the project name referenced above and identified with the XENCO Report Number(s) 528471. All results being reported under this Report Number apply to the samples analyzed and properly identified with a Laboratory ID number. Subcontracted analyses are identified in this report with either the NELAC certification number of the subcontract lab in the analyst ID field, or the complete subcontracted report attached to this report.

Unless otherwise noted in a Case Narrative, all data reported in this Analytical Report are in compliance with NELAC standards. The uncertainty of measurement associated with the results of analysis reported is available upon request. Should insufficient sample be provided to the laboratory to meet the method and NELAC Matrix Duplicate and Matrix Spike requirements, then the data will be analyzed, evaluated and reported using all other available quality control measures.

The validity and integrity of this report will remain intact as long as it is accompanied by this letter and reproduced in full, unless written approval is granted by XENCO Laboratories. This report will be filed for at least 5 years in our archives after which time it will be destroyed without further notice, unless otherwise arranged with you. The samples received, and described as recorded in Report No. 528471 will be filed for 60 days, and after that time they will be properly disposed without further notice, unless otherwise arranged with you. We reserve the right to return to you any unused samples, extracts or solutions related to them if we consider so necessary (e.g., samples identified as hazardous waste, sample sizes exceeding analytical standard practices, controlled substances under regulated protocols, etc).

We thank you for selecting XENCO Laboratories to serve your analytical needs. If you have any questions concerning this report, please feel free to contact us at any time.

Respectfully,

Huns Hoah

Kelsey Brooks Project Manager

Recipient of the Prestigious Small Business Administration Award of Excellence in 1994. Certified and approved by numerous States and Agencies. A Small Business and Minority Status Company that delivers SERVICE and QUALITY

Houston - Dallas - Odessa - San Antonio - Tampa - Lakeland - Atlanta - Phoenix - Oklahoma - Latin America



Sample Cross Reference 528471



APEX/Titan, Midland, TX

Lateral A-1

Sample Id	Matrix	Date Collected	Sample Depth	Lab Sample Id
CS-1 (RE)	S	04-13-16 09:40	- 5 ft	528471-001
CS-4 (RE)	S	04-13-16 09:46	- 4 ft	528471-002
CS-5 (RE)	S	04-13-16 09:48	- 4 ft	528471-003
CS-6 (RE)	S	04-13-16 09:50	- 4 ft	528471-004
CS-7	S	04-13-16 09:52		528471-005
CS-8	S	04-13-16 09:54		528471-006
CS-9	S	04-13-16 10:00		528471-007
CS-2 (RE)	S	04-13-16 10:45		528471-008
CS-10	S	04-13-16 11:05		528471-009
CS-11	S	04-13-16 11:28		528471-010
CS-3 (RE)	S	04-13-16 11:37		528471-011
STP-1	S	04-13-16 12:05		528471-012
STP-2	S	04-13-16 12:10		528471-013



CASE NARRATIVE



Client Name: APEX/Titan Project Name: Lateral A-1

 Project ID:
 7250715105

 Work Order Number(s):
 528471

 Report Date:
 25-APR-16

 Date Received:
 04/13/2016

Sample receipt non conformances and comments:

Sample receipt non conformances and comments per sample:

None

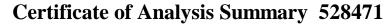
Analytical non conformances and comments:

Batch: LBA-992563 BTEX by EPA 8021B Surrogate 4-Bromofluorobenzene recovered above QC limits. Matrix interferences is suspected; Samples affected are: 528471-001 S,528471-001 SD,

Surrogate recovery was above laboratory and method acceptance limits. No target analytes were detected in the sample. Samples affected are: 528471-001,528471-005.



Project Id:7250715105Contact:Karolanne TobyProject Location:NM



APEX/Titan, Midland, TX Project Name: Lateral A-1 TNI PACCREDUE

Date Received in Lab:Wed Apr-13-16 04:50 pmReport Date:25-APR-16Project Manager:Kelsey Brooks

Total TPH		ND	15.0	ND	15.0	ND	15.0	ND	15.0	ND	15.0	ND	15.0	
C10-C28 Diesel Range Hydrocarbons		ND	15.0	ND	15.0	ND	15.0	ND	15.0	ND	15.0	ND	15.0	
C6-C10 Gasoline Range Hydrocarbons		ND	15.0	ND	15.0	ND	15.0	ND	15.0	ND	15.0	ND	15.0	
	Units/RL:	mg/kg	RL	mg/kg	RL	mg/kg	RL	mg/kg	RL	ng/kg	RL	mg/kg	RL	
	Analyzed:	Apr-14-16 18:59		Apr-15-16 05:57		Apr-14-16 20:40		Apr-14-16 21:05		Apr-14-16 21:29		Apr-14-16 21:55		
TPH by SW 8015B	Extracted:	Apr-14-16 14:00		Apr-14-16 14:00		Apr-14-16 14:00		Apr-14-16 14:00		Apr-14-16 14:00		Apr-14-16 14:00		
Chloride		30.7	10.0	5.37	2.00	6.48	2.00	90.5	10.0	305	20.0	441	20.0	
	Units/RL:	mg/kg	RL	mg/kg	RL	mg/kg	RL	mg/kg	RL	mg/kg	RL	mg/kg	RL	
	Analyzed:	Apr-22-16 14:21		Apr-22-16 15:22		Apr-22-16 15:42		Apr-22-16 16:02		Apr-22-16 16:23		Apr-22-16 17:23		
Inorganic Anions by EPA 300/300.1	Extracted:	Apr-22-16 09:00		Apr-22-16 09:00		Apr-22-16 09:00		Apr-22-16 09:00		Apr-22-16 09:00		Apr-22-16 09:00		
Total BTEX		ND	0.00150	ND	0.00149	ND	0.00150	ND	0.00149	ND	0.00150	ND	0.00149	
Total Xylenes		ND	0.00200	ND	0.00199	ND	0.00200	ND	0.00198	ND	0.00200	ND	0.00199	
o-Xylene		ND	0.00299	ND	0.00298	ND	0.00300	ND	0.00298	ND	0.00299	ND	0.00298	
m,p-Xylenes		ND	0.00200	ND	0.00199	ND	0.00200	ND	0.00198	ND	0.00200	ND	0.00199	
Ethylbenzene		ND	0.00200	ND	0.00199	ND	0.00200	ND	0.00198	ND	0.00200	ND	0.00199	
Toluene		ND	0.00200	ND	0.00199	ND	0.00200	ND	0.00198	ND	0.00200	ND	0.00199	
Benzene		ND	0.00150	ND	0.00149	ND	0.00150	ND	0.00149	ND	0.00150	ND	0.00149	
	Units/RL:	mg/kg	RL	mg/kg	RL	mg/kg	RL	mg/kg	RL	mg/kg	RL	mg/kg	RL	
	Analyzed:	Apr-15-16	12:03	3 Apr-15-16 1		Apr-14-16 17:59		Apr-15-16 12:36		Apr-15-16 12:53		Apr-15-16 13:09		
BTEX by EPA 8021B	Extracted:		Apr-14-16 13:30		Apr-14-16 13:30		Apr-14-16 13:30		Apr-14-16 13:30		Apr-14-16 13:30		Apr-14-16 13:30	
	Sampled:	<i>d:</i> Apr-13-16 09:40		Apr-13-16 09:46		Apr-13-16 09:48		Apr-13-16 09:50		Apr-13-16 09:52		Apr-13-16 09:54		
	Matrix:	SOIL		SOIL		SOIL		SOIL		SOIL		SOIL		
Analysis Requested	Depth:	5 ft		4 ft		4 ft		4 ft						
	Field Id:	CS-1 (RE)		CS-4 (RE)		CS-5 (RE)		CS-6 (RE)		CS-7		CS-8		
	Lab Id:	528471-001		528471-002		528471-003		528471-004		528471-005		528471-006		

This analytical report, and the entire data package it represents, has been made for your exclusive and confidential use. The interpretations and results expressed throughout this analytical report represent the best judgment of XENCO Laboratories. XENCO Laboratories assumes no responsibility and makes no warranty to the end use of the data hereby presented. Our liability is limited to the amount invoiced for this work order unless otherwise agreed to in writing.

Houston - Dallas - San Antonio - Atlanta - Tampa - Boca Raton - Latin America - Odessa - Corpus Christi

Huns Roah

Kelsey Brooks Project Manager



Project Id:7250715105Contact:Karolanne TobyProject Location:NM

Certificate of Analysis Summary 528471

APEX/Titan, Midland, TX

Project Name: Lateral A-1



Date Received in Lab:Wed Apr-13-16 04:50 pmReport Date:25-APR-16Project Manager:Kelsey Brooks

	Lab Id:	528471-	007	528471-	008	528471-	009	528471-	010	528471-	011	528471-0	012
	Field Id:	CS-9)	CS-2 (F	E)	CS-10)	CS-1	1	CS-3 (F	RE)	STP-1	1
Analysis Requested	Depth:			,	,					,	<i>,</i>		
	Matrix:	SOIL		SOIL		SOIL	,	SOIL		SOIL	_	SOIL	,
	Sampled:	Apr-13-16	10:00	Apr-13-16	10:45	Apr-13-16	11:05	Apr-13-16	11:28	Apr-13-16	11:37	Apr-13-16	12:05
BTEX by EPA 8021B	Extracted:	Apr-14-16	13:30	Apr-14-16	13:30								
Analyzed:		Apr-14-16	19:04	Apr-14-16	19:21	Apr-15-16	13:26	Apr-15-16	13:42	Apr-15-16	13:59	Apr-14-16	
	Units/RL:	mg/kg	RL	mg/kg	RL								
Benzene		ND	0.00150	ND	0.00149	0.0217	0.00150	0.00599	0.00149	ND	0.00150	ND	0.00149
Toluene		ND	0.00200	ND	0.00199	0.0262	0.00200	0.0216	0.00198	0.113	0.00200	0.0278	0.00199
Ethylbenzene		ND	0.00200	ND	0.00199	ND	0.00200	ND	0.00198	0.0386	0.00200	ND	0.00199
m,p-Xylenes		ND	0.00200	0.00443	0.00199	0.0115	0.00200	0.0125	0.00198	0.556	0.00200	0.0511	0.00199
o-Xylene		ND	0.00299	ND	0.00298	ND	0.00299	0.00366	0.00298	0.156	0.00299	0.0521	0.00298
Total Xylenes		ND	0.00200	0.00443	0.00199	0.0115	0.00200	0.0162	0.00198	0.712	0.00200	0.103	0.00199
Total BTEX		ND	0.00150	0.00443	0.00149	0.0594	0.00150	0.0438	0.00149	0.864	0.00150	0.131	0.00149
Inorganic Anions by EPA 300/300.1	Extracted:	Apr-22-16	09:00	Apr-22-16	09:00								
	Analyzed:	Apr-22-16	17:44	Apr-22-16	18:04	Apr-22-16	18:24	Apr-22-16	18:44	Apr-22-16	19:05	Apr-22-16	20:05
	Units/RL:	mg/kg	RL	mg/kg	RL								
Chloride		51.8	10.0	1370	100	640	40.0	294	20.0	183	10.0	2860	200
TPH by SW 8015B	Extracted:	Apr-14-16	14:00	Apr-14-16	14:00								
	Analyzed:	Apr-14-16	22:20	Apr-14-16	22:45	Apr-14-16	23:10	Apr-14-16	23:35	Apr-15-16	00:27	Apr-15-16	07:14
	Units/RL:	mg/kg	RL	mg/kg	RL								
C6-C10 Gasoline Range Hydrocarbons		ND	14.9	ND	15.0	29.4	15.0	15.2	15.0	80.4	15.0	85.1	15.0
C10-C28 Diesel Range Hydrocarbons		ND	14.9	ND	15.0	ND	15.0	ND	15.0	ND	15.0	592	15.0
Total TPH		ND	14.9	ND	15.0	29.4	15.0	15.2	15.0	80.4	15.0	677	15.0

This analytical report, and the entire data package it represents, has been made for your exclusive and confidential use. The interpretations and results expressed throughout this analytical report represent the best judgment of XENCO Laboratories. XENCO Laboratories assumes no responsibility and makes no warranty to the end use of the data hereby presented. Our liability is limited to the amount invoiced for this work order unless otherwise agreed to in writing.

Houston - Dallas - San Antonio - Atlanta - Tampa - Boca Raton - Latin America - Odessa - Corpus Christi

Huns Roah

Kelsey Brooks Project Manager



Project Id:7250715105Contact:Karolanne TobyProject Location:NM

Certificate of Analysis Summary 528471

APEX/Titan, Midland, TX Project Name: Lateral A-1



Date Received in Lab:Wed Apr-13-16 04:50 pmReport Date:25-APR-16Project Manager:Kelsey Brooks

	Lab Id:	528471-013			
Analysis Dogwood of	Field Id:	STP-2			
Analysis Requested	Depth:				
	Matrix:	SOIL			
	Sampled:	Apr-13-16 12:10			
BTEX by EPA 8021B	Extracted:	Apr-14-16 13:30			
	Analyzed:	Apr-14-16 21:14			
	Units/RL:	mg/kg RL			
Benzene		ND 0.00150			
Toluene		ND 0.00200			
Ethylbenzene		ND 0.00200			
m,p-Xylenes		ND 0.00200			
o-Xylene		ND 0.00299			
Total Xylenes		ND 0.00200			
Total BTEX		ND 0.00150			
Inorganic Anions by EPA 300/300.1	Extracted:	Apr-22-16 09:00			
	Analyzed:	Apr-22-16 20:26			
	Units/RL:	mg/kg RL			
Chloride		231 10.0			
TPH by SW 8015B	Extracted:	Apr-14-16 14:00			
	Analyzed:	Apr-15-16 01:18			
	Units/RL:	mg/kg RL			
C6-C10 Gasoline Range Hydrocarbons		ND 15.0			
C10-C28 Diesel Range Hydrocarbons		ND 15.0			
Total TPH		ND 15.0			

This analytical report, and the entire data package it represents, has been made for your exclusive and confidential use. The interpretations and results expressed throughout this analytical report represent the best judgment of XENCO Laboratories. XENCO Laboratories assumes no responsibility and makes no warranty to the end use of the data hereby presented. Our liability is limited to the amount invoiced for this work order unless otherwise agreed to in writing.

Houston - Dallas - San Antonio - Atlanta - Tampa - Boca Raton - Latin America - Odessa - Corpus Christi

Huns Roah

Kelsey Brooks Project Manager



Flagging Criteria



- X In our quality control review of the data a QC deficiency was observed and flagged as noted. MS/MSD recoveries were found to be outside of the laboratory control limits due to possible matrix /chemical interference, or a concentration of target analyte high enough to affect the recovery of the spike concentration. This condition could also affect the relative percent difference in the MS/MSD.
- **B** A target analyte or common laboratory contaminant was identified in the method blank. Its presence indicates possible field or laboratory contamination.
- **D** The sample(s) were diluted due to targets detected over the highest point of the calibration curve, or due to matrix interference. Dilution factors are included in the final results. The result is from a diluted sample.
- E The data exceeds the upper calibration limit; therefore, the concentration is reported as estimated.
- **F** RPD exceeded lab control limits.
- J The target analyte was positively identified below the quantitation limit and above the detection limit.
- U Analyte was not detected.
- L The LCS data for this analytical batch was reported below the laboratory control limits for this analyte. The department supervisor and QA Director reviewed data. The samples were either reanalyzed or flagged as estimated concentrations.
- **H** The LCS data for this analytical batch was reported above the laboratory control limits. Supporting QC Data were reviewed by the Department Supervisor and QA Director. Data were determined to be valid for reporting.
- K Sample analyzed outside of recommended hold time.
- JN A combination of the "N" and the "J" qualifier. The analysis indicates that the analyte is "tentatively identified" and the associated numerical value may not be consistent with the amount actually present in the environmental sample.
- ** Surrogate recovered outside laboratory control limit.
- **BRL** Below Reporting Limit.
- RL Reporting Limit

MDL Method Detection Limit	SDL Sample Detection Limit	LOD Limit of Detection
PQL Practical Quantitation Limit	MQL Method Quantitation Limit	LOQ Limit of Quantitation

- **DL** Method Detection Limit
- NC Non-Calculable
- + NELAC certification not offered for this compound.
- * (Next to analyte name or method description) = Outside XENCO's scope of NELAC accreditation

Recipient of the Prestigious Small Business Administration Award of Excellence in 1994.

Certified and approved by numerous States and Agencies.

A Small Business and Minority Status Company that delivers SERVICE and QUALITY

Houston - Dallas - San Antonio - Atlanta - Midland/Odessa - Tampa/Lakeland - Phoenix - Latin America

	Phone	гах
4147 Greenbriar Dr, Stafford, TX 77477	(281) 240-4200	(281) 240-4280
9701 Harry Hines Blvd , Dallas, TX 75220	(214) 902 0300	(214) 351-9139
5332 Blackberry Drive, San Antonio TX 78238	(210) 509-3334	(210) 509-3335
1211 W Florida Ave, Midland, TX 79701	(432) 563-1800	(432) 563-1713
2525 W. Huntington Dr Suite 102, Tempe AZ 85282	(602) 437-0330	



Project Name: Lateral A-1

Lab Batch	#: 992563	Sample: 528471-003 / SMP	Batcl	h: 1 Matrix	: Soil		
Units:	mg/kg	Date Analyzed: 04/14/16 17:59	SU	RROGATE R	ECOVERY S	STUDY	
	BTEX	K by EPA 8021B	Amount Found [A]	True Amount [B]	Recovery %R	Control Limits %R	Flags
		Analytes			[D]		
1,4-Difluoro	obenzene		0.0303	0.0300	101	80-120	
4-Bromoflue	orobenzene		0.0302	0.0300	101	80-120	
Lab Batch	#: 992554	Sample: 528471-001 / SMP	Batcl	h: 1 Matrix	: Soil	<u> </u>	
Units:	mg/kg	Date Analyzed: 04/14/16 18:59	SU	RROGATE R	ECOVERY S	STUDY	
	TPH	I by SW 8015B	Amount Found [A]	True Amount [B]	Recovery %R [D]	Control Limits %R	Flags
1 Chlores et		Analytes	107	00.0		70.105	
1-Chlorooct			107	99.8	107	70-135	
o-Terphenyl		Sec. 529471.007 / SMD	55.0	49.9	110	70-135	
Lab Batch		Sample: 528471-007 / SMP	Batcl				
Units:	ts: mg/kg Date Analyzed: 04/14/16 19:04 SURROGATE RECOVERY STUDY						
	BTEX	K by EPA 8021B	Amount Found [A]	True Amount [B]	Recovery %R	Control Limits %R	Flags
		Analytes			[D]		
1,4-Difluoro	obenzene		0.0306	0.0300	102	80-120	
4-Bromoflu			0.0295	0.0300	98	80-120	
Lab Batch	#: 992563	Sample: 528471-008 / SMP	Batcl	h: 1 Matrix	: Soil		
Units:	mg/kg	Date Analyzed: 04/14/16 19:21	SU	RROGATE R	ECOVERY S	STUDY	
	BTEX	X by EPA 8021B Analytes	Amount Found [A]	True Amount [B]	Recovery %R [D]	Control Limits %R	Flags
1,4-Difluoro	benzene		0.0267	0.0300	89	80-120	
4-Bromoflue			0.0342	0.0300	114	80-120	
Lab Batch		Sample: 528471-003 / SMP	Batcl				
Units:	mg/kg	Date Analyzed: 04/14/16 20:40	SU	RROGATE R		STUDY	
	TPH	l by SW 8015B	Amount Found [A]	True Amount [B]	Recovery %R	Control Limits %R	Flags
		Analytes			[D]		
1-Chlorooct	ane		109	99.9	109	70-135	
o-Terphenyl			54.1	50.0	108	70-135	

* Surrogate outside of Laboratory QC limits

** Surrogates outside limits; data and surrogates confirmed by reanalysis

*** Poor recoveries due to dilution

Surrogate Recovery [D] = 100 * A / B



Project Name: Lateral A-1

Lab Batch #	#: 992563	Sample: 528471-012 / SMP	Batcl	h: 1 Matrix	: Soil		
Units:	mg/kg	Date Analyzed: 04/14/16 20:57	SU	RROGATE R	ECOVERY S	STUDY	
	BTEX	K by EPA 8021B	Amount Found [A]	True Amount [B]	Recovery %R	Control Limits %R	Flags
		Analytes			[D]		
1,4-Difluorol	benzene		0.0263	0.0300	88	80-120	
4-Bromofluo	orobenzene		0.0290	0.0300	97	80-120	
Lab Batch #	#: 992554	Sample: 528471-004 / SMP	Batel	h: 1 Matrix	: Soil		
Units:	mg/kg	Date Analyzed: 04/14/16 21:05	SU	RROGATE R	ECOVERY S	STUDY	
	TPH	I by SW 8015B	Amount Found [A]	True Amount [B]	Recovery %R [D]	Control Limits %R	Flags
1-Chloroocta		Analytes	105	00.0		70.125	
	ine		105	99.9	105	70-135	
o-Terphenyl Lab Batch #	4. 002562	Sample: 528471-013 / SMP	54.5 Batcl	50.0 h: 1 Matrix	109	70-135	
		-					
Units:	mg/kg	Date Analyzed: 04/14/16 21:14	SU	RROGATE R	ECOVERY S	STUDY	
	втех	K by EPA 8021B	Amount Found [A]	True Amount [B]	Recovery %R	Control Limits %R	Flags
		Analytes			[D]		
1,4-Difluorol	benzene		0.0298	0.0300	99	80-120	
4-Bromofluo			0.0302	0.0300	101	80-120	
Lab Batch #	#: 992554	Sample: 528471-005 / SMP	Batel	h: 1 Matrix	: Soil		
Units:	mg/kg	Date Analyzed: 04/14/16 21:29	SU	RROGATE R	ECOVERY S	STUDY	
	TPH	I by SW 8015B Analytes	Amount Found [A]	True Amount [B]	Recovery %R [D]	Control Limits %R	Flags
1-Chloroocta	nne	1111119 005	105	99.7	105	70-135	
o-Terphenyl			53.7	49.9	103	70-135	
Lab Batch #		Sample: 528471-006 / SMP	Batcl				
Units:	mg/kg	Date Analyzed: 04/14/16 21:55		RROGATE R		STUDY	
	TPH	I by SW 8015B	Amount Found [A]	True Amount [B]	Recovery %R	Control Limits %R	Flage
		Analytes			[D]		
1-Chloroocta	ane		110	99.8	110	70-135	
o-Terphenyl			58.3	49.9	117	70-135	

* Surrogate outside of Laboratory QC limits

** Surrogates outside limits; data and surrogates confirmed by reanalysis

*** Poor recoveries due to dilution

Surrogate Recovery [D] = 100 * A / B



Project Name: Lateral A-1

Lab Batch #:	992554	Sample: 528471-007 / SMP	Batc	h: 1 Matrix	: Soil		
Units:	mg/kg	Date Analyzed: 04/14/16 22:20	SU	JRROGATE R	ECOVERY S	STUDY	
	TPH	I by SW 8015B	Amount Found [A]	True Amount [B]	Recovery %R	Control Limits %R	Flags
		Analytes			[D]		
1-Chlorooctan	e		126	99.6	127	70-135	
o-Terphenyl			64.4	49.8	129	70-135	
Lab Batch #:	992554	Sample: 528471-008 / SMP	Batc	h: 1 Matrix	: Soil		
Units:	mg/kg	Date Analyzed: 04/14/16 22:45	SU	JRROGATE R	ECOVERY S	STUDY	
	TPH	I by SW 8015B Analytes	Amount Found [A]	True Amount [B]	Recovery %R [D]	Control Limits %R	Flags
1-Chlorooctan	e	Analytes	104	99.8	104	70-135	
o-Terphenyl	~		54.6	49.9	104	70-135	
Lab Batch #:	992554	Sample: 528471-009 / SMP	Batc			70-155	
Units:	mg/kg	Date Analyzed: 04/14/16 23:10		JRROGATE R		STUDY	
	TPH	I by SW 8015B	Amount Found [A]	True Amount [B]	Recovery %R	Control Limits %R	Flage
		Analytes	[-]	[-]	[D]	,	
1-Chlorooctan	e		107	99.8	107	70-135	
o-Terphenyl			55.7	49.9	112	70-135	
Lab Batch #:	992554	Sample: 528471-010 / SMP	Batc	h: 1 Matrix	: Soil		
Units:	mg/kg	Date Analyzed: 04/14/16 23:35	SU	JRROGATE R	ECOVERY S	STUDY	
	TPE	I by SW 8015B	Amount Found [A]	True Amount [B]	Recovery %R	Control Limits %R	Flags
		Analytes			[D]		
1-Chlorooctan	e		105	99.8	105	70-135	
o-Terphenyl			51.2	49.9	103	70-135	
Lab Batch #:	992554	Sample: 528471-011 / SMP	Batc	h: 1 Matrix	: Soil		
Units:	mg/kg	Date Analyzed: 04/15/16 00:27	SU	JRROGATE R	ECOVERY S	STUDY	
	TPE	I by SW 8015B	Amount Found [A]	True Amount [B]	Recovery %R	Control Limits %R	Flage
r		Analytes			[D]		
1-Chlorooctan	e		112	100	112	70-135	
o-Terphenyl			55.3	50.0	111	70-135	

* Surrogate outside of Laboratory QC limits

** Surrogates outside limits; data and surrogates confirmed by reanalysis

*** Poor recoveries due to dilution

Surrogate Recovery [D] = 100 * A / B



Project Name: Lateral A-1

	#: 992554	Sample: 528471-013 / SMP	Batc				
Units:	mg/kg	Date Analyzed: 04/15/16 01:18	SU	RROGATE R	ECOVERY S	STUDY	
	TPH	I by SW 8015B	Amount Found [A]	True Amount [B]	Recovery %R	Control Limits %R	Flags
		Analytes			[D]		
1-Chlorooct	ane		105	99.9	105	70-135	
o-Terpheny	l		54.8	50.0	110	70-135	
Lab Batch	#: 992554	Sample: 528471-002 / SMP	Batc	h: 1 Matrix	: Soil		
Units:	mg/kg	Date Analyzed: 04/15/16 05:57	SU	RROGATE R	ECOVERY S	STUDY	
	TPH	I by SW 8015B Analytes	Amount Found [A]	True Amount [B]	Recovery %R [D]	Control Limits %R	Flags
1-Chlorooct	000	Analytes	109	00.7		70-135	
o-Terpheny			108	99.7	108	70-135	
Lab Batch		Sample: 528471-012 / SMP	Batc			70-155	
Lab Batch Units:	mg/kg	Date Analyzed: 04/15/16 07:14					
Units:	iiig/Kg	Date Analyzed: 04/15/10 07.14	SU	RROGATE R	ECOVERY S	STUDY	
	TPH	I by SW 8015B	Amount Found [A]	True Amount [B]	Recovery %R	Control Limits %R	Flags
		Analytes			[D]		
1-Chlorooct	ane		118	99.7	118	70-135	
o-Terpheny	l		57.8	49.9	116	70-135	
Lab Batch	#: 992563	Sample: 528471-001 / SMP	Batc	h: 1 Matrix	: Soil		
Units:	mg/kg	Date Analyzed: 04/15/16 12:03	SU	RROGATE R	ECOVERY S	STUDY	
	BTEX	K by EPA 8021B	Amount Found [A]	True Amount [B]	Recovery %R	Control Limits %R	Flags
		Analytes			[D]		
1,4-Difluoro	obenzene		0.0349	0.0300	116	80-120	
4-Bromoflu			0.0490	0.0300	163	80-120	**
Lab Batch	#: 992563	Sample: 528471-002 / SMP	Batc	h: 1 Matrix	: Soil		
Units:	mg/kg	Date Analyzed: 04/15/16 12:20	SU	RROGATE R	ECOVERY S	STUDY	
	BTEX	K by EPA 8021B Analytes	Amount Found [A]	True Amount [B]	Recovery %R [D]	Control Limits %R	Flags
1,4-Difluor	benzene	4 mary 0.5	0.0315	0.0300	105	80-120	
4-Bromoflu			0.0315	0.0300	103	80-120	

* Surrogate outside of Laboratory QC limits

** Surrogates outside limits; data and surrogates confirmed by reanalysis

*** Poor recoveries due to dilution

Surrogate Recovery [D] = 100 * A / B



Project Name: Lateral A-1

Work Or Lab Batch	ders : 52847 #: 992563	1, Sample: 528471-004 / SMP	Bate		D: 7250715105 ix: Soil	5	
Units:	mg/kg	Date Analyzed: 04/15/16 12:36	SU	RROGATE	RECOVERYS	STUDY	
	BTEX	X by EPA 8021B	Amount Found [A]	True Amount [B]	Recovery %R	Control Limits %R	Flags
		Analytes			[D]		
1,4-Difluoro	benzene		0.0310	0.0300	103	80-120	
4-Bromoflue	orobenzene		0.0319	0.0300	106	80-120	
Lab Batch	#: 992563	Sample: 528471-005 / SMP	Batc	h: 1 Matri	ix: Soil		
Units:	mg/kg	Date Analyzed: 04/15/16 12:53	SU	RROGATE	RECOVERYS	STUDY	
	BTEX	X by EPA 8021B Analytes	Amount Found [A]	True Amount [B]	Recovery %R [D]	Control Limits %R	Flags
1,4-Difluoro	banzana	Analytes	0.0329	0.0300		80-120	
4-Bromofluc				0.0300	110		**
Lab Batch		Sample: 528471-006 / SMP	0.0459 Batc		153 ix: Soil	80-120	
		-					
Units:	mg/kg	Date Analyzed: 04/15/16 13:09	SU	RROGATE	RECOVERY	STUDY	
	втеу	K by EPA 8021B	Amount Found [A]	True Amount [B]	Recovery %R	Control Limits %R	Flags
		Analytes			[D]		
1,4-Difluoro	benzene		0.0324	0.0300	108	80-120	
4-Bromoflue	orobenzene		0.0324	0.0300	108	80-120	
Lab Batch	#: 992563	Sample: 528471-009 / SMP	Batc	h: 1 Matri	ix: Soil		
Units:	mg/kg	Date Analyzed: 04/15/16 13:26	SU	RROGATE	RECOVERY	STUDY	
	втех	X by EPA 8021B	Amount Found [A]	True Amount [B]	Recovery %R [D]	Control Limits %R	Flags
	_	Analytes					
1,4-Difluoro			0.0281	0.0300	94	80-120	
4-Bromoflue			0.0343	0.0300	114	80-120	
Lab Batch		Sample: 528471-010 / SMP	Batc		ix: Soil		
Units:	mg/kg	Date Analyzed: 04/15/16 13:42	SU	RROGATE	RECOVERYS	STUDY	
	втех	X by EPA 8021B	Amount Found [A]	True Amount [B]	Recovery %R	Control Limits %R	Flags
		Analytes			[D]		
1,4-Difluoro			0.0246	0.0300	82	80-120	
4-Bromoflue	orobenzene		0.0258	0.0300	86	80-120	

* Surrogate outside of Laboratory QC limits

** Surrogates outside limits; data and surrogates confirmed by reanalysis

*** Poor recoveries due to dilution

Surrogate Recovery [D] = 100 * A / B



Project Name: Lateral A-1

Lab Batch		Sample: 528471-011 / SMP	Batcl				
Units:	mg/kg	Date Analyzed: 04/15/16 13:59	SU	RROGATE R	ECOVERY S	STUDY	
	BTE	X by EPA 8021B	Amount Found [A]	True Amount [B]	Recovery %R	Control Limits %R	Flags
		Analytes			[D]		
1,4-Difluor	obenzene		0.0256	0.0300	85	80-120	
4-Bromoflu	orobenzene		0.0353	0.0300	118	80-120	
Lab Batch	#: 992563	Sample: 707774-1-BLK / BL	K Bate	n: 1 Matrix	: Solid		
Units:	mg/kg	Date Analyzed: 04/14/16 14:46	SU	RROGATE R	ECOVERY S	STUDY	
	BTEX	X by EPA 8021B	Amount Found [A]	True Amount [B]	Recovery %R [D]	Control Limits %R	Flags
1.4 D:fl	-1	Analytes	0.020 (0.0200		00.120	
1,4-Difluor	orobenzene		0.0296	0.0300	99	80-120	
	#: 992554	Secondar 707754 1 DI V / DI	0.0303	0.0300	101	80-120	
		Sample: 707754-1-BLK / BL					
Units:	mg/kg	Date Analyzed: 04/14/16 17:44	SU	RROGATE R	ECOVERY S	STUDY	
	TPH	I by SW 8015B	Amount Found [A]	True Amount [B]	Recovery %R	Control Limits %R	Flags
		Analytes			[D]		
1-Chlorooc	tane		127	100	127	70-135	
o-Terpheny	1		64.4	50.0	129	70-135	
Lab Batch	#: 992563	Sample: 707774-1-BKS / BK	S Bate	n: 1 Matrix	: Solid		
Units:	mg/kg	Date Analyzed: 04/14/16 13:57	SU	RROGATE R	ECOVERY S	STUDY	
	BTEX	X by EPA 8021B Analytes	Amount Found [A]	True Amount [B]	Recovery %R [D]	Control Limits %R	Flags
1,4-Difluor	obenzene	Anarytes	0.0313	0.0200		80.120	
4-Bromoflu			0.0313	0.0300	104	80-120 80-120	
	#: 992554	Sample: 707754-1-BKS / BK				00-120	
Units:	mg/kg	Date Analyzed: 04/14/16 18:09		RROGATE R		STUDY	
	TPE	I by SW 8015B	Amount Found [A]	True Amount [B]	Recovery %R	Control Limits %R	Flage
		Analytes			[D]		
1-Chlorooc	tane		129	100	129	70-135	
o-Terpheny	1		59.2	50.0	118	70-135	

* Surrogate outside of Laboratory QC limits

** Surrogates outside limits; data and surrogates confirmed by reanalysis

*** Poor recoveries due to dilution

Surrogate Recovery [D] = 100 * A / B



Project Name: Lateral A-1

Units:	ma/ka	Data Analyzad: 04/14/16 14:12	~-		FOOTERT		
	mg/kg	Date Analyzed: 04/14/16 14:13	st	JRROGATE R	ECOVERY	STUDY	
	втеу	K by EPA 8021B	Amount Found [A]	True Amount [B]	Recovery %R	Control Limits %R 80-120 80-120 X STUDY Control Limits %R 70-135 70-135 70-135 70-135 70-135 70-135 70-135 80-120 80-120 80-120 80-120	Flags
		Analytes			[D]		
1,4-Difluorob	enzene		0.0317	0.0300	106	80-120	
4-Bromofluor	obenzene		0.0336	0.0300	112	80-120	
Lab Batch #	: 992554	Sample: 707754-1-BSD / BS	SD Batc	h: 1 Matrix	: Solid		
Units:	mg/kg	Date Analyzed: 04/15/16 06:22	SU	JRROGATE R	ECOVERY S	STUDY	
	TPE	I by SW 8015B	Amount Found [A]	True Amount [B]	Recovery %R [D]	Limits	Flags
1-Chloroocta		Analytes	105	100		70.125	
o-Terphenyl	lie		105	100	105		
Lab Batch #	002563	Sample: 528471-001 S / MS	56.2 Batc	50.0 h: 1 Matrix	112	/0-155	
Lab Batch # Units:		-					
Units:	mg/kg	Date Analyzed: 04/14/16 16:38	st	JRROGATE R	ECOVERYS	STUDY	
	BTEX	X by EPA 8021B	Amount Found [A]	True Amount [B]	Recovery %R	Limits	Flags
		Analytes			[D]		
1,4-Difluorob	enzene		0.0281	0.0300	94	80-120	
4-Bromofluor	obenzene		0.0419	0.0300	140	80-120	**
Lab Batch #	: 992554	Sample: 528471-001 S / MS	Batc	h: 1 Matrix	: Soil		
Units:	mg/kg	Date Analyzed: 04/14/16 19:24	SU	JRROGATE R	ECOVERY S	STUDY	
	TPH	I by SW 8015B Analytes	Amount Found [A]	True Amount [B]	Recovery %R [D]	Limits	Flags
1-Chloroocta	ne		125	99.8	125	70-135	
o-Terphenyl	-		57.9	49.9	110		
Lab Batch #	: 992563	Sample: 528471-001 SD / N					
Units:	mg/kg	Date Analyzed: 04/14/16 16:55		JRROGATE R		STUDY	
	BTEX	K by EPA 8021B	Amount Found [A]	True Amount [B]	Recovery %R	Control Limits %R	Flage
.		Analytes			[D]		
1,4-Difluorob			0.0334	0.0300	111	80-120	
4-Bromofluor	obenzene		0.0521	0.0300	174	80-120	**

* Surrogate outside of Laboratory QC limits

** Surrogates outside limits; data and surrogates confirmed by reanalysis

*** Poor recoveries due to dilution

Surrogate Recovery [D] = 100 * A / B



Project Name: Lateral A-1

Work Orders : 528471, Lab Batch #: 992554 Units: mg/kg	, Sample: 528471-001 SD / M Date Analyzed: 04/14/16 19:49	Project ID: 7250715105 MSD Batch: 1 Matrix: Soil SURROGATE RECOVERY STUDY						
TPH by SW 8015B Analytes		Amount Found [A]	True Amount [B]	Recovery %R [D]	Control Limits %R	Flags		
1-Chlorooctane		126	100	126	70-135			
o-Terphenyl		58.5	50.0	117	70-135			

* Surrogate outside of Laboratory QC limits

** Surrogates outside limits; data and surrogates confirmed by reanalysis

*** Poor recoveries due to dilution

Surrogate Recovery [D] = 100 * A / B



BS / BSD Recoveries



Project Name: Lateral A-1

Work Order #: 528471							Proj	ject ID: ´	725071510	5	
Analyst: PJB	D	ate Prepai	red: 04/14/20	16			Date A	nalyzed: (04/14/2016		
Lab Batch ID: 992563 Sample: 707774-1-1	BKS	Batc	h #: 1					Matrix: S	Solid		
Units: mg/kg		BLAN	K /BLANK	SPIKE /]	BLANK S	SPIKE DUP	LICATE	RECOV	ERY STUI	DY	
BTEX by EPA 8021B	Blank Sample Result [A]	Spike Added	Blank Spike Result	Blank Spike %R	Spike Added	Blank Spike Duplicate	Blk. Spk Dup. %R	RPD %	Control Limits %R	Control Limits %RPD	Flag
Analytes		[B]	[C]	[D]	[E]	Result [F]	[G]				
Benzene	< 0.00150	0.100	0.0970	97	0.100	0.0999	100	3	70-130	35	
Toluene	< 0.00200	0.100	0.0952	95	0.100	0.0993	99	4	70-130	35	
Ethylbenzene	<0.00200	0.100	0.0965	97	0.100	0.0994	99	3	71-129	35	
m,p-Xylenes	< 0.00200	0.200	0.197	99	0.200	0.204	102	3	70-135	35	
o-Xylene	< 0.00300	0.100	0.0982	98	0.100	0.105	105	7	71-133	35	
Analyst: MNR	D	ate Prepai	red: 04/22/20	16			Date A	nalyzed: ()4/22/2016	•	
Lab Batch ID: 993026 Sample: 708012-1-1	BKS	Batc	h #: 1					Matrix: S	Solid		
Units: mg/kg		BLAN	K /BLANK	SPIKE /]	BLANK S	SPIKE DUP	LICATE	RECOV	ERY STUI	DY	
Inorganic Anions by EPA 300/300.1 Analytes	Blank Sample Result [A]	Spike Added [B]	Blank Spike Result [C]	Blank Spike %R [D]	Spike Added [E]	Blank Spike Duplicate Result [F]	Blk. Spk Dup. %R [G]	RPD %	Control Limits %R	Control Limits %RPD	Flag
Chloride	<2.00	50.0	48.6	97	50.0	45.7	91	6	90-110	20	

Relative Percent Difference RPD = $200^{*}|(C-F)/(C+F)|$ Blank Spike Recovery [D] = $100^{*}(C)/[B]$ Blank Spike Duplicate Recovery [G] = $100^{*}(F)/[E]$ All results are based on MDL and Validated for QC Purposes



BS / BSD Recoveries



Project Name: Lateral A-1

Work Order #: 528471							Pro	ject ID: ´	725071510	5	
Analyst: ARM	D	ate Prepar	ed: 04/14/20	16			Date A	nalyzed: (04/14/2016		
Lab Batch ID: 992554Sample: 7	07754-1-BKS	Bate	h #: 1					Matrix: S	Solid		
Units: mg/kg		BLAN	K /BLANK	SPIKE /]	BLANK S	SPIKE DUP	LICATE	RECOV	ERY STUI	DY	
TPH by SW 8015B	Blank Sample Result [A]	Spike Added	Blank Spike Result	Blank Spike %R	Spike Added	Blank Spike Duplicate	Blk. Spk Dup. %R	RPD %	Control Limits %R	Control Limits %RPD	Flag
Analytes		[B]	[C]	[D]	[E]	Result [F]	[G]				
C6-C10 Gasoline Range Hydrocarbons	<15.0	1000	855	86	1000	943	94	10	70-135	35	
C10-C28 Diesel Range Hydrocarbons	<15.0	1000	1040	104	1000	996	100	4	70-135	35	

Relative Percent Difference RPD = $200^{*}|(C-F)/(C+F)|$ Blank Spike Recovery [D] = $100^{*}(C)/[B]$ Blank Spike Duplicate Recovery [G] = $100^{*}(F)/[E]$ All results are based on MDL and Validated for QC Purposes



Form 3 - MS Recoveries

Project Name: Lateral A-1



Work Order #: 528471 Project ID: 7250715105 Lab Batch #: 993026 Date Analyzed: 04/22/2016 Date Prepared: 04/22/2016 Analyst: MNR QC- Sample ID: 528471-001 S Batch #: Matrix: Soil 1 Reporting Units: mg/kg MATRIX / MATRIX SPIKE RECOVERY STUDY Parent Spiked Sample Control **Inorganic Anions by EPA 300** Sample Spike Result %R Limits Flag Result Added [C] [D] %R [A] [B] Analytes Chloride 30.7 250 267 95 80-120 Lab Batch #: 993026 **Date Analyzed:** 04/22/2016 Date Prepared: 04/22/2016 Analyst: MNR QC- Sample ID: 528471-011 S Batch #: Matrix: Soil 1 Reporting Units: mg/kg MATRIX / MATRIX SPIKE RECOVERY STUDY Parent Spiked Sample Control **Inorganic Anions by EPA 300** Sample Flag Spike Result %R Limits Result Added %R [C] [D] [A] [B] Analytes Chloride 183 250 440 103 80-120

Matrix Spike Percent Recovery [D] = 100*(C-A)/BRelative Percent Difference [E] = 200*(C-A)/(C+B)All Results are based on MDL and Validated for QC Purposes

BRL - Below Reporting Limit



Form 3 - MS / MSD Recoveries

Project Name: Lateral A-1



Work Order # :	528471						Project II	D: 725071	15105			
Lab Batch ID:	992563	QC- Sample ID:	528471-	-001 S	Ba	tch #:	1 Matrix	k: Soil				
Date Analyzed:	04/14/2016	Date Prepared:	04/14/2	016	Ar	nalyst: H	PJB					
Reporting Units:	mg/kg		Μ	ATRIX SPIK	E / MAT	RIX SPI	KE DUPLICA	TE REC	OVERY	STUDY		
	BTEX by EPA 8021B	Parent Sample Result	Spike	Spiked Sample Result	Spiked Sample %R	Spike	Duplicate Spiked Sample		RPD	Control Limits	Control Limits	Flag
	Analytes	[A]	Added [B]	[C]	%R [D]	Added [E]	Result [F]	%R [G]	%	%R	%RPD	
Benzene		<0.00149	0.0992	0.0875	88	0.0998	0.0981	98	11	70-130	35	
Toluene		<0.00198	0.0992	0.0843	85	0.0998	0.0954	96	12	70-130	35	
Ethylbenzene		<0.00198	0.0992	0.0867	87	0.0998	0.0993	99	14	71-129	35	
m,p-Xylenes		<0.00198	0.198	0.184	93	0.200	0.211	106	14	70-135	35	
o-Xylene		<0.00298	0.0992	0.101	102	0.0998	0.116	116	14	71-133	35	
Lab Batch ID:	992554	QC- Sample ID:	528471-	-001 S	Ba	tch #:	1 Matri	k: Soil				
Date Analyzed:	04/14/2016	Date Prepared:	04/14/2	016	Ar	alyst: A	ARM					
Reporting Units:	mg/kg		Μ	ATRIX SPIK	E / MAT	RIX SPI	KE DUPLICA	TE REC	OVERY	STUDY		
	TPH by SW 8015B	Parent Sample Result	Spike	Spiked Sample Result	Sample	Spike	Duplicate Spiked Sample	-	RPD	Control Limits	Control Limits	Flag
	Analytes	[A]	Added [B]	[C]	%R [D]	Added [E]	Result [F]	%R [G]	%	%R	%RPD	
1												

<15.0

<15.0

998

998

917

959

92

96

1000

1000

1100

1130

110

113

18

16

70-135

70-135

35 35

C6-C10 Gasoline Range Hydrocarbons

C10-C28 Diesel Range Hydrocarbons

Matrix Spike Duplicate Percent Recovery [G] = 100*(F-A)/E



Sample Duplicate Recovery



Project Name: Lateral A-1

Work Order #: 528471

Lab Batch #: 993026				Project I	D: 7250715	105
Date Analyzed: 04/22/2016 15:01	Date Prepar	ed: 04/22/2016	5 Ana	yst:MNR		
QC- Sample ID: 528471-001 D	Batch	n#: 1	Mat	rix: Soil		
Reporting Units: mg/kg		SAMPLE	SAMPLE	DUPLIC	ATE REC	OVERY
Inorganic Anions by EPA 300/	/300.1	Parent Sample Result [A]	Duplicate Result	RPD	Control Limits %RPD	Flag
Analyte			[B]			
Chloride		30.7	31.3	2	20	
Lab Batch #: 993026						
Date Analyzed: 04/22/2016 19:45	Date Prepar	ed: 04/22/2016	5 Anal	yst:MNR		
QC- Sample ID: 528471-011 D	Batch	n#: 1	Mat	rix: Soil		
Reporting Units: mg/kg		SAMPLE	SAMPLE	DUPLIC	ATE REC	OVERY
Inorganic Anions by EPA 300/ Analyte	/300.1	Parent Sample Result [A]	Sample Duplicate Result [B]	RPD	Control Limits %RPD	Flag
Chloride		183	184	1	20	

Spike Relative Difference RPD 200 * | (B-A)/(B+A) | All Results are based on MDL and validated for QC purposes. BRL - Below Reporting Limit

Matrix	Relinquishe	Relinquishe	Relinquishe	Heinquishe	Turn around time	ler S							-		5 4/13	Matrix Date	Proj. Nd: 7250715	Georgiano	Sampler's Name	Project M.			Office Location		
WWW - Wastewater	Relinquished by (Signature)	Relinquished by (Signature)	Relinquished by (Signature)	Heinquisned by (signature)	time W Normal	16 11	1105	1045	1000	095Y	0952	0950	2460	0946	1× 0940	te Time	5105	anoth	ame	Project Manager Karo lowne			ation		
)	mal	×		-						-	$\boldsymbol{\lambda}$	یں حقم تا محم	ject Nam	cSeva	•	1			idland		
- Water	Date:	Date:	Date:	Uate: //3//6 /	25% Rush	CS-1	CS-10	CS-2	CS-9	CS-	CS-7	CS-6	5-5	5-4	5-1	dentifying N	lenal	8	/	706Y					
W - Water S - Soil SD - Solid	Time:	Time:	Time:	650	Rus		0	URE.		00		CRE	CRE	(RE)	(RE)	Identifying Marks of Sample(s)	A-1	~	Sampler'	PO/SO #:	Phone:	Contact:	Address:	Laboratory:	
	Received by: (Signature)	Received by: (Signature)	Received by: (Signature)	Heceived by: Isignature)	ih 🗆 100											Start		Dan	Sampler's Sjgnature	0		8	SS:	atory:	
	y: (Signatur	y: (Signatur	y: (Signatur	y: tsignatur	100% Rush	41	7	N	0	2	41	4	4	43	N	Depth End Depth		111N	S	25071			álano	ENC	
	e)	e)	e)	e)												VOA A/G 1 Lt.	No/Type of Containers	10	2	15105			KT'	0	
2	Date:	Date:	Date:		2	×							-		×	250 ml Glass Jar P/O	ntainers								
	Time:	Time:	Time:	1050 1010	1	XX									XX	C	hor	ide						ANALYSIS REQUESTED	
	N	×	2	MOTES:	NOTTO	X									X	CIZB	TEL	G	Re	2	0	PC	2	STED	
	NOLLING	1000	10/01	N/N/															/			/			1
	Ver		Ug	2											3					/	/				C C
	tille	11	ding	2												Lat			/	/	/	/			HAIN OF
	()	3	(2												Lab Sample ID (Lab Use Only)					Page	1	Temp. c when re	Lab use only Due Date:	- CUSIC
																(Lab Use Or				÷	of	3 4	Temp. of coolers when received (C°): 3. 2	se only ate:	CHAIN OF CUSTODY RECORD

netrive office: 432-695-6016 درمینداند. درماند کردین Apex TITAN, Inc. • 505 N. Big Springs Drive, Suite 301A • Midland, Texas 79701 • Office: 432-695-6016 درماند کرد. درماند کرد: مراجع کردی کرد: مراجع مراجع کردی کرد: مراجع مراجع کردی کرد: مراجع کردی کردی کردی کرد. مراجع کردی کرد

Final 1.000

Apex TITAN, Inc. • 505 N. Big Springs Drive, Suite 301A • Midland, Texas 79701 • Office: 432-695-6016 Corrected Temp

Final 1.000



Client: APEX/Titan

XENCO Laboratories Prelogin/Nonconformance Report- Sample Log-In

Acceptable Temperature Range: 0 - 6 degC



Date/ Time Received: 04/13/2016 04:50:00 PM		s Acceptable Range: Ambient
Work Order #: 528471	Temperature Measur	ing device used : R8
Sample Rece	eipt Checklist	Comments
#1 *Temperature of cooler(s)?	3.2	2
#2 *Shipping container in good condition?	N//	A
#3 *Samples received on ice?	Ye	S
#4 *Custody Seal present on shipping container/ cooler?	N//	A
#5 *Custody Seals intact on shipping container/ cooler?	N//	A
#6 Custody Seals intact on sample bottles?	N//	A
#7 *Custody Seals Signed and dated?	N//	A
#8 *Chain of Custody present?	Ye	S
#9 Sample instructions complete on Chain of Custody?	Ye	S
#10 Any missing/extra samples?	No)
#11 Chain of Custody signed when relinquished/ received?	Ye	S
#12 Chain of Custody agrees with sample label(s)?	Ye	S
#13 Container label(s) legible and intact?	Ye	S
#14 Sample matrix/ properties agree with Chain of Custody'	? Ye	S
#15 Samples in proper container/ bottle?	Ye	S
#16 Samples properly preserved?	Ye	S
#17 Sample container(s) intact?	Ye	S
#18 Sufficient sample amount for indicated test(s)?	Ye	S
#19 All samples received within hold time?	Ye	S
#20 Subcontract of sample(s)?	No)
#21 VOC samples have zero headspace (less than 1/4 inch	bubble)? N/	A
#22 <2 for all samples preserved with HNO3,HCL, H2SO4? samples for the analysis of HEM or HEM-SGT which are veri analysts.		A
		_

#23 >10 for all samples preserved with NaAsO2+NaOH, ZnAc+NaOH?

* Must be completed for after-hours delivery of samples prior to placing in the refrigerator

Analyst:

PH Device/Lot#:

 Checklist completed by:
 Mary Meyis Region
 Date: 04/14/2016

 Mary Negron
 Date: 04/14/2016

 Checklist reviewed by:
 Mary MoaM
 Date: 04/14/2016

 Kelsey Brooks
 Date: 04/14/2016

N/A

Analytical Report 532336

for APEX/Titan

Project Manager: Karolanne Toby

Lateral A-1

7250715105

05-JUL-16

Collected By: Client





1211 W. Florida Ave, Midland TX 79701

Xenco-Houston (EPA Lab code: TX00122): Texas (T104704215), Arizona (AZ0765), Florida (E871002), Louisiana (03054) Oklahoma (9218)

Xenco-Dallas (EPA Lab code: TX01468): Texas (T104704295) Xenco-Odessa (EPA Lab code: TX00158): Texas (T104704400) Xenco-San Antonio: Texas (T104704534) Xenco Phoenix (EPA Lab Code: AZ00901): Arizona(AZ0757) Xenco-Phoenix Mobile (EPA Lab code: AZ00901): Arizona (AZM757)







Project Manager: **Karolanne Toby APEX/Titan** 505 N. Big Spring Ste. 301 A Midland, TX 79701

Reference: XENCO Report No(s): **532336** Lateral A-1 Project Address:

Karolanne Toby:

We are reporting to you the results of the analyses performed on the samples received under the project name referenced above and identified with the XENCO Report Number(s) 532336. All results being reported under this Report Number apply to the samples analyzed and properly identified with a Laboratory ID number. Subcontracted analyses are identified in this report with either the NELAC certification number of the subcontract lab in the analyst ID field, or the complete subcontracted report attached to this report.

Unless otherwise noted in a Case Narrative, all data reported in this Analytical Report are in compliance with NELAC standards. The uncertainty of measurement associated with the results of analysis reported is available upon request. Should insufficient sample be provided to the laboratory to meet the method and NELAC Matrix Duplicate and Matrix Spike requirements, then the data will be analyzed, evaluated and reported using all other available quality control measures.

The validity and integrity of this report will remain intact as long as it is accompanied by this letter and reproduced in full, unless written approval is granted by XENCO Laboratories. This report will be filed for at least 5 years in our archives after which time it will be destroyed without further notice, unless otherwise arranged with you. The samples received, and described as recorded in Report No. 532336 will be filed for 60 days, and after that time they will be properly disposed without further notice, unless otherwise arranged with you. We reserve the right to return to you any unused samples, extracts or solutions related to them if we consider so necessary (e.g., samples identified as hazardous waste, sample sizes exceeding analytical standard practices, controlled substances under regulated protocols, etc).

We thank you for selecting XENCO Laboratories to serve your analytical needs. If you have any questions concerning this report, please feel free to contact us at any time.

Respectfully,

Huns Hoah

Kelsey Brooks Project Manager

Recipient of the Prestigious Small Business Administration Award of Excellence in 1994. Certified and approved by numerous States and Agencies. A Small Business and Minority Status Company that delivers SERVICE and QUALITY

Houston - Dallas - Odessa - San Antonio - Tampa - Lakeland - Atlanta - Phoenix - Oklahoma - Latin America



Sample Cross Reference 532336



APEX/Titan, Midland, TX

Lateral A-1

Sample Id	Matrix	Date Collected	Sample Depth	Lab Sample Id
CS-2(RE-2)	S	06-23-16 11:35	- 10 ft	532336-001
CS-10(RE)	S	06-23-16 13:13	- 4 ft	532336-004
STP-3	S	06-23-16 14:15		532336-006
STP-4	S	06-23-16 14:20		532336-007
STP-1 (RE)	S	06-23-16 14:25		532336-008
CS-2(RE-3)	S	06-23-16 11:50	- 11 ft	Not Analyzed
CS-2(RE-4)	S	06-23-16 12:05	- 12 ft	Not Analyzed
CS-10(RE-2)	S	06-23-16 13:34	- 4 ft	Not Analyzed



CASE NARRATIVE



Client Name: APEX/Titan Project Name: Lateral A-1

 Project ID:
 7250715105

 Work Order Number(s):
 532336

 Report Date:
 05-JUL-16

 Date Received:
 06/24/2016

Sample receipt non conformances and comments:

Sample receipt non conformances and comments per sample:

None



Project Id:7250715105Contact:Karolanne Toby

Project Location:

Certificate of Analysis Summary 532336

APEX/Titan, Midland, TX

Project Name: Lateral A-1



Date Received in Lab:Fri Jun-24-16 10:45 amReport Date:05-JUL-16Project Manager:Kelsey Brooks

	Lab Id:	532336-0	01	532336-0	04	532336-(006	532336-0	007	532336-0	008	
An alugia Boau ostad	Field Id:	CS-2(RE	-2)	CS-10(R	E)	STP-3		STP-4		STP-1 (F	RE)	
Analysis Requested	Depth:	10 ft		4 ft								
	Matrix:	SOIL		SOIL		SOIL		SOIL		SOIL	,	
	Sampled:	Jun-23-16	1:35	Jun-23-16 1	3:13	Jun-23-16	14:15	Jun-23-16	14:20	Jun-23-16	14:25	
BTEX by EPA 8021B	Extracted:		1			Jun-29-16	16:30	Jun-29-16	16:30	Jun-29-16	16:30	
	Analyzed:					Jun-30-16	17:24	Jun-30-16	19:52	Jun-30-16	17:08	
	Units/RL:					mg/kg	RL	mg/kg	RL	mg/kg	RL	
Benzene						BRL	0.0150	BRL	0.0750	BRL	0.00150	
Toluene						BRL	0.0200	14.5	0.100	0.0363	0.00200	
Ethylbenzene						0.127	0.0200	3.67	0.100	0.0162	0.00200	
m,p-Xylenes						3.07	0.0200	38.8	0.100	0.0889	0.00200	
o-Xylene						1.07	0.0300	11.0	0.150	0.0993	0.00299	
Total Xylenes						4.14	0.0200	49.8	0.100	0.188	0.00200	
Total BTEX						4.27	0.0150	68.0	0.0750	0.241	0.00150	
Inorganic Anions by EPA 300	Extracted:	Jun-30-16	7:00	Jun-30-16 1	7:00	Jun-30-16	17:00	Jun-30-16	17:00	Jun-30-16	17:00	
	Analyzed:	Jun-30-16	9:22	Jun-30-16 1	9:37	Jun-30-16	19:45	Jun-30-16	19:53	Jun-30-16	20:01	
	Units/RL:	mg/kg	RL	mg/kg	RL	mg/kg	RL	mg/kg	RL	mg/kg	RL	
Chloride		419	10.0	45.7	10.0	724	50.0	1930	100	1910	100	
TPH by SW 8015B	Extracted:					Jun-28-16	11:00	Jun-28-16	11:00	Jun-28-16	11:00	
	Analyzed:					Jun-28-16	14:43	Jun-28-16	15:53	Jun-28-16	16:17	
	Units/RL:					mg/kg	RL	mg/kg	RL	mg/kg	RL	
C6-C10 Gasoline Range Hydrocarbons						213	15.0	1860	15.0	46.5	15.0	
C10-C28 Diesel Range Hydrocarbons						22.0	15.0	699	15.0	106	15.0	
Total TPH						235	15.0	2560	15.0	153	15.0	

This analytical report, and the entire data package it represents, has been made for your exclusive and confidential use. The interpretations and results expressed throughout this analytical report represent the best judgment of XENCO Laboratories. XENCO Laboratories assumes no responsibility and makes no warranty to the end use of the data hereby presented. Our liability is limited to the amount invoiced for this work order unless otherwise agreed to in writing.

Houston - Dallas - San Antonio - Atlanta - Tampa - Boca Raton - Latin America - Odessa - Corpus Christi

Version: 1.%

Huns Boah

Kelsey Brooks Project Manager



Flagging Criteria



- X In our quality control review of the data a QC deficiency was observed and flagged as noted. MS/MSD recoveries were found to be outside of the laboratory control limits due to possible matrix /chemical interference, or a concentration of target analyte high enough to affect the recovery of the spike concentration. This condition could also affect the relative percent difference in the MS/MSD.
- **B** A target analyte or common laboratory contaminant was identified in the method blank. Its presence indicates possible field or laboratory contamination.
- **D** The sample(s) were diluted due to targets detected over the highest point of the calibration curve, or due to matrix interference. Dilution factors are included in the final results. The result is from a diluted sample.
- E The data exceeds the upper calibration limit; therefore, the concentration is reported as estimated.
- **F** RPD exceeded lab control limits.
- J The target analyte was positively identified below the quantitation limit and above the detection limit.
- U Analyte was not detected.
- L The LCS data for this analytical batch was reported below the laboratory control limits for this analyte. The department supervisor and QA Director reviewed data. The samples were either reanalyzed or flagged as estimated concentrations.
- **H** The LCS data for this analytical batch was reported above the laboratory control limits. Supporting QC Data were reviewed by the Department Supervisor and QA Director. Data were determined to be valid for reporting.
- **K** Sample analyzed outside of recommended hold time.
- JN A combination of the "N" and the "J" qualifier. The analysis indicates that the analyte is "tentatively identified" and the associated numerical value may not be consistent with the amount actually present in the environmental sample.
- ** Surrogate recovered outside laboratory control limit.
- **BRL** Below Reporting Limit.
- RL Reporting Limit

MDL Method Detection Limit	SDL Sample Detection Limit	LOD Limit of Detection
PQL Practical Quantitation Limit	MQL Method Quantitation Limit	LOQ Limit of Quantitation

- **DL** Method Detection Limit
- NC Non-Calculable
- + NELAC certification not offered for this compound.
- * (Next to analyte name or method description) = Outside XENCO's scope of NELAC accreditation

Recipient of the Prestigious Small Business Administration Award of Excellence in 1994.

Certified and approved by numerous States and Agencies.

A Small Business and Minority Status Company that delivers SERVICE and QUALITY

Houston - Dallas - San Antonio - Atlanta - Midland/Odessa - Tampa/Lakeland - Phoenix - Latin America

	Phone	гах
4147 Greenbriar Dr, Stafford, TX 77477	(281) 240-4200	(281) 240-4280
9701 Harry Hines Blvd, Dallas, TX 75220	(214) 902 0300	(214) 351-9139
5332 Blackberry Drive, San Antonio TX 78238	(210) 509-3334	(210) 509-3335
1211 W Florida Ave, Midland, TX 79701	(432) 563-1800	(432) 563-1713
2525 W. Huntington Dr Suite 102, Tempe AZ 85282	(602) 437-0330	



Project Name: Lateral A-1

	: 5323 07172	Sample: 532336-006 / SMP	Bat		D: 7250715105 rix: Soil	-	
g/kg	g/kg	Date Analyzed: 06/28/16 14:43	S	URROGATE	RECOVERY	STUDY	
	TP	H by SW 8015B	Amount Found [A]	True Amount [B]	Recovery %R	Control Limits %R	Flags
		Analytes			[D]		
			104	100	104	70-135	
			50.8	50.0	102	70-135	
717	07172	Sample: 532336-007 / SMP	Bat	ch: 1 Mat	rix: Soil		
g/kg	g/kg	Date Analyzed: 06/28/16 15:53	S	URROGATE	RECOVERY	STUDY	
	TP	H by SW 8015B Analytes	Amount Found [A]	True Amount [B]	Recovery %R [D]	Control Limits %R	Flags
		Analytes	109	99.9	109	70-135	
			47.1	50.0	94	70-135	
717	07172	Sample: 532336-008 / SMP	Bat		rix: Soil	/0-155	
	g/kg	Date Analyzed: 06/28/16 16:17					
5/ K 5	g/ Kg	Date Analyzed. 00/20/10/10.17	5	URROGATE	RECOVERY	STUDY	
	ТР	H by SW 8015B	Amount Found [A]	True Amount [B]	Recovery %R	Control Limits %R	Flags
		Analytes			[D]		
			97.8	99.7	98	70-135	
			46.6	49.9	93	70-135	
736	7365	Sample: 532336-008 / SMP	Bat	ch: 1 Mat	rix: Soil		
g/kg	g/kg	Date Analyzed: 06/30/16 17:08	S	URROGATE	RECOVERYS	STUDY	
]	BTE	X by EPA 8021B	Amount Found [A]	True Amount [B]	Recovery %R	Control Limits %R	Flags
		Analytes			[D]		
	ne		0.0263	0.0300	88	80-120	
	izene		0.0348	0.0300	116	80-120	
	07365	Sample: 532336-006 / SMP	Bat		rix: Soil		
g/kg	g/kg	Date Analyzed: 06/30/16 17:24	S	URROGATE	RECOVERYS	STUDY	
]	BTE	X by EPA 8021B	Amount Found [A]	True Amount [B]	Recovery %R [D]	Control Limits %R	Flags
1e	ne	Analy US	0.0242	0.0200		80.120	
	ne izene	Analytes	0.0242 0.0356	0.0300		[D] 81 119	81 80-120

* Surrogate outside of Laboratory QC limits

** Surrogates outside limits; data and surrogates confirmed by reanalysis

*** Poor recoveries due to dilution

Surrogate Recovery [D] = 100 * A / B



Project Name: Lateral A-1

Work Or Lab Batch	ders : 53233 #: 997365	6, Sample: 532336-007 / SMP	Batc		: 7250715105 : Soil	5	
Units:	mg/kg	Date Analyzed: 06/30/16 19:52	SU	RROGATE R	ECOVERY S	STUDY	
	BTEX	X by EPA 8021B	Amount Found [A]	True Amount [B]	Recovery %R	Control Limits %R	Flags
		Analytes			[D]		
1,4-Difluoro	benzene		0.0245	0.0300	82	80-120	
4-Bromoflue	orobenzene		0.0248	0.0300	83	80-120	
Lab Batch	#: 997172	Sample: 710459-1-BLK / B	LK Bate	h: 1 Matrix	: Solid		
Units:	mg/kg	Date Analyzed: 06/28/16 13:32	SU	RROGATE R	ECOVERY S	STUDY	
	TPH	I by SW 8015B Analytes	Amount Found [A]	True Amount [B]	Recovery %R [D]	Control Limits %R	Flags
1-Chlorooct	ane	1 mary tes	110	100	110	70-135	
o-Terphenyl			51.8	50.0	104	70-135	
Lab Batch		Sample: 710521-1-BLK / B				10-135	
Units:	mg/kg	Date Analyzed: 06/29/16 18:17		RROGATE R		STUDY	
	BTE	X by EPA 8021B	Amount Found [A]	True Amount [B]	Recovery %R	Control Limits %R	Flags
		Analytes	[]	[2]	[D]	,,,,,,,,,,,,,,,,,,,,,,,,,,,,,,,,,,,,,,,	
1,4-Difluoro	benzene		0.0303	0.0300	101	80-120	
4-Bromoflue	orobenzene		0.0303	0.0300	101	80-120	
Lab Batch	#: 997172	Sample: 710459-1-BKS / B	KS Bate	h: 1 Matrix	: Solid		
Units:	mg/kg	Date Analyzed: 06/28/16 13:56	SU	RROGATE R	ECOVERY S	STUDY	
	TPE	I by SW 8015B	Amount Found [A]	True Amount [B]	Recovery %R	Control Limits %R	Flags
		Analytes			[D]		
1-Chlorooct	ane		123	100	123	70-135	
o-Terphenyl			61.9	50.0	124	70-135	
Lab Batch	#: 997365	Sample: 710521-1-BKS / B	KS Bate	h: 1 Matrix	: Solid		
Units:	mg/kg	Date Analyzed: 06/29/16 16:56	SU	RROGATE R	ECOVERY S	STUDY	
	втех	X by EPA 8021B	Amount Found [A]	True Amount [B]	Recovery %R [D]	Control Limits %R	Flags
	-	Analytes					
1,4-Difluoro			0.0306	0.0300	102	80-120	
4-Bromoflue	orobenzene		0.0315	0.0300	105	80-120	

* Surrogate outside of Laboratory QC limits

** Surrogates outside limits; data and surrogates confirmed by reanalysis

*** Poor recoveries due to dilution

Surrogate Recovery [D] = 100 * A / B



Project Name: Lateral A-1

Lab Batch #	: 997172	Sample: 710459-1-BSD / BS	D Bate	h: 1 Matrix	: Solid		
Units:	mg/kg	Date Analyzed: 06/28/16 14:20	SU	JRROGATE R	ECOVERY S	STUDY	
	TPH	I by SW 8015B	Amount Found [A]	True Amount [B]	Recovery %R	Control Limits %R	Flag
		Analytes			[D]		
1-Chlorooctar	ne		117	100	117	70-135	
o-Terphenyl			59.6	50.0	119	70-135	
Lab Batch #	: 997365	Sample: 710521-1-BSD / BS	D Bate	h: 1 Matrix	: Solid		
Units:	mg/kg	Date Analyzed: 06/29/16 17:12	SU	JRROGATE R	ECOVERY S	STUDY	
	BTEX	K by EPA 8021B Analytes	Amount Found [A]	True Amount [B]	Recovery %R [D]	Control Limits %R	Flag
1,4-Difluorob	enzene		0.0310	0.0300	103	80-120	
4-Bromofluor	obenzene		0.0313	0.0300	104	80-120	
Lab Batch #:	: 997172	Sample: 532336-006 S / MS	Batc	h: 1 Matrix	: Soil		
Units:	mg/kg	Date Analyzed: 06/28/16 15:06	su	JRROGATE R	ECOVERY S	STUDY	
	TPH	I by SW 8015B	Amount Found [A]	True Amount [B]	Recovery %R	Control Limits %R	Flag
		Analytes			[D]		
1-Chlorooctar	ne		127	99.9	127	70-135	
o-Terphenyl			57.7	50.0	115	70-135	
Lab Batch #	: 997365	Sample: 532377-044 S / MS	Batc	h: 1 Matrix	: Soil		
Units:	mg/kg	Date Analyzed: 06/29/16 17:28	SU	JRROGATE R	ECOVERY S	STUDY	
	втех	K by EPA 8021B Analytes	Amount Found [A]	True Amount [B]	Recovery %R [D]	Control Limits %R	Flag
1,4-Difluorob	enzene		0.0311	0.0300	104	80-120	
4-Bromofluor	obenzene		0.0316	0.0300	105	80-120	
Lab Batch #	: 997172	Sample: 532336-006 SD / M			: Soil		
Units:	mg/kg	Date Analyzed: 06/28/16 15:30	SU	JRROGATE R	ECOVERY S	STUDY	
	TPH	I by SW 8015B	Amount Found [A]	True Amount [B]	Recovery %R	Control Limits %R	Flag
		Analytes			[D]		
1-Chlorooctar	ne		122	100	122	70-135	
o-Terphenyl			55.1	50.0	110	70-135	

* Surrogate outside of Laboratory QC limits

** Surrogates outside limits; data and surrogates confirmed by reanalysis

*** Poor recoveries due to dilution

Surrogate Recovery [D] = 100 * A / B



Project Name: Lateral A-1

Work Orders : 532336, Project ID: 7250715105 Lab Batch #: 997365 Sample: 532377-044 SD / MSD Batch: 1 Matrix: Soil Units: mg/kg Date Analyzed: 06/29/16 17:44 SURROGATE RECOVERY STUDY							
	BTE	X by EPA 8021B Analytes	Amount Found [A]	True Amount [B]	Recovery %R [D]	Control Limits %R	Flags
1,4-Difluor	robenzene		0.0266	0.0300	89	80-120	
4-Bromofle	uorobenzene		0.0269	0.0300	90	80-120	

* Surrogate outside of Laboratory QC limits

** Surrogates outside limits; data and surrogates confirmed by reanalysis

*** Poor recoveries due to dilution

Surrogate Recovery [D] = 100 * A / B



BS / BSD Recoveries



Project Name: Lateral A-1

Work Order #: 532336							Pro	ject ID:	725071510	5	
Analyst: PJB	D	ate Prepa	red: 06/29/20	16			Date A	nalyzed:	06/29/2016		
Lab Batch ID: 997365Sample:	710521-1-BKS	Batc	h #: 1					Matrix:	Solid		
Units: mg/kg		BLAN	K /BLANK	SPIKE /]	BLANK S	SPIKE DUP	LICATE	RECOV	ERY STU	DY	
BTEX by EPA 8021B	Blank Sample Result [A]	Spike Added	Blank Spike Result	Blank Spike %R	Spike Added	Blank Spike Duplicate Result [F]	Blk. Spk Dup. %R	RPD %	Control Limits %R	Control Limits %RPD	Flag
Analytes		[B]	[C]	[D]	[E]	Kesuit [F]	[G]				
Benzene	< 0.00150	0.100	0.105	105	0.100	0.100	100	5	70-130	35	
Toluene	<0.00200	0.100	0.102	102	0.100	0.0977	98	4	70-130	35	
Ethylbenzene	<0.00200	0.100	0.108	108	0.100	0.103	103	5	71-129	35	
m,p-Xylenes	<0.00200	0.200	0.221	111	0.200	0.212	106	4	70-135	35	
o-Xylene	<0.00300	0.100	0.108	108	0.100	0.105	105	3	71-133	35	
Analyst: MNR	D	ate Prepa	red: 06/30/20	16	•		Date A	nalyzed:	06/30/2016	+	
Lab Batch ID: 997412Sample:	710538-1-BKS	Batc	h #: 1					Matrix:	Solid		
Units: mg/kg		BLAN	K /BLANK	SPIKE /]	BLANK	SPIKE DUP	LICATE	RECOV	ERY STUI	DY	
Inorganic Anions by EPA 300 Analytes) Blank Sample Result [A]	Spike Added [B]	Blank Spike Result [C]	Blank Spike %R [D]	Spike Added [E]	Blank Spike Duplicate Result [F]	Blk. Spk Dup. %R [G]	RPD %	Control Limits %R	Control Limits %RPD	Flag
Chloride	<10.0	250	262	105	250	262	105	0	90-110	20	

Relative Percent Difference RPD = $200^{*}|(C-F)/(C+F)|$ Blank Spike Recovery [D] = $100^{*}(C)/[B]$ Blank Spike Duplicate Recovery [G] = $100^{*}(F)/[E]$ All results are based on MDL and Validated for QC Purposes



BS / BSD Recoveries



Project Name: Lateral A-1

Work Order #: 532336 Project ID: 7250715105											
Analyst: ARM	D	Date Prepared: 06/28/2016				Date Analyzed: 06/28/2016					
Lab Batch ID: 997172 Sample: 710459-1-BKS Batch #: 1 Matrix:					Solid						
Units: mg/kg BLANK /BLANK SPIKE / BLANK SPIKE DUPLICATE RECOVERY STUDY											
TPH by SW 8015B	Blank Sample Result [A]	Spike Added	Blank Spike Result	Blank Spike %R	Spike Added	Blank Spike Duplicate	Blk. Spk Dup. %R	RPD %	Control Limits %R	Control Limits %RPD	Flag
Analytes		[B]	[C]	[D]	[E]	Result [F]	[G]				
C6-C10 Gasoline Range Hydrocarbons	<15.0	1000	966	97	1000	903	90	7	70-135	35	
C10-C28 Diesel Range Hydrocarbons	<15.0	1000	997	100	1000	962	96	4	70-135	35	

Relative Percent Difference RPD = $200^{*}|(C-F)/(C+F)|$ Blank Spike Recovery [D] = $100^{*}(C)/[B]$ Blank Spike Duplicate Recovery [G] = $100^{*}(F)/[E]$ All results are based on MDL and Validated for QC Purposes



Form 3 - MS Recoveries

Project Name: Lateral A-1



Work Order #: 532336 Project ID: 7250715105 Lab Batch #: 997412 Date Analyzed: 06/30/2016 Date Prepared: 06/30/2016 Analyst: MNR QC- Sample ID: 532336-008 S Batch #: Matrix: Soil 1 Reporting Units: mg/kg MATRIX / MATRIX SPIKE RECOVERY STUDY Parent Spiked Sample Control **Inorganic Anions by EPA 300** Sample Spike Result %R Limits Flag Result Added [C] [D] %R [A] [B] Analytes Chloride 1910 2500 4260 94 80-120 Lab Batch #: 997412 **Date Analyzed:** 06/30/2016 Date Prepared: 06/30/2016 Analyst: MNR QC- Sample ID: 532377-043 S Batch #: Matrix: Soil 1 Reporting Units: mg/kg MATRIX / MATRIX SPIKE RECOVERY STUDY Parent Spiked Sample Control **Inorganic Anions by EPA 300** Sample Flag Spike Result %R Limits Result Added %R [C] [D] [A] [B] Analytes Chloride 44.4 305 326 92 80-120

Matrix Spike Percent Recovery [D] = 100*(C-A)/BRelative Percent Difference [E] = 200*(C-A)/(C+B)All Results are based on MDL and Validated for QC Purposes

BRL - Below Reporting Limit



Form 3 - MS / MSD Recoveries

Project Name: Lateral A-1



Work Order # : 532336	Project ID: 7250715105										
Lab Batch ID: 997365	QC- Sample ID:	532377	-044 S	Ba	tch #:	1 Matrix	x: Soil				
Date Analyzed: 06/29/2016	Date Prepared:	06/29/2	016	An	alyst: I	ЪЪВ					
Reporting Units: mg/kg		Μ	IATRIX SPIK	E / MAT	RIX SPI	KE DUPLICA	TE REC	OVERY	STUDY		
BTEX by EPA 8021B	Parent Sample Result	Spike Added	Spiked Sample Result [C]	Spiked Sample %R	Spike Added	Duplicate Spiked Sample Result [F]	Spiked Dup. %R	RPD %	Control Limits %R	Control Limits %RPD	Flag
Analytes	[A]	[B]		[D]	[E]		[G]				
Benzene	< 0.00176	0.117	0.126	108	0.118	0.105	89	18	70-130	35	
Toluene	< 0.00235	0.117	0.122	104	0.118	0.103	87	17	70-130	35	
Ethylbenzene	<0.00235	0.117	0.130	111	0.118	0.108	92	18	71-129	35	
m,p-Xylenes	< 0.00235	0.235	0.267	114	0.236	0.221	94	19	70-135	35	
o-Xylene	< 0.00352	0.117	0.131	112	0.118	0.108	92	19	71-133	35	
Lab Batch ID: 997172	QC- Sample ID:	532336	-006 S	Ba	tch #:	1 Matrix	x: Soil				
Date Analyzed: 06/28/2016	Date Prepared:	06/28/2	016	An	alyst: A	ARM					
Reporting Units: mg/kg		Μ	IATRIX SPIK	E / MAT	RIX SPI	KE DUPLICA	TE REC	OVERY	STUDY		
TPH by SW 8015B	Parent Sample Result	Spike Added	Spiked Sample Result [C]	Spiked Sample %R	Spike Added	Duplicate Spiked Sample Result [F]	Spiked Dup. %R	RPD %	Control Limits %R	Control Limits %RPD	Flag
Analytes	[A]	[B]	L-3	[D]	[E]		[G]				
C6-C10 Gasoline Range Hydrocarbons	213	999	1040	83	1000	1060	85	2	70-135	35	
C10-C28 Diesel Range Hydrocarbons	22.0	999	972	95	1000	966	94	1	70-135	35	

Matrix Spike Percent Recovery [D] = 100*(C-A)/BRelative Percent Difference RPD = 200*|(C-F)/(C+F)| Matrix Spike Duplicate Percent Recovery [G] = 100*(F-A)/E



Sample Duplicate Recovery



Project Name: Lateral A-1

Work Order #: 532336

Lab Batch #: 997412			-	D: 7250715	105
Date Analyzed: 06/30/2016 20:08 Date Pre	pared: 06/30/2010	6 Ana	lyst:MNR		
QC- Sample ID: 532336-008 D B	atch #: 1	Mat	rix: Soil		
Reporting Units: mg/kg	SAMPLE	/ SAMPLE	DUPLIC	ATE REC	OVERY
Inorganic Anions by EPA 300	Parent Sample Result [A]	Duplicate Result	RPD	Control Limits %RPD	Flag
Analyte		[B]			
Chloride	1910	1910	0	20	
Lab Batch #: 997412					
Date Analyzed: 06/30/2016 18:11 Date Pre	pared: 06/30/2010	6 Ana	lyst:MNR		
QC- Sample ID: 532377-043 D B :	atch #: 1	Mat	rix: Soil		
Reporting Units: mg/kg	SAMPLE	/ SAMPLE	DUPLIC	ATE REC	OVERY
Inorganic Anions by EPA 300 Analyte	Parent Sample Result [A]	Sample Duplicate Result [B]	RPD	Control Limits %RPD	Flag
Chloride	44.4	37.4	17	20	

Spike Relative Difference RPD 200 * | (B-A)/(B+A) | All Results are based on MDL and validated for QC purposes. BRL - Below Reporting Limit

Matrix Container Relinquished by (Signature) Relinquished by (Signature) Relinquished by (Signature) Relinquished by (Signature) Turn around time Matrix Proj. No 7250715105 Sampler's Name Office Location 5 Project Manager Karolance Tob (reorgianal ADEX 0 0 23 Date 3 WW - Wastewater VOA - 40 ml vial 1135 205 1425 1420 1334 1415 150 313 Time **B**Normal 2 Meserare Project Name 00Eq Apex TITAN, Inc. • 505 N. Big Springs Drive, Suite 301A • Midland, Texas 79701 • Office: 432-695-6016 $\frac{\text{Temp:}_{2F:0}}{20\text{rected Temp:}}$, 1 ° C atera 25% Rush Q-Q 2010 W - Water S - Soil SD - Solid A/G - Amber / Or Glass 1 Liter Date: Date: Date: Date: 3 STP-4 CS-10(RE-2 STP-1 CRE 571-3 Identifying Marks of Sample(s) 2 S-2 CRE+4 SIDCRE 5-2 Time: -A-□ 50% Rush Time: Time: Time: Sampler's Signature Contact: PO/SO #: 7250715105 Phone: 32 5-00 Address: Laboratory: Received by: (Signature) Received by: (Signature) Received by: (Signature) Received by: (Signature) □ 100% Rush Start Depth L - Liquid A - Air Bag 250 ml - Glass wide mouth 5 5 12ª End Depth 0 No/Type of Containers VOA A/G 1 Lt. 0 250 ml Date: Date: Date: Date: 1/1/18/ Glass Jar C - Charcoal tube P/O - Plastic or other P/O MBIN Time: REQUESTED ANALYSIS lime: Time: lime: SL - sludge d chloride NOTES: K C 0 - 0il Samples 5323 53233 (CHAIN OF CUSTODY RECORD Lab Sample ID (Lab Use Only) Page Temp. of coolers when received (C°): $\begin{picture}(1,1)^{\alpha}\end{picture}$ Due Date: Lab use only N 0 G



XENCO Laboratories Prelogin/Nonconformance Report- Sample Log-In

Yes

No

Yes

Yes

Yes

Yes

Yes

Yes

Yes

Yes

Yes

No

N/A



Client: APEX/Titan Date/ Time Received: 06/24/2016 10:45:00 AM Work Order #: 532336	Acceptable Temperature Range: 0 - 6 degC Air and Metal samples Acceptable Range: Ambien Temperature Measuring device used : R8
Sample Rece	ipt Checklist Comments
#1 *Temperature of cooler(s)?	1.1
#2 *Shipping container in good condition?	N/A
#3 *Samples received on ice?	Yes
#4 *Custody Seal present on shipping container/ cooler?	N/A
#5 *Custody Seals intact on shipping container/ cooler?	N/A
#6 Custody Seals intact on sample bottles?	N/A
#7 *Custody Seals Signed and dated?	N/A
#8 *Chain of Custody present?	Yes

#22 <2 for all samples preserved with HNO3,HCL, H2SO4? Except for samples for the analysis of HEM or HEM-SGT which are verified by the analysts.	N/A
#23 >10 for all samples preserved with NaAsO2+NaOH, ZnAc+NaOH?	N/A

* Must be completed for after-hours delivery of samples prior to placing in the refrigerator

Analyst:

PH Device/Lot#:

Checklist completed by: Mary Ulefis Negron Mary Negron Checklist reviewed by: Mary Morah Kelsey Brooks

Date: 06/27/2016

#9 Sample instructions complete on Chain of Custody?

#12 Chain of Custody agrees with sample label(s)?

#18 Sufficient sample amount for indicated test(s)?

#13 Container label(s) legible and intact?

#15 Samples in proper container/ bottle?

#19 All samples received within hold time?

#16 Samples properly preserved?

#17 Sample container(s) intact?

#20 Subcontract of sample(s)?

#11 Chain of Custody signed when relinquished/ received?

#14 Sample matrix/ properties agree with Chain of Custody?

#21 VOC samples have zero headspace (less than 1/4 inch bubble)?

#10 Any missing/extra samples?

Date: 06/27/2016



APPENDIX E

Initial and Final C-141

NM OIL CONSERVATION

ARTESIA DISTRICT

DEC 0 4 2015

District I 1625 N. French Dr., Hobbs, NM 88240		f New Mexico and Natural Resources	RECEIVE	D Form C-141 Revised August 8, 2011		
District II 1301 W. Grand Avenue, Artesia, NM 88210						
District III 1000 Rio Brazos Road, Aztec, NM 87410		rvation Division	Submit 1 Cop	by to appropriate District Office in accordance with 19.15.29 NMAC		
District IV		th St. Francis Dr.				
220 S. St. Francis Dr., Santa Fe, NM 87505	Santa H	e, NM 87505				
FAB1534427451 R	elease Notificatio	n and Corrective A	ction			
<u>11HB 1934 358008</u>		OPERATOR		ial Report 🛛 Final Repo		
Name of Company Enterprise Field Se		Contact Alena Poll				
PO Box 4324, Hous Facility Name Pipeline ROW, Late		Telephone No. 575-706-49 Facility Type: Gas Gather				
	rui A-1	Facility Type. Ous Guiner	ing I weime			
Surface Owner Donald Sanders	Mineral Owner	NA - Pipeline	Lease	No. NA		
	LOCATIO	N OF RELEASE				
Unit Letter Section Township Ran		South Line Feet from the	East/West Line			
<u>N 7 235</u> 27	E <u>370</u>	South 456	Bast	Eddy		
	Latitude: <u>N32.313001</u>	Longitude: <u>W-104.2307</u>	74			
		OF RELEASE				
Type of Release Natural Gas and pipeline	liquids	Volume of Release: 158 MC	CF Volume	Recovered: N/A		
Source of Release Pipeline Leak.	· · · · · · · · · · · · · · · · · · ·	gas and 1bbl liquid Date and Hour of Occurrence	ze Date an	d Hour of Discovery		
		11/30/2015@11:15 MST		015@11:15 MST		
Was Immediate Notice Given?		If YES, To Whom?				
	🗌 No 🖾 Not Required					
By Whom?	· · · · ·	Date and Hour	h - W/-4			
Was a Watercourse Reached?		Date and Hour If YES, Volume Impacting t	he Watercourse.			
Was a Watercourse Reached?	lly.*		the Watercourse.			
Was a Watercourse Reached?	lly,* ction Taken.* peline segment was isolated Taken.*	If YES, Volume Impacting i	ng standard one-			
Was a Watercourse Reached?	lly.* ction Taken.* peline segment was isolated Taken.* fof the leak. Remediation a	If YES, Volume Impacting i	ng standard one-			
Was a Watercourse Reached?	lly.* ction Taken.* peline segment was isolated Taken.* t of the leak. Remediation a 2015). pove is true and complete to rt and/or file certain release tance of a C-141 report by t they investigate and remedia coeptance of a C-141 report	If YES, Volume Impacting to blown down, repaired following ctions will follow the Enterprise the best of my knowledge and u potifications and perform correct he NMOCD marked as "Final R the contamination that pose a thr	ng standard one- e Products, Gene inderstand that pu- tive actions for n eport" does not n eat to ground wat	ral Release Notification, rsuant to NMOCD rules and cleases which may enclanger elieve the operator of liability er, surface water, human health		
Was a Watercourse Reached? Yes If a Watercourse was Impacted, Describe Fu Describe Cause of Problem and Remedial A Pipeline leak was detected by a pumper. Pi on ROW. Describe Area Affected and Cleanup Action A liquid spill of about 1bbl occurred as par Response and Remediation Plan (March 9, I hereby certify that the information given at regulations all operators are required to repo public health or the environment. The acceps should their operations have failed to adequas or the environment. In addition, NMOCD and federal, state, or local laws and/or regulation	lly.* ction Taken.* peline segment was isolated Taken.* iof the leak. Remediation a 2015). www is true and complete to rt and/or file certain releaso tance of a C-141 report by the they investigate and remedia sceptance of a C-141 report s.	If YES, Volume Impacting to blown down, repaired following ctions will follow the Enterprise the best of my knowledge and u notifications and perform correct he NMOCD marked as "Final R the contamination that pose a thr does not relieve the operator of	ng standard one- e Products, Gene inderstand that pu- tive actions for n eport" does not n eat to ground wat	ral Release Notification, rsuant to NMOCD rules and cleases which may enclanger elieve the operator of liability er, surface water, human health compliance with any other		
Was a Watercourse Reached? Yes If a Watercourse was Impacted, Describe Fu Describe Cause of Problem and Remedial A Pipeline leak was detected by a pumper. Pi on ROW. Describe Area Affected and Cleanup Action A liquid spill of about 1bbl occurred as par Response and Remediation Plan (March 9, I hereby certify that the information given at regulations all operators are required to repo public health or the environment. The acceps should their operations have failed to adequas or the environment. In addition, NMOCD and federal, state, or local laws and/or regulation	lly.* ction Taken.* peline segment was isolated Taken.* iof the leak. Remediation a 2015). www is true and complete to rt and/or file certain releaso tance of a C-141 report by the they investigate and remedia sceptance of a C-141 report s.	If YES, Volume Impacting to blown down, repaired following ctions will follow the Enterprise the best of my knowledge and un notifications and perform correct he NMOCD marked as "Final R the contamination that pose a thr does not relieve the operator of OIL CON	ng standard one- e Products, Gene inderstand that pu- tive actions for n eport" does not re eat to ground wal responsibility for SERVATION	ral Release Notification, rsuant to NMOCD rules and cleases which may enclanger elieve the operator of liability er, surface water, human health compliance with any other		
Was a Watercourse Reached? Yes If a Watercourse was Impacted, Describe Fu Describe Cause of Problem and Remedial A Pipeline leak was detected by a pumper. Pi on ROW. Describe Area Affected and Cleanup Action A liquid spill of about 1bbl occurred as part Response and Remediation Plan (March 9, I hereby certify that the information given at regulations all operators are required to repo public health or the environment. The accep should their operations have failed to adeque or the environment. In addition, NMOCD au federal, state, or local laws and/or regulation Signature: March 2000	lly.* ction Taken.* peline segment was isolated Taken.* iof the leak. Remediation a 2015). www is true and complete to rt and/or file certain releaso tance of a C-141 report by the they investigate and remedia sceptance of a C-141 report s.	If YES, Volume Impacting to blown down, repaired following ctions will follow the Enterprise the best of my knowledge and u notifications and perform correct he NMOCD marked as "Final R the contamination that pose a thr does not relieve the operator of	ng standard one- e Products, Gene inderstand that pu- tive actions for n eport" does not re eat to ground wal responsibility for SERVATION	ral Release Notification, rsuant to NMOCD rules and cleases which may enclanger elieve the operator of liability er, surface water, human health compliance with any other		
Was a Watercourse Reached? Yes If a Watercourse was Impacted, Describe Fu Describe Cause of Problem and Remedial A Pipeline leak was detected by a pumper. Pi on ROW. Describe Area Affected and Cleanup Action A liquid spill of about 1bbl occurred as par Response and Remediation Plan (March 9, I hereby certify that the information given at regulations all operators are required to repo public health or the environment. The accep should their operations have failed to adequa or the environment. In addition, NMOCD as federal, state, or local laws and/or regulation	lly.* ction Taken.* peline segment was isolated Taken.* tof the leak. Remediation a 2015). pove is true and complete to rt and/or file certain release tance of a C-141 report by th tely investigate and remedia scoptance of a C-141 report s.	If YES, Volume Impacting to blown down, repaired following ctions will follow the Enterprise the best of my knowledge and un notifications and perform correct he NMOCD marked as "Final R the contamination that pose a thr does not relieve the operator of OIL CON	ng standard one- e Products, Gene inderstand that pu- tive actions for n eport" does not re eat to ground wal responsibility for SERVATION	ral Release Notification, rsuant to NMOCD rules and cleases which may endanger elieve the operator of liability er, surface water, human health compliance with any other <u>NDIVISION</u> <u>Summum</u>		
Was a Watercourse Reached? If a Watercourse was Impacted, Describe Fu Describe Cause of Problem and Remedial A Pipeline leak was detected by a pumper. Pipeline leak was detected by a pumper. Pipeline leak was detected by a pumper. Pipeline leak was detected and Cleanup Action A liquid spill of about 1bbl occurred as part Response and Remediation Plan (March 9, 11 hereby certify that the information given at regulations all operators are required to report public health or the environment. The accept should their operations have failed to adequate or the environment. In addition, NMOCD at federal, state, or local laws and/or regulation Signature: Describe Automation for the environment. In addition, NMOCD at federal, state, or local laws and/or regulation Signature: Describe Automation for the environment. In addition, NMOCD at federal, state, or local laws and/or regulation Signature: Describe Automation for the fields Title: Director, Field Environment	Ily.* ction Taken.* peline segment was isolated Taken.* to f the leak. Remediation a 2015). www.is true and complete to rt and/or file certain release tance of a C-141 report by th tely investigate and remedia sceptance of a C-141 report s.	If YES, Volume Impacting to If YES, Volume Impacting to blown down, repaired following ctions will follow the Enterprise the best of my knowledge and u notifications and perform correct the NMOCD marked as "Final R the contamination that pose a thr does not relieve the operator of <u>OIL CON</u> Approved by District Supervise Approval Date: 12.0.15	e Products, Gene inderstand that puttive actions for meat to ground wat responsibility for SERVATION By Mile or.	ral Release Notification, rsuant to NMOCD rules and deases which may endanger elieve the operator of liability er, surface water, human health compliance with any other <u>NDIVISION</u> <u>Summum</u> n Date: NIA		
Was a Watercourse Reached? If a Watercourse was Impacted, Describe Fu Describe Cause of Problem and Remedial A Pipeline leak was detected by a pumper. Pion ROW. Describe Area Affected and Cleanup Action A liquid spill of about 1bbl occurred as park Response and Remediation Plan (March 9, I hereby certify that the information given at regulations all operators are required to report public health or the environment. The accept should their operations have failed to adequate or the environment. In addition, NMOCD at federal, state, or local laws and/or regulation Signature: JIPUL Julid Printed Name: Jon E. Fields Title: Director, Field Environment E-mail Address: jeflelds@eprod.com	Ily.* ction Taken.* peline segment was isolated Taken.* i of the leak. Remediation a 2015). www is true and complete to rt and/or file certain releaso tance of a C-141 report by t tely investigate and remedia coeptance of a C-141 report s. ental	If YES, Volume Impacting to If YES, Volume Impacting to blown down, repaired following ctions will follow the Enterprise the best of my knowledge and un notifications and perform correct the NMOCD marked as "Final R the contamination that pose a thr does not relieve the operator of <u>OIL CON</u> Approved by District Supervise Approval Date: 12 9 19 Gravititiziti of Approv & C.D.	ng standard one- e Products, Gene inderstand that pu- tive actions for n eport" does not n eat to ground wal responsibility for SERVATION By Miles Expiration Rules & Gu	ral Release Notification, rsuant to NMOCD rules and cleases which may endanger elieve the operator of liability er, surface water, human health compliance with any other <u>NDIVISION</u> <u>Summum</u> a Date: NIA		
Was a Watercourse Reached? Yes If a Watercourse was Impacted, Describe Fu Describe Cause of Problem and Remedial A Pipeline leak was detected by a pumper. Pi on ROW. Describe Area Affected and Cleanup Action A liquid spill of about 1bbl occurred as part Response and Remediation Plan (March 9, I hereby certify that the information given at regulations all operators are required to repo public health or the environment. The accep should their operations have failed to adeque or the environment. In addition, NMOCD au federal, state, or local laws and/or regulation Signature: Describe Jon E. Fields	Ily.* ction Taken.* peline segment was isolated Taken.* Tof the leak. Remediation a 2015). pove is true and complete to rt and/or file certain release tance of a C-141 report by the tely investigate and remediation s. ental	If YES, Volume Impacting to If YES, Volume Impacting to blown down, repaired following ctions will follow the Enterprise the best of my knowledge and u notifications and perform correct the NMOCD marked as "Final R the contamination that pose a thr does not relieve the operator of <u>OIL CON</u> Approved by District Supervise Approval Date: 12.0.15	ng standard one- e Products, Gene inderstand that pu- tive actions for n eport" does not n eat to ground wal responsibility for SERVATION By Miles Expiration Rules & Gu	ral Release Notification, rsuant to NMOCD rules and cleases which may endanger elieve the operator of liability er, surface water, human health compliance with any other <u>NDIVISION</u> <u>Summum</u> a Date: NIA		

	Revision
District II Energy Miner	of New Mexico rals and Natural Resources Received 9/26/2016 Revised August 8, 2011
District III 1000 Rio Brazos Road, Aztec, NM 87410 District IV 1220 So	Submit 1 Copy to appropriate District Office in accordance with 19.15.29 NMAC.
1220 S. St. Francis Dr., Santa Fe, NM 87505	a Fe, NM 87505
Release Notificat	ion and Corrective Action
Name of Company Enterprise Field Services LLC	OPERATOR Initial Report Final Report
PO Box 4324, Houston, TX 77210	Contact Alena Miro Telephone No. 575-628-6802
Facility Name Pipeline ROW, Lateral A-1-2RP-3433	Facility Type: Gas Gathering Pipeline
Surface Owner Donald Sanders Mineral Owner	
LOCATI	ON OF RELEASE
	South Line Feet from the East/West Line County South 456 East Eddy
Latitude: <u>N32.3130</u>	
NATUR	RE OF RELEASE
Type of Release Natural Gas and pipeline liquids	Volume of Release: 158 MCF Volume Recovered: N/A gas and 9bbl liquid (REVISED)
Source of Release Pipeline Leak.	Date and Hour of Occurrence Date and Hour of Discovery
Was Immediate Notice Given?	If YES, To Whom?
By Whom?	Date and Hour
Was a Watercourse Reached?	If YES, Volume Impacting the Watercourse.
If a Watercourse was Impacted, Describe Fully.*	
Describe Cause of Problem and Remedial Action Taken.*	
2RP-3433: Pipeline leak was detected by a pumper. Pipeline segmen liquid was originally estimated, however, upon excavation and remed to be about 9 bbl.	t was isolated, blown down, repaired following standard one-call. About 1 bbl of iation of the affected soil, the total volume of pipeline liquids released is estimated
Describe Area Affected and Cleanup Action Taken.*	
A liquid spill of approximately 9bbls occurred as part of the leak. Rem Response and Remediation Plan (March 9, 2015).	rediation actions followed the Enterprise Products, General Release Notification,
public health or the environment. The acceptance of a C-141 report by t should their operations have failed to adequately investigate and remedi	the best of my knowledge and understand that pursuant to NMOCD rules and notifications and perform corrective actions for releases which may endanger the NMOCD marked as "Final Report" does not relieve the operator of liability ate contamination that pose a threat to ground water, surface water, human health does not relieve the operator of responsibility for compliance with any other
Signature: In E Fund	OIL CONSERVATION DIVISION
Printed Name: Jon E. Fields	Approved by District Supervisor: Accepted for Record
Title: Director, Field Environmental	Approval Date: 9/26/16 Expiration Date: N/A
E-mail Address: jefields@eprod.com	Conditions of Approval:
Date: 9/23/2016 Phone: 713-381-6684	2RP-3433 Revision
Attach Additional Sheets If Necessary	



APPENDIX F

Waste Manifests

	LEA LAND DISPOSAL MILE MARKER #64 US HWY 62/180 · 30 MILES E					KIC	0
	LEA LA	· ·	PHONE (405) 236-4	1257 P)4	R
NON	HAZARDOUS WASTE MANIFEST NO	115222	1. PA	GEOF	2. TRAII	.er no.	# 510
G	Enterprise ELELE SERVICES	BEX 1508 STATE	2 10 - 108		PICK-UP DATE 8/5/2016 TNRCC I.D. NC		
E	(575) 8857235 CARISON 7. NAME OR DESCRIPTION OF WASTE SHIPPED:	NMX		221 TAINERS	9. TOTAL QUANTITY	10. UNIT Wt/Vol.	11. TEXAS WASTE ID #
N	a. Non-Regulated, Non Hazardous Waste	1	1	CM			
E	с.						
R	^{d.} 50,780 43,840 49,780	5			13. WASTE P		0
A	LATERAL A-4 N 23411	TQI	44	:421	15. WASTER	KOFILE N	708582
T	IA. IN CASE OF EMERG NAME PHONE NO Kin Slaughter 575-887-4048		L, CO	NTACT	24-HOUR	. EMERGE	NCY NO.
0	15. GENERATOR'S CERTIFICATION: I Hereby declare that shipping name and are classified, packed, marked, and labeled, and are in al international and national government regulations, including applicable stat	I respects in proper co	ndition fo	or transpor	t by highway acc	cording to a	pplicable
R	PRINTED/TYPED NAME CO. MAN: ALBERTO MADRID	SIGNATURE			A Hengite		DATE
Т	16. TRANSPORTER (1)	17.	TI	RANSPO	ORTER (2)		
R A	NAME: <u>B&R TRUCKING</u>	NAME:					
N S	TEXAS I.D. NO.	TEXAS I.D. NO.					
Р	IN CASE OF EMERGENCY CONTACT: TREY HUGHES	IN CASE OF EME	ERGENC	Y CONTA	.CT:		
O R	EMERGENCY PHONE: (575) 361-3217	EMERGENCY PH					
Т	18. TRANSPORTER (1): Acknowledgment of receipt of material	19. TRANSPO	KTER	(2): Ackn	lowledgment of	receipt of m	aterial
E R	PRINTED/TYPED NAME / Charles Delgado Jr.	PRINTED/TYPEI	O NAME				
S	SIGNATURE CALL DATE 8/5/	2048NATURE			<u> </u>	DATE	
	ADDRESS:				PHONE:		
DF		e Marker 64, U. Ailes East of Ca			80,	575-88	7-4048
I A S C P I	PERMIT NO. WM-01-035 - New Mexico	20. COMMENTS			<u></u> ,		
O L S I A T	21. DISPOSAL FACILITY'S CERTIFICATION: I Hereby of facility is authorized and permitted to receive such wastes.	certify that the above of	described	wastes we	ere delivered to t	his facility,	that the
LY	AUTHORIZED SIGNATURE	CELL NO.		DAT	`E 8/5/2016	1 r	ME 7:57
GENER	ATOR: COPIES 1 & 6 DISPOSAL SITI	E. CODIES 2 & 3		5 5 T	- et a - service de la -		COPIES 4 & 5

•

٩.,

114

0.0.01		
COPV	ъ.	

LEA LAND DISPOSAL SITE NEW MEXICO MILE MARKER #64 US HWY 62/180 • 30 MILES EAST OF CARLSBAD, NM • PHONE (575) 887-4048										
LEA LAND, LLC 1300 WEST MAIN STREET • OKLAHOMA CITY, OK 73106 • PHONE (405) 236-4257 BAR										
NOT	V-HAZARDOUS WASTE MANIFEST NO	115224	1. PA	GEOF	2. TRAIL	.er no. 🗧	#59			
G	3. COMPANY NAME Enterprise Field SERVICES 4. ADDRESS P.C PHONE NO. (515) COLOR TO ZIE CARISBO	ZIP 6. TNRCC I.D. NO.								
E	7. NAME OR DESCRIPTION OF WASTE SHIPPED:	im tezas	and a local diversion of the local diversion	ZZI TAINERS Type	9. TOTAL QUANTITY	10. UNIT Wt/Vol.	11. TEXAS WASTE ID #			
N	^{a.} Non-Regulated, Non Hazardous Waste		1	CM						
E	b. c.									
R	^d 50,740 52,200				13. WASTE P					
A	12. COMMENTS OR SPECIAL INSTRUCTIONS: LATERAL A-1 N 23411	10294	5	o. 708582						
Т	IA. IN CASE OF EMERGENCY OR SPILL, CONTACT NAME PHONE NO Kin Slaughter 575-887-4048									
0	15. GENERATOR'S CERTIFICATION: I Hereby declare that shipping name and are classified, packed, marked, and labeled, and are in al international and national government regulations, including applicable state	l respects in proper con	ndition fo	or transport	by highway acc	ording to a	pplicable			
R	PRINTED/TYPED NAME CO. MAN: ALBERTO MADRID	SIGNATURE					DATE			
T R A N S P O	16. TRANSPORTER (1) 17. TRANSPORTER (2) NAME: B & R TRUCKING NAME: TEXAS I.D. NO. TEXAS I.D. NO. TEXAS I.D. NO. IN CASE OF EMERGENCY CONTACT: TREY HUGHES IN CASE OF EMERGENCY CONTACT: EMERGENCY PHONE: (575) 361-3217 EMERGENCY PHONE:									
R T E R S	EMERGENCY PHONE: 1975) 301-3217 EMERGENCY PHONE: 18. TRANSPORTER (1): Acknowledgment of receipt of material 19. TRANSPORTER (2): Acknowledgment of receipt of material PRINTED/TYPED NAME PRINTED/TYPED NAME SIGNATURE 8/5/2016 SIGNATURE DATE									
D F I A	Address: Lea Land, LLC Mile	Marker 64, U. Ailes East of Ca	S. Hw	y 62/18	PHONE:	575-88	7-4048			
S C P I O L	PERMIT NO. WM-01-035 - New Mexico	20. COMMENTS								
S I A T	21. DISPOSAL FACILITY'S CERTIFICATION: 1 Hereby of facility is authorized and permitted to receive such wastes.	certify that the above d	escribed	wastes wer	e delivered to the	nis facility,	that the			
LY	AUTHORIZED SIGNATURE	CELL NO.		DAT	8/5/2016	(ME 8:25			
GENER	ATOR: COPIES 1 & 6 DISPOSAL SITI	E. COPI			TRANSF	OR				

	LEA LAND DISPOS MILE MARKER #64 US HWY 62/180 • 30						XIC	0	
LEA LAND, LLC 1300 WEST MAIN STREET • OKLAHOMA CITY, OK 73106 • PHONE (405) 236-4257 B+R									
NON	HAZARDOUS WASTE MANIFEST	NO	115215	1. PA	GEO	0F 2. TRAII	LER NO.	+29	
G	3. COMPANY NAME Field Services 2162 C PHONE NO. CITY		CE STATE		1.65	. PICK-UP DATE 8/4/2016 . TNRCC I.D. NC	su an		
E	(432) 230-1414 Midland	d	TX 79703		TAINER		10. UNIT	11. TEXAS	
	7. NAME OR DESCRIPTION OF WASTE SHIPPED:			No.	Туре	QUANTITY	Wt/Vol.	WASTE ID #	
N	^{a.} Non-Regulated, Non-Hazardous Waste b.			1	СМ	37-			
E	c.								
R	· 52,020 53.020								
A	12. COMMENTS OR SPECIAL INSTRUCTIONS: LATERAL A-1 N 23411	16)	105.04	Ð		13. WASTE P	ROFILE N	0. 708582	
т	In Case of Emergency or Spill, contact NAME PHONE NO Kin Slaughter 575-887-4048							NCY NO.	
0	15. GENERATOR'S CERTIFICATION: I Hereby declare that the contents of this consignment are fully and accurately described above by pro shipping name and are classified, packed, marked, and labeled, and are in all respects in proper condition for transport by highway according to applicable international and national government regulations, including applicable state regulations, and are the same materials previously approved by LEA LAND, L							nplicable	
R	PRINTED/TYPED NAME CO. MAN: ALBERTO MADRID		SIGNATURE					DATE	
T R A N S P O	16. TRANSPORTER (1) 17. TRANSPORTER (2) NAME: B&R:TRUCKING NAME: TEXAS I.D. NO. TEXAS I.D. NO. TEXAS I.D. NO. IN CASE OF EMERGENCY CONTACT: TREY HUGHES: IN CASE OF EMERGENCY CONTACT: EMERGENCY PHONE: (575) 361-3217 EMERGENCY PHONE:								
R T E R	18. TRANSPORTER (1): Acknowledgment of receipt of material PRINTED/TYPED NAME Color Diagon JT PRINTED/TYPED NAME								
S	SIGNATURE CALL DATE		2016 SIGNATURE	- 60.0		<u>Ľ</u>	ATE		
D F I A	Lea Land, LLC	Mile	Marker 64, U.S files East of Ca			80, PHONE:	575-88	7-4048	
S C P I O L	PERMIT NO. WM-01-035 - New Mexico 20. COMMENTS								
S I A T	21.DISPOSAL FACILITY'S CERTIFICATION: I facility is authorized and permitted to receive such wastes.	l Hereby c	ertify that the above de	escribed	wastes w	ere delivered to th	uis facility, t	hat the	
LY	AUTHORIZED SIGNATURE		CELL NO.	/	DA	TE 8/4/2016		2:35	
GENER	ATOR: COPIES 1 & 6 DISPOS	SAL SITE	COPIES 2 & 3		1.1.1.1	TRANSP	ORTERS: (COPIES 4 & 5	

. .

	LEA LAND DISPO MILE MARKER #64 US HWY 62/180 • 3	SAL SITE	N	EW PHONE (5	ME2 575) 887-4048	XIC	0	
		A LAND, LLC				5¢F	3	
NO	A REAL PROPERTY AND	мо 115216	1. PA	GEOF	2. TRAII	LER NO. 7	\$59	
G E	PHONE NO. (132) 230-1414 (1432) 230-1414	commerce STATE		ZIP 6.	PICK-UP DATE 8/4/2016 TNRCC I.D. NC).		
N	⁷ . NAME OR DESCRIPTION OF WASTE SHIPPED: ^{a.} Non-Regulated, Non Hazardous Waste		8. CON No.	TAINERS Type CM	9. TOTAL QUANTITY	10. UNIT Wt/Vol.	11. TEXAS WASTE ID #	
Е	b. c.							
R	47,200 50,720							
A	12. COMMENTS OR SPECIAL INSTRUCTIONS: LATERAL A-1 N 23411	TO 979	D	5 er •	13. WASTE P	ROFILE NO	^{).} 708582	
Т	NAME PHONE N	MERGENCY OR SPIL	L, CON	NTACT	24-HOUR	EMERGEN	ICY NO.	
0	15.GENERATOR'S CERTIFICATION: I Hereby dec shipping name and are classified, packed, marked, and labeled, and international and national government regulations, including appli	clare that the contents of this co d are in all respects in proper con- icable state regulations, and are	nsignmen ndition fo the same	t are fully r transport materials p	and accurately of by highway accorreviously appro-	lescribed ab ording to ap ved by LEA	pove by proper plicable	
R	PRINTED/TYPED NAME CO. MAN: ALBERTO MADRID	SIGNATURE					DATE	
T R A N S P O R	16. TRANSPORTER (1) 17. TRANSPORTER (2) NAME: B & R TRUCKING NAME: TEXAS I.D. NO. TEXAS I.D. NO. TEXAS I.D. NO. IN CASE OF EMERGENCY CONTACT: TREY HUGHES IN CASE OF EMERGENCY CONTACT: EMERGENCY PHONE: (575) 361-3217 EMERGENCY PHONE:							
T E R S	18. TRANSPORTER (1): Acknowledgment of receipt of material 19. TRANSPORTER (2): Acknowledgment of receipt of material PRINTED/TYPED NAME 9. TRANSPORTER (2): Acknowledgment of receipt of material PRINTED/TYPED NAME 9. TRANSPORTER (2): Acknowledgment of receipt of material SIGNATURE 8/4/2018-							
	SIGNATURE	SIGNATURE			DA	<u>TE</u>		
D F I A	Lea Land, LLC	s: Mile Marker 64, U.S _30 Miles East of Ca:), PHONE:	575-887	-4048	
SC PI DL SI	PERMIT NO. WM-01-035 - New Mexico 21. DISPOSAL FACILITY'S CERTIFICATION: I I facility is authorized and permitted to receive such wastes.	20. COMMENTS			delivered to this	facility, the	at the	
	AUTHORIZED SIGNATURE	CELL NO.		DATE	8/4/2016	TIMI		

mount +

LEA LAND DISPOSAL SITE NEW MEXICO MILE MARKER #64 US HWY 62/180 • 30 MILES EAST OF CARLSBAD, NM • PHONE (575) 887-4048									
LEA LAND, LLC 1300 WEST MAIN STREET • OKLAHOMA CITY, OK 73106 • PHONE (405) 236-4257									
NON	HAZARDOUS WASTE MANIFEST NO	115112	1. PA	GEOF	2. TRAII	ER NO.	28		
G	3. COMPANY NAME *Enterprise Field Services LLC 4. ADDRESS P.O BOX 150	8		5.	PICK-UP DATE 7/21/2016				
E	PHONE NO. (575) 885-7236 Carisbad	STATE NM 88221	50 J	ZIP 6.	TNRCC I.D. NC).			
12	7. NAME OR DESCRIPTION OF WASTE SHIPPED:		8. CON Ng.	TAINERS	9. TOTAL QUANTITY	10. UNIT Wt/Vol.	11. TEXAS WASTE ID #		
N	Non-Regulated, Non Hazardous Waste	ini anitari	1.	GM					
E	b.								
Ľ	c.								
R	" 4342D 4096D								
A	12. COMMENTS OR SPECIAL INSTRUCTIONS:	84.38	$\hat{\mathbf{D}}$		13. WASTE P	ROFILE N 7	0. 08582		
	14. IN CASE OF EMERG		L, CO	NTACT	24 HOLD	EMERGE	NCY NO		
Т	NAME PHONE NO Kin Slaughter 575-887-4048		,		24-11001	. EMERGE	NCT NO.		
0	15.GENERATOR'S CERTIFICATION: I Hereby declare that shipping name and are classified, packed, marked, and labeled, and are in a international and national government regulations, including applicable sta	Il respects in proper co	ndition f	or transpo	rt by highway acc	cording to a	pplicable		
R	PRINTED/TYPED NAME ATTN: JEREMIAH HANWAY	SIGNATURE					DATE		
TR	16. TRANSPORTER (1)	17.	T	RANSP	ORTER (2)				
A	NAME: SOTELO TRUCKING	NAME:							
N S	TEXAS I.D. NO. IN CASE OF EMERGENCY CONTACT:	TEXAS I.D. NO.	DOENO		VCT.				
P O	EMERGENCY PHONE: (575) 708-3842	EMERGENCY PH							
R T	18. TRANSPORTER (1): Acknowledgment of receipt of material	19. TRANSPO	RTER	(2): Ack	nowledgment of	receipt of m	naterial		
E R	PRINTED/TYPED NAME JOSE Softably	PRINTED/TYPEI) NAME						
S	SIGNATURE The Solo DATE	SIGNATURE			I	DATE			
DF	· · · · · · · · · · · · · · · · · · ·	e Marker 64, U. Miles East of Ca			80, PHONE:	575-88	37-4048		
I A S C P I	PERMIT NO. WM-01-035 - New Mexico	20. COMMENTS							
O L S I A T	21. DISPOSAL FACILITY'S CERTIFICATION: I Hereby facility is authorized and permitted to receive such wastes.	certify that the above of	described	l wastes w	ere delivered to t	his facility,	that the		
LY	AUTHORIZED SIGNATURE	CELL NO:	de Calif	DA'	TE 7/21/2016	TI			
GENER	ATOR: COPIES 1 & 6 DISTOSAL SIT	TE: COPIES 2 & 3		0	TRANS	PORTERS:	COPIES 4 & 5		

	LEA LAND DIS MILE MARKER #64 US HWY								KIC	0			
LEA LAND, LLC 1300 WEST MAIN STREET • OKLAHOMA CITY, OK 73106 • PHONE (405) 236-4257													
NON	-HAZARDOUS WASTE MANIFI	EST	NO 1	15115	1. PA	.GE(DF	2. TRAIL	ER NO	28			
G	G Services LLC 4. ADDRESS Enterprise Field Services LLC P.O BOX 1508							5. PICK-UP DATE 7/21/2016					
	PHONE NO. (575) 885-7236 "I. CITY STATE Carisbad NM 88221					ZIP	5. TNR	CC I.D. NO).	3			
E	7. NAME OR DESCRIPTION OF WASTE SHIPPED:				8. CON	ITAINER		. TOTAL JANTITY					
N	_Non-Regulated, Non Hazardous Wast a.	8			Ng. Tonga								
Е	b.												
Ľ	c. WT:												
R	d. 45,380						12	WASTE D					
А	12. COMMENTS OR SPECIAL INSTRUCTIONS: LATERAL A-1						. 13	. WASTE P).)8582			
Т	IN CASE OF EMERGENCY OR SPILL, CONTACT NAME PHONE NO Kin Slaughter 575-887-4048												
0	15. GENERATOR'S CERTIFICATION: I shipping name and are classified, packed, marked, and international and national government regulations, inc	l labeled, a	nd are in al	l respects in proper co	ndition f	or transp	ort by l	highway acc	ording to a	oplicable			
R	PRINTED/TYPED NAME ATTN: JEREMIAH HANWAY			SIGNATU	14					DATE			
T R	16. TRANSPORTER (1)	10		17.	TI	RANS	PORT	TER (2)					
A N	NAME: SOTELO TRUCKIN	11.5		NAME:									
S	TEXAS I.D. NO.	ose so	DTELO	TEXAS I.D. NO. IN CASE OF EME	RGENC	Y CON	TACT						
P O) 706-3	842	EMERGENCY PH									
R T	18. TRANSPORTER (1): Acknowledgment o	f receipt o	f material	19. TRA SPO		(2): Ac	knowle	dgment of i	receipt	aterial			
E R	PRINTED/TYPED NAME	oteli	J	PRINTE /TYPEL	O NAME								
S	SIGNATURE An Sold	DATE		2018 SIGNAT RE				I	DATE				
		ADDR		M. 1 64 TT	C II	(0)	100	PHONE:	575.00	7 4049			
DF	Lea Land, LLC /			Marker 64, U.S. Hwy 62/180, 575-887-4048 Iiles East of Carlsbad, NM						/-4048			
I A S C P I	PERMIT NO. 20. COMMENTS												
OL SI	21. DISPOSAL FACILITY'S CERTIFICATION: I Hereby certify that the above facility is authorized and permitted to receive such wastes.				described	l wastes	were de	elivered to the	his facility,	that the			
A T L Y	AUTHORIZED SIGNATURE			CELL		- 2 (AR)	ARCE (P)	21/28-18	TI	ME			
	Innos Monzal	12							ź	3:00			
GENE	ATOR: COPIES 1 & 6	0	OSAL SIT	COPIES									