Form 3160-5 (August 1999)

Final Abandonmment

13.

UNITED STATES DEPARTMENT OF THE INTERIOR BUREAU OF LAND MANAGEMENT

COPANTES EIVED

FORM APPROVED OMB No. 1004-0135

Expires November 30, 2000

SUNDRY NOTICES A	AND REPORTS	ON WELL	S

NMLC 02862

Serial No.

Do not use this form for proposals to drill or to re-enter an abandon well. Lee Form 3160-3 (APD) for such proposals

Change Plans

aband	on well. Use Form 3160-3	(APD) for such proposals	s.		
		·		7. If Unit or CA/Ag	reement, Name and/or No.
SUB	MIT IN TRIPLICATE - Other in	structions on reverse side		PLU	NMNM71016X
Type of Well			<u> </u>	8. Well Name and	No.
☑ Oil Well ☐ Gas Wel	Other			Pok	er Lake Unit #362H
2. Name of Operator				9. API Well No.	
BOPCO, L.P.				30-0	015-40799
3a. Address	3b.	Phone No. (include area code)		10. Field and Pool	l, or Exploratory Area
P.O. Box 2760 Midland,	Texas 79702-2760	(432) 683-2277		Nash	n Draw(Del,BS Avalon Sd)
4. Location of Well (Footage, Sec., T., F	., M., or Survey Description)			11. County or Pari	ish, State
SEC 28, T24S, R30 Lat: N32.182872 Lor	E, 550' FSL, 1100' FEL g: W103.880636			EDI	DY COUNTY, N.M.
12. CHECK AP	PROPRIATE BOX(ES) T	O INDICATE NATURE	OF NOTICE, R	EPORT, OR OT	THER DATA
TYPE OF SUBMISSION		TYF	E OF ACTION		
Notice of Itent	☐ Acidize	Deepen	Production	(Start/ Resume)	
	☐ Alter Casing	Fracture Treat	Reclamatio	n	
☐ Subsequent Report	☐ Casing Repair	New Construction	☐ Recomplete	9	☐ Other

Discribe Proposed or Completed Operation (clearly state all pertinent details, including estimated starting date of any proposed work and approximate duration thereof. If the proposed is to deepen directionally or recomplete horizontally, give subsurface locations measured and true vertical depths of all pertinent markers and zones. Attach the Bond under which the work will be performed or provide the Bond No. on file with BLM/BIA. Required subsequent reports shall be filed within 30 days following completion of the involved operations. If the operation results in a multiple completion or recompletion in a new interval, a Form 3160-4 shall be filed once testing has been completed. Final Abandonment Notices shall be filed only after all requirements, including reclamation, have been completed, and the operator has determined that the site is ready for final inspection.)

Plug and Abandon Temporarily Abandon

Water Disposal

Convert to Injection | Plug Back

B0PCO, L.P. respectfully requests to install a overhead power line consting of 12,470 volts that will service the Poker Lake Unit #362H well pad located in section 28, T24, R30. The power line will be +/-1,787' in length and parallel existing lease roads. The proposed power line will connect from a proposed power line that will service the Poker Lake Unit 363H well pad located in section 33, T24, R30. The route has been previously arch cleared. A map and survey plat is attached showing powerline route.

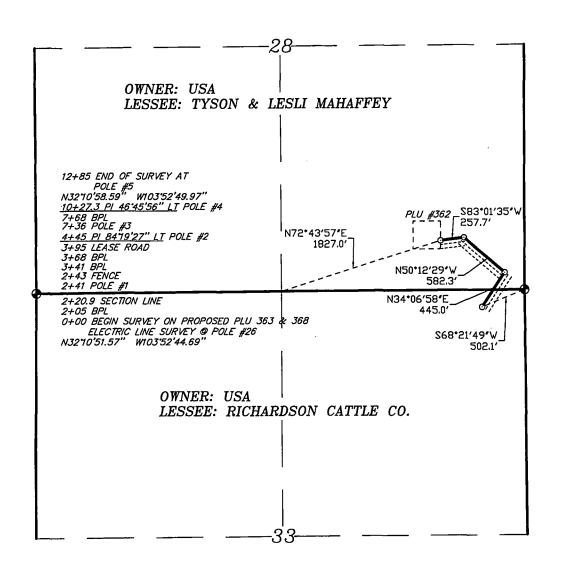
If you have any questions please do not hesitate to call David Corgill at (575) 725 9164

Accordad for to				
Accepted for re- NMOCD	1091 hos	REC	EIVED	
	2/26/0	FEB	25 2013	
14. I hereby certify that the foregoing is true and correct	Title	A:BBOOF		
Name (Printed/Typed) David Corgill	Production Foreman	I TO MOCE	ARTESIA	
Signature // Cera//	Date 1/23/2013			
TIHIS SPACE FOR FEDERAL C	DRIST/ATIE OFFICE USE	$A_{ijk}^{*}(t)$		
Approved by /s/ Don Peterson	Title FIELD MANAGER	PEB FEB	1 5 2013	
Conditions of approval, if any, are attached. Approval of this notice does not warrant or	Office	1		
certify that the applicant holds legal or equitable title to those rights in the subject lease which would entitle the applicant to conduct operations thereon.	CARLSBAD FIELD OFFICE		,\	
Title 18 LLS C. Section 1001, makes it a crime for any person knowingly and willfully to make to	any department or agency of the United States	any false fictition	IS OF	

(instructions on reverse)

fraudulent statements or representations as to any matter within its jurisdiction.

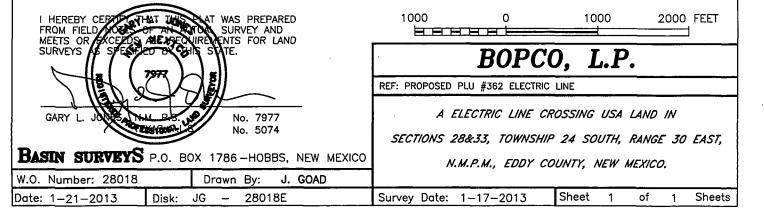
SECTIONS 28&33, TOWNSHIP 24 SOUTH, RANGE 30 EAST, N.M.P.M., EDDY COUNTY, NEW MEXICO.

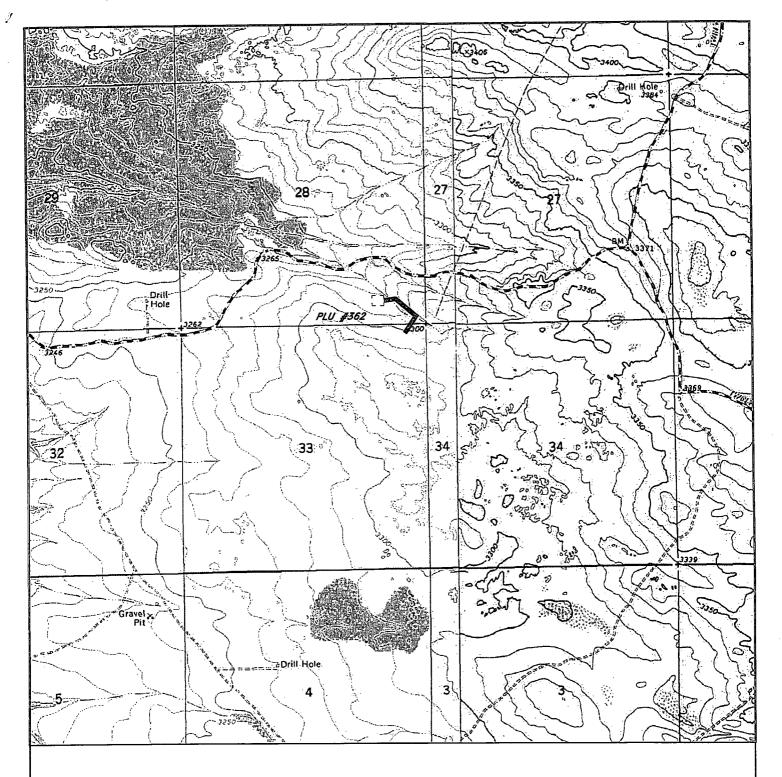


L<u>EGAL DESCRIPTIO</u>N

A STRIP OF LAND 30.0 FEET WIDE, LOCATED IN SECTIONS 28&33, TOWNSHIP 24 SOUTH, RANGE 30 EAST, N.M.P.M., EDDY COUNTY, NEW MEXICO AND BEING 15.0 FEET LEFT AND RIGHT OF THE ABOVE PLATTED CENTERLINE SURVEY.

SECTION 28 1064.1 FEET = 0.20 MILES = 64.49 RODS = 0.73 ACRES SECTION 33 220.9 FEET = 0.04 MILES = 13.39 RODS = 0.15 ACRES TOTAL 1285.0 FEET = 0.24 MILES = 77.88 RODS = 0.88 ACRES





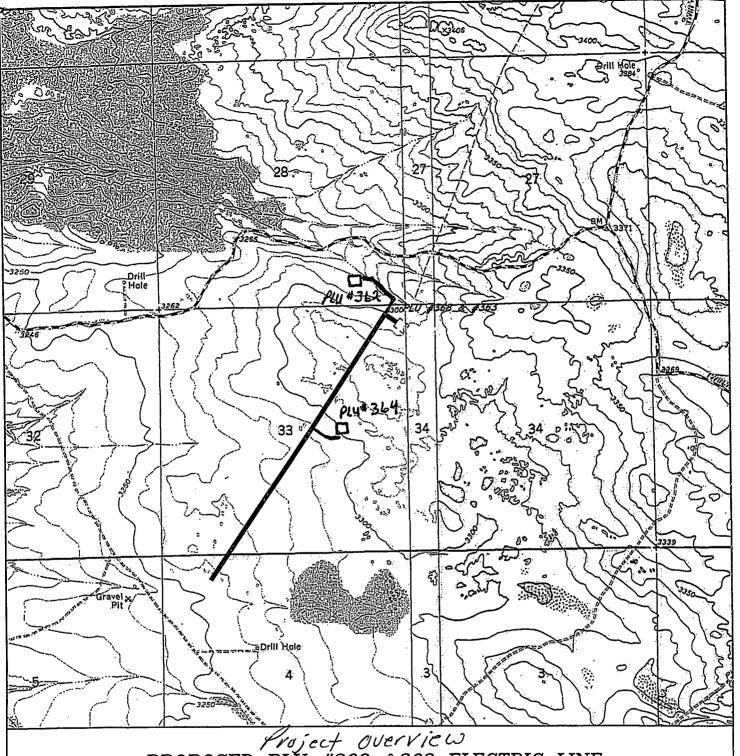
PROPOSED PLU #362 ELECTRIC LINE Sections 28&33, Township 24 South, Range 30 East, N.M.P.M., Eddy County, New Mexico.



P.O. Box 1786 1120 N. West County Rd. Hobbs, New Mexico 88241 (575) 393-7316 - Office (575) 392-2206 - Fax basinsurveys.com

W.O. N	umber:	JG	-	28018E	
Survey	Date:	1-	17-2	2013	Ì
Scale:	1" = 2	000'		Law Sold on Sold Survey 1964 Plates (1984 Sol	
Date	1_21_4	2013		THE PERSON NAMED IN COLUMN TWO IS NOT THE PERSON NAMED IN COLUMN TWO IS NAMED IN CO	٦

BOPCO, L.P.



PROPOSED PLU #368 &363 ELECTRIC LINE Section 4, Township 25 South, Range 30 East, Section 33, Township 24 South, Range 30 East, N.M.P.M., Eddy County, New Mexico.



P.O. Box 1786 1120 N. West County Rd. Hobbs, New Mexico 88241 (575) 393—7316 — Office (575) 392—2206 — Fax basinsurveys.com

W.O. Number: JG — 28017E

Survey Date: 1-17-2013

Scale: 1" = 2000'

Date: 1-21-2013

BOPCO, L.P.

Company Reference: BOPCO, L.P. Well No. & Name: Poker Lake Unit 362H Poker Lake Unit 363H Poker Lake Unit 364H

STANDARD STIPULATIONS FOR OVERHEAD ELECTRIC DISTRIBUTION LINES

A copy of the grant and attachments, including stipulations, survey plat and/or map, will be on location during construction. BLM personnel may request to you a copy of your permit during construction to ensure compliance with all stipulations.

Holder agrees to comply with the following stipulations to the satisfaction of the Authorized Officer:

- 1. The holder shall indemnify the United States against any liability for damage to life or property arising from the occupancy or use of public lands under this grant.
- 2. The holder shall comply with all applicable Federal laws and regulations existing or hereafter enacted or promulgated. In any event, the holder shall comply with the Toxic Substances Control Act of 1976 as amended, 15 USC 2601 et seq. (1982) with regards to any toxic substances that are used, generated by or stored on the right-of-way or on facilities authorized under this right-of-way grant. (See 40 CFR, Part 702-799 and especially, provisions on polychlorinated biphenyls, 40 CFR 761.1-761.193.) Additionally, any release of toxic substances (leaks, spills, etc.) in excess of the reportable quantity established by 40 CFR, Part 117 shall be reported as required by the Comprehensive Environmental Response, Compensation, and Liability Act, section 102b. A copy of any report required or requested by any Federal agency or State government as a result of a reportable release or spill of any toxic substances shall be furnished to the authorized officer concurrent with the filing of the reports to the involved Federal agency or State government.
- 3. The holder agrees to indemnify the United States against any liability arising from the release of any hazardous substance or hazardous waste (as these terms are defined in the Comprehensive Environmental Response, Compensation and Liability Act of 1980, 42 U.S.C. 9601, et seq. or the Resource Conservation and Recovery Act, 42 U.S.C. 6901, et seq.) on the Right-of-Way (unless the release or threatened release is wholly unrelated to the Right-of-Way holder's activity on the Right-of-Way), or resulting from the activity of the Right-of-Way holder on the Right-of-Way. This agreement applies without regard to whether a release is caused by the holder, its agent, or unrelated third parties.
- 4. There will be no clearing or blading of the right-of-way unless otherwise agreed to in writing by the Authorized Officer.
- 5. Power lines shall be constructed in accordance to standards outlined in "Suggested Practices for Raptor Protection on Power lines, " Raptor Research Foundation, Inc., 1981. The holder shall assume the burden and expense of proving that pole designs not shown in the above

publication are "raptor safe." Such proof shall be provided by a raptor expert approved by the Authorized Officer. The BLM reserves the right to require modification or additions to all powerline structures placed on this right-of-way, should they be necessary to ensure the safety of large perching birds. Such modifications and/or additions shall be made by the holder without liability or expense to the United States.

- 6. The holder shall minimize disturbance to existing fences and other improvements on public lands. The holder is required to promptly repair improvements to at least their former state. Functional use of these improvements will be maintained at all times. The holder will contact the owner of any improvements prior to disturbing them. When necessary to pass through a fence line, the fence shall be braced on both sides of the passageway prior to cutting the fence. No permanent gates will be allowed unless approved by the Authorized Officer.
- 7. The BLM serial number assigned to this authorization shall be posted in a permanent, conspicuous manner where the power line crosses roads and at all serviced facilities. Numbers will be at least two inches high and will be affixed to the pole nearest the road crossing and at the facilities served.
- 8. Upon cancellation, relinquishment, or expiration of this grant, the holder shall comply with those abandonment procedures as prescribed by the Authorized Officer.
- 9. All surface structures (poles, lines, transformers, etc.) shall be removed within 180 days of abandonment, relinquishment, or termination of use of the serviced facility or facilities or within 180 days of abandonment, relinquishment, cancellation, or expiration of this grant, whichever comes first. This will not apply where the power line extends service to an active, adjoining facility or facilities.
- 10. Any cultural and/or paleontological resource (historic or prehistoric site or object) discovered by the holder, or any person working on his behalf, on public or Federal land shall be immediately reported to the Authorized Officer. Holder shall suspend all operations in the immediate area of such discovery until written authorization to proceed is issued by the Authorized Officer. An evaluation of the discovery will be made by the Authorized Officer to determine appropriate actions to prevent the loss of significant cultural or scientific values. The holder will be responsible for the cost of evaluation and any decision as to proper mitigation measures will be made by the Authorized Officer after consulting with the holder.

11. Special Stipulations:

- For reclamation remove poles, lines, transformer, etc. and dispose of properly.
- Fill in any holes with soil from the poles removed.

Timing Limitation Stipulation/Condition of Approval for Lesser Prairie-Chicken:

Oil and gas activities including 3-D geophysical exploration, and drilling will not be allowed in lesser prairie-chicken habitat during the period from March 1st through June 15th annually. During that period, other activities that produce noise or involve human activity, such as the maintenance of oil and gas facilities, geophysical exploration other than 3-D operations, and pipeline, road, and well pad construction, will be allowed except between 3:00 am and 9:00 am.

The 3:00 am to 9:00 am restriction will not apply to normal, around-the-clock operations, such as venting, flaring, or pumping, which do not require a human presence during this period. Normal vehicle use on existing roads will not be restricted.