1220 S. St. Francis Dr., Santa Fe, NM 87505 Phone: (505) 476-3460 Fax: (505) 476-3462

DISTRICT IV

State of New Mexico Energy, Minerals & Natural Resources Department
OIL CONSERVATION DIVISION CEIV 1220 South St. Francis Dr. _JUL 1 8 2013 Santa Fe, New Mexico \$7505

Form C-102 Revised August 1, 2011 Submit one copy to appropriate District Office

DAMENDED REPORT

NMOCD ARTESIA WELL LOCATION AND ACREAGE DEDICATION PLAT

API Number	Pool Code Pool Name		lame	
30-015- <i>41555</i>	3250	30		
Property Code	Property Name			
38976	STO	3H		
OGRID No.		Elevation		
229137	COG C	3357'		

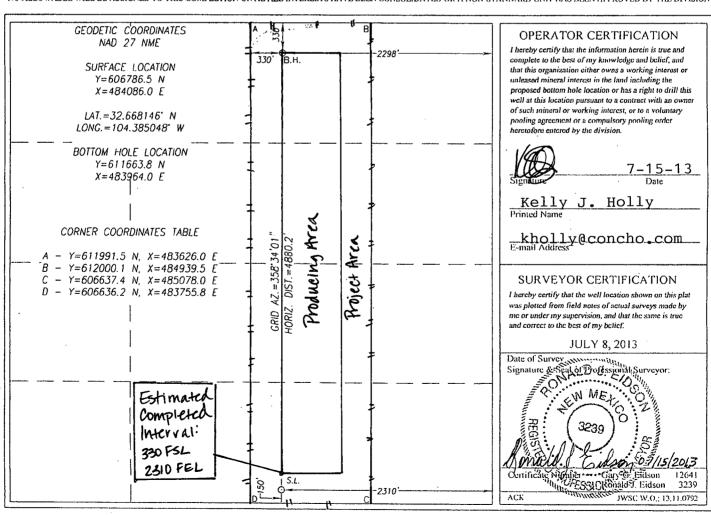
Surface Location

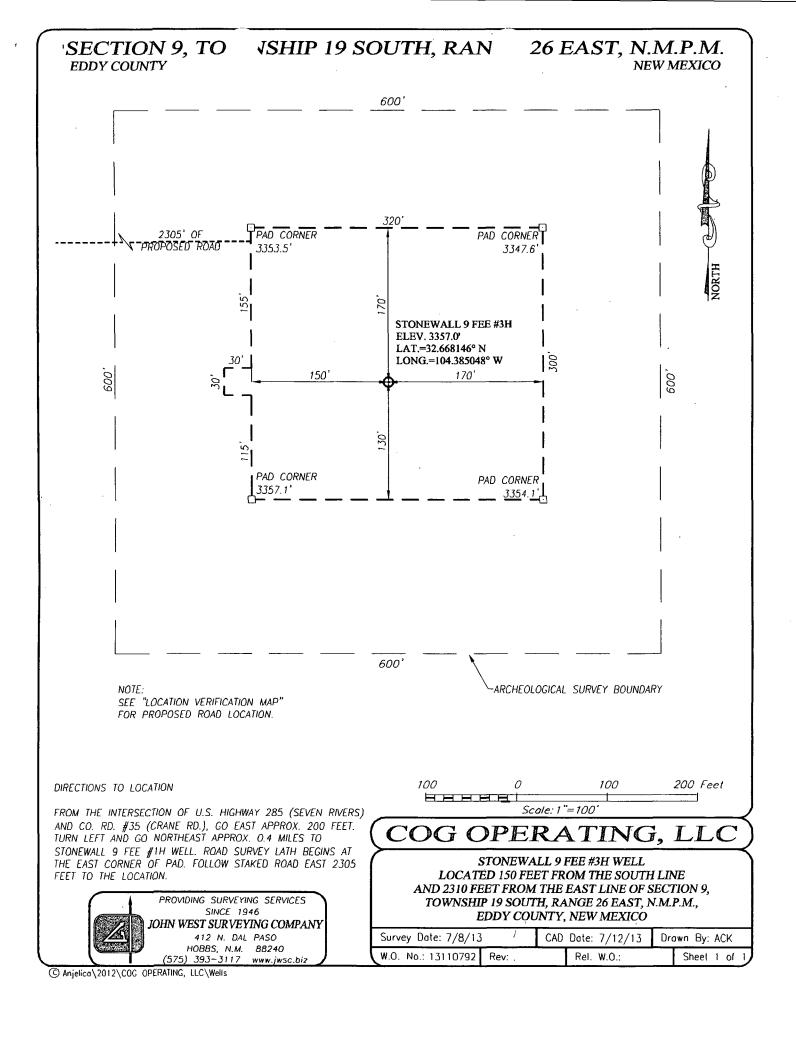
UL or lot No.	Section	Township	Range	Lot Idn	Feet from the	North/South line	Feet from the	Easi/West line	County
В	9	19-S	26-E		150	SOUTH	2310.	EAST	EDDY

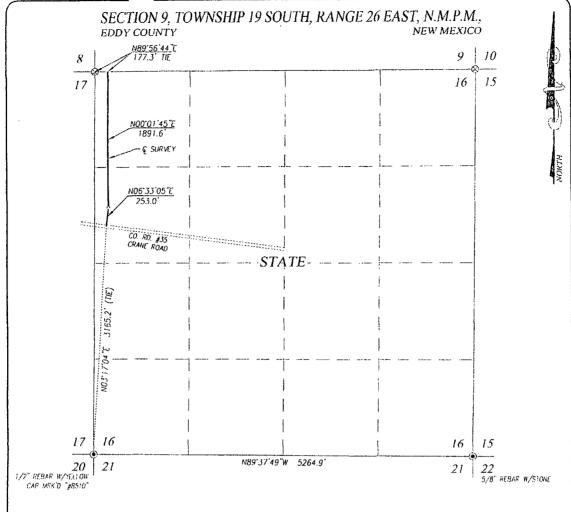
Bottom Hole Location If Different From Surface

UL or lot No.	Section 9	Township 19-S	Range 26-E	Lot Idn	Feet from the 330	North/South line NORTH	Feet from the 2298	East/West line EAST	County EDDY
Dedicated Acres	Joint or	Infill C	onsolidation C	ode Ord	er No.			<u>L</u>	

NO ALLOWABLE WILL BE ASSIGNED TO THIS COMPLETION UNTIL ALL INTERESTS HAVE BEEN CONSOLIDATED OR A NON-STANDARD UNIT HAS BEEN APPROVED BY THE DIVISION







DESCRIPTION

A STRIP OF LAND 20.0 FEET WIDE CROSSING STATE OF NEW MEXICO LAND IN SECTION 16, TOWNSHIP 19 SOUTH, RANGE 26 EAST, N.M.P.M., EDDY COUNTY, NEW MEXICO, AND BEING 10.0 FEET LEFT AND 10.0 FEET RIGHT OF THE FOLLOWING DESCRIBED CENTERLINE SURVEY:

BEGINNING AT A POINT IN THE NORTHWEST QUARTER, WHICH LIES NO3"17"04"E 3165.2 FEET FROM THE SOUTHWEST CORNER: THEN NO6"33"05"E 253.0 FEET; THEN NO0"01"45"E 1891.6 FEET TO A POINT ON THE NORTH LINE, WHICH LIES N89"56"44"E 177.3 FEET FROM THE NORTHWEST CORNER.

SAID STRIP OF LAND BEING 2144.6 FEET OR 129.97 RODS IN LENGTH, CONTAINING 0.984 ACRES MORE OR LESS AND BEING ALLOCATED BY FORTIES AS FOLLOWS:

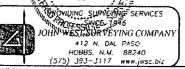
\$\text{SW}/4 \text{ NW}/4 \quad 49.61 RODS OR 0.375 ACRES NW}/4 \text{ NW}/4 \quad 80.36 RODS OR 0.609 ACRES

NOTE

BEARINGS SHOWN HEREON ARE MERCATOR GRID AND CONFORM TO THE NEW MEXICO COORDINATE SYSTEM "NEW MEXICO EAST ZONE" NORTH AMERICAN DATUM 1983, DISTANCES ARE SURFACE VALUES.

I. RONALD J. EIDSON, NEW MEXICO PROFESSIONAL SURVEYOR NO.
3239, DO HEREBY CERTIFY THAT THIS SURVEY PLAT AND THE ACTUAL
SURVEY ON THE GROUND UPON WHICH IT IS BASED WERE
PERFORMED BY ME OR UNDER MIX. DIRECT SUPERVISION; THAT I AM
RESPONSIBLE FOR THIS SURVEY THAT THIS, SURVEY WEETS THE
MINIMUM STANDARDS FOR SURVEYING IN MEY MEXICO; AND THAT IT
IS TRUE AND CORRECTETURE BESSED OF MY KNOWLEDGE AND BELIET.

RONALD J.	EIDSON DONALD COLLAR
	§ ⊋(: 1, 3246) ; §
DATE:	02 (15 (20)3) g



LEGEND

DENOTES FOUND CORNER AS NOTED
 DENOTES CALCULATED CORNER

1000	0	1000	2000	FEE:
H HCH	Scole: 1	*= 1000'		

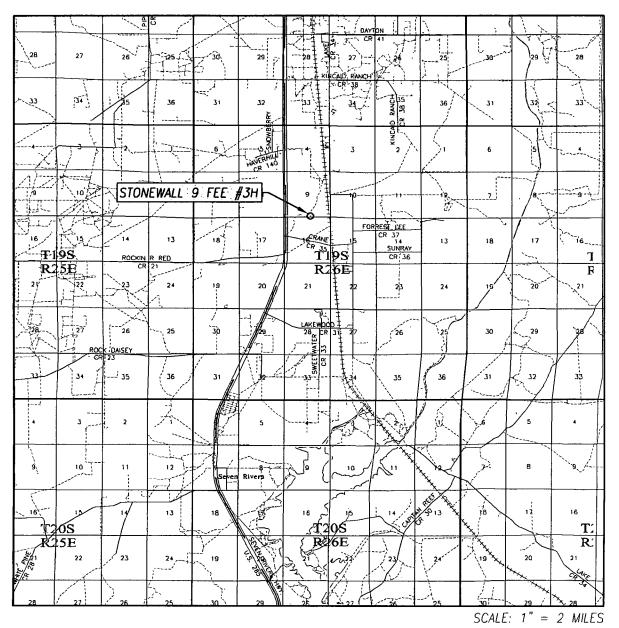
COG OPERATING, LLC.

SURVEY OF AN EXISTING ROAD CROSSING SECTION 9, TOWNSHIP 19 SOUTH, RANGE 26 EAST, N.M.P.M. EDDY COUNTY, NEW MEXICO

Survey Date: 7/8/13	CAD Date: 7/12/13			Drown By: ACK				
W.O. No.: 13110792	Rev: .		Ret.	₩.O.:		Sheet	to f	リ

© Anjelico\2013\CCG Operating, LLC\WELLS\NU

VICINITY MAP



SEC. 9 TWP. 19-S RGE. 26-E

SURVEY N.M.P.M.

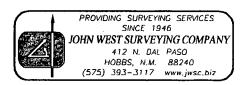
COUNTY EDDY STATE NEW MEXICO

DESCRIPTION 150' FSL & 2310' FEL

ELEVATION 3357'

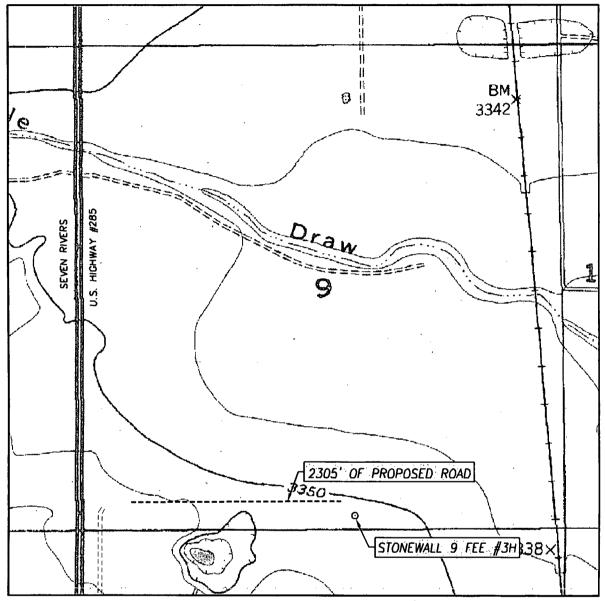
OPERATOR COG OPERATING, LLC

LEASE STONEWALL 9 FEE





LOCATION VERIFICATION MAP



SCALE: 1" = 1000'

CONTOUR INTERVAL: DAYTON, N.M. - 10'

SEC. 9 TWP. 19-S RGE. 26-E

SURVEY N.M.P.M.

COUNTY EDDY STATE NEW MEXICO

DESCRIPTION 150' FSL & 2310' FEL

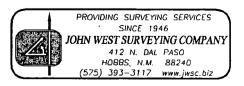
ELEVATION 3357'

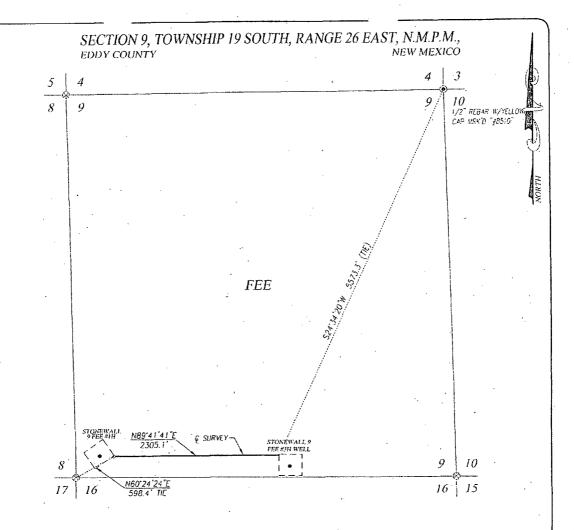
OPERATOR COG OPERATING, LLC

LEASE STONEWALL 9 FEE

U.S.G.S. TOPOGRAPHIC MAP

DAYTON, N.M.





DESCRIPTION

SURVEY FOR AN ACCESS ROAD CROSSING SECTION 9. TOWNSHIP 19 SOUTH, RANGE 26 EAST, N.M.P.M., EDDY COUNTY, NEW MEXICO, AND BEING MORE PARTICULARLY DESCRIBED AS FOLLOWS:

BEGINNING AT A POINT IN THE SOUTHWEST QUARTER OF SECTION 9, WHICH LIES N60'24'24"E 598.4 FEET FROM THE SOUTHWEST CORNER: THEN N89'41'41'W 2305.1 FEET TO A POINT, WHICH LIES S24'34'20"W 5573.3 FEET FROM THE NORTHEAST CORNER.

TOTAL LENGTH EQUALS 2305.1 FEET OR 139.70 RODS.

BEARINGS SHOWN HEREON ARE MERCATOR GRID AND CONFORM TO THE NEW MEXICO COORDINATE SYSTEM "NEW MEXICO EAST ZONE" NORTH AMERICAN DATUM 1983. DISTANCES ARE SURFACE VALUES.

1, RONALD J. EIDSON, NEW MEXICO PROFESSIONAL SURVEYOR NO. 3239, DO HEREBY CERTIFY THAT THIS SURVEY PLAT AND THE ACTUAL SURVEY ON THE GROUND UPON WHICHSIT'S BASED, WERE PERFORMED BY ME OF UNDER MY DIRECT SUPERMSION THAT MAM RESPONSIBLE FOR THIS SURVEY. THAT THIS SURVEY COMETS THE WINDOW, STANDARDS FOR SURVEYING IN NEW MERICS AND THAT IT IS TRUE, AND CORRECT TO WHO

BEST OF MY KNOWLEDGE DATE: RVEYING SERVICES OHN WEST SURVEYING COMPANY

LEGEND **•** DENOTES FOUND CORNER AS NOTED **⊗** DENOTES CALCULATED CORNER

1000 2000 FEET Scale:1"=1000

COG OPERATING, LLC.

SURVEY FOR A PROPOSED ROAD CROSSING SECTION 9, TOWNSHIP 19 SOUTH, RANGE 26 EAST, N.M.P.M. EDDY COUNTY, NEW MEXICO

Survey Date: 7/8/13 CAD: Date: 7/12/13 Drawn By: ACK W.O. No.: 13110792 Sheel 1 of