Form 3160-5 (August 2007)

UNITED STATES DEPARTMENT OF THE INTERIOR

FORM APPROVED OMB NO. 1004-0135

	UREAU OF LAND MANAGEM			Expires: Ju	ly 31, 2010	
·•	NOTICES AND REPORTS		5. Lease S Multin	erial No. deSee Atta	ched	
Do not use thi	is form for proposals to drill li. Use form 3160-3 (APD) for	or to re-enter an		n, Allottee or T		
SUBMIT IN TRI	PLICATE - Other Instructions	s on reverse side.		or CA/Agreem	ent, Name and/or No.	
1. Type of Well			8. Well Na	ame and No.		
☑ Oil Well ☐ Gas Well ☐ Oth	ner		Multiple	MultipleSee Attached		
Name of Operator OXY USA INCORPORATED	Contact: JENN E-Mail: JENNIFER_DUA	NIFER A DUARTE NRTE@OXY.COM		API Well No. MultipleSee Attached		
3a. Address 5 GREENWAY PLAZA STE 1 HOUSTON, TX 77046-0521		Phone No. (include area code) 713-513-6640	N SE\	10. Field and Pool, or Exploratory N SEVEN RIVERS-GLOR-YESO SEVEN RIVERS		
4. Location of Well (Footage, Sec., T	., R., M., or Survey Description)		11. Count	y or Parish, and	d State	
MultipleSee Attached			EDDY	COUNTY,	NM	
12. CHECK APPI	ROPRIATE BOX(ES) TO INC	DICATE NATURE OF N	IOTICE, REPORT, C	R OTHER	DATA	
TYPE OF SUBMISSION		TYPE OF	ACTION			
	☐ Acidize	☐ Deepen	☐ Production (Start/F	lesume)	☐ Water Shut-Off	
Notice of Intent	☐ Alter Casing	☐ Fracture Treat	☐ Reclamation	,	☐ Well Integrity	
☐ Subsequent Report	☐ Casing Repair	■ New Construction	☐ Recomplete		⊠ Other	
☐ Final Abandonment Notice	☐ Change Plans	☐ Plug and Abandon	☐ Temporarily Aban	don	Surface Commingling	
,	☐ Convert to Injection	☐ Plug Back	■ Water Disposal			
Attach the Bond under which the wor following completion of the involved testing has been completed. Final At determined that the site is ready for f APPLICATION FOR CENTRA OFF LEASE MEASUREMENT Commingling proposal for Lim Proposal for Seven Rivers 17-Fee A COM #1H, Osage 18 FOXY USA WTP LP is request Measurement, Sales, & Storag Federal Lease NMNM ? 990	AL TANK BATTERY, LEASE CO T, SALES & STORAGE HOUSING LEASES: -1, Seven Rivers 17-2H, Seven ee B COM #1H, Osage 18 Fee ing approval for Central Tank E ge from the following wells: 15 Pool North Seven River	and No. on file with BLM/BIA a multiple completion or reco y after all requirements, includi OMMINGLE, Rivers 17-3H, Osage 18 a C COM #1H. Battery, Lease Commingle s Glorieta Yeso	Required subsequent repmpletion in a new interval, ng reclamation, have been	orts shall be fil, a Form 3160-completed, and	ed within 30 days 4 shall be filed once	
	N BOPD OIL GRAVITY MSCF L 1 30-015-33430 17-T20S-25		<u>. </u>		,	
,	Electronic Submission #23207	DRPORATED, sent to the by JENNIFER MASON on	Carlsbad	•		
1				-		
Signature (Electronic S	Submission)	Date 01/14/20)14			
3	THIS SPACE FOR F	EDERAL OR STATE	OFFICE USE			
Approved By RETURN	IED	DUNCAN;\	WHITLOCK		Date 05/15/2014	
Conditions of approval, if any, are attache certify that the applicant holds legal or equivalent would entitle the applicant to condu	uitable title to those rights in the subje					

Title 18 U.S.C. Section 1001 and Title 43 U.S.C. Section 1212, make it a crime for any person knowingly and willfully to make to any department or agency of the United States any false, fictitious or fraudulent statements or representations as to any matter within its jurisdiction.

Form 3160-5 (August 2007)

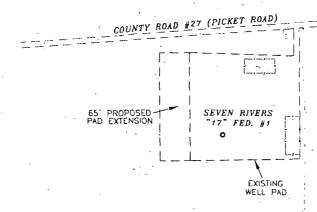
UNITED STATES

Carlsbad Field Officerm APPROVED

	PARTMENT OF THE II IREAU OF LAND MANA		OCD	A rota		ires: July 31, 2010	
• ;	NOTICES AND REPO			THE CO	3. Cease Serial No • NMNM9901	o. 5	
Do not use this	form for proposals to Use form 3160-3 (AP	drill or to re-	enter an		6. If Indian, Allot		,
SUBMIT IN TRIF	PLICATE - Other instruc	ctions on rev	erse side.		7. If Unit or CA/	Agreement, Name and/or	No.
Type of Well	er	· .	· · · · · · · · · · · · · · · · · · ·		8. Well Name and SEVEN RIVE	No. RS 17 FEDERAL 1	
2. Name of Operator OXY USA INCORPORATED	Contact: E-Mail: jennifer_du	JENNIFER A Jarte@oxy.com			9. API Well No. 30-015-3340	30-00-S2	
3a. Address 5 GREENWAY PLAZA STE 1 HOUSTON, TX 77046-0521	3b. Phone No. Ph: 713-51	(include area code) 3-6640		10. Field and Poo N SEVEN R	l, or Exploratory IVERS-GLOR-YES)	
4. Location of Well (Footage, Sec., T.	, R., M., or Survey Description	i) .			11. County or Par	rish, and State	
Sec 17 T20S R25E SESW 129	50FSL 1650FWL				EDDY COU	NTY, NM	
12 CUECK ADDE	ODDIATE DOV(EC) TO	2 INIDICATE	NATURE OF N	IOTICE D	FRORT OR OT	THED DATE	-
12. CHECK AFFI	OPRIATE BOX(ES) TO	JINDICATE	NATUREOFN	NOTICE, RI	EPORT, OR OT	HER DATA	·
TYPE OF SUBMISSION			TYPE OF	ACTION			
Subsequent Report Subsequent Report Final Abundonment Notice Subsequent Report Final Abundonment Notice Subsequent Report Subsequent	outly or recomplete horizontally k will be performed or provide operations. If the operation related on the operation is an inspection.) IL TANK BATTERY, LEAT, SALES & STORAGE ousine leases: 1, Seven Rivers 17-2H, see B COM #1H, Osage 1 approval for Central 1 ge from the following wells: 15 Pool North Seven N BOPD OIL GRAVITY:	New Plug Plug Int details, includic give subsurface into Bond No. or sults in a multipl led only after all ASE COMMING Seven Rivers IB Fee C CON rank Battery II Is: Rivers Glorie MSCFD BTU	Construction and Abandon Back Ing. estimated starting locations and measu of file with BLM/BIA c completion or recoverquirements, including GLE, 17-2H, Osage 18 WH1H. Lease Commingly	Reclam Recomp Recomp Tempor Water I g date of any p Required su Ingredand true v Required su Ingreclamation wface B Fed #1H,	polete rarily Abandon Disposal proposed work and a perical depths of all p beequent reports sha new interval, a Forn n. have been comple A. Madredal Osage 18	■ Well Integri ☑ Other Surface Comm pproximate duration ther sertinent markers and zon ill be filed within 30 days in 3160-4 shall be filed or	ingling cof. ics. icc
	·		,		A.F.	AOCD ARTES	31A
14. Thereby certify that the foregoing is Com Name(Printed/Typed) JENNIFE	Electronic Submission # For OXY US mitted to AFMSS for proce	A INCORPORA	TED, sent to the NIFER MASON on	Carlsbad	(14JAM0220SE)	RECE	
Signature (Electronic S	Submission)		Date 01/14/2	014 - '		NMOCDA	PTERI
	THIS SPACE F	OR FEDERA	L OR STATE	OFFICE U	ISE		750
Approved By July	sh J Coff		Title			МА Нате 2 6	2014
Conditions of approval, if any, are attache certify that the applicant holds legal or equivien would entitle the applicant to condition	sitable title to those rights in th		Office		•		

Title 18 U.S.C. Section 1001 and Title 43 U.S.C. Section 1212, make it a crime for any person knowingly and willfully to make to any department or agency of the United States any false, fictitious or fraudulent statements or representations as to any matter within its jurisdiction.

OXY USA INC. SEVEN RIVERS "17" FED. #1 WELL PAD EXTENSION





SURVEYORS CERTIFICATE

I, TERRY J. ASEL, NEW MEXICO PROFESSIONAL SURVEYOR NO. 15079, DO HEREBY CERTIFY THAT I CONDUCTED AND AM RESPONSIBLE FOR THIS SURVEY, THAT THIS SURVEY IS TRUE AND CORRECT, TO THE BEST OF MY KNOWLEDGE AND BELIEF, AND MEETS THE "MINIMIUM STANDARDS FOR SURVEYING IN NEW MEXICO" AS ADOPTED BY THE NEW MEXICO STATE BOARD OF REGISTRATION FOR PROFESSIONAL ENGINEERS AND SURVEYORS.

Jenu J. D. 11/22/2013 Terry J. Ader J. N.M. R.P.L.S. No. 15079

Asel Surveying

P.O. BOX 393 - 310 W. TAYLOR HOBBS, NEW MEXICO - 575-393-9146



200'	0	•	200!	9	400'	FEET
						j
	SCALE:	1"=20	0'	20.		

OXY USA INC.

SEVEN RIVERS "17" FED. #1 WELL PAD EXTENSION IN SECTION 17, TOWNSHIP 20 SOUTH, RANGE 25 EAST, N.M.P.M., EDDY COUNTY, NEW MEXICO

Survey Date: 11/18/13	Sheet 1 o	f 1 Sheets
W.O. Number: 131118WL-b	Drawn By: KA	Rev:
Date: 11/22/13	131118WL-b	Scale:1"=200'

Additional data for EC transaction #232072 that would not fit on the form

32. Additional remarks, continued

SEVEN RIVERS 17 FED 2H <u>30-015-4106</u>1 17-T20S-25E 160 38 107 1270 SEVEN RIVERS 17 FED 3H <u>30-015-4106</u>2 17-T20S-25E 160 38 107 1270

Federal Lease NMNM ? 99016 Pool North Seven Rivers Glorieta Yeso WELL NAME API # LOCATION BOPD OIL GRAVITY MSCFD BTU OSAGE 18 FEE B COM 1H 30-015-40760 18-T20S-25E 160 38 107 1270 OSAGE 18 FEE C COM 1H 30-015-40761 18-T20S-25E 160 38 107 1270

Federal Lease NMNM ? 99017 Pool North Seven Rivers Glorieta Yeso WELL NAME API # LOCATION BOPD OIL GRAVITY MSCFD BTU OSAGE 18 FED 1H 30-015-41060 18-T20S-25E 160 38 107 1270 OSAGE 18 FEE A COM 1H 30-015-40759 18-T20S-25E 160 38 107 1270

A map is enclosed showing the Federal leases and well locations in Section 17-18, T20S, R25E,

The BLM?s interest in these leases is the same. All three leases have a royalty rate of 12.5%.

Oil & Gas metering:

Oil, gas and water volumes from each well producing to this battery will be determined by using a test separator and test gas meter at the proposed facility so that one well is always producing through the testing equipment. Production will be allocated on a daily basis based on the most recent individual well test of oil, gas and water. Well tests for each well will be conducted at least once per month for a minimum of 24 hours each well. The oil and gas hydrocarbon production from the Limousine wells listed above will be commingled, measured and sold off lease using the well test method.

A central tank battery will be located at the Seven Rivers 17-1 in Section 17, T20S, R25E on Federal Lease NMNM99015 in Eddy County, New Mexico. A common gas sales meter associated with Occidental Petroleum Indian Basin Gas Plant will be installed in Section 23, T17S, R27E approximately 2.8 miles west of the Limousine Central Tank Battery. These meters will be calibrated on a regular basis per API, NMOCD and BLM specifications. The BLM and OCD will be notified of any future changes in the facility. Produced water will be trucked from location initially, and transferred to the MOC.Federal #1 SWD in Section 7 Township 20S Range 25E in the future.

Process and Flow Descriptions:

Please see attached diagram for the Limousine CTB. The flow of produced fluids is shown in detail along with a description of each vessel.

The commingling of production is in the interest of conservation and waste and will result in the most effective economic means of producing the reserves in place from the affected wells and will not result in reduced royalty or improper measurement of production. The proposed commingling will reduce operating expenses as well as reduce the surface facility footprint and overall emissions

OXY USA WTP LP understands the requested approval will not constitute the granting of any right-of-way or construction rights not granted by the lease instrument. These applications will be submitted separately for approval per NMOCD and BLM regulations.

APPLICATION FOR CENTRAL TANK BATTERY, LEASE COMMINGLE, OFF LEASE MEASUREMENT, SALES & STORAGE

Commingling proposal for Limousine leases:

Proposal for Seven Rivers 17-1, Seven Rivers 17-2H, Seven Rivers 17-3H, Osage 18 Fed #1H, Osage 18 Fee A COM #1H, Osage 18 Fee B COM #1H, Osage 18 Fee C COM #1H.

OXY USA WTP LP is requesting approval for Central Tank Battery, Lease Commingle, Off Lease Measurement, Sales, & Storage from the following wells:

Federal Lease 'NMNM - 99015

Will Deliver the Party	in votate i	Yell Ver	and Name of	ELEMANN.	APP A	SAN DE LO	AUTH WALL	formum.	SOPOKET,	Ol on hy	ASC DW	的主义
	nousine CTB C		NMNM 99015		30-015-33430		S 25E	Yeso	41	38	32	1270
Seven Rivers 17.Fed 2HE Un	Housine CTB C	OLCHWICH !	KSIDEE MINN	第22112.50%	30 015 41061	建原基17 20 5	S ZLEXH 25E WE'RE	Yeso	160	ETF (32) 18	位認107	(201270
- Seven Rivers 17 Fed 3H : Un	nousine CTB C	OII	NMNM 99015	12.50%	30-015-41062	17 209	S 25E	Yeso:	160	38	107	1270

Federal Lease NMNM - 99016

Walliage Complete Com	WHICH TO BE HIGHER	INC. THAT ! LATTER MAN	Salaki to bearing to some	HER WALLSON	COX OFFICE MERCEL SERVICE CO.
Osage 18 Fee B COM 1H Umousine CTB	Datore minmi 2015	12.50% 30-015-40760	518 205 (STO) 25E 617	Nesole Fill 16	0 575213/38 (CAN 107 12AS 1770
Osage 18 Fee C COM 1H Limousine CTB	Oil NMNM 99016	12,50% 30-015-40761	18 205 25E	Yeso 16	50 38 107 1270

Federal Lease NMNM - 99017

WOLKSTAND AND THE PROPERTY OF THE PARTY OF T	ストリース		的证明实现	ABROOM	C Hary		进行设置	PURCHICA	CFULFY	OBTANIY	METITIE	000486
Osage 18 Fed 1H4 3CT Umousine CTB	OII UTITION	NMNM 99017#	深远212.50X	30-015-41060	TE 118	20S @ Z	25E & J.S.	Yeso	深深 160	127 (A) 38	EE 23 107	(EXX 1270
Osage 18 Fee A COM IH, Umousine CTB	Oil	NMNM 99017	12.50%	30-015-40759	18	205	25E	Yeso	160	. 38	107	1270
											 	

A map is enclosed showing the Federal leases and well locations in Section 17-18, T20S, R25E.

The BLM's interest in these leases is the same. All three leases have a royalty rate of 12.5%.

Oil & Gas metering:

Oil, gas and water volumes from each well producing to this battery will be determined by using a test separator and test gas meter at the proposed facility so that one well is always producing through the testing equipment. Production will be allocated on a daily basis based on the most recent individual well test of oil, gas and water. Well tests for each well will be conducted at least once per month for a minimum of 24 hours each well. The oil and gas hydrocarbon production from the Limousine wells listed above will be commingled, measured and sold off lease using the well test method.

A central tank battery will be located at the Seven Rivers 17-1 in Section 17, T20S, R25E on Federal Lease NMNM99015 in Eddy County, New Mexico. A common gas sales meter associated with Occidental Petroleum Indian Basin Gas Plant will be installed in Section 23, T17S, R27E approximately 2.8 miles west of the Limousine Central Tank Battery. These meters will be calibrated on a regular basis per API, NMOCD and BLM specifications. The BLM and OCD will be notified of any future changes in the facility. Produced water will be trucked from location initially, and transferred to the MOC Federal #1 SWD in Section 7 Township 20S Range 25E in the future.

Process and Flow Descriptions:

Please see attached diagram for the Limousine CTB. The flow of produced fluids is shown in detail along with a description of each vessel. §

The commingling of production is in the interest of conservation and waste and will result in the most effective economic means of producing the reserves in place from the affected wells and will not result in reduced royalty or improper measurement of production. The proposed commingling will reduce operating expenses as well as reduce the surface facility footprint and overall emissions.


OXY USA WTP LP understands the requested approval will not constitute the granting of any right-of-way or construction rights not granted by the lease instrument. These applications will be submitted separately for approval per NMOCD and BLM regulations.

Signed: JYMV LA Printed Varie: Jennifer Duarte Title: Regulatory Specialist

Date: 01-14-20154

7-205-25E

3-205-25E



BUREAU OF LAND MANAGEMENT CASE RECORDATION (MASS) Serial Register Page

09:08 AM

Page 1 of 1

Run Date:

10/10/2013

01 12-22-1987;101STAT 330;30USC181 ET SE

Total Acres

Serial Number

Case Type 312021: O&G LSE COMP PD -1987

198.800

WNMM 099016

Commodity 459:

OIL & GAS

Case Disposition: AUTHORIZED

Serial Number: NMNM-- - 099016

Int Rel

Run Time:

% Interest

Name & Address OXY USA INC

PO BOX 27570

HOUSTON TX 772277570

LESSEE

100.0000000

Serial Number: NMNM-- - 099016

Mer Twp Rng Sec	STyp	SNr Suff Subdivision	District/Field Office	1	County		Mgmt Agency
23 0200S 0250E 018	ALIÖ	E2NW;	CARLSBAD FIELD OFFICE	Ι.	EDDY		BUREAU OF LAND MGMT
23 0200S 0250E 018	LOTS	1,2,3;	CARLSBAD FIELD OFFICE		EDDY	,	BUREAU OF LAND MGMT

Serial Number: NMNM-- - 099016

Act Date	Code	Action	Action Remark	Pending Office
07/15/1997	387		× 9707027	,
07/16/1997	191	SALE HELD		
07/16/1997	267	BID RECEIVED	\$54725.00;	
07/16/1997	392	MONIES RECEIVED	\$54725.00;	· ·
08/08/1997	.237	LEASE ISSUED		,
08/08/1997	974	AUTOMATED RECORD VERIF	TA	
08/28/1997	600	RECORDS NOTED		
09/01/1997	496	FUND CODE .	05;145003	·
09/01/1997	530	GRLTY-RATE -12:1/21		
09/01/1997	868	EFFECTIVE DATE	į	
09/10/1997	084	RENTAL RECEIVED BY ONRR	\$298.50;11/MULTIPLE	
06/03/1998	963	CASE MICROFILMED		
07/20/1998	084	RENTAL RECEIVED BY ONRR	\$298.50,21/00000001	73
01/11/1999	140	ASGN FILED	PERRY ETAL/POGO	
01/26/1999	139	ASGN APPROVED	EFF 02/01/99;	•
01/26/1999	974	AUTOMATED RECORD VERIF	ииа	·
08/09/1999	084	RENTAL RECEIVED BY ONRR	\$298.50;21/0000000¢	09
05/31/2000	246	LEASE COMMITTED TO CA	NMNM104023;	
05/31/2000	660	MEMO OF 1ST PROD-ALLOC	./1/	
08/07/2000	084	RENTAL RECEIVED BY ONRR	\$298.50;21/11	
10/24/2000	. 651	HELD BY PROD - ALLOCATED	···	
05/17/2001	643	PRODUCTION DETERMINATION	/1/ NMNM104023	
12/18/2007	974	AUTOMATED RECORD VERIF	ANN	
05/01/2008	140	ASGN FILED	POGO PRODUC/OXY USA	A; 1
06/13/200B	139		EFF 06/01/08;	•
06/13/2008	974	AUTOMATED RECORD VERIF	MV	
01/08/2009	140	ASGN FILED	POGO PRODUC/OXY US	A;1
03/24/2009	139	ASGN APPROVED	EFF 02/01/09;	•
03/24/2009	974	AUTOMATED RECORD VERIF	ANN	· ·
			Sprint Nu	mber; NMNM 099016
Line Nr	Rema	irks	Seliai Hui	סו מפטי - ייוונווווויי - מספט וס

DEPARTMENT OF THE INTERIOR **BUREAU OF LAND MANAGEMENT** CASE RECORDATION

Run Time:

09:08 AM

Page 1 of 1

Run Date:

10/10/2013

01 12-22-1987;101STAT1330;30USC181 ET SE

(MASS) Serial Register Page

Total Acres

Serial Number

Case Type 312021: O&G LSE COMP PD -1987

240.000

NMNM== 099017

Commodity 459:

OIL & GAS

Case Disposition: AUTHORIZED

Serial Number: NMNM-- - 099017.

Int Rel

% Interest

Name & Address OXY USA INC

HOUSTON TX 772277570

100.0000000

PO BOX 27570

LESSEE

Serial Number: NMNM-- - 099017

Mer Twp Rng Sec 23 0200S 0250E 018

SΤÿρ ALIQ

SNr Suff Subdivision NE,E2SE;

District/Field Office CARLSBAD FIELD OFFICE

County

Mgmt Agency

EDDY

BUREAU OF LAND MGMT

Serial Number: NMNM-- - 099017

Act Date	Code	Action	Action Remark	Pending Office	
07/15/1997	387	CASE ESTABLISHED	9707028		
07/16/1997	191	SALE HELD	A.1		
07/16/1997	267	BID RECEIVED	\$78000.00;	•	•
07/16/1997	392	MONIES RECEIVED	\$78000.00;	•	
08/08/1997	237 ¹	LEASE ISSUED			
08/08/1997	974	AUTOMATED RECORD VERIF	TA	,	
08/28/1997	600	RECORDS NOTED		•	
09/01/1997	496		05;145003		
09/01/1997	530	RLTY RATE 1211/24	•		
09/01/1997	868		1		
09/10/1997	084.	RENTAL RECEIVED BY ONRR	\$360.00;11/MULTIPLE		
06/03/1998	963	CASE MICROFILMED			
07/20/1998	084	RENTAL RECEIVED BY ONRR	\$360.00;21/00000001	73.	
01/11/1999	140	ASGN FILED	PERRY ETAL/POGO	•	
01/27/1999	139	ASGN APPROVED	EFF 02/01/99;		.*
01/27/1999	974	AUTOMATED RECORD VERIF	JLV	•	
08/09/1999	084	RENTAL RECEIVED BY ONRR	\$360.00;21/0000000	109	•
05/31/2000	246	LEASE COMMITTED TO CA	NMNM104023;		
.05/31/2000	660	MEMO OF 1ST PROD-ALLOC	/1/		
08/07/2000	084	RENTAL RECEIVED BY ONRR	\$360.00;21/11		e de la companya de
10/24/2000	651	HELD BY PROD - ALLOCATED			·
05/17/2001	643	PRODUCTION DETERMINATION	/1/ NMNM104023		
12/18/2007	974	AUTOMATED RECORD VERIF	VMN		
05/01/2008	140	ASGN FILED	POGO PRODUC/OXY USA	A; 1	
06/13/2008	139	ASGN APPROVED	EFF 06/01/08;		
06/13/2008	974	AUTOMATED RECORD VERIF	MV .		
01/08/2009	140	ASGN FILED	POGO PRODUC/OXY USA	A; 1	
03/24/2009	139	ASGN APPROVED	EFF 02/01/09;		•
03/24/2009	974	AUTOMATED RECORD VERIF	ANN		
•			Serial Nur	nher: NMNM 09901	7

Line Nr

Remarks

Serial Number: NMNM-- - 099017

DEPARTMENT OF THE INTERIOR **BUREAU OF LAND MANAGEMENT** CASE RECORDATION

09:07 AM Run Time:

Page 1 of 2

Run Date:

10/10/2013

(MASS) Serial Register Page

01 12-22-1987;101STAT1330;30USC181 ET SE

Case Type 312021: O&G LSE COMP PD -1987

Commodity 459:

Name & Address

OIL & GAS

Total Acres

Serial Number

320.000

NMNM--099015

Case Disposition: AUTHORIZED

Serial Number: NMNM-- - 099015

Int Rel % Interest OPERATING RIGHTS 0.0000000

OXY USA INC **OXY USA INC** OXY USA INC

PO BOX 27570 PO BOX 27570 5 GREENWAY PLZ #110

HOUSTON TX 772277570 HOUSTON TX 772277570 HOUSTON TX 770460521

LESSEE OPERATING RIGHTS 100,00000000 0.0000000

Mer Twp Rng Sec

STÿp

SNr Suff Subdivision

District/Field Office

County

Mgmt Agency

23 0200S 0250E 017

ALIO

W2;

CARLSBAD FIELD OFFICE

EDDY

BUREAU OF LAND MGMT

Serial Number: NMNM-- - 099015

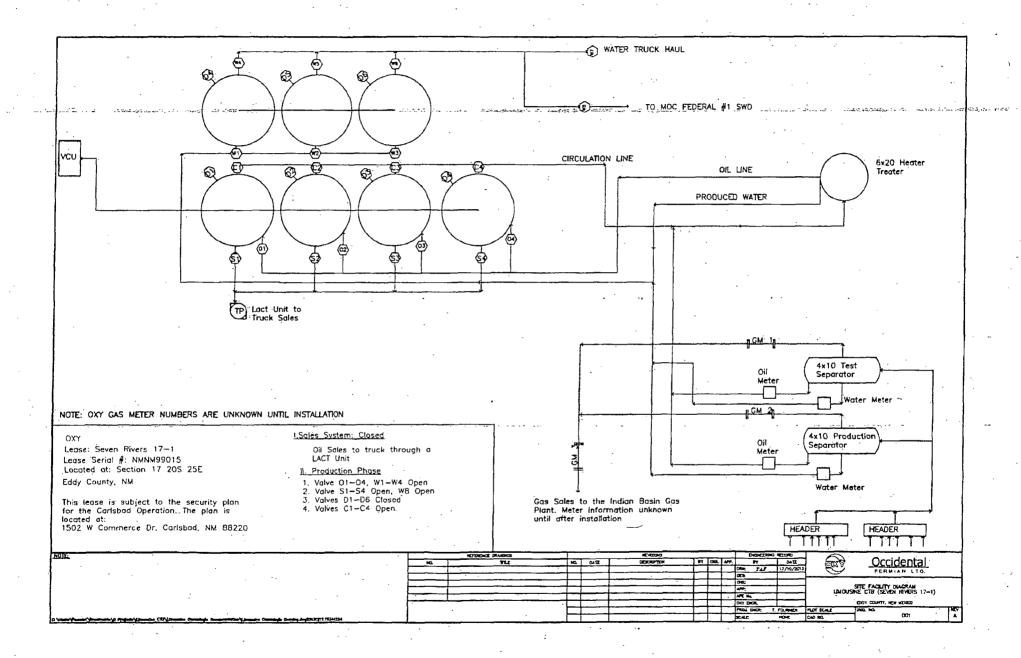
Serial Number: NMNM-- - 099015


Act Date	Code Action	Action Remark	Pending Office
07/15/1997	387 CASE ESTABLISHED	9707026	
07/16/1997	191 SALE HELD	•	
07/16/1997	267 BID RECEIVED	\$104000.00;	
07/16/1997	392 MONIES RECEIVED	\$104000.00;	1
08/08/1997	237 LEASE ISSUED	• •	
08/08/1997	974 AUTOMATED RECORD VERIF	AT	
08/28/1997	600 RECORDS NOTED		
09/01/1997	496 FUND CODE	05;145003	
09/01/1997	530 TRUTY RATE - 12-1/211	•	
09/01/1997	868 EFFECTIVE DATE	ı	
09/10/1997	084 RENTAL RECEIVED BY ONRR	\$480.00;11/MULTIPLE	
06/02/1998	963 CASE MICROFILMED		
07/20/1998	084 RENTAL RECEIVED BY ONRR	\$480.00;21/00000017	3
01/11/1999	140 ASGN PILED .	PERRY ETAL/POGO	
01/26/1999	139 ASGN APPROVED	EFF 02/01/99;	
01/26/1999	974 AUTOMATED RECORD VERIF	иил	
08/09/1999	084 RENTAL RECEIVED BY ONRR	\$480.00;21/00000000	9
08/07/2000	084 RENTAL RECEIVED BY ONRR	\$480.00;21/11	
08/13/2001	084 RENTAL RECEIVED BY ONRR	\$480.00;21/13	•
08/03/2004	650 HELD BY PROD - ACTUAL		
08/12/2005	643 PRODUCTION DETERMINATION		:
08/12/2005	658 MEMO OF 1ST PROD-ACTUAL	•	•
05/01/2008	140: ASGN FILED	POGO PRODUC/OXY USA;	1 (1)
05/01/2008	932 TRF OPER RGTS FILED	POGO PRODUC/OXY USA;	1
06/13/2008	139 ASGN APPROVED	EFF 06/01/2008;	
06/13/2008	933 TRF OPER RGTS APPROVED	EFF 06/01/2008;	
06/13/2008	974 AUTOMATED RECORD VERIF	SSP	
01/08/2009	140 ASGN FILED	POGO PRODUC/OXY USA;	1
01/08/2009 .	932 TRF OPER RGTS FILED	POGO PRODUC/OXY USA;	1
03/25/2009	139" ASGN APPROVED	EFF 02/01/09;	•
03/25/2009	933; TRF OPER RGTS APPROVED	EFF 02/01/09;	
03/25/2009	974 AUTOMATED RECORD VERIF	ANN	

Line Nr

Remarks

Serial Number: NMNM-- - 099015





All production flowlines will be 4" SDR 7 Polyethylene flowline run on the surface at operating pressures less than 125 psig.

Wêll	Latitude	Longitude	Routed to:	Flowline Distance (ft)
Seven Rivers 17 Fed 1	32.56966	-104.50976	Seven Rivers 17 Federal 1	
Seven Rivers 17 Fed 2H	32.5799577	104:5079254	Seven Rivers 17 Federal 1	9865
Seven Rivers Fed 3H	32.579956	-104.5118861	Seven Rivers 17 Federal 1	11030
Osage 18 Fed 1H	32.5671923	104.5171646	Seven Rivers 17 Federal 1	3610
Osage 18 Fee A COM 1H	32.5671715	-104.520865	Seven, Rivers 17 Federal 1	4590
Osage 18 Fee B COM 1H	32.5675588	104.5253705	Seven Rivers 17 Federal 1	5730
Osage 18 Fee C COM 1H	32.5675353	-104.5296551	Seven Rivers 17 Federal 1	7025