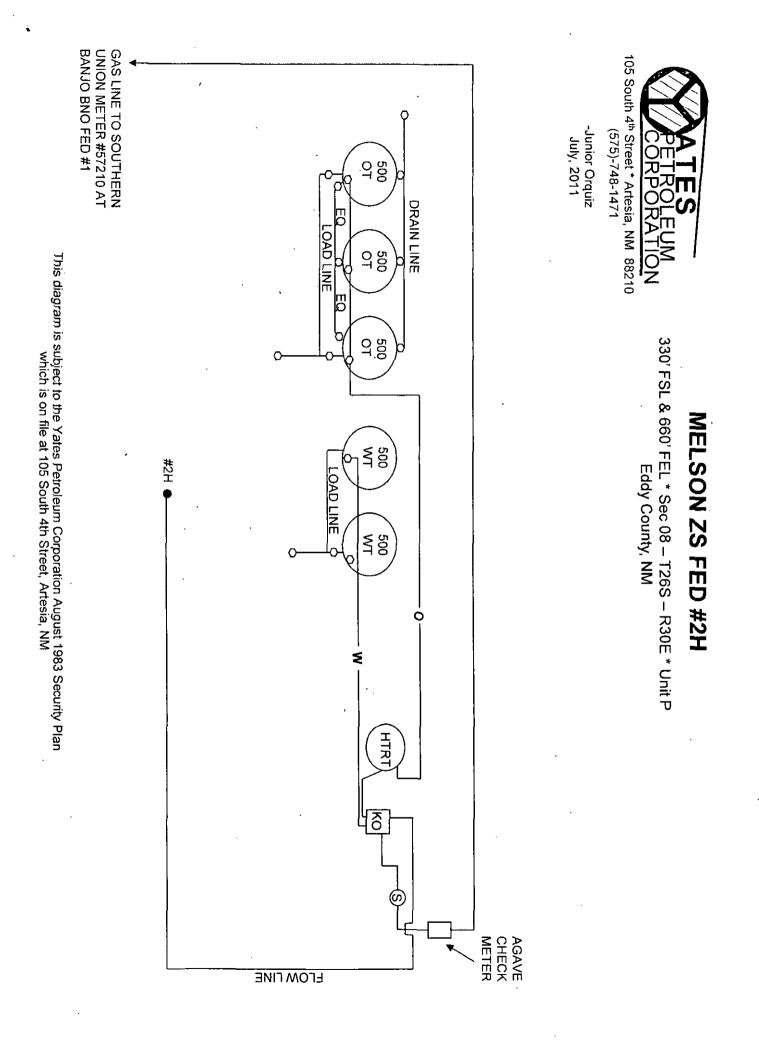
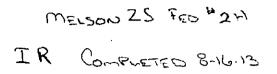
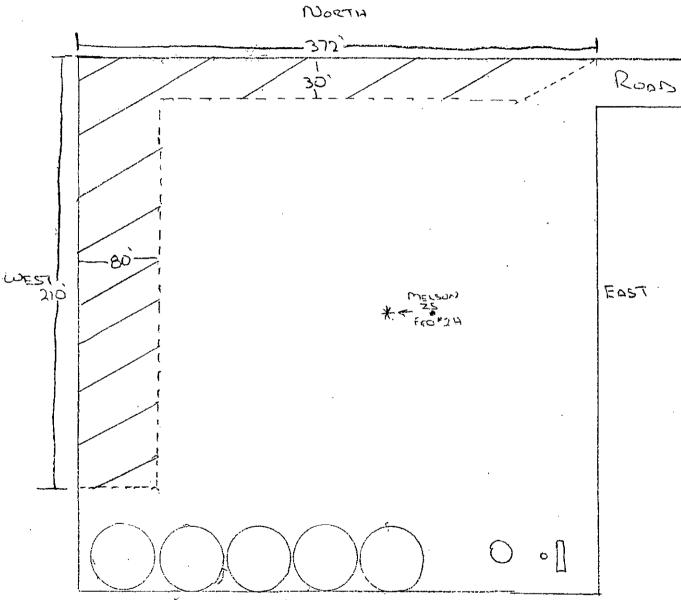
: .	Sorm 3160-5		OCD Artesia					
	(August 2007) UNITED STATES (BUREAU OF LAND MANAGEMENT					FORM APPROVED OMB NO. 1004-0135 Expires: July 31, 2010		
	SUNDRY NOTICES AND REPORTS ON WELLS					5. Lease Serial No. NMNM31649		
	Do not use this form for proposals to drill or to re-enter an abandoned well. Use form 3160-3 (APD) for such proposals.					6. If Indian, Allottee or Tribe Name		
	SUBMIT IN TRIPLICATE - Other instructions on reverse side.				7. If	7. If Unit or CA/Agreement, Name and/or No.		
	1. Type of Well					8. Well Name and No. MELSON ZS FEDERAL 2H		
	A 2. Name of Operator Contact: TINA HUERTA YATES PETROLEUM CORPORATIONE-Mail: tinah@yatespetroleum.com					9. API Well No. 30-015-38665-00-S1		
	3a. Address 105 SOUTH FOURTH S ARTESIA, NM 88210	Ph: 575-74	3b. Phone No. (include area code) Ph: 575-748-4168 Fx: 575-748-4585		10. Field and Pool, or Exploratory CORRAL CANYON			
	4. Location of Well (Footage,		11. 0	County or Parish, a	nd State			
	Sec 8 T26S R30E SESE		EDDY COUNTY, NM					
	12. CHECK APPROPRIATE BOX(ES) TO INDICATE NATURE OF NOTICE, REPORT, OR OTHER DATA							
	TYPE OF SUBMISSION		TYPE OF ACTION					
	□ Notice of Intent	Acidize	🗖 Dec	epen	Production (Start/Resume)		□ Water Shut-Off	
	_	Alter Casing		cture Treat	Reclamation		Well Integrity	
	🛛 Subsequent Report	🗖 Casing Repair	🗖 Nev	New Construction			Other	
	Final Abandonment Not	tice 🔲 Change Plans	🗖 Plu	g and Abandon	Temporarily Abandon			
		Convert to Injecti	Convert to Injection		🔲 Water Disposa	🗖 Water Disposal		
	If the proposal is to deepen directionally or recomplete horizontally, give subsurface locations and measured and true vertical depths of all pertinent markers and zones. Attach the Bond under which the work will be performed or provide the Bond No. on file with BLM/BLA. Required subsequent reports shall be filed within 30 days following completion of the involved operations. If the operation results in a multiple completion or recompletion in a new interval, a Form 3160-4 shall be filed once testing has been completed. Final Abandonment Notices shall be filed only after all requirements, including reclamation, have been completed, and the operator has determined that the site is ready for final inspection.) Interim Reclamation has been completed. Location was downsized 210 ft x 80 ft-west edge and 372 ft x 30 ft-north edge. Location will be seeded in June 2014 prior to the anticipated rainy season.							
	Included is an attachment with updated facility diagram and Interim Reclamation plat that can be used if needed to amend the APD.							
	used in needed to americ	N Accepted for Record Purposes. Approval Subject to Onsite Inspection.						
	. 00	If BLN	l Objectives	are not ac	hieved,			
		Date:	onal work ma ハーティー ニノ		irea.			
	REC	CEIVED	r = r r r		2			
	14. I hereby certify that the foregoing is true and correct. Electronic Submission #221341 verified by the BLM Well Information System For YATES PETROLEUM CORPORATION, sent to the Carlsbad Committed to AFMSS for processing by DEBORAH HAM on 10/28/2013 (14DMH0198SE)							
	Name (Printed/Typed) TINA HUERTA			Title REG REPORTING SUPERVISOR				
	Signature (Electronic Submission)			Date 09/26/2	013			
	THIS SPACE FOR FEDERAL OR STATE OFFICE USE							
					JAMES A AMOS TitleSUPERVISORY PET Date 12/13/2		Date 12/13/2015	
	Conditions of approval, if any, are attached. Approval of this notice does not warrant or certify that the applicant holds legal or equitable title to those rights in the subject lease which would entitle the applicant to conduct operations thereon.			Office Carlsbad				
	Title 18 U.S.C. Section 1001 and Title 43 U.S.C. Section 1212, make it a crime for any person				willfully to make to a	ny department or a	gency of the United	
	States any false, fictitious or fraudulent statements or representations as to any matter within its jurisdiction.							

\*\* BLM REVISED \*\*







SOUTH

RECLAIMED 210×80 WEST EOLE 372×30 NOUTH EOLE