Submit 1 Copy To Appropriate District Office	State of Ne		Form C-103									
<u>District I</u> – (575) 393-6161 1625 N. French Dr., Hobbs, NM 88240	Energy, Minerals and	d Natural Resources	Revised July 18, 2013 WELL API NO.									
<u>District II</u> – (575) 748-1283 811 S. First St., Artesia, NM 88210	OIL CONSERVA	TION DIVISION	30-015-42729									
<u>District III</u> – (505) 334-6178 1000 Rio Brazos Rd., Aztec, NM 87410	1220 South St	t. Francis Dr.	5. Indicate Type of Lease STATE X FEE									
District IV - (505) 476-3460	Santa Fe, N	NM 87505	6. State Oil & Gas Lease No.									
1220 S. St. Francis Dr., Santa Fe, NM . 87505	i e											
SUNDRY NOT	ICES AND REPORTS ON W		7. Lease Name or Unit Agreement Name									
(DO NOT USE THIS FORM FOR PROPO DIFFERENT RESERVOIR. USE "APPL	DSALS TO DRILL OR TO DEEPEN CATION FOR PERMIT" (EQRM C	OR PLUG BACK TO A -101).FOR.SUCH_	AIRPORT 36 STATE									
DIFFERENT RESERVOIR. USE "APPLICATION FOR PERMIT" (FORM C.I.) FOR SUCH PROPOSALS.) 1. Type of Well: Oil Well Gas Well Other ARTESIA DISTRICT AIRPORT 36 STATE 8. Well Number 2H												
2. Name of Operator BC OPER	9. OGRID Number											
L	160825 10. Pool name or Wildcat											
3. Address of Operator P.O BOX		BEARTIME.	CARLSBAD; WOLFCAMP (GAS)									
4. Well Location), TX 79710	RECEIVED										
Unit Letter O	215 feet from the S	SOUTH line and	1680 feet from the EAST line									
Section 36	Township 22S		NMPM EDDY County									
	11. Elevation (Show wheth											
	3218' GL		-UNE-C									
12 75 1	A CONTRACTOR		Decree of Other Decre									
12. Check	Appropriate Box to Indic	ate Nature of Notice,	Report or Other Data									
	ITENTION TO:		SEQUENT REPORT OF:									
PERFORM REMEDIAL WORK	PLUG AND ABANDON	- 1										
TEMPORARILY ABANDON PULL OR ALTER CASING	CHANGE PLANS MULTIPLE COMPL											
DOWNHOLE COMMINGLE	MOETIFEE COMPE	CASHAOACEMIEIAI	1000									
CLOSED-LOOP SYSTEM												
OTHER:	<u> </u>											
13. Describe proposed or completed operations. (Clearly state all pertinent details, and give pertinent dates, including estimated date of starting any proposed work). SEE RULE 19.15.7.14 NMAC. For Multiple Completions: Attach wellbore diagram of												
proposed completion or rec		·	ipictions. Attach wendore thagram of									
• •												
BC OPERATING, IN	C. RESPECTFULLY F	REQUESTS TO EXT	TEND THE CURRENT DRILLING									
			THE SAME AS LISTED ON THE									
ORIGINAL DRILLIN		o orion, to tribe be										
		TD 45 0040	The second secon									
CURRENT EXPIRA	TION DATE: OCTOBE	:R 15, 2016	. **									
			Additional requests for extension									
	•		Must be accompanied by current work plan									
			and current C-102									
·			The second secon									
Spud Date:	Rig Relea	Date:										
Spud Date.	. Rig Keice	ase Date.										
		•										
I hereby certify that the information above is true and complete to the best of my knowledge and belief.												
SIGNATURE Carrelle Ca	TITLE !	REGULATORY ANA	ALYST DATE 10/14/2016									
T CADALI DECLEY TO 11 11 12 12 12 12 12 12 12 12 12 12 12												
Type or print name SARAH PRESLEY E-mail address: SPRESLEY@BCOPERATING.COM PHONE: 432-684-9696 For State Use Only,												
APPROVED BY TOKEN	Shays TITLE!	Ous Sperdye	r. Udu DATE 10-19-16									
Conditions of Approval (if any):	, _U	v ()										

District 1
1625 N. French Dr., Hobbs, NM 88240
Pisone: (575) 393-6161 Fax: (575) 393-0720
District II
811 S. First St., Arteria, NM 88210
Pisone: (575) 748-1283 Fax: (575) 748-9720
District III
1000 Rio Brazos Roed, Aziec, NM 87410
Phone: (505) 334-6178 Fax: (505) 334-6170
District IV

1220 S. St. Francis Dr., Sama Fe, NM 87505 Phone: (505) 476-3460 Fax: (505) 476-3462

Dedicated Acres

160.00

Doint or Infill

" Consolidation Code

State of New Mexico Energy, Minerals & Natural Resources Department OIL CONSERVATION DIVISION 1220 South St. Francis Dr. Santa Fe, NM 87505

Form C-102 Revised August 1, 2011 Submit one copy to appropriate District Office

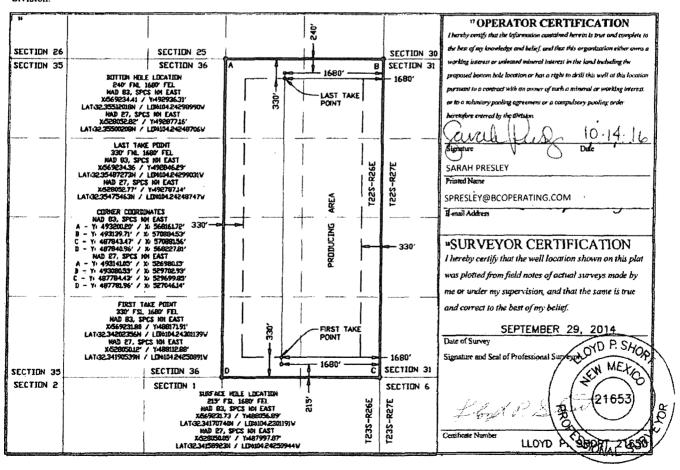
☐ AMENDED REPORT

WELL LOCATION AND ACREAGE DEDICATION PLAT

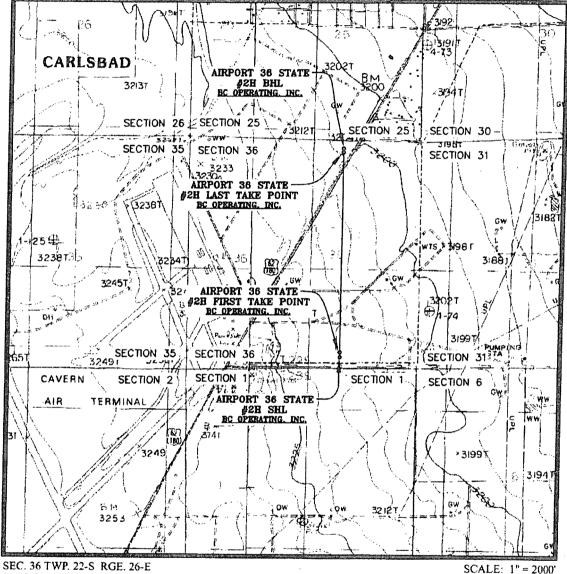
'API Number		ı	* Pool Cod	•	" Pool Name						
30-015-42729		1	74200 CARLSBAD; WOLFCAMP,			, SOUTH (SOUTH (GAS)				
⁴ Property Code				¹ Property Name				•	Well Number		
31372	4		AIRPORT 36 STATE						2H		
'OGRID	No.		⁴ Operator Name						² Elevation		
1608	25	B.C. OPERATING, INC.						3218			
" Surface Location											
UL or let no.	Section	Township	Range	Lot Ide	Feet from the	North/South line	Peet from the	East/West line	County		
0	36	T22S	R26E		215'	SOUTH	1680'	EAST	EDDY		
"Bottom Hole Location If Different From Surface											
UL or lot no.	Section	Township	Range	Lot lån	Feet from the	North/South line	Feet from the	East/West line	County		
В	36	T22S	R26E		240'	NORTH	1680'	EAST	EDDY		

No allowable will be assigned to this completion until all interests have been consolidated or a non-standard unit has been approved by the division.

¹⁵ Order No.



LOCATION VERIFICATION MAP



SEC. 36 TWP. 22-S RGE. 26-E

SURVEY: N.M.P.M.

COUNTY: EDDY

DESCRIPTION: 215' FSL & 1680' FEL

ELEVATION: 3218'

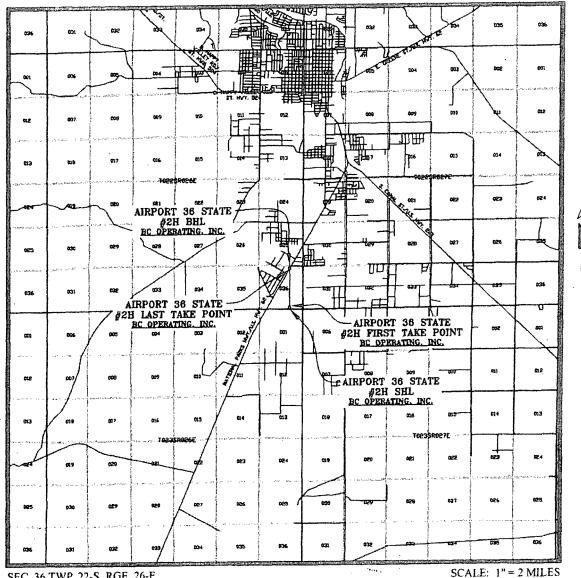
OPERATOR: B.C. OPERATING, INC.

LEASE: AIRPORT 36 STATE

U.S.G.S. TOPOGRAPHIC MAP: OTIS, N.M.

CONTOUR INTERVAL = 5'

VICINITY MAP



SEC. 36 TWP. 22-S RGE. 26-E

SURVEY: N.M.P.M. **COUNTY: EDDY**

DESCRIPTION: 215' FSL & 1680' FEL

ELEVATION: 3218'

OPERATOR: B.C. OPERATING, INC.

LEASE: AIRPORT 36 STATE

U.S.G.S. TOPOGRAPHIC MAP: OTIS, N.M.

PREPARED BY:
R-SQUARED GLOBAL, ILC
1309 LOUISVILLE AVENUE, MONROE, LA 71201
318-323-6900 OFFICE
JOB No. R3422_002