District 1
1625 N French Dr., Hobbs, NM 88240
Phone: (575) 393-6161 Fax: (575) 393-0720
District III
811 S First St., Artesia, NM 88210
Phone: (575) 748-1283 Fax: (575) 748-9720
District III
1000 Rio Brazos Road, Aztec, NM 87410
Phone: (505) 334-6178 Fax: (505) 334-6170
District IVI
1220 S St. Francis Dr., Santa Fe, NM 87505

Phone: (505) 476-3460 Fax: (505) 476-3462

160.00

I A DY Norman

State of New Mexico Energy, Minerals & Natural Resources Department OIL CONSERVATION DIVISION 1220 South St. Francis Dr. Santa Fe, NM 87505

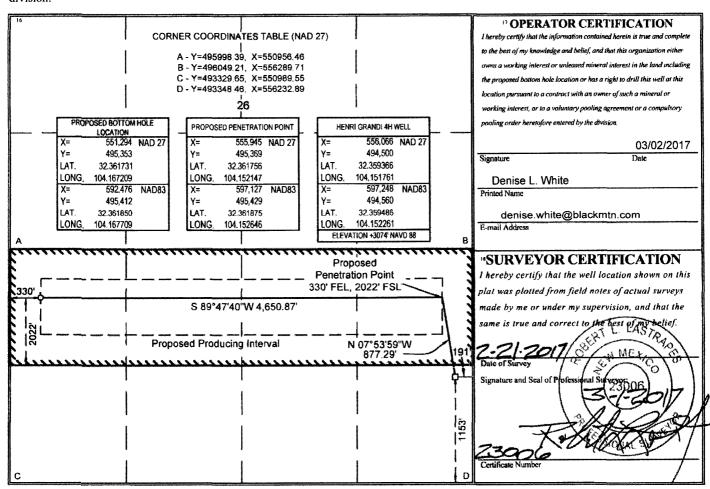
Form C-102 Revised August 1, 2011 Submit one copy to appropriate District Office

☐ AMENDED REPORT

WELL LOCATION AND ACREAGE DEDICATION PLAT

30-0	915-	16er 4408	37 98220 74	160	Purote Sa	<i>Sbad E A</i> ge; Wolfcamp	(GAS)	7416	0	
⁴ Property Code			**************************************	6	⁶ Well Number					
317452			HENR ! GRANDI						4H	
OGRID No.			⁸ Operator Name						⁹ Elevation	
371127			BLACK MOUNTAIN OPERATING, LLC						3074'	
[™] Surface Location										
UL or lot no.	Section	Township	Range	Lot Idn	Feet from the	North/South line	Feet from the	East/West line	County	
P	26	22 SOUTH	27 EAST, N.M.P.M.		1153'	SOUTH	191'	EAST	EDDY	
Bottom Hole Location If Different From Surface										
UL or lot no.	Section	Township	Range	Lot Idn	Feet from the	North/South line	Feet from the	East/West line	County	
L	26	22 SOUTH	27 EAST, N.M.P.M.		2022'	SOUTH	330'	WEST	EDDY	
12 Dedicated A	cres 13 Join	nt or Infill	14 Consolidation Code 15	Order No.			***************************************			

No allowable will be assigned to this completion until all interests have been consolidated or a non-standard unit has been approved by the division.





MEL MIL DONSERVATION

District 1
1625 N French Dr., Hobbs, NM 88240
Phone: (575) 393-6161 Fex: (575) 393-0720
District II
811 S First St., Artesia, NM 88210
Phone: (575) 748-1283 Fex: (575) 748-9720
District III
1000 Rio Brazos Road, Aztec, NM 87410
Phone: (505) 334-6178 Fex: (505) 334-6170
District IV
1220 S St Francis Dr., Santa Fe, NM 87505
Phone: (505) 476-1460 Fex: (505) 476-3462

State of New Mexico MAR 0 3 2017 Energy, Minerals & Natural Resources Department OIL CONSERVATION DIVISION 1220 South St. Francis Dr. Santa Fe, NM 87505

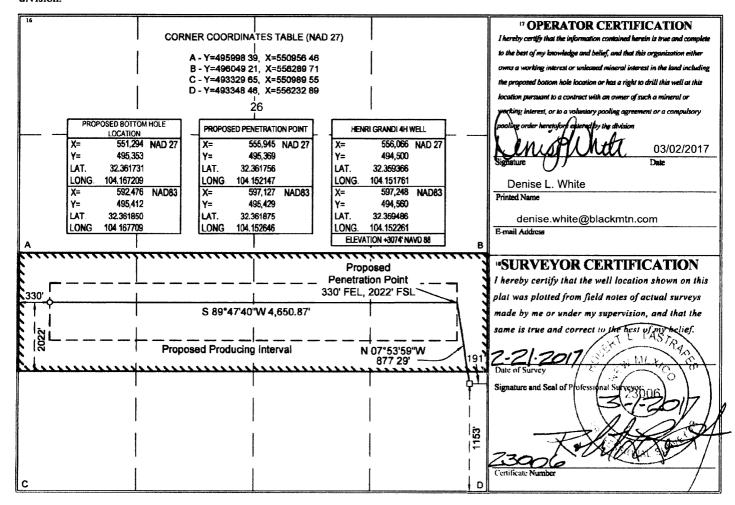
Form C-102
Revised August 1, 2011
Submit one copy to appropriate
District Office

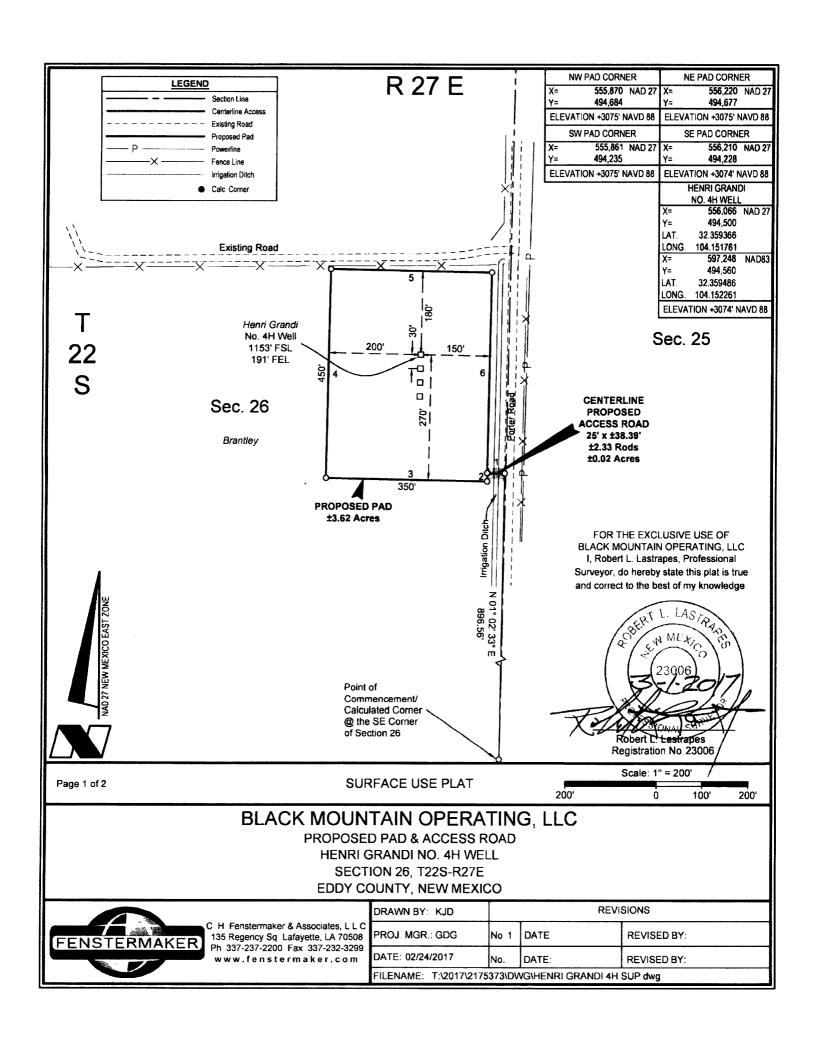
■ AMENDED REPORT

WELL LOCATION AND ACREAGE DEDICATION PLAT

API Number		² Pool	Code	³ Pool Name			ne			
			98220		Purple Sa	ge; Wolfcamp	(GAS)			
⁴ Property Code			⁵ Property Name						⁶ Well Number	
				HE	HENRI GRANDI				4 H	
⁷ OGR	ID No.			^a Operator Name					⁹ Elevation	
371127			BLACK MOUNTAIN OPERATING, LLC						3074'	
[™] Surface Location										
UL or lot no.	Section	Township	Range	Lot Idn	Feet from the	North/South line	Feet from the	East/West	line County	
P	26	22 SOUTH	27 EAST, N.M.P.M		1153'	SOUTH	191'	EAST	EDDY	
			" Bottom 1	Hole Locat	ion If Diffe	erent From S	Surface			
UL or lot no.	Section	Township	Rango	Lot Idn	Feet from the	North/South line	Feet from the	East/West	line County	
L	26	22 SOUTH	27 EAST, N.M.P.M	.	2022'	SOUTH	330'	WEST	EDDY	
12 Dedicated A	cres 13 Joi	nt or Infill	14 Consolidation Code	15 Order No.						
160 00										

No allowable will be assigned to this completion until all interests have been consolidated or a non-standard unit has been approved by the division.





NOTE

Please be advised, that while reasonable efforts are made to locate and verify pipelines and anomalies using our standard pipeline locating equipment, it is impossible to be 100 % effective. As such, we advise using caution when performing work as there is a possibility that pipelines and other hazards, such as fiber optic cables, PVC pipelines, etc. may exist undetected on site

NOTE

Many states maintain information centers that establish links between those who dig (excavators) and those who own and operate underground facilities (operators). It is advisable and in most states, law, for the contractor to contact the center for assistance in locating and marking underground utilities. For guidance: New Mexico One Call - www.nmonccall.org

DISCLAIMER: At this time, C. H. Fenstermaker & Associates, L.L.C. has not performed nor was asked to perform any type of engineering, hydrological modeling, flood plain, or "No Rise" certification analyses, including but not limited to determining whether the project will impact flood hazards in connection with federal/FEMA, state, and/or local laws, ordinances and regulations Accordingly, Fenstermaker makes no warranty or representation of any kind as to the foregoing issues, and persons or entities using this information shall do so at their own risk.

CENTERLINE PROPOSED ACCESSS ROAD						
COURSE	DISTANCE					
1	N 89° 07' 54" W	38.39				

PROPOSED PAD						
COURSE	BEARING	DISTANCE				
2	S 01° 09' 10" W	17.95				
3	N 88° 50' 50" W	350.00				
4	N 01° 09' 10" E	450.00'				
5	S 88" 50' 50" E	350.00'				
6	S 01° 09' 10" W	432.05'				

FOR THE EXCLUSIVE USE OF BLACK MOUNTAIN OPERATING, LLC I, Robert L. Lastrapes, Professional Surveyor, do hereby state this plat is true and correct to the best of my knowledge.

Robert L. Castrapes Registration No. 23006

Page 2 of 2

SURFACE USE PLAT

BLACK MOUNTAIN OPERATING, LLC

PROPOSED PAD & ACCESS ROAD HENRI GRANDI NO. 4H WELL SECTION 26, T22S-R27E EDDY COUNTY, NEW MEXICO



C H Fenstermaker & Associates, L L C 135 Regency Sq. Lafayette, LA 70508 Ph 337-237-2200 Fax 337-232-3299 www.fenstermaker.com

DRAWN BY: KJD		REVISIONS				
PROJ. MGR.: GDG	No 1	DATE:	REVISED BY:			
DATE: 02/24/2017	No	DATE:	REVISED BY:			
FILENAME: T:\2017\2	175373\D\	WG\HENRI GRA	NDI 4H SUP.dwa			

