District I 1625 N. French Dr., Hobbs, NM 88240 Phone: (575) 393-6161 Fax: (575) 393-0720 District II 811 S. First St., Artesia, NM 88210 Phone: (575) 748-1283 Fax: (575) 748-9720 District III 1000 Rio Brazos Road, Aztec, NM 87410 Phone: (505) 334-6178 Fax: (505) 334-6170 District IV

1220 S. St. Francis Dr., Santa Fe. NM 87505

Phone: (505) 476-3460 Fax: (505) 476-3462

State of New Mexico

Form C-102

Energy, Minerals & Natural Resources Mache Conservation ised August 1, 2011 ARTESIA DISTRIBUTION one copy to appropriate OIL CONSERVATION DIVISION District Office

APR 06 2018 1220 South St. Francis Dr. Santa Fe, NM 87505

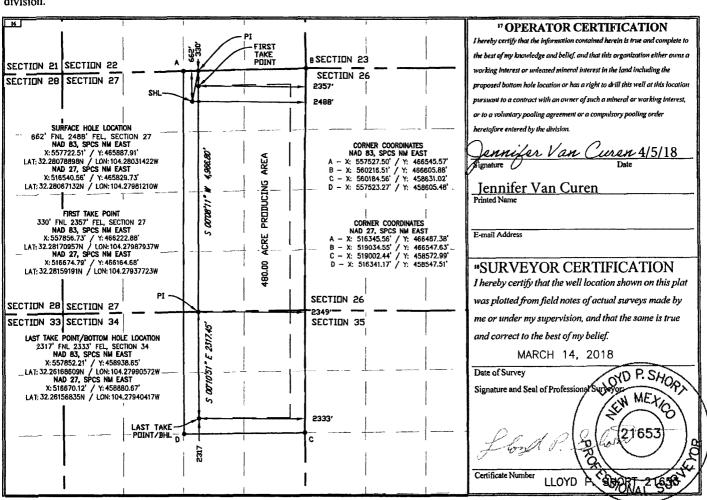
☐ AMENDED REPORT

RECEIVED

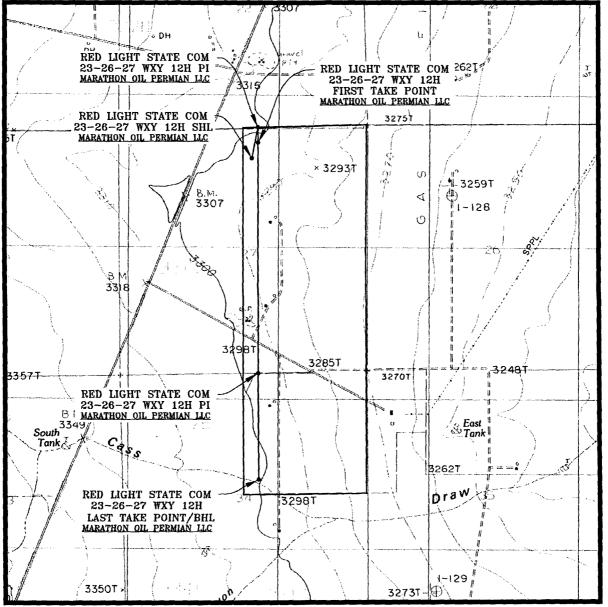
WELL LOCATION AND ACREAGE DEDICATION PLAT										
API Number		² Pool Code			³ Pool Name					
30-015-44861		98220			PURPLE SAGE (WOLFCAMP)					
Property Code		⁵ Property Name								⁶ Well Number
319770		RED	LIGHT	STATE	СОМ	23-2	26-27	WXY		12H

OGRID No. * Operator Name ⁹ Elevation 372098 MARATHON OIL PERMIAN LLC 3297 Surface Location UL or lot no. Section Township Lot Idn Feet from the East/West line Range North/South line Feet from the County В 27 23S 26E 662 **NORTH** 2488 **EAST EDDY** "Bottom Hole Location If Different From Surface UL or lot no. Range Lot Idn Feet from the North/South line East/West line Section Township Feet from the County 34 2317 G 23S 26E NORTH 2333 EAST **EDDY** 12 Dedicated Acres ¹³ Joint or Infill 15 Order No. ¹⁴ Consolidation Code 480.00

No allowable will be assigned to this completion until all interests have been consolidated or a non-standard unit has been approved by the division.



LOCATION VERIFICATION MAP



SCALE: 1" = 2000'

CONTOUR INTERVAL = 10'

SEC. 27 TWP. 23-S RGE. 26-E

SURVEY: N.M.P.M. COUNTY: EDDY

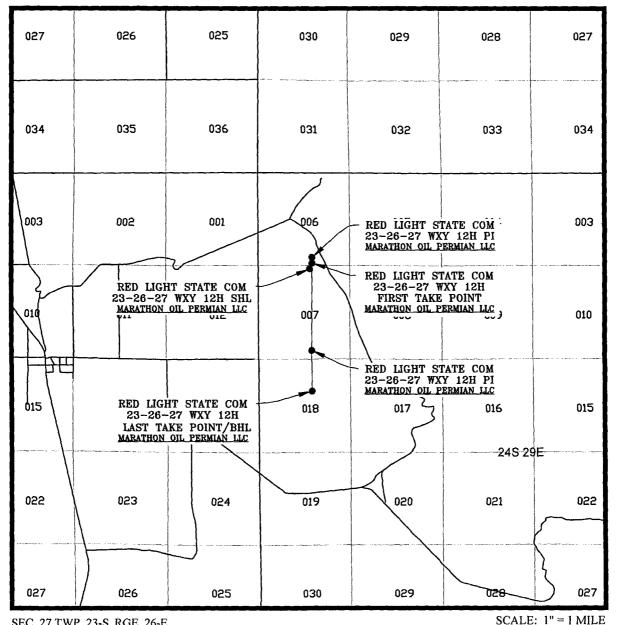
DESCRIPTION: 662' FNL & 2488' FEL

ELEVATION: 3297'

OPERATOR: MARATHON OIL PERMIAN LLC LEASE: RED LIGHT STATE COM 23-26-27

U.S.G.S. TOPOGRAPHIC MAP: KITCHEN COVE, N.M.

VICINITY MAP



SEC. 27 TWP. 23-S RGE. 26-E

SURVEY: N.M.P.M. COUNTY: EDDY

DESCRIPTION: 662' FNL & 2488' FEL

ELEVATION: 3297'

OPERATOR: MARATHON OIL PERMIAN LLC LEASE: RED LIGHT STATE COM 23-26-27

U.S.G.S. TOPOGRAPHIC MAP: KITCHEN COVE, N.M.



Corporation **MarathonOil**

EDDY COUNTY, NM (NAD27)
RED LIGHT STATE COM 23-26-27
WXY #12H

PLAN #1 RIG TBD

GL ELEV.: 3297.00 DEPTH REF. KB = 26.5' @ 3323.50USFT (RIG TBD)

MOIL CONSERVATION ARTESIA DISTRICT

APR 06 2018

RECEIVED

No casing data is available CASING DETAILS Build 2.0" / 100

GJOH - 803

KOP.

| POPATH FORMATION | POPATHON | P

TVDPATH
0.00
575.00
1565.00
1762.00
1762.00
2617.00
2617.00
8622.00
8784.100
8852.00
8730.00
8730.00
8730.00
8730.00

Curye KOP - Build 10.0" / 100 3rd Bon

DROP 2.0" / 100

Edib - HOLD

EOC - HOED FTP[RISCIWXY#12H] Wolfcamp Y Sand Wolfcamp A

KOP - Build 10.0" / 100

Oune

TD+45' VS

BHL[RISCIWXY#12H]

220, 300, 170, 300, 321 EOC - HOLD TP[RLSC\WXY#12H]

TD of 15982.06

WELL DETAILS:

+E/-₩ 0.00

4N/-S

GROUND LEVEL: 3297.00 G EASTING LATITUDE LONGITUDE 3 516540.56 32° 16' 50.417 N04° 16' 47.324 W

NORTHING 465829.73

AZIHLINS TO GRID NOKTH
TALE NOKTH: -0.03°
MAGNETIC NOKTH: 7.37°
MAGNETIC FIELD
STRENGTH: 4.7972.43NT
DIR AMOLE: 59.98°
MAGNETIC NOKTH
PARCEL: HDGM

TO CONVERT MAGNETIC NORTH TO GRID, ADD 7,37°, TO CONVERT TRUE NORTH TO GRID, SUBTRACT 0.03°

SECTION DETAILS

MD 0.00 3000.00 5500.00 6010.00 8200.24 9100.24 9100.24 9100.24 9100.24 9100.24

TARGET

BHL[RLSC\WXY#12H] Northing 458880.67 466164.68 +E/-W 129 57 134.24 DESIGN TARGET DETAILS +N/-S -6949.69 334.98 ψ/ψ ψ/ψ 0.00 0 8730.00 8730.00 Name BHL[RLSC:WXY#12H] FTP[RLSC:WXY#12H]

DRILLING TARGET: 8730' TVD @ 0VS //90.0° INC

WINDOW: 10' UP // 10' DOWN WINDOW: 30' LEFT // 30' RIGHT

SITE DETAILS: RED LIGHT STATE COM 23-26-27 SITE CENTRE NORTHING: 465829.73 EASTING: 516440.58 POSITIONAL UNCERTAINITY: 0.00 CONVERGENCE: 0.03 LOCAL NORTH: GRID

PROJECT DETAILS: EDDY COMMY, NH (NAD27)
GEOPET CS STREP LOS STREP PARE PROJECT
DATHER NAD 1977 (NADCON CONUS)
ELLIPSON CLARGE (BEEAST 300)
ZONET NEW PERFOR EST 300) SYSTEM DATUM: MEAN SEA LEVEL MAP SYSTEM US STATE PLANE 1927 (EXACT SOLUTION)
DATH: MAD 1927 (NADCON CONLS)
ELLIPSODE, CLARE 1860
ZONE NAME: NEW PEXICO EAST 3001

FORMATION TOP DETAILS

LOCAL ORIGIN: WELL WXY #12H, GRID NORTH LATITUDE: 32º 16' 50,417 N LONGITUDE: 104º 16' 47,324 W

GEOMAGNETIC MODEL: HDGM SAPPLE DATE: 05-APR-18 MAGNETIC DELILIATION: 7.40° DIP ANGLE FROM HORIZONI'AL: 59-98° MAGNETIC FIELD STRENGTH: 47972 GRID EAST: 51654.0.56 GRID NORTH: 465829.73 SCALE FACTOR: 1.000

TO CONVERT MAGNETIC NORTH TO GRID, ADD 7,37°
TO CONVERT MAGNETIC NORTH TO TRUE, ADD 7,40° EAST
TO CONVERT TRUE NORTH TO GRID, SUBTRACT 0.03°

WXY #12H WA #9H TB #8H



RED LIGHT STATE COM 23-26-27

