UNITED STATES DEPARTMENT OF THE INTERIOR CARISDAD FIELD BUREAU OF LAND MANAGEMENT

ase Serial No. MNM94651

SUNDRY NOTICES AND REPORTS ON WELLS	الكار	Arte
-------------------------------------	-------	------

Do not use this form for proposals to drill or to re-enter an

abandoned well. Use form 3160-3 (APD) for such proposals.					6. If Indian, Allottee or Inbe Name		
SUBMIT IN TRIPLICATE - Other instructions on page 2					7. If Unit or CA/Agreement, Name and/or No.		
1. Type of Well Oil Well Gas Well Other					Well Name and No. Multiple—See Attached		
2. Name of Operator Contact: EMILY MESSER					9. API Well No.		
OXY USA INCORPORATED E-Mail: EMILY_MESSER@OXY.CO							
3a. Address 5 GREENWAY PLAZA SUITE 110 HOUSTON, TX 77046-0521 3b. Phone No Ph: 713-49			(include area code) 7-2076		10. Field and Pool or Exploratory Area PIERCE CROSSING		
4. Location of Well (Footage, Sec., T., R., M., or Survey Description)			–		11. County or Parish, State		
MultipleSee Attached					EDDY COUNTY, NM		
12. CHECK THE A	PPROPRIATE BOX(ES) T	O INDICA	ΓE NATURE O	F NOTICE,	REPORT, OR OTH	ER DATA	
TYPE OF SUBMISSION	TYPE OF ACTION						
Notice of Intent	☐ Acidize	□ Deep	oen	☐ Production (Start/Resume)		■ Water Shut-Off	
	☐ Alter Casing	☐ Hyd	raulic Fracturing	□ Reclamation		■ Well Integrity	
☐ Subsequent Report	Casing Repair	□ New	Construction	□ Recomplete			
☐ Final Abandonment Notice	☐ Change Plans	Plug	and Abandon	□ Tempor	arily Abandon	t t	
	Convert to Injection	Plug	Back	■ Water Disposal			
OXY USA INC. respectfully rewells listed below. Gas and oi 28, T24S, R29E.	equests approval for off leas il will be measured at the C	se measurer edar Canyor	nent, storage, ar n 28-4 CTB locat	nd sales for ted in Section	on		
?/Cedar Canvon 20 #24H: 30	-015-44545				RE	CEIVED	
? Cedar Canyon 20 #25H: 30-015-44519 ⟨			_ 6-6	-/8		A B 2040	
Attached is a lease map and	facilities diagram.	Accepted	ed for record - NMOCD JUN 0 6 2018				
					DISTRICT II	ARTESIA O.C.D.	
14. I hereby certify that the foregoing is	Electronic Submission #42	INCORPORA	TED, sent to the	Carlsbad			
· · · · · · · · · · · · · · · · · · ·					GINEER		
Signature (Electronic	Submission)		Date 05/23/2	018	···		
·	THIS SPACE FO	R FEDERA	L OR STATE	OFFICE U	SE		
Approved By J. D. 2	Sitler of		Title 70	PET	· ·	Date 1/18	
Conditions of supposed, if any, are attache certify that the applicant holds legal or eq which would entitle the applicant to cond	uitable title to those rights in the		Office CF	6			
Title 18 U.S.C. Section 1001 and Title 43 States any false, fictitious or fraudulent					ake to any department or	agency of the United	

Additional data for EC transaction #421233 that would not fit on the form

Wells/Facilities, continued

Agreement NMNM94651

Lease NMNM94651

NMNM94651

NMNM94651

NMNM94651

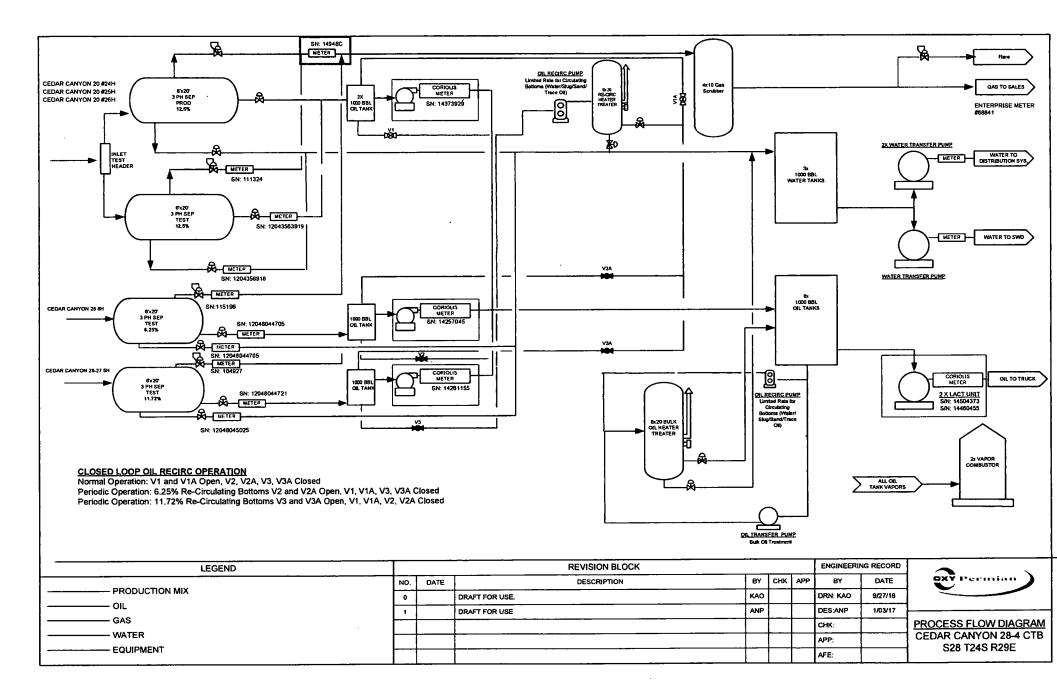
NMNM94651

Well/Fac Name, Number API Number CEDAR CANYON 20 FEDERAL COST 848-44848-00-81

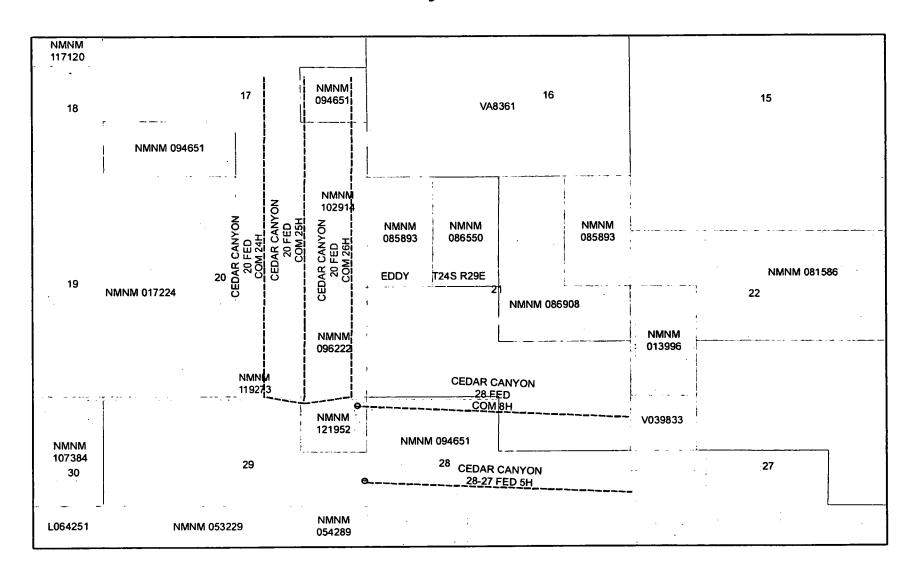
CEDAR CANYON 20 FEDERAL COMPANIE 44519-00-X1

CEDAR CANYON 20 FEDERAL COM 06544520-00-X1


Location
Sec 29 T24S R29E NWNE 110FNL 1420FEL 32.195396 N Lat, 104.002663 W Lon Sec 29 T24S R29E NWNE 110FNL 1390FEL 32.195396 N Lat, 104.002563 W Lon Sec 29 T24S R29E NWNE 110FNL 1360FEL 32.195396 N Lat, 104.002464 W Lon




Cedar Canyon 28-4 CTB



Legend 28-4 CTB





Bureau of Land Management Carlsbad Field Office 620 East Greene Street Carlsbad, New Mexico 88220 575-234-5972

Off-Lease Storage, Measurement and Sales of production Conditions of Approval

Oxy USA Incorporated Cedar Canyon 20 Fed Com 24H, 25H, 26H NMNM94651, CAs pending

Approval of off-lease measurement is subject to the following conditions of approval:

- 1. This agency shall be notified of any change in sales method or location of the Sales point.
- 2. This agency shall be notified of any spill or discharge as required by NTL-3A. No gas may be vented/flared without proper measurement and prior approval. Any gas vented must be flared.
- 3. This agency reserves the right to modify or rescind approval whenever it determines continued use of the approved method may adversely affect the surface or subsurface environments and/or product accountability.
- 4. This approval is subject to like approval by the New Mexico Oil Conservation Division.
- 5. Additional wells require additional approvals.
- 6. This approval does not constitute right-of-way approval for any off-lease/Unit activities. Within 30 days, an application for right-of-way approval must be submitted to the Realty Section if not already done.
- 7. Approval for off-lease/Unit from various sources is a privilege which is granted to lessees/operators for the purpose of aiding conservation and extending the economic life of leases. Applicants should be cognizant that failure to operate in accordance with the provisions outlined in the Authorized Officer's conditions of approval and/or subsequent stipulations or modifications will subject such approval to revocation.