1625 N. French Dr. Hobbs NM 88240 Phone: (575) 393-6161 Fax; (575) 393-0720 District II

811 S. First St., Artesia, NM 88210 Phone: (575) 748-1283 Fax: (575) 748-9720 1000 Rio Brazos Road, Aztec, NM 87410 Phone: (505) 334-6178 Fax: (505) 334-6170

District IV 1220 S. St. Francis Dr., Santa Fe, NM 87505

Phone: (505) 476-3460 Fax: (505) 476-3462

State of New Mexico

Form C-102

Energy, Minerals & Natural Resources Department
OUT CONSERVATION DIVISION
HOBBS OCD Submit one copy to appropriate
District Office

1220 South St. Francis Dr. Santa Fe, NM 87505

JUL 07 2015

AMENDED REPORT

RECEIVED WELL LOCATION AND ACREAGE DEDICATION PLAT

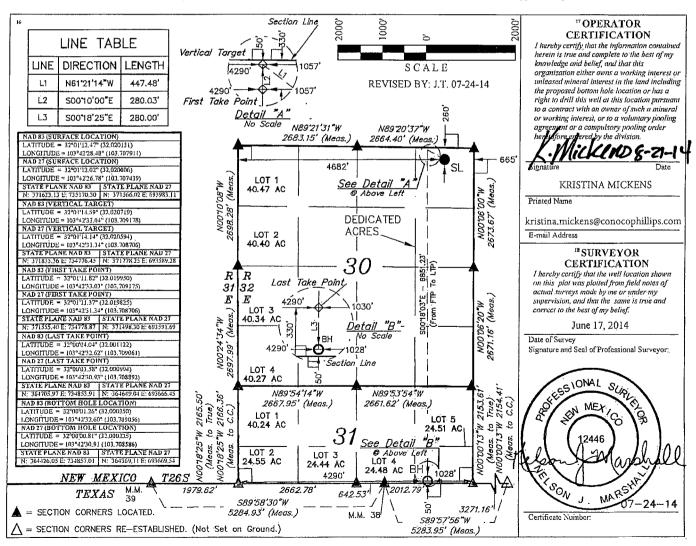
PIER WC	FAI: UPPEA	92632051	6-08	WC-025	Code 66	9	* h	-025- 4267
Well Number 09H	* Well Num			⁵ Property Name 30 FEDERAL COM W				Property Code
⁹ Elevation 3148.0'	1			*Operator Name ocoPhillips Company				⁷ OGRID No. 17817
-					Con			

UL or lot no. Section Township Range Feet from the North/South line Feet from the East/West line County **26**S 32E NORTH EAST Α 30 260 TEA

ⁿ Bottom Hole Location If Different From Surface

UL or lot no. LOT 5	Section 31	Township 26S	Range 32E	Lot Ido	Feet from the 50	North/South line SOUTH	Feet from the	East/West line WEST	County LEA
12 Dedicated Acre 224.51	es 13	Joint or Infill	14 Const	olidation Code:	15 Order No.		1058	EAST	

No allowable will be assigned to this completion until all interests have been consolidated or a non-standard unit has been approved by the division.






PHOTO: VIEW FROM CORNER #3 TO LOCATION STAKE

CAMERA ANGLE: WESTERLY




PHOTO: VIEW FROM BEGINNING OF PROPOSED ACCESS

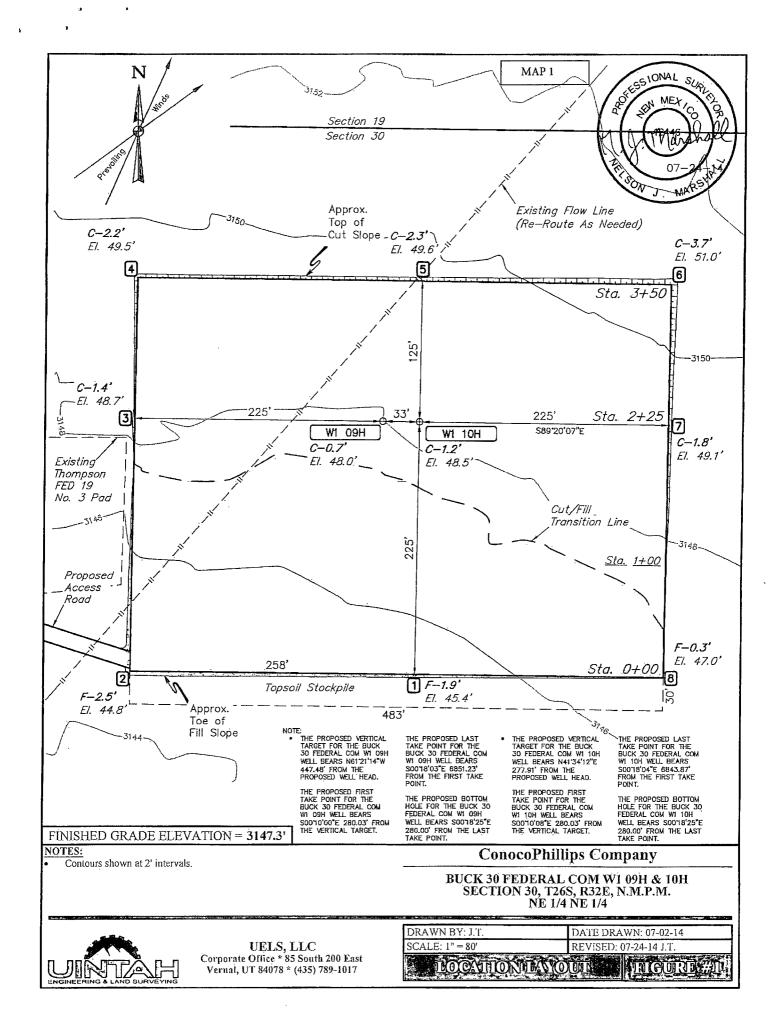
CAMERA ANGLE: SOUTHEASTERLY

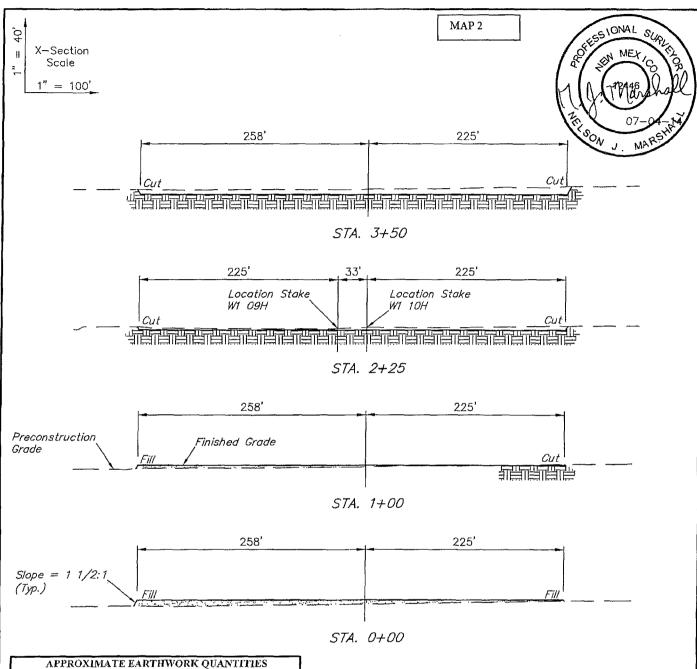
ConocoPhillips Company

BUCK 30 FEDERAL COM W1 09H & 10H, SECTION 30, T26S, R32E, N.M.P.M. NE 1/4 NE 1/4



DRAWN BY: M.L.	DATE DRAWN: 06-25-14
TAKEN BY: J.C.	REVISED: 00-00-00
F FOCATION BEODI	OS 1-1 / /PLOUG





APPROXIMATE EARTH	WORK QUANTITIES
(3") TOPSOIL STRIPPING	1,610 Cu. Yds.
REMAINING LOCATION	3,750 Cu. Yds.
TOTAL CUT	5,360 Cu. Yds.
FILL	3,750 Cu. Yds.
EXCESS MATERIAL	1,610 Cu. Yds.
TOPSOIL	1,610 Cu. Yds.
EXCESS UNBALANCE (After Interim Rehabilitation)	0 Cu. Yds.

APPROXIMATE SURFACE DISTURBANCE AREAS				
	DISTANCE	ACRES		
WELL SITE DISTURBANCE	NA	±4.291		
20' WIDE ACCESS ROAD R-O-W DISTURBANCE	±170.13'	±0.078		
30' WIDE FLOW LINE R-O-W DISTURBANCE	±2764.68	±1.904		
TOTAL SURFACE USE AREA	±2934.811	±6.273		

NOTES:

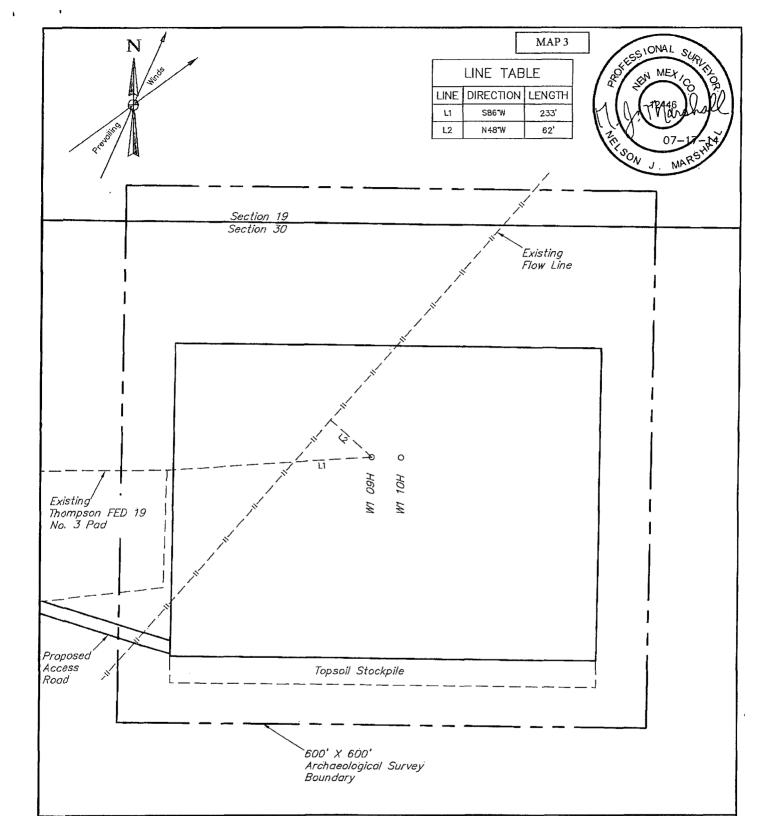
- Fill quantity includes 5% for compaction.
- Topsoil should not be stripped below finished grade on substructure area.

ConocoPhillips Company

BUCK 30 FEDERAL COM W1 09H & 10H SECTION 30, T26S, R32E, N.M.P.M. NE 1/4 NE 1/4



DRAWN BY: J.T.	DATE DRAWN: 07-02-14
SCALE: AS SHOWN	REVISED: 00-00-00
TYPE CAL CROSSISEC	HONS HIGHRE



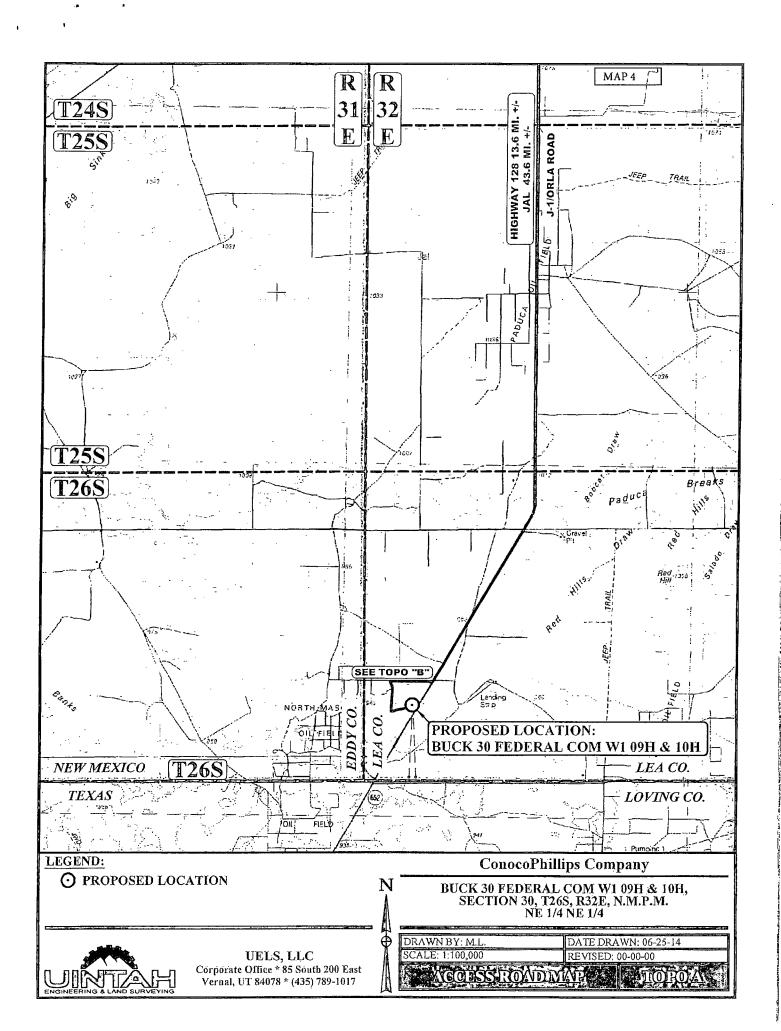
NOTES:

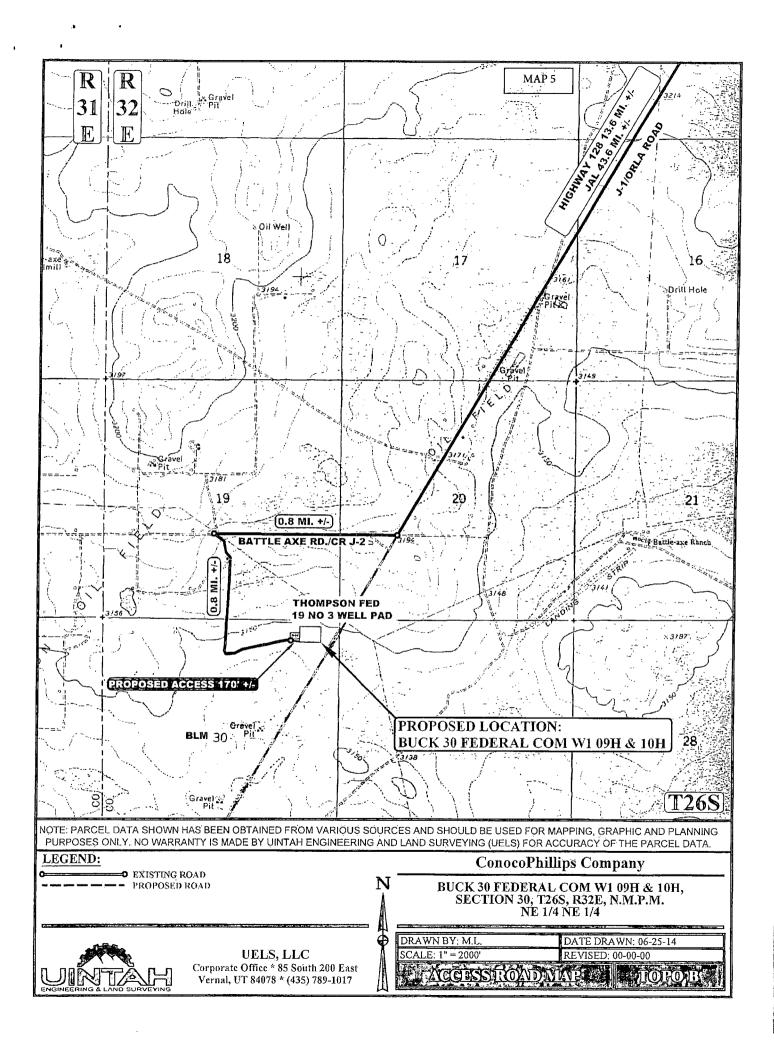
ConocoPhillips Company

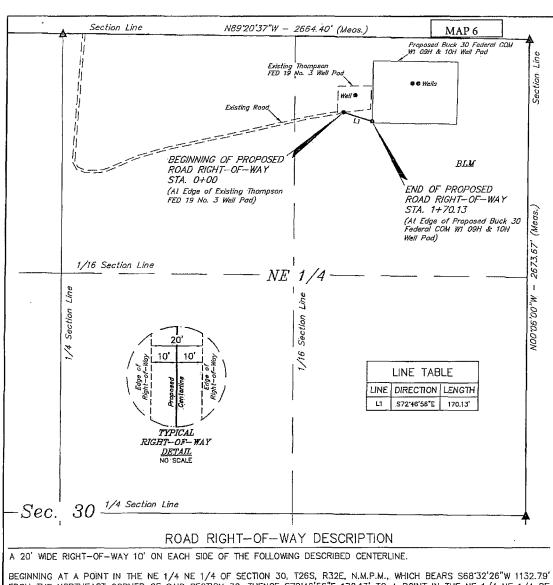
BUCK 30 FEDERAL COM W1 09H & 10H SECTION 30, T26S, R32E, N.M.P.M. NE 1/4 NE 1/4



DRAWN BY: J.T.	DATE DRAWN: 07-02-14
SCALE: I" = 100'	REVISED: 07-17-14 J.T.
ARGHAEOLOGICALSURVEVEO	jundary jeigurie#5







BEGINNING AT A POINT IN THE NE 1/4 NE 1/4 OF SECTION 30, T26S, R32E, N.M.P.M., WHICH BEARS S68'32'26"W 1132.79' FROM THE NORTHEAST CORNER OF SAID SECTION 30, THENCE S72'46'56"E 170.13' TO A POINT IN THE NE 1/4 NE 1/4 OF SAID SECTION 30, WHICH BEARS S62'28'17"W 1005.61' FROM THE NORTHEAST CORNER OF SAID SECTION 30. THE SIDE LINES OF SAID DESCRIBED RIGHT-OF-WAY BEING SHORTENED OR ELONGATED TO MEET THE GRANTOR'S PROPERTY LINES. BASIS OF BEARINGS IS A G.P.S. OBSERVATION. CONTAINS 0.078 ACRES MORE OR LESS.

BEGINNING OF ROAD STA. 0+00 BEARS 568"32"26"W 1132.79' FROM THE NORTHEAST CORNER OF SECTION 30, T26S, R32E, N.M.P.M.

END OF ROAD STA. 1+70.13 BEARS S62'28'17"W 1005:61' FROM THE NORTHEAST CORNER OF SECTION 30, T26S, R32E, N M P M



RIGHT-OF-WAY LENGTHS					
PROPERTY OWNER	FEET	ACRES	RODS		
BLM	170.13	0.078	10.31		

A = SECTION CORNERS LOCATED.



NOTES:

The maximum grade of existing ground for the proposed access road is ±0.03%.

ConocoPhillips Company

BUCK 30 FEDERAL COM WI 09H & 10H SECTION 30, T26S, R32E, N.M.P.M. LEA COUNTY, NEW MEXICO

UINTAH NGINEERING A LANG SURVEYING



BEGINNING AT THE INTERSECTION OF HIGHWAY 18 AND HIGHWAY 128, PROCEED IN A WESTERLY, THEN NORTHWESTERLY DIRECTION FROM JAL, NEW MEXICO ALONG HIGHWAY 128 APPROXIMATELY 30.0 MILES TO THE JUNCTION OF THIS ROAD AND J-1/ORLA ROAD TO THE SOUTH; TURN LEFT AND PROCEED IN A SOUTHERLY, THEN SOUTHWESTERLY DIRECTION APPROXIMATELY 13.6 MILES TO THE JUNCTION OF THIS ROAD AND BATTLE AXE ROAD/CR J-2 TO THE WEST; TURN RIGHT AND PROCEED IN A WESTERLY DIRECTION APPROXIMATELY 0.8 MILES TO THE JUNCTION OF THIS ROAD AND AN EXISTING ROAD TO THE SOUTHEAST; TURN LEFT AND PROCEED IN A SOUTHEASTERLY, THEN SOUTHERLY, THEN NORTHEASTERLY DIRECTION APPROXIMATELY 0.8 MILES TO THE BEGINNING OF THE PROPOSED ACCESS ROAD TO THE SOUTHWEST; FOLLOW ROAD FLAGS IN A SOUTHWESTERLY DIRECTION APPROXIMATELY 170' TO THE PROPOSED LOCATION.

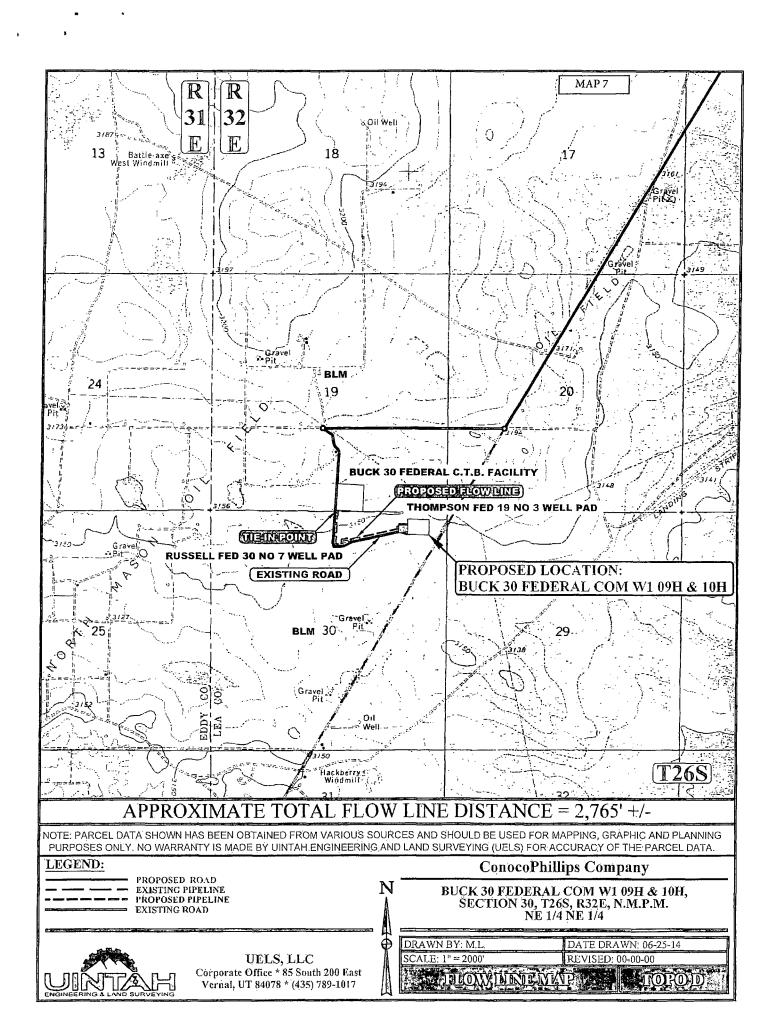
TOTAL DISTANCE FROM JAL, NEW MEXICO TO THE PROPOSED WELL LOCATION IS APPROXIMATELY 45.2 MILES.

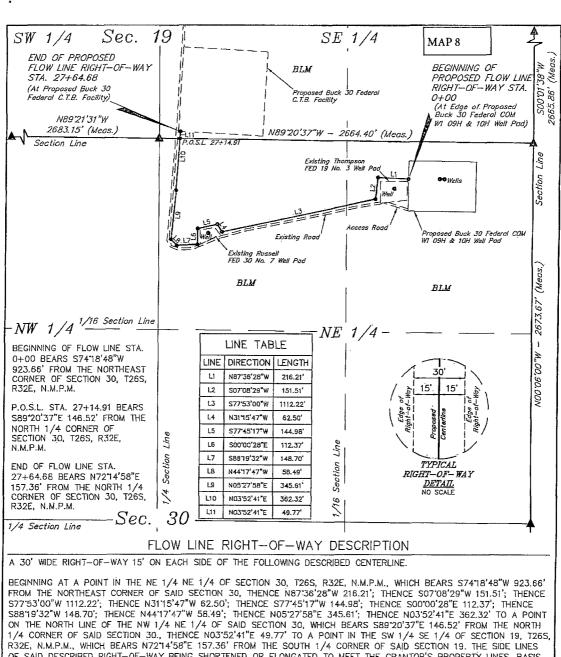
ConocoPhillips Company

BUCK 30 FEDERAL COM W1 09H & 10H, SECTION 30, T26S, R32E, N.M.P.M. NE 1/4 NE 1/4









FROM THE NORTHEAST CORNER OF SAID SECTION 30, THENCE N87:36:28"W 216.21; THENCE S07:08'29"W 151.51; THENCE S77:53'00"W 1112.22'; THENCE N31:15'47"W 62.50'; THENCE S77:45'17"W 144.96'; THENCE S00:00'28"E 112.37'; THENCE S88:19'32"W 148.70'; THENCE N03:15'47"W 58.49'; THENCE N05:27'58"E 345.61'; THENCE N03:52'41"E 362.32' TO A POINT ON THE NORTH LINE OF THE NW 1/4 NE 1/4 OF SAID SECTION 30, WHICH BEARS S89:20'37"E 146.52' FROM THE NORTH 1/4 CORNER OF SAID SECTION 30., THENCE N03:52'41"E 49.77' TO A POINT IN THE SW 1/4 SE 1/4 OF SECTION 19, T26S, R32E, N.M.P.M., WHICH BEARS N72'14'58"E 157.36' FROM THE SOUTH 1/4 CORNER OF SAID SECTION 19. THE SIDE LINES OF SAID DESCRIBED RIGHT—OF—WAY BEING SHORTENED OR ELONGATED TO MEET THE GRANTOR'S PROPERTY LINES. BASIS OF BEARINGS IS A G.P.S. OBSERVATION. CONTAINS 1.904 ACRES MORE OR LESS.



RIGHT-OF-WAY LENGTHS					
PROPERTY OWNER	FEET	ACRES	RODS		
BLM NE 1/4 SEC 30	.2714;91	1.870	164.54		
BLM SE 1/4 SEC 19	49.77	0.034	3,02		
TOTAL	2764.68	1:904	167,56		

▲ = SECTION CORNERS LOCATED.



NOTES:

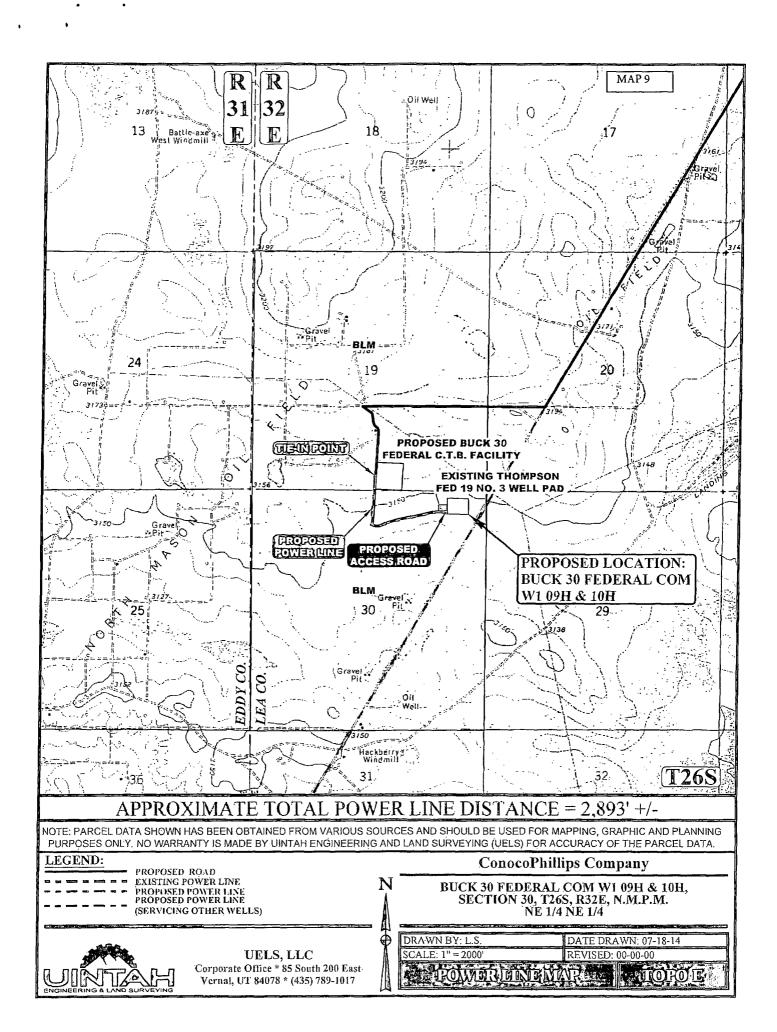
N

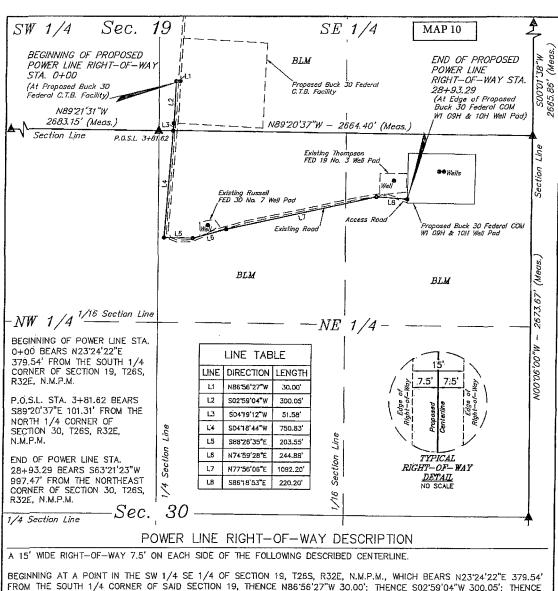
ConocoPhillips Company

BUCK 30 FEDERAL COM WI 09H & 10H SECTIONS 19 & 30, T26S, R32E, N.M.P.M. LEA COUNTY, NEW MEXICO









BEGINNING AT A POINT IN THE SW 1/4 SE 1/4 OF SECTION 19, THENCE N86:56:27"W 30.00"; THENCE S02:59'04"W 300.05"; THENCE S04:19'12"W 51.58' TO A POINT ON THE SOUTH LINE OF THE SW 1/4 SE 1/4 OF SAID SECTION 19, WHICH BEARS S89:20'37"E 101.31' FROM THE SOUTH LINE OF THE SW 1/4 SE 1/4 OF SAID SECTION 19, WHICH BEARS S89:20'37"E 101.31' FROM THE SOUTH 1/4 CORNER OF SAID SECTION 19, THENCE S04:18'44"W 750.83'; THENCE S88:26'35"E 203.55'; THENCE N74:59'28"E 244.88'; THENCE N77:56'06"E 1092.20'; THENCE S86:18'53"E 220.20' TO A POINT IN THE NE 1/4 NE 1/4 OF SECTION 30, T26S, R32E, N.M.P.M., WHICH BEARS S63:21'23"W 997.47' FROM THE NORTHEAST CORNER OF SAID SECTION 30. THE SIDE LINES OF SAID DESCRIBED RIGHT—OF—WAY BEING SHORTENED OR ELONGATED TO MEET THE GRANTOR'S PROPERTY LINES. BASIS OF BEARINGS IS A G.P.S. OBSERVATION. CONTAINS 0.996 ACRES MORE OR LESS.



RIGHT-OF-WAY LENGTHS					
FEET	ACRES	RODS			
381:62	0.131	23.13			
2511.67	0.865	152,22			
2893.29	0.996	175.35			
	FEET 381.62 2511.67	FEET ACRES 381:62 0.131 2511.67 0.865			

SECTION CORNERS LOCATED.



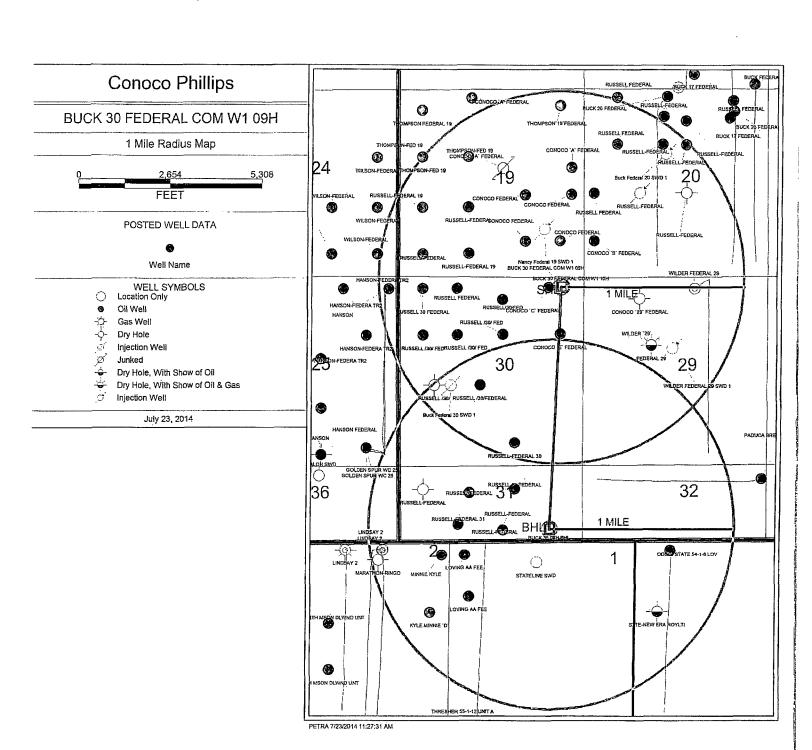
NOTES:

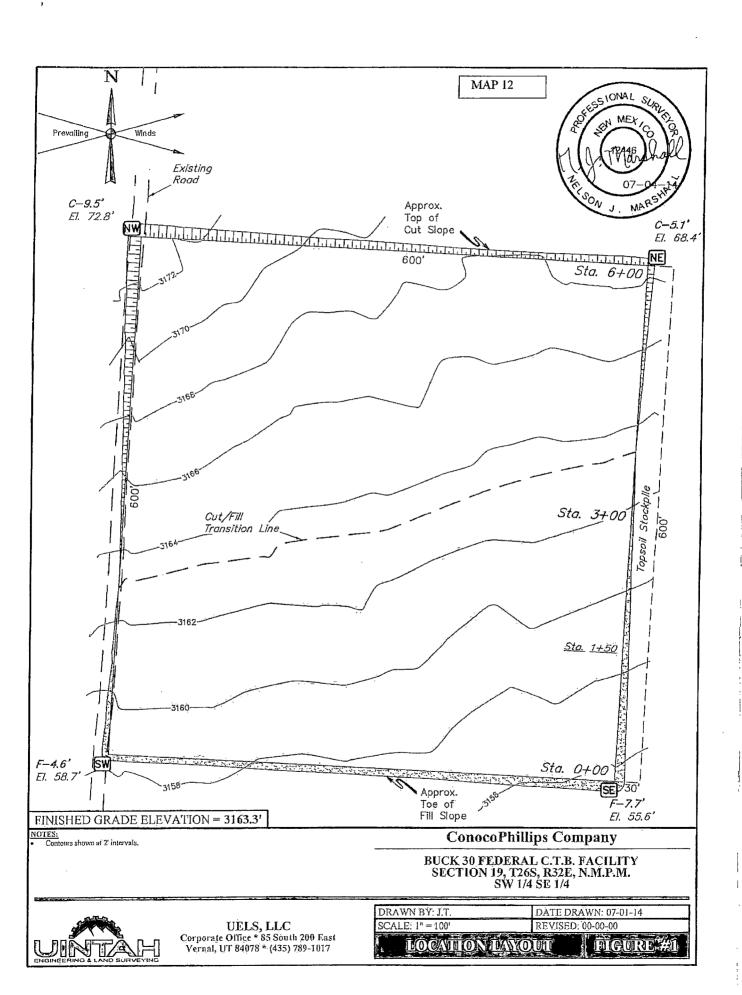
ConocoPhillips Company N

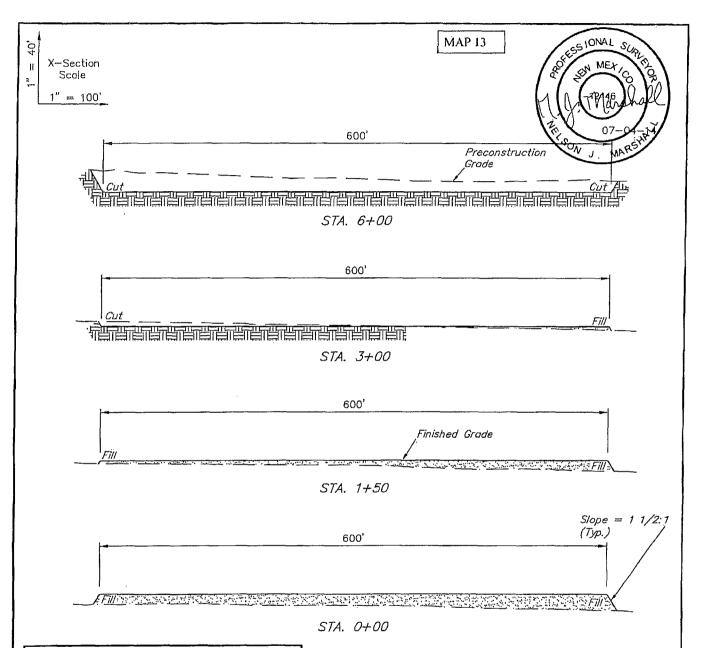
BUCK 30 FEDERAL COM W1 09H & 10H SECTIONS 19 & 30, T26S, R32E, N.M.P.M. LEA COUNTY, NEW MEXICO











APPROXIMATE EARTHY	VORK QUANTITIES
(3") TOPSOIL STRIPPING	3,510 Cu. Yds.
REMAINING LOCATION	22,460 Cu. Yds.
TOTAL CUT	25,970 Cu. Yds.
FILL	22,460 Cu. Yds.
EXCESS MATERIAL	3,510 Cu. Yds.
TOPSOIL	3,510 Cu. Yds.
EXCESS UNBALANCE (After Interim Rehabilitation)	0 Cu. Yds.

APPROXIMATE SURFACE DISTURBA	ANCE AREAS	
	DISTANCE	ACRES
WELL SITE DISTURBANCE	NA	±9.013
15' WIDE POWER LINE R-O-W DISTURBANCE	±2898.86°	±0.998
30' WIDE PIPELINE R-O-W DISTURBANCE	±1541.23'	±1.061
TOTAL SURFACE USE AREA	±4440.09'	±11.090

NOTES:

Fill quantity includes 5% for compaction.

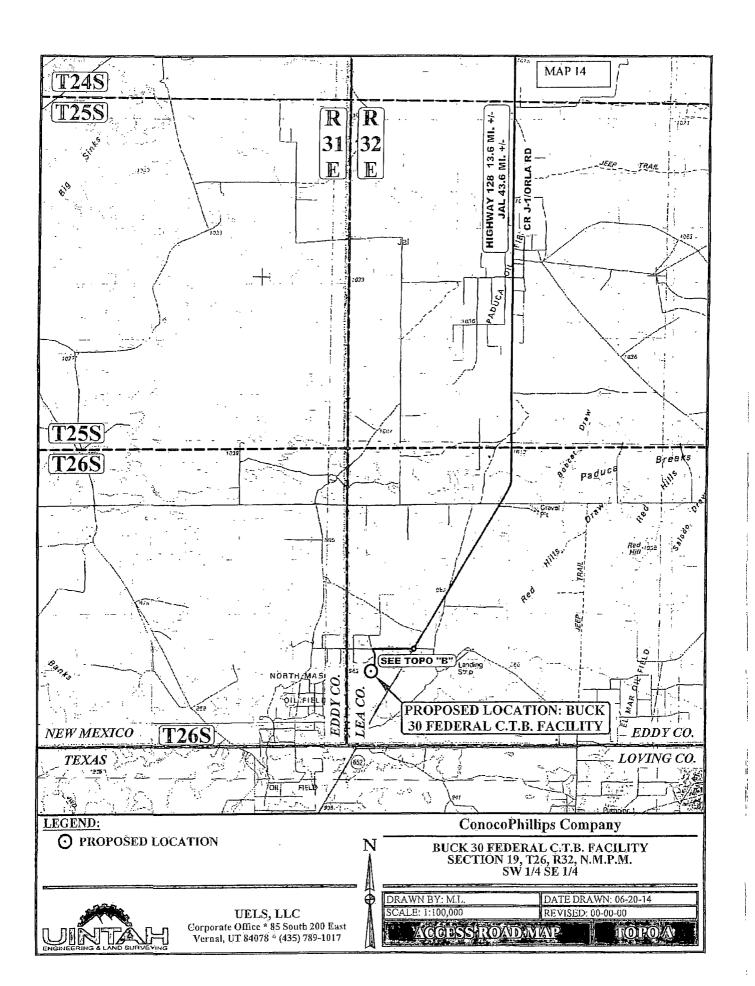
Topsoil should not be stripped below finished grade on substructure area.

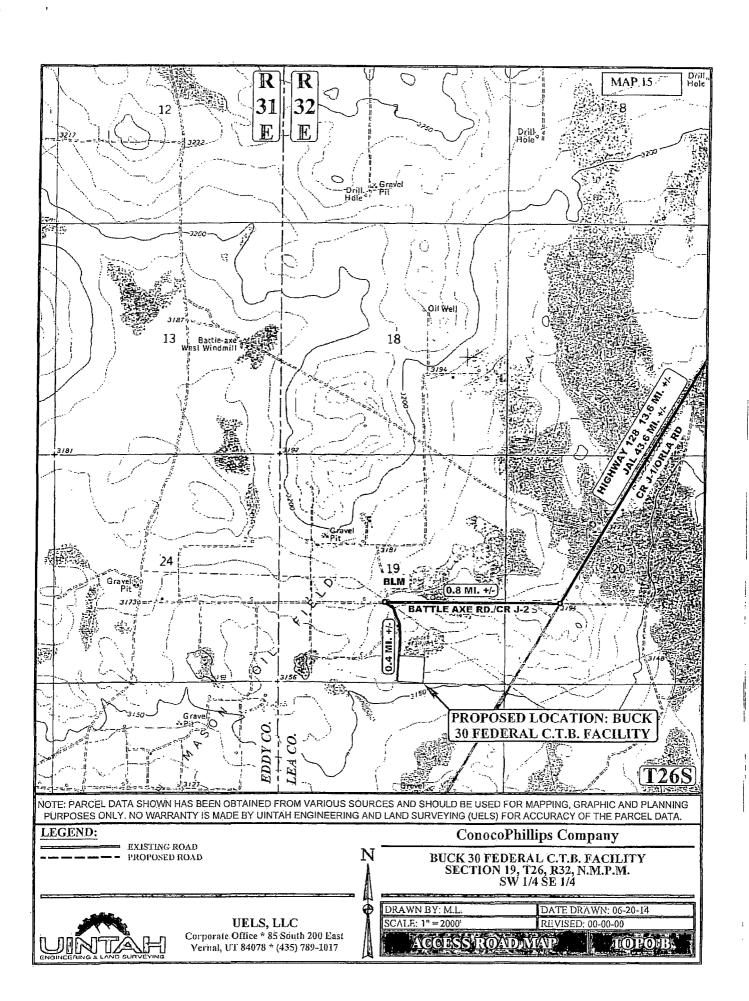
ConocoPhillips Company

BÚCK 30 FEDERAL C.T.B. FACILITY SECTION 19, T26S, R32E, N.M.P.M. SW 1/4 SE 1/4



DRAWN BY: J.T.	DATE DRAWN: 07-01-14
SCALE: AS SHOWN	REVISED: 00-00-00
TYPICAL CROSS'S	ECTIONS FIGURE #2





BEGINNING AT THE INTERSECTION OF HIGHWAY 18 AND HIGHWAY 128 PROCEED IN A WESTERLY, THEN NORTHWESTERLY DIRECTION FROM JAL, NEW MEXICO ALONG HIGHWAY 128 APPROXIMATELY 30.0 MILES TO THE JUNCTION OF THIS ROAD AND ORLA ROAD/CR J-1 TO THE SOUTH; TURN LEFT AND PROCEED IN A SOUTHERLY, THEN SOUTHWESTERLY DIRECTION APPROXIMATELY 13.6 MILES TO THE JUNCTION OF THIS ROAD AND BATTLE AXE ROAD/CR J-2 TO THE WEST; TURN RIGHT AND PROCEED IN A WESTERLY DIRECTION APPROXIMATELY 0.8 MILES TO THE JUNCTION OF THIS ROAD AND AN EXISTING ROAD TO THE SOUTHEAST; TURN LEFT AND PROCEED IN A SOUTHEASTERLY, THEN SOUTHERLY DIRECTION APPROXIMATELY 0.4 MILES TO THE PROPOSED LOCATION.

TOTAL DISTANCE FROM JAL, NEW MEXICO TO THE PROPOSED WELL LOCATION IS APPROXIMATELY 44.6 MILES.

ConocoPhillips Company

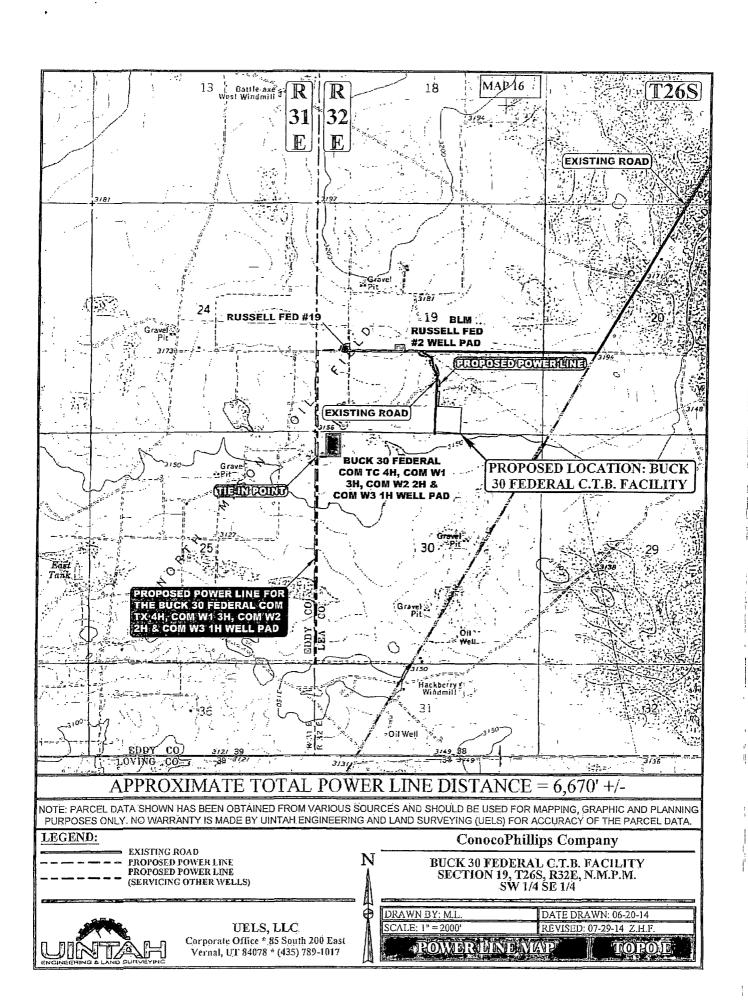
BUCK 30 FEDERAL C.T.B. FACILITY SECTION 19, T26, R32, N.M.P.M. SW 1/4 SE 1/4

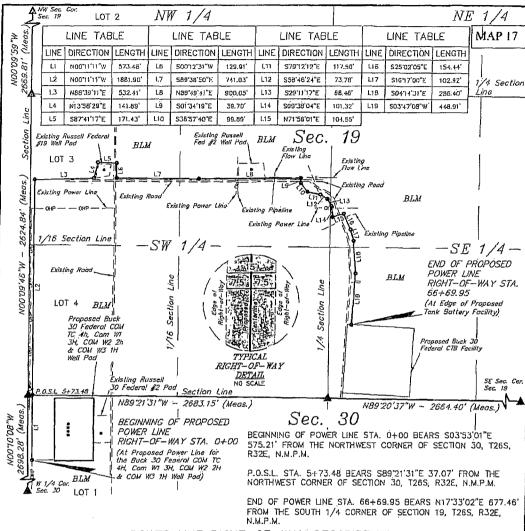


UELS, LLC Corporate Office * 85 South 200 East Vernal, UT 84078 * (435) 789-1017 DRAWN BY: M.L. DATE DRAWN: 06-20-14

REVISED: 00-00-00

ROAD DESCRIPTION





POWER LINE RIGHT-OF-WAY DESCRIPTION

A 15' WIDE RIGHT-OF-WAY 7.5' ON EACH SIDE OF THE FOLLOWING DESCRIBED CENTERLINE.

BEGINNING AT A POINT IN LOT 1 OF SECTION 30, 7265, R32E, N.M.P.M., WHICH BEARS S03'53'01"E 575.21' FROM THE NORTHWEST CORNER OF SAID SECTION 30, THENCE N00'11'11"W 573.48' TO A POINT ON THE NORTH LINE OF LOT 1 OF SAID SECTION 30, WHICH BEARS S89'21'31"E 37.07' FROM THE NORTHWEST CORNER OF SAID SECTION 30, THENCE N00'11'11"W 1881.90'; THENCE N88'39'11"E 532.41'; THENCE N13'58'29"E 141.89'; THENCE S87'41'17"E 171.43'; THENCE S00'12'31"W 129.91'; THENCE S89'38'50"E 741.03'; THENCE N88'49'41"E 900.05'; THENCE S01'34'19"E 39.70'; THENCE S38'57'40"E 99.89'; THENCE S79'12'12"E 117.50'; THENCE S58'46'24"E 73.78'; THENCE S29'11'17"E 68.46'; THENCE S09'38'04"E 101.32'; THENCE N71'56'01"E 104.55'; THENCE S25'02'05"E 154.44'; THENCE S16'17'00"E 102.92'; THENCE S04'14'31"E 286.40'; THENCE S03'47'08"W 448.91' TO A POINT IN THE SW 1/4 SE 1/4 OF SECTION 19, T265, R32E, N.M.P.M., WHICH BEARS N17'33'02"E 677.46' FROM THE SOUTH 1/4 CORNER OF SAID SECTION 19. THE SIDE LINES OF SAID DESCRIBED RIGHT-OF-WAY BEING SHORTENED OR ELONGATED TO MEET THE GRANTOR'S PROPERTY LINES. BASIS OF BEARINGS IS A G.P.S. OBSERVATION. CONTAINS 2.297 ACRES MORE OR LESS.

N



RIGHT-OF-WAY LENGTHS			
PROPERTY OWNER	FEFT	ACRES	RODS
BLM NW 1/4 SEC 30	573.48	0.197	34.76
BLM SW 1/4 SEC 19	4890,47	1.684	296.39
BLM SE 1/4 SEC 19	1206.00	0.415	73.09
TOTAL	5660 05	2 207	404.74

A = SECTION CORNERS LOCATED.



NOTES:

ConocoPhillips Company

BUCK 30 FEDERAL C.T.B. FACILITY SECTIONS 19 & 30, 126S, R3ZE, N.M.P.M. LEA COUNTY, NEW MEXICO

UINTAH CHARTERING A LAND SURVEY



