District I
1625 N. French Dr., Hobbs, NM 88240
District II
811 S. First St., Artesia, NM 88210
District III
1000 Rio Brazos Rd., Aztec, NM 87410
District IV
1220 S. St. Francis Dr., Santa Fe, NM 87505

State of New Mexico Energy, Minerals & Natural Resources

Submit one copy to appropriate District Office

AMENDED REPORT

Oil	Conservation Division
122	0 South St. Francis Dr.
5	Santa Fe, NM 87505

	I.	REQU	EST FO	R ALL	OWABLE	AND AUT	ГНО	RIZATION	TOT	FRANSI	PORT	
¹ Operator name and Address							² OGRID Number 19797					
Key Energy		LLC				000						
P. O. Box 99					HOBB	SOLD		³ Reason for F				
⁴ API Number ⁵ Pool Name DEC 1 4 2015 30-025-8815 SWD Seven Rivers Queen DEC 1 4 2015							Sale Skim Oil 11/30/2015 357.49 bbls.					
⁴ API Numb	er	5 Poo	I Name		DEC	4 2013			6 P	ool Code		
30-025-8815 SWD Seven Rivers Queen					96131							
⁷ Property Code ⁸ Property Name					OFIVED			9 W	ell Numbe	er		
28845			perty Name RECEIVED					#1				
II. 10 Su	rface Lo	cation										
Ul or lot no.	Section	Township Range Lot Idn		Feet from the North/South Line		Line	Feet from the	East/West line		County		
С	6	22S	36E		660 FT	South		1980	West		Lea /	
¹¹ Bo	ttom Ho	le Locatio	n									
UL or lot no.	Section Townsh		hip Range Lot Idi		Feet from the	North/South line		Feet from the	East/West line		County	
											2 C	
¹² Lse Code		13 Producing Method Code		¹⁴ Gas Connection Date ¹⁵ C-129 Perr		nit Number ¹⁶ C-129 Effective D		Date	Date ¹⁷ C-129 Expiration Date			
III. Oil a	and Gas	Transpor	ters									
18 Transpor					¹⁹ Transpor	ter Name					²⁰ O/G/W	
OGRID	_				and Ad	dress	_					
127. 3 30										1		
251346	Dorado Transportation, LLC						1	2809182				
THE OWNER WHEN PARTY	0.00				9101 Up Ri	ver Road					COLUMN STREET,	
Corpus Christi, Texas 78403												
										12.20		
Sacal Sarah	and a state									and the second		

IV. Well Completion Data


Spud Date	²² Ready Date	²³ TD	²⁴ PBTD	²⁵ Perforations	²⁶ DHC, MC	
²⁷ Hole Size	28 Casing	& Tubing Size	²⁹ Depth S	et	³⁰ Sacks Cement	

V. Well Test Data

³¹ Date New Oil	³² Gas Delivery Date	³³ Test Date	³⁴ Test Length	³⁵ Tbg. Pressure	³⁶ Csg. Pressure		
³⁷ Choke Size	³⁸ Oil	³⁹ Water	⁴⁰ Gas		⁴¹ Test Method		
been complied with a	at the rules of the Oil Conser and that the information give of my knowledge and belief.	n above is true and	OIL CONSERVATION DIVISION Approved by:				
Printed name: Randy Corbell	Ender Corbell	2	Title:				
Title: Operations Manager	- g course		Approval Date:				
E-mail Address: rcorbell@keyenergy.	com						
Date: 12/10/2015	Phone: 575-394-1395		Accepted for Record Only				



Jucket # 1-1134254514



THIS TICKET COVERS ALL CLAIMS FOR ALLOWANCE. THE OIL REPRESENTED BY THIS TICKET WAS RECEIVED AND RUN AS THE PROPERTY OF DORADO TRANSPORTATION, LLC.

EMERGENCY CONTACT: 1-800-424-9300 CHEMTREC

COPY 1

COPY

OIL REPRESENTED BY THIS TICKET WAS RECEIVED AND RUN AS THE PROPERTY OF DORADO TRANSPORTATION, LLC.

EMERGENCY CONTACT: 1-800-424-9300 CHEMTREC

TICKET

859513

08

TEMP

147

53

IN.

۰p

FT

% IN.

BBLS.

169,12

=

=


UN1268, Petroleum Distillates, N.O.S., 3, D,PG

UN1267, Petroleum Crude Oil, 3 0, PG

=

UN1203, Gasoline, 3, D, PG





THIS TICKET COVERS ALL CLAIMS FOR ALLOWANCE. THE OIL REPRESENTED BY THIS TICKET WAS RECEIVED AND RUN AS THE PROPERTY OF DORADO TRANSPORTATION, LLC.

EMERGENCY CONTACT: 1-800-424-9300 CHEMTREC

DORADO

TRANSPORTATION. LLC

9101 UP RIVER ROAD

P.O. BOX 578

COPY 1

SPLIT

LOAD

SPLIT LUAD 1131772 S

TRANSPORTATION LLC

P.O. BOX 578 CORPUS CHRISTI, TX 78403

TANK SIZE

750

00

OIL LEVEL

Q

AS THE PROPERTY OF DORADO TRANSPORTATION, LLC.

% IN

BOTTOM THIEFING

FT.

06

TEN

IN.

٩¢

TICKET

DORADO

9101 UP RIVER ROAD

Ç

n

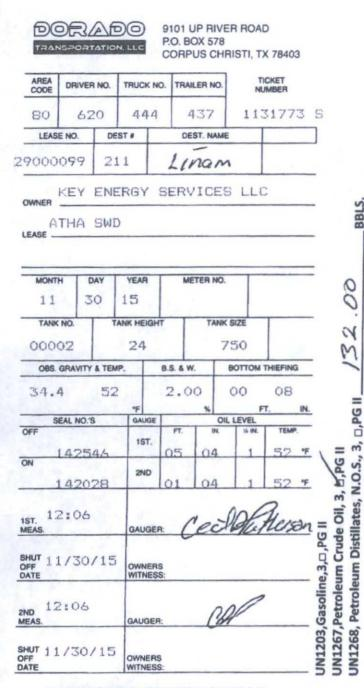
0

UN1268, Petroleum Distillates, N.O.S., 3, D, PG II

UN1267,Petroleum Crude Oil, 3, 密伊G II

UN1203, Gasoline, 3, a, PG II

BBLS.



THIS TICKET COVERS ALL CLAIMS FOR ALLOWANCE. THE OIL REPRESENTED BY THIS TICKET WAS RECEIVED AND RUN AS THE PROPERTY OF DORADO TRANSPORTATION, LLC.

EMERGENCY CONTACT: 1-800-424-9300 CHEMTREC

COPY 1

SPLIT

DORADO 9101 UP RIVER ROAD P.O. BOX 578 TRANSPORTATION, LLC CORPUS CHRISTI, TX 78403 AREA TICKET DRIVER NO. TRUCK NO. TRAILER NO. 444 80 620 437 1131773 S LEASE NO. DEST # DEST. NAME 29000099 211 nam KEY ENERGY SERVICES LLC OWNER BBLS. ATHA SWD LEASE MONTH DAY YEAR METER NO. 00 11 30 15 TANK NO. TANK HEIGHT TANK SIZE 5 00002 24 750 M OBS. GRAVITY & TEMP BOTTOM THIEFING B.S. & W. 34.4 00 52 2.00 08 II 94'0 ۰F FT SEAL NO.'S GAUGE OIL LEVEL OFF TEMP FT V. IN 18. 1ST e UN1267, Petroleum Crude Oil, 3, £76G II 142546 ۰F Petroleum Distillates, N.O.S., ON 2ND 142028 1ST. 12:06 UN1203, Gasoline, 3, a, PG II MEAS. GAUGER SHUT11/30/15 OWNERS DATE WITNESS 2ND 12:06 nsp MEAS. GAUGER: UN1268, SHUT11/30/15 OWNERS DATE WITNESS:

THIS TICKET COVERS ALL CLAIMS FOR ALLOWANCE. THE OIL REPRESENTED BY THIS TICKET WAS RECEIVED AND RUN AS THE PROPERTY OF DORADO TRANSPORTATION, LLC.

CHEMTREC

EMERGENCY CONTACT: 1-800-424-9300

LOAD

COPY 1

SPLIT LOAD