District I 1625 N. French Dr., Hobbs, NM 88240 Phone: (575) 393-6161 Fax: (575) 393-0720 District II 811 S. First St., Artesia, NM 88210 Phone: (575) 748-1283 Fax: (575) 748-9720 District III 1000 Rio Brazos Road, Aztec, NM 87410 Phone: (505) 334-6178 Fax: (505) 334-6170 District IV 1220 S. St. Francis Dr., Santa Fe, NM 87505 Phone: (505) 476-3460 Fax: (505) 476-3462

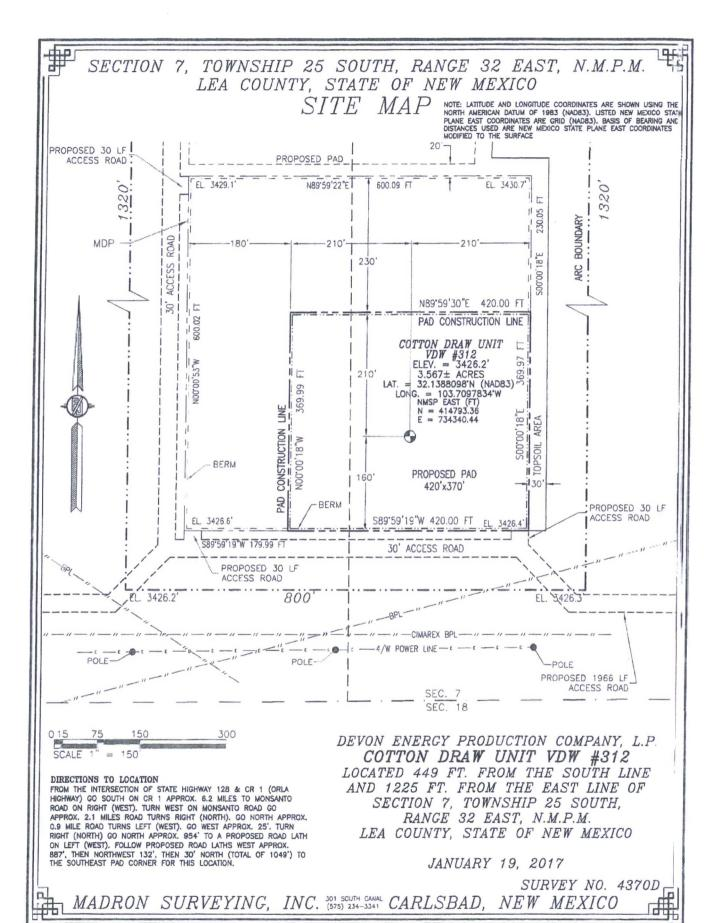
State of New Mexico Energy, Minerals & Natural Resources Department OIL CONSERVATION DIVISION 1220 South St. Francis Dr. Santa Fe, NM 87505

Form C-102 Revised August 1, 2011 Submit one copy to appropriate District Office

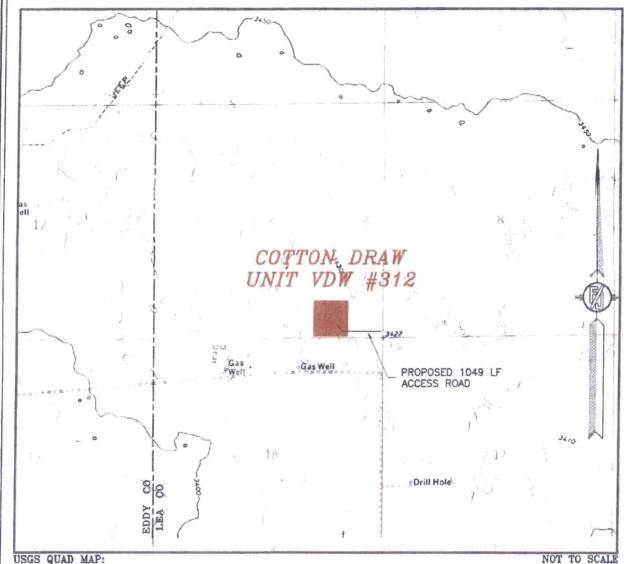
☐ AMENDED REPORT

		W	ELL LC	CATIO	N AND ACE	REAGE DEDIC	CATION PL	AT				
¹ API Number 30-025-43330			9	² Pool Cod 98210	le	' Pool Name STRATAGRAPHIC						
⁴ Property Code			6 Well Number									
				CO	TTON DRAW	UNIT VDW		312				
OGRID No.			9 Elevation									
6137			3426.2									
					10 Surface	Location						
UL or lot no.	Section	Township	Range	Lot Idn	Feet from the	North/South line	Feet from the	East/West line		County		
P	7	25 S	32 E		449	SOUTH	1225	EAST		LEA		
			п Во	ttom Hol	e Location It	Different From	m Surface					
UL or lot no.	Section	Township	Range	Lot Idn	Feet from the	North/South line	Feet from the	East/West line		County		
Dedicated Acres	Joint o	r Infill 14 C	Consolidation	Code 15 Or	der No.			<u></u>				
lo allowable vivision.	will be ass	signed to th	is comple	tion until a	all interests have	been consolidated	l or a non-stand	ard unit h	as been a	pproved by th		
							I I O	PERATO	D CEDT	TEICATION		

	N89'42'17"E	2663.17 FT N89'35'56"E	2660.36 FT		"OPERATOR CERTIFICATION
	NW CORNER SEC. 7	N Q CORNER SEC. 7	NE CORNER SEC. 7		I hereby certify that the information contained herein is true and complete to the
	LAT. = 32.1520818'N LONG. = 103.7229772'W	LAT. = 32:1520777'N LONG. = 103.7143740'W	LAT. = 32.1520866'N LONG. = 103.7057799'W		best of my knowledge and belief, and that this organization either owns a working interest or unleased mineral interest in the land including the proposed
	NMSP EAST (FT)	NMSP EAST (FT)	NMSP EAST (FT)		Summ hale location or has a right to drill this well at this location pursuant to
1 -	N = 419598.13	N = 419611.85 E = 732891.77	N = 419630.47 E = 735551.49	Е	a contract with an owner of such a mineral or working interest, or to a
25 FI		1	1	54	voluntary poofing agreement or a compulsory poofing order heretofore entered
W 2639.25		i +	: +	E 2651.	Dinda Jood 1/24/2017
30,		l l		8,27	Signature Date
400°13'30"W	JOI 2			200,08,27	Linda Good
		NOTE:			Printed Name
	W Q CORNER SEC. 7	LATITUDE AND LONGITUDE COORDINATES ARE SHOWN USING THE NORTH	E Q CORNER SEC. 7		linda.good@dvn.com
	LAT. = 32.1448286'N	AMERICAN DATUM OF 1983 (NAD83). LISTED NEW MEXICO STATE PLANE EAST	LAT. = 32.1447996'N		E-mail Address
	LONG. = 103.7229920'\(\text{W}\) NMSP EAST (FT)	COORDINATES ARE GRID (NAD83), BASIS OF BEARING AND DISTANCES USED ARE	LONG. = 103.7058075'W NMSP EAST (FT)		- COLUMN
	N = 416959.48	NEW MEXICO STATE PLANE EAST COORDINATES MODIFIED TO THE	N = 416979.52		*SURVEYOR CERTIFICATION
	E = 730239.58	SURFACE.	E = 735558.39		I hereby certify that the well location shown on this plat was
		COTTON DRAW UNIT VDW #3:	2		plotted from field notes of actual surveys made by me or under
E	LOT 3	ELEV. = 3426.2' LAT. = 32.1388098'N (NAD83)		39 FT	my supervision, and that the same is true and correct to the
39.92	-	LONG. = 103.7097834 W		2628,3	best of my belief. F. JAR
2639.		NMSP EAST (FT) N = 414793.36	SE CORNER SEC. 7	26	JANUA JA 2012
W 40.		E = 734340.44 SURFACE	LAI. = 32.13/5/63 N LONG. = 103.7058305 W	42 €	Date of Survey 4
14,0	LOT 4	LOCATION			19/00
NO0.14	SW CORNER SEC. 7	~ /	N = 414351.72 E = 735566.57	S00'10'	12797 12797
	LAT. = 32.1375735'N LONG. = 103.7230053'W	1	4		TEXENT SUMMENTALO
	NMSP EAST (FT)	Ī	1225'	1	Surface and Surface State of Surveyor
	N = 414320.16 E = 730250.42	DNF			Certificate National Assessment State of State o
	S89'39'35"W		2658.70 FT		SURVEY NO. 4370D



SECTION 7, TOWNSHIP 25 SOUTH, RANGE 32 EAST, N.M.P.M. LEA COUNTY, STATE OF NEW MEXICO LOCATION VERIFICATION MAP



USGS QUAD MAP: PADUCA BREAKS WEST PADUCA BREAKS NW

DEVON ENERGY PRODUCTION COMPANY, L.P.

COTTON DRAW UNIT VDW #312

LOCATED 449 FT. FROM THE SOUTH LINE
AND 1225 FT. FROM THE EAST LINE OF

SECTION 7, TOWNSHIP 25 SOUTH,

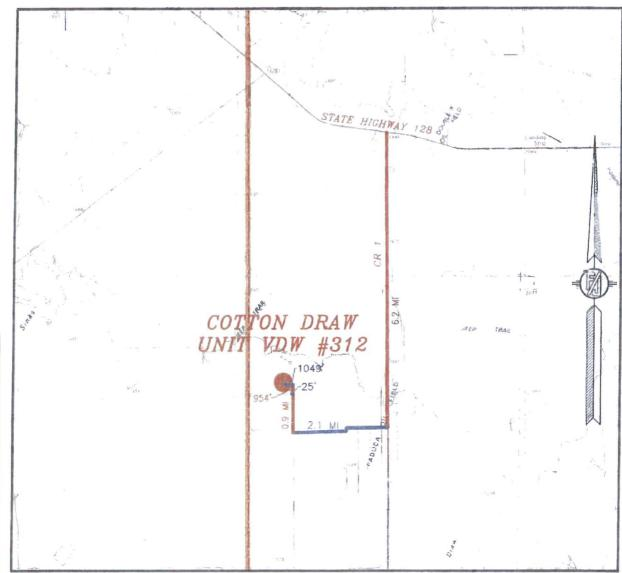
RANGE 32 EAST, N.M.P.M.

LEA COUNTY, STATE OF NEW MEXICO

JANUARY 19, 2017

SURVEY NO. 4370D

SECTION 7, TOWNSHIP 25 SOUTH, RANGE 32 EAST, N.M.P.M. LEA COUNTY, STATE OF NEW MEXICO VICINITY MAP



DISTANCES IN MILES

NOT TO SCALE

DIRECTIONS TO LOCATION
FROM THE INTERSECTION OF STATE HIGHWAY 128 & CR 1 (ORLA
HIGHWAY) GO SOUTH ON CR 1 APPROX. 6.2 MILES TO MONSANTO
ROAD ON RIGHT (WEST). TURN WEST ON MONSANTO ROAD GO
APPROX. 2.1 MILES ROAD TURNS RIGHT (NORTH), GO NORTH APPROX.
0.9 MILE ROAD TURNS LEFT (WEST). GO WEST APPROX. 25'. TURN
RIGHT (NORTH) GO NORTH APPROX. 954' TO A PROPOSED ROAD LATH
ON LEFT (WEST), FOLLOW PROPOSED ROAD LATHS WEST APPROX.
887', THEN NORTHWEST 132', THEN 30' NORTH (TOTAL OF 1049') TO
THE SOUTHEAST PAD CORNER FOR THIS LOCATION.

DEVON ENERGY PRODUCTION COMPANY, L.P.

COTTON DRAW UNIT VDW #312

LOCATED 449 FT. FROM THE SOUTH LINE
AND 1225 FT. FROM THE EAST LINE OF
SECTION 7, TOWNSHIP 25 SOUTH,

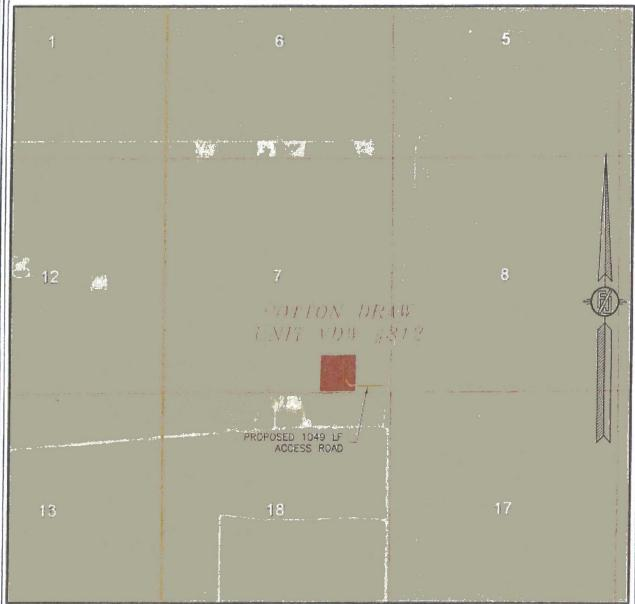
RANGE 32 EAST, N.M.P.M.

LEA COUNTY, STATE OF NEW MEXICO

JANUARY 19, 2017

SURVEY NO. 4370D

SECTION 7, TOWNSHIP 25 SOUTH, RANGE 32 EAST, N.M.P.M. LEA COUNTY, STATE OF NEW MEXICO AERIAL PHOTO



NOT TO SCALE AERIAL PHOTO: GOOGLE EARTH FEBRUARY 2014

DEVON ENERGY PRODUCTION COMPANY, L.P.

COTTON DRAW UNIT VDW #312

LOCATED 449 FT. FROM THE SOUTH LINE
AND 1225 FT. FROM THE EAST LINE OF
SECTION 7, TOWNSHIP 25 SOUTH,
RANGE 32 EAST, N.M.P.M.
LEA COUNTY, STATE OF NEW MEXICO

JANUARY 19, 2017

SURVEY NO. 4370D

SECTION 7, TOWNSHIP 25 SOUTH, RANGE 32 EAST, N.M.P.M. LEA COUNTY, STATE OF NEW MEXICO ACCESS AERIAL ROUTE MAP



NOT TO SCALE AERIAL PHOTO: GOOGLE EARTH FEBRUARY 2014

DEVON ENERGY PRODUCTION COMPANY, L.P.

COTTON DRAW UNIT VDW #312

LOCATED 449 FT. FROM THE SOUTH LINE

AND 1225 FT. FROM THE EAST LINE OF

SECTION 7, TOWNSHIP 25 SOUTH,

RANGE 32 EAST, N.M.P.M.

LEA COUNTY, STATE OF NEW MEXICO

JANUARY 19, 2017

SURVEY NO. 4370D