

ConocoPhillips 2208 West Main Street Artesia, New Mexico 88210 www.conocophillips.com

Released to Imaging: 5/20/2021 5:03:58 PM

April 16, 2021

Attn: Dean McClure NM Oil Conservation Division 1220 South Saint Francis Drive Santa Fe, New Mexico 87505

Re:

Application for Administrative Approval Off-lease Measurement – Oil Only

Dear Mr. McClure,

COG Operating LLC respectfully requests approval for off-lease measurement – Oil only for the following wells:

Deerstalker Federal Com 606H API# 30-025-47204 WC-025 G-09 S243532M; WOLFBONE Ut. D, Sec. 5-T25S-R35E Lea County, NM Deerstalker Federal Com 705H API# 30-025-47206 WC-025 G-09 S243532M; WOLFBONE Ut. D, Sec. 5-T25S-R35E Lea County, NM

### Oil Production:

The oil production from these wells may be transported by truck to either the Red Hills Offload Station, located in Unit O, Section 4-T26S-R32E, or the Jal Offload Station, located in Unit D, Section 4-T26S-R37E, Lea County in the event the CTB on lease is over capacity or in the case of battery or pipeline repairs. Oil will remain segregated and will be measured by lact meter when offloading at the Offload Stations.

Notifications have been sent to all working interest owners

Please see the enclosed Administrative Application Checklist, C-107-B Application for Off Lease Measurement, plats for referenced wells, site facility diagram, maps with lease boundaries showing wells and facility locations and communization agreement application.

Thank you for your attention to this matter. If you have questions or need further information, please email me at <a href="mailto:ibarron@conocophillips.com">ibarron@conocophillips.com</a> or call 575.748.6974.

Sincerely,

eanette Barron

Regulatory Technician II

$\geq$
7
0
~
cr
٠.
1
-
0
•
-
0
9
5
S
_
-
2
4
Ä
_
Č
-
~
-
0
- 5
٠,
0
3
-
0
2

32 AN
N
N
32 /
32
32
$\tilde{z}$
8
0
٠.
Pr. 1
_
The same of
• •
9
$\sim$
-
-
5.4
0
$\sim$
$\sim$
$\tilde{\epsilon}$
7
77
7
7
7
7
7
D: 4/1
D: 4/1
D: 4/1
D: 4/1
CD: 4/1
CD: 4/1
D: 4/1
CD: 4/1
CD: 4/1
y OCD: 4/1
y OCD: 4/1
y OCD: 4/1
y OCD: 4/1
by OCD: 4/1
d by OCD: 4/1
d by OCD: 4/1
d by OCD: 4/1
by OCD: 4/1
ved by OCD: 4/1
ved by OCD: 4/1
ived by OCD: 4/1
ived by OCD: 4/1
eived by OCD: 4/1
ceived by OCD: 4/1
ceived by OCD: 4/1
ceived by OCD: 4/1
eceived by OCD: 4/1
eceived by OCD: 4/1
ceived by OCD: 4/1

				Revised March 23, 2017
RECEIVED:	REVIEWER:	TYPE:	APP N	IO:
		ABOVE THIS TABLE FOR OCD	DIVISION USE ONLY	
	- Geolog	ICO OIL CONSERV gical & Engineerin Francis Drive, San	g Bureau –	(A. )
	ADMINIS'	TRATIVE APPLICAT	ION CHECK	CLIST
THIS C		ALL ADMINISTRATIVE APPLIC REQUIRE PROCESSING AT TH		EPTIONS TO DIVISION RULES AND IN SANTA FE
pplicant: COG Ope	rating, LLC			OGRID Number: 229137
	lker Federal Com 606H & 705H			API: 30-025-47204 / 30-025-47206
ool: WC-025 G-09 S24	3532M; WOLFBONE			Pool Code: 98098
•	CATION: Check those  - Spacing Unit - Simu	ultaneous Dedicatio	<b>A</b> ]	□sD
[	mingling – Storage – IDHC   CTB   dion – Disposal – President   PMX   dion   di	PLC PC Consumer PLC PC	anced Oil R EOR PP y. wners LO LM	FOR OCD ONLY  Notice Complete Application Content Complete
administrative understand th		e and complete to aken on this application	the best of r	h this application for my knowledge. I also e required information and
No	te: Statement must be comp	pleted by an individual wit	h managerial an	d/or supervisory capacity.
constito Porror			9/1 Date	14/21
eanette Barron				
rint or Type Name			575-746-69	74
$\wedge$			Phone N	umber
partte Bos	100		jbarron@c	concho,com

Released to Imaging: 5/20/2021 5:03:58 PM

E-MAIL ADDRESS: jbarron@concho.com

District I
1625 N, French Drive, Hobbs, NM 88240
District II
811 S. First St., Artesia, NM 88210
District III
1000 Rio Brazos Road, Aztec, NM 87410
District IV
1220 S. St Francis Dr, Santa Fe, NM 87505

State of New Mexico
Energy, Minerals and Natural Resources Department

Form C-107-B Revised August 1, 2011

Released to Imaging: 5/20/2021 5:03:58 PM

### **OIL CONSERVATION DIVISION**

1220 S. St Francis Drive Santa Fe, New Mexico 87505 Submit the original application to the Santa Fe office with one copy to the appropriate District Office.

			COMMINGLING	(DIVERSE	OWNERSHIP)	
OPERATOR NAME:	COG Operating		t N. 4 t 00210			
OPERATOR ADDRESS: APPLICATION TYPE:	2208 W Main S	Street, Artesia, r	New Mexico 88210			
	Comminating	lDaal and Lasas Ca		C		- C
Pool Commingling Lease	_			Storage and Measur	rement (Only if not Surface	e Commingiea)
LEASE TYPE: Fe				1	\\1-	
Is this an Amendment to exist Have the Bureau of Land Ma Yes No						ingling
(A) POOL COMMINGLING Please attach sheets with the following information						
(1) Pool Names and Codes	Non-	vities / BTU of -Commingled luction	Calculated Gravities / BTU of Commingled Production		Calculated Value of Commingled Production	Volumes
			_			
(2) Are any wells producing a		_				
(1) Pool Name and Code. (2) Is all production from sam (3) Has all interest owners been (4) Measurement type:   Measurement type:	e source of supply?	ase attach sheet  ?			0	
(C) POOL and LEASE COMMINGLING Please attach sheets with the following information  (1) Complete Sections A and E.						
(1) Complete Sections A and E.						
(D) OFF-LEASE STORAGE and MEASUREMENT Please attached sheets with the following information						
(1) Is all production from same source of supply?   Yes □No  1 Include proof of notice to all interest owners.						
			RMATION (for all s with the following in		/pes)	
(1) A schematic diagram of fa			une tonoming il			
<ul><li>(2) A plat with lease boundarie</li><li>(3) Lease Names, Lease and V</li></ul>	es showing all well	and facility locati	ions. Include lease numbe	ers if Federal or Sta	ite lands are involved.	
I hereby certify that the informat	ion ahove is true as	nd complete to the	hest of my knowledge an	d belief		
SIGNATURE: Jeanette	Banon	-	TLE: Regulatory Technic		DATE: 4/1	6/21
TYPE OR PRIN NAME Jeanet	te Barron TELE	PHONE NO.:	<u>575.748.6974</u>			

DISTRICT I

State of New Mexico 1826 N. FRENCE DR., HOBES, NM 88240 Energy, Minerals & Natural Resources Department OIL CONSERVATION DIVISION

DISTRICT II 811 S. FIRST ST., ARTESIA, NM 88210 Phone: (575) 748-1285 Fax: (575) 748-9720

1220 SOUTH ST. FRANCIS DR.

Form C-102 Revised August 1, 2011 Submit one copy to appropriate District Office

DISTRICT III 1000 RIO BRAZOS RD., AZTEC, NM 87410 Phone: (505) 334-6178 Fax: (505) 334-6170

Santa Fe, New Mexico 87505

□ AMENDED REPORT

DISTRICT IV 1220 S. ST. FRANCIS DR., SANTA FE, NM 87505 Phone: (505) 476-3460 Fax: (505) 476-3462

		WELL LUCATION AND .	ACKEAGE DEDICATION PLAT		
	API Number	Pool Code	Pool Name		
	30-025-47204	98098	WC-025 G-09 S243532M; WOLFBONE		
	Property Code	Property Name Well Number			
3	316267	DEERSTALKEI	R FEDERAL COM	606H	
	OGRID No.	Operator Name Elevation			
2	229137	COG OPE	RATING, LLC	3292.7'	


### Surface Location

UL or lot No.	Section	Township	Range	Lot Idn	Feet from the	North/South line	Feet from the	East/West line	County
4	5	25-S	35-E		375	NORTH	1055	WEST	LEA

### Bottom Hole Location If Different From Surface

UL or lot No.	Section	Townshi	ip	Range	Lot Idn	Feet from the	North/South line	Feet from the	East/West line	County
N	8	25-	s	35-E		50	SOUTH	1485	WEST	LÉA
Dedicated Acre	s Joint o	r Infill	Con	solidation (	ode Or	der No.				
641.04										

### NO ALLOWABLE WILL BE ASSIGNED TO THIS COMPLETION UNTIL ALL INTERESTS HAVE BEEN CONSOLIDATED OR A NON-STANDARD UNIT HAS BEEN APPROVED BY THE DIVISION



Released to Imaging: 5/20/2021 5:03:58 PM

DISTRICT II 811 S. FIRST ST., ARTESIA, NM 88210 Phone: (575) 748-1283 Fax: (575) 748-9720

State of New Mexico DISTRICT I

1025 N. FRENCH DR. HOBBS. NM 80240

Energy, Minerals & Natural Resources Department

State of New Mexico

Natural Resources Department OIL CONSERVATION DIVISION

1220 SOUTH ST. FRANCIS DR. Santa Fe, New Mexico 87505

Form C-102 Revised August 1, 2011 Submit one copy to appropriate District Office

DISTRICT III 1000 RIO BRAZOS RD., AZTEC, NM 87410 Phone: (505) 334-6178 Fax: (505) 334-6170 DISTRICT IV 1220 S. ST. FRANCIS DR., SANTA PE, NM 87505 Phone: (505) 476-3460 Fax: (505) 476-3482

□ AMENDED REPORT

Released to Imaging: 5/20/2021 5:03:58 PM

WELL LOCATION AND ACREAGE DEDICATION PLAT

API Number	Pool Code	Pool Nam	=			
30-025-47206	98098	WC-025 G-09 S243532M;	43532M; WOLFBONE			
Property Code	Prop	erty Name	Well Number			
316267	DEERSTALKE	R FEDERAL COM	705H			
OGRID No.	-	Operator Name Elevation				
229137	COG OPE	RATING, LLC	3292.5'			

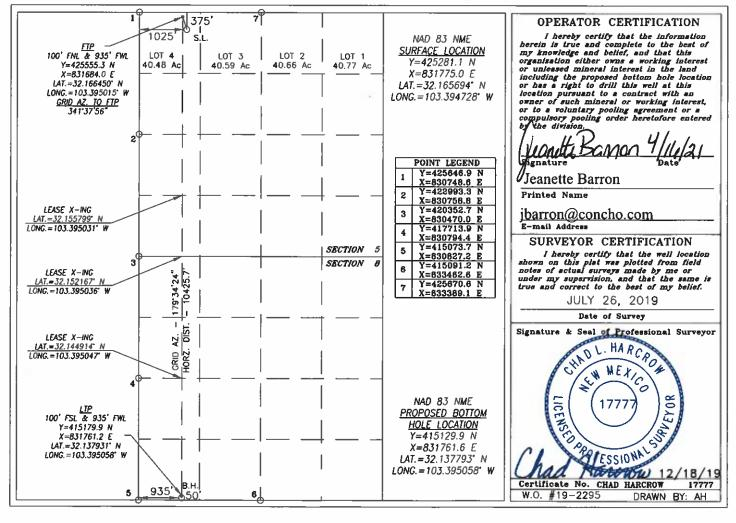
### Surface Location

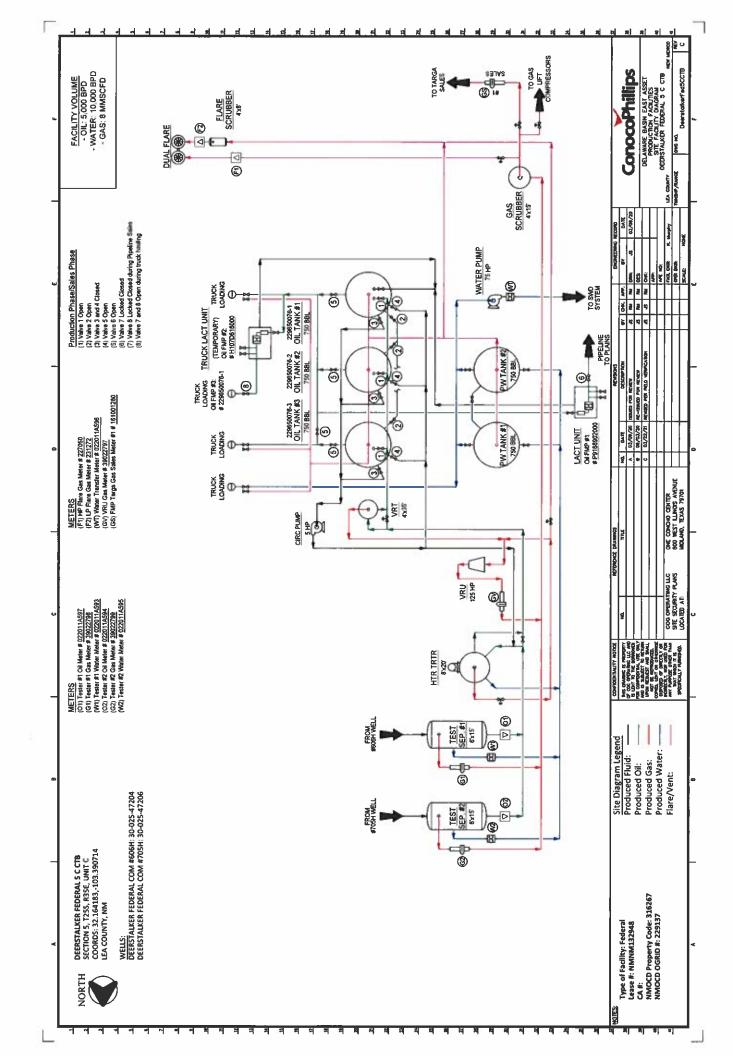
UL or lot No.	Section	Township	Range	Lot ldn	Feet from the	North/South line	Feet from the	East/West line	County
4	5	25-S	35-E		375	NORTH	1025	WEST	LEA

### Bottom Hole Location If Different From Surface

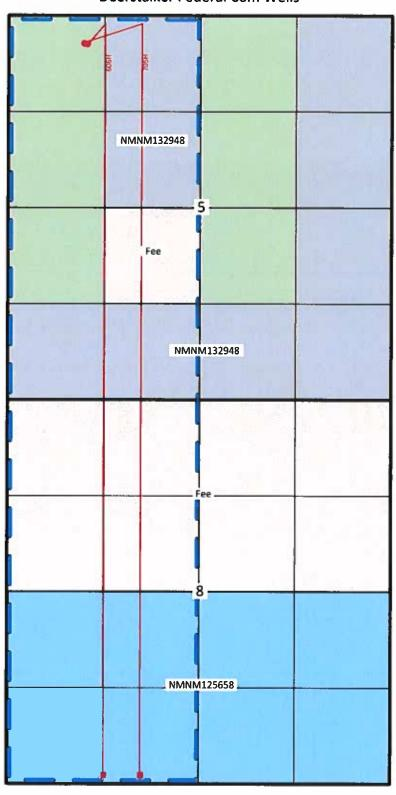
UL or lot No.	Section	Township	Range	Lot Idn	Feet from the	North/South line	Feet from the	East/West line	County
M	8	25-S	35-E		50	SOUTH	935	WEST	LEA
Dedicated Acres	Joint o	r Infill Co	nsolidation (	Code Or	der No.				
641.04									

### NO ALLOWABLE WILL BE ASSIGNED TO THIS COMPLETION UNTIL ALL INTERESTS HAVE BEEN CONSOLIDATED OR A NON-STANDARD UNIT HAS BEEN APPROVED BY THE DIVISION





### **Deerstalker Federal Com Wells**



Sec. 5, 8-T25S-R35E Lea County, NM

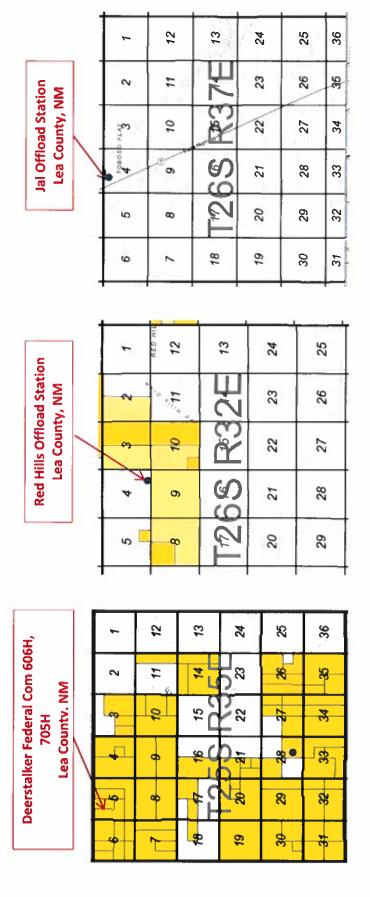
Proposed WFMP A Shale SHL Proposed WFMP A Shale BHL Proposed Wolfbone CA \*\*\*all wells considered Wolfbone\*\*\*



# Deerstalker Federal Com 606H & 705H

Š

# Red Hills and Jal Offload Station Map



			Deerstalker Federal Com 606H, 705H OLM					
Date Sent Initials	Initials	Name	Address	Ğ	State	State ZipCode	Certified Return Receipt No. Delivered	Delivered
04.16.21	Bl.	Chief Capital (O&G) II LLC	8111 WESTCHESTER STE 900	DALLAS	ř	TX 75225	7017 3040 0000 1205 1395	
04.16.21	81	Fortuna III Permian LLC	2 GREENWAY PLAZA STE 240	HOUSTON	<u>``</u>	77046	HOUSTON TX 77046 7017 3040 0000 1205 1401	
04.16.21	97	MRC Permian Company	ONE LINCOLN CENTRE STE 1500 5400 LYNDON B JOHNSON FWY	DALLAS	<u> </u>	TX 75240	7017 3040 0000 1205 1418	
04.16.21	9r	RSP Permian LLC	3141 HOOD STREET SUITE 500	ı	<u> </u>	1	7017 3040 0000 1205 1422	
04.16.21	18	BLM	414 West Taylor	1	Ę		7017 3040 0000 1205 1432	

### Federal Communitization Agreement

Contract No.	

THIS AGREEMENT entered into as of the 1<sup>st</sup> day of September 2020, by and between the parties subscribing, ratifying, or consenting hereto, such parties being hereinafter referred to as "parties hereto."

### WITNESSETH:

WHEREAS, the Act of February 25, 1920 (41 Stat. 437), as amended and supplemented, authorizes communitization or drilling agreements communitizing or pooling a Federal oil and gas lease, or any portion thereof, with other lands, whether or not owned by the United States, when separate tracts under such Federal lease cannot be independently developed and operated in conformity with an established well-spacing program for the field or area and such communitization or pooling is determined to be in the public interest; and

WHEREAS, the parties hereto own working, royalty or other leasehold interests, or operating rights under the oil and gas leases and lands subject to this agreement which cannot be independently developed and operated in conformity with the well-spacing program established for the field or area in which said lands are located; and

WHEREAS, the parties hereto desire to communitize and pool their respective mineral interests in lands subject to this agreement for the purpose of developing and producing communitized substances in accordance with the terms and conditions of this agreement:

NOW, THEREFORE, in consideration of the premises and the mutual advantages to the parties hereto, it is mutually covenanted and agreed by and between the parties hereto as follows:

1. The lands covered by this agreement (hereinafter referred to as "communitized area") are described as follows:

Township 25 South, Range 35 East, N.M.P.M.

Section 5: Lots 3 & 4, S/2NW/4, SW/4 (aka W/2)

Section 8: W/2

Lea County, New Mexico

Containing 641.04 acres, and this agreement shall include only the Wolfbone Pool – WC-025 G-09 S243532M (Pool Code 98098) formation underlying said lands and the crude oil and associated natural gas (or) oil and gas hereafter referred to as "communitized substances," producible from such pool.

- 2. Attached hereto, and made a part of this agreement for all purposes is Exhibit "A", a plat designating the communitized area and, Exhibit "B", designating the operator of the communitized area and showing the acreage, percentage and ownership of oil and gas interests in all lands within the communitized area, and the authorization, if any, for communitizing or pooling any patented or fee lands within the communitized area.
- 3. The Operator of the communitized area shall be COG Operating LLC, 600 W. Illinois Ave., Midland, TX, 79701. All matters of operations shall be governed by the operator under and pursuant to the terms and provisions of this agreement. A successor operator may be designated by the owners of the working interest in the communitized area and four (4) executed copies of a designation of successor operator shall be filed with the Authorized Officer.
- 4. Operator shall furnish the Secretary of the Interior, or his authorized representative, with a log and history of any well drilled on the communitized area, monthly reports of operations, statements of oil and gas sales and royalties and such other reports as are deemed necessary to compute monthly the royalty due the United States, as specified in the applicable oil and gas operating regulations.
- 5. The communitized area shall be developed and operated as an entirety, with the understanding and agreement between the parties hereto that all communitized substances produced there from shall be allocated among the leaseholds comprising said area in the proportion that the acreage interest of each leasehold bears to the entire acreage interest committed to this agreement.
  - All proceeds, 8/8ths, attributed to unleased Federal or Indian lands included within the CA area are to be paid into the appropriate Unleased Lands Account or Indian Trust Account by the designated operator until the land is leased or ownership is established.
- 6. The royalties payable on communitized substances allocated to the individual leases comprising the communitized area and the rentals provided for in said leases shall be determined and paid on the basis prescribed in each of the individual leases. Payments of rentals under the terms of leases subject to this agreement shall not be affected by this agreement except as provided for under the terms and provisions of said leases or as may herein be otherwise provided. Except as herein modified and changed, the oil and gas leases subject to this agreement shall remain in full force and effect as originally made and issued. It is agreed that for any Federal lease bearing a sliding- or step-scale rate of royalty, such rate shall be determined separately as to production from each communitization agreement to which such lease may be committed, and separately as to any noncommunitized lease production, provided, however, as to leases where the rate of royalty for gas is based on total lease production per day, such rate shall be determined by the sum of all communitized production allocated to such a lease plus any noncommunitized lease production.
- 7. There shall be no obligation on the lessees to offset any well or wells completed in the same pool as covered by this agreement on separate component tracts into which the communitized area is now or may hereafter be divided, nor shall any lessee be required to measure separately communitized substances by reason of the diverse ownership thereof, but the lessees hereto shall

- 8. The commencement, completion, continued operation, or production of a well or wells for communitized substances on the communitized area shall be construed and considered as the commencement, completion, continued operation, or production on each and all of the lands within and comprising said communitized area, and operations or production pursuant to this agreement shall be deemed to be operations or production as to each lease committed hereto.
- 9. Production of communitized substances and disposal thereof shall be in conformity with allocation, allotments, and quotas made or fixed by any duly authorized person or regulatory body under applicable Federal or State statutes. This agreement shall be subject to all applicable Federal and State laws or executive orders, rules and regulations, and no party hereto shall suffer a forfeiture or be liable in damages for failure to comply with any of the provisions of this agreement if such compliance is prevented by, or if such failure results from, compliance with any such laws, orders, rules or regulations.
- 10. The date of this agreement is <u>September 1, 2020</u>, and it shall become effective as of this date or from the onset of production of communitized substances, whichever is earlier upon execution by the necessary parties, notwithstanding the date of execution, and upon approval by the Secretary of the Interior or by his duly authorized representative, and shall remain in force and effect for a period of 2 years and for as long as communitized substances are, or can be, produced from the communitized area in paying quantities: Provided, that prior to production in paying quantities from the communitized area and upon fulfillment of all requirements of the Secretary of the Interior, or his duly authorized representative, with respect to any dry hole or abandoned well, this agreement may be terminated at any time by mutual agreement of the parties hereto. This agreement shall not terminate upon cessation of production if, within 60 days thereafter, reworking or drilling operations on the communitized area are commenced and are thereafter conducted with reasonable diligence during the period of nonproduction. The 2-year term of this agreement will not in itself serve to extend the term of any Federal lease which would otherwise expire during said period.
- 11. The covenants herein shall be construed to be covenants running with the land with respect to the communitized interests of the parties hereto and their successors in interests until this agreement terminates and any grant, transfer, or conveyance of any such land or interest subject hereto, whether voluntary or not, shall be and hereby is conditioned upon the assumption of all obligations hereunder by the grantee, transferee, or other successor in interest, and as to Federal land shall be subject to approval by the Secretary of the Interior, or his duly authorized representative.
- 12. It is agreed between the parties hereto that the Secretary of the Interior, or his duly authorized representative, shall have the right of supervision over all Fee and State mineral operations within the communitized area to the extent necessary to monitor production and measurement, and assure that no avoidable loss of hydrocarbons occur in which the United States has an interest pursuant to applicable oil and gas regulations of the Department of the Interior relating to such production and measurement.

- 13. This agreement shall be binding upon the parties hereto and shall extend to and be binding upon their respective heirs, executors, administrators, successors, and assigns.
- 14. This agreement may be executed in any number of counterparts, no one of which needs to be executed by all parties, or may be ratified or consented to by separate instrument, in writing. specifically referring hereto, and shall be binding upon all parties who have executed such a counterpart, ratification or consent hereto with the same force and effect as if all parties had signed the same document.
- 15. Nondiscrimination. In connection with the performance of work under this agreement, the operator agrees to comply with all the provisions of Section 202(1) to (7) inclusive, of Executive Order 11246 (30F.R. 12319), as amended, which are hereby incorporated by reference in this agreement.

IN WITNESS WHEREOF, the parties hereto have executed this agreement as of the day and year first above written and have set opposite their respective names the date of execution.

Signature:

COG OPERATING LL

Name: Sean Johnson Title: Attorney-In-Fact

Released to Imaging: 5/20/2021 5:03:58 PM

### ACKNOWLEDGEMENT

STATE OF TEXAS

COUNTY OF MIDLAND

This instrument was acknowledged before me on April

, 2021, by Sean Johnson,

Attorney-In-Fact for COG Operating LLC, a Delaware Limited Liability Company, on behalf of same.

Laura R Reyna Notary Public. State of Texas Notary ID 199645-1 ly Commission Exp. 02-14-2023

Notary Public in and for the State of Texas

My Commission Expires:

### WORKING INTEREST OWNERS AND/OR LESSEES OF RECORD CONTINUED

Date:	Signature: Name: Sean Johnson Title: Attorney-In-Fact
Date: 11/5/2020	MRC PERMIAN COMPANY  Signature: Name:  Vaig N. Adoms  Title:
Date:	MARATHON OIL PERMIAN LLC  Signature: Name: Title:
Date:	CHIEF CAPITAL (O&G) II LLC  Signature: Name: Title:
Date:	Signature: Name: Title:  ##cray-in-Face  ##8

Released to Imaging: 5/20/2021 5:03:58 PM

### **ACKNOWLEDGEMENTS**

STATE OF TEXAS COUNTY OF MIDLAND	§ § §	
	cknowledged before me on April 3, 2026, by Sean Johnstereage LP, a Texas limited partnership, on behalf of same.  Notary Public in and for the State of Texas  My Commission Expires  214.2023	
by CYAIG N Adams . E a Texas Coxporation STEPHANIE MICHE Notary P	for MRC Permian Company,  , in chalf of same.  LLE KINSMAN  Public  TEXAS  My Commission Expires	2020, - -\
COUNTY OF COUNTY	for Marathon Oil Permian LLC,	2020,
	Notary Public in and for the State of Texas  My Commission Expires	<u>ar</u> y

### WORKING INTEREST OWNERS AND/OR LESSEES OF RECORD CONTINUED

			COG ACKEAGE LP
Date:		Name:	Sean Johnson Attorney-In-Fact
			MRC PERMIAN COMPANY
Date:		Signature:	
		Name:	
Date:	12/7/2020	Signature: *	MARATHON OIL PERMIAN LLC  The Gold  Ryan Gyllenband  Attorney - Ir - Fact
Date:		Name:	CHIEF CAPITAL (O&G) II LLC
Date:		Signature:	RSP PERMIAN, L.L.C.
		Name: Title:	
		11(16:	

### **ACKNOWLEDGEMENTS**

STATE OF TEXAS §	
COUNTY OF MIDLAND §	
This instrument was acknowledged before me of Attorney-In-Fact for COG Acreage LP, a Texas limited	on, 2020, by Sean Johnson, ed partnership, on behalf of same.
	Notary Public in and for the State of Texas  My Commission Expires
STATE § COUNTY OF §	
This instrument was acknowledged before Mage and the state of the stat	IRC Permian Company,
STATE Texas § COUNTY OF Harris § This instrument was acknowledged bef	fore me on December 7, 2020,
by Ryan Gy Henband, Attorney-Ir-Factor M  a Pelaware Limited Lia bility Company  Bulling Company  Signature	Notary Public in and for the State of Texas  My Commission Expires  7-26-2020

### WORKING INTEREST OWNERS AND/OR LESSEES OF RECORD CONTINUED

			COG ACREAGE LP
Date:		Signature:	
		Name:	Sean Johnson
		Title:	Attorney-In-Fact
			MRC PERMIAN COMPANY
Date:	S	ignature:	
		Name:	
		Title:	
			MARATHON OIL PERMIAN LLC
Date:	S	ignature:	
	<del> </del>	Name:	
		Title:	
Date:	10/13/2020 S	ignature:	CHIEF CAPITAL (0&G) II LLC
		Name: Title:	Whit MIXIN You President
			RSP PERMIAN, L.L.C.
Date:	S	ignature:	
		Name:	

STATE S
COUNTY OF Physics 8
This instrument was acknowledged before me on October 13th, 2020,
by Walt Nan, Vice trainent for Chief Capital (O&G) II LLC,
a Tixas limited liability company, on behalf of same.
LACY ROBERSON Notary Public, State of Texas Comm. Expires 02-12-2023 Notary ID 131890792  My Commission Expires  April 10 10 10 10 10 10 10 10 10 10 10 10 10
STATE TENES §  COUNTY OF M. D. O. O. S.
This instrument was acknowledged before me on April 13, 2021
by Say Stasson, All DRHey in the for RSP Permian L.L.C.,
a Delivere limited lightly company, on behalf of same.
Layra R Payno
Notary Public in and for the State of Texas
Notary Public, State of Texas Notary ID 199845-1 Ny Commission Expires  2.14.2023  My Commission Expires

Communitized depths are hereby limited to the Wolfbone Pool - WC-025 G-09 S243532M (Pool Code 98098) only

Tract 1: Fee Leases		
Tract 2: NMNM 132948		
		Section 5
Tract 3: Fee Leases		Section 5 Section 8
Tract 4: NMNM 125658		
@C00000887844		

Released to Imaging: 5/20/2021 5:03:58 PM

### **EXHIBIT "B"**

To Communitization Agreement dated December 1, 2019 embracing the following described lands in Lots 3-4, S/2NW/4, SW/4 of Section 5 and the W/2 of Section 8, Township 25 South, Range 35 East, N.M.P.M., Lea County, New Mexico

Communitized depths are hereby limited to the Wolfbone Pool - WC-025 G-09 S243532M (Pool Code 98098)

Operator of Communitized Area: COG Operating LLC

### **DESCRIPTION OF LEASES COMMITTED**

### TRACTS 1 and 3

Date:

Term:

Recorded: Lessor:

Original Lessee: Current Lessee:

Lands:

July 1, 2010

Three (3) Years Book 1688, Page 961

Michael Hall Medlin, SSP OGX Acreage Fund LP

COG Acreage LP

Township 25 South, Range 35 East, N.M.P.M.

Insofar and only insofar as said lease covers: Section 5: Lot 4, SW/4 NW/4, N/2 SW/4

Section 8: NW/4

Lea County, New Mexico

Number of Acres: Royalty Rate:

ORRI Owners:

320.46 25%

WI Owner Names and Interests:

COG Acreage LP

None

Date:

Term:

Recorded:

Lessor: Original Lessee: Current Lessee:

Lands:

July 1, 2010

Three (3) Years

Book 1688, Page 857 Barry B Thompson, SSP

OGX Acreage Fund LP

COG Acreage LP

Township 25 South, Range 35 East, N.M.P.M.

Insofar and only insofar as said lease covers: Section 5: Lot 4, SW/4 NW/4, N/2 SW/4

Section 8: NW/4

320.46

Lea County, New Mexico

Number of Acres:

Royalty Rate:

25% COG Acreage LP

WI Owner Names and Interests:

ORRI Owners:

None

100%

100%

Released to Imaging: 5/20/2021 5:03:58 PM

3. Date: July 1, 2010
Term: Three (3) Years
Recorded: Book 1688, Page 905
Lessor: Karen Freck Rogerud, SSP
Original Lessee: OGX Acreage Fund LP

Current Lessee: COG Acreage LP

Lands: Township 25 South, Range 35 East, N.M.P.M.

None

Insofar and only insofar as said lease covers: Section 5: Lot 4, SW/4 NW/4, N/2 SW/4

Section 8: NW/4

Lea County, New Mexico

Number of Acres: 320.46 Royalty Rate: 25%

WI Owner Names and Interests: COG Acreage LP

100%

ORRI Owners:

4. Date: July 1, 2010
Term: Three (3) Years

Recorded: Book 1688, Page 849

Lessor: Katherine Woltz Aven, SSP
Original Lessee: OGX Acreage Fund LP
Current Lessee: COG Acreage LP

Lands: Township 25 South, Range 35 East, N.M.P.M.

Insofar and only insofar as said lease covers: Section 5: Lot 4, SW/4 NW/4, N/2 SW/4

Section 8: NW/4

Lea County, New Mexico

Number of Acres: 320.46 Royalty Rate: 25%

WI Owner Names and Interests: COG Acreage LP 100%

ORRI Owners:

None

5. Date: July 1, 2010
Term: Three (3) Years

Recorded: Book 1688, Page 873
Lessor: Michael Freck, SSP
Original Lessee: OGX Acreage Fund LP

Current Lessee: COG Acreage LP

Lands: Township 25 South, Range 35 East, N.M.P.M.

Insofar and only insofar as said lease covers: Section 5: Lot 4, SW/4 NW/4, N/2 SW/4

Section 8: NW/4

Lea County, New Mexico

Number of Acres: 320.46 Royalty Rate: 25%

WI Owner Names and Interests: COG Acreage LP 100%

ORRI Owners: None

-
$\sim$
<b>a</b> :
1
00
_
3
00
0
10
43
-
Oi
1
0
C
0
CV
2.4
10
43
10
10
0,0
0,0
ng:
ing:
ging:
ging:
aging:
aging:
naging:
maging:
naging:
Imaging:
o Imaging:
o Imaging:
to Imaging:
to Imaging:
d to Imaging:
d to Imaging:
ed to Imaging:
sed to Imaging:
ased to Imaging:
ased to Imaging:
eased to Imaging:
leased to Imaging:
leased to Imaging:
eleased to Imaging:
leased to Imaging:

6.	Date:	July 1, 2010
	Term:	Three (3) Years
	Recorded:	Book 1688, Page 881
	Lessor:	Robert Freck, SSP
	Original Lessee:	OGX Acreage Fund LP

Current Lessee: COG Acreage LP

Lands: Township 25 South, Range 35 East, N.M.P.M. Insofar and only insofar as said lease covers: Section 5: Lot 4, SW/4 NW/4, N/2 SW/4

> Section 8: NW/4 Lea County, New Mexico

Number of Acres: 320.46 Royalty Rate: 25%

WI Owner Names and Interests:

COG Acreage LP

ORRI Owners: None

7. Date: July 1, 2010 Term: Three (3) Years Recorded: Book 1688, Page 889 Lessor: William K Hollis, SSP

Original Lessee: OGX Acreage Fund LP Current Lessee:

COG Acreage LP

Lands: Township 25 South, Range 35 East, N.M.P.M. Insofar and only insofar as said lease covers:

Section 5: Lot 4, SW/4 NW/4, N/2 SW/4

100%

100%

Section 8: NW/4 Lea County, New Mexico

Number of Acres: 320.46 Royalty Rate: 25%

WI Owner Names and Interests: COG Acreage LP

**ORRI** Owners:

None

8. Date: July 1, 2010 Term: Three (3) Years Recorded: Book 1688, Page 897 Lessor: G Dan Thompson, SSP

Original Lessee: OGX Acreage Fund LP Current Lessee: COG Acreage LP

Lands: Township 25 South, Range 35 East, N.M.P.M.

Insofar and only insofar as said lease covers: Section 5: Lot 4, SW/4 NW/4, N/2 SW/4

Section 8: NW/4 Lea County, New Mexico

Number of Acres: 320.46 Royalty Rate: 25%

WI Owner Names and Interests: COG Acreage LP 100%

**ORRI Owners:** None

9. Date: Term: July 1, 2010 Three (3) Years

Recorded: Lessor:

Book 1688, Page 913 Jerry Billington, SSP

Original Lessee:

OGX Acreage Fund LP

Current Lessee:

COG Acreage LP

Lands:

Township 25 South, Range 35 East, N.M.P.M. Insofar and only insofar as said lease covers: Section 5: Lot 4, SW/4 NW/4, N/2 SW/4

Section 8: NW/4

Lea County, New Mexico

Number of Acres: Royalty Rate:

320.46 25%

WI Owner Names and Interests:

COG Acreage LP

100%

**ORRI Owners:** 

None

10. Date:

July 1, 2010

Term: Recorded:

Three (3) Years Book 1688, Page 929

Lessor:

Ora Mae Davis, SSP

Original Lessee:

OGX Acreage Fund LP COG Acreage LP

Current Lessee: Lands:

Township 25 South, Range 35 East, N.M.P.M.

Insofar and only insofar as said lease covers: Section 5: Lot 4, SW/4 NW/4, N/2 SW/4

Section 8: NW/4

Lea County, New Mexico

Number of Acres: Royalty Rate:

320.46 25%

WI Owner Names and Interests:

COG Acreage LP

100%

**ORRI Owners:** 

None

11. Date: July 1, 2010

Term: Recorded: Lessor:

Three (3) Years Book 1688, Page 937 **Norma Baird Loving** 

Original Lessee: Current Lessee:

**OGX Acreage Fund LP** COG Acreage LP

Lands:

Township 25 South, Range 35 East, N.M.P.M.

Insofar and only insofar as said lease covers: Section 5: Lot 4, SW/4 NW/4, N/2 SW/4

Section 8: NW/4

Lea County, New Mexico

Number of Acres: Royalty Rate:

320.46 25%

WI Owner Names and Interests:

100%

ORRI Owners:

COG Acreage LP

None

Released to Imaging: 5/20/2021 5:03:58 PM

12. Date: July 1, 2010

Term:

Five (5) Years Book 1688, Page 945

Recorded: Lessor:

Kenneth Medlin, SSP

Original Lessee:

**OGX Acreage Fund LP** 

Current Lessee:

COG Acreage LP

Lands:

Township 25 South, Range 35 East, N.M.P.M. Insofar and only insofar as said lease covers: Section 5: Lot 4, SW/4 NW/4, N/2 SW/4

Section 8: NW/4

Lea County, New Mexico

Number of Acres:

320.46 25%

Royalty Rate: WI Owner Names and Interests:

COG Acreage LP

100%

ORRI Owners:

None

13. Date:

July 1, 2010

Term:

Three (3) Years

Recorded:

Book 1688, Page 953 Shawn Freck, SSP

Lessor:

OGX Acreage Fund LP

Original Lessee: Current Lessee:

COG Acreage LP

Lands:

Township 25 South, Range 35 East, N.M.P.M. Insofar and only insofar as said lease covers:

Section 5: Lot 4, SW/4 NW/4, N/2 SW/4

Section 8: NW/4

Lea County, New Mexico

Number of Acres:

320.46 25%

Royalty Rate: WI Owner Names and Interests:

COG Acreage LP

100%

**ORRI Owners:** 

None

14. Date:

May 4, 2015

Term:

Three (3) Years

Recorded:

Book 1964, Page 166

Lessor:

Jeanene Hollis Hall COG Operating LLC

Original Lessee: Current Lessee:

COG Operating LLC

Lands:

Township 25 South, Range 35 East, N.M.P.M. Insofar and only insofar as said lease covers:

Section 5: Lot 4, SW/4 NW/4, N/2 SW/4

Section 8: NW/4

Lea County, New Mexico

Number of Acres:

320.46

Royalty Rate:

25%

WI Owner Names and Interests:

COG Operating LLC

100%

ORRI Owners:

None

Released to Imaging: 5/20/2021 5:03:58 PM

Released to Imaging: 5/20/2021 5:03:58 PM

15. Date: June 21, 2013
Term: Three (3) Years
Recorded: Book 1862, Pag

Recorded: Book 1862, Page 493
Lessor: The Baird Mineral Trust
Original Lessee: Energen Resources Corporation

Current Lessee: COG Operating LLC

Lands: Township 25 South, Range 35 East, N.M.P.M.
Insofar and only insofar as said lease covers:

Section 5: Lot 4, SW/4 NW/4, N/2 SW/4

Section 8: NW/4

Lea County, New Mexico

Number of Acres: 320.46 Royalty Rate: 25%

WI Owner Names and Interests: COG Operating LLC 100%

ORRI Owners: Not

16. Date: October 1, 2013
Term: Three (3) Years
Recorded: Book 1862, Page 498

Lessor: The Lee and Judy Davis Revocable Trust

Original Lessee: Energen Resources Corporation

Current Lessee: COG Operating LLC

Lands: Township 25 South, Range 35 East, N.M.P.M.

Insofar and only insofar as said lease covers: Section 5: Lot 4, SW/4 NW/4, N/2 SW/4

Section 8: NW/4

Lea County, New Mexico

Number of Acres: 320.46 Royalty Rate: 25%

WI Owner Names and Interests: COG Operating LLC 100%

ORRI Owners: None

 17. Date:
 June 1, 2015

 Term:
 Three (3) Years

 Recorded:
 Book 1991, Page 372

 Lessor:
 Gary G Davis

Original Lessee: COG Operating LLC
Current Lessee: COG Operating LLC

Lands: Township 25 South, Range 35 East, N.M.P.M.

Insofar and only insofar as said lease covers: Section 5: Lot 4, SW/4 NW/4, N/2 SW/4

Lea County, New Mexico

Number of Acres: 160.46 Royalty Rate: 25%

WI Owner Names and Interests: COG Operating LLC 100%

ORRI Owners: None

Released to Imaging: 5/20/2021 5:03:58 PM

18. Date:
Term:
Recorded:
Lessor:
Original Lessee:
August 19, 2015
Three (3) Years
Book 1998, Page 755
Michael Hosford, SSP
BC Operating Inc

Current Lessee: Marathon Oil Permian LLC

Lands: Township 25 South, Range 35 East, N.M.P.M.
Insofar and only insofar as said lease covers:
Section 5: Lot 4, SW/4 NW/4, N/2 SW/4

Section 8: NW/4

Lea County, New Mexico

Number of Acres: 320.46 Royalty Rate: 25%

WI Owner Names and Interests: Marathon Oil Permian LLC 100%

ORRI Owners: None

19. Date: August 19, 2015
Term: Three (3) Years
Recorded: Book 1998, Page 745

Lessor: Mitchell A Cappadonna, SSP

Original Lessee: BC Operating Inc

Current Lessee: Marathon Oil Permian LLC

Lands: Township 25 South, Range 35 East, N.M.P.M.
Insofar and only insofar as said lease covers:

Section 5: Lot 4, SW/4 NW/4, N/2 SW/4
Section 8: NW/4
Lea County, New Mexico

Number of Acres: 320.46 Royalty Rate: 25%

WI Owner Names and Interests: Marathon Oil Permian LLC 100%

ORRI Owners: None

 20. Date:
 August 19, 2015

 Term:
 Three (3) Years

 Recorded:
 Book 1998, Page 749

 Lessor:
 Ruth Hosford Vaughn, SSP

Original Lessee: BC Operating Inc

Current Lessee: Marathon Oil Permian LLC

Lands: Township 25 South, Range 35 East, N.M.P.M.

Insofar and only insofar as said lease covers: Section 5: Lot 4, SW/4 NW/4, N/2 SW/4

Section 8: NW/4
Lea County, New Mexico

Number of Acres: 320.46 Royalty Rate: 25%

WI Owner Names and Interests: Marathon Oil Permian LLC 100%

ORRI Owners: None

21. Date:

August 19, 2015 Term: Three (3) Years Recorded: Book 1998, Page 747 Lessor: Peggy Neal Marquez, SSP

Original Lessee:

**BC** Operating Inc Current Lessee: Marathon Oil Permian LLC

Lands: Township 25 South, Range 35 East, N.M.P.M.

Insofar and only insofar as said lease covers: Section 5: Lot 4, SW/4 NW/4, N/2 SW/4

100%

Section 8: NW/4

Lea County, New Mexico

Number of Acres: 320.46 Royalty Rate: 25%

WI Owner Names and Interests:

ORRI Owners: None

Marathon Oil Permian LLC

22. Date:

August 19, 2015 Term: Three (3) Years Recorded:

Book 1998, Page 753 Lessor: Diann Hosford, SSP Original Lessee: **BC** Operating Inc

Current Lessee: Marathon Oil Permian LLC

Lands: Township 25 South, Range 35 East, N.M.P.M.

Insofar and only insofar as said lease covers: Section 5: Lot 4, SW/4 NW/4, N/2 SW/4

Section 8: NW/4 Lea County, New Mexico 320.46

Number of Acres: Royalty Rate: 25%

WI Owner Names and Interests: Marathon Oil Permian LLC 100%

**ORRI Owners:** None

23. Date:

August 19, 2015 Term: Three (3) Years Recorded: Book 1998, Page 751 Lessor: **Bruce Hosford, SSP** Original Lessee: **BC** Operating Inc

Current Lessee:

Marathon Oil Permian LLC Lands:

Township 25 South, Range 35 East, N.M.P.M. Insofar and only insofar as said lease covers: Section 5: Lot 4, SW/4 NW/4, N/2 SW/4

Section 8: NW/4

Lea County, New Mexico

Number of Acres: 320.46 Royalty Rate: 25%

WI Owner Names and Interests: Marathon Oil Permian LLC 100%

**ORRI Owners:** 

None

Released to Imaging: 5/20/2021 5:03:58 PM

24. Date: August 19, 2015 Term: Three (3) Years Recorded: Book 2001, Page 845 Lessor: Barry Hosford, SSP

Original Lessee: **BC** Operating Inc

Current Lessee: Marathon Oil Permian LLC Lands:

Township 25 South, Range 35 East, N.M.P.M. Insofar and only insofar as said lease covers: Section 5: Lot 4, SW/4 NW/4, N/2 SW/4

Section 8: NW/4

Lea County, New Mexico

Number of Acres: 320.46 Royalty Rate: 25%

WI Owner Names and Interests: Marathon Oil Permian LLC 100%

ORRI Owners: None

25. Date: August 19, 2015 Term: Three (3) Years Recorded: Book 2014, Page 140 Lessor: Charles Hosford, SSP

Original Lessee: BC Operating Inc

Current Lessee: Marathon Oil Permian LLC

Lands: Township 25 South, Range 35 East, N.M.P.M.

Insofar and only insofar as said lease covers: Section 5: Lot 4, SW/4 NW/4, N/2 SW/4

Section 8: NW/4

Lea County, New Mexico

Number of Acres: 320.46 Royalty Rate: 25%

WI Owner Names and Interests: Marathon Oil Permian LLC 100%

ORRI Owners: None

26. Date: February 2, 2018 Term: Three (3) Years

Recorded: Book 2129, Page 453

Lessor: Paula Katheryn Warren, SSP Original Lessee: Jetstream New Mexico MFTC, LLC

Current Lessee: MRC Permian Company

Lands: Township 25 South, Range 35 East, N.M.P.M.

Insofar and only insofar as said lease covers: Section 5: Lot 4, SW/4 NW/4, N/2 SW/4

Section 8: NW/4

Lea County, New Mexico

Number of Acres: 320.46 Royalty Rate: 25%

WI Owner Names and Interests: MRC Permian Company 100%

ORRI Owners:

February 2, 2018 Five (5) Years

Term: Recorded:

Book 2129, Page 457

Lessor:

Weldon Ralph Baird, SSP

Original Lessee:

Jetstream New Mexico MFTC, LLC **MRC Permian Company** 

Current Lessee: Lands:

Township 25 South, Range 35 East, N.M.P.M. Insofar and only insofar as said lease covers: Section 5: Lot 4, SW/4 NW/4, N/2 SW/4

Section 8: NW/4

Lea County, New Mexico

Number of Acres:

320.46 25%

Royalty Rate: WI Owner Names and Interests:

**MRC Permian Company** 

100%

ORRI Owners:

28. Date:

February 2, 2018

Term: Recorded:

Three (3) Years Book 2129, Page 458

Lessor:

Lisa Loving Thompson, SSP

Original Lessee:

Jetstream New Mexico MFTC, LLC

Current Lessee:

MRC Permian Company

Lands:

Township 25 South, Range 35 East, N.M.P.M. Insofar and only insofar as said lease covers: Section 5: Lot 4, SW/4 NW/4, N/2 SW/4

Section 8: NW/4

Lea County, New Mexico

Number of Acres:

320.46 25%

Royalty Rate: WI Owner Names and Interests:

MRC Permian Company

100%

ORRI Owners:

None

29. Date:

February 2, 2018

Term:

Three (3) Years Book 2129, Page 463

Recorded:

Page Stephanie Baird, SSP

Lessor: Original Lessee:

Jetstream New Mexico MFTC, LLC

Current Lessee:

MRC Permian Company

Lands:

Township 25 South, Range 35 East, N.M.P.M. Insofar and only insofar as said lease covers:

Section 5: Lot 4, SW/4 NW/4, N/2 SW/4

Section 8: NW/4

Lea County, New Mexico

Number of Acres: Royalty Rate:

320.46 25%

WI Owner Names and Interests:

MRC Permian Company

100%

ORRI Owners:

None

30. Date: January 16, 2017 Term: Three (3) Years

Recorded: Book 2103, Page 115 Lessor: The Beulah M Baird Trust

Original Lessee: One Energy Partners Operating, LLC

Current Lessee: COG Operating LLC

Lands: Township 25 South, Range 35 East, N.M.P.M. Insofar and only insofar as said lease covers:

Section 8: NW/4

Lea County, New Mexico

Number of Acres: 160 Royalty Rate: 25%

WI Owner Names and Interests:

**COG Operating LLC** 

ORRI Owners: None

100%

31. Date: August 7, 2018 Term: Three (3) Years Recorded: Book 2139, Page 862 Lessor: Charlotte S. E. Garza

Original Lessee: **Energen Resources Corporation** 

Current Lessee: COG Operating LLC

Lands: Township 25 South, Range 35 East, N.M.P.M.

Insofar and only insofar as said lease covers:

Section 8: NW/4

Lea County, New Mexico

Number of Acres: 160 Royalty Rate: 25%

WI Owner Names and Interests: COG Operating LLC 100%

ORRI Owners: None

32. Date: June 3, 2019 Term: Three (3) Years

Recorded: Book 2151, Page 752

Lessor: Jetstream Royalty Partners, LP Original Lessee: Jetstream New Mexico, LLC Current Lessee: Chief Capital (O&G) II LLC

Lands: Township 25 South, Range 35 East, N.M.P.M.

Insofar and only insofar as said lease covers: Section 5: Lot 4, SW/4 NW/4, N/2 SW/4

Lea County, New Mexico

Number of Acres: 160 Royalty Rate: 25%

Chief Capital (O&G) II LLC WI Owner Names and Interests: 100%

ORRI Owners: None

Released to Imaging: 5/20/2021 5:03:58 PM

June 3, 2019

Term: Recorded: Three (3) Years Book 2151, Page 750

Lessor:

**Norma Baird Loving** Jetstream New Mexico, LLC

Original Lessee: Current Lessee:

Chief Capital (O&G) II LLC

Lands:

Township 25 South, Range 35 East, N.M.P.M. Insofar and only insofar as said lease covers: Section 5: Lot 4, SW/4 NW/4, N/2 SW/4

Lea County, New Mexico

Number of Acres:

160.46 25%

Royalty Rate:

WI Owner Names and Interests:

Chief Capital (O&G) II LLC

100%

ORRI Owners:

None

34. Date:

Term:

March 1, 2020 Three (3) Years

Recorded:

Book 2166, Page 172 Noroma Energy, LLC

Lessor: Original Lessee:

COG Operating LLC COG Operating LLC

Current Lessee: Lands:

Township 25 South, Range 35 East, N.M.P.M. Insofar and only insofar as said lease covers:

Section 5: Lot 4, SW/4 NW/4, N/2 SW/4

Section 8: NW/4

Lea County, New Mexico

Number of Acres: Royalty Rate:

320.46 25%

WI Owner Names and Interests:

COG Operating LLC

100%

100%

**ORRI Owners:** 

None

35. Date:

March 1, 2020

Term:

Three (3) Years

Recorded:

Book 2166, Page 973

Lessor:

**Ozark Royalty Company, LLC** 

Original Lessee:

COG Operating LLC

Current Lessee:

COG Operating LLC

Lands:

Township 25 South, Range 35 East, N.M.P.M. Insofar and only insofar as said lease covers:

Section 5: Lot 4, SW/4 NW/4, N/2 SW/4

Section 8: NW/4

Lea County, New Mexico

Number of Acres:

320.46

Royalty Rate:

25%

WI Owner Names and Interests:

COG Operating LLC

None

**ORRI** Owners:

### Released to Imaging: 5/20/2021 5:03:58 PM

### TRACT 2

36. Date: October 1, 2014

Term:

Ten (10) Years UNRECORDED

Recorded: Lessor:

**United States of America NMNM 132948** 

Original Lessee:

**COG Operating LLC COG Operating LLC** 

Current Lessee: Lands:

Township 25 South, Range 35 East, N.M.P.M. Insofar and only insofar as said lease covers:

Section 5: Lot 3, SE/4 NW/4, S/2 SW/4

Number of Acres:

160.58

Royalty Rate:

12.5%

WI Owner Names and Interests:

COG Operating LLC

100%

ORRI Owners:

None

### TRACT 3 is listed above with Tract 1

### TRACT 4

37. Date: January 1, 2011

Term:

Ten (10) Years

Recorded:

Book 2129, Page 950

Lessor:

United States of America NMNM 125658

Original Lessee:

Yates Petroleum Corp, Abo Petroleum Corp, Myco Industries, Inc.

Current Lessee:

**COG Operating LLC** 

Lands:

Township 25 South, Range 35 East, N.M.P.M. Insofar and only insofar as said lease covers:

Section 8: SW/4

Number of Acres:

160.00

Royalty Rate:

12.5%

WI Owner Names and Interests:

**COG Operating LLC** 

100%

**ORRI Owners:** 

EOG Resources Inc.

### **RECAPITULATION**

Tract No.	No. of Acres Committed	Percentage of Interest In Communitized Area
1	320.46	49.9906%
2	160.58	25.0499%
3	160.00	24.9595%
Total	641.04	100.0000%

SENDER: COMPLETE THIS SECTION	COMPLETE THIS SECTION ON D	DELIVERY
<ul> <li>Complete items 1, 2, and 3.</li> <li>Print your name and address on the reverse so that we can return the card to you.</li> <li>Attach this card to the back of the mallpiece, or on the front if space permits.</li> </ul>	A. Signature  X  B. Received by (Printed Name)	☐ Agent ☐ Address ☐ C. Date of Delive
Article Addressed to:	to deliberary address different from ery address b	item 1? Yes
RSP Permian LLC 3141 Hood Street Suite 500 Dallas. TX 75219		
3141 Hood Street Suite 500	☐ Adult Signature ☐ Adult Signature Restricted Delivery ☐ Certified Mail® ☐ Certified Mail Restricted Delivery	☐ Priority Mail Express® ☐ Registered Mail™ ☐ Registered Mail Restric Delivery ☐ Signature Confirmation ☐ Signature Confirmation

			Deerstalker Federal Com 606H, 705H OLM					100 March 1889
Date Sent Initials	Initials	Мате	Address	Clfy	State	City State ZipCode	Certified Return Receipt No.	Delivered
04.16.21	BL	JB Chief Capital (O&G) II LLC	8111 WESTCHESTER STE 900	DALLAS TX 75225	×	ΙI	7017 3040 0000 1205 1401	
04.16.21	JB	JB Fortuna III Permian LLC	2 GREENWAY PLAZA STE 240	HOUSTON TX 77046	×		7017 3040 0000 1205 1418	
04.16.21	BL	MRC Permian Company	ONE LINCOLN CENTRE STE 1500 5400 LYNDON B JOHNSON PWY	DALLAS	χ	κ 75240	7017 3040 0000 1205 1425	
04.16.21	JB	RSP Permian LLC	3141 HOOD STREET SUITE 500	DALLAS	¥	75219	7017 3040 0000 1205 1432	
04.16.21	3lB	ВІМ	414 West Taylor	Hobbs	MM	NM 88240	7017 3040 0000 1205 1395	

SENDER: COMPLETE THIS SECTION	A. Signature	
<ul> <li>Complete items 1, 2, and 3.</li> <li>Print your name and address on the reverse</li> </ul>	1. 1. 10	— KAgen
so that we can return the card to you.	X-Jet /	'□ Addn
Attach this card to the back of the mailpiece,	B. Received by Printed Name)	C. Date of De
or on the front if space permits.	UAS Jamiso	
The state of the s	LI D'is delivery address different fr	and the second s
Chief Capital (O&G) II LLC		
8111 Westchester Ste 900		
Dollar TV 75005		
Dallas, TX 75225 🐩 🔞 💂		
AND THE RESIDENCE OF THE PARTY	LYSE SECTION AND ADDRESS OF THE PARTY OF THE	
	☐ Adult Signature ☐ Adult Signature Restricted Delivery	☐ Priority Mail Expres ☐ Registered Mail <sup>TM</sup>
	Certified Mali®	☐ Registered Mall Re Delivery
9590 9402 6479 0346 9477 68	☐ Certified Mail Restricted Delivery ☐ Collect on Delivery	☐ Signature Confirms ☐ Signature Confirms
2. Article Number (Transfer from service label)	Collect on Delivery Restricted Deliver	
7017 3040 0000 1205 140	leil Restricted Delivery (over \$500)	11 1 1
PS Form 3811, July 2020 PSN 7530-02-000-9053		Domestic Return Re
	MARKET WARRY	
SENDER: COMPLETE THIS SECTION	COMPLETE THIS SECTION OF	N DELIVERY
Complete items 1, 2, and 3.	A. Signature	AND THE PARTY OF T
Print your name and address on the reverse	X	☐ Agen
so that we can return the card to you.	B. Received by (Printed Name)	C. Date of De
Attach this card to the back of the mailpiece, or on the front if space permits.		
1 Autolo Addisonned to:	D to dollars address different fro	om item 1? Yes
	delivery address	
Fortuna III Dormian III C		
Fortuna III Permian, LLC		
/ Laroonway Diaza Stuta 240	115.00	
2 Greenway Plaza Suite 240		
Houston, TX 77046	101 -7	
	S. Service type	☐ Priority Mall Expres
	Adult Signature     Adult Signature Restricted Delivery	☐ Registered Mail™
	Adult Signature     Adult Signature Restricted Delivery     Certified Meil®     Certified Mail Restricted Delivery	☐ Registered Mail™ ☐ Registered Mail Re Delivery ☐ Signature Confirms
Houston, TX 77046  9590 9402 6479 0346 9477 51	☐ Adult Signature ☐ Adult Signature Restricted Delivery ☐ Certified Mail®	☐ Registered Mail™ ☐ Registered Mail Re Delivery ☐ Signature Confirms ☐ Signature Confirms
Houston, TX 77046  9590 9402 6479 0346 9477 51  Article Number (Transfer from service lebel)	Adult Signature     Adult Signature Restricted Delivery     Certified Meli®     Certified Mail Restricted Delivery     Collect on Delivery     Collect on Delivery     Insured Meli	☐ Registered Mail™ ☐ Registered Mail Re Delivery ☐ Signature Confirms ☐ Signature Confirms
Houston, TX 77046  9590 9402 6479 0346 9477 51	Adult Signature     Adult Signature Restricted Delivery     Certified Meli®     Certified Mail Restricted Delivery     Collect on Delivery     Collect on Delivery     Insured Meli	☐ Registered Mail™ ☐ Registered Mail Re Delivery ☐ Signature Confirms ☐ Signature Confirms
Houston, TX 77046  9590 9402 6479 0346 9477 51  Article Number (Transfer from service label) 7017 3040 0000 1205 14	Adult Signature     Adult Signature Restricted Delivery     Certified Meli®     Certified Mail Restricted Delivery     Collect on Delivery     Collect on Delivery     Insured Meli	☐ Registered Mail™ ☐ Registered Mail Re Delivery ☐ Signature Confirms ☐ Signature Confirms Restricted Delivery
Houston, TX 77046  9590 9402 6479 0346 9477 51  Article Number (Transfer from service label) 7017 3040 0000 1205 14	Adult Signature     Adult Signature Restricted Delivery     Certified Meli®     Certified Mail Restricted Delivery     Collect on Delivery     Collect on Delivery     Insured Meli	☐ Registered Mail™☐ Registered Mail Re Delivery☐ Signature Confirms☐ Signature Confirms Restricted Delivery☐ Dornestic Return
9590 9402 6479 0346 9477 51  2 Article Number (Transfer from service label) 701.7 3040 0000 1205 14.  PS Form 3811, July 2020 PSN 7530-02-000-9053  SENDER: COMPLETE THIS SECTION  Complete items 1, 2, and 3.	☐ Adult Signature ☐ Adult Signature Restricted Delivery ☐ Certified Mail® ☐ Certified Mail Restricted Delivery ☐ Collect on Delivery ☐ Collect on Delivery Restricted Delivery ☐ Insurant Mail ☐ The Property of Restricted Delivery	☐ Registered Mail™ ☐ Registered Mail Re Delivery ☐ Signature Confirm ☐ Signature Confirm Restricted Delivery  Domestic Return
9590 9402 6479 0346 9477 51  2 Article Number (Transfer from service label) 7017 3040 0000 1205 14  PS Form 3811, July 2020 PSN 7530-02-000-9053  SENDER: COMPLETE THIS SECTION  Complete items 1, 2, and 3.  Print your name and address on the reverse	☐ Adult Signature ☐ Adult Signature Restricted Delivery ☐ Certified Meli® ☐ Cortified Meli® ☐ Collect on Delivery ☐ Collect on Delivery ☐ Collect on Delivery ☐ Insured Meli ☐ Insured Meli ☐ Restricted Delivery ☐ Collect	□ Registered Mail™ □ Registered Mail Re Delivery □ Signature Confirms □ Signature Confirms Restricted Delivery  Domestic Return
9590 9402 6479 0346 9477 51  2 Article Number (Transfer from service label) 701.7 3040 0000 1205 14  PS Form 3811, July 2020 PSN 7530-02-000-9053  SENDER: COMPLETE THIS SECTION  Complete items 1, 2, and 3.  Print your name and address on the reverse so that we can return the card to you.	☐ Adult Signature ☐ Adult Signature Restricted Delivery ☐ Certified Meli® ☐ Certified Meli® ☐ Collect on Delivery ☐ Collect on Delivery ☐ Collect on Delivery Restricted Delivery ☐ Insurred Meli ☐ Restricted Delivery ☐ Restricted Delivery ☐ Restricted Delivery ☐ A. Signature  X. 1707 6	□ Registered Mail™ □ Registered Mail Re Delivery □ Signature Confirms □ Signature Confirms Restricted Delivery  Domestic Return
9590 9402 6479 0346 9477 51  2 Article Number (Transfer from service label) 701.7 3040 0000 1205 14  PS Form 3811, July 2020 PSN 7530-02-000-9053  SENDER: COMPLETE THIS SECTION  Complete items 1, 2, and 3.  Print your name and address on the reverse so that we can return the card to you.	☐ Adult Signature ☐ Adult Signature Restricted Delivery ☐ Certified Mail® ☐ Certified Mail Restricted Delivery ☐ Collect on Delivery ☐ Collect on Delivery ☐ Collect on Delivery Restricted Delivery ☐ Insurant Mail ☐ Restricted Delivery ☐ COMPLETE THIS SECTION ON  A. Signature	☐ Registered Mail™ ☐ Registered Mail Re Delivery ☐ Signature Confirms ☐ Signature Confirms Restricted Delivery  Domestic Return
9590 9402 6479 0346 9477 51  2 Article Number (Transfer from service label) 7017 3040 0000 1205 14  PS Form 3811, July 2020 PSN 7530-02-000-9053  SENDER: COMPLETE THIS SECTION  Complete items 1, 2, and 3.  Print your name and address on the reverse so that we can return the card to you.  Attach this card to the back of the mailplece,	☐ Adult Signature ☐ Adult Signature Restricted Delivery ☐ Certified Meli® ☐ Certified Meli® ☐ Collect on Delivery ☐ Collect on Delivery ☐ Collect on Delivery ☐ Collect on Delivery ☐ Insured Meli ☐ Restricted Delivery ☐	Begistered Mail™ Registered Mail Re Delivery Signature Confirms Signature Confirms Restricted Delivery  Domestic Return    Agentative Co. Date of Delivery
9590 9402 6479 0346 9477 51  2 Article Number (Transfer from service label) 7017 3040 000 1205 14  PS Form 3811, July 2020 PSN 7530-02-000-9053  SENDER: COMPLETE THIS SECTION  Complete items 1, 2, and 3.  Print your name and address on the reverse so that we can return the card to you.  Attach this card to the back of the maliplece, or on the front if space permits.	Complete This Section On  A. Signature  X  B. Received by (Printed Name)	Begistered Mail* Registered Mail* Registered Mail Re Delivery Signature Confirms Restricted Delivery  Domestic Return  Delivery  Agent Addre  C. Date of De  om item 1? Yes
9590 9402 6479 0346 9477 51  2 Article Number (Transfer from service label) 7017 3040 000 1205 14  PS Form 3811, July 2020 PSN 7530-02-000-9053  SENDER: COMPLETE THIS SECTION  Complete items 1, 2, and 3.  Print your name and address on the reverse so that we can return the card to you.  Attach this card to the back of the maliplece, or on the front if space permits.  Article Addressed for	☐ Adult Signature ☐ Adult Signature Restricted Delivery ☐ Certified Meli® ☐ Certified Meli® ☐ Collect on Delivery ☐ Collect on Delivery ☐ Collect on Delivery ☐ Collect on Delivery ☐ Insured Meli ☐ Restricted Delivery ☐	Begistered Mail™ Registered Mail Re Delivery Signature Confirms Signature Confirms Restricted Delivery  Domestic Return    Agentative Co. Date of Delivery
9590 9402 6479 0346 9477 51  2 Article Number (Transfer from service label) 7017 3040 000 1205 14  PS Form 3811, July 2020 PSN 7530-02-000-9053  SENDER: COMPLETE THIS SECTION  Complete items 1, 2, and 3.  Print your name and address on the reverse so that we can return the card to you.  Attach this card to the back of the maliplece, or on the front if space permits.	☐ Adult Signature ☐ Adult Signature Restricted Delivery ☐ Certified Meli® ☐ Certified Meli® ☐ Collect on Delivery ☐ Collect on Delivery ☐ Collect on Delivery ☐ Collect on Delivery ☐ Insured Meli ☐ Restricted Delivery ☐	Begistered Mail™ Registered Mail Re Delivery Signature Confirms Signature Confirms Restricted Delivery  Domestic Return    Agentative Co. Date of Delivery
9590 9402 6479 0346 9477 51  2 Article Number (Transfer from service label) 701.7 3040 0000 1205 14  PS Form 3811, July 2020 PSN 7530-02-000-9053  SENDER: COMPLETE THIS SECTION  Complete items 1, 2, and 3.  Print your name and address on the reverse so that we can return the card to you.  Attach this card to the back of the maliplece, or on the front if space permits.  Article Addressed for MRC Permian Company One Lincoln Centre Ste 1500	☐ Adult Signature ☐ Adult Signature Restricted Delivery ☐ Certified Meli® ☐ Certified Meli® ☐ Collect on Delivery ☐ Collect on Delivery ☐ Collect on Delivery ☐ Collect on Delivery ☐ Insured Meli ☐ Restricted Delivery ☐	Begistered Mail™ Registered Mail Re Delivery Signature Confirms Signature Confirms Restricted Delivery  Domestic Return    Agentative Co. Date of Delivery
9590 9402 6479 0346 9477 51  2 Article Number (Transfer from service label) 7017 3040 000 1205 14  PS Form 3811, July 2020 PSN 7530-02-000-9053  SENDER: COMPLETE THIS SECTION  Complete items 1, 2, and 3.  Print your name and address on the reverse so that we can return the card to you.  Attach this card to the back of the maliplece, or on the front if space permits.  Article Addressed for	☐ Adult Signature ☐ Adult Signature Restricted Delivery ☐ Certified Meli® ☐ Certified Meli® ☐ Collect on Delivery ☐ Collect on Delivery ☐ Collect on Delivery ☐ Collect on Delivery ☐ Insured Meli ☐ Restricted Delivery ☐	Begistered Mail* Registered Mail Re Delivery Signature Confirms Signature Confirms Restricted Delivery  Domestic Return  Agent Addre C. Date of Delivery  The strict of Delive
9590 9402 6479 0346 9477 51  2 Article Number (Transfer from service label) 7017 3040 0000 1205 14  PS Form 3811, July 2020 PSN 7530-02-000-9053  SENDER: COMPLETE THIS SECTION  Complete items 1, 2, and 3.  Print your name and address on the reverse so that we can return the card to you.  Attach this card to the back of the maliplece, or on the front if space permits.  Article Addressed for  MRC Permian Company One Lincoln Centre Ste 1500	Complete This Section On  A. Signature  X  Complete This Section On  A. Signature  X  Rescribed by (Printed Name)  ress different for fellivery address  3. Service Type	Begistered Mail™ Registered Mail Re Delivery Signature Confirms Signature Confirms Restricted Delivery  Domestic Return  Delivery  Agen Addre C. Date of De  orn item 1? Yes below: No
9590 9402 6479 0346 9477 51  2 Article Number (Transfer from service label) 701.7 3040 0000 1205 14  PS Form 3811, July 2020 PSN 7530-02-000-9053  SENDER: COMPLETE THIS SECTION  Complete items 1, 2, and 3.  Print your name and address on the reverse so that we can return the card to you.  Attach this card to the back of the maliplece, or on the front if space permits.  Article Addressed for MRC Permian Company One Lincoln Centre Ste 1500	□ Adult Signature □ Adult Signature Restricted Delivery □ Certified Meli® □ Certified Meli® □ Collect on Delivery □ Collect on Delivery Restricted Delivery □ Collect on Delivery Restricted Delivery □ Insured Mali □ Restricted Delivery □ Insured Mali □ Restricted Delivery	Registered Mail* Repistered Mail* Repistered Mail Re Delivery Signature Confirms Restricted Delivery  Domestic Return  DELIVERY  Agent Addre C. Date of De  orn item 1? Yes below: No
9590 9402 6479 0346 9477 51  2 Article Number (Transfer from service label) 7017 3040 000 1205 14  PS Form 3811, July 2020 PSN 7530-02-000-9053  SENDER: COMPLETE THIS SECTION  Complete items 1, 2, and 3.  Print your name and address on the reverse so that we can return the card to you.  Attach this card to the back of the mailplece, or on the front if space permits.  Article Articles and the second for the s	□ Adult Signature □ Adult Signature Restricted Delivery □ Certified Mail® □ Cortified Mail® □ Collect on Delivery □ Collect on Delivery Restricted Delivery □ Collect on Delivery Restricted Delivery □ Insurant Majl □ Adult Signature  X 207 6 □ Received by (Printed Name)  Yess different for Ielivery address □ Adult Signature □ Adult Signature Restricted Delivery □ Certified Mail® □ Certified Mail®	□ Registered Mail™ □ Registered Mail Re Delivery □ Signature Confirm □ Signature Confirm Restricted Delivery  □ Agen □ Addra □ C. Date of De  orn item 1? □ Yes □ below: □ No
9590 9402 6479 0346 9477 51  Particle Number (Transfer from service label) 7017 3040 0000 1205 14  Per Form 3811, July 2020 PSN 7530-02-000-9053  SENDER: COMPLETE THIS SECTION  Complete items 1, 2, and 3.  Print your name and address on the reverse so that we can return the card to you.  Attach this card to the back of the mailplece, or on the front if space permits.  Article Addressed for One Lincoln Centre Ste 1500 Dallas, TX 75240-1017	□ Adult Signature □ Adult Signature Restricted Delivery □ Certified Mail® □ Certified Mail® □ Collect on Delivery □ Collect on Delivery □ Collect on Delivery Restricted Delivery □ Insured Mail □ Restricted Delivery □ Collect on Delivery □ Certified Mail® □ Certified Certified Mail®	Registered Mail* Registered Mail Repletered Mail Repletered Mail Repletered Mail Repletered Mail* Signature Confirms Signature Confirms Restricted Delivery  Dornestic Return  Agen Addr C. Date of De  mitem 1? Yes below: No  Priority Mail Expres Registered Mail* Resistered Mail* Resistered Mail* Registered Mail* Signature Confirms Signature Confirms Signature Confirms
Houston, TX 77046  9590 9402 6479 0346 9477 51  2 Article Number (Transfer from service label) 7017 3040 000 1205 14  PS Form 3811, July 2020 PSN 7530-02-000-9053  SENDER: COMPLETE THIS SECTION  Complete items 1, 2, and 3.  Print your name and address on the reverse so that we can return the card to you.  Attach this card to the back of the mailplece, or on the front if space permits.  MRC Permian Company One Lincoln Centre Ste 1500 Dallas, TX 75240-1017	Adult Signature   Adult Signature Restricted Delivery   Certified Mail®   Certified Mail®   Collect on Delivery   Collect on Delivery   Collect on Delivery   Collect on Delivery Restricted Delivery   Insured Mail®   Restricted Delivery	Registered Mail* Registered Mail* Registered Mail Re Delivery Signature Confirms Signature Confirms Restricted Delivery  Dornestic Return  Agent Addre C. Date of De  mitem 1? Yes below: No  Priority Mail Expres Registered Mail* Registered Mail* Registered Mail Re Delivery Signature Confirms Signature Confirms Signature Confirms
Houston, TX 77046  9590 9402 6479 0346 9477 51  2 Article Number (Transfer from service label) 7017 3040 0000 1205 14  PS Form 3811, July 2020 PSN 7530-02-000-9053  SENDER: COMPLETE THIS SECTION  Complete items 1, 2, and 3.  Print your name and address on the reverse so that we can return the card to you.  Attach this card to the back of the mailplece, or on the front if space permits.  Article Addressed to:  MRC Permian Company One Lincoln Centre Ste 1500 Dailas, TX 75240-1017	Adult Signature   Adult Signature Restricted Delivery   Certified Mail®   Certified Mail®   Collect on Delivery   Collect on Delivery   Collect on Delivery   Collect on Delivery Restricted Delivery   Insured Mail   Restricted Delivery	Registered Mail* Registered Mail* Registered Mail Re Delivery Signature Confirms Signature Confirms Restricted Delivery  Dornestic Return  Agent Addre C. Date of De  m item 1? Yes below: No  Priority Mail Expres Registered Mail* Registered Mail* Registered Mail* Signature Confirms Signature Confirms
Houston, TX 77046  9590 9402 6479 0346 9477 51  2 Article Number (Transfer from service label) 7017 3040 000 1205 14  PS Form 3811, July 2020 PSN 7530-02-000-9053  SENDER: COMPLETE THIS SECTION  Complete items 1, 2, and 3.  Print your name and address on the reverse so that we can return the card to you.  Attach this card to the back of the mailplece, or on the front if space permits.  MRC Permian Company One Lincoln Centre Ste 1500 Dallas, TX 75240-1017	Adult Signature   Adult Signature Restricted Delivery   Certified Mail®   Certified Mail®   Collect on Delivery   Collect on Delivery   Collect on Delivery   Collect on Delivery Restricted Delivery   Insured Mail   Restricted Delivery	Registered Mail* Registered Mail* Registered Mail Re Delivery Signature Confirms Signature Confirms Restricted Delivery  Dornestic Return  Agent Addre C. Date of De  m item 1? Yes below: No  Priority Mail Expres Registered Mail* Registered Mail* Registered Mail* Signature Confirms Signature Confirms

-	
1	-
	-
6	200
ı	$\simeq$
-	2
- 2	~
•	?
q	
1	- 3
7	
	1
- 6	-
ì	~
3	<b>N</b>
-	3
	~
- 3	_
ŧ	6
1	Ô
	ر ا
1	bin
	ng
	00
	ng
	aging
	naging
	maging
	Imaging
	Imaging
	maging
	to Imaging
	d to Imaging
	to Imaging
	ised to Imaging
	sed to Imaging.
	ised to Imaging
	ised to Imaging
	<i><b>Released to Imaging</b></i>
	eleasea to Imaging
	<i><b>Released to Imaging</b></i>

SENDER: COMPLETE THIS SECTION	COMPLETE THIS SECTION ON	DELIVERY
<ul> <li>Complete items 1, 2, and 3.</li> <li>Print your name and address on the reverse so that we can return the card to you.</li> <li>Attach this card to the back of the mailpiece, or on the front if space permits.</li> </ul>	A. Signature  X. R. M. Printed Name)  B. Réceived by (Printed Name)	C. Date of Deliv
1. Additional to:	D le delivent address different fro	
BUREAU OF LAND MANAGE 414 WEST TAYLOR HOBBS, NM 88240	ivery address	below: No
9590 9402 6479 0346 9477 75  2. Article Number (Transfer from service label)	Adult Signature     Adult Signature Restricted Delivery     Certified Mail®     Certified Mail Restricted Delivery     Collect on Delivery     Collect on Delivery	☐ Priority Mail Express®☐ Registered Mail™☐ Registered Mail Restri Delivery☐ Signature Confirmatio☐ Signature Confirmatio☐ Restricted Delivery
7017 3040 0000 1205 13	☐ Insured Mail Restricted Delivery	HIMI
PS Form 3811, July 2020 PSN 7530-02-000-9053	The second secon	Domestic Peture Pecal
		Domestic Return Recei
	er production and the second	Domestic Return Recei
SENDER: COMPLETE THIS SECTION	COMPLETE THIS SECTION ON	
SENDER: COMPLETE THIS SECTION  Complete items 1, 2, and 3. Print your name and address on the reverse		DELIVERY   Agent
SENDER: COMPLETE THIS SECTION  Complete items 1, 2, and 3. Print your name and address on the reverse so that we can return the card to you.  Attach this card to the back of the mailpiece,	COMPLETE THIS SECTION ON  A. Signature  X  B. Received by (Printed Name)	DELIVERY  Agent D Address C. Date of Delive
SENDER: COMPLETE THIS SECTION  Complete items 1, 2, and 3. Print your name and address on the reverse so that we can return the card to you.	COMPLETE THIS SECTION ON  A. Signature  X  B. Received by (Printed Name)  The delivery address different from	DELIVERY  Agent Address  C. Date of Delive  ( ) ( ) ( ) ( )  n item 1?
SENDER: COMPLETE THIS SECTION  Complete items 1, 2, and 3. Print your name and address on the reverse so that we can return the card to you. Attach this card to the back of the mailpiece, or on the front if space permits.	COMPLETE THIS SECTION ON  A. Signature  X  B. Received by (Printed Name)	DELIVERY  Agent Address  C. Date of Delive  ( ) ( ) ( ) ( ) n item 1?
SENDER: COMPLETE THIS SECTION  Complete items 1, 2, and 3. Print your name and address on the reverse so that we can return the card to you. Attach this card to the back of the mailpiece, or on the front if space permits.  Article Addressed to:  RSP Permian LLC 3141 Hood Street Suite 500	B. Received by (Printed Name)  Le delineau address different from any address  Adult Signature Adult Signature Adult Signature Certified Mail® Certified Mail® Certified Mail®	DELIVERY  Agent  Address  C. Date of Delive  (C)  It is in them 1? Yes  below: No  Priority Mail Express®  Registered Mail Mestric  Delivery  Signature Confirmation
SENDER: COMPLETE THIS SECTION  Complete items 1, 2, and 3. Print your name and address on the reverse so that we can return the card to you. Attach this card to the back of the mailpiece, or on the front if space permits.  RSP Permian LLC 3141 Hood Street Suite 500 Dallas. TX 75219  P590 9402 6479 0346 9477 37	B. Received by (Printed Name)  Le delineau address different from any address  Adult Signature Adult Signature Certified Mail® Certified Mail® Certified Mail® Certified Mail®	DELIVERY  Agent  Address  C. Date of Delive  (C)  Titem 1? Yes  below: No  Priority Mail Express®  Registered Mail Mestric  Delivery  Signature Confirmation
SENDER: COMPLETE THIS SECTION  Complete items 1, 2, and 3. Print your name and address on the reverse so that we can return the card to you. Attach this card to the back of the mailpiece, or on the front if space permits.  RSP Permian LLC 3141 Hood Street Suite 500 Dallas. TX 75219	B. Received by (Printed Name)  Le deliberate actions different from any address  Adult Signature Actiff Signature Restricted Delivery Certified Mail Restricted Delivery Collect on Delivery Collect on Delivery Restricted Delivery Restricted Delivery Restricted Delivery Restricted Delivery	DELIVERY  Agent  Address  C. Date of Delive  (E) U  nitem 1? Yes below: No  Priority Mail Express® Registered Mail™ Registered Mail™ Signature Confirmation Signature Confirmation

From: Barron, Jeanette
To: McClure, Dean, EMNRD

**Subject:** [EXT] RE: [EXTERNAL]Off-lease measuring application OLM-240

Date:Tuesday, May 11, 2021 12:55:38 PMAttachments:Deerstalker certified mail.pdf

Hello Dean,

So sorry about that here is the correct information for them all.

From: McClure, Dean, EMNRD < Dean. McClure@state.nm.us>

**Sent:** Tuesday, May 11, 2021 11:22 AM

**To:** Barron, Jeanette < Jeanette.Barron@conocophillips.com > **Subject:** RE: [EXTERNAL]Off-lease measuring application OLM-240

Hello Jeanette,

The tracking number on the green card corresponds to the number submitted as notice to the BLM. Do you have the correct tracking number for the notice which was supplied to the BLM?

Dean McClure
Petroleum Engineer, Oil Conservation Division
New Mexico Energy, Minerals and Natural Resources Department
(505) 469-8211

**From:** Barron, Jeanette < <u>Jeanette.Barron@conocophillips.com</u>>

**Sent:** Tuesday, May 11, 2021 6:43 AM

**To:** McClure, Dean, EMNRD < <u>Dean.McClure@state.nm.us</u>>

**Subject:** [EXT] RE: [EXTERNAL]Off-lease measuring application OLM-240

Good morning Dean, Please see attached info.

Hope you have an awesome day!

Thank you,

Jeanette Barron | Regulatory Technician II, Delaware Basin NM Regulatory | ConocoPhillips O: 575-748-6974 | C: 575-703-7411 | 2208 W. Main Street, Artesia, New Mexico

From: McClure, Dean, EMNRD < Dean.McClure@state.nm.us>

**Sent:** Monday, May 10, 2021 5:32 PM

**To:** Barron, Jeanette < <u>Jeanette.Barron@conocophillips.com</u>> **Subject:** [EXTERNAL]Off-lease measuring application OLM-240

**CAUTION**: This email originated from outside of the organization. Do not click links or open attachments unless you recognize the sender and know the content is safe.

Ms. Barron,

I am reviewing off-lease measuring application OLM-240 which involves the Deerstalker Federal 5 C CTB operated by COG Operating, LLC (229137).

Please confirm that the following person has received notice of this application:

**RSP Permian, LLC** 

7017 3040 0000 1205 1422

Unknown

Dean McClure
Petroleum Engineer, Oil Conservation Division
New Mexico Energy, Minerals and Natural Resources Department
(505) 469-8211

From: Engineer, OCD, EMNRD

To: Barron, Jeanette

Cc: McClure, Dean, EMNRD; Simmons, Kurt, EMNRD; Bratcher, Mike, EMNRD; Kautz, Paul, EMNRD; Hawkins, James, EMNRD;

Powell, Brandon, EMNRD; lisa@rwbyram.com; Glover, James; Paradis, Kyle Q; Walls, Christopher

Subject: Approved Administrative Order OLM-240

Date: Thursday, May 20, 2021 4:54:59 PM

Attachments: OLM240 Order.pdf

NMOCD has issued Administrative Order OLM-240 which authorizes COG Operating, LLC (229137) to surface commingle or off-lease measure, as applicable, the following wells:

Well API	Well Name	UL or Q/Q	S-T-R	<b>Pool Code</b>
30-025-47204	Decretalizar Federal Com #000II	W/2	5-25S-35E	98098
30-025-47204	Deerstalker Federal Com #606H	W/2	8-25S-35E	98098
30-025-47206	Description Federal Com #705H	W/2	5-25S-35E	00000
30-025-4/206	Deerstalker Federal Com #705H	$\mathbf{W}/2$	8-25S-35E	98098

The administrative order is attached to this email and can also be found online at OCD Imaging.

Please review the content of the order to ensure you are familiar with the authorities granted and any conditions of approval.

Dean McClure
Petroleum Engineer, Oil Conservation Division
New Mexico Energy, Minerals and Natural Resources Department
(505) 469-8211

### State of New Mexico Energy, Minerals and Natural Resources Department

### **Notice**

Order: OLM-240

**Operator: COG Operating, LLC (229137)** 

**Publication Date:** 

**Initial Notice Date: 4/16/2021** 

	Noticed Persons				
Date	Person	<b>Certified Tracking Number</b>	Status		
4/19/2021	Chief Capital (O&G) II, LLC	7017 3040 0000 1205 1401	Delivered		
4/19/2021	Fortuna III Permian, LLC	7017 3040 0000 1205 1418	Delivered		
4/19/2021	<b>MRC Permian Company</b>	7017 3040 0000 1205 1425	Delivered		
4/19/2021	RSP Permian, LLC	7017 3040 0000 1205 1432	Delivered		
4/17/2021	BLM	7017 3040 0000 1205 1395	<b>Delivered</b>		

### STATE OF NEW MEXICO ENERGY, MINERALS AND NATURAL RESOURCES DEPARTMENT OIL CONSERVATION DIVISION

### APPLICATION FOR OFF-LEASE MEASUREMENT SUBMITTED BY COG OPERATING, LLC

**ORDER NO. OLM-240** 

### **ORDER**

The Director of the New Mexico Oil Conservation Division ("OCD"), having considered the application and the recommendation of the Engineering Bureau, issues the following Order.

### **FINDINGS OF FACT**

- 1. COG Operating, LLC ("Applicant") submitted a complete application to off-lease measure the oil production ("Application") from the wells, pool, and lease identified in Exhibit A.
- 2. Applicant provided notice of the Application to all persons owning a working interest in the oil production to be off-lease measured in accordance with 19.15.23.9(A)(5) NMAC, and those persons either submitted a written waiver or did not file an objection to the Application.
- 3. Applicant provided notice of the Application to the Bureau of Land Management or New Mexico State Land Office, as applicable.

### **CONCLUSIONS OF LAW**

- 4. OCD has jurisdiction to issue this Order pursuant to the Oil and Gas Act, NMSA 1978, §§ 70-2-6, 70-2-11, 70-2-12, and 19.15.23 NMAC.
- 5. Applicant satisfied the notice requirements for the Application in accordance with 19.15.23.9(A)(5) NMAC.
- 6. By granting the Application with the conditions specified below, this Order prevents waste and protects correlative rights, public health, and the environment.

### **ORDER**

- 1. Applicant is authorized to off-lease measure oil production from the wells, pool, and lease identified in Exhibit A.
- 2. The oil production from the wells identified in Exhibit A shall be physically separated from the oil production from other wells and no commingling of production from different leases shall occur in accordance with 19.15.23.9(A)(3) NMAC and 19.15.23.9(A)(4) NMAC, except as otherwise provided in order(s) issued by OCD.
- 3. Applicant shall measure the commingled oil at a central tank battery described in Exhibit A in accordance with 19.15.18.15 NMAC or 19.15.23.8 NMAC.

Order No. OLM-240 Page 1 of 2

- 4. Applicant shall calibrate the meters used to measure or allocate oil production in accordance with 19.15.12.10(C)(2) NMAC.
- 5. OCD retains jurisdiction and reserves the right to modify or revoke this Order if it is deemed necessary to prevent waste or protect correlative rights, public health, or the environment.

**DATE:** \_\_\_\_5/19/2021

STATE OF NEW MEXICO
OIL CONSERVATION DIVISION

ADRIENNE SANDOVAL

**DIRECTOR** AS/dm

Order No. OLM-240 Page 2 of 2

### State of New Mexico Energy, Minerals and Natural Resources Department

### Exhibit A

Order: OLM-240

**Operator: COG Operating, LLC (229137)** 

Central Tank Battery: Deerstalker Federal 5 C Central Tank Battery

Central Tank Battery Location: Unit C, Section 5, Township 25 South, Range 35 East

**Central Tank Battery: Red Hills Offload Station** 

Central Tank Battery Location: Unit O, Section 4, Township 26 South, Range 32 East

Central Tank Battery: Jal Offload Station

Central Tank Battery Location: Unit D, Section 4, Township 26 South, Range 37 East

**Gas Custody Transfer Meter Location:** 

### **Pools**

Pool Name Pool Code

WC-025 G-09 S243532M; WOLFBONE 98098

### Leases as defined in 19.15.12.7(C) NMAC

 Lease
 UL or Q/Q
 S-T-R

 CA Wolfbone BLM
 W/2
 5-25S-35E

 W/2
 8-25S-35E

### Wells

	VV CIIS			
Well API	Well Name	UL or Q/Q	S-T-R	<b>Pool Code</b>
30-025-47204	Deerstalker Federal Com #606H	W/2	5-25S-35E	98098
30-023-47204	Deerstaiker Federal Colli #000H	W/2	8-25S-35E	90090
30-025-47206	Deerstalker Federal Com #705H	W/2	5-25S-35E	98098
30-023-47200	Deerstaiker Federal Com #70311	W/2	8-25S-35E	70070

<u>District I</u> 1625 N. French Dr., Hobbs, NM 88240 Phone:(575) 393-6161 Fax:(575) 393-0720

811 S. First St., Artesia, NM 88210 Phone:(575) 748-1283 Fax:(575) 748-9720 District III

1000 Rio Brazos Rd., Aztec, NM 87410

Phone:(505) 334-6178 Fax:(505) 334-6170

1220 S. St Francis Dr., Santa Fe, NM 87505 Phone:(505) 476-3470 Fax:(505) 476-3462

**State of New Mexico Energy, Minerals and Natural Resources Oil Conservation Division** 1220 S. St Francis Dr. **Santa Fe, NM 87505** 

CONDITIONS

Action 24314

### **CONDITIONS OF APPROVAL**

Operator:			OGRID:	Action Number:	Action Type:
COG OPERATING LLC	600 W Illinois Ave	Midland, TX79701	229137	24314	C-107B

OCD Reviewer	Condition
dmcclure	Please review the content of the order to ensure you are familiar with the authorities granted and any conditions of approval.