DATE IN SUSPENSE

ENGINEER

LOGGED IN

TYPE

NO

ABOVE THIS LINE FOR DIVISION USE ONLY

NEW MEXICO OIL CONSERVATION DIVISION

- Engineering Bureau -



1220 South St. Francis Drive, Santa Fe, NM 87505

ADMINISTRATIVE APPLICATION CHECKLIST THIS CHECKLIST IS MANDATORY FOR ALL ADMINISTRATIVE APPLICATIONS FOR EXCEPTIONS TO DIVISION RULES AND REGULATIONS WHICH REQUIRE PROCESSING AT THE DIVISION LEVEL IN SANTA FE **Application Acronyms:** [NSL-Non-Standard Location] [NSP-Non-Standard Proration Unit] [SD-Simultaneous Dedication] [DHC-Downhole Commingling] [CTB-Lease Commingling] [PLC-Pool/Lease Commingling] [PC-Pool Commingling] [OLS - Off-Lease Storage] [OLM-Off-Lease Measurement] [WFX-Waterflood Expansion] [PMX-Pressure Maintenance Expansion] [SWD-Salt Water Disposal] [IPI-Injection Pressure Increase] [EOR-Qualified Enhanced Oil Recovery Certification] [PPR-Positive Production Response] [1] TYPE OF APPLICATION - Check Those Which Apply for [A] Location - Spacing Unit - Simultaneous Dedication [A]□ NSL □ NSP □ SD Check One Only for [B] or [C] Commingling - Storage - Measurement ☑ DHC ☐ CTB ☐ PLC ☐ PC ☐ OLS ☐ OLM Injection - Disposal - Pressure Increase - Enhanced Oil Recovery [C]□ WFX □ PMX □ SWD □ IPI □ EOR □ PPR [D]Other: Specify NOTIFICATION REQUIRED TO: - Check Those Which Apply, or Does Not Apply [2] Working, Royalty or Overriding Royalty Interest Owners [A]Offset Operators, Leaseholders or Surface Owner [B] Application is One Which Requires Published Legal Notice [C][D]Notification and/or Concurrent Approval by BLM or SLO U.S. Bureau of Land Management - Commissioner of Public Lands, State Land Office For all of the above, Proof of Notification or Publication is Attached, and/or, [E]Waivers are Attached [F] SUBMIT ACCURATE AND COMPLETE INFORMATION REQUIRED TO PROCESS THE TYPE [3] OF APPLICATION INDICATED ABOVE. **CERTIFICATION:** I hereby certify that the information submitted with this application for administrative approval is accurate and complete to the best of my knowledge. I also understand that no action will be taken on this application until the required information and notifications are submitted to the Division. Note: Statement must be completed by an individual with managerial and/or supervisory capacity. **Engineering Tech** 6/25/2021 Marshall Bates Print or Type Name Date Marshall@FAEnergyus.com

e-mail Address

<u>District I</u> 1625 N. French Drive, Hobbs, NM 88240 District II 811 S. First St., Artesia, NM 88210 <u>District III</u> 1000 Rio Brazos Road, Aztec, NM 87410

1220 S. St. Francis Dr., Santa Fe, NM 87505

District IV

State of New Mexico Energy, Minerals and Natural Resources Department

> Oil Conservation Division 1220 South St. Francis Dr. Santa Fe, New Mexico 87505

APPLICATION TYPE X_Single Well Establish Pre-Approved Pools EXISTING WELLBORE _X_ Yes ___No

Form C-107A

Revised August 1, 2011

APPLICATION FOR DOWNHOLE COMMINGLING

WER ZO	ONE
nglie Mo	uttix
37240	
514' – T	BD
rtificial	Lift
(PI / 1.3	14 BTU
New Zoi	ne
ee Attac	hed
(Gas
%	16 %
/esX_	No

perator		Address				Lea	
lyers B	6 A	1-11-24S-36E		6			
ease		etter-Section-Townshi	p-Range	X	County	у	
329326 GRID No Property Cod	326397 le API No	30-025-31382			State	eFee	
DATA ELEMENT	UPPER ZONE	INTERM	1EDIATE ZONE	LO	OWER Z	ONE	
Pool Name	Jalmat			L	anglie M	lattix	
	79240				37240)	
Pool Code Top and Bottom of Pay Section (Perforated or Open-Hole Interval)	2,990 – 3,472'			3	,514' – 7	TBD	
Method of Production (Flowing or Artificial Lift)	Artificial Lift			A	Artificial	Lift	
Bottomhole Pressure (Note: Pressure data will not be required if the bottom perforation in the lower zone is within 150% of the depth of the top perforation in the upper zone)							
Oil Gravity or Gas BTU (Degree API or Gas BTU)	35.0 API / 1.314 BT	U		35.0	API / 1	314 BTU	
Producing, Shut-In or New Zone	Producing				New Zone		
Date and Oil/Gas/Water Rates of Last Production. (Note: For new zones with no production history, applicant shall be required to attach production	See Attached Date:	Date:		Date:	See Atta	ched	
estimates and supporting data.)	Rates:	Rates:		Rates:			
Fixed Allocation Percentage (Note: If allocation is based upon something other	Oil Gas	Oil	Gas	Oil		Gas	
than current or past production, supporting data or explanation will be required.)	0 % 84	%	%	% 10	0 %	16 %	
	ADDI	TIONAL DATA					
Are all working, royalty and overriding f not, have all working, royalty and ov	royalty interests identical in erriding royalty interest owner	all commingled zor ers been notified by	nes? certified mail?		YesX Yes	No No	
Are all produced fluids from all commi	ngled zones compatible with	each other?			Yes <i>X</i>	No	
Will commingling decrease the value of					Yes	No2	
If this well is on, or communitized with or the United States Bureau of Land M	n, state or federal lands, has en anagement been notified in w	ither the Commission riting of this applic	oner of Public Lands ation?		Yes <i>X</i>	K No	
NMOCD Reference Case No. applicab	le to this well:						
Attachments: C-102 for each zone to be comming Production curve for each zone for For zones with no production histor Data to support allocation method Notification list of working, royalt Any additional statements, data or	at least one year. (If not ava ry, estimated production rate or formula. y and overriding royalty inter	ilable, attach explar s and supporting da- rests for uncommon	ta.				

If application is to establish Pre-Approved Pools, the following additional information will be required:

List of other orders approving downhole commingling within the proposed Pre-Approved Pools

List of all operators within the proposed Pre-Approved Pools

Proof that all operators within the proposed Pre-Approved Pools were provided notice of this application.

Bottomhole pressure data.

I hereby certify that the information above is true and complete to the best of my knowledge and belief.

SIGNATURE	mB	ates	TIT	LE E	ngineering	Tech	DATE_	6/24/2021	_
TVPF OR PRINT	NAME	Marshall	Bates		TELE	PHONE NO. (832)	706-0041	

Marshall & FAEnergyus. Com E-MAIL ADDRESS

Released to Imaging: 12/8/2021 11:38:57 AM

fae I Toperating

May 21, 2021

Mr. Dean McClure New Mexico Energy, Minerals and Natural Resources Department 1220 South St. Francis Drive Santa Fe, New Mexico 87505

Re: Myers B #006: API 30-025-31382

Jalmat Pool: 79240 Langlie Mattix Pool: 37240

Dear Mr. McClure:

FAE II Operating LLC, as operator, will be filing applications with the New Mexico Oil Conservation Division for approval of the aforementioned commingling project. After a review of internal records, this letter serves as notice that the operator and interest owners are identical for the pools listed above.

If you have any questions, please feel free to contact the undersigned phone at (832) 220-9188 or by email at steven@faenergyus.com.

Thank you for your attention to this matter.

Sincerely,

FAE II Operating, LLC

Steven Lehrbass Director of Land

fae I loperating

May 23, 2021

VIA ONLINE FILING

Mr. Dean McClure New Mexico Energy, Minerals and Natural Resources Department 1220 South St. Francis Drive Santa Fe, New Mexico 87505

Re: Application of FAE II Operating, LLC for Administrative Approval to Downhole Commingle and Sell Oil and Gas Production from the Jalmat and Langlie Mattix Pools for the Myers B #6 well located in Sec. 11, T-24S, R-36E, Lea County, New Mexico

Dear Mr. McClure:

FAE II Operating LLC, OGRID: 329326, requests administrative approval for downhole commingling of oil and gas production from the Jalmat and Langlie Mattix Pools for its Myers B #6 well located in Unit Letter A, Section 11, T-24S, R-36E, 660 feet FNL and 660 feet FEL, as shown in the attached C-102's for each zone.

Myers B #6 is currently open to the Yates-Seven Rivers interval, which translates to the JALMAT; TAN-YATES-7 RVRS [Pool ID: 79240]. The production curve for this interval is shown in Exhibit A. To develop a forecast for this zone, a decline curve was utilized based on the aforementioned historical production.

The zone that does not have production history in the Myers B #6 is the Seven Rivers-Queen, which translates to the LANGLIE MATTIX; 7 RVRS-Q-GRAYBURG [Pool ID: 37240]. To develop a forecast for this zone, fifteen (15) surrounding wells with production history from the Seven Rivers-Queen were used as an offset to prove up hole potential in the Myers B #6 by taking the historical average of the oil, gas, and water production. The resulting historical average production curve for this interval is shown in Exhibit B. From there, a decline curve was utilized based on the aforementioned historical production.

Overall, the forecast for the proposed downhole commingled production was formed by combining the forecasts for both zones, as shown in the Synthetic Decline Curve column of Exhibit C. This forecast for the Myers B #6 proved that an IP of 2.7 BOPD and 41.8 MCFPD is the expected total, and of that, 2.7 BOPD and 6.8 MCFPD will come from the Seven Rivers-Queen zone. The Yates-Seven Rivers is projected to yield 0.0 BOPD and 35.0 MCFPD with the additional intervals that will be opened up. This information along with the percentage allocation across the zones is shown in Exhibit D.

After a review of internal records, the interest owners are identical for the aforementioned wells. As such, notification to the relevant parties of our intent to commingle production will not be necessary.

This proposed commingling of production is in the interest of conservation and will not result in reduced royalty or improper measurement of production. If there are further questions concerning this application, please feel free to contact the undersigned by email at marshall@faenergyus.com or by telephone at (832) 241-8080.

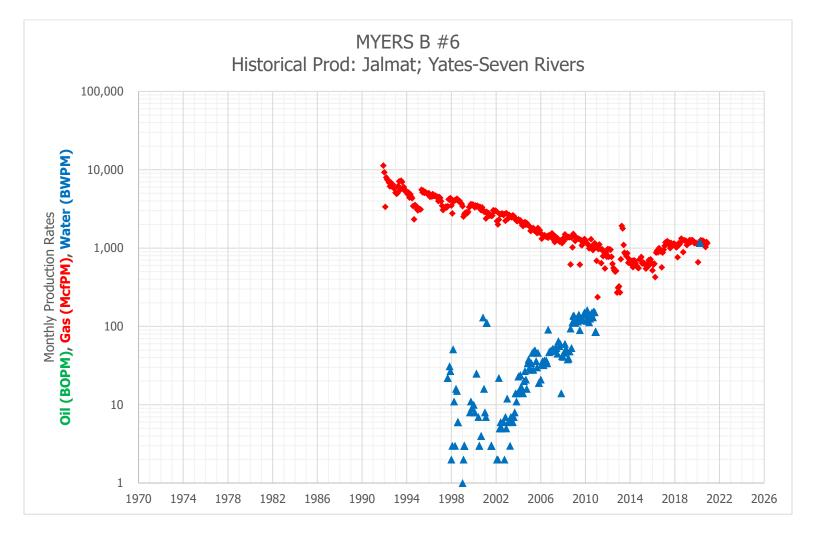
Very truly yours,

FAE II Operating, LLC

MBales

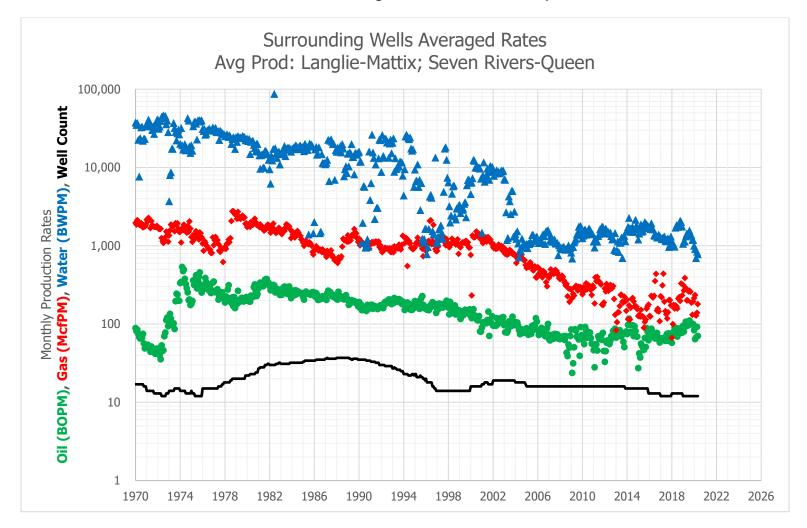
fae∏operating

Exhibit A - Historical and Forecast Production in the Current Zone



fae I operating

Exhibit B – Historical Average Production in the Proposed Zone



fae∏operating


Exhibit C – Historical Production and Decline Curve

		g Wells Aver -Mattix; Sev	raged Rates en Rivers-Qu	een	Historica	MYERS B #6 Historical Prod: Jalmat; Yates-Seven Rive			Synthetic Decline Curve				
Date	Avg Oil (BOPM)	Avg Gas (McfPM)	Avg Water (BWPM)	Well Count	Date	Avg Oil (BOPM)	Avg Gas (McfPM)	Avg Water (BWPM)	Month	Avg Oil (BOPM)	Avg Gas (McfPM)	Avg Water (BWPM)	
7/1/2015	(BOPIVI) 47	(101017101)	1,700	15	7/1/2015	(BOPIVI)	626	(DVVPIVI)	1	80.9	1,269	1,326	
8/1/2015	66	107	2,008	15	8/1/2015		578		2	80.5	1,266	1,321	
9/1/2015	51	113	1,719	15	9/1/2015		700		3	80.2	1,263	1,317	
10/1/2015	89	156	1,891	15	10/1/2015		619		4	79.8	1,260	1,313	
11/1/2015	80	168	1,792	15	11/1/2015		718		5	79.4	1,257	1,308	
12/1/2015	62	177	1,753	13	12/1/2015		656		6	79.0	1,254	1,304	
1/1/2016 2/1/2016	71 69	127 125	1,685	13 13	1/1/2016 2/1/2016		519		7	78.6 78.3	1,250	1,300	
3/1/2016	87	230	1,630 1,930	13	3/1/2016		613 631		9	77.9	1,247 1,244	1,295 1,291	
4/1/2016	80	222	1,671	13	4/1/2016		425		10	77.5	1,241	1,287	
5/1/2016	77	219	1,616	13	5/1/2016		873		11	77.1	1,238	1,283	
6/1/2016	71	229	1,358	13	6/1/2016		929		12	76.8	1,235	1,278	
7/1/2016	65	353	1,342	13	7/1/2016		882		13	76.4	1,232	1,274	
8/1/2016	76	438	1,381	13	8/1/2016		997		14	76.0	1,229	1,270	
9/1/2016	77 68	148	1,285 1,271	13 13	9/1/2016		939 902		15 16	75.7 75.3	1,226	1,266	
10/1/2016 11/1/2016	63	157 144	1,271	13	10/1/2016 11/1/2016		567		17	75.3	1,223 1,220	1,262 1,258	
12/1/2016	58	108	1,394	13	12/1/2016		876		18	74.6	1,220	1,253	
1/1/2017	65	226	1,277	12	1/1/2017		953		19	74.2	1,213	1,249	
2/1/2017	66	220	1,213	12	2/1/2017		1,064		20	73.9	1,210	1,245	
3/1/2017	63	312	1,252	12	3/1/2017		1,183		21	73.5	1,207	1,241	
4/1/2017	65	439	1,277	12	4/1/2017		1,113		22	73.2	1,204	1,237	
5/1/2017	67	192	1,313	12	5/1/2017		1,229		23	72.8	1,201	1,233	
6/1/2017	61	146	1,161	12	6/1/2017 7/1/2017		1,132		24	72.5	1,198	1,229	
7/1/2017 8/1/2017	71 75	133 118	1,143 1,221	12 12	8/1/2017		1,169 999		25 26	72.1 71.8	1,195 1,192	1,225 1,221	
9/1/2017	61	141	1,221	12	9/1/2017		1,164		27	71.4	1,132	1,221	
10/1/2017	76	202	966	12	10/1/2017		1,120		28	71.1	1,186	1,213	
11/1/2017	74	202	1,034	12	11/1/2017		1,106		29	70.8	1,183	1,209	
12/1/2017	68	173	1,309	12	12/1/2017		1,143		30	70.4	1,181	1,205	
1/1/2018	58	67	1,099	13	1/1/2018		1,123		31	70.1	1,178	1,201	
2/1/2018	72	100	1,035	13	2/1/2018		1,038		32	69.8	1,175	1,197	
3/1/2018	80	176	1,042	13	3/1/2018		1,022		33	69.4	1,172	1,193	
4/1/2018 5/1/2018	90	157 172	974 1,706	13 13	4/1/2018 5/1/2018		763 1,149		34 35	69.1 68.8	1,169 1,166	1,189 1,185	
6/1/2018	86	168	1,829	13	6/1/2018		1,113		36	68.4	1,163	1,181	
7/1/2018	69	157	1,801	13	7/1/2018		1,172		37	68.1	1,160	1,177	
8/1/2018	88	212	1,746	13	8/1/2018		1,323		38	67.8	1,157	1,174	
9/1/2018	80	221	1,807	13	9/1/2018		1,275		39	67.5	1,154	1,170	
10/1/2018	77	197	2,088	13	10/1/2018		889		40	67.1	1,151	1,166	
11/1/2018	82	329	2,009	13	11/1/2018		1,263		41	66.8	1,149	1,162	
12/1/2018	77	231	1,757	13	12/1/2018		1,243		42	66.5	1,146	1,158	
1/1/2019 2/1/2019	95 80	315	1,060	12 12	1/1/2019		1,231		43 44	66.2	1,143	1,154	
3/1/2019	97	267 387	1,135 1,133	12	2/1/2019 3/1/2019		1,089 1,173		44	65.9 65.5	1,140 1,137	1,151 1,147	
4/1/2019	107	287	1,133	12	4/1/2019		1,223		45	65.2	1,134	1,143	
5/1/2019	94	200	1,425	12	5/1/2019		1,268		47	64.9	1,131	1,139	
6/1/2019	98	201	1,417	12	6/1/2019		1,182		48	64.6	1,129	1,136	
7/1/2019	97	260	1,347	12	7/1/2019		1,256		49	64.3	1,126	1,132	
8/1/2019	111	266	1,564	12	8/1/2019		1,264		50	64.0	1,123	1,128	
9/1/2019	103	258	1,405	12	9/1/2019		1,220		51	63.7	1,120	1,124	
10/1/2019	99	188	1,358	12	10/1/2019		1,157		52	63.4	1,117	1,121	
11/1/2019 12/1/2019	101 100	131 194	1,190 1,183	12 12	11/1/2019 12/1/2019		1,165 1,158		53 54	63.1 62.8	1,115 1,112	1,117 1,113	
1/1/2020	83	215	1,183	12	1/1/2020		1,158	-	55	62.5	1,112	1,113	
2/1/2020	64	234	908	12	2/1/2020		659	-	56	62.2	1,106	1,106	
3/1/2020	67	128	695	12	3/1/2020		1,151	-	57	61.9	1,103	1,102	
4/1/2020	92	139	840	12	4/1/2020		1,154	1,172	58	61.6	1,101	1,099	
5/1/2020	71	179	780	12	5/1/2020		1,264		59	61.3	1,098	1,095	
6/1/2020	85	171	824	12	6/1/2020		1,191		60	61.0	1,095	1,092	
7/1/2020	92	178	981	12	7/1/2020		1,247						
8/1/2020	81	228	1,016	12	8/1/2020		1,226						
9/1/2020	106	261	1,212	12	9/1/2020		1,131						
10/1/2020 11/1/2020	76 122	144 130	628 1,460	12 11	10/1/2020 11/1/2020		1,030 1,201						
12/1/2020	132	187	1,442	10	12/1/2020		1,201						

fae∏operating

Exhibit D – Decline Curve IP Rates and Zone Allocation Percentage

Zone (1)	Zone (2)	Oil IP (BOPD)	Gas IP (MCFD)	Water IP (BWPD)
Jalmat	Yates-Seven Rivers	0.0	35.0	0.6
Langlie Mattix	Seven Rivers-Queen	2.7	6.8	43.0
	Total	2.7	41.8	43.6
Jalmat	Yates-Seven Rivers	0%	84%	1%
Langlie Mattix	Seven Rivers-Queen	100%	16%	99%
	Total (%)	100%	100%	100%



API	SOURCE	PERF TYPE	TOP PERF	BTM PERF
30025313820000	CJH	PROPOSED	3514	3517
30025313820000	CJH	PROPOSED	3547	3555
30025313820000	CJH	PROPOSED	3570	3573
30025313820000	CJH	PROPOSED	3590	3593
30025313820000	CJH	PROPOSED	Queen TBD	Queen TBD

Submit to Appropriate District Office State Lease - 4 copies Fee Lease - 3 copies

State of New Mexico Energy, Minerals and Natural Resources Department

Form C-102 Revised 1-1-89

DISTRICT | P.O. Box 1980, Hobbs, NM 88240 OIL CONSERVATION DIVISION
P.O. Box 2088
Santa Fe, New Mexico 87504-2088

DISTRICT III
1000 Rio Brazos Rd., Aziec, NM 87410

DISTRICT II P.O. Drawer DD, Artesia, NM 88210

WELL LOCATION AND ACREAGE DEDICATION PLAT

MYERS B Socion Towards Socion Towards Range Socion A 1 1 24 SOUTH 36 EAST NATH LEA		4140 0.410	All Dis	stances must be	from the outs	r boundaries	of the section		
Use Latter Section Towards A 11 Actual Focuse Location of Well: 660 feet from the NORTH line and 660 feet from the EAST line Ground laved liev. Producing Formation 3350.5 Vates-7 RV's 1. Outline the accessed deficient of the shiper well by colored people or lendouse mention on beans in dedicated to the shiper well by colored people or lendouse mention on beans in dedicated to the shiper well by colored people or lendouse mention on the plat below. 2. If more than one lease of different ownership is dedicated to the swill, have the interest of all owners been consolidated by committation, force-pooling, etc.? 3. If more than one lease of different ownership is dedicated to the well, have the interest of all owners been consolidated by committation, force-pooling, etc.? 3. If more than one lease of different ownership is dedicated to the well, have the interest of all owners been consolidated by committation, force-pooling, etc.? 3. If more than one lease of different ownership is dedicated to the well, have the interest of all owners been consolidated by committation, force-pooling, etc.? 3. If more than one lease of different ownership is dedicated to the swill have actually been consolidated. (Use swarms side of this form if successes, and all interest have been approved by the Division. 3. If more than one lease of the well said all interest have been approved by the Division. 3. If more than one lease of the well said all interest have been approved by the Division. 3. If more than one lease of the well said all interest have been approved by the Division. 3. If more than one lease of the well said and the said of the well have the lease of the said of the said of the well and all interest and the said of the well have the lease of the lease	PAE II	Operating,	LLC			ERS B			
A 11 24 SOUTH 36 EAST NAMEM LEA Actual Focuse Location of Well: Oscillation of Well: Producing Normation 3350.5 Yates-7 Ryrs Jallmat-Tansill-Yates-7Ryrs 1. Outline the accesses dedicated to the adject well by colored pencil or becken meths on the pist below. 2. If more then one lease of different ownership is dedicated to the well, have the interest of all owners been consolidated by communication, force-pooling, etc.? If more then one lease of different ownership is dedicated to the well, have the interest of all owners been consolidated by communication, force-pooling, or otherwise) The secondary of the samples to the well such all interests have been consolidated (the reverse side of the form is accessed). No allowable well be samples to the well such all interests have been consolidated (the reverse side of the form is accessed.) No allowable well be samples to the well such all interests have been consolidated (the reverse side of the reverse side of the reverse side of the reverse side of the samples to the well such all interests have been consolidated (the reverse side of the reverse side of t								Country	
Access Floorings of Well: 660 feet from the NORTH line and 660 feet from the EAST line Ground level lize. 7 Yates 7 RV's 1. Outlines the accesses dedicated to the subject well by colored panels or incluses ments on the pist below. 2. If more than one lease is dedicated to the subject well by colored panels or incluses ments on the pist below. 3. If more than one lease is dedicated to the subject well by colored panels or incluses ments on the pist below. 3. If more than one lease of different ownership is dedicated to the swell, have the interest of all owners been consolidated by communications, numbers of the content and interests have been consolidated. 3. If more than one lease of different ownership is dedicated to the well, have the interest of all owners been consolidated by communications, unablance, force-pooling, etc.? 3. If more than one lease of different ownership is dedicated to the well, have the interest of all owners been consolidated by communications, unablance, force-pooling, etc.? 4. If more than one lease of different ownership is dedicated to the well, have the interest of all owners been consolidated. (Use reverse side of the all the source and the state of the well and interests have been consolidated.) 5. If more than one lease of different ownership is dedicated to the well, have the interest of all ownership in the state of the interest have been consolidated. (Use reverse side of the second of the content of the state of the hard	A	11	24	SOUTH		EAST		,	LEA
Ground few Elev. 3350.5 Yates—7 RVrs 10 Cutties the accesses deficiented to the subject well by colored peacie or hechuse marks on the piet below. 2. If more than one lease of different conversity is dedicated to the well, have the interest of all owners been consolidated by communication, fore-proling, etc.? 1. If more than one lease of different conversity is dedicated to the well, have the interest of all owners been consolidated by communication, fore-proling, etc.? 1. If more than one lease of different conversity is dedicated to the well, have the interest of all owners been consolidated by communication, fore-proling, etc.? 1. If more than one lease of different conversity is dedicated to the well until all interests have been consolidated. (the reverse side of this form if moreosary. 1. No allowable will be neighbor and to the well until all interests have been consolidated (by communication, interest, has been approved by the Division. 1. If more than one lease of different converse and tracted descriptions which have actually been consolidated. (the reverse side of this form if moreosary. 1. No allowable will be neighbor and the third that the content and tracted the well all interests have been approved by the Division. 1. If more than one lease of different the information of the province of the content and tracted the province and being the province of the prov	Actual Footage Location of	(Well:					NMPM		
Ground level Eav. Producing Formation 3350.5 Yates 7 RVrs Jalmat-Tansill-Yates-7RVrs 1600 Acres 1600 Acres 1500.5 Yates 7 RVrs Jalmat-Tansill-Yates-7RVrs 1600 Acres	660 feet	from the	NORTH	line and	(660	fact from	EAS	ST
1. Outline the nowage dedicated to the subject well by colored pencil or hackurs marks on the pin below. 2. If more than one lease of different coverably is dedicated to the well, bave the interest of all owners been consolidated by communications, force-pooling, set.? Yes	Ground level Elev.	Producing	Formation	1135 234	Pool		reet from	640	THE
2. If more than one lease is dedicated to the well, cuttine each and identify the cornembly thereof (both as to working interest and royalty). 3. If more than one lease of different ownership is dedicated to the well, have the interest of all owners been consolidated by communitation, numitation, force-pooling, etc.? Text T	3350.5	Yates-	7 Rvrs		Jalmat-	Tansill.	-Yates-7Rv	rs	160
unistration, force-pooling, etc.? Yes No If narwer is "pot" type of consolidation If narwer is "no" list the owners and tract descriptions which have actually been consolidated. (Use reverse side of this force in a seconsoly. No allowable will be sesigned to the well until all interests have been consolidated (by consumatization, unitization, forced-pooling, or otherwise) or until a non-standard unti, eliminating such interest, has been approved by the Division. OPERATOR CERTIFICATION I hareby certify that the information of my howevedge and heliof. Suganture Marchael Batts Printed Name Marchael Batts Marchael Batts Printed Name Marchael Batts March				1				ng interest and s	
OPERATOR CERTIFICATION I hereby certify that the information contained herein in true and complete to the set of my howoledge and belief. Signature MEATS Printed Name Marshall Bates Position Engineering Tech Company Forty Acres Energy Data 5/23/2021 SURVEYOR CERTIFICATION I hereby certify that the well location shows on this plat was plotted from field notes of actual surveys made by me or under my apprecion, and that the same is true and correct to the best of my, knowledge and belief. Data Surveyed 7-24-91 Signature & Sant of Professional Surveyor	unitization, for Yes If answer is "no this form if neor No allowable w	list the owners	.? No If as and tract descrip the well until all	nswer is "yes" typ tions which have	e of consolidate	onsolidated. (Use reverse side of	-	
I hereby certify that the information contained harvin in true and complete to the best of youndedge and belief. Signature	Or datal & gost-sc	and unit, ear	strating such little	reat, mas been app	roved by the D	IVISIOS.			
Printed Name Marshall Bates Position Engineering Tech Company Forty Acres Energy Date \$/23/2021 SURVEYOR CERTIFICATION I hereby certify that the well location shows on this plant were pleated from field notes a actual surveys made by me or under m ampervison, and that the same is true an correct to the best of mp. Insendedge and balia. Date Surveyed 7-24-91 Signature & Sant of Professional Surveyor		1					660	I hereby ontained hereis ast of my knowl	certify that the information in true and complete to the
Company Forty Acres Energy Data 5/23/2021 SURVEYOR CERTIFICATION I hereby certify that the well location show on this plat was plotted from field notes of actual surveys made by me or under mageringen, and that the same is true and correct to the best of mp. knowledge and balisf. Date Surveyed 7-24-91 Signature & Seat of Professional Surveyor						198	P	mBate rinted Name Marshall	Bates
I hereby certify that the well location show on this plat was plotted from field notes a actual surveys made by me or under my supervison, and that the same is true and correct to the bast of my. knowledge and belief. Date Surveyed 7-24-91 Signature & Soat of Professional Surveyor Castificate No. JOHN W. WEST, 676 ROMALD A EIDSON, 3239				And the second second			660'	Forty Acr	res Energy
on this plat was plotted from field noise of actual surveys made by me or under my supervison, and that the same is true and correct to the bast of mys. knowledge and ballef. Date Surveyed: 7-24-91 Signature & Seal of Professional Surveyor Cartificate No. JOHN W. WEST, 676 RONALD J. EIDSON, 3239						manninim		SURVEY	OR CERTIFICATION
								this plat we could surveye pervison, and orrect to the dief. The Surveyed ignature & Soal reference Surveyed actificate No.	plotted from field notes of made by me or under my that the same is true and best of my. knowledge and 7-24-91 of myor.
	339 69 99	1700 1680	2318 34		1500	1000	500	- RC	

Submit to Appropriate
District Office
State Loase - 4 copies
Fee Lease - 3 copies

State of New Mexico Energy, Minerals and Natural Resources Department

Form C-102 Revised 1-1-29

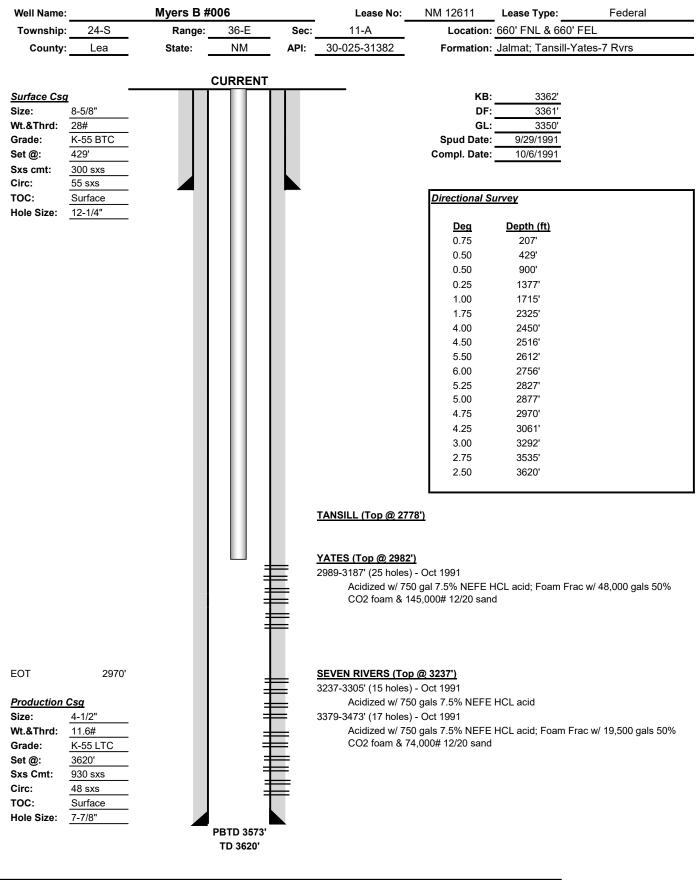
<u>DISTRICT |</u>
P.O. Box 1980, Hobbs, NM 88240

OIL CONSERVATION DIVISION P.O. Box 2088 Santa Fe, New Mexico 87504-2088

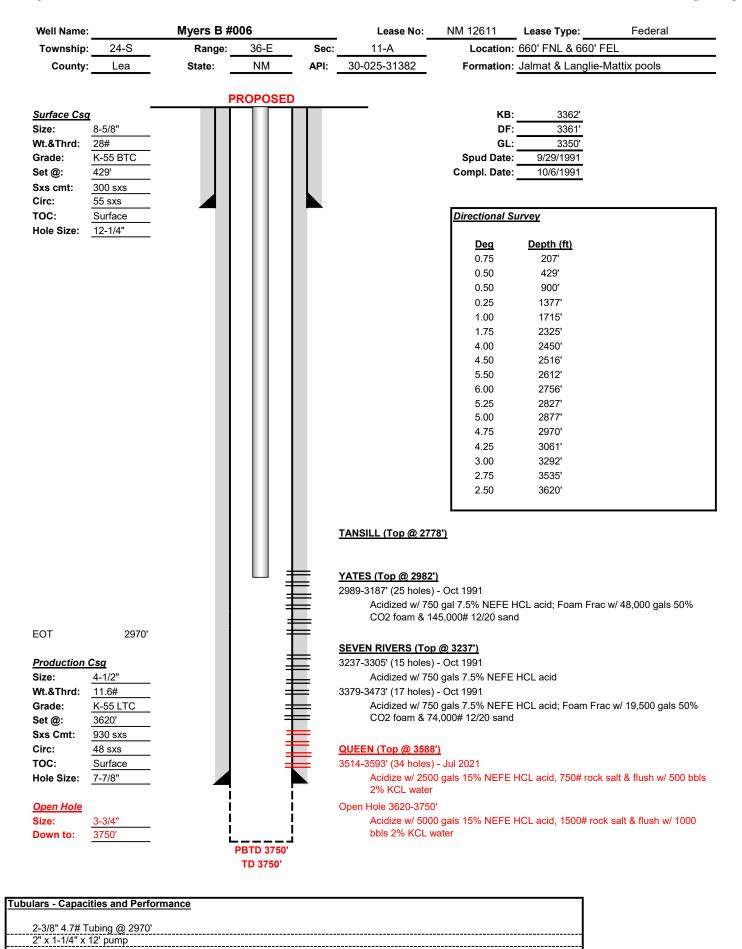
DISTRICT II P.O. Deswer DD, Artesia, NM \$8210

WELL LOCATION AND ACREAGE DEDICATION PLAT

A 11 24 SOUTH Ramps A 11 24 SOUTH A36 EAST NOTM LEA LEA LEA LEA LEA LEA LEA LEA		Aziac, res ereio	All D	istances must be	from the outs	r boundaries of	the section		•
Less Later A 11 24 SOUTH 36 EAST NATH LEA CORREST LEA CORREST LEA CORREST LONG TO THE CORREST LATER LEA CORREST LATER LA	Operator	C 01	11.4		Lease				
Count Forcesips Location of Well						EKS B			6
Access Forces Locations of Well: Color for form the NORTH Size and G60 Sea form the EAST Size and Deficiated Acresses	Jan Lotter			COLLEGE		TA CM			TTA
660 post from the NORTH lian and Food past from the EAST lian provided by Producing Formation and Production of the Company of	A		24	SOUTH	30	EAST	NMPM	<u></u>	LEA
Transfer Dev. 3350-5 7 RVYS - Queen Langlic Mathix Dedicated Aconsgic. 1. Outline for aconsga dedicated to the subject well by colored peacid or hardware metric on the plat below. 2. If more then one lease of different converribly is dedicated to the well, cuttine each and identify the ownership feered (both as to working interest and royalty). 3. If more than one lease of different converribly is dedicated to the well, there the interest of all owners been consolidated by communication, force-pooling, etc.? Yes No If movemer and trust descriptions which have actually been consolidated. (Use severas side of the forms if accommany. No allowable will be analyzed to the well until all interests here been consolidated (by communication, force-pooling, or otherwise) or until a non-amadem unit, eliminating such interest, has been approved by the Division. OPERATOR CERTIFICATION I harraby certify that the will location show of the plat was plotted from field masses and the plat was plotted from field masses. Surveyor CERTIFICATION I harraby certify that the well location should be supposed by the plate of the plate was plotted from field masses. Surveyor CERTIFICATION I harraby certify that the some in plate and being. Surveyor CERTIFICATION I harraby certify that the some in plate and some in page and some in plate and some in plate and some in page and some in the some in plate and some in page and some in plate and some in page and some in the some in page and some in page and some in the some in page and some in page and some in page and some in the some in page and some in page and some in page and some in the some in page and some in the some in page and some in the some in page and some in page and some in the some in page and some in the some in th			MODERN					EAC	יקיין
3350.5 7 RVYS - QUEEN Langlis Mathix 1. Outline the accurage dedicated to the makines well by colored peccial or inclosure ments on the plat below. 2. If more then can lease in dedicated to the well, outline such and identify the ownership thereof (both as to working interest and royalty). 3. If more then can lease of different ownership is dedicated at the well, have the interest of all owners been coancidated by communication, increased in the more and more descriptions which have actually been consolidated. (Use swerre side of this form if moreovery.) No allowable will be antigned to the well until all interests have been coancidated (by communication, unitiations, forced-pooling, or otherwise) or until a non-standard unit, eliminating such interest, has been approved by the Division. OPERATOR CERTIFICATION I haveby carriefy these the well location shall be antigned to the well unit all interests, has been approved by the Division. OPERATOR CERTIFICATION I haveby carriefy these the well locations shall not a plan to an interest of the same actual arways reads by me or sucher in special can be accurated from field notes accurated to the plan to approve of the same accurated from field notes accurated to the plan to approve of the same accurated from field notes accurated to the plan to approve of the same is true a carried to the plan to approve of the same is true a carried to the best of the same is true and carried to the best of the same is true and carried to the best of the same is true and carried to the best of the same is true and carried to the best of the same is true and carried to the best of the same is true and carried to the best of the same is true and carried to the best of the same accurated to the same accurated to the same accurated to the same accurate accurate accurate accurate accurate accurate accurate accur				line and		000	feet from t	the EAS	TITLE
1. Outlies the someps dedicated to the subject well by octored pencil or lanchase reachs on the plant below. 2. If more then one lease of different oversethip is dedicated to the well, have the interest of all owners been consolidated by communication, force-pooling, set.? Yes. No. If survey in "no" list has owner in force descriptions which have actually been consolidated. (Use severas side of this form if moreomery. No allowable will be a manigned to the well until all interests have been consolidated. (Use severas side of this form if moreomery. No allowable will be a manigned to the well until all interests have been consolidated by communication, unitization, forced-pooling, or otherwise) or until a non-standard unit, eliminating such interest, has been approved by the Division. OPERATOR CERTIFICATION I haveby certify that the information of more and complete to the set of any horizontal harries in true and complete to the set of any horizontal parts. Printed Name Machael Bartes SURVEYOR CERTIFICATION I haveby certify that the uniformation of any of the parts was pictured. SURVEYOR CERTIFICATION I haveby certify that the uniformation of any of any horizontal harries in the set of any horizontal harries in the set of any horizontal harries of any horizontal harries in the set of any, horizontal harries of any horizontal harries of any horizontal harries of any, horizontal harries of any, horizontal harries of any horizontal harries of any, horizontal harries of any horiz	17.48.20	*		01000		io Mathy			160
2. If more than one lease is dedicated to 22 well, outline each and identify the ownership finese (both as to working interest and royalty). 3. If more than one lease of different ownership is dedicated to the well, have the interest of all owners been consolidated by communication, forced by communication, forced by communication, forced by communication, forced profiles, and that force if anomany. No allowable will be assigned to the well until all interests have been consolidated (by communication, forced-pooling, or otherwise). The anomaly of the second of the force interest, has been approved by the Division. OPERATOR CERTIFICATION I have been of my beautiful and force in force in the force in the force of my beautiful and force in the second of m				7	/		halam)	100 Acres
OPERATOR CERTIFICATION I harvely certify that the informati contained harven in true and complete to the day any honorleady and heliaf. Signature Marshall Bates Position Engineering Tech Company Forty Acres Energy Date \$/23/2-21 SURVEYOR CERTIFICATION I hereby certify that the well location show on this plat were plotted from field networked and the best of may be a remained any provision, and that the same is true a correct to the best of may honorleady a new papersison, and that the same is true a correct to the best of may honorleady a heliaf. Date Surveyed 7-24-91 Signature & Soal of Professional Surveyor	3. If more unitizat	than one lease of diffice, force-pooling, etc. Yes is "no" list the owners if necessary.	ferent ownership .? No If nand tract descr	is dedicated to the answer is "yes" typ iptions which have	well, have the	interest of all own	nors been consoli	dated by comm	nusization,
I haraby certify that the information to true and complete to the that of my howevering a and belief. Signature	No allows or until a r	ble will be assigned to non-standard unit, elin	o the well until : niasting such in	ull interests have be besest, has been app	en consolidate roved by the I	d (by communities Xvision.	ution, unitization,	forced-pooling	, or otherwise)
I haraby certify that the information to true and complete to the that of my howevering a and belief. Signature						a) a servesse on an appropri	PERSONAL PROPERTY.	OPERATI	OR CERTIFICATION
on this plat was plotted from field notes actual surveys usade by me or under supervison, and that the same is true a correct to the bass of my knowledge a balis. Date Surveyed 7-24-91 Signature & Sont of Professional Surveyor						1980	660 Si	I hereby mained herein at of my brown interest market interest Marshall interest maine Engineer Forty Acres 5/23/202	carify that the information in true and complete to the edge and belief. Bates ing Tech res Energy
		ng taga Sangga Mangga					but Si Pr	this plat we seed serveye pervison, and errect to the lief. The Surveyed granture & Son referenceal Surveyed. Surveyed Son referenceal Surveyed.	plotted from field notes made by me or under i that the same is true a bass of mp. knowledge at 7-24-91
					A CONTRACTOR	San Barrier Street		PE	TO SEE THE WAY WAS A SEEN WAS AN



Tubulars - Capacities and Performance	
2-3/8" 4.7# Tubing @ 2970'	
2" x 1-1/4" x 12' pump	



From: <u>Vanessa Neal</u>

To: McClure, Dean, EMNRD

Subject: RE: [EXTERNAL] DHC Applications Format & Missing Items?

Date: Wednesday, November 3, 2021 12:16:21 PM

Attachments: <u>image001.png</u>

BLM DHC CE Lamunyon #090 Sundry Submittal 2021-11-03.pdf

Awesome, thank you Dean!

Here are the tracking numbers we have for the submitted DHCs. I'm not sure which ones you were waiting on, so I included all the tracking numbers we had documented.

I've also attached a PDF of the DHC submitted to the BLM for C E Lamunyon #90; a DHC application was submitted earlier this week to the OCD. Is the PDF attached an acceptable substitute for the BLM tracking numbers for future submissions?

Project	API	SLO/BLM Submittal Tracking Info
State A A/C 2 #062	30-025-25542	7020 0640 0000 9346 5293
State C TR 11 #003	30-025-23103	7020 0640 0000 9346 5293
State C TR 11 #005	30-025-25517	7020 0640 0000 9346 5293
State I Com #002	30-025-06133	7020 0640 0000 9346 5293
C D Woolworth #008	30-025-32862	7020 0640 0000 9346 5293
Cagle C #005	30-025-34450	7021 0350 0001 5380 9936
Cagle C Federal Com #006	30-025-37342	7021 0350 0001 5380 9936
Myers B #006	30-025-31382	7021 0350 0001 5380 9936
Rhodes Federal Unit #047	30-025-20011	7021 0350 0001 5380 9936
Rhodes Federal Unit #096	30-025-24536	7021 0350 0001 5380 9936
Rhodes Federal Unit #098	30-025-37514	7021 0350 0001 5380 9936
Rhodes Federal Unit #102	30-025-24537	7021 0350 0001 5380 9936
Shell A State COM #006	30-025-32030	7020 0640 0000 9346 3985
State A A/C 1 #096	30-025-09250	7020 0640 0000 9346 5293
State A A/C 1 #129	30-025-34877	7020 0640 0000 9346 5293
State A A/C 2 #057	30-025-20297	7020 0640 0000 9346 5293
Stevens A-35 Com #002	30-025-09467	7021 0350 0001 5380 9936

Thank you,

Vanessa Neal | Sr Reservoir Engineer

forty acres energy

O 832.219.0990 (ext 165)

C 979.255.3476

From: McClure, Dean, EMNRD < Dean. McClure@state.nm.us>

Sent: Tuesday, November 2, 2021 6:41 PM **To:** Vanessa Neal <vanessa@faenergyus.com>

Subject: RE: [EXTERNAL] DHC Applications Format & Missing Items?

Hello Vanessa,

Quite busy, but I suppose I can't complain; hopefully everything in your world is going great.

Based off my conversations with Marshall, I think he had mentioned that there may be some applications in the current batch that require notice to either the BLM or SLO which the evidence of which has not been provided, but I have not had a chance to sit down and go through them all quite yet. Regarding format and future submittals, I have an outdated guidance document regarding DHCs, but I will see if I can update it and help make it more specific to what would be more relevant to FAE. Please note that there are different requirements based upon whether the pools being commingled have been commonly commingled in the area or not. For FAE, this becomes relevant because some of your proposed pools to be commingled are common and some are not. An example of an application that is not is DHC-5150 for the E C Hill A 7.

Dean McClure
Petroleum Engineer, Oil Conservation Division
New Mexico Energy, Minerals and Natural Resources Department
(505) 469-8211

From: Vanessa Neal < <u>vanessa@faenergyus.com</u>>

Sent: Tuesday, November 2, 2021 5:25 PM

To: McClure, Dean, EMNRD < <u>Dean.McClure@state.nm.us</u>> **Subject:** [EXTERNAL] DHC Applications Format & Missing Items?

CAUTION: This email originated outside of our organization. Exercise caution prior to clicking on links or opening attachments.

Hi Dean,

I hope everything is going great in your world.

I am going to be helping Marshall Bates submit downhole commingle applications in the future and I was wondering if you had a preferred format for submissions? I would also like to make sure you get everything you need for approval upon initial submission, if possible; is there anything that we have repeatedly missed in the past that you have had to ask for?

I know that we are planning a lot of work in 2022 that will require DHC permits, so I am hoping to get those to you as soon as possible. For the DHC applications currently in your que, are you waiting on any missing items from us? If you let me know what you need I will get it to you ASAP.

Looking forward to working with you! Vanessa Neal |Sr Reservoir Engineer

forty acres energy

11757 Katy Freeway, Suite 725 | Houston, TX 77079

O <u>832.219.0990 (ext 165)</u>

C <u>979.255.3476</u>

E <u>vanessa@faenergyus.com</u>

From: Engineer, OCD, EMNRD

To: Marshall Bates; Vanessa Neal

Cc: McClure, Dean, EMNRD; Kautz, Paul, EMNRD; Hawkins, James, EMNRD; Powell, Brandon, EMNRD;

lisa@rwbyram.com; Glover, James; Paradis, Kyle O; Walls, Christopher

Subject: Approved Administrative Order DHC-5147 **Date:** Wednesday, December 8, 2021 11:23:52 AM

Attachments: <u>DHC5147 Order.pdf</u>

NMOCD has issued Administrative Order DHC-5147 which authorizes FAE II Operating, LLC (329326) to downhole commingle production from 2 pools in their Myers B 6 well (30-025-31382).

The administrative order is attached to this email and can also be found online at OCD Imaging.

Please review the content of the order to ensure you are familiar with the authorities granted and any conditions of approval. If you have any questions regarding this matter, please contact me.

Dean McClure
Petroleum Engineer, Oil Conservation Division
New Mexico Energy, Minerals and Natural Resources Department
(505) 469-8211

STATE OF NEW MEXICO ENERGY, MINERALS AND NATURAL RESOURCES DEPARTMENT OIL CONSERVATION DIVISION

APPLICATION FOR DOWNHOLE COMMINGLING SUBMITTED BY FAE II OPERATING, LLC

ORDER NO. DHC-5147

ORDER

The Director of the New Mexico Oil Conservation Division ("OCD"), having considered the application and the recommendation of the Engineering Bureau, issues the following Order.

FINDINGS OF FACT

- 1. FAE II Operating, LLC ("Applicant") submitted a complete application ("Application") to downhole commingle the pools described in Exhibit A ("the Pools") within the well bore of the well identified in Exhibit A ("the Well").
- 2. Applicant proposed a method to allocate the oil and gas production from the Well to each of the Pools that is satisfactory to the OCD and protective of correlative rights.
- 3. Applicant has certified that all produced fluids from all the Pools are compatible with each other.
- 4. Applicant has certified that downhole commingling the Pools will not decrease the value of the oil and gas production.
- 5. To the extent that ownership is identical, Applicant submitted a certification by a licensed attorney or qualified petroleum landman that ownership in the Pools is identical as defined by 19.15.12.7(B) NMAC.
- 6. To the extent that ownership is diverse, Applicant identified all owners of interest in the Pools, provided evidence a copy of the Application was given to each person, and those persons either submitted a written waiver or did not file an objection to the Application.
- 7. Applicant provided notice of the Application to the Bureau of Land Management ("BLM") or New Mexico State Land Office ("NMSLO"), as applicable.

CONCLUSIONS OF LAW

- 8. OCD has jurisdiction to issue this Order pursuant to the Oil and Gas Act, NMSA 1978, Sections 70-2-6, 70-2-11, 70-2-12, 70-2-16, 70-2-17, and 19.15.12 NMAC.
- 9. The downhole commingling of the Pools is common, or Applicant has provided evidence that the fluids are compatible and will not damage the Pools in accordance with 19.15.12.11(A)(1) NMAC.
- 10. The bottom perforation of the lower zone is within one hundred fifty percent (150%) of the depth of the top perforation in the upper zone or Applicant has provided evidence that the

Order No. DHC-5147 Page 1 of 3

- proposed commingling of the Pools shall not result in shut-in or flowing well bore pressure in excess of the commingled pool's fracture parting pressure in accordance with 19.15.12.11(A)(3) NMAC.
- 11. Applicant's proposed method of allocation, as modified herein, complies with 19.15.12.11(A)(8) NMAC.
- 12. To the extent that ownership is diverse, Applicant identified all owners of interest in the Pools and provided evidence the application was given to those persons in accordance with 19.15.12.11(C)(1)(b) NMAC.
- 13. By granting the Application with the conditions specified below, this Order prevents waste and protects correlative rights, public health, and the environment.

ORDER

- 1. Applicant is authorized to downhole commingle the Pools described in Exhibit A within the well bore of the well identified in Exhibit A.
- 2. Applicant shall allocate a fixed percentage of the oil and gas production from the Well to each of the Pools as described in Exhibit A.
- 3. If any of the pools being commingled is prorated, or the Well's production has been restricted by an OCD order in any manner, the allocated production from each producing pool in the commingled well bore shall not exceed the top oil or gas allowable rate for a well in that pool or rate restriction applicable to the well.
- 4. Prior to commingling production from the Pools within the Well's well bore, Applicant shall confirm the depth of the top of the Queen Formation with OCD's Engineering Bureau. If the depth confirmed by OCD's Engineering Bureau is different than the depth submitted within the Application as identified in Exhibit A, then no later than sixty (60) days after commingling production, Applicant shall submit Form C-103 to the OCD Engineering Bureau correcting the depth of the top of the Queen Formation.
- 5. If the Well is deepened, then Applicant shall conduct and, no later than forty-five (45) days after the Well is deepened, provide logs to OCD that are sufficient for OCD to determine which pool(s) each new completed interval of the Well will produce from.
- 6. If the downhole commingling of the Pools reduces the value of the oil and gas production to less than if it had remained segregated, no later than sixty (60) days after the decrease in value has occurred Applicant shall submit a new downhole commingling application to OCD to amend this Order to remove the pool that caused the decrease in value. If Applicant fails to submit a new application, this Order shall terminate on the following day, and if OCD denies the application, this Order shall terminate on the date of such action.
- 7. If a completed interval of the Well is altered from what is submitted within the Application as identified in Exhibit A, then no later than sixty (60) days after the alteration, Applicant

Order No. DHC-5147 Page 2 of 3

- shall submit Form C-103 to the OCD Engineering Bureau detailing the alteration and completed interval.
- 8. If OCD determines that Applicant has failed to comply with any provision of this Order, OCD may take any action authorized by the Oil and Gas Act or the New Mexico Administrative Code (NMAC).
- 9. OCD retains jurisdiction of this matter and reserves the right to modify or revoke this Order as it deems necessary.

STATE OF NEW MEXICO OIL CONSERVATION DIVISION

Woul	DATE:	12/07/2021	
ADRIENNE SANDOVAL			
DIRECTOR			

Order No. DHC-5147 Page 3 of 3

State of New Mexico Energy, Minerals and Natural Resources Department

Exhibit A

Order: DHC-5147

Operator: FAE II Operating, LLC (329326)

Well Name: Myers B #6
Well API: 30-025-31382

Pool Name: JALMAT; TAN-YATES-7 RVRS (GAS)

Upper Zone Pool ID: 79240 Current: X New:
Allocation: Fixed Percent Oil: 0% Gas: 84%

Interval: Perforations

Pool Name:

Intermediate Zone Pool ID: Current: New: Allocation: Oil: Gas:

Interval: Top: Bottom:

Top: 2,990

Bottom: 3,472

Bottom of Interval within 150% of Upper Zone's Top of Interval:

Pool Name: LANGLIE MATTIX;7 RVRS-Q-GRAYBURG

Lower Zone Pool ID: 37240 Current: New: X
Allocation: Fixed Percent Oil: 100% Gas: 16%

Interval: Open-Hole Top: 3,514 Bottom: 3,750

Bottom of Interval within 150% of Upper Zone's Top of Interval: YES

Top of Queen Formation: 3,588

District I
1625 N. French Dr., Hobbs, NM 88240
Phone: (575) 393-6161 Fax: (575) 393-0720

District II 811 S. First St., Artesia, NM 88210 Phone: (575) 748-1283 Fax: (575) 748-9720

District III 1000 Rio Brazos Rd., Aztec, NM 87410 Phone:(505) 334-6178 Fax:(505) 334-6170

1220 S. St Francis Dr., Santa Fe, NM 87505 Phone:(505) 476-3470 Fax:(505) 476-3462

State of New Mexico Energy, Minerals and Natural Resources Oil Conservation Division 1220 S. St Francis Dr. **Santa Fe, NM 87505**

CONDITIONS

Action 33764

CONDITIONS

Operator:	OGRID:
FAE II Operating LLC	329326
11757 Katy Freeway, Suite 1000 Houston. TX 77079	Action Number: 33764
Houston, 17(11010	Action Type:
	[C-107] Down Hole Commingle (C-107A)

CONDITIONS

Created By		Condition Date
dmcclure	Please review the content of the order to ensure you are familiar with the authorities granted and any conditions of approval. If you have any questions regarding this matter, please contact me.	12/8/2021