			Revised March 23, 201'
RECEIVED:	REVIEWER:	TYPE:	APP NO;
	- Geologia	ABOVE THIS TABLE FOR OCCIDINASION O OIL CONSERVATION Cal & Engineering B ancis Drive, Santa F	oureau –
	ADMINISTR	ATIVE APPLICATION	CHECKLIST
THIS C	HECKLIST IS MANDATORY FOR AL		INS FOR EXCEPTIONS TO DIVISION RULES AND
pplicant: FAE II Op			OGRID Number: 329326
ell Name: Shell E	State Com #1 CTB		API: 30-025-04538
Eumont			Pool Code: 76480
	CATION: Check those to a spacing Unit – Simult ISL St.	aneous Dedication	RORATION UNIT)
[1] Com [II] Inject  2) NOTIFICATION  A. Offset  B. Royalt  C. Applic  D. Notific  E. Notific  F. Surfact  G. For all  H. No no	tice required	LC PC OLS  Tre Increase - Enhance  WD IPI EOR  those which apply.  ders  wners, revenue owne  ed notice  ent approval by SLO  ent approval by BLM  f notification or public	PPR  FOR OCD ONLY  Notice Complete  Application Content Complete  cation is attached, and/or,
administrative understand the	approval is accurate of	and <b>complete</b> to the en on this application	nitted with this application for best of my knowledge. I also on until the required information and
No	te: Statement must be comple	ted by an individual with ma	inagerial and/or supervisory capacity.
			4/28/2022
rittney Storfa			Date
rint or Type Name	A		222 241 2020
2014	Spela		Phone Number
gnature	JA 4		brittney@faenergyus.com e-mail Address

Received by OCD: 10/26/2022 10:31:19 AM

<u>District I</u> 1625 N. French Drive, Hobbs, NM 88240 District II 811 S. First St., Artesia, NM 88210

District III 1000 Rio Brazos Road, Aztec, NM 87410 District IV 1220 S. St Francis Dr, Santa Fe, NM

87505

State of New Mexico Energy, Minerals and Natural Resources Department

Form C-107-B Revised August 1, 2011

Released to Imaging: 10/26/2022 10:34:31 AM

#### OIL CONSERVATION DIVISION

1220 S. St Francis Drive Santa Fe, New Mexico 87505

Submit the original application to the Santa Fe office with one copy to the appropriate District Office.

APPLICATION 1	FOR SURFACE	COMMINGLING	(DIVERSE	OWNERSHIP)				
OPERATOR NAME: FAE II (	Operating, LLC							
OPERATOR ADDRESS: 11757 KG	ty Fwy, Ste. 1000, Ho	ouston, TX 77079						
APPLICATION TYPE:								
☐ Pool Commingling ☐ Lease Commingling	g ☐Pool and Lease Co	mmingling Off-Lease	Storage and Measur	rement (Only if not Surface	e Commingled)			
	State  Fede							
Is this an Amendment to existing Order								
Have the Bureau of Land Management ⊠Yes □No	(BLM) and State Land	d office (SLO) been not	tified in writing o	of the proposed comm	ingling			
Zits Line		DL COMMINGLIN						
	Please attach sheet	ts with the following in	ntormation		_			
(1) Pool Names and Codes	Gravities / BTU of Non-Commingled Production	Calculated Gravities / BTU of Commingled Production		Calculated Value of Commingled Production	Volumes			
10.00								
		_						
		1		_				
(2) Are any wells producing at top allowa	bles? Tyes TNo		<u> </u>					
(3) Has all interest owners been notified by the Measurement type: Metering [(5)] Will commingling decrease the value of the Measurement type: Metering [(5)]	y certified mail of the pro Other (Specify)		☐Yes ☐No.	ing should be approved				
		SE COMMINGLIN						
(1) Pool Name and Code. 76480 EUMO		ts with the following in	ntormation					
(1) Pool Name and Code. 76480 EUMC (2) Is all production from same source of								
(3) Has all interest owners been notified by certified mail of the proposed commingling?								
(4) Measurement type: Metering Other (Specify)								
	(C) POOL and	LEASE COMMIN	GLING					
	, ,	ts with the following in						
(1) Complete Sections A and E.								
(1		ORAGE and MEA						
(1) Is all production from same source of		ets with the following	intormation					
(2) Include proof of notice to all interest of								
(E) AI		RMATION (for all		pes)				
		ts with the following in	nformation					
<ul><li>(1) A schematic diagram of facility, included</li><li>(2) A plat with lease boundaries showing</li></ul>		ione Include lesse numbe	are if Federal or Str	ate lands are involved				
(3) Lease Names, Lease and Well Number		ions. merade lease numbe	as it i caciai oi su	ne lands are involved.				
I hereby certify that the information above is								
SIGNATURE: MBates  TYPE OR PRINT NAME Marshal	T	ITLE: Engineer	ing Tecl	DATE: 2/	0/2021			
TYPE OR PRINT NAME Marshal	1 Bates		TEL	EPHONE NO.: (832	) 241 - 8080			
F-MAIL ADDRESS: Marchell Q	EAGRAGE IS O	-00						

## fae∏operating

February 8, 2021

Mr. Dean McClure New Mexico Energy, Minerals and Natural Resources Department 1220 South St. Francis Drive Santa Fe, New Mexico 87505

Re:

Shell E State Com #1: API 30-025-04538 Shell E State Com #2: API 30-025-25773 [76480] Eumont; Yates-7 RVRS-Queen

Dear Mr. McClure:

FAE II Operating LLC, as operator, will be filing applications with the New Mexico Oil Conservation Division for approval of the aforementioned commingling project. After a review of internal records, this letter serves as notice that the operator and interest owners are identical for the wells listed above.

If you have any questions, please feel free to contact the undersigned phone at (832) 209-0809 or by email at rebecca@faenergyus.com.

Thank you for your attention to this matter.

Sincerely,

FAE II Operating, LLC

Rebecca Wing

Land

# Received by OCD: 10/26/2022 10:31:19 AM

## fae I Toperating

February 8, 2021

#### VIA ONLINE FILING

Mr. Dean McClure New Mexico Energy, Minerals and Natural Resources Department 1220 South St. Francis Drive Santa Fe, New Mexico 87505

Re: Application of FAE II Operating, LLC for Administrative Approval to Surface Commingle and Sell Gas Production from the Eumont Gas Pool for the Shell E State Com #2 well at the Shell E State Com #1 Tank Battery located in Lot 10, Sec. 6, T-21S, R-36E, Lea County, New Mexico

Dear Mr. McClure:

FAE II Operating LLC, OGRID: 329326, requests administrative approval for surface commingling of gas production for its Shell E State Com leases located in Section 6 of Township 21S, Range 36E as shown on the map in Exhibit A. The leases are also identified by outline and legend. Exhibit B offers further detail on the relevant leases and wells.

The attached battery diagrams, Exhibits C and D, are accurate schematics of the current facility and the proposed commingled facility, respectively. A new 2-inch gas flowline will be laid from the Shell E State Com #2 well and tie in to the gas sales meter at the Shell E State Com #1.

After a review of internal records, the interest owners are identical for the wells mentioned above. As such, notification to the interest owners will not be necessary.

This proposed commingling of production is in the interest of conservation and will not result in reduced royalty or improper measurement of production. If there are further questions concerning this application, please feel free to contact the undersigned by email at marshall@faenergyus.com or by telephone at (832) 241-8080.

Very truly yours,

mBates

**FAE II Operating, LLC** 

## fae I Toperating

#### Exhibit A - Lease Boundaries Map

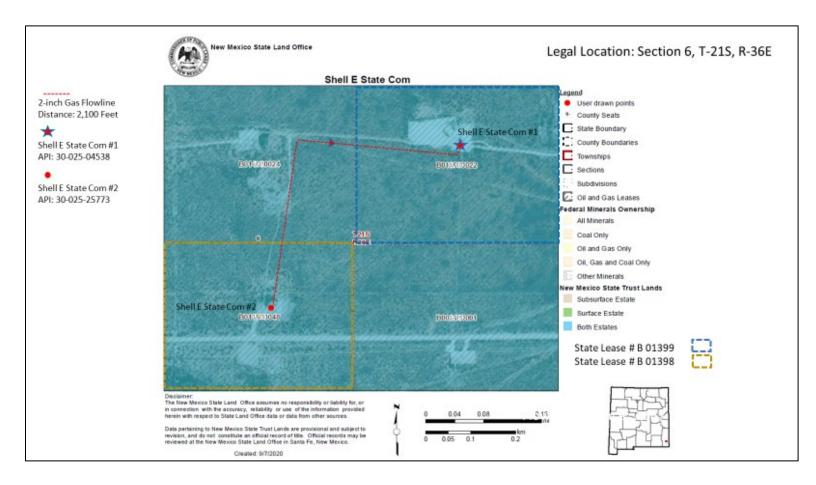
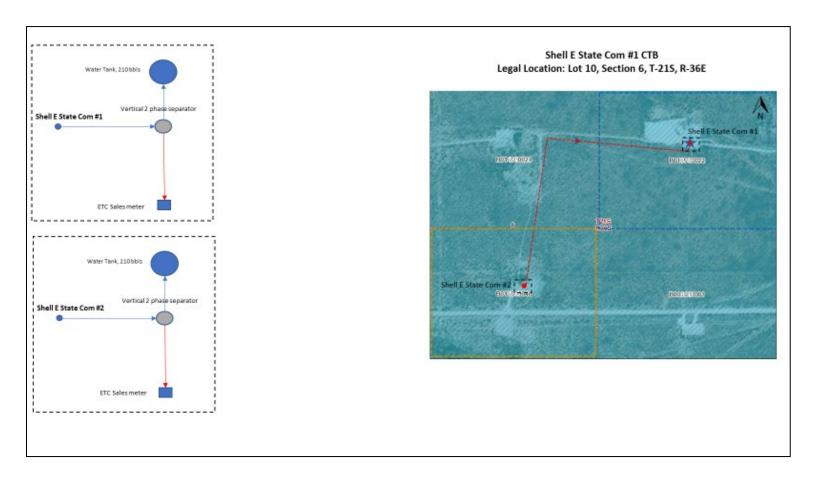


Exhibit B - Lease and Well Information

Well Name	State Lease No.	API#	Pool ID
Shell E State Com #1	B013990022	30-025-04538	76480 EUMONT; YATES-7 RVRS-QUEEN (GAS)
Shell E State Com #2	B013980048	30-025-25773	76480 EUMONT; YATES-7 RVRS-QUEEN (GAS)

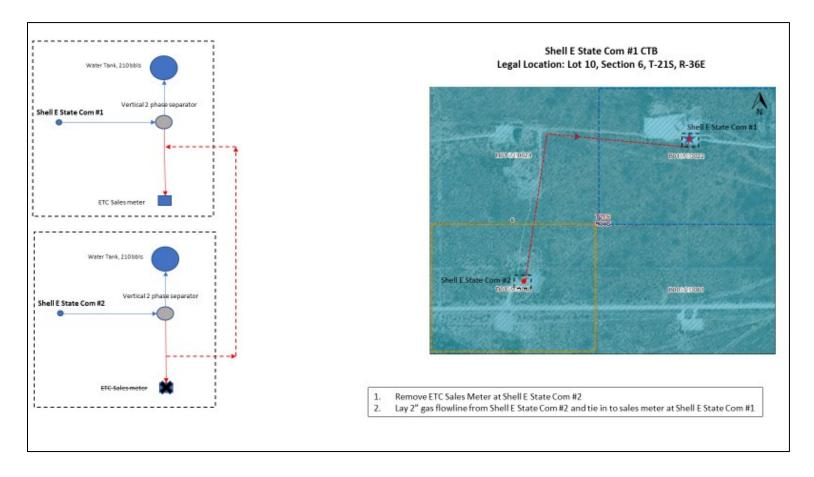
## fae∏operating

**Exhibit C – Current Facility Layout** 



# fae I Toperating

#### Exhibit D - Proposed Facility Layout



.... ILICHWALJ RE: surface commingling application CTB-984 Wednesday, October 26, 2022 10:20:00 AM image001.png

It is the Division's understanding that a permit is not required for the commingling project proposed in surface commingling application CTB-984. As such it is now rejected. If new information comes to light or the proposed project changes such that a commingling permit is required, Forty Acres will need to submit another commingling application at that time.

Petroleum Engineer, Oil Conservation Division

New Mexico Energy, Minerals and Natural Resources Department

(505) 469-8211

From: Brittney Storfa <bri>drittney@faenergyus.com>

Sent: Wednesday, October 26, 2022 10:17 AM

To: McClure, Dean, EMNRD < Dean. McClure@emnrd.nm.gov>

Cc: Wrinkle, Justin, EMNRD < Justin. Wrinkle@emnrd.nm.gov>

Subject: RE: [EXTERNAL] RE: surface commingling application CTB-984

Again, it looks like the previous submitter thought these wells were on separate leases. If you are saying they are on the same lease, I don't not see a need for the surface commingle as well. Thank you!

From: McClure, Dean, EMNRD < Dean.McClure@emnrd.nm.gov>

Sent: Wednesday, October 26, 2022 10:44 AM

To: Brittney Storfa < brittney@faenergyus.com>

Cc: Wrinkle, Justin, EMNRD < Justin.Wrinkle@emnrd.nm.gov>

Subject: RE: [EXTERNAL] RE: surface commingling application CTB-984

Based upon my review of this application, a commingling permit seems unnecessary for the proposed work.

This is based upon the following factors:

- . All wells produce from a common lease; "CA Yates, Seven Rivers, Queen NMSLO PUN 1092344"
- All wells produce from a common pool; "EUMONT; YATES-7 RVRS-QUEEN (GAS)"
- Production is proposed to be commingled and sold from a battery on lease; "Shell E State Com 1 CTB"

Please provide any relevant information that may not be clear from my initial review to demonstrate the reason for which the commingling application was submitted.

Dean McClure

Petroleum Engineer, Oil Conservation Division

New Mexico Energy, Minerals and Natural Resources Department

(505) 469-8211

From: Brittney Storfa < brittney@faenergyus.com>

Sent: Friday, May 20, 2022 12:41 PM

To: McClure, Dean, EMNRD < <u>Dean.McClure@state.nm.us</u>>

Subject: RE: [EXTERNAL] RE: surface commingling application CTB-984

Yes they are being allocated to the lease below

Thank you,

Brittney

From: McClure, Dean, EMNRD < Dean, McClure@state.nm.us>

Sent: Friday, May 20, 2022 1:17 PM

To: Brittney Storfa < brittney@faenergyus.com>

Subject: RE: [EXTERNAL] RE: surface commingling application CTB-984

Please confirm whether they are both being allocated to the following state CA or if not please confirm what "lease" the production from each is being allocated to:

UL or Q/Q S-T-R 9 10 11 12 13 14 6-21S-36E Lease

CA Yates-Seven Rivers-Queen NMSLO PUN 1092344

Dean McClure

Petroleum Engineer, Oil Conservation Division

New Mexico Energy, Minerals and Natural Resources Department

From: Brittney Storfa < brittney@faenergyus.com>

Sent: Friday, May 20, 2022 11:30 AM

To: McClure, Dean, EMNRD < Dean.McClure@state.nm.us>

Subject: RE: [EXTERNAL] RE: surface commingling application CTB-984

I believe we are planning to meter these wells.

It looks like they are the same pool but different state leases.

Thank you,

Brittney

From: McClure, Dean, EMNRD < Dean.McClure@state.nm.us>

Sent: Friday, May 20, 2022 12:14 PM

To: Brittney Storfa < brittney@faenergyus.com>

Subject: RE: [EXTERNAL] RE: surface commingling application CTB-984

Brittney

What allocation method is FAE proposing for this commingling project?

Further, presuming that I am correct that both these wells are producing from the same CA, ownership is identical, and they are producing from the same pool, then a commingling permit is not required for the commingling of these wells.

Dean McClure

Petroleum Engineer, Oil Conservation Division
New Mexico Energy, Minerals and Natural Resources Department
(505) 469-8211

From: Brittney Storfa <br/>
Sent: Wednesday, May 11, 2022 9:53 AM<br/>
To: McClure, Dean, EMNRD < Dean.McClure@state.nm.us>

Subject: [EXTERNAL] RE: surface commingling application CTB-984

#### CAUTION: This email originated outside of our organization. Exercise caution prior to clicking on links or opening attachments.

Dean

Attached is the SLO approved letter and signed checklist for the Shell E State Com 1 CTB. Please let me know if you need any additional information.

Thank you.

Brittney Storfa | Engineer

#### forty acres energy

11757 Katy Freeway, Suite 725 | Houston, TX 77079

- O <u>832.241.8080 (ext. 161)</u>
- C 406.860.9065
- E <u>brittney@faenergyus.com</u>

From: McClure, Dean, EMNRD < Dean.McClure@state.nm.us>

Sent: Wednesday, April 27, 2022 3:47 PM

To: Brittney Storfa <a href="mailto:style="mailto:rithey@faenergyus.com">rithey@faenergyus.com</a>

Subject: FW: surface commingling application CTB-984

Hello Brittney,

Please see the email below. I believe this is the last communication I have on record regarding surface commingling application CTB-984.

	0 0 11													
	Commingling Applications													
Admin	Annlicant	OGRID Number	ID	Request Number	Title	API	Allocation	Pending CA	C(4)	Infill	Status	Notes	Date	Folder
CTB-	FAE II	329326	18533	pDM2105432524	Shell				107		Under	Asking for	2/22/2021	file:///C:\Users\dmcclure\OneDrive%2520-
984	Operating,				E						Review	admin		%2520State%2520of%2520New%2520Mexico\NM%2520WORK\CTB\CTB984
	LLC				State							checklist,		
					Com							SLO		
					1							notification,		
					CTB							gas only		

Dean McClure

Petroleum Engineer, Oil Conservation Division

New Mexico Energy, Minerals and Natural Resources Department

(505) 469-8211

From: McClure, Dean, EMNRD
Sent: Tuesday, February 23, 2021 9:07 AM
To: Marshall Bates <a href="mailto:marshall@faenergyus.com">marshall@faenergyus.com</a>
Subject: surface commingling application CTB-984

Mr. Bates,

I am reviewing surface commingling application CTB-984 for the commingling project which involves the Shell E State Com 1 CTB operated by FAE II Operating, LLC (329326)

Please fill out the attached application checklist and submit.

Please note that the SLO will need to be notified of applications which involve state land regardless of whether ownership is identical.

Dean McClure

Petroleum Engineer, Oil Conservation Division
New Mexico Energy, Minerals and Natural Resources Department
(505) 469-8211



#### Stephanie Garcia Richard COMMISSIONER

## State of New Mexico Commissioner of Public Lands

310 OLD SANTA FE TRAIL P.O. BOX 1148 SANTA FE, NEW MEXICO 87504-1148 COMMISSIONER'S OFFICE

Phone (505) 827-5760 Fax (505) 827-5766 www.nmstatelands.org

April 28, 2022

FAE II Operating, LLC ATTN: David Schellstede 11757 Katy Fwy, Ste. 1000 Houston, TX 77079

Re:

Commingling and Off-Lease Storage Application

State Com A #5, API No. 30-25-31117 State Com A #6, API No. 30-25-37957 State Com A #8, API No. 30-25-38670

POOL: [76480] EUMONT; YATES-7 RVRS-QUEEN (GAS)

Lea County, NM

Dear Mr. Schellstede,

We have received your \$150 application fee and request for surface commingling for the above-captioned wells.

Since it appears that all the rules and regulations for the New Mexico Oil Conservation Division and the State Land Office have been compiled with and there will be no loss of revenue to the State of New Mexico as a result of your proposed operation, your request is hereby approved.

#### Our approval

- · is subject to approval from all relevant agencies,
- does not constitute the granting of any right-of-way or construction rights not granted by the lease instrument.

If you have any questions or if we may be if further assistance, please contact Commingling Manager Scott Dawson at 505.827.5791 or sdawson@slo.state.nm.us

Respectfully,

Stephanie Garcia Richard Commissioner of Public Lands

SGR/sd

cc: OCD-Leonard Lowe

OGMD and Units Reader Files



#### Stephanie Garcia Richard COMMISSIONER

## State of New Mexico Commissioner of Public Lands

310 OLD SANTA FE TRAIL P.O. BOX 1148 SANTA FE, NEW MEXICO 87504-1148 COMMISSIONER'S OFFICE

Phone (505) 827-5760 Fax (505) 827-5766 www.nmstatelands.org

April 28, 2022

FAE II Operating, LLC ATTN: David Schellstede 11757 Katy Fwy, Ste. 1000 Houston, TX 77079

Re:

Commingling and Off-Lease Storage Application

Shell E State Com #1, API No. 30-25-04538 Shell E State Com #2, API No. 30-25-25773

POOL: [76480] EUMONT; YATES-7 RVRS-QUEEN (GAS)

Lea County, NM

Dear Mr. Schellstede,

We have received your \$150 application fee and request for surface commingling for the above-captioned wells.

Since it appears that all the rules and regulations for the New Mexico Oil Conservation Division and the State Land Office have been compiled with and there will be no loss of revenue to the State of New Mexico as a result of your proposed operation, your request is hereby approved.

#### Our approval

- is subject to approval from all relevant agencies,
- does not constitute the granting of any right-of-way or construction rights not granted by the lease instrument.

If you have any questions or if we may be if further assistance, please contact Commingling Manager Scott Dawson at 505.827.5791 or sdawson@slo.state.nm.us

Respectfully,

Stephanie Garcia Richard

Commissioner of Public Lands

SGR/sd

cc:

OCD-Leonard Lowe

OGMD and Units Reader Files

District I
1625 N. French Dr., Hobbs, NM 88240
Phone: (575) 393-6161 Fax: (575) 393-0720 District II

811 S. First St., Artesia, NM 88210 Phone:(575) 748-1283 Fax:(575) 748-9720 District III

1000 Rio Brazos Rd., Aztec, NM 87410 Phone:(505) 334-6178 Fax:(505) 334-6170

1220 S. St Francis Dr., Santa Fe, NM 87505 Phone:(505) 476-3470 Fax:(505) 476-3462

**State of New Mexico Energy, Minerals and Natural Resources Oil Conservation Division** 1220 S. St Francis Dr. **Santa Fe, NM 87505** 

COMMENTS

Action 153890

#### **COMMENTS**

Operator:	OGRID:
FAE II Operating LLC	329326
11757 Katy Freeway, Suite 725	Action Number:
Houston, TX 77079	153890
	Action Type:
	[IM-SD] Admin Order Support Doc (ENG) (IM-AAO)

#### COMMENTS

Created By	Comment	Comment Date
dmcclure	Rejected under Action ID: 18533	10/26/2022

District I
1625 N. French Dr., Hobbs, NM 88240
Phone: (575) 393-6161 Fax: (575) 393-0720

District II 811 S. First St., Artesia, NM 88210 Phone: (575) 748-1283 Fax: (575) 748-9720

District III 1000 Rio Brazos Rd., Aztec, NM 87410 Phone:(505) 334-6178 Fax:(505) 334-6170

1220 S. St Francis Dr., Santa Fe, NM 87505 Phone:(505) 476-3470 Fax:(505) 476-3462

**State of New Mexico Energy, Minerals and Natural Resources Oil Conservation Division** 1220 S. St Francis Dr. **Santa Fe, NM 87505** 

CONDITIONS

Action 153890

#### **CONDITIONS**

Operator:	OGRID:
FAE II Operating LLC	329326
11757 Katy Freeway, Suite 725	Action Number:
Houston, TX 77079	153890
	Action Type:
	[IM-SD] Admin Order Support Doc (ENG) (IM-AAO)

#### CONDITIONS

Created By	Condition	Condition Date
dmcclure	None	10/26/2022