Protested SWD Application

By NMSLO; received 9/13/2023

From: Gebremichael, Million, EMNRD

To: Nate Alleman

Cc: McMillan, Michael A.; McClure, Dean, EMNRD; Goetze, Phillip, EMNRD; Tremaine, Jesse, EMNRD; Harris, Anthony,

<u>EMNRD</u>

Subject: Notification of Protest for application to Inject: O"Brien SWD State #1, Jameis SWD State #1, Juice SWD State

#1,Toretta SWD State #1

Date: Wednesday, September 27, 2023 10:10:00 AM

Attachments: <u>image001.png</u>

Mr. Alleman,

The OCD was notified by New Mexico State Land Office (NMSLO) that it is protesting the following administrative applications of Pilot Water Solutions SWD LLC (Pilot Water Solutions) for produced water disposal in Lea County, NM:

- 1. O'Brien SWD State #1, Located in 384' FSL & 407' FWL in Section 5 T19S R37E
- 2. Jameis SWD State #1, Located in 1,429' FSL & 458' FEL in Section 7 T19S R37E
- 3. Juice SWD State #1, Located in 497' FNL & 771' FWL in Section 7 T19S R37E
- 4. Toretta SWD State #1, Located 545' FNL & 2,510' FEL in Section 17 T19S R37E

NMSLO is identified as an affected person for the referenced applications. For these applications to proceed, Pilot Water Solutions has two options; either resolve the matter with the protesting party or to go to a hearing before the Division. If the protest is withdrawn, then the applications could be processed administratively. Meanwhile, OCD will retain your applications until a resolution is reached on the status of the submittals. If you have any questions, please don't hesitate to reach out to UIC group.

Thanks,

Million Gebremichael

Petroleum Specialist- A
Oil Conservation Division
1220 South St. Francis Drive
Santa Fe, New Mexico 87505

Cell: 505-4791137





September 7, 2023

Energy, Minerals & Natural Resources Department Oil Conservation Division Attention: Phillip Goetze, P.G. 1220 South St. Francis Drive Santa Fe, New Mexico 87505

Re: C108-Application for Authorization to Inject:

Pilot Water Solutions SWD LLC
O'Brien SWD State #1
384' FSL & 407' FWL in Section 5 T19S R37E

Pilot Water Solutions SWD LLC
Jameis SWD State #1
1,429' FSL & 458' FEL in Section 7 T19S R37E
Pilot Water Solutions SWD LLC
Cannon SWD State #1
2,363' FNL & 1,271' FEL in Section 9 T19S R37E

All applications are in Lea County New Mexico.

Engineering Unit,

Apache Corporation hereby gives notice of its intent to protest the referenced 6 applications. Should a formal hearing be called Apache Corporation will appear and present any relevant evidence and testimony in support of our position. By copy of this letter the applicant is being notified of our intent.

Thank you for your assistance, and if you need additional information, please contact me via email at: dean.gaines@apachecorp.com or direct at: (432) 818-1803.

Pilot Water Solutions SWD LLC Juice SWD State #1

497' FNL & 771' FWL in Section 7 T19S R37E

Pilot Water Solutions SWD LLC Toretta SWD State #1 545' FNL & 2,510' FEL in Section 17 T19S R37E

Pilot Water Solutions SWD LLC Burrrow State SWD #1 458' FNL & 1,612' FWL in Section 5 T19S R37E

Sincerely,

Dean Gaines

EH&S Sr. Advisor-Regulatory

CC: nate.alleman@aceadvisors.com



August 30, 2023

Subject: Pilot Water Solutions SWD LLC

Notice of Application for Authorization to Inject

O'Brien SWD State #1

Dear Sir or Madam,

Pilot Water Solutions SWD LLC (Pilot) is applying for administrative approval of an Application for Authorization to Inject (Form C-108) for their proposed O'Brien SWD State #1. Per New Mexico Oil Conservation Division (NMOCD) requirements, you are being notified of the application as an Affected Person and are being provided with a copy of the application for review.

Applicant Name:

Pilot Water Solutions SWD LLC

Operator Address:

20 Greenway Plaza, Suite 200, Houston, TX 77046

Well Name:

O'Brien SWD State #1

Location:

384' FSL & 407' FWL in Section 5 T19S R37E in Lea County, NM

Injection Formation: San Andres

Injection Type:

Commercial Disposal

Objections or requests for hearing must be filed with NMOCD within fifteen (15) days of receipt. Any objection or request for hearing should be mailed to the Oil Conservation Division, 1220 South St. Francis Dr., Santa Fe, New Mexico 87505.

Questions regarding this application or the included materials can be directed to Nate Alleman (Pilot Regulatory Advisor Contractor) via telephone at 918-237-0559 or via email at nate.alleman@aceadvisors.com.

Sincerely,

Nate Alleman

Chief Regulatory Advisor

Ace Energy Advisors

Operator - Pilot Water Solutions SWD LLC Lease/Well Name & Number - O'Brien SWD State #1 Legal Location - 384' FSL & 407' FWL - Unit M - Section 5 T19S R37E - Lea County

Casing Data

Casing String	Hole Size (in)	Casing Size	Gasing Depth (ft)	Sacks Cement (sx)	Top of Cement (ft)	Method Determined
	CONTRACTOR OF THE PROPERTY OF	13-3/8	1.458	2.285.3	0	Circulation
Surface	17-1/2	9-5/8	5,555	1.658.2	0	Circulation
Production	12-1/4	9-5/6	0,000	1,000		

Tubing: 5-1/2" fiberglass-coated tubing set at 4,312'

Packer: Weatherford AS1X Stainless 9-5/8" X 5-1/2" set at 4,312'

Geology Data

Injection Formation Name - San Andres	2023
Pool Name - SWD; San Andres	
Pool Code - 96121	SEP
Injection Interval - Cased-hole injection between 4,312' - 5,555'	ران ال
Drilling Purpose - New drill for injection	
Other Perforated Intervals: No other perforated intervals exist.	ؿ
Overlying Oil and Gas Zones:	ထ

- Yates (2,707')
- 7 Rivers (2,969')
- Queen (3,495')
- Grayburg (3,774')

Underlying Oil and Gas Zones - None

Geologic Description of Injection Interval - The proposed injection interval is located in the San Andres formation between the depths of 4,312 and 5,555 feet. The San Andres formation consists of an interbedded carbonate sequence composed of limestone and dolomite. These cycles tend to be mappable within the San Andres and are differentiated by sections of either very high or very low porosity and permeability development. Upper and lower confinement will be provided by tight carbonate facies present within San Andres that occur above and below the porous injection interval. The upper confining interval occurs at the top of the San Andres formation, directly underlying the Grayburg formation, and ranges from 125' – 150' net thickness based on a review of nearby open-hole geophysical logs. The lower confining interval occurs at the bottom of the San Andres formation, directly overlying the Glorieta formation, and ranges from 150' - 200' net thickness based on a review of nearby open-hole geophysical logs.

The base of the lowermost Underground Source of Drinking Water (USDW), identified as the top of the first anhydrite, was determined to occur at the top of the Rustler formation at a depth of 1,433'. Water wells in the area are drilled to a depth of approximately 100' – 200'.

Operational Data

Proposed Maximum Injection Rate: 25,000 BWPD Proposed Average Injection Rate: 15,000 BWPD

Proposed Maximum Injection Pressure: 862 psi (surface)
Proposed Average Injection Pressure: 500-600 psi (surface

T. Rustler (base of lowermost USDW)

1,4331

Pilot Water Solutions SWD LLC

O'Brien SWD State #1 Wellbore Diagram

Surface Casing

Casing Size (in): 13-3/8 Casing Weight (lb/ft): 68

Casing Grade: L-80 BTC
Casing Depth (ft): 1,458
Hole Depth (ft): 1,468
Hole Size (in): 17-½

Top of Cement (ft): 0 (circulation)

Sks Cement: 2,285.3

Production Casing

Casing Size (in): 9-5/8
Casing Weight (lb/ft): 53.5
Casing Grade: L-80 BTC
Casing Depth (ft): 5,555
Hole Depth (ft): 5,565
Hole Size (in): 12-1/4
Top of Cement (ft): 0 (circulation)

Sks Cement:

1,658.2

Tubing

Tubing Size (in): 5-1/2
Tubing Weight (lb/ft): 14
Tubing Grade: J-55 BTC
Tubing Depth (ft): 4,312

Packer Type: Weatherford AS1X Stainless

Packer Depth (ft): 4,312

Injection Interval

Formation: San Andres

Top (ft): 4,312 Bottom (ft): 5,555

Cased or Open-Hole: Cased

T. Grayburg 3,774' T. San Andres 4,312'

Injection Interval:

- San Andres Formation
- 4,312' -- 5,555'

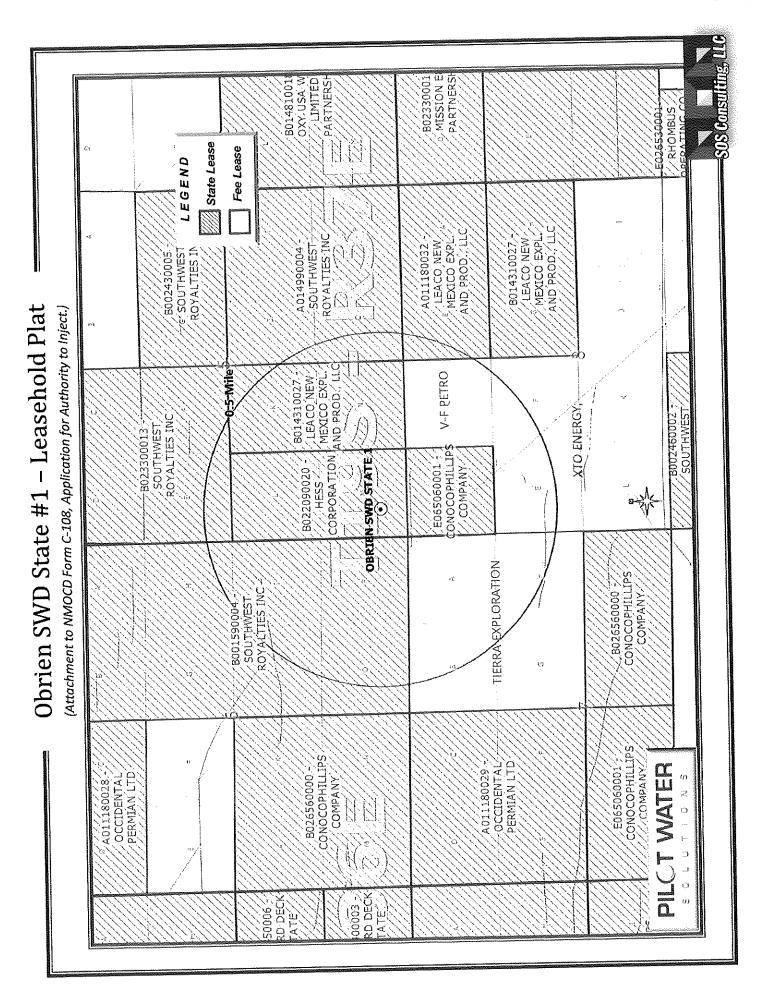
B. San Andres

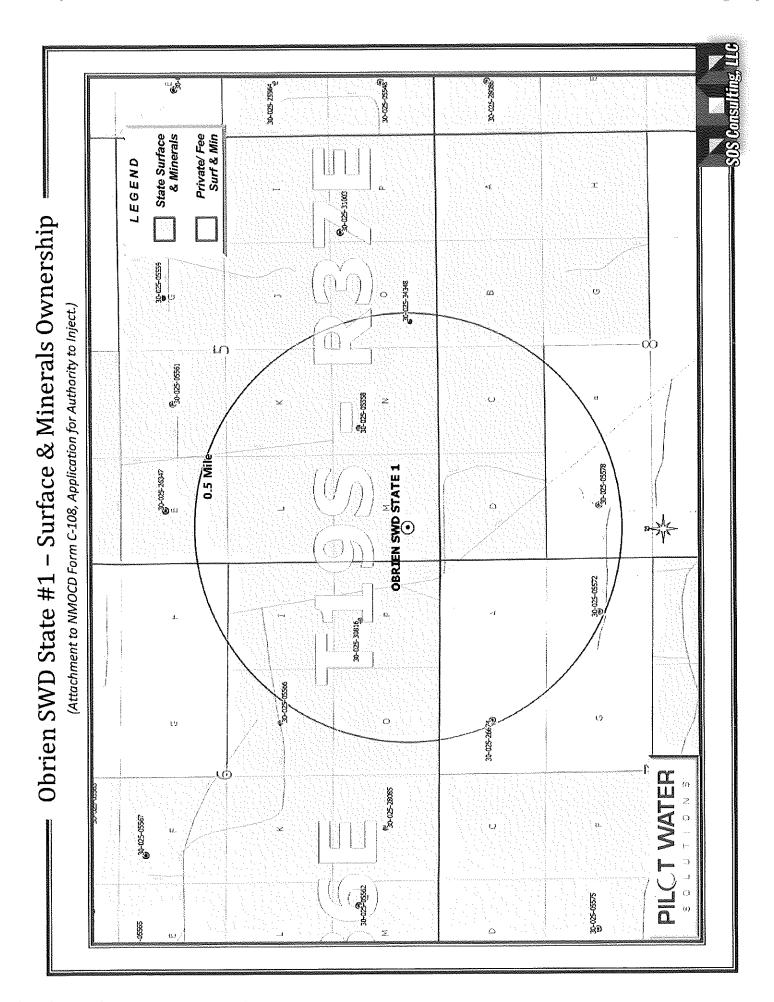
5,555'

Total Depth: 5,565' PBTD: 5,555'

Note: Listed depths and cement volumes are approximates based on available information.

NOT TO SCALE







September 1, 2023

Subject: Pilot Water Solutions SWD LLC

Notice of Application for Authorization to Inject

Juice SWD State #1

Dear Sir or Madam.

Pilot Water Solutions SWD LLC (Pilot) is applying for administrative approval of an Application for Authorization to Inject (Form C-108) for their proposed Juice SWD State #1. Per New Mexico Oil Conservation Division (NMOCD) requirements, you are being notified of the application as an Affected Person and are being provided with a copy of the application for review.

Applicant Name:

Pilot Water Solutions SWD LLC

Operator Address:

20 Greenway Plaza, Suite 200, Houston, TX 77046

Well Name:

Juice SWD State #1

Legal Location:

497' FNL & 771' FWL in Section 7 T19S R37E, in Lea County, NM

Injection Formation: San Andres

Injection Type:

Commercial Disposal

Objections or requests for hearing must be filed with NMOCD within fifteen (15) days of receipt. Any objection or request for hearing should be mailed to the Oil Conservation Division, 1220 South St. Francis Dr., Santa Fe, New Mexico 87505.

Questions regarding this application or the included materials can be directed to Nate Alleman (Pilot Regulatory Advisor Contractor) via telephone at 918-237-0559 or via email at nate.alleman@aceadvisors.com.

Sincerely,

Nate Alleman

Chief Regulatory Advisor

Ace Energy Advisors

Operator - Pilot Water Solutions SWD LLC Lease/Well Name & Number - Juice SWD State #1 Legal Location - 497' FNL & 771' FWL - Unit D - Section 7 T19S R37E - Lea County

Casing Data

Casing String	Hole Size (in)	Casing Size (in)	Casing Depth (ft)	Sacks Cement (sx)	50 V G 50 50 G G G G G G G G G G G G G G G G	Method Determined
Surface	17-1/2	13-3/8	1,448	2,269.6	0	Circulation
Production	12-1/4	9-5/8	5,510	1,644.7	0	Circulation

Tubing: 5-1/2" fiberglass-coated tubing set at 4,408'

Packer: Weatherford AS1X Stainless 9-5/8" X 5-1/2" set 4,408'

Geology Data

Injection Formation Name - San Andres

Pool Name - SWD; San Andres

Pool Code - 96121 Injection Interval - Cased-hole injection between 4,408' - 5,510' Drilling Purpose - New drill for injection Other Perforated Intervals: No other perforated intervals exist.

Overlying Oil and Gas Zones:

- Yates (2,729')
- 7 Rivers (3,006')
- Queen (3,586')
- Grayburg (3,969')

Underlying Oil and Gas Zones - None

Geologic Description of Injection Interval - The proposed injection interval is located in the San Andres formation between the depths of 4,408 and 5,510 feet. The San Andres formation consists of an interbedded carbonate sequence composed of limestone and dolomite. These cycles tend to be mappable within the San Andres and are differentiated by sections of either very high or very low porosity and permeability development. Upper and lower confinement will be provided by tight carbonate facies present within San Andres that occur above and below the porous injection interval. The upper confining interval occurs at the top of the San Andres formation, directly underlying the Grayburg formation, and ranges from 125' - 150' net thickness based on a review of nearby open-hole geophysical logs. The lower confining interval occurs at the bottom of the San Andres formation, directly overlying the Glorieta formation, and ranges from 150' - 200' net thickness based on a review of nearby open-hole geophysical logs.

The base of the lowermost Underground Source of Drinking Water (USDW), identified as the top of the first anhydrite, was determined to occur at the top of the Rustler formation at a depth of 1,423'. Water wells in the area are drilled to a depth of approximately 95' - 143'.

Operational Data

Proposed Maximum Injection Rate: 25,000 BWPD Proposed Average Injection Rate: 15,000 BWPD

Proposed Maximum Injection Pressure: 882 psi (surface) Proposed Average Injection Pressure: 500-600 psi (surface

Released to Imaging: 9/29/2023 10:34:06 AM

ö

T. Rustler (base of lowermost USDW)

1,423'

T. Grayburg

3.969'

Pilot Water Solutions SWD LLC

Juice SWD State #1 **Wellbore Diagram**

Surface Casing

13-3/8 Casing Size (in): Casing Weight (lb/ft): 68

Casing Grade: Casing Depth (ft):

L-80 BTC 1,448 1,458

17-1/2

Hole Depth (ft): Hole Size (in): Top of Cement (ft):

0 (circulation)

Sks Cement:

2,269.6

Production Casing

Casing Size (in): 9-5/8 Casing Weight (lb/ft): 53.5 Casing Grade: L-80 BTC Casing Depth (ft): 5,510 5,520

Hole Depth (ft): Hole Size (in): Top of Cement (ft):

12-1/4 0 (circulation)

Sks Cement:

1,644.7

Tubing

Tubing Size (in): 5-1/2 Tubing Weight (lb/ft): 14 Tubing Grade: J-55 BTC Tubing Depth (ft): 4,408

Packer Type: Weatherford AS1X Stainless

Packer Depth (ft): 4,408

Injection Interval

Formation: San Andres

Top (ft): 4,408 Bottom (ft): 5,510

Cased or Open-Hole: Cased

T. San Andres 4,408' Injection Interval: · San Andres Formation · 4,408' - 5,510'

B. San Andres

5,510'

Total Depth: 5,520' PBTD: 5,510'

Note: Listed depths and cement volumes are approximates based on available information.

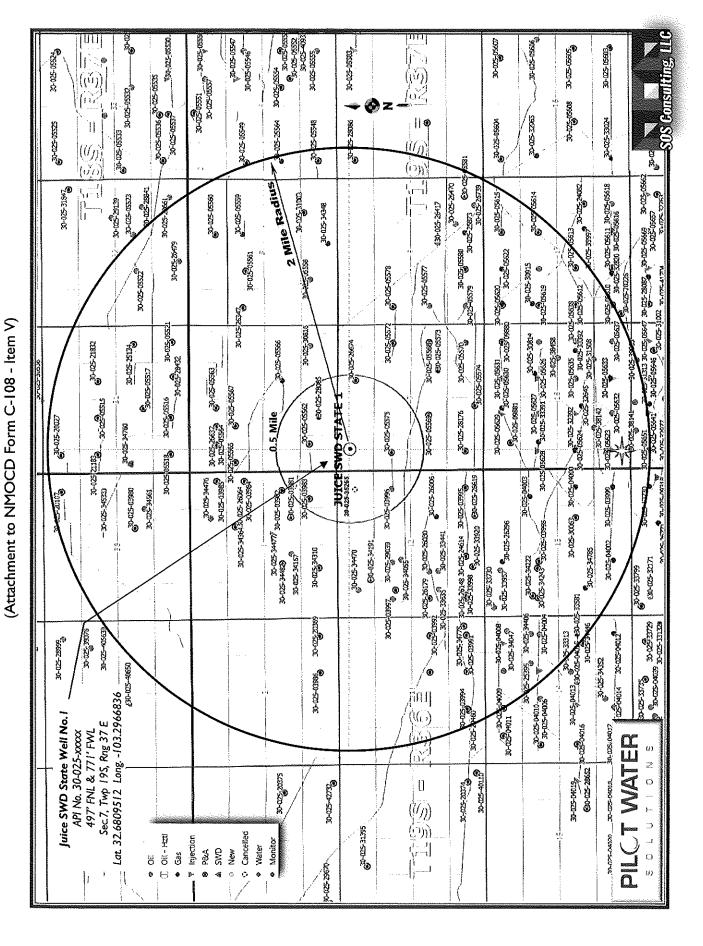
NOT TO SCALE

Juice SWD State #1 - Leasehold Plat

(Attachment to NMOCD Form C-108, Application for Authority to Inject.)

ROYALTIES INCOM MEXICO /LEACO AND PRO 801431 ROYALTIES MI SOUTHWEST B002460002 SOUTHWEST B023300013 PHOUSTON RANCH # SUPPOSSET AL 30-025-05577 CORPORATION ONOCOPHILIT XTO ENERGY, OTHERS State Lease Fee Lease COMPANY 8022090020 E06506000 EGEND VEESS AMERADAS-0550 CONOCOPHILIPS ROYALTIES INC SOUTHWEST B001590004 -\$\$¢\$≠\$₹ ∭IERRA EXPL COMPANY Sport (1573) B026560000 0.5 Mile CONOCOPHILLIPS 30-025-65567 CONOCOPHILLIPS CONOCOPHILLIPS EVF PETROLEUMF OCCIDENTAL PERMIAN L'TD PERMIANLID OCCIDENTAL 8026560000 A011180029 E065060001 COMPANY COMPANY DICE SWD STATE ENDURO 39-05-28175 32-025-05565 MILLARD DECK MILLA RD DEC B010400003 8015850006 **以** BY TE CONOCOPHILLIPS ERGY B102330000 COMPANY 30-025-25006 COCCIDENTAL JOUGS 305 VIERSEN OIL & ROYALTIES IN SOUTHWEST B101640002 B002430005 GAS CO PERMIAN LTD AND PROD., LLC 30-025-34482 530-025-25039 MEXICO EXPL 8015850008 n VIERSEN OIL & 2 B102330001 C ROYALTIES INC VIERSEN OIL & SOUTHWEST 8002430005 BI01640003 O

Juice SWD State Well No.1 - Area of Review - 2 Miles





RECEIVED Apache Corp

AUG 29 2023

August 23, 2023

Permian-Midland Regulatory

Subject:

Pilot Water Solutions SWD LLC

Notice of Application for Authorization to Inject

Jameis SWD State #1

Dear Sir or Madam,

Pilot Water Solutions SWD LLC (Pilot) is applying for administrative approval of an Application for Authorization to Inject (Form C-108) for their proposed Jameis SWD State #1. Per New Mexico Oil Conservation Division (NMOCD) requirements, you are being notified of the application as an Affected Person and are being provided with a copy of the application for review.

Applicant Name:

Pilot Water Solutions SWD LLC

Operator Address:

20 Greenway Plaza, Suite 200, Houston, TX 77046

Well Name:

Jameis SWD State #1

Location:

1,429' FSL & 458' FEL in Section 7 T19S R37E, in Lea County, NM

Injection Formation: San Andres

Injection Type:

Commercial Disposal

Objections or requests for hearing must be filed with NMOCD within fifteen (15) days of receipt. Any objection or request for hearing should be mailed to the Oil Conservation Division, 1220 South St. Francis Dr., Santa Fe, New Mexico 87505.

Questions regarding this application or the included materials can be directed to Nate Alleman (Pilot Regulatory Advisor Contractor) via telephone at 918-237-0559 or via email at nate.alleman@aceadvisors.com.

Sincerely,

Nate Alleman

Chief Regulatory Advisor

Ace Energy Advisors

Operator - Pilot Water Solutions SWD LLC
Lease/Well Name & Number - Jameis SWD State #1
Legal Location - 1,429' FSL & 458' FEL - Unit I – Section 7 T19S R37E – Lea County

Casing Data

Casing String	Hole Size (in)	Casing Size (in)	Casing Depth (ft)	Sacks Cement (sx)	Top of Cement (ft)	Method Determined
Surface	17-1/2	13-3/8	1,418	2,222.6	0	Circulation
Production	12-1/4	9-5/8	5,496	1,640.6	0	Circulation

Tubing: 5-1/2" fiberglass-coated tubing set at 4,257'

Packer: Weatherford AS1X Stainless 9-5/8" X 5-1/2" set 4,257'

Geology Data

Injection Formation Name - San Andres

Pool Name - SWD; San Andres

Pool Code - 96121

Injection Interval - Cased-hole injection between 4,257' - 5,496'

Drilling Purpose - New drill for injection

Other Perforated Intervals: No other perforated intervals exist.

Overlying Oil and Gas Zones:

- Yates (2,668')
- 7 Rivers (2,928')
- Queen (3,441')
- Grayburg (3,776')

Underlying Oil and Gas Zones - None

Geologic Description of Injection Interval - The proposed injection interval is located in the San Andres formation between the depths of 4,257 and 5,496 feet. The San Andres formation consists of an interbedded carbonate sequence composed of limestone and dolomite. These cycles tend to be mappable within the San Andres and are differentiated by sections of either very high or very low porosity and permeability development. Upper and lower confinement will be provided by tight carbonate facies present within San Andres that occur above and below the porous injection interval. The upper confining interval occurs at the top of the San Andres formation, directly underlying the Grayburg formation, and ranges from 125' – 150' net thickness based on a review of nearby open-hole geophysical logs. The lower confining interval occurs at the bottom of the San Andres formation, directly overlying the Glorieta formation, and ranges from 150' - 200' net thickness based on a review of nearby open-hole geophysical logs.

The base of the lowermost Underground Source of Drinking Water (USDW), identified as the top of the first anhydrite, was determined to occur at the top of the Rustler formation at a depth of 1,393'. Water wells in the area are drilled to a depth of approximately 95' – 143'.

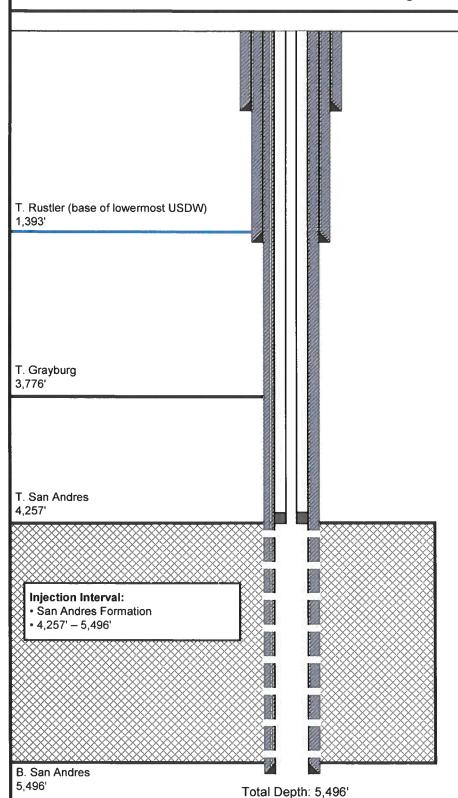
Operational Data

Proposed Maximum Injection Rate: 25,000 BWPD **Proposed Average Injection Rate:** 15,000 BWPD

Proposed Maximum Injection Pressure: 851 psi (surface)
Proposed Average Injection Pressure: 500-600 psi (surface

Pilot Water Solutions SWD LLC

Jameis SWD State #1
Wellbore Diagram



PBTD: 5,506'

Surface Casing

Casing Size (in): 13-3/8
Casing Weight (lb/ft): 68
Casing Grade: L-80 BTC
Casing Depth (ft): 1,418
Hole Depth (ft): 1,428
Hole Size (in): 17-½

Top of Cement (ft): 0 (circulation) **Sks Cement:** 2,222.6

Production Casing

Casing Size (in): 9-5/8
Casing Weight (lb/ft): 53.5
Casing Grade: L-80 BTC
Casing Depth (ft): 5,496
Hole Depth (ft): 5,506
Hole Size (in): 12-1/4
Top of Cement (ft): 0 (circulation)

Sks Cement: 1,640.6

Tubing

Tubing Size (in): 5-1/2
Tubing Weight (lb/ft): 14
Tubing Grade: J-55 BTC
Tubing Depth (ft): 4,257

Packer Type: Weatherford AS1X Stainless

Packer Depth (ft): 4,257

Injection Interval

Formation: San Andres

Top (ft): 4,257 Bottom (ft): 5,496

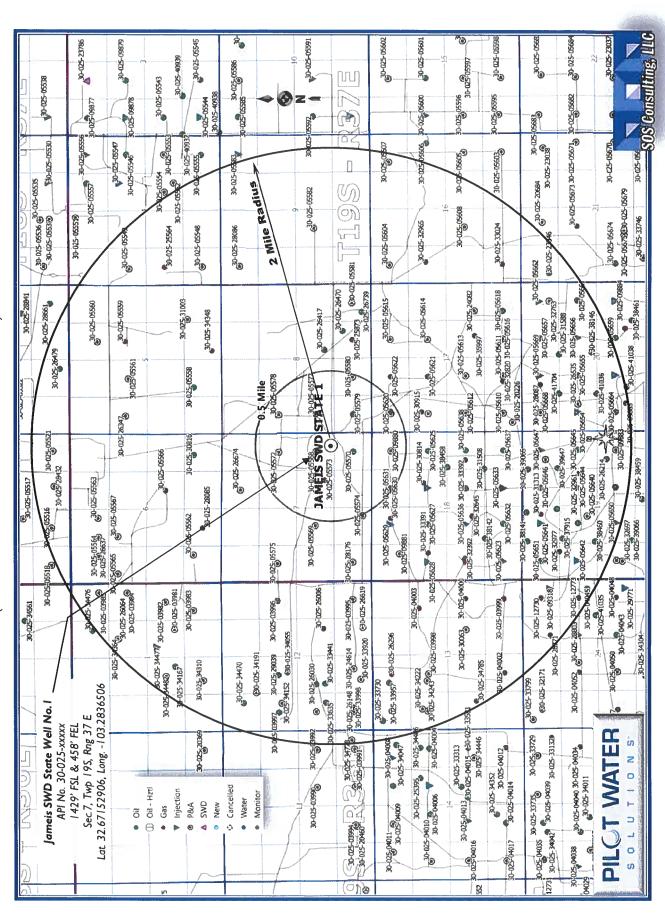
Cased or Open-Hole: Cased

Note: Listed depths and cement volumes are approximates based on available information.

NOT TO SCALE

Jameis SWD State Well No.1 - Area of Review - 2 Miles

(Attachment to NMOCD Form C-108 - Item V)







AUG Z 9 ZUZS

Permian-Midland Regulatory : ...

August 23, 2023

Subject:

Pilot Water Solutions SWD LLC

Notice of Application for Authorization to Inject

Toretta SWD State #1

Dear Sir or Madam,

Pilot Water Solutions SWD LLC (Pilot) is applying for administrative approval of an Application for Authorization to Inject (Form C-108) for their proposed Toretta SWD State #1. Per New Mexico Oil Conservation Division (NMOCD) requirements, you are being notified of the application as an Affected Person and are being provided with a copy of the application for review.

Applicant Name:

Pilot Water Solutions SWD LLC

Operator Address:

20 Greenway Plaza, Suite 200, Houston, TX 77046

Well Name:

Toretta SWD State #1

Legal Location:

545' FNL & 2,510' FEL, Section 17 T19S R37E, in Lea County, NM

Injection Formation: San Andres

Injection Type:

Commercial Disposal

Objections or requests for hearing must be filed with NMOCD within fifteen (15) days of receipt. Any objection or request for hearing should be mailed to the Oil Conservation Division, 1220 South St. Francis Dr., Santa Fe, New Mexico 87505.

Questions regarding this application or the included materials can be directed to Nate Alleman (Pilot Regulatory Advisor Contractor) via telephone at 918-237-0559 or via email at nate.alleman@aceadvisors.com.

Sincerely,

Chief Regulatory Advisor Ace Energy Advisors

Operator - Pilot Water Solutions SWD LLC
Lease/Well Name & Number - Toretta SWD State #1
Legal Location - 545' FNL & 2,510' FEL - Unit B - Section 17 T19S R37E - Lea County

Casing Data

Casing String	Hole Size (in)	Casing Size (in)	Casing Depth (ft)	Sacks Cement (sx)	Top of Cement (ft)	Method Determined	
Surface	17-1/2	13-3/8	1,420	2,225.7	0	Circulation	
Production	12-1/4	9-5/8	5,484	1,637	0	Circulation	

Tubing: 5-1/2" fiberglass-coated tubing set at 4,183'

Packer: Weatherford AS1X Stainless 9-5/8" X 5-1/2" set at 4,183'

Geology Data

Injection Formation Name - San Andres

Pool Name - SWD; San Andres

Pool Code - 96121

Injection Interval - Cased-hole injection between 4,183' - 5'484'

Drilling Purpose - New drill for injection

Other Perforated Intervals: No other perforated intervals exist.

Overlying Oil and Gas Zones:

- Yates (2,682')
- 7 Rivers (2,956')
- Queen (3,393')
- Grayburg (3,708)

Underlying Oil and Gas Zones - None

Geologic Description of Injection Interval - The proposed injection interval is located in the San Andres formation between the depths of 4,183 and 5,484 feet. The San Andres formation consists of an interbedded carbonate sequence composed of limestone and dolomite. These cycles tend to be mappable within the San Andres and are differentiated by sections of either very high or very low porosity and permeability development. Upper and lower confinement will be provided by tight carbonate facies present within San Andres that occur above and below the porous injection interval. The upper confining interval occurs at the top of the San Andres formation, directly underlying the Grayburg formation, and ranges from 125' – 150' net thickness based on a review of nearby open-hole geophysical logs. The lower confining interval occurs at the bottom of the San Andres formation, directly overlying the Glorieta formation, and ranges from 150' - 200' net thickness based on a review of nearby open-hole geophysical logs.

The base of the lowermost Underground Source of Drinking Water (USDW), identified as the top of the first anhydrite, was determined to occur at the top of the Rustler formation at a depth of 1,395'. Water wells in the area are drilled to a depth of approximately 90' – 150'.

Operational Data


Proposed Maximum Injection Rate: 25,000 BWPD Proposed Average Injection Rate: 15,000 BWPD

Proposed Maximum Injection Pressure: 837 psi (surface)
Proposed Average Injection Pressure: 500-600 psi (surface)

Released to Imaging: 9/29/2023 10:34:06 AM

Toretta SWD State Well No.1 - Area of Review - 2 Miles

(Attachment to NMOCD Form C-108 - Item V)



THURSDAY, AUGUST 24, 2023

LEGAL

LEGAL

LEGAL NOTICE August 24, 2023

Pilot Water Solutions SWD LLC, 20 Greenway Plaza, Suite 200, Houston, TX 77046, is filing Form C-108 (Application for Authorization to Inject) with the New Mexico Oil Conservation Division seeking administrative approval for commercial saltwater injection into its Cannon SWD State #1. This will be a new well located 2,363' FNL & 1,271' FEL in Section 9 Township 19S Range 37E in Lea County, New Mexico. The purpose of the well is to inject produced water from permitted oil and gas wells in the area for commercial disposal into the San Andres formation at depths of 4,237' – 5,568' at a maximum surface injection pressure of 847 psi and a maximum injection rate of 25,000 barrels of water per day.

Objections or requests for hearing must be filed with the New Mexico Oil Conservation Division within fifteen (15) days. Any objection or request for hearing should be mailed to the Oil Conservation Division, 1220 South St. Francis Dr., Santa Fe, New Mexico 87505. Additional information may be obtained by contacting the operator contact, David Grounds, at 713-307-8752.

#00281927

LEGAL LEGAL

LEGAL NOTICE August 24, 2023

Pilot Water Solutions SWD LLC, 20 Greenway Plaza, Suite 200, Houston, TX 77046, is filing Form C-108 (Application for Authorization to Inject) with the New Mexico Oil Conservation Division seeking administrative approval for commercial saltwater injection into its Burrow SWD State #1. This will be a new well located 458' FNL & 1,612' FWL Section 5 Township 19S Range 37E in Lea County, New Mexico. The purpose of the well is to inject produced water from permitted oil and gas wells in the area for commercial disposal into the San Andres formation at depths of 4,330' – 5,629' at a maximum surface injection pressure of 866 psi and a maximum injection rate of 25,000 barrels of water per day.

Objections or requests for hearing must be filed with the New Mexico Oil Conservation Division within fifteen (15) days. Any objection or request for hearing should be mailed to the Oil Conservation Division, 1220 South St. Francis Dr., Santa Fe, New Mexico 87505. Additional information may be obtained by contacting the operator contact, David Grounds, at 713-307-8752.

#00281925

District I
1625 N. French Dr., Hobbs, NM 88240
Phone: (575) 393-6161 Fax: (575) 393-0720

District II 811 S. First St., Artesia, NM 88210 Phone:(575) 748-1283 Fax:(575) 748-9720

District III 1000 Rio Brazos Rd., Aztec, NM 87410 Phone:(505) 334-6178 Fax:(505) 334-6170

1220 S. St Francis Dr., Santa Fe, NM 87505 Phone:(505) 476-3470 Fax:(505) 476-3462

State of New Mexico Energy, Minerals and Natural Resources Oil Conservation Division 1220 S. St Francis Dr. **Santa Fe, NM 87505**

CONDITIONS

Action 270631

CONDITIONS

Operator:	OGRID:
Pilot Water Solutions SWD LLC	331374
20 Greenway Plaza, Suite 200	Action Number:
Houston, TX 77046	270631
	Action Type:
	[IM-SD] Admin Order Support Doc (ENG) (IM-AAO)

CONDITIONS

Created	Ву	Condition	Condition Date
mgebr	remichael	None	9/29/2023