# BEFORE THE OIL CONSERVATION DIVISION EXAMINER HEARING NOVEMBER 04, 2021

**CASE NO. 22253** 

TOSTADA 7 STATE COM #601H-602H WELL

## **LEA COUNTY, NEW MEXICO**



#### STATE OF NEW MEXICO ENERGY, MINERALS AND NATURAL RESOURCES DEPARTMENT OIL CONSERVATION DIVISION

APPLICATION OF CENTENNIAL RESOURCE PRODUCTION, LLC FOR COMPULSORY POOLING, LEA COUNTY, NEW MEXICO.

**CASE NO. 22253** 

#### **TABLE OF CONTENTS**

- Centennial Exhibit A: Compulsory Pooling Application Checklist
- Centennial Exhibit B: Application of Centennial Production Company for Compulsory Pooling
- Centennial Exhibit C: Affidavit of Gavin Smith, Landman
  - o Centennial Exhibit C-1: Draft C-102
  - o Centennial Exhibit C-2: Land Tract Map
  - o Centennial Exhibit C-3: Working Interest Ownership
  - o Centennial Exhibit C-4: Sample Well Proposal Letter with AFE
  - o Centennial Exhibit C-5: Chronology of Contacts
- Centennial Exhibit D: Affidavit of Isabel Harper, Geologist
  - o Centennial Exhibit D-1: Locator Map
  - o Centennial Exhibit D-2: Subsea structure map
  - o Centennial Exhibit D-3: Cross-section map
  - o Centennial Exhibit D-4: Stratigraphic cross-section
- Centennial Exhibit E: Notice Affidavit
- Centennial Exhibit F: Affidavit of Publication

# **COMPULSORY POOLING APPLICATION CHECKLIST (pdf)**

#### ALL INFORMATION IN THE APPLICATION MUST BE SUPPORTED BY SIGNED AFFIDAVITS

Case No. 22253	APPLICANT'S RESPONSE		
Date: November 4, 2021			
Applicant	Centennial Resource Production LLC		
Designated Operator & OGRID (affiliation if applicable)	Centennial Resource Production LLC (OGRID 372165)		
Applicant's Counsel:	Holland & Hart LLP		
Case Title:	APPLICATION OF CENTENNIAL RESOURCE PRODUCTION, LLC FOR COMPULSORY POOLING, LEA COUNTY, NEW MEXICO		
Entries of Appearance/Intervenors:	N/A		
Well Family	Tostada 7 State Com wells		
Formation/Pool			
Formation Name(s) or Vertical Extent:	Bone Spring		
Primary Product (Oil or Gas):	Oil		
Pooling this vertical extent:	Bone Spring		
Pool Name and Pool Code:	(Red Hills; Bone Spring, North Pool (Pool Code 96434)		
Well Location Setback Rules:	Statewide oil		
Spacing Unit Size:	240-acres		
Spacing Unit			
Type (Horizontal/Vertical)	Horizontal		
Size (Acres)	240-acres		
Building Blocks:	40-acre		
Orientation:	Standup		
Description: TRS/County	W/2 E/2 of Section 22, and the W/2 NE/4 of Section 27, Township 24 South, Range 34 East, NMPM, Lea County, New Mexico		
Standard Horizontal Well Spacing Unit (Y/N), If No, describe	Yes		
Other Situations			
Depth Severance: Y/N. If yes, description	No		
Proximity Tracts: If yes, description	Yes, Tostada 7 State Com #601H well will remain		
BEFORE THE OIL CONSERVATION DIVISION Santa Fe, New Mexico Exhibit No. A Submitted by: Centennial Resource Production, LLC Hearing Date: November 04, 2021 Case No. 22253	within 330 feet of the quarter-quarter line separating the W/2 E/2 from the E/2 E/2 of Sections 7 and 18, to allow inclusion of this acreage into a standard horizontal well spacing unit		

Received by OCD: 11/2/2021 11:22:44 PM	Page 5 of
Notice of Hearing	
Proposed Notice of Hearing	Exhibit B
Proof of Mailed Notice of Hearing (20 days before hearing)	Exhibit E
Proof of Published Notice of Hearing (10 days before hearing)	Exhibit F
Ownership Determination	
Land Ownership Schematic of the Spacing Unit	Exhibit C-2
Tract List (including lease numbers and owners)	Exhibit C-3
Pooled Parties (including ownership type)	Exhibit C-3, Exhibit E
Unlocatable Parties to be Pooled	N/A
Ownership Depth Severance (including percentage above & below	N/A
Joinder	
Sample Copy of Proposal Letter	Exhibit C-4
List of Interest Owners (ie Exhibit A of JOA)	Exhibit C-3, Exhibit E
Chronology of Contact with Non-Joined Working Interests	Exhibit C-5
Overhead Rates In Proposal Letter	Exhibit C-4
Cost Estimate to Drill and Complete	Exhibit C-5
Cost Estimate to Equip Well	Exhibit C-5
Cost Estimate for Production Facilities	Exhibit C-5
Geology	
Summary (including special considerations)	Exhibit D
Spacing Unit Schematic	Exhibit D-1
Gunbarrel/Lateral Trajectory Schematic	N/A
Well Orientation (with rationale)	Exhibit D-1
Target Formation	Exhibit D-2, D-3, D-4
HSU Cross Section	Exhibit D-4
Depth Severance Discussion	N/A
Forms, Figures and Tables	
C-102	Exhibit C-1
Tracts	Exhibit C-2
Summary of Interests, Unit Recapitulation (Tracts)	Exhibit C-3
General Location Map (including basin)	Exhibit D-1
Well Bore Location Map	Exhibit D-1
Structure Contour Map - Subsea Depth	Exhibit D-2
Cross Section Location Map (including wells)	Exhibit D-3, D-4
Cross Section (including Landing Zone)  Additional Information	Exhibit D-3, D-4
Recial Provisions/Stipulations.	N/A
0 0	

CERTIFICATION: I hereby certify that the information p	provided in this checklist is complete and accurate.
Printed Name (Attorney or Party Representative):	Kaitlyn A. Luck
Signed Name (Attorney or Party Representative):	4mhull
Date:	2-Nov-21

STATE OF NEW MEXICO ENERGY, MINERALS AND NATURAL RESOURCES DEPARTMENT OIL CONSERVATION DIVISION

APPLICATION OF CENTENNIAL RESOURCE PRODUCTION, LLC FOR COMPULSORY POOLING, LEA COUNTY, NEW MEXICO.

CASE NO. <u>2225</u>3

<u>APPLICATION</u>

Centennial Resource Production, LLC ("Centennial" or "Applicant") (OGRID No. 372165), through its undersigned attorneys, hereby files this application with the Oil Conservation Division pursuant to the provisions of NMSA 1978, § 70-2-17, for an order pooling all uncommitted interests in the Bone Spring formation underlying a standard 640-acre, more or less, horizontal spacing unit comprised of the E/2 of Sections 7 and 18, Township 22 South, Range 35 East, NMPM, Lea County, New Mexico. In support of its application, Centennial states:

1. Applicant is a working interest owner in the proposed horizontal spacing unit and has the right to drill thereon.

2. Applicant proposes to dedicate the above-referenced spacing unit to the following proposed initial wells:

a. (1) the Tostada 7 State Com #601H well, to be horizontally drilled from a surface location in the NW/4 NE/4 (Unit B) of Section 7, to a bottom hole location in the SW/4 SE/4 (Unit O) of Section 18; and

BEFORE THE OIL CONSERVATION DIVISION
Santa Fe, New Mexico
Exhibit No. B
Submitted by: Centennial Resource Production, LLC
Hearing Date: November 04, 2021
Case No. 22253

- b. (2) the **Tostada 7 State Com #602H well**, to be horizontally drilled from a surface location in the NW/4 NE/4 (Unit B) of Section 7, to a bottom hole location in the SE/4 SE/4 (Unit P) of Section 18.
- 3. The completed interval for the proposed **Tostada 7 State Com #601H well** will remain within 330 feet of the quarter-quarter line separating the W/2 E/2 from the E/2 E/2 of Sections 7 and 18, to allow inclusion of this acreage into a standard horizontal well spacing unit.
- 4. Applicant has sought and been unable to obtain voluntary agreement for the development of these lands from all the working interest owners in the subject spacing unit.
- 5. The pooling of interests will avoid the drilling of unnecessary wells, will prevent waste, and will protect correlative rights.
- 6. In order to permit Applicant to obtain its just and fair share of the oil and gas underlying the subject lands, all uncommitted interests in this horizontal spacing unit should be pooled, and Applicant should be designated the operator of the proposed horizontal wells and spacing unit.

WHEREFORE, Applicant requests that this application be set for hearing before an Examiner of the Oil Conservation Division on November 4, 2021, and, after notice and hearing as required by law, the Division enter an order:

- A. Pooling all uncommitted interests in the horizontal spacing unit and approving the initial wells thereon;
- B. Designating Applicant as operator of the horizontal spacing unit and the horizontal wells to be drilled thereon;
- C. Authorizing Applicant to recover its costs of drilling, equipping, and completing the wells;

- D. Approving the actual operating charges and costs of supervision while drilling and after completion, together with a provision adjusting the rates pursuant to the COPAS accounting procedures; and
- E. Imposing a 200% charge for the risk assumed by Applicant in drilling and completing the wells against any working interest owner who does not voluntarily participate in the drilling of the wells.

Respectfully submitted,

**HOLLAND & HART LLP** 

Bv:

Michael H. Feldewert Adam G. Rankin

Julia Broggi

Kaitlyn A. Luck

Post Office Box 2208

Santa Fe, New Mexico 87504-2208

(505) 988-4421

(505) 983-6043 Facsimile

mhfeldewert@hollandhart.com

agrankin@hollandhart.com

jbroggi@hollandhart.com

kaluck@hollandhart.com

ATTORNEYS FOR CENTENNIAL RESOURCE PRODUCTION, LLC

# STATE OF NEW MEXICO ENERGY, MINERALS AND NATURAL RESOURCES DEPARTMENT OIL CONSERVATION DIVISION

APPLICATION OF CENTENNIAL RESOURCE PRODUCTION, LLC FOR COMPULSORY POOLING, LEA COUNTY, NEW MEXICO.

**CASE NO. 22253** 

#### AFFIDAVIT OF GAVIN SMITH IN SUPPORT OF CASE NO. 22253

Gavin Smith, of lawful age and being first duly sworn, declares as follows:

- 1. My name is Gavin Smith. I work for Centennial Resource Production, LLC ("Centennial") as a Senior Landman.
- 2. I have previously testified before the New Mexico Oil Conservation Division as an expert witness in petroleum land matters. My credentials in petroleum land matters have been accepted by the Division and made a matter of record.
- 3. I am familiar with the application filed by Centennial in this case, and I am familiar with the status of the lands in the subject area.
- 4. None of the uncommitted parties in this case has indicated opposition to this pooling case proceeding by affidavits, and therefore I do not expect any opposition at the hearing.
- 5. In this case, Centennial seeks an order pooling all uncommitted interests in the Bone Spring formation underlying a standard 640-acre, more or less, horizontal spacing unit comprised of the E/2 of Sections 7 and 18, Township 22 South, Range 35 East, NMPM, Lea County, New Mexico.
  - 6. Centennial seeks to dedicate this spacing unit to the proposed initial wells:

BEFORE THE OIL CONSERVATION DIVISION
Santa Fe, New Mexico
Exhibit No. C
Submitted by: Centennial Resource Production, LLC
Hearing Date: November 04, 2021
Case No. 22253

- (1) the **Tostada 7 State Com #601H well**, to be horizontally drilled from a surface location in the NW/4 NE/4 (Unit B) of Section 7, to a bottom hole location in the SW/4 SE/4 (Unit O) of Section 18; and
- (2) the **Tostada 7 State Com #602H well**, to be horizontally drilled from a surface location in the NW/4 NE/4 (Unit B) of Section 7, to a bottom hole location in the SE/4 SE/4 (Unit P) of Section 18.
- 7. **Centennial Exhibit C-1** is the Form C-102 for the proposed initial well for this horizontal spacing unit that reflects that the well is located in the Ojo Chiso; Bone Spring Pool (Pool Code 96553).
- 8. The completed interval for the **Tostada 7 State Com #601H well** will remain within 330 feet of the quarter-quarter line separating the W/2 E/2 from the E/2 E/2 of Sections 7 and 18, to allow inclusion of this acreage into a standard horizontal well spacing unit.
- 9. There are no depth severances in the Bone Spring formation in the proposed spacing unit.
- 10. **Centennial Exhibit C-2** contains a plat outlining the unit being pooled and identifies the tracts of land comprising the proposed spacing unit.
- 11. **Centennial Exhibit C-3** identifies the working interests in each tract, and their interest in the horizontal spacing unit. There are no unleased mineral interest owners. I have highlighted on this exhibit the parties that Centennial seeks to pool.
- 12. Centennial sent well proposal letters, together with corresponding AFEs, to the working interest owners. The costs reflected in the AFE are consistent with what other operators

Received by OCD: 11/2/2021 11:22:44 PM

Page 12 of 39

have incurred for drilling similar horizontal wells in the area. A copy of the well proposal letters,

along with the AFE, are included with my affidavit as Centennial Exhibit C-4.

13. Centennial seeks approval of overhead and administrative costs at \$8,500/month

while drilling and \$850/month while producing. These costs are consistent with what Centennial

and other operators are charging in this area for these types of wells. Centennial respectfully

requests that these administrative and overhead costs be incorporated into any order entered by the

Division in this case.

14. Centennial has been able to locate contact information for all parties it seeks to pool

and has undertaken good faith efforts to reach an agreement with the uncommitted interest owners.

Centennial Exhibit C-5 contains a chronology of the contacts with the working interest owners

that Centennial seeks to pool in this case.

15. If Centennial reaches an agreement with any of the proposed pool parties before the

Division enters any order, I will let the Division know that Centennial is no longer seeking to pool

that party.

16. I provided the law firm of Holland & Hart LLP a list of names and addresses for

the uncommitted interest owners shown on Centennial Exhibit C-3. In compiling these addresses,

Centennial conducted a diligent search of all public records in the county where the proposed wells

are located and of phone directories, including computer searches. All parties were locatable.

17. Centennial Exhibits C-1 through C-5 were either prepared by me or compiled

under my direction and supervision.

FURTHER AFFIANT SAYETH NOT.

STATE OF COLORADO

COUNTY OF Deriver

SUBSCRIBED and SWORN to before me this 20d day of November

2021 by Gavin Smith.

**NOTARY PUBLIC** 

My Commission Expires:

Frances M. ivers **NOTARY PUBLIC** STATE OF COLORADO NOTARY ID 20214039707 WY COMMISSION EXPIRES October 07, 2025 <u>District I</u> 1625 N. French Dr., Hobbs, NM 88240 Phone: (575) 393-6161 Fax: (575) 393-0720

Phone: (575) 748-1283 Fax: (575) 748-9720 District III 1000 Rio Brazos Road, Aztec, NM 87410 Phone: (505) 334-6178 Fax: (505) 334-6170

District IV 1220 S. St. Francis Dr., Santa Fe, NM 87505 Phone: (505) 476-3460 Fax: (505) 476-3462

UL or lot no. Section Township Range Lot Idn

District II 811 S. First St., Artesia, NM 88210

Received by OCD: 11/2/2021 11:22:44 PM

BEFORE THE OIL CONSERVATION DIVISION
Santa Fe, New Mexico
Exhibit No. C1

Revised August 1, 2011 Submit one copy to appropriate

Submitted by: Centennial Resource Production, LLC
Hearing Date: November 04, 2021 Fo
Case No. 22253 Revised Augu

East/West line

State of New Mexico Energy, Minerals & Natural Resources Department

OIL CONSERVATION DIVISION 1220 South St. Francis Dr. Santa Fe, NM 87505

AMENDED REPORT

County

Date

District Office

#### WELL LOCATION AND ACREAGE DEDICATION PLAT

		WEEE ECCITION THO	Frenchige Debiention ( E. )	
<sup>1</sup> API Number		<sup>2</sup> Pool Code		
<sup>4</sup> Property Code			operty Name A 7 STATE COM	<sup>6</sup> Well Number 601H
<sup>7</sup> OGRID N₀.			perator Name DURCE PRODUCTION, LLC	<sup>9</sup> Elevation 3616.7'

#### <sup>10</sup> Surface Location


В	7	22S	35E		210	NORTH	1420	EAST	LEA			
"D" H H I I I G C C												
			11	Bottom H	lole Location I	f Different From	Surface					

North/South line Feet from the

UL or lot no.	Section	Township	Range	Lot Idn	Feet from the	North/South line	Feet from the	East/West line	County
O	18	22S	35E		100	SOUTH	1640	EAST	LEA
12 Dedicated Acr	es 13 .	Joint or Infill	14 Conso	olidation Code	<sup>15</sup> Order No.				

No allowable will be assigned to this completion until all interests have been consolidated or a non-standard unit has been approved by the division.

Feet from the



I hereby certify that the well location shown on this plat was plotted from field notes of actual surveys made by me or under my supervision, and that the same is true and correct to the best of my belief.

Signature and Seal of Professional Surveyor:



Released to Imaging: 11/3/2021 8:00:35 AM

Certificate Number

Received by OCD: 11/2/2021 11:22:44 PM

<u>District I</u> 1625 N. French Dr., Hobbs, NM 88240 Phone: (575) 393-6161 Fax: (575) 393-0720

District II 811 S. First St., Artesia, NM 88210 Phone: (575) 748-1283 Fax: (575) 748-9720 District III 1000 Rio Brazos Road, Aztec, NM 87410 Phone: (505) 334-6178 Fax: (505) 334-6170

District IV 1220 S. St. Francis Dr., Santa Fe, NM 87505 Phone: (505) 476-3460 Fax: (505) 476-3462

#### State of New Mexico Energy, Minerals & Natural Resources Department OIL CONSERVATION DIVISION 1220 South St. Francis Dr. Santa Fe, NM 87505

Form C-102 Revised August 1, 2011 Submit one copy to appropriate District Office

AMENDED REPORT

#### WELL LOCATION AND ACREAGE DEDICATION PLAT

¹ API Number		<sup>2</sup> Pool Code	<sup>3</sup> Pool Name	
<sup>4</sup> Property Code			operty Name A 7 STATE COM	<sup>6</sup> Well Number 602H
<sup>7</sup> OGRID No.			perator Name OURCE PRODUCTION, LLC	<sup>9</sup> Elevation 3616.8'

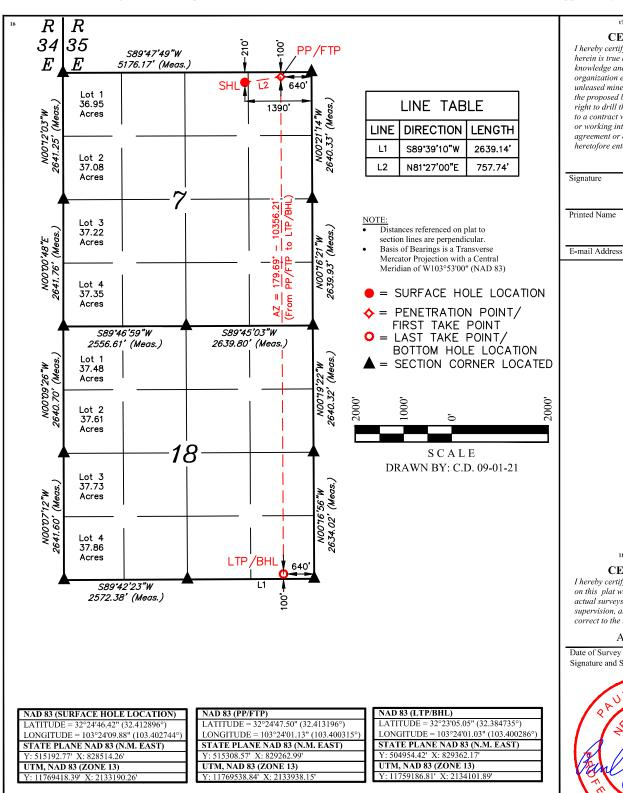
#### <sup>10</sup> Surface Location

_									
В	7	22S	35E	1	210	NORTH	1390	EAST	LEA
UL or lot no.	Section	Township	Range	Lot Ian	Feet from the	North/South line	Feet from the	East/West line	County

#### "Bottom Hole Location If Different From Surface

UL or lot no. P	Section 18	n	Township 22S	Range 35E	Lot Idn	F	eet from the 100	North/South line SOUTH	Feet from the 640	East/West line EAST	County LEA
12 Dedicated Acre	es	<sup>13</sup> Join	nt or Infill	14 Conso	lidation Code		15 Order No.				

No allowable will be assigned to this completion until all interests have been consolidated or a non-standard unit has been approved by the division.



# <sup>17</sup>OPERATOR CERTIFICATION

I hereby certify that the information contained herein is true and complete to the best of my knowledge and belief, and that this organization either owns a working interest or unleased mineral interest in the land including the proposed bottom hole location or has a right to drill this well at this location pursuan to a contract with an owner of such a mineral or working interest, or to a voluntary pooling agreement or a compulsory pooling order heretofore entered by the division.

U		
Printed Name		

Date

#### 18 SURVEYOR CERTIFICATION

I hereby certify that the well location shown on this plat was plotted from field notes of actual surveys made by me or under my supervision, and that the same is true and correct to the best of my belief.

August 24, 2021

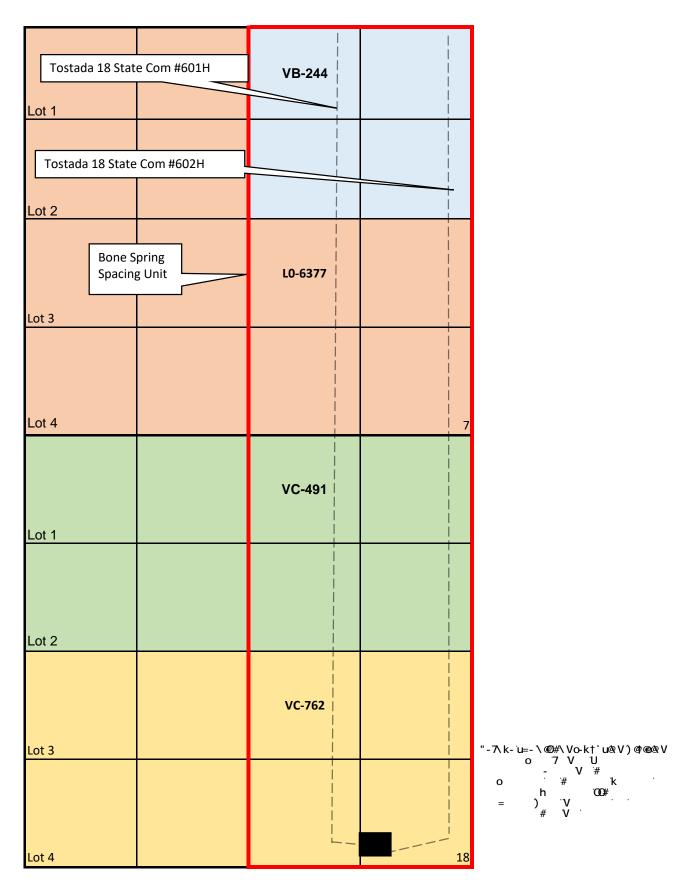
Date of Survey Signature and Seal of Professional Surveyor:



Released to Imaging: 11/3/2021 8:00:35 AM

Certificate Number

Exhibit C-2 Ownership Map Township 22 South, Range 35 East, Lea County, New Mexico



## Exhibit C-3 Tostada 18 State Com Ownership Schedule

Name	Address	<b>Interest Type</b>	<b>Working Interest</b>
	Owners to be Pooled		
	2850 N. Harwood Street, 19th		
Elk Range Royalties, LP	Floor	ORRI	N/A
	303 W. Wall St., Ste. 1800		
Legacy Reserves Operating, LP	Midland, TX 79701	ORRI	N/A
	45 Rockefeller Plaza, Ste. 2410		
Grewal (Royaly), LLC	New York, NY 10111	ORRI	N/A
	P.O. Box 470698		
Pegasus Resources, LLC	Ft. Worth, TX 76147	ORRI	N/A
	P.O. Box 470857		
McMullen Minerals, LLC	Ft. Worth, TX 76147	ORRI	N/A
	10432 E. Palo Brea Drive		
Leo K. Birkby	Scottsdale, AZ 85262	ORRI	N/A
	310 Pleasant Drive		
Deets D. Justice	Austin, TX 78746	ORRI	N/A
	15603 Kuykendahl, Ste. 200		
YMC Royalty Company, LP	Houston, TX 77090	ORRI	N/A
	1900 St. James Place, Suite 800		
Atlas OBO Energy, LP	Houston, TX 77056	ORRI	N/A
	746 Palmer Avenue		
David J. Darling	Glenwood Springs, CO 81601	ORRI	N/A
	16602 Palm Royal Drive, Apt		
Amy Darling Wood	#1519	ORRI	N/A
	221 S. Lomita Avenue		
Laurance Howard Merritt	Ojai, CA 93023	ORRI	N/A
	15 Cypress Point		
Elodie Brown	Wimberely, TX 78676	ORRI	N/A
	3138 Quail Valley East Drive		27/1
Pecas Management, LP	Missouri City, TX 77489	ORRI	N/A
	2017 Quail Hollow Run		
Karen Johnston	Carlsbad, NM 88220	ORRI	N/A
The Board of Regents of the University of			
Texas System for the use and benefit of	D.O. D. 551		
· ·	P.O. Box 551	OPPI	27/4
Caner Center	Midland, TX 79702 8440 Walnut Hill Lane, Ste. 800	ORRI	N/A
D 1		OPPI	27/4
Presbyterian Healthcare Foundation	Dallas, TX 75231	ORRI	N/A
Date Samuel National Control of the	8440 Walnut Hill Lane, Ste. 800	ODDI	NT/A
Presbyterian Village North Foundation	Dallas, TX 75231	ORRI	N/A
D. 101 0 C C	1536 Cole Blvd, Ste. 225	Working Interest	D 1' TE'41 .
Doil Oil & Gas Corporation	Golden, CO 80401		Pending Title
Atlas ODO Energy, LD	1900 St. James Place, Suite 800	Working Interest	0.02500000
Atlas OBO Energy, LP	Houston, TX 77056		0.02500000
MRC Permian Company	5400 LBJ Freeway, Suite 1500	Working Interest	0.09375000
* *	Dallas, TX 75240		
Total:			0.11875000
ADD ORRI			
	Owners NOT being Pooled		
	1001 17th St., Suite 1800		
Contannial Passauras Bradustian IIC	Denver, CO 80202	Working Interest	0.00135000
Centennial Resource Production, LLC	Deliver, CO 60202	working interest	0.88125000
Total:			0.88125000
Total Working Interest:			1.00000000
-	•	•	•

BEFORE THE OIL CONSERVATION DIVISION

Santa Fe, New Mexico

Exhibit No. C3

Submitted by: Centennial Resource Production, LLC

Hearing Date: November 04, 2021

Case No. 22253



September 7, 2021

RE: Tostada 7 State Com #601H

SHL: 210' FNL Sec. 7 & 1420' FEL Sec. 7 T22S R35E BHL: 100' FSL Sec. 18 & 1640' FEL Sec. 18 T22S R35E

Lea County, New Mexico

To Whom it May Concern:

Centennial Resource Production, LLC ("CRP") proposes to drill and complete the Tostada 7 State Com #601H as a horizontal well to test the Bone Spring Formation at a TVD of 10,900 feet. The E/2 of Section 7, Township 22 South, Range 35 East and the E/2 of Section 18, Township 22 South, Range 35 East, Lea County, New Mexico will be dedicated to the well as the proration unit being a total of 640.00 acres. Please see the enclosed AFE in the amount of \$8,726,301.00

Upon your response we will send a Joint Operating Agreement ("JOA") with an effective date of September 1, 2021. The JOA contains a proposed overhead rate of \$8,000 per month for drilling and \$800 per month for producing and provides for a 100%/300%/300% non-consent penalty.

In the space provided below, please indicate your election and return one original copy of this letter along with an original copy of the enclosed AFE or email me a copy at gavin.smith@cdevinc.com. Should you have any questions, please call me at (720) 499-1474.

Best Regards

Gavin Smith, CPL Senior Landman

BEFORE THE OIL CONSERVATION DIVISION
Santa Fe, New Mexico
Exhibit No. C4
Submitted by: Centennial Resource Production, LLC
Hearing Date: November 04, 2021
Case No. 22253



THE UNDERSIGNED HEREBY ELECTS <u>TO PARTICIPATE</u> IN THE CAPTIONED TOSTADA 7 STATE COM #601H WELLBORE AND TO WAIVE THE NEED FOR A COMPLETION ELECTION.

AGREED TO and ACCEPTED this	day of	, 2021.	
Owner Name:			
Signature:			
By:			
Title:			
THE UNDERSIGNED HEREBY ELECTS 7 STATE COM #601H WELLBORE, AND			TOSTADA
AGREED TO and ACCEPTED this	day of	, 2021.	
Owner Name:			
Signature:			
Ву:			
Title:			



# **Authorization for Expenditure**

AFE Number	401843	Original	
Drilling Total (\$)	\$3,154,283		
Completion Total (\$)	\$3,441,467		
Facilities Total (\$)	\$1,422,381		
Flowback Total (\$)	\$708,170		
AFE Total (\$)	\$8,726,301		

AFE Description				
Property Name	Well: Tostada 7 State Com 601H	State	New Mexico	
AFE Type	Drill and Complete			
Operator	Centennial Resource Production, LLC	Field	Delaware Basin - NM	
Scheduled Spud Date	Dec 14, 2021	Estimated TVD (ft)		
Target Zone	TBSG SAND	Estimated MD (ft)		

Non Operator A	pproval		
Company			
Approved By			
Title			
Date			 

#### **Cost Estimate**

Account	Description	Total (\$)	Account	Description	Total (\$)
8015.1000	IDC - PERMITS,LICENSES,ETC	\$15,000.00	8015.1100	IDC - STAKING & SURVEYING	\$15,000.00
8015.1200	IDC - LEGAL, TITLE SERVICES	\$13,000.00	8015.1300	IDC - SURFACE DAMAGE / ROW	\$15,000.00
8015.1400	IDC - ROAD, LOCATIONS, PITS	\$105,000.00	8015.1500	IDC - RIG MOB / TRUCKING	\$90,000.00
8015.1600	IDC - RIG MOB / STANDBY RATE	\$45,000.00	8015.1700	IDC - DAYWORK CONTRACT	\$336,000.00
8015.1800	IDC - FOOTAGE CONTRACT	\$.00	8015.1900	IDC - DIRECTNL DRILL & SURVEY	\$300,000.00
8015.2000	IDC - CONDUCTOR HOLE & SERVICE	\$27,500.00	8015.2100	IDC - WIRELINE SVCS CASED&OPEN	\$.00
8015.2200	IDC - BITS, TOOLS, STABILIZERS	\$70,000.00	8015.2300	IDC - FUEL / POWER	\$80,500.00
8015.2400	IDC - RIG WATER	\$17,000.00	8015.2500	IDC - MUD/CHEMICALS/ACIDIZING	\$165,000.00
8015.2600	IDC - MUD LOGGING	\$.00	8015.2700	IDC - INSPECTION, TESTING & REPAIR	\$55,000.00
8015.2800	IDC - CORE ANALYSIS	\$.00	8015.2900	IDC - OPEN/CASED HOLE LOGGING	\$.00
8015.3000	IDC - CEMENT SERV/FLOAT EQUIP	\$195,000.00	8015.3100	IDC - CASING CREW & TOOLS	\$65,000.00
8015.3200	IDC - CONTRACT LABOR/ROUSTABOUT	\$20,000.00	8015.3400	IDC - MATERIALS & SUPPLIES	\$5,000.00
8015.3500	IDC - TRUCKING/VACUUM/ TRANSP	\$18,000.00	8015.3600	IDC - SOLIDS CONTROL/ CLOSED LOOP SYSTEM	\$44,000.00
8015.3700	IDC - DISPOSAL	\$105,000.00	8015.3800	IDC - WELLHEAD PREPARE/REPAIR	\$30,500.00
8015.3900	IDC - FISHING TOOLS & SERVICES	\$.00	8015.4100	IDC - RENTAL EQUIPMENT	\$45,000.00
8015.4200	IDC - MANCAMP	\$47,000.00	8015.4300	IDC - WELLSITE SUPERVISION	\$99,000.00
8015.4400	IDC - SUPERVISION/ENGINEERING	\$.00	8015.4600	IDC - SAFETY / ENVIRONMENTAL	\$12,400.00
8015.4800	IDC - OVERHEAD	\$.00	8015.5000	IDC - WELL CONTROL INSURANCE	\$11,781.25
8015.5200	IDC - CONTINGENCY	\$130,960.88	8015.1310	IDC - PERMANENT EASEMENT	\$12,000.00
8015.1950	IDC - LOST IN HOLE	\$.00	8015.2150	IDC - DRILL BIT	\$84,000.00
8015.2350	IDC - FUEL/MUD	\$100,000.00			
Account	Description	Total (\$)	Account	Description	Total (\$)
8020.1000	TDC - CASING - CONDUCTOR	\$.00	8020.1100	TDC - CASING - SURFACE	\$68,796.88
8020.1200	TDC - CASING - INTERMEDIATE - 1	\$151,937.50	8020.1300	TDC - CASING - INTERMEDIATE 2	\$.00
8020.1400	TDC - CASING - PRODUCTION	\$434,031.25	8020.1500	TDC - WELLHEAD EQUIPMENT	\$65,875.00
8020.1700	TDC - PACKER/DOWNHOLE TOOLS	\$60,000.00	8020.1800	TDC - CONTINGENCY	\$.00
Account	Description	Total (\$)	Account	Description	Total (\$)
8025.1000	ICC - STAKING & SURVEYING	\$.00	8025.1100	ICC - ROAD, LOCATIONS, PITS	\$10,500.00

	0005 4000	IOO COMPLETION DIO	1 000	0005 4400	100 144551 145 0051401050 14015	
MEST-1991   ICC CERLENTHING & SERVICES   1.50	8025.1200	ICC - COMPLETION RIG	\$.00		ICC - WIRELINE OPEN/CASED HOLE	\$20,000.00
MEST-SIZE   DEC. SURPECTION PERSONATION   \$3.00   \$3.50   \$3.00   \$3.50   \$3.00   \$3						
MISSESTED   ICCELECTRIC LOGGRIG PERFORMENT   \$257,000.00   \$252,000   ICCCOMPRETOR NUMBER   \$150,000.00   ICCCONTRACT LOGGRICOLARDOUT   \$150,000   ICCCONTRACT LOGGRICOLARDOUT   \$150,000.00   ICCCONTRACT LOGGRICOLARDOUT   \$150,000   ICCCONTRACT LOGGRICOLARDOUT   \$150,000   ICCCONTRACT LOGGRICOLARDOUT   \$150,000   ICCCONTRACT LOGGRICOLARDOUT   \$150,000   ICCCOMBANCOTOROUS   \$150,000   ICCCONTRACT LOGGRICOLARDOUT   \$150						
1809-2809   CCC - COMING CIENT AND TOOLS   \$ 50						
100.00.00.10.00.00.00.00.00.00.00.00.00.						
						\$.00
100.9.9.9.00   ICC - SAFETY ENVIRONMENTAL   \$15,000   100.00   1						
						\$.00
Account   Description	8025.3050	ICC - SOURCE WATER			ICC - COMPANY LABOR	\$.00
			1			
Description   Toc.   PACKERDDVINNOLE TOOLS   S.00   0000 2000   Toc.   Well-IREAD EQUIPMENT   \$47,2500						
Account   Description						\$.00
	8030.1700	TCC - PACKER/DOWNHOLE TOOLS	\$.00	8030.2000	TCC - WELLHEAD EQUIPMENT	\$47,250.00
SECTION   FAC - PALME FLIME LIMEPPE	Account	Description	Total (\$)		Description	Total (\$
	8035.1400	FAC - ROAD LOCATIONS PITS	\$.00	8035.1600	FAC - TRANSPORTATION TRUCKING	\$10,000.00
	8035.2200	FAC - CONTRACT LABOR / ROUSTAB	\$177,500.00	8035.2400	FAC - SUPERVISION	\$16,000.00
S025-3300   FAC - CIRCULATING TRINSFER PUMP   \$21,7500   8035-3700   FAC - METER & LACT   \$13,220,00   8035-3300   FAC - ELECTRICAL   \$75,0000   8035-3700   FAC - COMM TELEMETRY & AUTOMAT   \$56,0000   8035-3800   FAC - FLARECORMUNISTER   \$37,0000   8035-3700   FAC - COMM TELEMETRY & AUTOMAT   \$56,0000   8035-3800   FAC - FLARECORMUNISTER   \$75,0000   8035-400   FAC - COMINTENENTY   \$57,0000   8035-3900   FAC - SURFACE DAMAGE / ROW   \$50   8035-100   FAC - MATERIAL & SUPPLIES   \$1.50   8035-1000   FAC - RENTAL EQUIPMENT   \$28,0000   8035-1000   FAC - FUEL / POWER   \$7.50   8035-1000   FAC - MATERIAL & SUPPLIES   \$1.50   8035-1000   FAC - MATERIAL & SUPPLIES   \$1.50   8035-1000   FAC - MATERIAL & \$1.50	8035.2700	FAC - P-LINE F-LINE LINEPIPE	\$.00	8035.2900	FAC - TANK BATTERY	\$174,900.00
1003-5300   FAC - ELECTRICAL   \$75,0000   8058-5700   FAC - COMM TELEMETRY & AUTOMAT   \$50,0001   8005-5300   FAC - FLARECORBUSTER   \$75,0000   8058-5800   FAC - COMM TELEMETRY & AUTOMAT   \$50,0001   8005-5300   FAC - SUFFACE BAMAGE / ROW   \$0.0005-5100   FAC - MATERILARS & SUPPLIES   \$1.81   8005-1700   FAC - RENTAL EQUIPMENT   \$26,890.00   8005-1800   FAC - FURL / POWER   \$1.80   8005-1700   FAC - MATERILARS & SUPPLIES   \$1.81   8005-1700   FAC - CONSULTING SERVICES   \$0.000   8005-2000   FAC - MASTE DISPOSAL   \$1.81   8005-1800   FAC - CONSULTING SERVICES   \$0.000   8005-2000   FAC - MATERILARS & SUPPLIES   \$1.81   8005-1900   FAC - CONSULTING SERVICES   \$0.000   8005-2000   FAC - MATERILARS & SUPPLIES   \$1.81   8005-1900   FAC - CONSULTING SERVICES   \$0.000   8005-2000   FAC - MATERILARS & SUPPLIES   \$1.81   8005-1900   FAC - CONSULTING SERVICES   \$0.000   8005-2000   FAC - MATERILARS & SUPPLIES   \$1.81   8005-1900   FAC - CONTRICATION PIMP   \$1.81   8005-1900   FAC - CONTRICATION PIMP   \$1.81   8005-1900   FAC - SAFETY / ENVIRONMENTAL   \$2.0000   8005-2000   FAC - MATERILARS & SUPPLIES   \$1.81   8005-1900   FAC - SAFETY / ENVIRONMENTAL   \$1.81   8005-1900	8035.3000	FAC - HEATER TREATER/SEPERATOR	\$115,000.00	8035.3200	FAC - VALVES FITTINGS & PIPE	\$152,000.00
S055-3860   FAC - FLAREICOMBUSTER	8035.3300	FAC - CIRCULATING TRNSFER PUMP	\$21,750.00	8035.3400	FAC - METER & LACT	\$136,250.00
8005-1300   FAC - SURFACE DAMAGE / ROW   \$.00   8005-1500   FAC - MATERIALS & SUPPLIES   \$.55   8005-1300   FAC - RENTAL EQUIPMENT   \$26,869.00   8005-1800   FAC - PRIVET, POWER   \$.55   8005-1300   FAC - CAMERT DISPOSAL / SWD   \$.00   8005-2000   FAC - MASTE DISPOSAL   \$.15   8005-1300   FAC - MATER DISPOSAL / SWD   \$.00   8005-2000   FAC - FRAC TANK RENTAL   \$.10   8005-200   FAC - CONSULTINO SERVICES   \$.00   8005-2000   FAC - FRAC TANK RENTAL   \$.10   8005-200   FAC - CONFIDENCIAL RENTAL   \$.10   8005-200   FAC - CONFIDENCIAL RENTAL   \$.10   8005-3100   FAC - DEHYDRATOR EQUIPMENT   \$.00   8005-3500   FAC - COMPRESSOR   \$.15   8005-3100   FAC - SAFETY / ENVIRONMENTAL   \$2,0000   8005-3500   FAC - COMPRESSOR   \$.15   8005-4400   FAC - SAFETY / ENVIRONMENTAL   \$2,0000   8005-3500   FAC - COMPRESSOR   \$.15   8005-4400   FAC - COMPANY LABOR   \$.00   8005-3100   FAC - DEHYDRATOR RENTAL RENTAL   \$.10   8005-1400   FAC - COMPANY LABOR   \$.00   8005-1000   PLN - PERMITS LICENSES ETC   \$.00   8005-1100   PLN - STAKING & SURVEYING   \$.15   8005-1200   PLN - LEGAL TITLE SERVICES   \$.00   8005-1100   PLN - STAKING & SURVEYING   \$.15   8005-1300   PLN - PERMITS LICENSES ETC   \$.00   8005-1100   PLN - STAKING & SURVEYING   \$.15   8005-1500   PLN - REMATERIALS & SUPPLIES   \$.00   8005-1000   PLN - STAKING & SURVEYING   \$.15   8005-1500   PLN - MATERIALS & SUPPLIES   \$.00   8005-1000   PLN - STAKING & SURVEYING   \$.15   8005-1500   PLN - REMATERIALS & SUPPLIES   \$.00   8005-1000   PLN - READ LOCATIONS PITS   \$.15   8005-1500   PLN - REMTAL EQUIPMENT   \$.00   8005-1000   PLN - NATERIOR SURVEYING   \$.15   8005-1500   PLN - WASTE DISPOSAL   \$.00   8005-1000   PLN - WATER DISPOSAL / SWD   \$.55   8005-1500   PLN - WASTE DISPOSAL   \$.00   8005-1000   PLN - WATER DISPOSAL / SWD   \$.55   8005-1500   PLN - WASTE DISPOSAL   \$.00   8005-1000   PLN - WATER DISPOSAL / SWD   \$.55   8005-1500   PLN - WASTE DISPOSAL   \$.00   8005-1000   PLN - WATER DISPOSAL / SWD   \$.55   8005-1500   PLN - WASTE DISPOSAL   \$.00   8005-1000   PLN - WATER	8035.3600	FAC - ELECTRICAL	\$75,000.00	8035.3700	FAC - COMM TELEMETRY & AUTOMAT	\$55,000.00
8285.1700   FAC - RENTAL EQUIPMENT   \$28,890   \$805.1900   FAC - FUEL / POWER   \$4.805.1900   FAC - WATER DISPOSAL / SWD   \$8.00   \$	8035.3800	FAC - FLARE/COMBUSTER	\$37,500.00	8035.4500	FAC - CONTINGENCY	\$67,732.43
	8035.1300	FAC - SURFACE DAMAGE / ROW	\$.00	8035.1500	FAC - MATERIALS & SUPPLIES	\$.00
8035.2100   FAC - INSPECTION & TESTING   \$ .00   \$ .005.2200   FAC - FRAC TANK RENTAL   \$ .005.2200   FAC - CONSULTING SERVICES   \$ .00   \$ .005.2200   FAC - CONSULTING SERVICES   \$ .00   \$ .005.2200   FAC - COMPRESSOR   \$ .005.2200   \$ .005.2200   FAC - FRACTOR MEMBER   \$ .005.2200   FAC - COMPRESSOR   \$ .005.2200   FAC - FRACTOR MEMBER   \$ .005.2200   FAC - COMPRESSOR   \$ .005.2200   FAC - FRACTOR MEMBER   \$ .005.2200   FAC - FRA	8035.1700	FAC - RENTAL EQUIPMENT	\$26,950.00	8035.1800	FAC - FUEL / POWER	\$.00
8035.2500   FAC - CONSULTING SERVICES   \$.00   \$.0035.2500   FAC - INJECTION PUMP   \$.60   \$.0035.2500   FAC - COMPRESSOR   \$.50   \$.0035.3500   FAC - COMPRESSOR   \$.50	8035.1900	FAC - WATER DISPOSAL / SWD	\$.00	8035.2000	FAC - WASTE DISPOSAL	\$.00
8035.3100   FAC - DEHYDRATOR EQUIPMENT   \$0.00   \$035.3500   FAC - COMPRESSOR   \$1.00	8035.2100	FAC - INSPECTION & TESTING	\$.00	8035.2300	FAC - FRAC TANK RENTAL	\$.00
Second   FAC - SAFETY / ENVIRONMENTAL   \$2,500.00   \$035,4100   FAC - OVERHEAD   \$3,500.00   \$3,500   FAC - INSURANCE   \$0.00   \$035,51310   FAC - PEMANENT EASEMENT   \$3,500.00   \$3,500   FAC - COMPANY LABOR   \$0.00   \$3,500   FAC - COMPANY LABOR   \$3,000   FAC - COMPANY LABOR   \$3,000   FAC - COMPANY LABOR   \$3,000   FAC - SAFETY / ENVIRONMENTAL   \$3,000   FAC - SAFETY / ENVIRONMENTAL   \$3,000   FAC - COMPANY LABOR   \$3,000   FAC - SAFETY / ENVIRONMENTAL   \$3,000   FAC - COMPANY LABOR   \$3,000   FAC - SAFETY / ENVIRONMENTAL   \$3,000   FAC - SAFETY / ENVIRONMENTAL   \$3,000   FAC - SAFETY / ENVIRONMENTAL   \$3,000   FAC - COMPANY LABOR   \$3,000   FAC - SAFETY / ENVIRONMENTAL   \$3,000   FAC - COMPANY LABOR   \$3,000   FAC - SAFETY / ENVIRONMENTAL   \$3,000   FAC - COMPANY LABOR   \$3,000   FAC - SAFETY / ENVIRONMENTAL   \$3,000   FAC - COMPANY LABOR   \$3,000	8035.2500	FAC - CONSULTING SERVICES	\$.00	8035.2600	FAC - INJECTION PUMP	\$.00
S035,4300   FAC - INSURANCE   S00   S00   S035,4310   FAC - PEMANENT EASEMENT   S. (S035,4400   FAC - COMPANY LABOR   S00	8035.3100	FAC - DEHYDRATOR EQUIPMENT	\$.00	8035.3500	FAC - COMPRESSOR	\$.00
Account   Description   Total (\$)   Account   Description   Tota	8035.4000	FAC - SAFETY / ENVIRONMENTAL	\$2,500.00	8035.4100	FAC - OVERHEAD	\$.00
Account         Description         Total (3)         Account         Description         Total (3)           8036.1000         PLN - PERMITS LICENSES ETC         \$00         8036.1100         PLN - STAKING & SURVEYING         \$1           8036.1200         PLN - LEGAL TITLE SERVICES         \$00         8036.1300         PLN - SURFACE DAMAGE / ROW         \$1           8036.1310         PLN - PERMANENT EASEMENT         \$24,000.00         8036.1300         PLN - SURFACE DAMAGE / ROW         \$1           8036.1500         PLN - MATERIALS & SUPPLIES         \$00         8036.1600         PLN - TRANSPORTATION TRUCKING         \$1           8036.1700         PLN - MATERIALS & SUPPLIES         \$00         8036.1900         PLN - WATER DISPOSAL / SWD         \$1           8036.2000         PLN - MATERIALS & SUPPLIES         \$00         8036.2100         PLN - WATER DISPOSAL / SWD         \$1           8036.2000         PLN - RENTAL EQUIPMENT         \$0         8036.2100         PLN - MATERIALS & SWD         \$1           8036.2000         PLN - SUPPERVISION         \$0         8036.200         PLN - PRAC TANK RENTAL         \$1           8036.2000         PLN - PILL PURP         \$1         8036.300         PLN - FLOWINE SERVICES         \$1           8036.3100         PLN - PURP PURP <t< td=""><td>8035.4300</td><td>FAC - INSURANCE</td><td>\$.00</td><td>8035.1310</td><td>FAC - PEMANENT EASEMENT</td><td>\$.00</td></t<>	8035.4300	FAC - INSURANCE	\$.00	8035.1310	FAC - PEMANENT EASEMENT	\$.00
8036.1000   PLN - PERMITS LICENSES ETC   \$.00   8036.1100   PLN - STAKING & SURVEYING   \$.00   8036.1200   PLN - LEGAL TITLE SERVICES   \$.00   8036.1300   PLN - SURFACE DAMAGE / ROW   \$.00   8036.1310   PLN - PERMINENT EASEMENT   \$24,000.00   8036.1400   PLN - ROAD LOCATIONS PITS   \$.00   8036.1500   PLN - MATERIALS & SUPPLIES   \$.00   8036.1400   PLN - ROAD LOCATIONS PITS   \$.00   8036.1700   PLN - MATERIALS & SUPPLIES   \$.00   8036.1400   PLN - TRANSPORTATION TRUCKING   \$.00   8036.2000   PLN - RENTAL EQUIPMENT   \$.00   8036.1400   PLN - WATER DISPOSAL / SWD   \$.00   8036.2000   PLN - CONTRACT LABOR   \$.00   8036.2000   PLN - FRACT ANN RENTAL   \$.00   8036.2000   PLN - SUPERVISION   \$.00   8036.2000   PLN - FRACT ANN RENTAL   \$.00   8036.2000   PLN - SUPERVISION   \$.00   8036.2000   PLN - FRACT ANN RENTAL   \$.00   8036.2000   PLN - PIPPLINE   \$.00   8036.2000   PLN - FRACT ANN RENTAL   \$.00   8036.2000   PLN - TREATING EQUIPMENT   \$.00   8036.2000   PLN - SUPERATOR / SCRUBBER   \$.00   8036.3000   PLN - TREATING EQUIPMENT   \$.00   8036.3000   PLN - SEPARATOR / SCRUBBER   \$.00   8036.3000   PLN - COMPRESSOR   \$.00   8036.3000   PLN - SEPARATOR / SCRUBBER   \$.00   8036.3000   PLN - COMPRESSOR   \$.00   8036.3000   PLN - SUPPLIES   \$.00   8036.3000   PLN - COMPRESSOR   \$.00   8036.3000   PLN - SUPPLIES   \$	8035.4400	FAC - COMPANY LABOR	\$.00			
8036.1200   PLN - LEGAL TITLE SERVICES   \$0.0   8036.1300   PLN - SURFACE DAMAGE / ROW   \$5.0   8036.1310   PLN - PEMANENT EASEMENT   \$24,000.00   8036.1400   PLN - ROAD LOCATIONS PITS   \$5.0   8036.1500   PLN - REMANENT EASEMENT   \$24,000.00   8036.1400   PLN - ROAD LOCATIONS PITS   \$5.0   8036.1500   PLN - REMANENT EASEMENT   \$5.0   8036.1500   PLN - TRANSPORTATION TRUCKING   \$5.0   \$5.0   8036.1700   PLN - RENTAL EQUIPMENT   \$5.0   8036.1900   PLN - WASTE DISPOSAL   \$5.0   8036.2000   PLN - WASTE DISPOSAL   \$5.0   8036.2000   PLN - CONTRACT LABOR   \$5.0   8036.2000   PLN - FRAC TANK RENTAL   \$5.0   8036.2000   PLN - SUPERVISION   \$5.0   8036.2000   PLN - SUPERVISION   \$5.0   8036.2000   PLN - PIDELINE   \$5.0   8036.2000   PLN - PIDELINE   \$5.0   8036.2000   PLN - SUPERVISION   \$5.0   8036.3000   PLN - PIDELINE   \$5.0   8036.3000   PLN - SUPERVISION   \$5.0   8036.3000   PLN - POWER DISTRIBUTION MATERIAL   \$5.0   8036.3000   PLN - POWER DISTRIBUTION MATERIAL   \$5.0   8036.4000   PLN - SUPERVISION   \$5.0   8036.400	Account	Description	Total (\$)	Account	Description	Total (\$
8036.1310   PLN - PEMANENT EASEMENT   \$24,000.00   8036.1400   PLN - ROAD LOCATIONS PITS   \$.6.6   8036.1500   PLN - MATERIALS & SUPPLIES   \$.00   8036.1600   PLN - TRANSPORTATION TRUCKING   \$.6.6   8036.1700   PLN - RENTAL EQUIPMENT   \$.00   8036.1900   PLN - WATER DISPOSAL / SWD   \$.6.6   8036.2000   PLN - WASTE DISPOSAL   \$.00   8036.2100   PLN - PERTAL EQUIPMENT   \$.6.6   8036.2200   PLN - CONTRACT LABOR   \$.00   8036.2200   PLN - FRAC TANK RENTAL   \$.6.6   8036.2400   PLN - SUPERVISION   \$.00   8036.2500   PLN - FRAC TANK RENTAL   \$.6.6   8036.2700   PLN - PIPELINE   \$.313.632.00   8036.2800   PLN - FLOWLINE   \$.6.6   8036.3200   PLN - TRANS BATTERY   \$.00   8036.3000   PLN - SEPARATOR / SCRUBBER   \$.6.6   8036.33010   PLN - TREATING EQUIPMENT   \$.00   8036.3000   PLN - SEPARATOR / SCRUBBER   \$.6.6   8036.3300   PLN - PUMP   \$.00   8036.3000   PLN - SEPARATOR / SCRUBBER   \$.6.6   8036.3500   PLN - COMPRESSOR   \$.00   8036.3600   PLN - ELECTRICAL SUPPLIES   \$.6.6   8036.3610   PLN - POWER DISTRIBUTION MATERIAL   \$.8.333.33   8036.3610   PLN - POWER DISTRIBUTION LABOR   \$.8.333.33   8036.3700   PLN - AUTOMATION   \$.00   8036.4000   PLN - SAFETY / ENVIRONMENTAL   \$.6.6   8036.3400   PLN - COMPANY LABOR   \$.6.6   8036.3400	8036.1000	PLN - PERMITS LICENSES ETC	\$.00	8036.1100	PLN - STAKING & SURVEYING	\$.00
8036.1500   PLN - MATERIALS & SUPPLIES   \$.00   \$036.1600   PLN - TRANSPORTATION TRUCKING   \$.00	8036.1200	PLN - LEGAL TITLE SERVICES	\$.00	8036.1300	PLN - SURFACE DAMAGE / ROW	\$.00
8036.1700   PLN - RENTAL EQUIPMENT   \$.00   \$.0036.1900   PLN - WATER DISPOSAL / SWD   \$.50	8036.1310	PLN - PEMANENT EASEMENT	\$24,000.00	8036.1400	PLN - ROAD LOCATIONS PITS	\$.00
8036.2000   PLN - WASTE DISPOSAL   \$.00   8036.2100   PLN - INSPECTION & TESTING   \$.60	8036.1500	PLN - MATERIALS & SUPPLIES	\$.00	8036.1600	PLN - TRANSPORTATION TRUCKING	\$.00
8036.2200   PLN - CONTRACT LABOR   S.00   8036.2300   PLN - FRAC TANK RENTAL   S.00   8036.2400   PLN - SUPERVISION   S.00   8036.2500   PLN - CONSULTING SERVICES   S.00   8036.2700   PLN - PIPELINE   \$313,632.00   8036.2800   PLN - FLOWLINE   S.00   8036.2700   PLN - TANK BATTERY   S.00   8036.3000   PLN - SEPARATOR / SCRUBBER   S.00   8036.3100   PLN - TREATING EQUIPMENT   S.00   8036.3000   PLN - VALVES FITTINGS & PIPE   S.00   8036.3300   PLN - CONTRACT LABOR/ROLL   S.00   S.00   S.00   S.00   8036.3300   PLN - POWER DISTRIBUTION MATERIAL   S.00   S.00   S.00   S.00   S.00   S.00   S.00   8036.3400   PLN - POWER DISTRIBUTION MATERIAL   S.00   S.00   S.00   S.00   S.00   S.00   S.00   8036.3400   PLN - LUTOMATION   S.00   S.00   S.00   S.00   S.00   S.00   8036.4300   PLN - CONTINGENCY   S.00   8036.4300   PLN - CONTINGENCY   S.00   8040.1400   IFC - ROADS LOCATIONS / PITS   S.00   S.00   S.00   S.00   S.00   S.00   S.00   8040.1400   IFC - WIRELINE OPENICASED HOLE   S.50   S.00   S.	8036.1700	PLN - RENTAL EQUIPMENT	\$.00	8036.1900	PLN - WATER DISPOSAL / SWD	\$.00
8036.2400   PLN - SUPERVISION   \$.00   8036.2500   PLN - CONSULTING SERVICES   \$.60.8036.2700   PLN - PIPELINE   \$.313.632.00   8036.2800   PLN - FLOWLINE   \$.60.8036.2900   PLN - TANK BATTERY   \$.00   8036.3000   PLN - SEPARATOR / SCRUBBER   \$.60.8036.3100   PLN - TREATING EQUIPMENT   \$.00   8036.3200   PLN - VALVES FITTINGS & PIPE   \$.60.8036.3300   PLN - PUMP   \$.00   8036.3400   PLN - METER   \$.60.8036.3300   PLN - PUMP   \$.00   8036.3400   PLN - METER   \$.60.8036.3500   PLN - COMPRESSOR   \$.00   8036.3600   PLN - ELECTRICAL SUPPLIES   \$.60.8036.3610   PLN - POWER DISTRIBUTION MATERIAL   \$.8333.33   8036.3620   PLN - POWER DISTRIBUTION LABOR   \$.8333.33   8036.3620   PLN - POWER DISTRIBUTION LABOR   \$.8333.33   8036.3620   PLN - SAFETY / ENVIRONMENTAL   \$.60.8036.4300   PLN - CONTINGENCY   \$.00   8036.4400   PLN - COMPANY LABOR   \$.60.8036.4400   PLN - COMPA	8036.2000	PLN - WASTE DISPOSAL	\$.00	8036.2100	PLN - INSPECTION & TESTING	\$.00
8036.2700         PLN - PIPELINE         \$313,632.00         8036,2800         PLN - FLOWLINE         \$.6           8036.2900         PLN - TANK BATTERY         \$.00         8036,3000         PLN - SEPARATOR / SCRUBBER         \$.0           8036.3100         PLN - TREATING EQUIPMENT         \$.00         8036,3200         PLN - VALVES FITTINGS & PIPE         \$.0           8036.3300         PLN - PUMP         \$.00         8036,3400         PLN - METER         \$.0           8036.3500         PLN - COMPRESSOR         \$.00         8036,3600         PLN - ELECTRICAL SUPPLIES         \$.0           8036.3700         PLN - POWER DISTRIBUTION MATERIAL         \$8,333,33         8036,6200         PLN - POWER DISTRIBUTION LABOR         \$8,333,33           8036.4300         PLN - AUTOMATION         \$.00         8036,4400         PLN - SAFETY / ENVIRONMENTAL         \$.0           8036.4500         PLN - INSURANCE         \$.00         8036,4400         PLN - COMPANY LABOR         \$.0           8040.1100         IFC - COADS LOCATIONS / PITS         \$.00         8040,1200         IFC - COMPLETION RIG         \$9,200.0           8040.1400         IFC - ROADS LOCATIONS / PITS         \$.00         8040,1200         IFC - FUEL / POWER         \$.0           8040.1400         IFC - ROADS LOCATIONS / PITS <td>8036.2200</td> <td>PLN - CONTRACT LABOR</td> <td>\$.00</td> <td>8036.2300</td> <td>PLN - FRAC TANK RENTAL</td> <td>\$.00</td>	8036.2200	PLN - CONTRACT LABOR	\$.00	8036.2300	PLN - FRAC TANK RENTAL	\$.00
8036.2900   PLN - TANK BATTERY   \$.00   8036.3000   PLN - SEPARATOR / SCRUBBER   \$.00   8036.3100   PLN - TREATING EQUIPMENT   \$.00   8036.3200   PLN - VALVES FITTINGS & PIPE   \$.00   8036.3300   PLN - PUMP   \$.00   8036.3400   PLN - METER   \$.00   8036.3500   PLN - COMPRESSOR   \$.00   8036.3600   PLN - ELECTRICAL SUPPLIES   \$.00   8036.3610   PLN - POWER DISTRIBUTION MATERIAL   \$.8,333.33   8036.3620   PLN - POWER DISTRIBUTION LABOR   \$.8,333.33   8036.36300   PLN - AUTOMATION   \$.00   8036.4000   PLN - SAFETY / ENVIRONMENTAL   \$.00   8036.4300   PLN - COMPANY LABOR   \$.00   8036.4400   PLN - COMPANY LABOR   \$.00   ROW LABOR   \$.	8036.2400	PLN - SUPERVISION	\$.00	8036.2500	PLN - CONSULTING SERVICES	\$.00
8036.3100         PLN - TREATING EQUIPMENT         \$.00         8036.3200         PLN - VALVES FITTINGS & PIPE         \$.00           8036.3300         PLN - PUMP         \$.00         8036.3400         PLN - METER         \$.00           8036.3500         PLN - COMPRESSOR         \$.00         8036.3600         PLN - ELECTRICAL SUPPLIES         \$.00           8036.3610         PLN - POWER DISTRIBUTION MATERIAL         \$8,333.33         8036.3620         PLN - POWER DISTRIBUTION LABOR         \$8,333.33           8036.3700         PLN - AUTOMATION         \$.00         8036.4000         PLN - SAFETY / ENVIRONMENTAL         \$.00           8036.4300         PLN - INSURANCE         \$.00         8036.4400         PLN - COMPANY LABOR         \$.00           8036.4500         PLN - CONTINGENCY         \$.00         8040.100         PLN - COMPANY LABOR         \$.00           8040.1100         IFC - ROADS LOCATIONS / PITS         \$.00         8040.1200         IFC - COMPLETION RIG         \$9,200.00           8040.1400         IFC - WIRELINE OPEN/CASED HOLE         \$5,500.00         8040.1500         IFC - FUEL / POWER         \$.00           8040.1600         IFC - COILED TUBING         \$.00         8040.1700         IFC - FUEL / POWER         \$.00           8040.2000         IFC - FRAC WATER RECOVE	8036.2700	PLN - PIPELINE	\$313,632.00	8036.2800	PLN - FLOWLINE	\$.00
8036.3300   PLN - PUMP   \$.00   8036.3400   PLN - METER   \$.00   8036.3500   PLN - COMPRESSOR   \$.00   8036.3600   PLN - ELECTRICAL SUPPLIES   \$.00   \$.00   8036.3610   PLN - POWER DISTRIBUTION MATERIAL   \$8.333.33   8036.3620   PLN - POWER DISTRIBUTION LABOR   \$8.333.33   8036.3700   PLN - AUTOMATION   \$8.333.33   8036.3620   PLN - POWER DISTRIBUTION LABOR   \$8.333.33   8036.3400   PLN - SAFETY / ENVIRONMENTAL   \$0.00   \$0.00   PLN - SAFETY / ENVIRONMENTAL   \$0.00   PLN - COMPANY LABOR   \$0.00   PLN - SAFETY / ENVIRONMENTAL   \$0.00   PLN - COMPANY LABOR   \$0.00   PLN - SAFETY / ENVIRONMENTAL   \$0.00   PLN - COMPANY LABOR   \$0.00   PLN - SAFETY / ENVIRONMENTAL   \$0.00   PLN - SAFETY /	8036.2900	PLN - TANK BATTERY	\$.00	8036.3000	PLN - SEPARATOR / SCRUBBER	\$.00
8036.3500   PLN - COMPRESSOR   \$.00   8036.3600   PLN - ELECTRICAL SUPPLIES   \$.00	8036.3100	PLN - TREATING EQUIPMENT	\$.00	8036.3200	PLN - VALVES FITTINGS & PIPE	\$.00
8036.3610         PLN - POWER DISTRIBUTION MATERIAL         \$8,333.33         8036.3620         PLN - POWER DISTRIBUTION LABOR         \$8,333.33           8036.3700         PLN - AUTOMATION         \$.00         8036.4000         PLN - SAFETY / ENVIRONMENTAL         \$.0           8036.4300         PLN - INSURANCE         \$.00         8036.4400         PLN - COMPANY LABOR         \$.0           8036.4500         PLN - CONTINGENCY         \$.00         S.00	8036.3300	PLN - PUMP	\$.00	8036.3400	PLN - METER	\$.00
8036.3700         PLN - AUTOMATION         \$.00         8036.4000         PLN - SAFETY / ENVIRONMENTAL         \$.00           8036.4300         PLN - INSURANCE         \$.00         8036.4400         PLN - COMPANY LABOR         \$.0           8036.4500         PLN - CONTINGENCY         \$.00         S.00	8036.3500	PLN - COMPRESSOR	\$.00	8036.3600	PLN - ELECTRICAL SUPPLIES	\$.00
8036.4300         PLN - INSURANCE         \$.00           8036.4500         PLN - CONTINGENCY         \$.00           Account         Description         Total (\$)         Account         Description         Total (\$)           8040.1100         IFC - ROADS LOCATIONS / PITS         \$.00         8040.1200         IFC - COMPLETION RIG         \$9,200.0           8040.1400         IFC - WIRELINE OPEN/CASED HOLE         \$5,500.00         8040.1500         IFC - FUEL / POWER         \$.0           8040.1600         IFC - COILED TUBING         \$.00         8040.1700         IFC - CEMENTING & SERVICES         \$.0           8040.1899         IFC - FRAC WATER RECOVERY         \$227,470.28         8040.1900         IFC - INSPECTION & TESTING         \$.0           8040.2000         IFC - TRUCKING/VACUUM/TRANSP         \$20,000.00         8040.2200         IFC - ELECTRIC LOGGING/PERFORATING         \$.0           8040.2300         IFC - COMPLETION FLUID         \$.00         8040.2400         IFC - CASING CREW AND TOOLS         \$.0           8040.2600         IFC - CONTRACT LABOR/ROUSTABOUT         \$.00         8040.2800         IFC - MATERIAL & SUPPLIES         \$150,000.00	8036.3610	PLN - POWER DISTRIBUTION MATERIAL	\$8,333.33	8036.3620	PLN - POWER DISTRIBUTION LABOR	\$8,333.33
8036.4500         PLN - CONTINGENCY         \$.00           Account         Description         Total (\$)         Account         Description         Total (\$)           8040.1100         IFC - ROADS LOCATIONS / PITS         \$.00         8040.1200         IFC - COMPLETION RIG         \$9,200.0           8040.1400         IFC - WIRELINE OPEN/CASED HOLE         \$5,500.00         8040.1500         IFC - FUEL / POWER         \$.0           8040.1600         IFC - COILED TUBING         \$.00         8040.1700         IFC - CEMENTING & SERVICES         \$.0           8040.1899         IFC - FRAC WATER RECOVERY         \$227,470.28         8040.1900         IFC - INSPECTION & TESTING         \$.0           8040.2000         IFC - TRUCKING/VACUUM/TRANSP         \$20,000.00         8040.2200         IFC - ELECTRIC LOGGING/PERFORATING         \$.0           8040.2300         IFC - COMPLETION FLUID         \$.00         8040.2400         IFC - CASING CREW AND TOOLS         \$.0           8040.2600         IFC - CONTRACT LABOR/ROUSTABOUT         \$.00         8040.2800         IFC - MATERIAL & SUPPLIES         \$150,000.00	8036.3700	PLN - AUTOMATION	\$.00	8036.4000	PLN - SAFETY / ENVIRONMENTAL	\$.00
Account         Description         Total (\$)         Account         Description         Total (\$)           8040.1100         IFC - ROADS LOCATIONS / PITS         \$.00         8040.1200         IFC - COMPLETION RIG         \$9,200.0           8040.1400         IFC - WIRELINE OPEN/CASED HOLE         \$5,500.00         8040.1500         IFC - FUEL / POWER         \$.0           8040.1600         IFC - COILED TUBING         \$.00         8040.1700         IFC - CEMENTING & SERVICES         \$.0           8040.1899         IFC - FRAC WATER RECOVERY         \$227,470.28         8040.1900         IFC - INSPECTION & TESTING         \$.0           8040.2000         IFC - TRUCKING/VACUUM/TRANSP         \$20,000.00         8040.2200         IFC - ELECTRIC LOGGING/PERFORATING         \$.0           8040.2300         IFC - COMPLETION FLUID         \$.00         8040.2400         IFC - CASING CREW AND TOOLS         \$.0           8040.2600         IFC - CONTRACT LABOR/ROUSTABOUT         \$.00         8040.2800         IFC - MATERIAL & SUPPLIES         \$150,000.00	8036.4300	PLN - INSURANCE	\$.00	8036.4400	PLN - COMPANY LABOR	\$.00
8040.1100         IFC - ROADS LOCATIONS / PITS         \$.00         8040.1200         IFC - COMPLETION RIG         \$9,200.0           8040.1400         IFC - WIRELINE OPEN/CASED HOLE         \$5,500.00         8040.1500         IFC - FUEL / POWER         \$.0           8040.1600         IFC - COILED TUBING         \$0.00         8040.1700         IFC - CEMENTING & SERVICES         \$.0           8040.1899         IFC - FRAC WATER RECOVERY         \$227,470.28         8040.1900         IFC - INSPECTION & TESTING         \$.0           8040.2000         IFC - TRUCKING/VACUUM/TRANSP         \$20,000.00         8040.2200         IFC - ELECTRIC LOGGING/PERFORATING         \$.0           8040.2300         IFC - COMPLETION FLUID         \$.0         8040.2400         IFC - CASING CREW AND TOOLS         \$.0           8040.2600         IFC - CONTRACT LABOR/ROUSTABOUT         \$.00         8040.2800         IFC - MATERIAL & SUPPLIES         \$150,000.00	8036.4500	PLN - CONTINGENCY	\$.00			
8040.1100         IFC - ROADS LOCATIONS / PITS         \$.00         8040.1200         IFC - COMPLETION RIG         \$9,200.0           8040.1400         IFC - WIRELINE OPEN/CASED HOLE         \$5,500.00         8040.1500         IFC - FUEL / POWER         \$.0           8040.1600         IFC - COILED TUBING         \$0.00         8040.1700         IFC - CEMENTING & SERVICES         \$.0           8040.1899         IFC - FRAC WATER RECOVERY         \$227,470.28         8040.1900         IFC - INSPECTION & TESTING         \$.0           8040.2000         IFC - TRUCKING/VACUUM/TRANSP         \$20,000.00         8040.2200         IFC - ELECTRIC LOGGING/PERFORATING         \$.0           8040.2300         IFC - COMPLETION FLUID         \$.0         8040.2400         IFC - CASING CREW AND TOOLS         \$.0           8040.2600         IFC - CONTRACT LABOR/ROUSTABOUT         \$.00         8040.2800         IFC - MATERIAL & SUPPLIES         \$150,000.00	-			Account	Description	Tatal /é
8040.1400         IFC - WIRELINE OPEN/CASED HOLE         \$5,500.00         8040.1500         IFC - FUEL / POWER         \$.00           8040.1600         IFC - COILED TUBING         \$.00         8040.1700         IFC - CEMENTING & SERVICES         \$.00           8040.1899         IFC - FRAC WATER RECOVERY         \$227,470.28         8040.1900         IFC - INSPECTION & TESTING         \$.0           8040.2000         IFC - TRUCKING/VACUUM/TRANSP         \$20,000.00         8040.2200         IFC - ELECTRIC LOGGING/PERFORATING         \$.0           8040.2300         IFC - COMPLETION FLUID         \$.00         8040.2400         IFC - CASING CREW AND TOOLS         \$.0           8040.2600         IFC - CONTRACT LABOR/ROUSTABOUT         \$.00         8040.2800         IFC - MATERIAL & SUPPLIES         \$150,000.00						
8040.1600         IFC - COILED TUBING         \$.00         8040.1700         IFC - CEMENTING & SERVICES         \$.00           8040.1899         IFC - FRAC WATER RECOVERY         \$227,470.28         8040.1900         IFC - INSPECTION & TESTING         \$.0           8040.2000         IFC - TRUCKING/VACUUM/TRANSP         \$20,000.00         8040.2200         IFC - ELECTRIC LOGGING/PERFORATING         \$.0           8040.2300         IFC - COMPLETION FLUID         \$.00         8040.2400         IFC - CASING CREW AND TOOLS         \$.0           8040.2600         IFC - CONTRACT LABOR/ROUSTABOUT         \$.00         8040.2800         IFC - MATERIAL & SUPPLIES         \$150,000.00						
8040.1899         IFC - FRAC WATER RECOVERY         \$227,470.28         8040.1900         IFC - INSPECTION & TESTING         \$.0           8040.2000         IFC - TRUCKING/VACUUM/TRANSP         \$20,000.00         8040.2200         IFC - ELECTRIC LOGGING/PERFORATING         \$.0           8040.2300         IFC - COMPLETION FLUID         \$.0         8040.2400         IFC - CASING CREW AND TOOLS         \$.0           8040.2600         IFC - CONTRACT LABOR/ROUSTABOUT         \$.00         8040.2800         IFC - MATERIAL & SUPPLIES         \$150,000.00						\$.00
8040.2000         IFC - TRUCKING/VACUUM/TRANSP         \$20,000.00         8040.2200         IFC - ELECTRIC LOGGING/PERFORATING         \$.0           8040.2300         IFC - COMPLETION FLUID         \$.0         8040.2400         IFC - CASING CREW AND TOOLS         \$.0           8040.2600         IFC - CONTRACT LABOR/ROUSTABOUT         \$.00         8040.2800         IFC - MATERIAL & SUPPLIES         \$150,000.00						
8040.2300         IFC - COMPLETION FLUID         \$.00         8040.2400         IFC - CASING CREW AND TOOLS         \$.00           8040.2600         IFC - CONTRACT LABOR/ROUSTABOUT         \$.00         8040.2800         IFC - MATERIAL & SUPPLIES         \$150,000.0						\$.00
8040.2600 IFC - CONTRACT LABOR/ROUSTABOUT \$.00 8040.2800 IFC - MATERIAL & SUPPLIES \$150,000.0						\$.00
						\$.00
0040.2300 IFC - WELL TESTING / PLOWBACK \$.00						
	0040.2900	IFC - WELL TESTING / FLOWBACK	\$.00	8040.3100	IFG - WELLHEAD/FRAG TREE REPAIR	\$.00

8040.3200	IFC - FISHING TOOLS & SERVICES	\$70,000.00	8040.3400	IFC - RENTAL EQUIPMENT	\$3,600.00
8040.3500	IFC - WELLSITE SUPERVISION	\$5,000.00	8040.3700	IFC - SAFETY / ENVIRONMENTAL	\$.00
8040.4200	IFC - CONTINGENCY	\$.00	8040.4400	IFC - COMPANY LABOR	\$.00
8040.4500	IFC - SWABBING	\$.00	8040.2500	IFC - WELL STIMULATION/FRACTURE	\$5,000.00
Account	Description	Total (\$)	Account	Description	Total (\$)
8045.1100	TFC - TUBING	\$65,000.00	8045.1200	TFC - SUCKER RODS & ACCESSORY	\$.00
8045.1300	TFC - DOWNHOLE ARTIFICIAL LIFT EQPT	\$25,000.00	8045.1500	TFC - SUBSURFACE PUMPS	\$.00
8045.1600	TFC - PROD LINER & EQUIPMENT	\$.00	8045.1700	TFC - PACKER/DOWNHOLE TOOLS	\$8,500.00
8045.1900	TFC - PUMPING UNITS /SURFACE LIFT EQUIPMENT	\$.00	8045.2000	TFC - WELLHEAD EQUIPMENT	\$18,900.00
8045.2500	TFC - VALVES / CONNECTIONS / FITINGS	\$40,000.00	8045.3100	TFC - MEASURMENT EQUIPMENT	\$15,000.00
8045.3200	TFC - COMM, TELEMETRY & AUTOMATION	\$.00	8045.3400	TFC - CONTRACTOR LABOR INSTALL	\$40,000.00
8045.3500	TFC - CONTINGENCY	\$.00	8045.4400	TFC - COMPANY LABOR	\$.00



September 7, 2021

RE: Tostada 7 State Com #602H

SHL: 210' FNL Sec. 7 & 1390' FEL Sec. 7 T22S R35E BHL: 100' FSL Sec. 18 & 640' FEL Sec. 18 T22S R35E

Lea County, New Mexico

To Whom it May Concern:

Centennial Resource Production, LLC ("CRP") proposes to drill and complete the Tostada 7 State Com #602H as a horizontal well to test the Bone Spring Formation at a TVD of 10,900 feet. The E/2 of Section 7, Township 22 South, Range 35 East and the E/2 of Section 18, Township 22 South, Range 35 East, Lea County, New Mexico will be dedicated to the well as the proration unit being a total of 640.00 acres. Please see the enclosed AFE in the amount of \$8,726,301.00

Upon your response we will send a Joint Operating Agreement ("JOA") with an effective date of September 1, 2021. The JOA contains a proposed overhead rate of \$8,000 per month for drilling and \$800 per month for producing and provides for a 100%/300%/300% non-consent penalty.

In the space provided below, please indicate your election and return one original copy of this letter along with an original copy of the enclosed AFE or email me a copy at gavin.smith@cdevinc.com. Should you have any questions, please call me at (720) 499-1474.

Best Regards

Gavin Smith, CPL Senior Landman



THE UNDERSIGNED HEREBY ELECTS <u>TO PARTICIPATE</u> IN THE CAPTIONED TOSTADA 7 STATE COM #602H WELLBORE AND TO WAIVE THE NEED FOR A COMPLETION ELECTION.

AGREED TO and ACCEPTED this	day of	, 2021.	
Owner Name:			
Signature:			
Ву:			
Title:			
THE UNDERSIGNED HEREBY ELECTS 7 STATE COM #602H WELLBORE, AN			STADA
AGREED TO and ACCEPTED this	day of	, 2021.	
Owner Name:			
Signature:			
Ву:			
Title:			



# **Authorization for Expenditure**

AFE Number	401844	Original
Drilling Total (\$)	\$3,154,283	
Completion Total (\$)	\$3,441,467	
Facilities Total (\$)	\$1,422,381	P
Flowback Total (\$)	\$708,170	
AFE Total (\$)	\$8,726,301	

AFE Description				
Property Name	Well: Tostada 7 State Com 602H	State	New Mexico	
AFE Type	Drill and Complete			
Operator	Centennial Resource Production, LLC	Field	Delaware Basin - NM	
Scheduled Spud Date	Dec 29, 2021	Estimated TVD (ft)		
Target Zone	TBSG SAND	Estimated MD (ft)		

Non Operator Approval						
Company						
Approved By						
Title						
Date						

#### **Cost Estimate**

Account	Description	Total (\$)	Account	Description	Total (\$)
8015.1000	IDC - PERMITS,LICENSES,ETC	\$15,000.00	8015.1100	IDC - STAKING & SURVEYING	\$15,000.00
8015.1200	IDC - LEGAL, TITLE SERVICES	\$13,000.00	8015.1300	IDC - SURFACE DAMAGE / ROW	\$15,000.00
8015.1400	IDC - ROAD, LOCATIONS, PITS	\$105,000.00	8015.1500	IDC - RIG MOB / TRUCKING	\$90,000.00
8015.1600	IDC - RIG MOB / STANDBY RATE	\$45,000.00	8015.1700	IDC - DAYWORK CONTRACT	\$336,000.00
8015.1800	IDC - FOOTAGE CONTRACT	\$.00	8015.1900	IDC - DIRECTNL DRILL & SURVEY	\$300,000.00
8015.2000	IDC - CONDUCTOR HOLE & SERVICE	\$27,500.00	8015.2100	IDC - WIRELINE SVCS CASED&OPEN	\$.00
8015.2200	IDC - BITS, TOOLS, STABILIZERS	\$70,000.00	8015.2300	IDC - FUEL / POWER	\$80,500.00
8015.2400	IDC - RIG WATER	\$17,000.00	8015.2500	IDC - MUD/CHEMICALS/ACIDIZING	\$165,000.00
8015.2600	IDC - MUD LOGGING	\$.00	8015.2700	IDC - INSPECTION, TESTING & REPAIR	\$55,000.00
8015.2800	IDC - CORE ANALYSIS	\$.00	8015.2900	IDC - OPEN/CASED HOLE LOGGING	\$.00
8015.3000	IDC - CEMENT SERV/FLOAT EQUIP	\$195,000.00	8015.3100	IDC - CASING CREW & TOOLS	\$65,000.00
8015.3200	IDC - CONTRACT LABOR/ROUSTABOUT	\$20,000.00	8015.3400	IDC - MATERIALS & SUPPLIES	\$5,000.00
8015.3500	IDC - TRUCKING/VACUUM/ TRANSP	\$18,000.00	8015.3600	IDC - SOLIDS CONTROL/ CLOSED LOOP SYSTEM	\$44,000.00
8015.3700	IDC - DISPOSAL	\$105,000.00	8015.3800	IDC - WELLHEAD PREPARE/REPAIR	\$30,500.00
8015.3900	IDC - FISHING TOOLS & SERVICES	\$.00	8015.4100	IDC - RENTAL EQUIPMENT	\$45,000.00
8015.4200	IDC - MANCAMP	\$47,000.00	8015.4300	IDC - WELLSITE SUPERVISION	\$99,000.00
8015.4400	IDC - SUPERVISION/ENGINEERING	\$.00	8015.4600	IDC - SAFETY / ENVIRONMENTAL	\$12,400.00
8015.4800	IDC - OVERHEAD	\$.00	8015.5000	IDC - WELL CONTROL INSURANCE	\$11,781.25
8015.5200	IDC - CONTINGENCY	\$130,960.88	8015.1310	IDC - PERMANENT EASEMENT	\$12,000.00
8015.1950	IDC - LOST IN HOLE	\$.00	8015.2150	IDC - DRILL BIT	\$84,000.00
8015.2350	IDC - FUEL/MUD	\$100,000.00			
Account	Description	Total (\$)	Account	Description	Total (\$)
8020.1000	TDC - CASING - CONDUCTOR	\$.00	8020.1100	TDC - CASING - SURFACE	\$68,796.88
8020.1200	TDC - CASING - INTERMEDIATE - 1	\$151,937.50	8020.1300	TDC - CASING - INTERMEDIATE 2	\$.00
8020.1400	TDC - CASING - PRODUCTION	\$434,031.25	8020.1500	TDC - WELLHEAD EQUIPMENT	\$65,875.00
8020.1700	TDC - PACKER/DOWNHOLE TOOLS	\$60,000.00	8020.1800	TDC - CONTINGENCY	\$.00
Account	Description	Total (\$)	Account	Description	Total (\$)
8025.1000	ICC - STAKING & SURVEYING	\$.00	8025.1100	ICC - ROAD, LOCATIONS, PITS	\$10,500.00

8025.1200	ICC - COMPLETION RIG	\$.00	902E 1400	ICC WIRELING OPEN/CASED HOLE	1 **********
8025.1500	ICC - FUEL / POWER	\$280,740.00		ICC - WIRELINE OPEN/CASED HOLE ICC - COILED TUBING	\$20,000.00 \$101,000.00
8025.1700	ICC - CEMENTING & SERVICES	\$.00	8025.1800	ICC - WATER DISPOSAL/VACUUM TRUCK	\$15,435.00
8025.1900	ICC - INSPECTION & TESTING	\$.00		ICC - TRUCKING	\$13,125.00
8025.2200	ICC - ELECTRIC LOGGING / PERFORATING	\$279,100.00	8025.2300	ICC - COMPLETION FLUIDS	\$10,000.00
8025.2400	ICC - CASING CREW AND TOOLS	\$.00	8025.2500	ICC - WELL STIMULATION/FRACTUR	\$1,830,482.00
8025.2600	ICC - CONTRACT LABOR/ROUSTABOUT	\$15,000.00	8025.3000	ICC - WATER HANDLING	\$150,298.00
8025.3100	ICC - WELLHEAD/FRACTREE REPAIR	\$40,000.00	8025.3200	ICC - FISHING TOOLS & SERVICES	\$.00
8025.3300	ICC - COMMUNICATIONS	\$.00	8025.3400	ICC - RENTAL EQUIPMENT	\$204,000.00
8025.3500	ICC - WELLSITE SUPERVISION	\$72,900.00	8025.3600	ICC - SUPERVISION/ENGINEERING	\$5,000.00
8025.3700	ICC - SAFETY / ENVIRONMENTAL	\$15,000.00	8025.3800	ICC - OVERHEAD	\$10,000.00
8025.4000	ICC - WELL CONTROL INSURANCE	\$.00	8025.4200	ICC - CONTINGENCY	\$.00
8025.3050	ICC - SOURCE WATER	\$321,637.00	8025.4400	ICC - COMPANY LABOR	\$.00
Account	Description	Total (\$)	Account	Description	Total (\$)
8030.1000	TCC - CASING - PRODUCTION	\$.00	8030.1600	TCC - PROD LINER & EQUIPMENT	\$.00
8030.1700	TCC - PACKER/DOWNHOLE TOOLS	\$.00	8030.2000	TCC - WELLHEAD EQUIPMENT	\$47,250.00
Account	Description				
8035.1400	FAC - ROAD LOCATIONS PITS	Total (\$) \$.00	8035.1600	Pescription FAC - TRANSPORTATION TRUCKING	Total (\$)
8035.2200	FAC - CONTRACT LABOR / ROUSTAB	\$177,500.00	8035.2400	FAC - SUPERVISION	\$10,000.00 \$16,000.00
8035.2700	FAC - P-LINE F-LINE LINEPIPE	\$.00	8035.2900	FAC - TANK BATTERY	
8035.3000	FAC - HEATER TREATER/SEPERATOR	\$115,000.00	8035.3200	FAC - VALVES FITTINGS & PIPE	\$174,900.00
8035.3300	FAC - CIRCULATING TRNSFER PUMP	\$21,750.00	8035.3400	FAC - WETER & LACT	\$152,000.00 \$136,250.00
8035.3600	FAC - ELECTRICAL	\$75,000.00	8035.3700	FAC - COMM TELEMETRY & AUTOMAT	\$55,000.00
8035.3800	FAC - FLARE/COMBUSTER	\$37,500.00	8035.4500	FAC - CONTINGENCY	\$67,732.43
8035.1300	FAC - SURFACE DAMAGE / ROW	\$.00	8035.1500	FAC - MATERIALS & SUPPLIES	\$.00
8035.1700	FAC - RENTAL EQUIPMENT	\$26,950.00	8035.1800	FAC - FUEL / POWER	\$.00
8035.1900	FAC - WATER DISPOSAL / SWD	\$.00	8035.2000	FAC - WASTE DISPOSAL	\$.00
8035.2100	FAC - INSPECTION & TESTING	\$.00	8035.2300	FAC - FRAC TANK RENTAL	\$.00
8035.2500	FAC - CONSULTING SERVICES	\$.00	8035.2600	FAC - INJECTION PUMP	\$.00
8035.3100	FAC - DEHYDRATOR EQUIPMENT	\$.00	8035.3500	FAC - COMPRESSOR	\$.00
8035.4000	FAC - SAFETY / ENVIRONMENTAL	\$2,500.00	8035.4100	FAC - OVERHEAD	\$.00
8035.4300	FAC - INSURANCE	\$.00	8035.1310	FAC - PEMANENT EASEMENT	\$.00
8035,4400	FAC - COMPANY LABOR	\$.00		THE TENNETT ENGINEET	<b>9.00</b>
Account	Description	Total (\$)	Account	Description	Total (\$)
8036.1000	PLN - PERMITS LICENSES ETC	\$.00	8036.1100	PLN - STAKING & SURVEYING	\$.00
8036.1200	PLN - LEGAL TITLE SERVICES	\$.00	8036.1300	PLN - SURFACE DAMAGE / ROW	\$.00
8036.1310	PLN - PEMANENT EASEMENT	\$24,000.00	8036.1400	PLN - ROAD LOCATIONS PITS	\$.00
8036.1500	PLN - MATERIALS & SUPPLIES	\$.00	8036.1600	PLN - TRANSPORTATION TRUCKING	\$.00
8036.1700	PLN - RENTAL EQUIPMENT	\$.00	8036,1900	PLN - WATER DISPOSAL / SWD	\$.00
8036.2000	PLN - WASTE DISPOSAL		8036.2100	PLN - INSPECTION & TESTING	\$.00
8036.2200	PLN - CONTRACT LABOR	\$.00		PLN - FRAC TANK RENTAL	\$.00
8036.2400	PLN - SUPERVISION	\$.00	8036.2500	PLN - CONSULTING SERVICES	\$.00
8036.2700	PLN - PIPELINE	\$313,632.00	8036.2800	PLN - FLOWLINE	\$.00
8036.2900	PLN - TANK BATTERY	\$.00	8036.3000	PLN - SEPARATOR / SCRUBBER	\$.00
8036.3100	PLN - TREATING EQUIPMENT	\$.00	8036.3200	PLN - VALVES FITTINGS & PIPE	\$.00
8036.3300	PLN - PUMP	\$.00		PLN - METER	\$.00
8036.3500	PLN - COMPRESSOR	\$.00	8036.3600	PLN - ELECTRICAL SUPPLIES	\$.00
8036.3610	PLN - POWER DISTRIBUTION MATERIAL	\$8,333.33	8036.3620	PLN - POWER DISTRIBUTION LABOR	\$8,333.33
8036.3700	PLN - AUTOMATION	\$.00	8036.4000	PLN - SAFETY / ENVIRONMENTAL	\$.00
8036.4300	PLN - INSURANCE	\$.00	8036.4400	PLN - COMPANY LABOR	\$.00
8036.4500	PLN - CONTINGENCY	\$.00			
Account	Description	Total (\$)	Account	Description	Total (\$)
8040.1100	IFC - ROADS LOCATIONS / PITS	\$.00	8040.1200	IFC - COMPLETION RIG	\$9,200.00
8040.1400	IFC - WIRELINE OPEN/CASED HOLE	\$5,500.00		IFC - FUEL / POWER	\$.00
8040.1600	IFC - COILED TUBING	\$.00	8040.1700	IFC - CEMENTING & SERVICES	\$.00
8040.1899	IFC - FRAC WATER RECOVERY	\$227,470.28	8040.1900	IFC - INSPECTION & TESTING	\$.00
8040.2000	IFC - TRUCKING/VACUUM/TRANSP	\$20,000.00	8040.2200	IFC - ELECTRIC LOGGING/PERFORATING	\$.00
8040.2300	IFC - COMPLETION FLUID	\$.00	8040.2400	IFC - CASING CREW AND TOOLS	\$.00
8040.2600	IFC - CONTRACT LABOR/ROUSTABOUT	\$.00	8040.2800	IFC - MATERIAL & SUPPLIES	\$150,000.00
8040.2900	IFC - WELL TESTING / FLOWBACK	\$.00	8040.3100	IFC - WELLHEAD/FRAC TREE REPAIR	\$.00
		•			

8040.3200	IFC - FISHING TOOLS & SERVICES	\$70,000.00	8040.3400	IFC - RENTAL EQUIPMENT	\$3,600.00
8040.3500	IFC - WELLSITE SUPERVISION	\$5,000.00	8040.3700	IFC - SAFETY / ENVIRONMENTAL	\$.00
8040.4200	IFC - CONTINGENCY	\$.00	8040.4400	IFC - COMPANY LABOR	\$.00
8040.4500	IFC - SWABBING	\$.00	8040.2500	IFC - WELL STIMULATION/FRACTURE	\$5,000.00
Account	Description	Total (\$)	Account	Description	Total (\$)
8045.1100	TFC - TUBING	\$65,000.00	8045.1200	TFC - SUCKER RODS & ACCESSORY	\$.00
8045.1300	TFC - DOWNHOLE ARTIFICIAL LIFT EQPT	\$25,000.00	8045.1500	TFC - SUBSURFACE PUMPS	\$.00
8045.1600	TFC - PROD LINER & EQUIPMENT	\$.00	8045.1700	TFC - PACKER/DOWNHOLE TOOLS	\$8,500.00
8045.1900	TFC - PUMPING UNITS /SURFACE LIFT EQUIPMENT	\$.00	8045.2000	TFC - WELLHEAD EQUIPMENT	\$18,900.00
8045.2500	TFC - VALVES / CONNECTIONS / FITINGS	\$40,000.00	8045.3100	TFC - MEASURMENT EQUIPMENT	\$15,000.00
8045.3200	TFC - COMM, TELEMETRY & AUTOMATION	\$.00	8045.3400	TFC - CONTRACTOR LABOR INSTALL	\$40,000.00
8045.3500	TFC - CONTINGENCY	\$.00	8045.4400	TFC - COMPANY LABOR	\$.00

#### Exhibit C-5

Date	Action				
September 7, 2021 Discussed planned development with MRC Permian					
September 8, 2021	Sent initial well proposals for Tostada 18 State Com #601H-#602H				
September 10, 2021	Attempted to contact remaining principle owners of Doil Oil & Gas Corp.				
	Contacted by Tony James at Atlas OBO Energy, LP and answered various questions				
September 29, 2021	about planned development				
October 5, 2021	Filed for compulsory pooling hearing				
October 7, 2021	Sent Atlas OBO Energy, LP an Operating Agreement to review				

BEFORE THE OIL CONSERVATION DIVISION
Santa Fe, New Mexico
Exhibit No. C5
Submitted by: Centennial Resource Production, LLC
Hearing Date: November 04, 2021
Case No. 22253

# STATE OF NEW MEXICO ENERGY, MINERALS AND NATURAL RESOURCES DEPARTMENT OIL CONSERVATION DIVISION

APPLICATION OF CENTENNIAL RESOURCE PRODUCTION, LLC FOR COMPULSORY POOLING, LEA COUNTY, NEW MEXICO.

**CASE NO. 22253** 

#### AFFIDAVIT OF ISABEL HARPER IN SUPPORT OF CASE NO. 22253

Isabel Harper, of lawful age and being first duly sworn, declares as follows:

- 1. My name is Isabel Harper. I work for Centennial Resource Production, LLC ("Centennial") as a Geologist.
- 2. I have previously testified before the New Mexico Oil Conservation Division as an expert witness in petroleum geology. My credentials as a petroleum geologist have been accepted by the Division and made a matter of record.
- 3. I am familiar with the application filed by Centennial in this case, and I have conducted a geologic study of the lands in the subject area.
- 4. Centennial is targeting the Third Bone Spring interval, within the Bone Spring formation, with the proposed **Tostada 7 State Com #601H well**, and **Tostada 7 State Com #602H well**.
- 5. **Centennial Exhibit D-1** are two project locator maps, reflecting the proposed spacing unit in Sections 7 and 18 in relation to the surrounding area. This map shows the proposed Third Bone Spring wells, depicted by dashed lines and the offseting Third Bone Spring Sand producing wells.

BEFORE THE OIL CONSERVATION DIVISION
Santa Fe, New Mexico
Exhibit No. D
Submitted by: Centennial Resource Production, LLC
Hearing Date: November 04, 2021
Case No. 22253

- 6. **Centennial Exhibit D-2** is a subsea structure map that I prepared for the Base of the Bone Spring formation and that is representative of the targeted intervals. The structure map shows that the formation is gently dipping to the Southwest in this area. I do not observe any faulting, pinchouts, or other geologic impediments to developing the targeted interval with horizontal wells in this area.
- 7. **Centennial Exhibit D-3** overlays a cross-section line in blue consisting of three wells penetrating the Bone Spring formation that I used to construct a stratigraphic cross-section from A to A'. I consider these wells to be representative of the geology in the area.
- 8. **Centennial Exhibit D-4** is a cross section using the representative wells depicted on Exhibit D-3. Each well in the cross-section contains gamma ray, resistivity, and porosity logs. The proposed targeted interval in the Bone Spring formations is labeled on the exhibit. The cross-section demonstrates that the targeted interval extends across the proposed spacing unit.
- 9. In my opinion, the stand-up orientation of the proposed wells is the preferred orientation for horizontal well development in this area and is appropriate to efficiently and effectively develop the subject acreage.
- 10. Based on my geologic study, the Bone Spring formation underlying the subject area is suitable for development by horizontal wells, and the acreage comprising the proposed spacing units will contribute more-or-less equally to the production from the wellbores.
- 11. In my opinion, the granting of Centennial application in this case will be in the best interest of conservation, the prevention of waste, and protection of correlative rights.
- 12. **Centennial Exhibits D-1** through **D-4** were either prepared by me or compiled under my direction and supervision.

FURTHER AFFIANT SAYETH NOT.

STATE OF COLORADO

COUNTY OF 1) enver

SUBSCRIBED and SWORN to before me this \_\_\_\_\_\_ day of \_\_\_\_\_ November

2021 by Isabel Harper.

Frances M. Ivers **NOTARY PUBLIC** STATE OF COLORADO

NOTARY ID 20214039707 MY COMMISSION EXPIRES October 07, 2025

My Commission Expires:

October 7, 2025

# **Bone Spring Pool**

#### Tostada State Com 601H, 602H

Released to Imaging: 11/3/2021 8:00:35 AM

Chorizo 12 State Com 603HR

0

Queso Blanco 13 State Com 602H

Merchant Livestock State Com 24 2H

24

Queso Blanco 13 State Com 603H

Chimichanga 12 State Com 601H

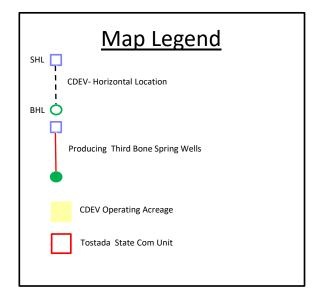
Chimichanga 12 State Com 602H

Gordita State Com 601H

6

Tostada State Com 602H

Tostada State Com 601H



#### BEFORE THE OIL CONSERVATION DIVISION

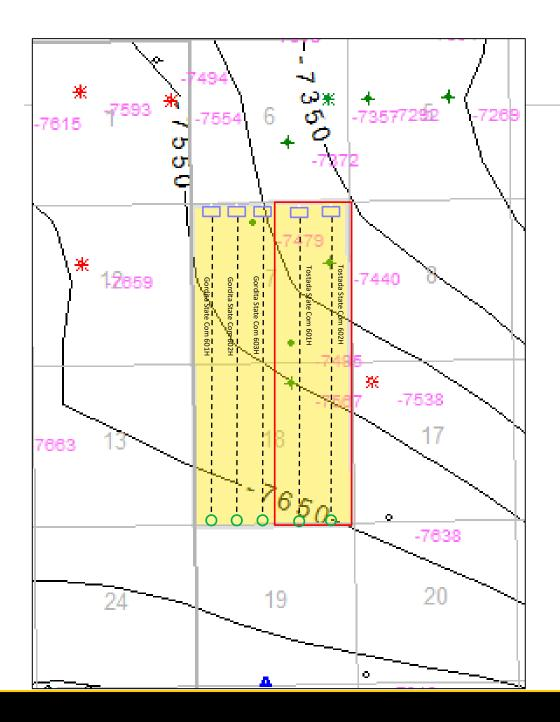
Santa Fe, New Mexico Exhibit No. D1

**Submitted by: Centennial Resource Production, LLC** 

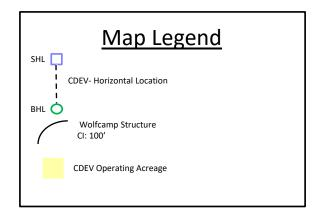
Hearing Date: November 04, 2021

Case No. 22253

Received by OCD: 11/2/2021 11:22:44 PM



# Bone Spring Pool WFMP Structure Grid

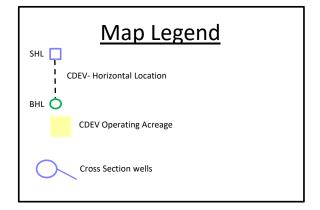


BEFORE THE OIL CONSERVATION DIVISION
Santa Fe, New Mexico
Exhibit No. D2
Submitted by: Centennial Resource Production, LLC
Hearing Date: November 04, 2021
Case No. 22253

# 12 Gordita State Com 601H Gordita State Com 602H 17 13 20 24

## **Cross Section TBSG Pool**

Tostada State Com 601H, 602H



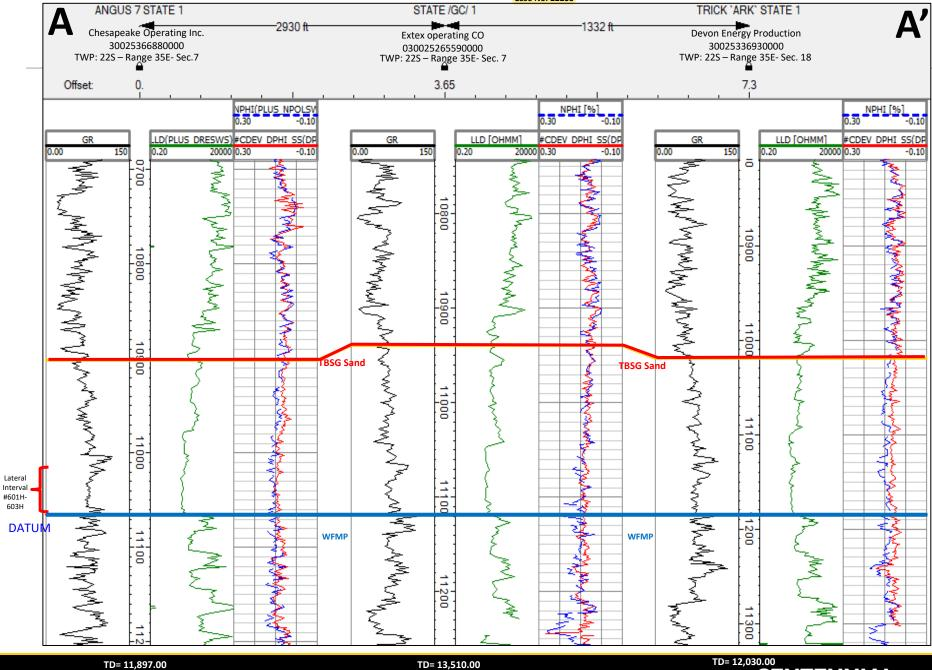
**BEFORE THE OIL CONSERVATION DIVISION** Santa Fe, New Mexico Exhibit No. D3 **Submitted by: Centennial Resource Production, LLC** Hearing Date: November 04, 2021 Case No. 22253

Page 34 of 39

#### BEFORE THE OIL CONSERVATION DIVISION Santa Fe, New Mexico

# Exhibit No. D4 Submitted by: Centennial Resource Production, LLC Hearing Date: November 04, 2021

Case No. 22253



# STATE OF NEW MEXICO DEPARTMENT OF ENERGY, MINERALS AND NATURAL RESOURCES OIL CONSERVATION DIVISION

APPLICATION OF CENTENNIAL RESOURCE PRODUCTION, LLC FOR COMPULSORY POOLING, LEA COUNTY, NEW MEXICO.

**CASE NO. 22253** 

#### **AFFIDAVIT**

STATE OF NEW MEXICO	)	
	) s	S
COUNTY OF SANTA FE	)	

Kaitlyn A. Luck, attorney in fact and authorized representative of Centennial Resource Production, LLC, the Applicant herein, being first duly sworn, upon oath, states that the above-referenced Application has been provided under the notice letters and proof of receipts attached hereto.

Kaitlyn A. Luck

SUBSCRIBED AND SWORN to before me this 2nd day of November, 2021 by Kaitlyn A. Luck.

My Commission Expires:

Nov. 12, 2023

OFFICIAL SEAL
Carla Garcia
NOTARY PUBLIC - STATE OF NEW MEXICO
My Commission Expires: NOV · 12, 2023

Notary Public

BEFORE THE OIL CONSERVATION DIVISION
Santa Fe, New Mexico
Exhibit No. E
Submitted by: Centennial Resource Production, LLC
Hearing Date: November 04, 2021
Case No. 22253



Kaitlyn A. Luck Associate Phone (505) 988-4421 kaluck@hollandhart.com

October 15, 2021

#### **VIA CERTIFIED MAIL** CERTIFIED RECEIPT REQUESTED

TO: ALL INTEREST OWNERS SUBJECT TO POOLING PROCEEDINGS

Re: Application of Centennial Resource Production, LLC for Compulsory Pooling, Lea County, New Mexico. Tostada 7 State Com #601H-602H well

Ladies & Gentlemen:

This letter is to advise you that Centennial Resource Production, LLC, has filed the enclosed application with the New Mexico Oil Conservation Division.

During the COVID-19 Public Health Emergency, state buildings are closed to the public and hearings will be conducted remotely. The hearing will be conducted on November 4, 2021 beginning at 8:15 a.m., until it is concluded. To participate in the electronic hearing, see the instructions posted on the OCD Hearings website: https://www.emnrd.nm.gov/ocd/hearing-info/.

You are not required to attend this hearing, but as an owner of an interest that may be affected by this application, you may appear and present testimony. Failure to appear at that time and become a party of record will preclude you from challenging the matter at a later date. Parties appearing in cases are required by Division Rule 19.15.4.13.B to file a Pre-hearing Statement four business days in advance of a scheduled hearing. This statement must be filed online or in person at the Division's Santa Fe office and should include: the names of the parties and their attorneys; a concise statement of the case; the names of all witnesses the party will call to testify at the hearing; the approximate time the party will need to present its case; and identification of any procedural matters that are to be resolved prior to the hearing.

If you have any questions about this matter, please contact Gavin Smith, at (720) 499-1474, or Gavin.Smith@cdevinc.com.

Sincerely,

Kaitlyn A. Luck

ATTORNEY FOR CENTENNIAL RESOURCE PRODUCTION, LLC

T 505.988.4421 F 505.983.6043 110 North Guadalupe, Suite 1, Santa Fe, NM 87501-1849 Mail to: P.O. Box 2208, Santa Fe, NM 87504-2208 www.hollandhart.com

Colorado

Montana Nevada New Mexico Wyoming

Utah Washington, D.C.

#### Centennial\_Tostada 601-602 Case No. 22253 Postal Delivery Report

TrackingNo	ToName	DeliveryAddress	City	State	Zip	USPS_Status
						We attempted to deliver your package at 11:38 am on October 18, 2021 in
						GOLDEN, CO 80401 but could not access the delivery location. We will
9414811898765850138549	Doil Oil & Gas Corporation	1536 Cole Blvd Ste 225	Lakewood	CO	80401-3413	redeliver on the next business day.
						Your item was delivered to the front desk, reception area, or mail room at
9414811898765850137245	Grewal Royaly, LLC	45 Rockefeller Plz Ste 2410	New York	NY	10111-2493	1:47 pm on October 25, 2021 in NEW YORK, NY 10111.
						Your item was delivered at 9:29 am on October 18, 2021 in FORT WORTH,
9414811898765850137283	Pegasus Resources, LLC	PO Box 470698	Ft Worth	TX	76147-0698	TX 76147.
						Your item was delivered at 9:28 am on October 18, 2021 in FORT WORTH,
9414811898765850137238	McMullen Minerals, LLC	PO Box 470857	Ft Worth	TX	76147-0857	TX 76147.
						Your item was delivered to an individual at the address at 1:09 pm on
9414811898765850137276	McMullen Minerals, LLC	2821 W 7th St Ste 515	Ft Worth	TX	76107-8912	October 18, 2021 in FORT WORTH, TX 76107.
						Your item was delivered to an individual at the address at 1:01 pm on
9414811898765850137818	Leo K. Birkby	10432 E Palo Brea Dr	Scottsdale	AZ	85262-3332	October 19, 2021 in SCOTTSDALE, AZ 85262.
						Your item was delivered to an individual at the address at 4:26 pm on
9414811898765850137856	Deets D. Justice	310 Pleasant Dr	Austin	TX	78746-5519	October 19, 2021 in AUSTIN, TX 78746.
						Your item was delivered to an individual at the address at 11:20 am on
9414811898765850137863	YMC Royalty Company, LP	15603 Kuykendahl Rd Ste 200	Houston	TX	77090-3655	October 19, 2021 in HOUSTON, TX 77090.
						Your item was delivered to an individual at the address at 11:20 am on
9414811898765850137801	Atlas OBO Energy	15603 Kuykendahl Rd Ste 200	Houston	TX	77090-3655	October 19, 2021 in HOUSTON, TX 77090.
						Your package will arrive later than expected, but is still on its way. It is
9414811898765850137849	SBI West Texas I, LLC	6702 Broadway St	Galveston	TX	77554-8906	currently in transit to the next facility.
						Your item was delivered to the front desk, reception area, or mail room at
9414811898765850137832	MRC Permian Company	5400 Lbj Fwy Ste 1500	Dallas	TX	75240-1017	11:07 am on October 18, 2021 in DALLAS, TX 75240.
						Your item was delivered to the front desk, reception area, or mail room at
9414811898765850138587	Doil Oil & Gas Corporation	12045 Tavel Cir	Dallas	TX	75230-2233	6:09 pm on October 18, 2021 in DALLAS, TX 75230.
						Your item was delivered to the front desk, reception area, or mail room at
9414811898765850138532	Pioneer Exploration, LLC	15603 Kuykendahl Rd Ste 200	Houston	TX	77090-3655	3:42 pm on October 21, 2021 in HOUSTON, TX 77056.
	Pioneer Exploration, LLC / Atlas					Your package will arrive later than expected, but is still on its way. It is
9414811898765850137214	Operating	3501 Allen Pkwy	Houston	TX	77019-1809	currently in transit to the next facility.
		,				Your item departed our COPPELL TX DISTRIBUTION CENTER destination
						facility on October 28, 2021 at 8:52 am. The item is currently in transit to
9414811898765850137252	Saba Energy, Inc.	2112 Hurd Dr	Irving	TX	75038-4332	the destination.
	571					Your item was returned to the sender on October 27, 2021 at 4:00 pm in
						SANTA FE, NM 87501 because the addressee moved and left no forwarding
9414811898765850137269	Saba Energy, Inc.	4500 W Illinois Ave Ste 213	Midland	TX	79703-5485	
	3,7					Your item was returned to the sender on October 27, 2021 at 4:00 pm in
						SANTA FE, NM 87501 because the addressee moved and left no forwarding
9414811898765850137221	Saba Energy, Inc.	1603 E 19th St Ste 202	Edmond	ок	73013-6625	,
	377					Your package will arrive later than expected, but is still on its way. It is
9414811898765850137207	Legacy Reserves Operating, LP	303 W Wall St Ste 1800	Midland	TX	79701-5106	currently in transit to the next facility.
	3 ,					Your item has been delivered to an agent for final delivery in MIDLAND, TX
	Legacy Reserves Operating, LP	15 Smith Rd Ste 3000	Midland	TX	79705-5461	79705 on October 18, 2021 at 11:05 am.

## Affidavit of Publication

STATE OF NEW MEXICO COUNTY OF LEA

I, Daniel Russell, Publisher of the Hobbs News-Sun, a newspaper published at Hobbs, New Mexico, solemnly swear that the clipping attached hereto was published in the regular and entire issue of said newspaper, and not a supplement thereof for a period of 1 issue(s).

> Beginning with the issue dated October 21, 2021 and ending with the issue dated October 21, 2021.

Publisher

Sworn and subscribed to before me this 21st day of October 2021.

My commission expires October 29, 2022

(Seal)



This newspaper is duly qualified to publish legal notices or advertisements within the meaning of Section 3, Chapter 167, Laws of 1937 and payment of fees for said

#### **LEGAL NOTICE** October 21, 2021

# STATE OF NEW MEXICO ENERGY, MINERALS AND NATURAL RESOURCES DEPARTMENT OIL CONSERVATION DIVISION SANTA FE, NEW MEXICO

The State of New Mexico, Energy Minerals and Natural Resources Department, Oil Conservation Division ("Division") hereby gives notice that the Division will hold public hearings before a hearing examiner on the following case. During the COVID-19 Public Health Emergency, state buildings are closed to the public and Division hearings will be conducted remotely. The public hearing for the following case will be electronic and conducted remotely. The hearing will be conducted on **Thursday, November 4, 2021, beginning at 8:15 a.m.** To participate in the electronic hearing, see the instructions posted below. The docket may be viewed at https://www.emnrd.nm.gov/ocd/hearing-info/ or obtained from Marlene Salvidrez, at Marlene Salvidrez@state.nm.us. Documents filed in the case may be viewed at http://ocdimage.emnrd.state.nm.us/imaging/CaseFileCriteria.aspx. If you are an individual with a disability who needs a reader, amplifier, qualified sign language interpreter, or other form of auxiliary aid or service to attend or participate in a hearing, contact Marlene Salvidrez at Marlene Salvidrez@state.nm.us, or the New Mexico Relay Network at 1-800-659-1779, no later than **October 24, 2021**.

Persons may view and participate in the hearings through the following link:

https://nmemnrd.webex.com/nmemnrd/onstage/g.php?MTID=e12bd776b32e14edf7deee3425ea99347 Event number: 2497 665 1056 Event password: JYvf8wjp55w

Join by video: 24976651056@nmemnrd.webex.com Numeric Password: 256526 You can also dial 173.243.2.68 and enter your meeting number

Join by audio: 1-844-992-4726 United States Toll Free

Access code: 2497 665 1056

STATE OF NEW MEXICO TO: All named parties and persons having any right, title, interest or claim in the following case and notice to the public.

(NOTE: All land descriptions herein refer to the New Mexico Principal Meridian whether or not so stated.)

To: All overriding royalty interest owners and pooled parties, including: Doil Oil & Gas Corporation; Pioneer Exploration, LLC; Pioneer Exploration, LLC / Atlas Operating; Saba Energy, Inc.; Legacy Reserves Operating, LP; Grewal (Royalty), LLC; Pegasus Resources, LLC; McMullen Minerals, LLC; Leo K. Birkby, his heirs and devisees; Deets D. Justice, his or her heirs and devisees; YMC Royalty Company, LP; Atlas OBO Energy; SBI West Texas I, LLC; and MRC Permian Company.

Case No. 22253: Application of Centennial Resource Production, LLC for compulsory pooling, Lea County, New Mexico. Applicant in the above-styled cause seeks an order pooling all uncommitted interests in the Bone Spring formation underlying a standard 640-acre, more or less, horizontal spacing unit comprised of the E/2 of Sections 7 and 18, Township 22 South, Range 35 East, NMPM, Lea County, New Mexico. Said horizontal spacing unit is to be dedicated to the proposed wells: (1) the Tostada 7 State Com #601H well, to be horizontally drilled from a surface location in the NW/4 NE/4 (Unit B) of Section 7, to a bottom hole location in the SW/4 SE/4 (Unit O) of Section 18; and (2) the Tostada 7 State Com #602H well, to be horizontally drilled from a surface location in the NW/4 NE/4 (Unit B) of Section 7, to a bottom hole location in the SE/4 SE/4 (Unit P) of Section 18. The completed interval of the proposed Tostada 7 State Com #601H well will remain within 330 feet of the quarter-quarter line separating the W/2 E/2 from the E/2 E/2 of Sections 7 and 18, to allow inclusion of this acreage into a standard horizontal well spacing unit. Also to be considered will be the cost of drilling and completing the wells and the allocation of the cost thereof, the actual operating costs and charges for supervision, the designation of applicant as operator of the wells, and a 200% charge for risk involved in drilling said wells. Said area is located approximately 14 miles west of Eunice, New Mexico.

67100754

**HOLLAND & HART LLC** PO BOX 2208 SANTA FE, NM 87504-2208 00259753

BEFORE THE OIL CONSERVATION DIVISION Santa Fe, New Mexico Exhibit No. F Submitted by: Centennial Resource Production, LLC Hearing Date: November 04, 2021 Case No. 22253