	Page 1 of	28
Incident ID	NRM2032955840	
District RP		
Facility ID		
Application ID		

Site Assessment/Characterization

This information must be provided to the appropriate district office no later than 90 days after the release discovery date.

What is the shallowest depth to groundwater beneath the area affected by the release?	99 (ft bgs)					
Did this release impact groundwater or surface water?	Yes X No					
Are the lateral extents of the release within 300 feet of a continuously flowing watercourse or any other significant watercourse?	Yes X No					
Are the lateral extents of the release within 200 feet of any lakebed, sinkhole, or playa lake (measured from the ordinary high-water mark)?						
Are the lateral extents of the release within 300 feet of an occupied permanent residence, school, hospital, institution, or church?	Yes No					
Are the lateral extents of the release within 500 horizontal feet of a spring or a private domestic fresh water well used by less than five households for domestic or stock watering purposes?						
Are the lateral extents of the release within 1000 feet of any other fresh water well or spring?	Yes X No					
Are the lateral extents of the release within incorporated municipal boundaries or within a defined municipal fresh water well field?						
Are the lateral extents of the release within 300 feet of a wetland?						
Are the lateral extents of the release overlying a subsurface mine?						
Are the lateral extents of the release overlying an unstable area such as karst geology?						
Are the lateral extents of the release within a 100-year floodplain?						
Did the release impact areas not on an exploration, development, production, or storage site?						
Attach a comprehensive report (electronic submittals in .pdf format are preferred) demonstrating the lateral and vertical extents of soi contamination associated with the release have been determined. Refer to 19.15.29.11 NMAC for specifics.						
Characterization Report Checklist: Each of the following items must be included in the report.						
 X Scaled site map showing impacted area, surface features, subsurface features, delineation points, and monitoring well Field data X Data table of soil contaminant concentration data X Depth to water determination X Determination of water sources and significant watercourses within ½-mile of the lateral extents of the release Boring or excavation logs X Photographs including date and GIS information X Topographic/Aerial maps X Laboratory data including chain of custody 	ls.					

If the site characterization report does not include completed efforts at remediation of the release, the report must include a proposed remediation plan. That plan must include the estimated volume of material to be remediated, the proposed remediation technique, proposed sampling plan and methods, anticipated timelines for beginning and completing the remediation. The closure criteria for a release are contained in Table 1 of 19.15.29.12 NMAC, however, use of the table is modified by site- and release-specific parameters.

Page 2 of 28

Incident ID	NRM2032955840
District RP	
Facility ID	
Application ID	

I hereby certify that the information given above is true and complete to the best of my knowledge and understand that pursuant to OCD rules and regulations all operators are required to report and/or file certain release notifications and perform corrective actions for releases which may endanger public health or the environment. The acceptance of a C-141 report by the OCD does not relieve the operator of liability should their operations have failed to adequately investigate and remediate contamination that pose a threat to groundwater, surface water, human health or the environment. In addition, OCD acceptance of a C-141 report does not relieve the operator of responsibility for compliance with any other federal, state, or local laws and/or regulations. Title: Environmental Professional Dale Woodall Printed Name: Signature: Dale Woodall Date: 4/3/2023 email: dale.woodall@dvn.com Telephone: __575-748-1839 **OCD Only** Jocelyn Harimon Date: 04/04/2023 Received by:

	Page 3 of	28
Incident ID	NRM2032955840	
District RP		
Facility ID		
Application ID		

Closure

The responsible party must attach information demonstrating they have complied with all applicable closure requirements and any conditions or directives of the OCD. This demonstration should be in the form of a comprehensive report (electronic submittals in .pdf format are preferred) including a scaled site map, sampling diagrams, relevant field notes, photographs of any excavation prior to backfilling, laboratory data including chain of custody documents of final sampling, and a narrative of the remedial activities. Refer to 19.15.29.12 NMAC.

Closure Report Attachment Checklist: Each of the following in	tems must be included in the closure report.							
X A scaled site and sampling diagram as described in 19.15.29.11 NMAC								
X Photographs of the remediated site prior to backfill or photos must be notified 2 days prior to liner inspection)	of the liner integrity if applicable (Note: appropriate OCD District office							
X Laboratory analyses of final sampling (Note: appropriate ODC	C District office must be notified 2 days prior to final sampling)							
Description of remediation activities								
and regulations all operators are required to report and/or file certain may endanger public health or the environment. The acceptance of should their operations have failed to adequately investigate and remuman health or the environment. In addition, OCD acceptance of a compliance with any other federal, state, or local laws and/or regular restore, reclaim, and re-vegetate the impacted surface area to the confidence with 19.15.29.13 NMAC including notification to the Operation of the Dale Woodall	ntions. The responsible party acknowledges they must substantially nditions that existed prior to the release or their final land use in							
OCD Only								
Received by: Jocelyn Harimon	Date: <u>04/04/2023</u>							
	of liability should their operations have failed to adequately investigate and water, human health, or the environment nor does not relieve the responsible or regulations.							
Closure Approved by:	Date:							
Printed Name:	Title:							



Pima Environmental Services 5614 N. Lovington Highway Hobbs, NM 88240 575-964-7740

April 3rd, 2023

NMOCD District 2 811 S. First Street Artesia, NM 88210

Bureau of Land Management 620 East Green Street Carlsbad, NM 88220

Re: Site Assessment, Remediation, Liner Inspection and Closure Report

Fighting Okra 18 CTB 2

GPS: Latitude 32.024271 Longitude -103.305947

UL -- E, Sec. 18, T26S, R34E

Lea County, NM

NMOCD Ref. No. NRM2032955840

Pima Environmental Services, LLC. (Pima) has been contracted by Devon Energy Production Company, LP (Devon) to perform a spill assessment, remediation activities, and submit this closure report for a produced water release that occurred at the Fighting Okra 18 CTB 2 (Fighting Okra). The initial C-141 was submitted on November 13th, 2020 (Appendix B). This incident was assigned Incident ID NRM2032955840 by the New Mexico Oil Conservation Division (NMOCD).

Site Characterization

The Fighting Okra is located approximately eight (8) miles southwest of Jal, NM. This spill site is in Unit E, Section 18, Township 26S, Range 34E, Latitude 32.024271 Longitude -103.305947, Eddy County, NM. Figure 1 references a Location Map.

According to the New Mexico Office of the State Engineer, depth to the nearest groundwater in this area is 99 feet below grade surface (BGS). According to the United States Geological Survey (USGS), the nearest groundwater is greater than 175 feet BGS. The closest waterway is an unnamed salt playa, located approximately 17.49 miles to the southeast of this location. See Appendix A for referenced water surveys. The Fighting Okra is in a low Karst area (Figure 3). A Topographic Map can be found in Figure 2.

Release Information

<u>NRM2032955840</u>: On November 2nd, 2020, a produced water release was reported due to lose bolts on a transfer pump. A total of 30 barrels of produced water was released with all 30 barrels being recovered. All fluid was contained within the lined containment.

A site map can be found in Figure 4.

Site Assessment and Liner Inspection

On March 27th, 2023, after sending the 48-hour notification via email, Pima Environmental conducted a liner inspection at this location. We concluded that this liner and containment maintained its integrity and was able to retain the fluids. The liner inspection form and photographic documentation can be found in Appendix C.

Closure Request

After careful review, Pima requests that this incident, NRM2032955840 be closed. Devon has complied with the applicable closure requirements set forth in rule 19.15.19.12 NMAC.

Should you have any questions or need additional information, please feel free to contact Sebastian Orozco at 619-721-4813 or Sebastian@pimaoil.com.

Respectfully,

Sebastian Orozeo

Sebastian Orozco Environmental Professional Pima Environment Services, LLC

Attachments

Figures:

- 1- Location Map
- 2- Topographic Map
- 3- Karst Map
- 4- Initial Site Map

Appendices:

Appendix A – Referenced Water Surveys

Appendix B - C-141 Form & 48 Hour Notification

Appendix C – Liner Inspection Form & Photographic Documentation



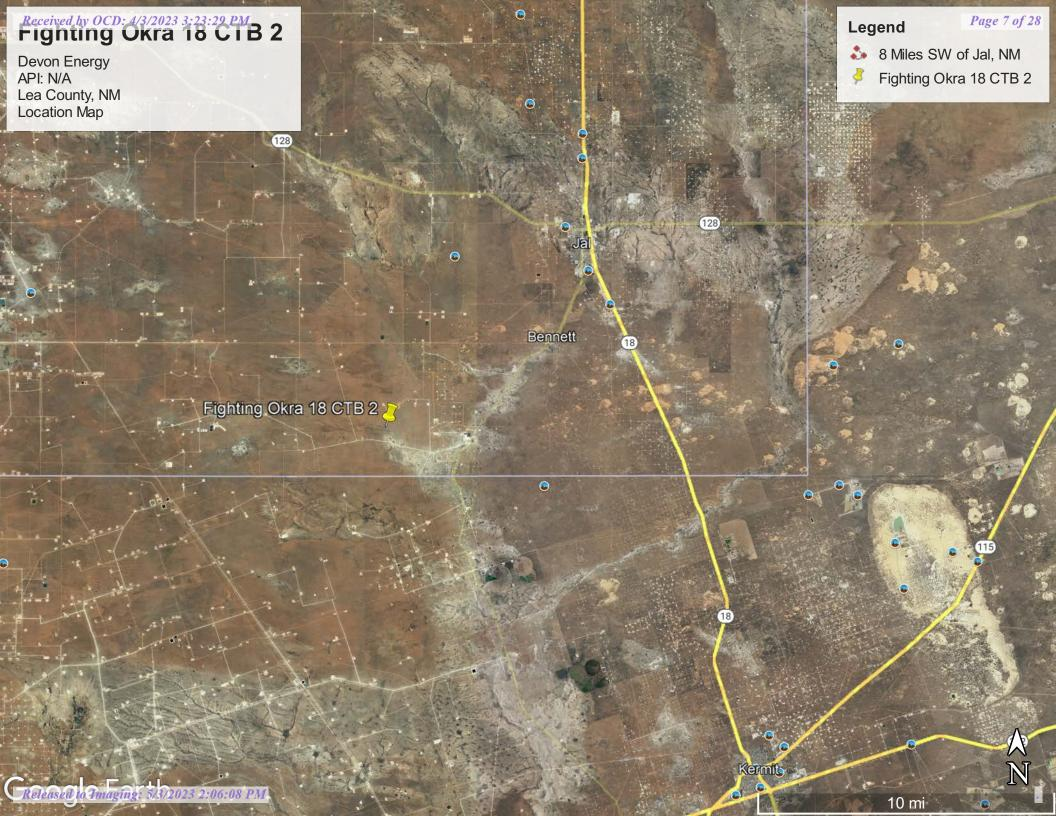
Figures:

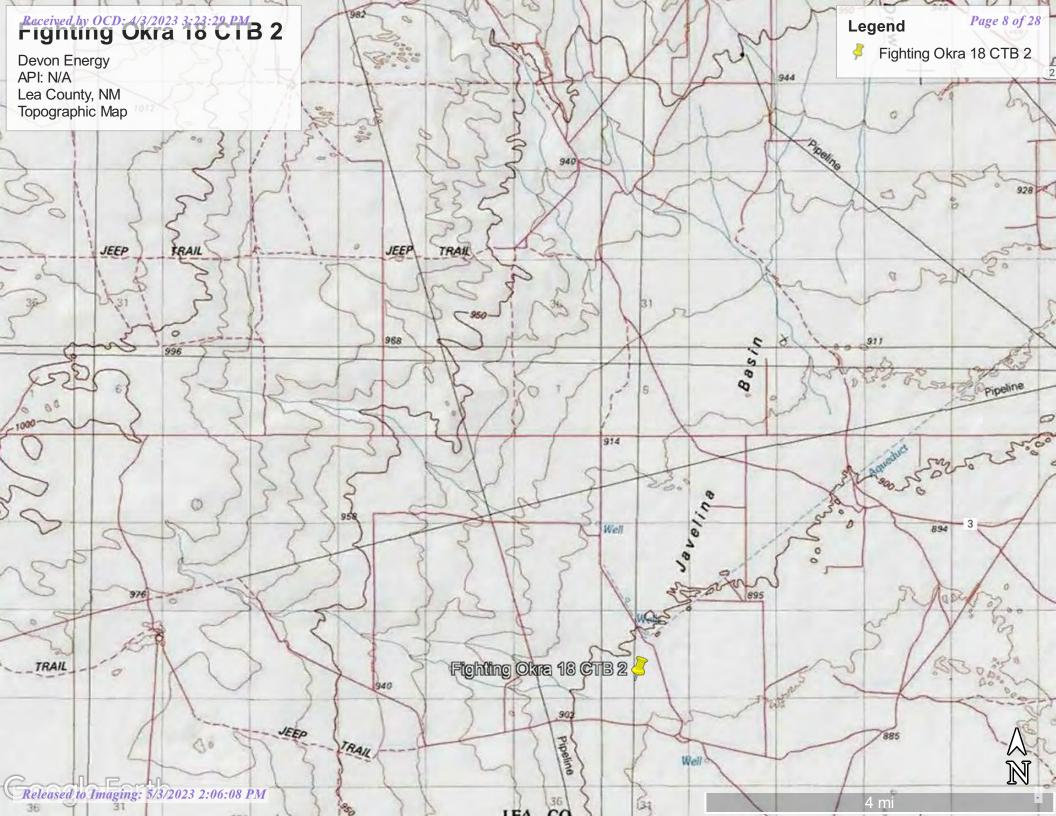
1-Location Map

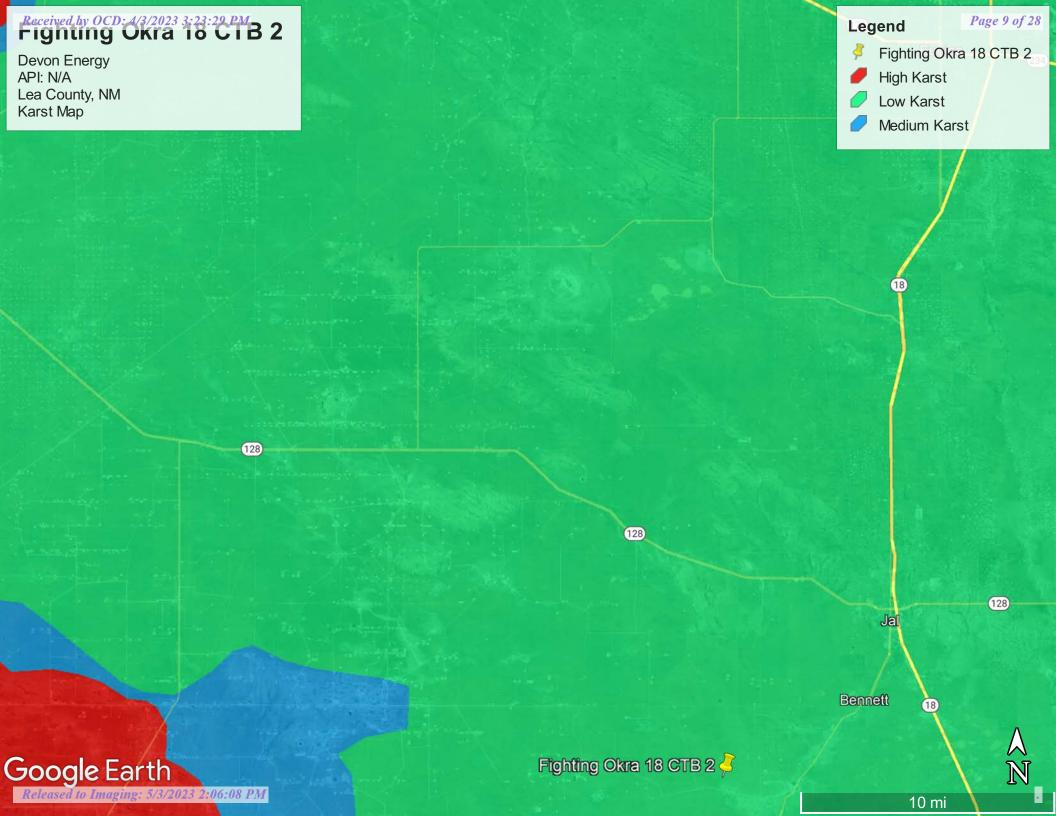
2-Topographic Map


3-Karst Map

4-Site Map











Appendix A

Water Surveys:

OSE

USGS

Surface Water Map



New Mexico Office of the State Engineer

Water Column/Average Depth to Water

(A CLW##### in the POD suffix indicates the POD has been replaced & no longer serves a water right file.)

(R=POD has been replaced, O=orphaned, C=the file is

DOD

closed)

(quarters are 1=NW 2=NE 3=SW 4=SE)

(quarters are smallest to largest) (NAD83 UTM in meters)

(In feet)

		POD Sub-		O	Q	0								W	ater
POD Number	Code		County	_	_	_	Sec	Tws	Rng	X	Y	DistanceDep	thWellDepthV		
J 00003 POD2		J	LE	1	1	2	30	26S	36E	660265	3543972	496		99	
J 00026 POD1		J	LE	1	2	2	30	26S	36E	660612	3543961	756	571	285	286
J 00001 POD5		J	LE	2	4	1	19	26S	36E	660099	3545187	815		260	
<u>J 00002 X3</u>		J	LE		3	1	19	26S	36E	659536	3545067*	818	710	216	494
J 00001 POD4		J	LE	1	3	2	19	26S	36E	660244	3545180*	842	640	250	390
<u>J 00001 X</u>		J	LE	1	3	2	19	26S	36E	660244	3545180*	842	640	250	390
J 00047 POD1		J	LE	4	4	3	19	26S	36E	660797	3544917	977			
J 00034 POD1		J	LE	2	4	2	30	26S	36E	660869	3543643	1153	506	250	256
C 03874 POD1		CUB	LE	2	2	3	30	26S	36E	660141	3543200	1189	575	250	325
J 00033 POD1		J	LE	2	4	2	30	26S	36E	660767	3543426	1235	551	250	301
J 00043 POD1		J	LE	1	1	2	19	26S	36E	660221	3545607	1250			
J 00035 POD1		J	LE	2	4	2	30	26S	36E	660923	3543521	1274	506	250	256
J 00041 POD1		J	LE	1	1	1	19	26N	36E	659404	3545621	1369		270	
J 00045 POD1		J	LE	4	3	3	18	26S	36E	659712	3545848	1492	730	270	460
J 00002 X2		J	LE		4	3	18	26S	36E	659929	3545879*	1500	650	214	436
C 03795 POD1		C	LE	4	4	3	24	26S	35E	658419	3544221	1570	496	250	246
J 00042 POD1		J	LE	3	1	3	18	26S	36E	659507	3546134	1817	710	270	440
J 00004 POD1		J	LE	4	1	3	29	26S	36E	661366	3542970	1975	510	510	0
											Avera	ge Depth to Wate	r:	259 feet	t
												Minimum Dep	oth:	99 feet	t

Record Count: 18

UTMNAD83 Radius Search (in meters):

Easting (X): 659981.34 **Northing (Y):** 3544379.74 **Radius:** 2000

The data is furnished by the NMOSE/ISC and is accepted by the recipient with the expressed understanding that the OSE/ISC make no warranties, expressed or implied, concerning the accuracy, completeness, reliability, usability, or suitability for any particular purpose of the data.

2/26/23 8:23 AM

WATER COLUMN/ AVERAGE DEPTH TO WATER

Maximum Depth:

510 feet

^{*}UTM location was derived from PLSS - see Help

GO



USGS Home Contact USGS Search USGS

National Water Information System: Web Interface

USGS Water Resources

Data Category: Geographic Area:

Groundwater ✓ United States

Click to hideNews Bulletins

- Explore the NEW <u>USGS National Water Dashboard</u> interactive map to access realtime water data from over 13,500 stations nationwide.
- Full News

Groundwater levels for the Nation

Important: <u>Next Generation Monitoring Location Page</u>

Search Results -- 1 sites found

site no list =

• 362714103071201

Minimum number of levels = 1

Save file of selected sites to local disk for future upload

USGS 362714103071201 26S.36E.29.314412 J-4

	Available data for this site	Groundwater: Field measurements	~	30
--	------------------------------	---------------------------------	----------	----

Lea County, New Mexico

Hydrologic Unit Code 13070007

Latitude 32°00'41.38", Longitude 103°17'31.10" NAD83

Land-surface elevation 2,916.00 feet above NGVD29

The depth of the well is 604 feet below land surface.

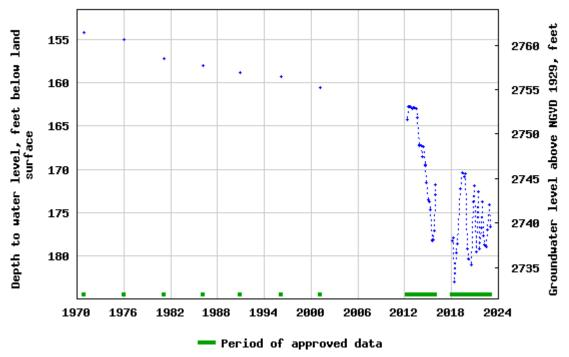
This well is completed in the Pecos River Basin alluvial aquifer (N100PCSRVR) national aquifer.

This well is completed in the Alluvium, Bolson Deposits and Other Surface Deposits (110AVMB) local aquifer.

Output formats

Table of data	
Tab-separated data	
Graph of data	
Reselect period	

USGS 362714103071201 265,36E,29,314412 J-4



Breaks in the plot represent a gap of at least one year between field measurements. <u>Download a presentation-quality graph</u>

Questions about sites/data?
Feedback on this web site
Automated retrievals
Help
Data Tips
Explanation of terms
Subscribe for system changes
News

Accessibility

FOIA

Privacy

Policies and Notices

U.S. Department of the Interior | U.S. Geological Survey

Title: Groundwater for USA: Water Levels

URL: https://nwis.waterdata.usgs.gov/nwis/gwlevels?

Page Contact Information: <u>USGS Water Data Support Team</u>

Page Last Modified: 2023-02-26 10:20:41 EST

0.57 0.5 nadww01





National Flood Hazard Layer FIRMette





SEE FIS REPORT FOR DETAILED LEGEND AND INDEX MAP FOR FIRM PANEL LAYOUT Without Base Flood Elevation (BFE) With BFE or Depth Zone AE, AO, AH, VE, AR SPECIAL FLOOD HAZARD AREAS Regulatory Floodway 0.2% Annual Chance Flood Hazard, Areas of 1% annual chance flood with average depth less than one foot or with drainage areas of less than one square mile Zone X **Future Conditions 1% Annual** Chance Flood Hazard Zone X Area with Reduced Flood Risk due to Levee. See Notes. Zone X OTHER AREAS OF Area with Flood Risk due to Levee Zone D FLOOD HAZARD NO SCREEN Area of Minimal Flood Hazard Zone X Effective LOMRs OTHER AREAS Area of Undetermined Flood Hazard Zone D - - - Channel, Culvert, or Storm Sewer **GENERAL** STRUCTURES | LILLILL Levee, Dike, or Floodwall 20.2 Cross Sections with 1% Annual Chance 17.5 Water Surface Elevation **Coastal Transect** Base Flood Elevation Line (BFE) Limit of Study **Jurisdiction Boundary** -- -- Coastal Transect Baseline OTHER **Profile Baseline FEATURES** Hydrographic Feature Digital Data Available No Digital Data Available MAP PANELS Unmapped

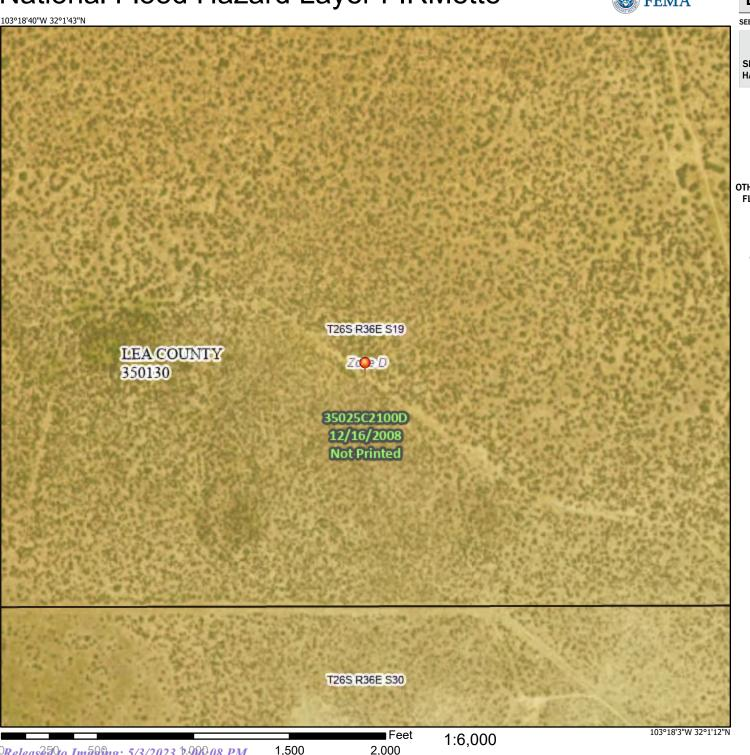
This map complies with FEMA's standards for the use of digital flood maps if it is not void as described below. The basemap shown complies with FEMA's basemap accuracy standards

The pin displayed on the map is an approximate point selected by the user and does not represent

an authoritative property location.

The flood hazard information is derived directly from the authoritative NFHL web services provided by FEMA. This map was exported on 2/26/2023 at 10:24 AM and does not reflect changes or amendments subsequent to this date and time. The NFHL and effective information may change or become superseded by new data over time.

This map image is void if the one or more of the following map elements do not appear: basemap imagery, flood zone labels, legend, scale bar, map creation date, community identifiers, FIRM panel number, and FIRM effective date. Map images for unmapped and unmodernized areas cannot be used for regulatory purposes.





Appendix B

C-141 Form

48-Hour Notification

District I
1625 N. French Dr., Hobbs, NM 88240
District II
811 S. First St., Artesia, NM 88210
District III
1000 Rio Brazos Road, Aztec, NM 87410
District IV
1220 S. St. Francis Dr., Santa Fe, NM 87505

State of New Mexico Energy Minerals and Natural Resources Department

Oil Conservation Division 1220 South St. Francis Dr. Santa Fe, NM 87505 Form C-141 Revised August 24, 2018 Submit to appropriate OCD District office

Incident ID	NRM2032955840
District RP	
Facility ID	
Application ID	

Release Notification

Responsible Party

Responsible	Party Devo	n Energy		OGRID 6	137				
Contact Nan	^{ne} Lupe C	arrasco		Contact Telephone 575-748-0165					
Contact ema	il lupe.cai	rasco@dvn.c	om	Incident #	(assigned by OCD)				
Contact mai	ling address	6488 Seven F	Rivers Highwa	y Art	esia, NM	88210			
Location of Release Source									
Latitude 32	.024271				Longitude103.305947				
			(NAD 83 in dec	cimal de	grees to 5 decir	nal places)			
Site Name	Fighting O	kra 18 CTB 2			Site Type	Facility			
Date Release					API# (if app	plicable)			
							1		
Unit Letter	Section	Township	Range		County				
Е	18	26S	34E	Lea	ea				
Surface Owner: State Federal Tribal Private (Name:)		
		<u></u>	(,,,,,,,,,,,					
			Nature and	d Vo	lume of 1	Release			
	Materia	al(s) Released (Select a	ll that apply and attach	calcula	tions or specific	justification for the	volumes provided below)		
Crude Oi	1	Volume Release	ed (bbls)		Volume Recovered (bbls)				
✓ Produced	l Water	Volume Release	ed (bbls) 30			Volume Recovered (bbls) 30			
			tion of dissolved c	e in the Yes No					
Condensa	ate	Volume Release		Volume Recovered (bbls)					
Natural C		Volume Release		Volume Recovered (Mcf)					
Other (de									
Other (describe) Volume/Weight Released (provide units)						v oramo, vv org	in recovered (provide dimes)		
Cause of Rel	lease					<u> </u>			
R	elease wa	s due to loose l	oolts on a trans	fer pu	ump resulti	ina in the rele	ase of fluid. All fluid was		
Release was due to loose bolts on a transfer pump resulting in the release of fluid. All fluid was contained within the lined containment.									
t .									

Received by OCD: 4/3/2023 31:23:29 PMM State of New Mexico Page 2 Oil Conservation Division Page 19 2628

Incident ID	NRM2032955840
District RP	
Facility ID	
Application ID	

Was this a major release as defined by 19.15.29.7(A) NMAC?	If YES, for what reason(s) does the responsible > 25 barrels	sible party consider this a major release?						
☑ Yes ☐ No								
		om? When and by what means (phone, email, etc)? ail portal by Lupe Carrasco on 11/4/20.						
	Initial Ro	esponse						
The responsible	party must undertake the following actions immediatel	y unless they could create a safety hazard that would result in injury						
✓ The source of the rele	ease has been stopped.							
☑ The impacted area ha	s been secured to protect human health and	the environment.						
Released materials ha	ave been contained via the use of berms or d	ikes, absorbent pads, or other containment devices.						
All free liquids and re	ecoverable materials have been removed and	l managed appropriately.						
If all the actions described above have <u>not</u> been undertaken, explain why:								
Per 19 15 29 8 B (4) NM	[AC the responsible party may commence re	emediation immediately after discovery of a release. If remediation						
has begun, please attach	a narrative of actions to date. If remedial	efforts have been successfully completed or if the release occurred lease attach all information needed for closure evaluation.						
		pest of my knowledge and understand that pursuant to OCD rules and						
regulations all operators are	required to report and/or file certain release noti	ications and perform corrective actions for releases which may endanger						
failed to adequately investig	ate and remediate contamination that pose a thre	CD does not relieve the operator of liability should their operations have at to groundwater, surface water, human health or the environment. In						
addition, OCD acceptance of and/or regulations.	f a C-141 report does not relieve the operator of	responsibility for compliance with any other federal, state, or local laws						
Printed Name: Lupe	Carrasco	Title: EHS Professional						
Signature: Lupa C		Date: 11/13/20						
•	rasco@dvn.com	Telephone: <u>575-748-0165</u>						
OCD Only								
Received by: Ramon	a Marcus	Date: 3/29/2022						

	Page 20 of 28
Incident ID	NRM2032955840
District RP	
Facility ID	
Application ID	

Site Assessment/Characterization

This information must be provided to the appropriate district office no later than 90 days after the release discovery date.

What is the shallowest depth to groundwater beneath the area affected by the release?	99 (ft bgs)				
Did this release impact groundwater or surface water?					
Are the lateral extents of the release within 300 feet of a continuously flowing watercourse or any other significant watercourse?					
Are the lateral extents of the release within 200 feet of any lakebed, sinkhole, or playa lake (measured from the ordinary high-water mark)?					
Are the lateral extents of the release within 300 feet of an occupied permanent residence, school, hospital, institution, or church?					
Are the lateral extents of the release within 500 horizontal feet of a spring or a private domestic fresh water well used by less than five households for domestic or stock watering purposes?					
Are the lateral extents of the release within 1000 feet of any other fresh water well or spring?					
Are the lateral extents of the release within incorporated municipal boundaries or within a defined municipal fresh water well field?					
Are the lateral extents of the release within 300 feet of a wetland?					
Are the lateral extents of the release overlying a subsurface mine?					
Are the lateral extents of the release overlying an unstable area such as karst geology?					
Are the lateral extents of the release within a 100-year floodplain?					
Did the release impact areas not on an exploration, development, production, or storage site?	Yes No				
Attach a comprehensive report (electronic submittals in .pdf format are preferred) demonstrating the lateral and vercontamination associated with the release have been determined. Refer to 19.15.29.11 NMAC for specifics.	rtical extents of soil				
Characterization Report Checklist: Each of the following items must be included in the report.					
 X Scaled site map showing impacted area, surface features, subsurface features, delineation points, and monitoring wells. X Field data X Data table of soil contaminant concentration data X Depth to water determination X Determination of water sources and significant watercourses within ½-mile of the lateral extents of the release Boring or excavation logs X Photographs including date and GIS information X Topographic/Aerial maps X Laboratory data including chain of custody 					
, — , , , , , , , , , , , , , , , , , ,					

If the site characterization report does not include completed efforts at remediation of the release, the report must include a proposed remediation plan. That plan must include the estimated volume of material to be remediated, the proposed remediation technique, proposed sampling plan and methods, anticipated timelines for beginning and completing the remediation. The closure criteria for a release are contained in Table 1 of 19.15.29.12 NMAC, however, use of the table is modified by site- and release-specific parameters.

Received by OCD: 4/3/2023 3:23:29 PM Form C-141 State of New Mexico
Page 4 Oil Conservation Division

	Page 21 of 28
Incident ID	NRM2032955840
District RP	
Facility ID	
Application ID	

re of New Mexico

Incident ID NRM2032955840

Incident ID	NRM2032955840
District RP	
Facility ID	
Application ID	

Closure

The responsible party must attach information demonstrating they have complied with all applicable closure requirements and any conditions or directives of the OCD. This demonstration should be in the form of a comprehensive report (electronic submittals in .pdf format are preferred) including a scaled site map, sampling diagrams, relevant field notes, photographs of any excavation prior to backfilling, laboratory data including chain of custody documents of final sampling, and a narrative of the remedial activities. Refer to 19.15.29.12 NMAC.

Closure Report Attachment Checklist: Each of the following is	tems must be included in the closure report.
X A scaled site and sampling diagram as described in 19.15.29.1	1 NMAC
X Photographs of the remediated site prior to backfill or photos must be notified 2 days prior to liner inspection)	of the liner integrity if applicable (Note: appropriate OCD District office
X Laboratory analyses of final sampling (Note: appropriate ODC	C District office must be notified 2 days prior to final sampling)
Description of remediation activities	
may endanger public health or the environment. The acceptance of should their operations have failed to adequately investigate and rer human health or the environment. In addition, OCD acceptance of compliance with any other federal, state, or local laws and/or regular restore, reclaim, and re-vegetate the impacted surface area to the coaccordance with 19.15.29.13 NMAC including notification to the OPrinted Name: Dale Woodall	tions. The responsible party acknowledges they must substantially nditions that existed prior to the release or their final land use in
email: dale.woodall@dvn.com	Telephone: 575-748-1839
OCD Only	
Received by:	Date:
	of liability should their operations have failed to adequately investigate and water, human health, or the environment nor does not relieve the responsible or regulations.
Closure Approved by:	Date: _05/03/2023
Printed Name:Jennifer Nobui	Title: Environmental Specialist A

From: sebastian@pimaoil.com
To: ocdonline@state.nm.us

Cc: "Gio PimaOil"; Polly@pimaoil.com

Subject: Fighting Okra 18 CTB 2 Liner Inspection 48-hour Notification

Date: Thursday, March 23, 2023 3:28:59 PM

Attachments: <u>image001.png</u>

Good afternoon,

Pima Environmental would like to notify that we will be conducting a Liner Inspection at the Fighting Okra CTB 2 (NRM2032955840), on March 27^{th} , 2023. Pima personnel will be on location approximately at 9:00 am. Thank you.

Respectfully,
Sebastian Orozco
Environmental Professional
5614 N Lovington Hwy,
Hobbs, NM 88240
Sebastian@pimaoil.com
619-721-4813 cell





Appendix D

Liner Inspection Form &

Photographic Documentation



Liner Inspection Form

Company Name:	Devon I	Energy					
Site:	<u>Figh</u>	Fighting Okra 18 CTB 2					
Lat/Long:	32.0	24271.	-103.305947				
NMOCD Incident ID & Incident Date:	<u>NR</u>	M2032	955840 <u>11</u>	/2/2020			
2-Day Notification Sent:	via E	mail by	Sebastian Orozco	3/23/2023			
Inspection Date:	3/27	/2023_					
Liner Type:	Earthen	w/liner	Eart	then no liner	Polystar		
	Steel w/	poly lir	er Stee	el w/spray epoxy	No Liner		
Other:							
Visualization	Yes	No		Comments			
Is there a tear in the liner?		X					
Are there holes in the liner?		X					
Is the liner retaining any fluids?		X					
Does the liner have integrity to contain a leak?	X						
Comments:							
Inspector Name: <u>Au</u>	dry Ben	<u>avidez</u>	Inspector	Signature: <u>Gudry</u>	Benavidez		




SITE PHOTOGRAPHS DEVON ENERGY FIGHTING OKRA 18 CTB 2

Liner Inspection























District I
1625 N. French Dr., Hobbs, NM 88240
Phone: (575) 393-6161 Fax: (575) 393-0720

District II

811 S. First St., Artesia, NM 88210 Phone:(575) 748-1283 Fax:(575) 748-9720 District III

1000 Rio Brazos Rd., Aztec, NM 87410 Phone:(505) 334-6178 Fax:(505) 334-6170

1220 S. St Francis Dr., Santa Fe, NM 87505 Phone:(505) 476-3470 Fax:(505) 476-3462

State of New Mexico Energy, Minerals and Natural Resources Oil Conservation Division 1220 S. St Francis Dr. **Santa Fe, NM 87505**

CONDITIONS

Action 203576

CONDITIONS

Operator:	OGRID:
DEVON ENERGY PRODUCTION COMPANY, LP	6137
333 West Sheridan Ave.	Action Number:
Oklahoma City, OK 73102	203576
	Action Type:
	[C-141] Release Corrective Action (C-141)

CONDITIONS

Created By	Condition	Condition Date
jnobui	Closure Approved.	5/3/2023