

Closure Report

Mitchell SWD #2 Eddy County, New Mexico API ID # 30-015-22242 **Incident #** nKMW0800235934, nSEB0813056099, nSEB0826247749, nAB1526132368, nAB1529255081

Prepared For:

EOG Resources 104 S. 4th St. Artesia, NM 88210

Prepared By:

Talon/LPE 408 W. Texas Avenue Artesia, New Mexico 88210

June 28, 2023



NMOCD

506 W. Texas Ave Artesia, NM 88210

Subject: Closure Report Mitchell SWD # 2 Eddy County, New Mexico API # 30-015-22242 Incident # nKMW0800235934, nSEB0813056099, nSEB0826247749, nAB1526132368, nAB1529255081

To Whom It May Concern,

EOG Resources contracted Talon/LPE (Talon) to perform soil assessment and remediation services at the above referenced location. The incident description, soil sampling results, remedial actions and closure request are presented herein.

Site Information

The Mitchell SWD # 2 is located approximately 3.2 miles southwest of Artesia, New Mexico. The legal location for this release is Unit Letter I, Section 23, Township 17 South and Range 25 East in Eddy County, New Mexico. More specifically the latitude and longitude for the release are 32.8191147 and -104.4493332. A Site Location Map is presented in Appendix I.

According to the soil survey provided by the United States Department of Agriculture National Resources Conservation Services, the soil in this area is comprised of Pima silt loam with, 0 to 1 percent slopes. The referenced soil data is presented in Appendix II. Per the New Mexico Bureau of Geology and Mineral Resources, the local geology consists of Piedmont alluvial deposits (Holocene to lower Pleistocene) Includes deposits of higher gradient tributaries bordering major stream valleys, alluvial veneers of the piedmont slope, and alluvial fans. May locally include uppermost Pliocene deposits the Older alluvial deposits of upland plains and piedmont areas, and calcic soils and eolian cover sediments of High Plains region.

Groundwater and Site Characterization

The New Mexico Office of the State Engineer Database indicates the nearest reported depth to groundwater is 0.03 miles from the site and is recorded at 105 feet below ground surface (bgs). Further research of the Bureau of Land Management Karst data indicates that this site is situated within a low potential Karst area. The FEMA data base locates the site in a minimal flood hazard zone.

Approximate Depth t	o Groundwater	105 feet bgs
□Yes ⊠No	Within 300 feet of any continuously flowing wate any other significant watercourse	ercourse or
□Yes ⊠No	Within 200 feet of any lakebed, sinkhole or a pla	aya lake
□Yes ⊠No	Within 300 feet from an occupied permanent rest school, hospital, institution or church	sidence,
□Yes ⊠No	Within 500 feet of a spring or a private, domesti well used by less than five households for dome watering purposes	
□Yes ⊠No	Within 1000 feet of any freshwater well or spring	9
∐Yes ⊠No	Within incorporated municipal boundaries or wit municipal freshwater well field covered under a ordinance adopted pursuant to Section 3-2703	municipal
□Yes ⊠No	Within 300 feet of a wetland	
□Yes ⊠No	Within the area overlying a subsurface mine	
□Yes ⊠No	Within an unstable area	
□Yes ⊠No	Within a 100-year floodplain	

New Mexico Oil Conservation Division's (NMOCD) criteria stated from the work order must adhere to the following conditions stated from the approved work plan. The following conditions are listed in the table below.

	Closure Criteria for Soils	Impacted by a Release	
Minimum depth be- low any point within the horizontal boundary of the re- lease to ground wa- ter less than 10,000 mg/I TDS	Constituent	Method	Limit
	Total Chlorides	EPA 300.0 or SM4500 CI B	20,000 mg/kg
	TPH (GRO+DRO+MRO)	EPA SW-846 Method 8015M	2,500 mg/kg
< 100'	BTEX	EPA SW-846 Method 8021B or 8260B	50 mg/kg
	Benzene	EPA SW-846 Method 8021B or 8260B	10 mg/kg

Incident Description

nKMW0800235934 - On August 23, 2007, a break in pipe connection on produced water tank, inside of berm. Approximately 5 barrels bbls. of produced water was released with 3 bbls recovered.

nSEB0813056099 - On April 19, 2008, a blown power pole fuse on transfer pump caused release from produced water tank. Approximately 5 barrels bbls. of crude oil was released with 0 bbls. recovered and 8 barrels bbls. of produced water was released with 0 bbls. recovered.

nSEB0826247749 - On September 3, 2008, an equipment failure caused the release of approximately 3 barrels bbls. of crude oil was released with 3 bbls. recovered and 60 barrels bbls. of produced water was released with 52 bbls. recovered.

nAB1526132368 - On July 27, 2015, a Nipple on well head failed, causing the release caused the release of approximately 5 barrels bbls. of produced water was released with 0 bbls. recovered.

nAB1529255081 - On September 23, 2015, Lightning struck the produced water tank which resulted in a fire, causing the release. Approximately 15 barrels bbls. of produced water was released with 14 bbls. recovered.

Remedial Actions

On March 22, 2023, upon client authorization, Talon personnel and equipment mobilized to the site to begin excavating of the impacted area with backhoe and excavator. The majority of impacted soils were excavated to 4.5 feet bgs and areas around the original tank battery location were excavated to 18 bgs feet. Sidewalls were guided by titrartion to their final excavations as indicated by the locations shown on Figure 1, Confirmation map (Appendix I) and the analytical results from those efforts presented in table 1. All soil samples were properly collected, preserved and, transported to Cardinal Analytical for analysis of Total Chlorides (SM4500CL-B), Total Petroleum Hydrocarbons (TPH, EPA Method 8015B NM) and Volatile Organics (BTEX, EPA Method 8021B). The soil samples results from the laboratory are tabulated below in table 1 confirmations samples.

Mitchell SWD #2									
Sample ID	Sample Date	Depth (BGS)	Benzene mg/kg	BTEX mg/kg	GRO mg/kg	DRO mg/kg	MRO mg/kg	Total TPH mg/kg	Chlorides mg/kg
	D Table 1 C 19.15.29 I		10 mg/kg	50 mg/kg	combi	+ GRO ined = mg/kg		2,500 mg/kg	20,000 mg/kg
C-1	6/7/23	4.5'	ND	ND	ND	ND	ND	0	2200
C-2	6/7/23	4.5'	ND	ND	ND	ND	ND	0	2560
C-3	6/7/23	4.5'	ND	ND	ND	ND	ND	0	2280
C-4	6/7/23	4.5'	ND	ND	ND	ND	ND	0	1440
C-5	6/7/23	4.5'	ND	ND	ND	ND	ND	0	1570
C-6	6/7/23	4.5'	ND	ND	ND	21.7	11.5	33.2	1920
C-7	6/7/23	4.5'	ND	ND	ND	ND	ND	0	2240
C-8	6/7/23	4.5'	ND	ND	ND	ND	ND	0	400
C-9	6/7/23	4.5'	ND	ND	ND	ND	ND	0	1230
C-10	6/7/23	4.5'	ND	ND	ND	ND	ND	0	2560
C-11	6/7/23	4.5'	ND	ND	ND	ND	ND	0	1960
C-12	6/7/23	4.5'	ND	ND	ND	47.8	48.4	96.2	3760
C-13	6/7/23	4.5'	ND	ND	ND	ND	ND	0	736
C-14	6/7/23	4.5'	ND	ND	ND	28.2	10.6	38.8	6160
C-15	6/7/23	4.5'	ND	ND	ND	130	42.6	172.6	1490
C-16	6/7/23	4.5'	ND	ND	ND	341	122	463	3840
C-17	6/7/23	4.5'	ND	ND	ND	336	124	460	6160
C-18	6/7/23	4.5'	ND	ND	ND	67.2	18.9	86.1	760
C-19	6/7/23	4.5'	ND	ND	ND	ND	ND	0	1720
C-20	6/7/23	4.5'	ND	ND	ND	ND	ND	0	1800
C-21	6/7/23	4.5'	ND	ND	ND	907	333	1240	4440
C-22	6/7/23	4.5'	ND	ND	ND	138	42.9	180.9	3160
C-23	6/7/23	4.5'	ND	ND	ND	333	109	442	5120
C-24	6/7/23	4.5'	ND	ND	ND	389	159	548	4960
C-25	6/7/23	4.5'	ND	ND	ND	123	41.8	164.8	6720
C-26	6/7/23	4.5'	ND	ND	ND	107	49.6	156.6	3280
C-27	6/14/23	18'	ND	ND	ND	64.1	17.6	81.7	2000
C28SW	6/14/23	0-18'	ND	ND	ND	161	55.6	216.6	2200
C 20	6/14/23	18'	ND	ND	ND	4170	1420	5590	3360
C-29	6/23/23	18'	ND	ND	ND	54.2	ND	54.2	1570
C20514	6/14/23	0-18'	ND	ND	ND	1010	313	1323	4520
C30SW	6/23/23	0-18'	ND	ND	ND	ND	ND	0	2320
C-31	6/7/23	4.5'	ND	ND	ND	169	34.2	203.2	8240

Table 1 Confirmation Samples

C-32 6/29/23 4.5 ND					1					
6/29/23 4.5 ND <	C-32	6/7/23	4.5'							5280
C-34 6/14/23 18' ND ND ND 83.2 20.6 103.8 6240 C-35 6/14/23 18' ND ND ND ND 223 55.1 278.1 4160 C-36SW 6/14/23 0-18' ND ND ND ND 17.6 1070 335 1422 3600 C-37 6/7/23 0-18' ND ND ND ND ND 44.8 M20 C-38 6/7/23 0-18' ND ND ND ND A37 200 637 4640 C-39SW 6/7/23 0-18' ND ND ND ND 4337 200 633 1810 4880 C-40SW 6/7/23 0-18' ND ND ND ND 13.5 13.3 26.8 560 C-41 6/7/23 4.5' ND ND ND ND 17.9 74.4 253.4 2680 <th></th> <th>6/29/23</th> <th>4.5</th> <th>ND</th> <th>ND</th> <th>ND</th> <th>ND</th> <th>ND</th> <th>ND</th> <th>1420</th>		6/29/23	4.5	ND	ND	ND	ND	ND	ND	1420
C-35 6/14/23 18' ND ND ND 223 55.1 278.1 4160 C36SW 6/14/23 0-18' ND ND ND ND 17.6 1070 335 1422 3600 C-37 6/7/23 4.5' ND ND ND ND ND 14.8 ND 14.8 4920 C-37 6/7/23 4.5' ND ND ND ND 87.2 20.6 107.8 4080 C-38 6/7/23 4.5' ND ND ND ND 8480 3330 11810 4880 C-39W 6/7/23 0-18' ND ND ND ND 8480 3330 11810 4880 C-41 6/7/23 4.5' ND ND ND ND 17.9 74.4 253.4 2680 C-43 6/7/23 4.5' ND ND ND ND ND 0 1090	C33SW	6/14/23	0-18'	ND	ND	ND	ND	ND	0	4000
C36SW 6/14/23 0-18' ND ND 17.6 1070 335 1422 3600 C-37 6/7/23 4.5' ND ND ND ND ND 14.8 ND 14.8 4920 C-37 6/7/23 4.5' ND ND ND ND 87.2 20.6 107.8 4080 C-38 6/7/23 4.5' ND ND ND ND 23.8 ND 23.8 9860 C39SW 6/7/23 0-18' ND ND ND ND 437 200 637 4640 C40SW 6/7/23 0-18' ND ND ND ND 8480 3330 11810 4880 C41 6/7/23 4.5' ND ND ND 17.9 74.4 253.4 2680 C43 6/7/23 4.5' ND ND ND ND ND 0 62040 620 C44 <th>C-34</th> <th>6/14/23</th> <th>18'</th> <th>ND</th> <th>ND</th> <th>ND</th> <th>83.2</th> <th>20.6</th> <th>103.8</th> <th>6240</th>	C-34	6/14/23	18'	ND	ND	ND	83.2	20.6	103.8	6240
C36SW	C-35	6/14/23	18'	ND	ND	ND	223	55.1	278.1	4160
6/23/23 0-18'' ND ND ND 14.8 ND 14.8 4920 C-37 6/7/23 4.5' ND ND ND ND 87.2 20.6 107.8 4080 C-38 6/7/23 4.5' ND ND ND ND 23.8 ND 23.8 9860 C39SW 6/7/23 0-18' ND ND ND ND 437 200 637 4640 C40SW 6/7/23 0-18' ND ND ND ND 8480 3330 11810 4880 C-41 6/7/23 4.5' ND ND ND ND 301 117 418 4080 C-43 6/7/23 4.5' ND ND ND ND 301 117 418 4080 C-44 6/7/23 4.5' ND ND ND ND ND ND 0 620 62140 C-45	CSESW	6/14/23	0-18'	ND	ND	17.6	1070	335	1422	3600
C-38 6/7/23 4.5' ND ND ND 23.8 ND 23.8 9860 C39SW 6/7/23 0-18' ND ND ND ND 437 200 637 4640 C40SW 6/7/23 0-18' ND ND ND ND 8480 3330 11810 4880 C40SW 6/7/23 0-18' ND ND ND ND 13.5 13.3 26.8 560 C-41 6/7/23 4.5' ND ND ND ND 301 117 418 4080 C-42 6/7/23 4.5' ND ND ND ND 179 74.4 25.4 2680 C-43 6/7/23 4.5' ND ND ND ND ND 0 6210 C-45 6/7/23 4.5' ND ND ND ND ND 15.9 15.9 5760 C-47 6/7/23	C303W	6/23/23	0-18′	ND	ND	ND	14.8	ND	14.8	4920
C395W 6/7/23 0-18' ND ND ND 437 200 637 4640 C40SW 6/7/23 0-18' ND ND ND ND 8480 3330 11810 4880 6/20/23 0-18' ND ND ND ND 13.5 13.3 26.8 560 C-41 6/7/23 4.5' ND ND ND 301 117 418 4080 C-42 6/7/23 4.5' ND ND ND 179 74.4 253.4 2680 C-43 6/7/23 4.5' ND ND ND ND ND 0 6240 C-44 6/7/23 4.5' ND ND ND ND ND 142 491 32400 C-45 6/7/23 4.5' ND ND ND ND ND 15.9 5760 C-46 6/7/23 4.5' ND ND ND	C-37	6/7/23	4.5'	ND	ND	ND	87.2	20.6	107.8	4080
C40SW 6/7/23 0-18' ND ND ND ND 8480 3330 11810 4880 6/20/23 0-18' ND ND ND ND 113.5 13.3 26.8 560 C-41 6/7/23 4.5' ND ND ND 301 117 418 4080 C-42 6/7/23 4.5' ND ND ND 179 74.4 253.4 2680 C-43 6/7/23 4.5' ND ND ND ND ND 0 6240 C-44 6/7/23 4.5' ND ND ND ND ND 0 1090 C-45 6/7/23 4.5' ND ND ND ND ND 142 491 32400 C-45 6/7/23 4.5' ND ND ND ND 10 14000 C-46 6/7/23 4.5' ND ND ND ND <	C-38	6/7/23	4.5'	ND	ND	ND	23.8	ND	23.8	9860
C40SW 6/20/23 0-18' ND ND ND 13.5 13.3 26.8 560 C-41 6/7/23 4.5' ND ND ND ND 301 117 418 4080 C-42 6/7/23 4.5' ND ND ND 179 74.4 253.4 2680 C-43 6/7/23 4.5' ND ND ND ND 446 205 651 4960 C-44 6/7/23 4.5' ND ND ND ND ND 2446 205 651 4960 C-45 6/7/23 4.5' ND ND ND ND ND 0 1090 C-46 6/7/23 4.5' ND ND ND ND ND 15.9 15.9 5760 C-47 6/7/23 4.5' ND ND ND ND ND 0 1480 SW-1 6/7/23 4.5' <	C39SW	6/7/23	0-18′	ND	ND	ND	437	200	637	4640
6/20/23 0-18' ND ND ND 13.5 13.3 26.8 560 C-41 6/7/23 4.5' ND ND ND ND 301 117 418 4080 C-42 6/7/23 4.5' ND ND ND ND 179 74.4 253.4 2680 C-43 6/7/23 4.5' ND ND ND ND MD ND 0 651 4960 C-44 6/7/23 4.5' ND ND ND ND ND ND 0 6240 C-45 6/7/23 4.5' ND ND ND ND ND ND 0 1339 142 491 32400 C-45 6/7/23 4.5' ND ND ND ND ND ND 15.9 15.9 5760 C-46 6/7/23 4.5' ND ND ND ND ND ND 201	CAOSIM	6/7/23	0-18'	ND	ND	ND	8480	3330	11810	4880
C-42 6/7/23 4.5' ND ND ND ND 179 74.4 253.4 2680 C-43 6/7/23 4.5' ND ND ND ND 446 205 651 4960 C-44 6/7/23 4.5' ND ND ND ND ND ND 0 6240 C-44 6/7/23 4.5' ND ND ND ND ND ND 0 6240 C-45 6/7/23 4.5' ND ND ND ND ND ND 0 1090 C-46 6/7/23 4.5' ND ND ND ND ND ND 0 14000 C-47 6/7/23 4.5' ND ND ND ND ND ND 15.9 15.9 5760 C-48 6/7/23 4.5' ND ND ND ND ND ND 0 128 SW-	C403W	6/20/23	0-18′	ND	ND	ND	13.5	13.3	26.8	560
C-43 6/7/23 4.5' ND ND ND ND 446 205 651 4960 C-44 6/7/23 4.5' ND ND ND ND ND ND ND 0 6240 C-45 6/7/23 4.5' ND ND ND ND 349 142 491 32400 C-46 6/7/23 4.5' ND ND ND ND ND ND 0 1090 C-46 6/7/23 4.5' ND ND ND ND ND ND 0 14000 C-47 6/7/23 4.5' ND ND ND ND ND 149 52.7 201.7 4320 C-48 6/7/23 4.5' ND ND ND ND ND ND 0 20.7 201.7 4320 C-49 6/7/23 4.5' ND ND ND ND ND ND <	C-41	6/7/23	4.5'	ND	ND	ND	301	117	418	4080
C-44 6/7/23 4.5' ND	C-42	6/7/23	4.5'	ND	ND	ND	179	74.4	253.4	2680
G/7/23 4.5' ND ND ND ND 349 142 491 32400 G-45 G/20/23 G' ND ND ND ND ND ND ND 0 1090 C-46 G/7/23 4.5' ND ND ND ND ND ND ND 0 14000 C-46 G/7/23 4.5' ND ND ND ND ND ND 0 14000 C-47 G/7/23 4.5' ND ND ND ND ND 15.9 5760 C-48 G/7/23 4.5' ND ND ND ND ND ND 0 2017 4320 C-49 G/7/23 4.5' ND ND ND ND ND ND 0 2040 2040 SW-1 G/7/23 0-4' ND ND ND ND ND ND ND ND 320	C-43	6/7/23	4.5'	ND	ND	ND	446	205	651	4960
C-4s 6/20/23 6' ND ND ND ND ND ND ND 0 1090 C-46 6/7/23 4.5' ND ND ND ND ND ND 0 14000 C-47 6/7/23 4.5' ND ND ND ND 15.9 5760 C-48 6/7/23 4.5' ND ND ND ND 149 52.7 201.7 4320 C-49 6/7/23 4.5' ND ND ND ND ND 0 2040 C-50 6/7/23 4.5' ND ND ND ND ND 0 1800 SW-1 6/7/23 0-4' ND ND ND ND ND 0 320 SW-2 6/7/23 0-4' ND ND ND ND ND 0 320 SW-3 6/7/23 0-4' ND ND ND ND<	C-44	6/7/23	4.5'	ND	ND	ND	ND	ND	0	6240
6/20/23 6' ND 0 1090 C-46 6/7/23 4.5' ND ND ND ND ND ND ND 0 14000 C-47 6/7/23 4.5' ND ND ND ND 15.9 15.9 5760 C-48 6/7/23 4.5' ND ND ND ND ND 0 201.7 4320 C-49 6/7/23 4.5' ND ND ND ND ND 0 2040 C-50 6/7/23 4.5' ND ND ND ND ND 0 1800 SW-1 6/7/23 0-4' ND ND ND ND ND 0 320 SW-2 6/7/23 0-4' ND ND ND ND ND 128 SW-3 6/7/23 0-4' ND <th>C 45</th> <th>6/7/23</th> <th>4.5'</th> <th>ND</th> <th>ND</th> <th>ND</th> <th>349</th> <th>142</th> <th>491</th> <th>32400</th>	C 45	6/7/23	4.5'	ND	ND	ND	349	142	491	32400
C-47 6/7/23 4.5' ND ND ND ND ND 15.9 15.9 5760 C-48 6/7/23 4.5' ND ND ND ND 149 52.7 201.7 4320 C-49 6/7/23 4.5' ND ND ND ND ND ND ND 0 2040 C-49 6/7/23 4.5' ND ND ND ND ND ND 0 2040 C-50 6/7/23 4.5' ND ND ND ND ND ND 0 1800 SW-1 6/7/23 0-4' ND ND ND ND ND ND 0 128 SW-2 6/7/23 0-4' ND ND ND ND ND ND 0 320 SW-3 6/7/23 0-4' ND ND ND ND ND ND 128 SW-4 6/7/23<	C-45	6/20/23	6'	ND	ND	ND	ND	ND	0	1090
C-48 6/7/23 4.5' ND ND ND 149 52.7 201.7 4320 C-49 6/7/23 4.5' ND ND ND ND ND ND ND O 201.7 4320 C-49 6/7/23 4.5' ND ND ND ND ND ND O 2040 C-50 6/7/23 4.5' ND ND ND ND ND ND 0 1800 SW-1 6/7/23 0-4' ND ND ND ND ND ND 0 128 SW-2 6/7/23 0-4' ND ND ND ND ND ND 0 320 SW-3 6/7/23 0-4' ND ND ND ND ND ND 0 128 SW-4 6/7/23 0-4' ND ND ND ND ND ND 0 334 SW-5	C-46	6/7/23	4.5'	ND	ND	ND	ND	ND	0	14000
C-49 6/7/23 4.5' ND O 2040 C-50 6/7/23 4.5' ND ND ND ND ND ND ND 0 1800 SW-1 6/7/23 0-4' ND ND ND ND ND 0 128 SW-2 6/7/23 0-4' ND ND ND ND ND 0 320 SW-3 6/7/23 0-4' ND ND ND ND ND 0 320 SW-3 6/7/23 0-4' ND ND ND ND ND 0 128 SW-4 6/7/23 0-4' ND ND ND ND ND 0 128 SW-5 6/7/23 0-4' ND ND ND ND 0 384 SW-7 6/7/23 0-4' ND <	C-47	6/7/23	4.5'	ND	ND	ND	ND	15.9	15.9	5760
C-50 6/7/23 4.5' ND	C-48	6/7/23	4.5'	ND	ND	ND	149	52.7	201.7	4320
SW-1 6/7/23 0-4' ND ND ND ND ND 0 128 SW-2 6/7/23 0-4' ND ND ND ND ND ND 0 848 SW-2 6/14/23 0-4' ND ND ND ND ND 0 320 SW-3 6/7/23 0-4' ND ND ND ND ND 0 320 SW-3 6/7/23 0-4' ND ND ND ND ND 0 128 SW-4 6/7/23 0-4' ND ND ND ND ND 128 SW-5 6/7/23 0-4' ND ND ND ND 0 432 SW-6 6/7/23 0-4' ND ND ND ND ND 384 SW-7 6/7/23 0-4' ND ND ND ND 0 112 SW-8 6/7/23	C-49	6/7/23	4.5'	ND	ND	ND	ND	ND	0	2040
SW-2 6/7/23 0-4' ND	C-50	6/7/23	4.5'	ND	ND	ND	ND	ND	0	1800
SW-2 6/1/23 0-4' ND ND ND ND ND ND 0 320 SW-3 6/7/23 0-4' ND ND ND ND ND 0 320 SW-3 6/7/23 0-4' ND ND ND ND ND 0 128 SW-4 6/7/23 0-4' ND ND ND ND ND 0 128 SW-5 6/7/23 0-4' ND ND ND ND ND 0 432 SW-6 6/7/23 0-4' ND ND ND ND 0 384 SW-7 6/7/23 0-4' ND ND ND ND 0 368 SW-7 6/7/23 0-4' ND ND ND ND 0 112 SW-9 6/7/23 0-4' ND ND ND ND 0 320 SW-10 6/7/23	SW-1	6/7/23	0-4'	ND	ND	ND	ND	ND	0	128
6/14/23 0-4' ND ND ND ND ND ND 0 320 SW-3 6/7/23 0-4' ND ND ND ND ND ND 0 128 SW-4 6/7/23 0-4' ND ND ND ND ND ND 0 128 SW-4 6/7/23 0-4' ND ND ND ND ND ND 0 128 SW-5 6/7/23 0-4' ND ND ND ND ND 0 432 SW-6 6/7/23 0-4' ND ND ND ND ND 0 384 SW-7 6/7/23 0-4' ND ND ND ND ND 0 368 SW-8 6/7/23 0-4' ND ND ND ND ND 0 112 SW-9 6/7/23 0-4' ND ND ND ND	CN 2	6/7/23	0-4'	ND	ND	ND	ND	ND	0	848
SW-4 6/7/23 0-4' ND ND ND ND ND ND 0 128 SW-5 6/7/23 0-4' ND ND ND ND ND ND 0 128 SW-5 6/7/23 0-4' ND ND ND ND ND ND 0 432 SW-6 6/7/23 0-4' ND ND ND ND ND 0 432 SW-6 6/7/23 0-4' ND ND ND ND ND 0 384 SW-7 6/7/23 0-4' ND ND ND ND ND 0 368 SW-8 6/7/23 0-4' ND ND ND ND ND 0 112 SW-9 6/7/23 0-4' ND ND ND ND ND 0 144 SW-10 6/7/23 0-4' ND ND ND ND <t< th=""><th>5VV-2</th><th>6/14/23</th><th>0-4'</th><th>ND</th><th>ND</th><th>ND</th><th>ND</th><th>ND</th><th>0</th><th>320</th></t<>	5VV-2	6/14/23	0-4'	ND	ND	ND	ND	ND	0	320
SW-5 6/7/23 0-4' ND ND ND ND ND 0 432 SW-6 6/7/23 0-4' ND ND ND ND ND ND 0 432 SW-6 6/7/23 0-4' ND ND ND ND ND ND 0 384 SW-7 6/7/23 0-4' ND ND ND ND ND 0 384 SW-7 6/7/23 0-4' ND ND ND ND ND 0 368 SW-8 6/7/23 0-4' ND ND ND ND ND 0 112 SW-9 6/7/23 0-4' ND ND ND ND ND 0 144 SW-10 6/7/23 0-4' ND ND ND ND 0 320 SW-11 6/7/23 0-4' ND ND ND ND 0 240	SW-3	6/7/23	0-4'	ND	ND	ND	ND	ND	0	128
SW-6 6/7/23 0-4' ND ND ND ND ND 0 384 SW-7 6/7/23 0-4' ND ND ND ND ND 0 384 SW-7 6/7/23 0-4' ND ND ND ND 0 368 SW-8 6/7/23 0-4' ND ND ND ND 0 112 SW-9 6/7/23 0-4' ND ND ND ND 0 144 SW-10 6/7/23 0-4' ND ND ND ND 0 320 SW-11 6/7/23 0-4' ND ND ND ND 0 240	SW-4	6/7/23	0-4'	ND	ND	ND	ND	ND	0	128
SW-7 6/7/23 0-4' ND ND ND ND ND 0 368 SW-8 6/7/23 0-4' ND ND ND ND ND 0 368 SW-9 6/7/23 0-4' ND ND ND ND 0 112 SW-9 6/7/23 0-4' ND ND ND ND 0 144 SW-10 6/7/23 0-4' ND ND ND ND 0 320 SW-11 6/7/23 0-4' ND ND ND ND 0 240	SW-5	6/7/23	0-4'	ND	ND	ND	ND	ND	0	432
SW-8 6/7/23 0-4' ND ND ND ND ND 0 112 SW-9 6/7/23 0-4' ND ND ND ND ND 0 112 SW-9 6/7/23 0-4' ND ND ND ND ND 0 144 SW-10 6/7/23 0-4' ND ND ND ND ND 0 320 SW-11 6/7/23 0-4' ND ND ND ND ND 0 240	SW-6	6/7/23	0-4'	ND	ND	ND	ND	ND	0	384
SW-9 6/7/23 0-4' ND ND ND ND ND 0 144 SW-10 6/7/23 0-4' ND ND ND ND 0 320 SW-11 6/7/23 0-4' ND ND ND ND 0 320	SW-7	6/7/23	0-4'	ND	ND	ND	ND	ND	0	368
SW-9 6/7/23 0-4' ND ND ND ND ND 0 144 SW-10 6/7/23 0-4' ND ND ND ND ND 0 320 SW-11 6/7/23 0-4' ND ND ND ND 0 240	SW-8	6/7/23	0-4'	ND	ND	ND	ND	ND	0	112
SW-11 6/7/23 0-4' ND ND ND ND ND 0 240	SW-9		0-4'	ND	ND	ND	ND	ND	0	144
SW-11 6/7/23 0-4' ND ND ND ND ND 0 240	SW-10		0-4'	ND	ND	ND	ND	ND	0	320
	SW-11	6/7/23	0-4'	ND	ND	ND	ND	ND	0	240
	SW-12	6/7/23	0-4'	ND	ND	ND	ND	ND	0	64

NOTES:

BGS	Below ground
	surface
mg/kg	Milligrams per
nig/ kg	kilogram
ТРН	Total Petroleum Hydrocar-
	bons

Highlighted cells indicate exceedance of NMOCD Table 1 Closure Criteria

.

GRO	Gasoline range organics
DRO	Diesel range organics
MRO	Motor oil range organics
S	Sample
с	Confirmation
C	Sample
SW	Sidewall Sample
TT	Test Trench
R	Refusal
ND	Analyte Not De-
	tected
	Analyte Not
NT	Tested

Excavation Summary

On June 7, 2023, Talon personnel return to location and collected confirmation samples. All soil samples were properly collected and preserved for transport to Cardinal Laboratories for analysis. The soil sample results from the laboratory are tabulated above in Table 1. Confirmation sample locations are illustrated on Figure 1, Appendix I.

On June 14, 2023, talon personnel return to begin excavation around the old tank battery. Excavations reached a depth of 18 feet bgs to remove all containmates. Samples C-28, C-30, C-33, C-36, C-39, and C-40 were orginally going to be floor samples, but due to finding additional contaminates in that area they were converted into sidewall samples to keep cronalogical order. An SW was placed next to those samples to indicate a side wall. The soil sample results from the laboratory are tabulated above in Table 1. Confirmation sample locations are illustrated on Figure 1, Appendix I.

On June 20, 23 and, 29, 2023, based on the laboratory results, Talon personnel return to location and collected additional samples confirmation samples at C-29, C-30SW, C-32, C-36SW, C-40SW and C-45. All soil samples were properly collected and preserved for transport to Cardinal Laboratories for analysis. The soil sample results from the laboratory are tabulated above in Table 1. Confirmation sample locations are illustrated on Figure 1, Appendix I.

Closure

On behalf of EOG Resources, we respectfully request that no further actions be required and that closure of this incident be granted.

Respectfully submitted,

Talon/LPE

Ched Harolo

Chad Hensley Project Manager

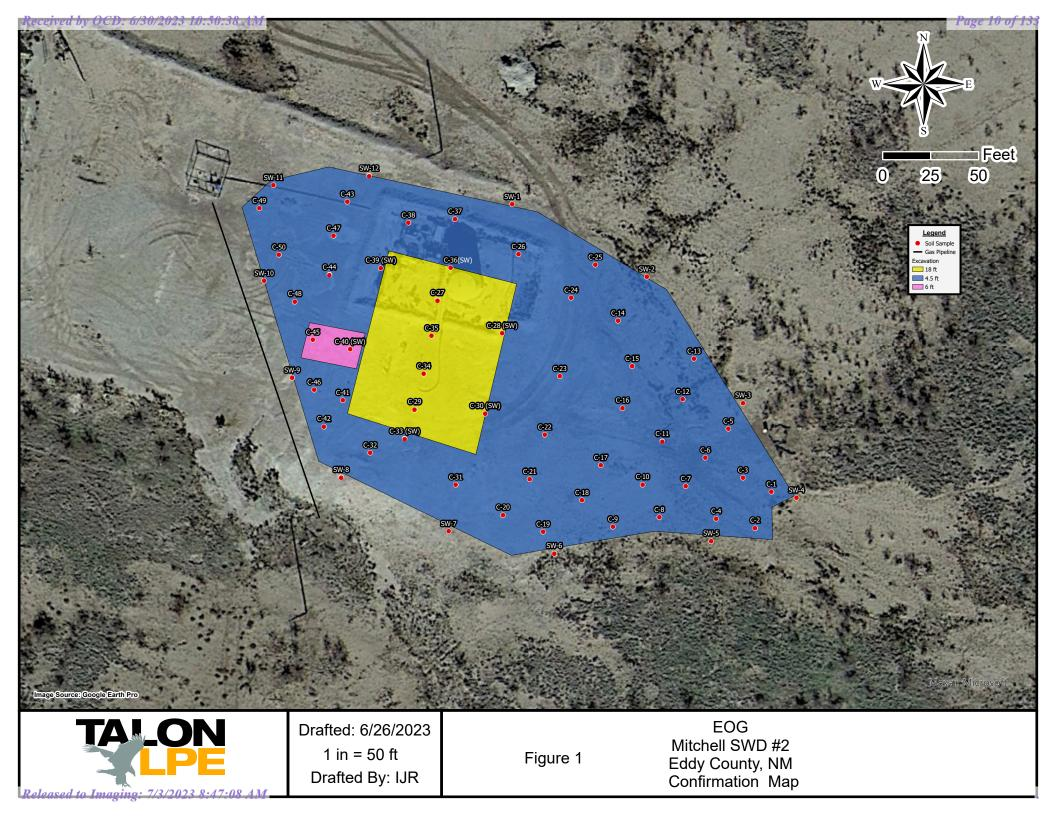
Attachments:

Appendix I Site Maps
Appendix II Groundwater Data, Soil Survey, FEMA Flood Map
Appendix III C-141 Forms, NMOCD Correspondence
Appendix IV Photographic Documentation
Appendix V Laboratory Reports

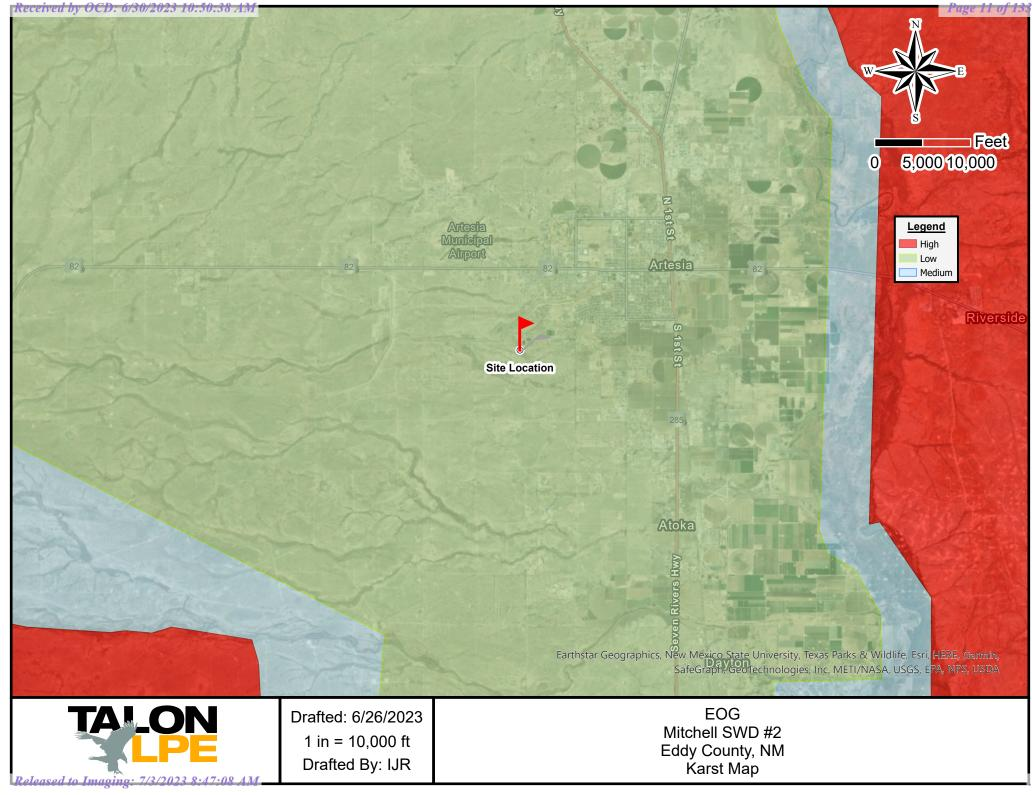


Appendix I

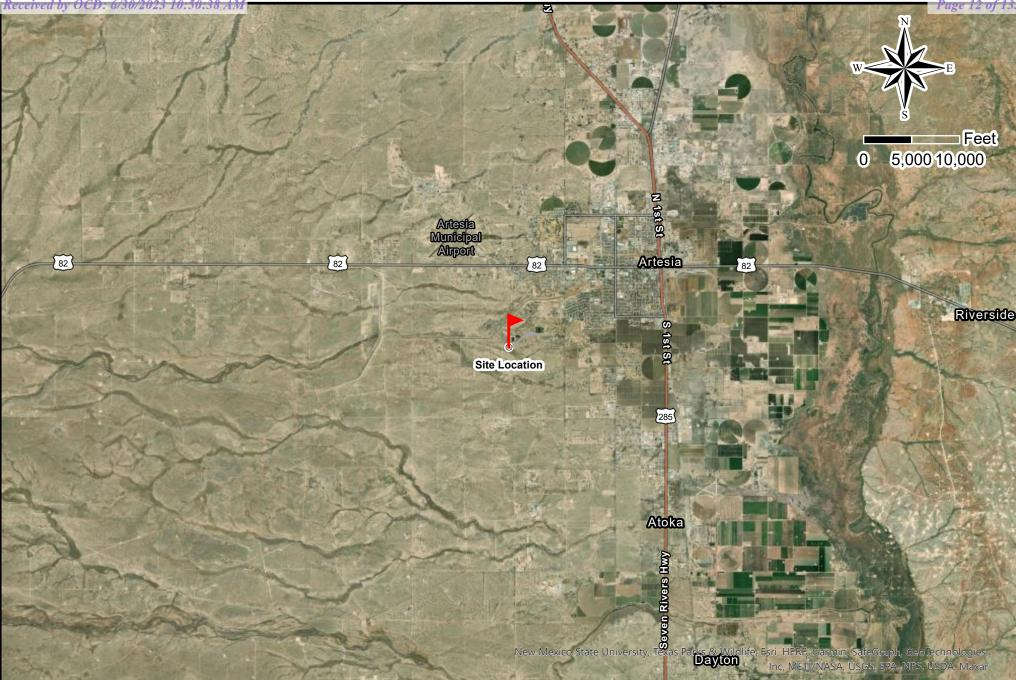
Site Maps







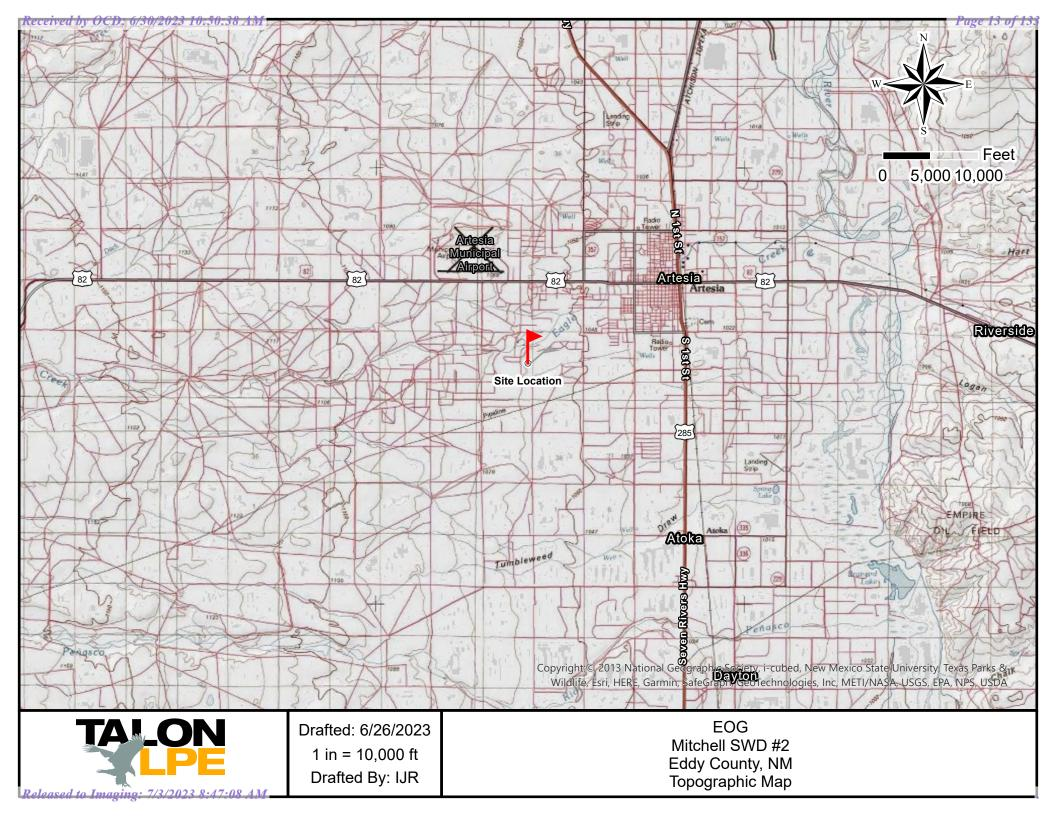






Drafted: 6/26/2023 1 in = 10,000 ft Drafted By: IJR

EOG Mitchell SWD #2 Eddy County, NM Location Map



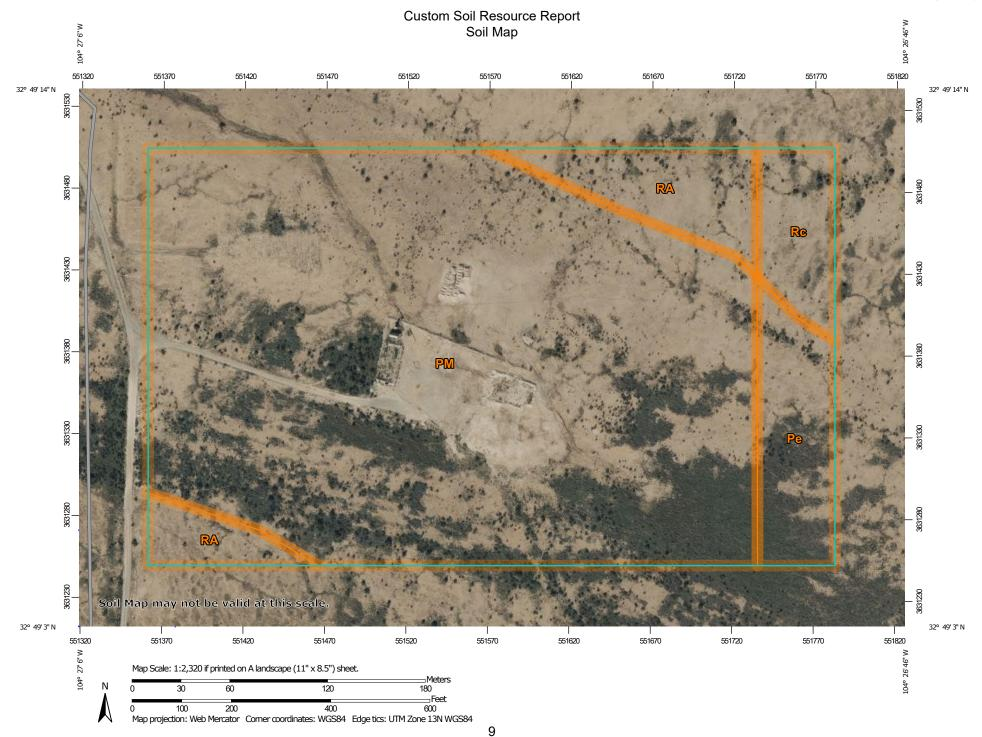


Appendix II Groundwater Data Soil Survey FEMA Flood Map

Released to Imaging: 7/3/2023 8:47:08 AM

Soil Map

The soil map section includes the soil map for the defined area of interest, a list of soil map units on the map and extent of each map unit, and cartographic symbols displayed on the map. Also presented are various metadata about data used to produce the map, and a description of each soil map unit.



Released to Imaging: 7/3/2023 8:47:08 AM

•

Custom Soil Resource Report

MAP LEGEND				MAP INFORMATION		
Area of Interest (AOI)		333	Spoil Area	The soil surveys that comprise your AOI were mapped at		
	Area of Interest (AOI)	۵	Stony Spot	1:20,000.		
Soils		0	Very Stony Spot	Warning: Soil Map may not be valid at this scale.		
	Soil Map Unit Polygons	\$	Wet Spot			
~	Soil Map Unit Lines	Δ	Other	Enlargement of maps beyond the scale of mapping can cause misunderstanding of the detail of mapping and accuracy of soil		
	Soil Map Unit Points		Special Line Features	line placement. The maps do not show the small areas of		
Special F	Point Features Blowout	Water Fea	tures	contrasting soils that could have been shown at a more detailed scale.		
-	Borrow Pit	\sim	Streams and Canals			
×	Clay Spot	Transport		Please rely on the bar scale on each map sheet for map		
~	Closed Depression	+++	Rails	measurements.		
×	Gravel Pit	~	Interstate Highways	Source of Map: Natural Resources Conservation Service		
°.	Gravelly Spot	~	US Routes	Web Soil Survey URL: Coordinate System: Web Mercator (EPSG:3857)		
0	Landfill	\sim	Major Roads			
	Lava Flow	\sim	Local Roads	Maps from the Web Soil Survey are based on the Web Mercato projection, which preserves direction and shape but distorts		
٨.	Marsh or swamp	Backgrou	nd Aerial Photography	distance and area. A projection that preserves area, such as the		
<u>لله</u>	Mine or Quarry		Aenai Enotography	Albers equal-area conic projection, should be used if more accurate calculations of distance or area are required.		
*	-					
0	Miscellaneous Water			This product is generated from the USDA-NRCS certified data a of the version date(s) listed below.		
0	Perennial Water					
×	Rock Outcrop			Soil Survey Area: Eddy Area, New Mexico Survey Area Data: Version 18, Sep 8, 2022		
+	Saline Spot					
° ° °	Sandy Spot			Soil map units are labeled (as space allows) for map scales 1:50,000 or larger.		
-	Severely Eroded Spot					
\diamond	Sinkhole			Date(s) aerial images were photographed: Nov 12, 2022—De		
\$	Slide or Slip			2, 2022		
ø	Sodic Spot			The orthophoto or other base map on which the soil lines were compiled and digitized probably differs from the background imagery displayed on these maps. As a result, some minor shifting of map unit boundaries may be evident.		

Eddy Area, New Mexico

Pe-Pima silt loam, 0 to 1 percent slopes

Map Unit Setting

National map unit symbol: 1w58 Elevation: 600 to 4,200 feet Mean annual precipitation: 8 to 25 inches Mean annual air temperature: 60 to 70 degrees F Frost-free period: 195 to 290 days Farmland classification: Prime farmland if irrigated

Map Unit Composition

Pima and similar soils: 98 percent *Minor components:* 2 percent *Estimates are based on observations, descriptions, and transects of the mapunit.*

Description of Pima

Setting

Landform: Flood plains, alluvial flats, alluvial fans Landform position (three-dimensional): Talf, rise Down-slope shape: Convex, linear Across-slope shape: Linear, convex Parent material: Alluvium

Typical profile

H1 - 0 to 3 inches: silt loam H2 - 3 to 60 inches: silty clay loam

Properties and qualities

Slope: 0 to 1 percent
Depth to restrictive feature: More than 80 inches
Drainage class: Well drained
Runoff class: Medium
Capacity of the most limiting layer to transmit water (Ksat): Moderately high (0.20 to 0.60 in/hr)
Depth to water table: More than 80 inches
Frequency of flooding: RareNone
Frequency of ponding: None
Calcium carbonate, maximum content: 15 percent
Maximum salinity: Nonsaline to slightly saline (0.0 to 4.0 mmhos/cm)
Sodium adsorption ratio, maximum: 1.0
Available water supply, 0 to 60 inches: High (about 11.9 inches)

Interpretive groups

Land capability classification (irrigated): 1 Land capability classification (nonirrigated): 7c Hydrologic Soil Group: C Ecological site: R070BC017NM - Bottomland Hydric soil rating: No

Minor Components

Reagan

Percent of map unit: 1 percent

Ecological site: R070BC007NM - Loamy *Hydric soil rating:* No

Dev

Percent of map unit: 1 percent *Ecological site:* R070BC017NM - Bottomland *Hydric soil rating:* No

PM—Pima silt loam, 0 to 1 percent slopes

Map Unit Setting

National map unit symbol: 1w56 Elevation: 600 to 4,200 feet Mean annual precipitation: 8 to 25 inches Mean annual air temperature: 60 to 70 degrees F Frost-free period: 195 to 290 days Farmland classification: Farmland of statewide importance

Map Unit Composition

Pima and similar soils: 98 percent Minor components: 2 percent Estimates are based on observations, descriptions, and transects of the mapunit.

Description of Pima

Setting

Landform: Flood plains, alluvial flats, alluvial fans Landform position (three-dimensional): Talf, rise Down-slope shape: Convex, linear Across-slope shape: Linear, convex Parent material: Alluvium

Typical profile

H1 - 0 to 3 inches: silt loam H2 - 3 to 60 inches: silty clay loam

Properties and qualities

Slope: 0 to 1 percent
Depth to restrictive feature: More than 80 inches
Drainage class: Well drained
Runoff class: Medium
Capacity of the most limiting layer to transmit water (Ksat): Moderately high (0.20 to 0.60 in/hr)
Depth to water table: More than 80 inches
Frequency of flooding: RareNone
Frequency of ponding: None
Calcium carbonate, maximum content: 15 percent
Maximum salinity: Nonsaline to slightly saline (0.0 to 4.0 mmhos/cm)
Sodium adsorption ratio, maximum: 1.0
Available water supply, 0 to 60 inches: High (about 11.9 inches)

Custom Soil Resource Report

Interpretive groups

Land capability classification (irrigated): 1 Land capability classification (nonirrigated): 7c Hydrologic Soil Group: C Ecological site: R070BC017NM - Bottomland Hydric soil rating: No

Minor Components

Reagan

Percent of map unit: 1 percent Ecological site: R070BC007NM - Loamy Hydric soil rating: No

Dev

Percent of map unit: 1 percent *Ecological site:* R070BC017NM - Bottomland *Hydric soil rating:* No

RA—Reagan loam, 0 to 3 percent slopes

Map Unit Setting

National map unit symbol: 1w5c Elevation: 1,100 to 4,400 feet Mean annual precipitation: 7 to 14 inches Mean annual air temperature: 60 to 70 degrees F Frost-free period: 200 to 240 days Farmland classification: Farmland of statewide importance

Map Unit Composition

Reagan and similar soils: 98 percent Minor components: 2 percent Estimates are based on observations, descriptions, and transects of the mapunit.

Description of Reagan

Setting

Landform: Fan remnants, alluvial fans Landform position (three-dimensional): Rise Down-slope shape: Convex, linear Across-slope shape: Linear Parent material: Alluvium and/or eolian deposits

Typical profile

H1 - 0 to 8 inches: loam *H2 - 8 to 60 inches:* loam

Properties and qualities

Slope: 0 to 3 percent *Depth to restrictive feature:* More than 80 inches *Drainage class:* Well drained

Custom Soil Resource Report

Runoff class: Low

Capacity of the most limiting layer to transmit water (Ksat): Moderately high to high (0.60 to 2.00 in/hr) Depth to water table: More than 80 inches Frequency of flooding: None Frequency of ponding: None Calcium carbonate, maximum content: 40 percent Maximum salinity: Very slightly saline to moderately saline (2.0 to 8.0 mmhos/cm) Sodium adsorption ratio, maximum: 1.0 Available water supply, 0 to 60 inches: Moderate (about 8.2 inches)

Interpretive groups

Land capability classification (irrigated): 2e Land capability classification (nonirrigated): 6e Hydrologic Soil Group: B Ecological site: R070BC007NM - Loamy Hydric soil rating: No

Minor Components

Atoka

Percent of map unit: 1 percent Ecological site: R070BC007NM - Loamy Hydric soil rating: No

Upton

Percent of map unit: 1 percent Ecological site: R070BC025NM - Shallow Hydric soil rating: No

Rc—Reagan loam, 0 to 1 percent slopes

Map Unit Setting

National map unit symbol: 1w5l Elevation: 1,100 to 5,300 feet Mean annual precipitation: 7 to 15 inches Mean annual air temperature: 57 to 70 degrees F Frost-free period: 200 to 240 days Farmland classification: Farmland of statewide importance

Map Unit Composition

Reagan and similar soils: 97 percent Minor components: 3 percent Estimates are based on observations, descriptions, and transects of the mapunit.

Description of Reagan

Setting

Landform: Fan remnants, alluvial fans Landform position (three-dimensional): Rise Down-slope shape: Convex, linear

Custom Soil Resource Report

Across-slope shape: Linear Parent material: Alluvium and/or eolian deposits

Typical profile

H1 - 0 to 8 inches: loam *H2 - 8 to 82 inches:* loam

Properties and qualities

Slope: 0 to 1 percent
Depth to restrictive feature: More than 80 inches
Drainage class: Well drained
Runoff class: Low
Capacity of the most limiting layer to transmit water (Ksat): Moderately high to high (0.60 to 2.00 in/hr)
Depth to water table: More than 80 inches
Frequency of flooding: None
Frequency of ponding: None
Calcium carbonate, maximum content: 40 percent
Maximum salinity: Very slightly saline to moderately saline (2.0 to 8.0 mmhos/cm)
Sodium adsorption ratio, maximum: 1.0
Available water supply, 0 to 60 inches: Moderate (about 8.2 inches)

Interpretive groups

Land capability classification (irrigated): 2e Land capability classification (nonirrigated): 6c Hydrologic Soil Group: B Ecological site: R070BC007NM - Loamy Hydric soil rating: No

Minor Components

Reagan

Percent of map unit: 1 percent Ecological site: R070BC007NM - Loamy Hydric soil rating: No

Upton

Percent of map unit: 1 percent Ecological site: R070BC025NM - Shallow Hydric soil rating: No

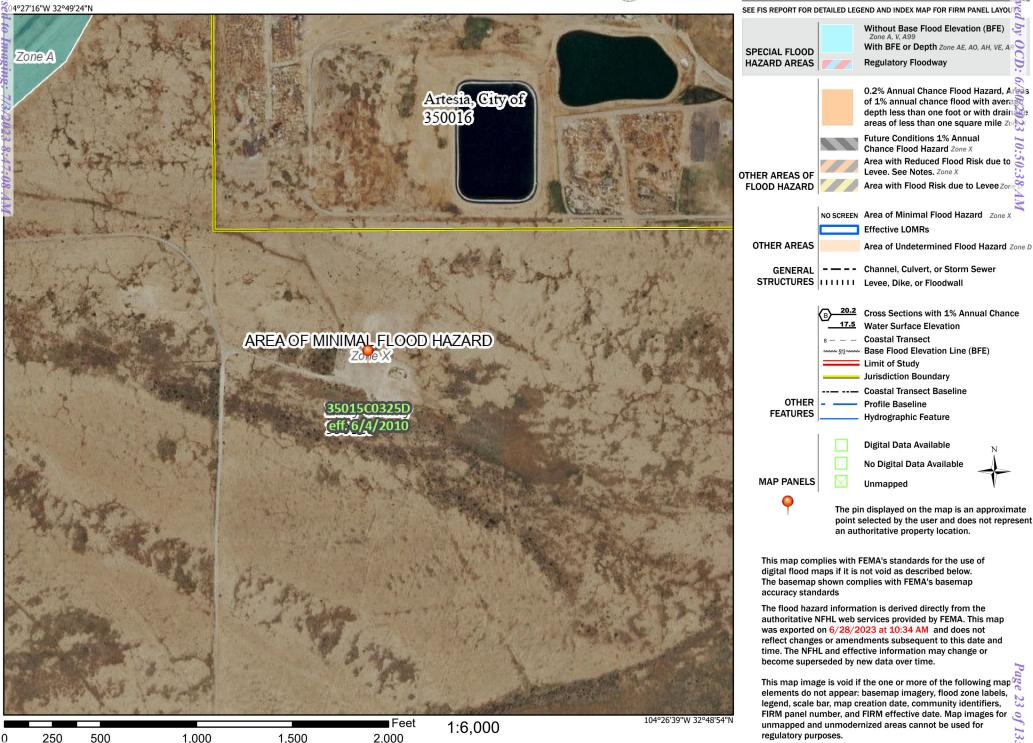
Reeves

Percent of map unit: 1 percent Ecological site: R070BC007NM - Loamy Hydric soil rating: No

National Flood Hazard Layer FIRMette



Legend



Basemap Imagery Source: USGS National Map 2023



Appendix III

C-141 Forms NMOCD Correspondence

Incident ID

District RP Facility ID Application ID

Closure

The responsible party must attach information demonstrating they have complied with all applicable closure requirements and any conditions or directives of the OCD. This demonstration should be in the form of a comprehensive report (electronic submittals in .pdf format are preferred) including a scaled site map, sampling diagrams, relevant field notes, photographs of any excavation prior to backfilling, laboratory data including chain of custody documents of final sampling, and a narrative of the remedial activities. Refer to 19.15.29.12 NMAC.

<u>Closure Report Attachment Checklist</u> : Each of the following to	items must be included in the closure report.
\checkmark A scaled site and sampling diagram as described in 19.15.29.	11 NMAC
Photographs of the remediated site prior to backfill or photos must be notified 2 days prior to liner inspection)	s of the liner integrity if applicable (Note: appropriate OCD District office
Laboratory analyses of final sampling (Note: appropriate OD	C District office must be notified 2 days prior to final sampling)
Description of remediation activities	
I have her existing that the information given shows is two and complete	ete to the best of my knowledge and understand that pursuant to OCD rules
and regulations all operators are required to report and/or file certain may endanger public health or the environment. The acceptance of should their operations have failed to adequately investigate and re human health or the environment. In addition, OCD acceptance of	in release notifications and perform corrective actions for releases which f a C-141 report by the OCD does not relieve the operator of liability mediate contamination that pose a threat to groundwater, surface water, a C-141 report does not relieve the operator of responsibility for ations. The responsible party acknowledges they must substantially onditions that existed prior to the release or their final land use in
Printed Name: Jermey Haass	Title: Sr. Safety & Enviromental Specialist
Signature: Dy Huss	
email: jeremy_Haass@eogresources.com	Telephone: <u>575-748-4311</u>
OCD Only	
Received by:	Date:
	of liability should their operations have failed to adequately investigate and water, human health, or the environment nor does not relieve the responsible for regulations.
Closure Approved by: <u>Ashley Maywell</u> Printed Name: Ashley Maxwell	Date:7/03/2023
Printed Name: Ashley Maxwell	Title: Environmental Specialist

Incident ID	nAB1529255081
District RP	
Facility ID	
Application ID	

Closure

The responsible party must attach information demonstrating they have complied with all applicable closure requirements and any conditions or directives of the OCD. This demonstration should be in the form of a comprehensive report (electronic submittals in .pdf format are preferred) including a scaled site map, sampling diagrams, relevant field notes, photographs of any excavation prior to backfilling, laboratory data including chain of custody documents of final sampling, and a narrative of the remedial activities. Refer to 19.15.29.12 NMAC.

<u>Closure Report Attachment Checklist</u> : Each of the following	items must be included in the closure report.
\square A scaled site and sampling diagram as described in 19.15.29.	11 NMAC
Photographs of the remediated site prior to backfill or photos must be notified 2 days prior to liner inspection)	s of the liner integrity if applicable (Note: appropriate OCD District office
Laboratory analyses of final sampling (Note: appropriate OD	C District office must be notified 2 days prior to final sampling)
Description of remediation activities	
and regulations all operators are required to report and/or file certa may endanger public health or the environment. The acceptance of should their operations have failed to adequately investigate and re human health or the environment. In addition, OCD acceptance of	ations. The responsible party acknowledges they must substantially onditions that existed prior to the release or their final land use in
Printed Name: Jermey Haass	Sr. Safety & Enviromental Specialist
Signature: Ty H	Date:6/30/2023
_{email:} jeremy_Haass@eogresources.com	Telephone:575-748-4311
OCD Only	
Received by:	Date:
remediate contamination that poses a threat to groundwater, surface party of compliance with any other federal, state, or local laws and	v of liability should their operations have failed to adequately investigate and water, human health, or the environment nor does not relieve the responsible /or regulations.
Closure Approved by: Ashley Maxwell	Date:7/03/2023
Closure Approved by: Ashley Maywell Printed Name: Ashley Maxwell	Title: Environmental Specialist

Incident ID

District RP Facility ID Application ID

Closure

The responsible party must attach information demonstrating they have complied with all applicable closure requirements and any conditions or directives of the OCD. This demonstration should be in the form of a comprehensive report (electronic submittals in .pdf format are preferred) including a scaled site map, sampling diagrams, relevant field notes, photographs of any excavation prior to backfilling, laboratory data including chain of custody documents of final sampling, and a narrative of the remedial activities. Refer to 19.15.29.12 NMAC.

<u>Closure Report Attachment Checklist</u> : Each of the following	items must be included in the closure report.
\square A scaled site and sampling diagram as described in 19.15.29.	11 NMAC
Photographs of the remediated site prior to backfill or photomust be notified 2 days prior to liner inspection)	s of the liner integrity if applicable (Note: appropriate OCD District office
Laboratory analyses of final sampling (Note: appropriate OD	OC District office must be notified 2 days prior to final sampling)
Description of remediation activities	
and regulations all operators are required to report and/or file certa may endanger public health or the environment. The acceptance of should their operations have failed to adequately investigate and re- human health or the environment. In addition, OCD acceptance of	lations. The responsible party acknowledges they must substantially onditions that existed prior to the release or their final land use in
Printed Name: Jermey Haass	Title: Sr. Safety & Enviromental Specialist
Signature: Ty Huss	
email: jeremy_Haass@eogresources.com	Telephone: 575-748-4311
OCD Only	
Received by:	Date:
remediate contamination that poses a threat to groundwater, surface party of compliance with any other federal, state, or local laws and	y of liability should their operations have failed to adequately investigate and water, human health, or the environment nor does not relieve the responsible l/or regulations.
Closure Approved by: Ashley Maxwell Printed Name: Ashley Maxwell	Date:
Printed Name: Ashley Maxwell	Title: Environmental Specialist

Incident ID

District RP Facility ID Application ID

Closure

The responsible party must attach information demonstrating they have complied with all applicable closure requirements and any conditions or directives of the OCD. This demonstration should be in the form of a comprehensive report (electronic submittals in .pdf format are preferred) including a scaled site map, sampling diagrams, relevant field notes, photographs of any excavation prior to backfilling, laboratory data including chain of custody documents of final sampling, and a narrative of the remedial activities. Refer to 19.15.29.12 NMAC.

Closure Report Attachment Checklist: Each of the following items must be included in the closure report. A scaled site and sampling diagram as described in 19.15.29.11 NMAC Photographs of the remediated site prior to backfill or photos of the liner integrity if applicable (Note: appropriate OCD District office must be notified 2 days prior to liner inspection) Laboratory analyses of final sampling (Note: appropriate ODC District office must be notified 2 days prior to final sampling) Description of remediation activities I hereby certify that the information given above is true and complete to the best of my knowledge and understand that pursuant to OCD rules and regulations all operators are required to report and/or file certain release notifications and perform corrective actions for releases which may endanger public health or the environment. The acceptance of a C-141 report by the OCD does not relieve the operator of liability should their operations have failed to adequately investigate and remediate contamination that pose a threat to groundwater, surface water, human health or the environment. In addition, OCD acceptance of a C-141 report does not relieve the operator of responsibility for compliance with any other federal, state, or local laws and/or regulations. The responsible party acknowledges they must substantially restore, reclaim, and re-vegetate the impacted surface area to the conditions that existed prior to the release or their final land use in accordance with 19.15.29.13 NMAC including notification to the OCD when reclamation and re-vegetation are complete.

 Printed Name:
 Jermey Haass
 Title:
 Sr. Safety & Enviromental Specialist

 Signature:
 June Huss
 Date:
 6/30/2023

 _{email:} jeremy_Haass@eogresources.com Telephone: 575-748-4311 **OCD Only**

Received by: _____

Date: _____

Closure approval by the OCD does not relieve the responsible party of liability should their operations have failed to adequately investigate and remediate contamination that poses a threat to groundwater, surface water, human health, or the environment nor does not relieve the responsible party of compliance with any other federal, state, or local laws and/or regulations.

Closure Approv	ed by:	Ashley Maxwell	Date:	7/03/2023
Printed Name:	Ashley	Maxwelf	Title:	Environmental Specialist

•

Incident ID	nSEB0826247749
District RP	
Facility ID	
Application ID	

Closure

The responsible party must attach information demonstrating they have complied with all applicable closure requirements and any conditions or directives of the OCD. This demonstration should be in the form of a comprehensive report (electronic submittals in .pdf format are preferred) including a scaled site map, sampling diagrams, relevant field notes, photographs of any excavation prior to backfilling, laboratory data including chain of custody documents of final sampling, and a narrative of the remedial activities. Refer to 19.15.29.12 NMAC.

Closure Report Attachment Checklist: Each of the following items must be included in the closure report. A scaled site and sampling diagram as described in 19.15.29.11 NMAC Photographs of the remediated site prior to backfill or photos of the liner integrity if applicable (Note: appropriate OCD District office must be notified 2 days prior to liner inspection) Laboratory analyses of final sampling (Note: appropriate ODC District office must be notified 2 days prior to final sampling) Description of remediation activities I hereby certify that the information given above is true and complete to the best of my knowledge and understand that pursuant to OCD rules and regulations all operators are required to report and/or file certain release notifications and perform corrective actions for releases which may endanger public health or the environment. The acceptance of a C-141 report by the OCD does not relieve the operator of liability should their operations have failed to adequately investigate and remediate contamination that pose a threat to groundwater, surface water, human health or the environment. In addition, OCD acceptance of a C-141 report does not relieve the operator of responsibility for compliance with any other federal, state, or local laws and/or regulations. The responsible party acknowledges they must substantially restore, reclaim, and re-vegetate the impacted surface area to the conditions that existed prior to the release or their final land use in accordance with 19.15.29.13 NMAC including notification to the OCD when reclamation and re-vegetation are complete.

 Printed Name:
 Jermey Haass
 Title:
 Sr. Safety & Environmental Specialist

 Signature:
 Jy Huss
 Date:
 6/30/2023

 email: jeremy_Haass@eogresources.com Telephone: 575-748-4311 **OCD Only** Received by: Date: Closure approval by the OCD does not relieve the responsible party of liability should their operations have failed to adequately investigate and remediate contamination that poses a threat to groundwater, surface water, human health, or the environment nor does not relieve the responsible party of compliance with any other federal, state, or local laws and/or regulations. Closure Approved by: Ashley Maxwell
Ashley Maxwell
Printed Name: 7/03/2023 Date: Title: Environmental Specialist

Hamlet, Robert, EMNRD	
Chad Hensley	
Jeremy Haass@eogresources.com; Chase Settle; David J. Adkins	
RE: [EXTERNAL] Variance Request for NSEB0826247749	
Monday, May 8, 2023 7:53:29 AM	
image002.png image003.png	

This message originated from an **External Source**. Please use proper judgment and caution when opening attachments, clicking links, or responding to this email.

Chad,

A variance is approved for collecting 5-point composite confirmation samples to represent each 500 square foot area. Please include this e-mail correspondence in the remediation and/or closure report.

Robert Hamlet • Environmental Specialist - Advanced Environmental Bureau EMNRD - Oil Conservation Division 506 W. Texas Ave.| Artesia, NM 88210 575.909.0302 | robert.hamlet@state.nm.us http://www.emnrd.state.nm.us/OCD/



From: Enviro, OCD, EMNRD <OCD.Enviro@emnrd.nm.gov>
Sent: Friday, May 5, 2023 12:02 PM
To: Hamlet, Robert, EMNRD <Robert.Hamlet@emnrd.nm.gov>
Subject: FW: [EXTERNAL] Variance Request for NSEB0826247749

Jocelyn Harimon • Environmental Specialist Environmental Bureau EMNRD - Oil Conservation Division 1220 South St. Francis Drive | Santa Fe, NM 87505 (505)469-2821 | Jocelyn.Harimon@emnrd.nm.gov http:// www.emnrd.nm.gov



From: Chad Hensley <<u>chensley@talonlpe.com</u>>

Sent: Friday, May 5, 2023 11:58 AM
To: Enviro, OCD, EMNRD <<u>OCD.Enviro@emnrd.nm.gov</u>>
Cc: Jeremy Haass <<u>Jeremy_Haass@eogresources.com</u>>; Chase Settle
<<u>Chase_Settle@eogresources.com</u>>; David J. Adkins <<u>dadkins@talonlpe.com</u>>
Subject: [EXTERNAL] Variance Request for NSEB0826247749

CAUTION: This email originated outside of our organization. Exercise caution prior to clicking on links or opening attachments.

To whom it may concern.

On behalf of EOG, Talon would like to request an allowable variance for confirmation sampling to 500 sq/ft. from 200 sq/ft.

Thank you for your time,

Chad Hensley

Environmental Project Manager Office: 575.746.8768 x708 Direct: 575.616.4023 Cell: 575.246.0032 Fax: 575.746.8905 Emergency: 866.742.0742 Web: www.talonlpe.com



At Talon/LPE, we are quality in all things, including communication. Have a question? Need a quote? Send an email to <u>clientrelations@talonlpe.com</u>.

From:	Hamlet, Robert, EMNRD <robert.hamlet@emnrd.nm.gov></robert.hamlet@emnrd.nm.gov>	
Sent:	Wednesday, June 28, 2023 1:29 PM	
То:	Chad Hensley	
Subject:	(Variance Approval) Mitchell SWD # 2 - NKMW0800235934, NSEB0813056099, NAB1526132368,	
	NAB1529255081	

This message originated from an **External Source**. Please use proper judgment and caution when opening attachments, clicking links, or responding to this email. Re: Incident #<u>NKMW0800235934</u>, <u>NSEB0813056099</u>, <u>NAB1526132368</u>, <u>NAB1529255081</u>

Chad

The variance request for 500 ft2 composite confirmation sample size is approved. Please include this e-mail correspondence in the remediation and/or closure report.

Robert Hamlet Environmental Specialist - Advanced
Environmental Bureau
EMNRD - Oil Conservation Division
506 W. Texas Ave. Artesia, NM 88210
575.909.0302 <u>robert.hamlet@state.nm.us</u>
http://www.emnrd.state.nm.us/OCD/



From: Chad Hensley <<u>chensley@talonlpe.com</u>>
Sent: Wednesday, June 28, 2023 1:11 PM
To: Hamlet, Robert, EMNRD <<u>Robert.Hamlet@emnrd.nm.gov</u>>
Subject: RE: [EXTERNAL] Mitchell SWD # 2

Yes same location, same tank battery.

Sent from Mail for Windows

From: <u>Hamlet, Robert, EMNRD</u> Sent: Wednesday, June 28, 2023 1:10 PM To: <u>Chad Hensley</u> Subject: RE: [EXTERNAL] Mitchell SWD # 2

This message originated from an **External Source**. Please use proper judgment and caution when opening attachments, clicking links, or responding to this email.

Chad,

Are all the spills on the same location? I'm guessing your asking for 500 ft2 confirmation samples.

Robert Hamlet • Environmental Specialist - Advanced Environmental Bureau



Page 33 of 133

Appendix IV

Photographic Documentation


Received by OCD: 6/30/2023 10:50:38 AM

Page 34 of 133



Mitchell SWD # 2 Remediation Project Eddy County, NM











Mitchell SWD # 2 Remediation Project Eddy County, NM









Photograph No.7 Description:

Excavation to 18' under tank battery area.





Photograph No.8 Description: Excavation to 18' under tank battery area.

Received by OCD: 6/30/2023 10:50:38 AM

Page 36 of 133








Mitchell SWD # 2 Remediation Project

Eddy County, NM







Page 37 of 133

Appendix V

Laboratory Analytical Reports



June 12, 2023

DAVID ADKINS TALON LPE 408 W. TEXAS AVE. ARTESIA, NM 88210

RE: EOG MITCHELL SWD

Enclosed are the results of analyses for samples received by the laboratory on 06/07/23 14:20.

Cardinal Laboratories is accredited through Texas NELAP under certificate number T104704398-22-15. Accreditation applies to drinking water, non-potable water and solid and chemical materials. All accredited analytes are denoted by an asterisk (*). For a complete list of accredited analytes and matrices visit the TCEQ website at www.tceq.texas.gov/field/ga/lab_accred_certif.html.

Cardinal Laboratories is accreditated through the State of Colorado Department of Public Health and Environment for:

Method EPA 552.2	Haloacetic Acids (HAA-5)
Method EPA 524.2	Total Trihalomethanes (TTHM)
Method EPA 524.4	Regulated VOCs (V1, V2, V3)

Accreditation applies to public drinking water matrices.

This report meets NELAP requirements and is made up of a cover page, analytical results, and a copy of the original chain-of-custody. If you have any questions concerning this report, please feel free to contact me.

Sincerely,

Celey D. Keine

Celey D. Keene Lab Director/Quality Manager



TALON LPE DAVID ADKINS 408 W. TEXAS AVE. ARTESIA NM, 88210 Fax To: (575) 745-8905

Received:	06/07/2023	Sampling Date:	06/05/2023
Reported:	06/12/2023	Sampling Type:	Soil
Project Name:	EOG MITCHELL SWD	Sampling Condition:	Cool & Intact
Project Number:	700438.307.01	Sample Received By:	Shalyn Rodriguez
Project Location:	EDDY COUNTY.RE.CEH		

Sample ID: SW - 1 (0-4) FT (H232906-01)

BTEX 8021B	mg,	/kg	Analyze	d By: JH/					
Analyte	Result	Reporting Limit	Analyzed	Method Blank	BS	% Recovery	True Value QC	RPD	Qualifier
Benzene*	<0.050	0.050	06/09/2023	ND	2.19	110	2.00	6.15	
Toluene*	<0.050	0.050	06/09/2023	ND	2.26	113	2.00	5.87	
Ethylbenzene*	<0.050	0.050	06/09/2023	ND	2.14	107	2.00	4.65	
Total Xylenes*	<0.150	0.150	06/09/2023	ND	6.65	111	6.00	4.62	
Total BTEX	<0.300	0.300	06/09/2023	ND					
Surrogate: 4-Bromofluorobenzene (PID	110 9	% 71.5-13	4						
Chloride, SM4500Cl-B	mg/	/kg	Analyze	d By: AC					
Analyte	Result	Reporting Limit	Analyzed	Method Blank	BS	% Recovery	True Value QC	RPD	Qualifier
Chloride	128	16.0	06/08/2023	ND	400	100	400	3.92	
TPH 8015M	mg/	/kg	Analyze	d By: MS					
Analyte	Result	Reporting Limit	Analyzed	Method Blank	BS	% Recovery	True Value QC	RPD	Qualifier
GRO C6-C10*	<10.0	10.0	06/08/2023	ND	177	88.3	200	4.58	
DRO >C10-C28*	<10.0	10.0	06/08/2023	ND	175	87.6	200	5.37	
EXT DRO >C28-C36	<10.0	10.0	06/08/2023	ND					
Surrogate: 1-Chlorooctane	111 9	48.2-13	4						
Surrogate: 1-Chlorooctadecane	115 9	% 49.1-14	8						

Cardinal Laboratories

*=Accredited Analyte

Celez D. Keine

Celey D. Keene, Lab Director/Quality Manager



TALON LPE DAVID ADKINS 408 W. TEXAS AVE. ARTESIA NM, 88210 Fax To: (575) 745-8905

Received:	06/07/2023	Sampling Date:	06/05/2023
Reported:	06/12/2023	Sampling Type:	Soil
Project Name:	EOG MITCHELL SWD	Sampling Condition:	Cool & Intact
Project Number:	700438.307.01	Sample Received By:	Shalyn Rodriguez
Project Location:	EDDY COUNTY.RE.CEH		

Sample ID: SW - 2 (0-4) FT (H232906-02)

BTEX 8021B	mg/	kg	Analyze	d By: JH/					
Analyte	Result	Reporting Limit	Analyzed	Method Blank	BS	% Recovery	True Value QC	RPD	Qualifier
Benzene*	<0.050	0.050	06/09/2023	ND	2.19	110	2.00	6.15	
Toluene*	<0.050	0.050	06/09/2023	ND	2.26	113	2.00	5.87	
Ethylbenzene*	<0.050	0.050	06/09/2023	ND	2.14	107	2.00	4.65	
Total Xylenes*	<0.150	0.150	06/09/2023	ND	6.65	111	6.00	4.62	
Total BTEX	<0.300	0.300	06/09/2023	ND					
Surrogate: 4-Bromofluorobenzene (PID	108 9	% 71.5-13	4						
Chloride, SM4500Cl-B	mg/	'kg	Analyze	d By: AC					
Analyte	Result	Reporting Limit	Analyzed	Method Blank	BS	% Recovery	True Value QC	RPD	Qualifier
Chloride	848	16.0	06/08/2023	ND	400	100	400	3.92	
TPH 8015M	mg/	'kg	Analyze	d By: MS					
Analyte	Result	Reporting Limit	Analyzed	Method Blank	BS	% Recovery	True Value QC	RPD	Qualifier
GRO C6-C10*	<10.0	10.0	06/08/2023	ND	177	88.3	200	4.58	
DRO >C10-C28*	<10.0	10.0	06/08/2023	ND	175	87.6	200	5.37	
EXT DRO >C28-C36	<10.0	10.0	06/08/2023	ND					
Surrogate: 1-Chlorooctane	111 9	48.2-13	4						
Surrogate: 1-Chlorooctadecane	114 9	49.1-14	8						

Cardinal Laboratories

*=Accredited Analyte

Celeg D. Keine

Celey D. Keene, Lab Director/Quality Manager



TALON LPE DAVID ADKINS 408 W. TEXAS AVE. ARTESIA NM, 88210 Fax To: (575) 745-8905

Received:	06/07/2023	Sampling Date:	06/05/2023
Reported:	06/12/2023	Sampling Type:	Soil
Project Name:	EOG MITCHELL SWD	Sampling Condition:	Cool & Intact
Project Number:	700438.307.01	Sample Received By:	Shalyn Rodriguez
Project Location:	EDDY COUNTY.RE.CEH		

Sample ID: SW - 3 (0-4) FT (H232906-03)

BTEX 8021B	mg/	kg	Analyze	d By: JH/					
Analyte	Result	Reporting Limit	Analyzed	Method Blank	BS	% Recovery	True Value QC	RPD	Qualifier
Benzene*	<0.050	0.050	06/09/2023	ND	2.19	110	2.00	6.15	
Toluene*	<0.050	0.050	06/09/2023	ND	2.26	113	2.00	5.87	
Ethylbenzene*	<0.050	0.050	06/09/2023	ND	2.14	107	2.00	4.65	
Total Xylenes*	<0.150	0.150	06/09/2023	ND	6.65	111	6.00	4.62	
Total BTEX	<0.300	0.300	06/09/2023	ND					
Surrogate: 4-Bromofluorobenzene (PID	106 9	71.5-13	4						
Chloride, SM4500Cl-B	mg/	kg	Analyze	d By: AC					
Analyte	Result	Reporting Limit	Analyzed	Method Blank	BS	% Recovery	True Value QC	RPD	Qualifier
Chloride	128	16.0	06/08/2023	ND	400	100	400	3.92	
TPH 8015M	mg/	kg	Analyze	d By: MS					
Analyte	Result	Reporting Limit	Analyzed	Method Blank	BS	% Recovery	True Value QC	RPD	Qualifier
GRO C6-C10*	<10.0	10.0	06/08/2023	ND	177	88.3	200	4.58	
DRO >C10-C28*	<10.0	10.0	06/08/2023	ND	175	87.6	200	5.37	
EXT DRO >C28-C36	<10.0	10.0	06/08/2023	ND					
Surrogate: 1-Chlorooctane	110 9	<i>48.2-13</i>	4						
Surrogate: 1-Chlorooctadecane	115 9	6 49.1-14	8						

Cardinal Laboratories

*=Accredited Analyte

Celeg D. Keine

Celey D. Keene, Lab Director/Quality Manager



TALON LPE DAVID ADKINS 408 W. TEXAS AVE. ARTESIA NM, 88210 Fax To: (575) 745-8905

Received:	06/07/2023	Sampling Date:	06/05/2023
Reported:	06/12/2023	Sampling Type:	Soil
Project Name:	EOG MITCHELL SWD	Sampling Condition:	Cool & Intact
Project Number:	700438.307.01	Sample Received By:	Shalyn Rodriguez
Project Location:	EDDY COUNTY.RE.CEH		

Sample ID: SW - 4 (0-4) FT (H232906-04)

BTEX 8021B	mg/	kg	Analyze	d By: JH/					
Analyte	Result	Reporting Limit	Analyzed	Method Blank	BS	% Recovery	True Value QC	RPD	Qualifier
Benzene*	<0.050	0.050	06/09/2023	ND	2.19	110	2.00	6.15	
Toluene*	<0.050	0.050	06/09/2023	ND	2.26	113	2.00	5.87	
Ethylbenzene*	<0.050	0.050	06/09/2023	ND	2.14	107	2.00	4.65	
Total Xylenes*	<0.150	0.150	06/09/2023	ND	6.65	111	6.00	4.62	
Total BTEX	<0.300	0.300	06/09/2023	ND					
Surrogate: 4-Bromofluorobenzene (PID	108 9	% 71.5-13	4						
Chloride, SM4500Cl-B	mg/	'kg	Analyze	d By: AC					
Analyte	Result	Reporting Limit	Analyzed	Method Blank	BS	% Recovery	True Value QC	RPD	Qualifier
Chloride	128	16.0	06/08/2023	ND	400	100	400	3.92	
TPH 8015M	mg/	kg	Analyze	d By: MS					
Analyte	Result	Reporting Limit	Analyzed	Method Blank	BS	% Recovery	True Value QC	RPD	Qualifier
GRO C6-C10*	<10.0	10.0	06/08/2023	ND	177	88.3	200	4.58	
DRO >C10-C28*	<10.0	10.0	06/08/2023	ND	175	87.6	200	5.37	
EXT DRO >C28-C36	<10.0	10.0	06/08/2023	ND					
Surrogate: 1-Chlorooctane	113 9	48.2-13	4						
Surrogate: 1-Chlorooctadecane	116 9	49.1-14	8						

Cardinal Laboratories

*=Accredited Analyte

Celeg D. Keine

Celey D. Keene, Lab Director/Quality Manager



TALON LPE DAVID ADKINS 408 W. TEXAS AVE. ARTESIA NM, 88210 Fax To: (575) 745-8905

Received:	06/07/2023	Sampling Date:	06/05/2023
Reported:	06/12/2023	Sampling Type:	Soil
Project Name:	EOG MITCHELL SWD	Sampling Condition:	Cool & Intact
Project Number:	700438.307.01	Sample Received By:	Shalyn Rodriguez
Project Location:	EDDY COUNTY.RE.CEH		

Sample ID: SW - 5 (0-4) FT (H232906-05)

BTEX 8021B	mg/	/kg	Analyze	d By: JH/					
Analyte	Result	Reporting Limit	Analyzed	Method Blank	BS	% Recovery	True Value QC	RPD	Qualifier
Benzene*	<0.050	0.050	06/09/2023	ND	2.09	104	2.00	0.426	
Toluene*	<0.050	0.050	06/09/2023	ND	2.08	104	2.00	1.11	
Ethylbenzene*	<0.050	0.050	06/09/2023	ND	2.18	109	2.00	0.0263	
Total Xylenes*	<0.150	0.150	06/09/2023	ND	6.45	108	6.00	0.0931	
Total BTEX	<0.300	0.300	06/09/2023	ND					
Surrogate: 4-Bromofluorobenzene (PID	113 9	% 71.5-13	4						
Chloride, SM4500Cl-B	mg/	′kg	Analyze	d By: AC					
Analyte	Result	Reporting Limit	Analyzed	Method Blank	BS	% Recovery	True Value QC	RPD	Qualifier
Chloride	432	16.0	06/08/2023	ND	400	100	400	3.92	
TPH 8015M	mg/	′kg	Analyze	d By: MS					
Analyte	Result	Reporting Limit	Analyzed	Method Blank	BS	% Recovery	True Value QC	RPD	Qualifier
GRO C6-C10*	<10.0	10.0	06/08/2023	ND	190	95.2	200	0.208	
DRO >C10-C28*	<10.0	10.0	06/08/2023	ND	177	88.6	200	1.61	
EXT DRO >C28-C36	<10.0	10.0	06/08/2023	ND					
Surrogate: 1-Chlorooctane	110 9	48.2-13	4						
Surrogate: 1-Chlorooctadecane	118 9	49.1-14	8						

Cardinal Laboratories

*=Accredited Analyte

Celeg D. Keine

Celey D. Keene, Lab Director/Quality Manager



TALON LPE DAVID ADKINS 408 W. TEXAS AVE. ARTESIA NM, 88210 Fax To: (575) 745-8905

Received:	06/07/2023	Sampling Date:	06/05/2023
Reported:	06/12/2023	Sampling Type:	Soil
Project Name:	EOG MITCHELL SWD	Sampling Condition:	Cool & Intact
Project Number:	700438.307.01	Sample Received By:	Shalyn Rodriguez
Project Location:	EDDY COUNTY.RE.CEH		

Sample ID: SW - 6 (0-4) FT (H232906-06)

BTEX 8021B	mg/	/kg	Analyze	d By: JH/					
Analyte	Result	Reporting Limit	Analyzed	Method Blank	BS	% Recovery	True Value QC	RPD	Qualifier
Benzene*	<0.050	0.050	06/09/2023	ND	2.09	104	2.00	0.426	
Toluene*	<0.050	0.050	06/09/2023	ND	2.08	104	2.00	1.11	
Ethylbenzene*	<0.050	0.050	06/09/2023	ND	2.18	109	2.00	0.0263	
Total Xylenes*	<0.150	0.150	06/09/2023	ND	6.45	108	6.00	0.0931	
Total BTEX	<0.300	0.300	06/09/2023	ND					
Surrogate: 4-Bromofluorobenzene (PID	113 9	% 71.5-13	4						
Chloride, SM4500Cl-B	mg/	/kg	Analyze	d By: AC					
Analyte	Result	Reporting Limit	Analyzed	Method Blank	BS	% Recovery	True Value QC	RPD	Qualifier
Chloride	384	16.0	06/08/2023	ND	400	100	400	3.92	
TPH 8015M	mg/	/kg	Analyze	d By: MS					
Analyte	Result	Reporting Limit	Analyzed	Method Blank	BS	% Recovery	True Value QC	RPD	Qualifier
GRO C6-C10*	<10.0	10.0	06/08/2023	ND	190	95.2	200	0.208	
DRO >C10-C28*	<10.0	10.0	06/08/2023	ND	177	88.6	200	1.61	
EXT DRO >C28-C36	<10.0	10.0	06/08/2023	ND					
Surrogate: 1-Chlorooctane	122 9	% 48.2-13	4						
Surrogate: 1-Chlorooctadecane	134 9	% 49.1-14	8						

Cardinal Laboratories

*=Accredited Analyte

Celeg D. Keine

Celey D. Keene, Lab Director/Quality Manager



TALON LPE DAVID ADKINS 408 W. TEXAS AVE. ARTESIA NM, 88210 Fax To: (575) 745-8905

Received:	06/07/2023	Sampling Date:	06/05/2023
Reported:	06/12/2023	Sampling Type:	Soil
Project Name:	EOG MITCHELL SWD	Sampling Condition:	Cool & Intact
Project Number:	700438.307.01	Sample Received By:	Shalyn Rodriguez
Project Location:	EDDY COUNTY.RE.CEH		

Sample ID: SW - 7 (0-4) FT (H232906-07)

BTEX 8021B	mg/	/kg	Analyze	d By: JH/					
Analyte	Result	Reporting Limit	Analyzed	Method Blank	BS	% Recovery	True Value QC	RPD	Qualifier
Benzene*	<0.050	0.050	06/09/2023	ND	2.09	104	2.00	0.426	
Toluene*	<0.050	0.050	06/09/2023	ND	2.08	104	2.00	1.11	
Ethylbenzene*	<0.050	0.050	06/09/2023	ND	2.18	109	2.00	0.0263	
Total Xylenes*	<0.150	0.150	06/09/2023	ND	6.45	108	6.00	0.0931	
Total BTEX	<0.300	0.300	06/09/2023	ND					
Surrogate: 4-Bromofluorobenzene (PID	111 9	% 71.5-13	4						
Chloride, SM4500Cl-B	mg/	/kg	Analyze	d By: AC					
Analyte	Result	Reporting Limit	Analyzed	Method Blank	BS	% Recovery	True Value QC	RPD	Qualifier
Chloride	368	16.0	06/08/2023	ND	400	100	400	3.92	
TPH 8015M	mg/	/kg	Analyze	d By: MS					
Analyte	Result	Reporting Limit	Analyzed	Method Blank	BS	% Recovery	True Value QC	RPD	Qualifier
GRO C6-C10*	<10.0	10.0	06/08/2023	ND	190	95.2	200	0.208	
DRO >C10-C28*	<10.0	10.0	06/08/2023	ND	177	88.6	200	1.61	
EXT DRO >C28-C36	<10.0	10.0	06/08/2023	ND					
Surrogate: 1-Chlorooctane	108 9	% 48.2-13	4						
Surrogate: 1-Chlorooctadecane	118 9	% 49.1-14	8						

Cardinal Laboratories

*=Accredited Analyte

Celez D. Keine

Celey D. Keene, Lab Director/Quality Manager



TALON LPE DAVID ADKINS 408 W. TEXAS AVE. ARTESIA NM, 88210 Fax To: (575) 745-8905

Received:	06/07/2023	Sampling Date:	06/05/2023
Reported:	06/12/2023	Sampling Type:	Soil
Project Name:	EOG MITCHELL SWD	Sampling Condition:	Cool & Intact
Project Number:	700438.307.01	Sample Received By:	Shalyn Rodriguez
Project Location:	EDDY COUNTY.RE.CEH		

Sample ID: SW - 8 (0-4) FT (H232906-08)

BTEX 8021B	mg/	/kg	Analyze	d By: JH/					
Analyte	Result	Reporting Limit	Analyzed	Method Blank	BS	% Recovery	True Value QC	RPD	Qualifier
Benzene*	<0.050	0.050	06/09/2023	ND	2.09	104	2.00	0.426	
Toluene*	<0.050	0.050	06/09/2023	ND	2.08	104	2.00	1.11	
Ethylbenzene*	<0.050	0.050	06/09/2023	ND	2.18	109	2.00	0.0263	
Total Xylenes*	<0.150	0.150	06/09/2023	ND	6.45	108	6.00	0.0931	
Total BTEX	<0.300	0.300	06/09/2023	ND					
Surrogate: 4-Bromofluorobenzene (PID	110 9	% 71.5-13	4						
Chloride, SM4500Cl-B	mg/	′kg	Analyze	d By: AC					
Analyte	Result	Reporting Limit	Analyzed	Method Blank	BS	% Recovery	True Value QC	RPD	Qualifier
Chloride	112	16.0	06/08/2023	ND	400	100	400	3.92	
TPH 8015M	mg/	′kg	Analyze	d By: MS					
Analyte	Result	Reporting Limit	Analyzed	Method Blank	BS	% Recovery	True Value QC	RPD	Qualifier
GRO C6-C10*	<10.0	10.0	06/08/2023	ND	190	95.2	200	0.208	
DRO >C10-C28*	<10.0	10.0	06/08/2023	ND	177	88.6	200	1.61	
EXT DRO >C28-C36	<10.0	10.0	06/08/2023	ND					
Surrogate: 1-Chlorooctane	106 9	% 48.2-13	4						
Surrogate: 1-Chlorooctadecane	113 9	49.1-14	8						

Cardinal Laboratories

*=Accredited Analyte

Celeg D. Keine

Celey D. Keene, Lab Director/Quality Manager



TALON LPE DAVID ADKINS 408 W. TEXAS AVE. ARTESIA NM, 88210 Fax To: (575) 745-8905

Received:	06/07/2023	Sampling Date:	06/05/2023
Reported:	06/12/2023	Sampling Type:	Soil
Project Name:	EOG MITCHELL SWD	Sampling Condition:	Cool & Intact
Project Number:	700438.307.01	Sample Received By:	Shalyn Rodriguez
Project Location:	EDDY COUNTY.RE.CEH		

Sample ID: SW - 9 (0-4) FT (H232906-09)

BTEX 8021B	mg/	kg	Analyze	d By: JH/					
Analyte	Result	Reporting Limit	Analyzed	Method Blank	BS	% Recovery	True Value QC	RPD	Qualifier
Benzene*	<0.050	0.050	06/09/2023	ND	2.09	104	2.00	0.426	
Toluene*	<0.050	0.050	06/09/2023	ND	2.08	104	2.00	1.11	
Ethylbenzene*	<0.050	0.050	06/09/2023	ND	2.18	109	2.00	0.0263	
Total Xylenes*	<0.150	0.150	06/09/2023	ND	6.45	108	6.00	0.0931	
Total BTEX	<0.300	0.300	06/09/2023	ND					
Surrogate: 4-Bromofluorobenzene (PID	112 9	% 71.5-13	4						
Chloride, SM4500Cl-B	mg/	kg	Analyze	d By: AC					
Analyte	Result	Reporting Limit	Analyzed	Method Blank	BS	% Recovery	True Value QC	RPD	Qualifier
Chloride	144	16.0	06/08/2023	ND	400	100	400	3.92	
TPH 8015M	mg/	kg	Analyze	d By: MS					
Analyte	Result	Reporting Limit	Analyzed	Method Blank	BS	% Recovery	True Value QC	RPD	Qualifier
GRO C6-C10*	<10.0	10.0	06/08/2023	ND	190	95.2	200	0.208	
DRO >C10-C28*	<10.0	10.0	06/08/2023	ND	177	88.6	200	1.61	
EXT DRO >C28-C36	<10.0	10.0	06/08/2023	ND					
Surrogate: 1-Chlorooctane	110 9	48.2-13	4						
Surrogate: 1-Chlorooctadecane	120 9	% 49.1-14	8						

Cardinal Laboratories

*=Accredited Analyte

Celeg D. Keine

Celey D. Keene, Lab Director/Quality Manager



TALON LPE DAVID ADKINS 408 W. TEXAS AVE. ARTESIA NM, 88210 Fax To: (575) 745-8905

Received:	06/07/2023	Sampling Date:	06/05/2023
Reported:	06/12/2023	Sampling Type:	Soil
Project Name:	EOG MITCHELL SWD	Sampling Condition:	Cool & Intact
Project Number:	700438.307.01	Sample Received By:	Shalyn Rodriguez
Project Location:	EDDY COUNTY.RE.CEH		

Sample ID: SW - 10 (0-4) FT (H232906-10)

BTEX 8021B	mg/	'kg	Analyze	d By: JH/					
Analyte	Result	Reporting Limit	Analyzed	Method Blank	BS	% Recovery	True Value QC	RPD	Qualifier
Benzene*	<0.050	0.050	06/09/2023	ND	2.09	104	2.00	0.426	
Toluene*	<0.050	0.050	06/09/2023	ND	2.08	104	2.00	1.11	
Ethylbenzene*	<0.050	0.050	06/09/2023	ND	2.18	109	2.00	0.0263	
Total Xylenes*	<0.150	0.150	06/09/2023	ND	6.45	108	6.00	0.0931	
Total BTEX	<0.300	0.300	06/09/2023	ND					
Surrogate: 4-Bromofluorobenzene (PID	111 9	% 71.5-13	4						
Chloride, SM4500Cl-B	mg/	'kg	Analyze	d By: AC					
Analyte	Result	Reporting Limit	Analyzed	Method Blank	BS	% Recovery	True Value QC	RPD	Qualifier
Chloride	320	16.0	06/08/2023	ND	400	100	400	3.92	
TPH 8015M	mg/	kg	Analyze	d By: MS					
Analyte	Result	Reporting Limit	Analyzed	Method Blank	BS	% Recovery	True Value QC	RPD	Qualifier
GRO C6-C10*	<10.0	10.0	06/08/2023	ND	190	95.2	200	0.208	
DRO >C10-C28*	<10.0	10.0	06/08/2023	ND	177	88.6	200	1.61	
EXT DRO >C28-C36	<10.0	10.0	06/08/2023	ND					
Surrogate: 1-Chlorooctane	106 9	48.2-13	4						
Surrogate: 1-Chlorooctadecane	118 9	49.1-14	8						

Cardinal Laboratories

*=Accredited Analyte

Celeg D. Keine

Celey D. Keene, Lab Director/Quality Manager



TALON LPE DAVID ADKINS 408 W. TEXAS AVE. ARTESIA NM, 88210 Fax To: (575) 745-8905

Received:	06/07/2023	Sampling Date:	06/05/2023
Reported:	06/12/2023	Sampling Type:	Soil
Project Name:	EOG MITCHELL SWD	Sampling Condition:	Cool & Intact
Project Number:	700438.307.01	Sample Received By:	Shalyn Rodriguez
Project Location:	EDDY COUNTY.RE.CEH		

Sample ID: SW - 11 (0-4) FT (H232906-11)

BTEX 8021B	mg/	′kg	Analyze	d By: JH/					
Analyte	Result	Reporting Limit	Analyzed	Method Blank	BS	% Recovery	True Value QC	RPD	Qualifier
Benzene*	<0.050	0.050	06/09/2023	ND	2.09	104	2.00	0.426	
Toluene*	<0.050	0.050	06/09/2023	ND	2.08	104	2.00	1.11	
Ethylbenzene*	<0.050	0.050	06/09/2023	ND	2.18	109	2.00	0.0263	
Total Xylenes*	<0.150	0.150	06/09/2023	ND	6.45	108	6.00	0.0931	
Total BTEX	<0.300	0.300	06/09/2023	ND					
Surrogate: 4-Bromofluorobenzene (PID	105 9	% 71.5-13	4						
Chloride, SM4500Cl-B	mg/	′kg	Analyze	d By: AC					
Analyte	Result	Reporting Limit	Analyzed	Method Blank	BS	% Recovery	True Value QC	RPD	Qualifier
Chloride	240	16.0	06/08/2023	ND	400	100	400	3.92	
TPH 8015M	mg/	′kg	Analyze	d By: MS					
Analyte	Result	Reporting Limit	Analyzed	Method Blank	BS	% Recovery	True Value QC	RPD	Qualifier
GRO C6-C10*	<10.0	10.0	06/08/2023	ND	190	95.2	200	0.208	
DRO >C10-C28*	<10.0	10.0	06/08/2023	ND	177	88.6	200	1.61	
EXT DRO >C28-C36	<10.0	10.0	06/08/2023	ND					
Surrogate: 1-Chlorooctane	112 9	48.2-13	4						
Surrogate: 1-Chlorooctadecane	122 9	% 49.1-14	8						

Cardinal Laboratories

*=Accredited Analyte

Celeg D. Keine

Celey D. Keene, Lab Director/Quality Manager



TALON LPE DAVID ADKINS 408 W. TEXAS AVE. ARTESIA NM, 88210 Fax To: (575) 745-8905

Received:	06/07/2023	Sampling Date:	06/05/2023
Reported:	06/12/2023	Sampling Type:	Soil
Project Name:	EOG MITCHELL SWD	Sampling Condition:	Cool & Intact
Project Number:	700438.307.01	Sample Received By:	Shalyn Rodriguez
Project Location:	EDDY COUNTY.RE.CEH		

Sample ID: SW - 12 (0-4) FT (H232906-12)

BTEX 8021B	mg/	′kg	Analyze	d By: JH/					
Analyte	Result	Reporting Limit	Analyzed	Method Blank	BS	% Recovery	True Value QC	RPD	Qualifier
Benzene*	<0.050	0.050	06/09/2023	ND	2.09	104	2.00	0.426	
Toluene*	<0.050	0.050	06/09/2023	ND	2.08	104	2.00	1.11	
Ethylbenzene*	<0.050	0.050	06/09/2023	ND	2.18	109	2.00	0.0263	
Total Xylenes*	<0.150	0.150	06/09/2023	ND	6.45	108	6.00	0.0931	
Total BTEX	<0.300	0.300	06/09/2023	ND					
Surrogate: 4-Bromofluorobenzene (PID	111 9	% 71.5-13	4						
Chloride, SM4500Cl-B	mg/	′kg	Analyze	d By: AC					
Analyte	Result	Reporting Limit	Analyzed	Method Blank	BS	% Recovery	True Value QC	RPD	Qualifier
Chloride	64.0	16.0	06/08/2023	ND	400	100	400	3.92	
TPH 8015M	mg/	′kg	Analyze	d By: MS					
Analyte	Result	Reporting Limit	Analyzed	Method Blank	BS	% Recovery	True Value QC	RPD	Qualifier
GRO C6-C10*	<10.0	10.0	06/08/2023	ND	190	95.2	200	0.208	
DRO >C10-C28*	<10.0	10.0	06/08/2023	ND	177	88.6	200	1.61	
EXT DRO >C28-C36	<10.0	10.0	06/08/2023	ND					
Surrogate: 1-Chlorooctane	101 9	% 48.2-13	4						
Surrogate: 1-Chlorooctadecane	111 9	% 49.1-14	8						

Cardinal Laboratories

*=Accredited Analyte

Celeg D. Keine

Celey D. Keene, Lab Director/Quality Manager



Notes and Definitions

ND	Analyte NOT DETECTED at or above the reporting limit
RPD	Relative Percent Difference
**	Samples not received at proper temperature of 6°C or below.
***	Insufficient time to reach temperature.
-	Chloride by SM4500CI-B does not require samples be received at or below 6°C

Samples reported on an as received basis (wet) unless otherwise noted on report

Cardinal Laboratories

*=Accredited Analyte

Celeg D. Keine

Celey D. Keene, Lab Director/Quality Manager

Page :	52 of 133
	D D
роц	R
at	
	Z
S	F

CHAIN-OF-CUSTODY AND ANALYSIS REQUEST

101 East Marland, Hobbs, NM 88240 (575) 393-2326 FAX (575) 393-2476

	2/2) 222-222 FMA (2/2) 222	5-11 O						
Company Name: Talon LPE	Talon LPE		BILL IO		1		ANALISIS NEWSEST	
Project Manager	Project Manager: CHAD HENSLEY							_
Address: 408	Address: 408 W. Texas Ave		Company: EUG					
city: Artesia	a state: NM	zip: 88210	AttnJ.Haass					
Phone #: 575.746.8768	746.8768 Fax #:		Address:					-
Project #: 700438.307.01	138.307.01 Project Owner:	wner:	City:					
Project Name: E	Project Name: EOGMitchellSWD		State: Zip:					-
Project Location	Project Location: EddyCounty		Phone #:	E.				
sampler Name: N.Rose	N.Rose		1					
FOR LAB USE ONLY		MATRIX	PRESERV. SAMPLING	G				-
		ERS ATER	/					
Lab I.D.	Sample I.D.)/BASE: / COOL		EX	'nН		
HOZOHI	Depth	# CC GRC			ВТ	TF		
	SW-1 (10-4)P+	C -	6/5/23	-		. <		
ىر	SW-2	0		-	-			
er	SW-3			1201		-		
	SW-4			1214 4	5			
~(SW-5			E E	1			
6	SW-6	0 </td <td></td> <td>1230</td> <td>5</td> <td></td> <td></td> <td></td>		1230	5			
-	SW-7		۲	1252 4	1	5		
2.	SW-8	0		1258	2	<u>ار</u>		
2	6-MS		<	1423	1	5		
10	SW-10 +		cror tort shall be limited to the amount baid	1431 V	Ę			L
PLEASE NOTE: Liability analyses. All claims includi service. In no event shall C	cau	hedy tor any claim ansing when he association on works shall be deemed waived unless made in writing ar including without limitation, business interruptions including and another of whether such claim including another of the such and another of whether such claim including another of the such another of the such and including another of the such another of the such and including another of the such and including another of the such another of the such and including another of the such and including another of the such and including another of the such another of the such and including another of the such another of the such and including another of the such another of the such another of the such and including another of the such another of the such another of the such another of the such and including another of the such a	y cann arsing wretter beson in constored why server by Cardinal within 30 days after completion of the terned waived unless made in writing and received by Cardinal within 30 days after completion of the without limitation, business interruptions, loss of use, or loss of porolls incurred by client, its subsidiari around second the sub-the sub-the sub-the second upon any of the above stated reasons or otherwise around second the sub-the sub-the sub-the second upon any of the above stated reasons or otherwise around second the sub-the sub-the sub-the second upon any of the above stated reasons or otherwise around second the sub-the second upon any of the above stated reasons or otherwise around second the sub-the second the second upon any of the above stated reasons or otherwise around second the second	completion of the appletion of the apple	plicable			1
Relinquish	out of of related to the perioditiance of services	TA Received By:		Phone Result: Fax Result:		Yes I No	Add'I Phone #: Add'I Fax #:	
	Time	120 Stocki	and	REMARKS:	ſ	1		
								K
1	: (Circle One) 24: JC - O	Samp	CHECKED BY:					
Sampler - UPS -	Sampler - UPS - Bus - Other 18 +(13	TYes A	9					

Recei

ŀ. :

.

Laboratories

CHAIN-OF-CUSTODY AND ANALYSIS REQUEST

101 East Marland, Hobbs, NM 88240 (575) 393-2326 FAX (575) 393-2476

	(2/2) 32-2320 FMA (2/2)	J-2-11 U		「日本市の市市市			- 1	DIECT	
Company Name: Talon LPE	Falon LPE		BILL TO			-	ANALISIS NE		_
Project Manager: C. Hensley	C. Hensley		P.O. #:						
Address: 408	Address: 408 W. Texas Ave		Company: EUG						
city: Artesia	State: NM	zip: 88210	AttnJ.Haass						
Phone #: 575.746.8768	746.8768 Fax #:		Address:						
Project #: 700438.307.01	38.307.01 Project Owner:	Owner:	City:						
Project Name: E	Project Name: EOGMitchellSWD		State: Zip:						
Project Location	Project Location: EDDY County		Phone #:						
Sampler Name: N. Rose	V. Rose		1	1					
FOR LAB USE ONLY		MATRIX	PRESERV. SAMPLING			-			
		ERS /ATER							
Lab I.D.	Sample I.D.	G)RAB OR (CONTAINE ROUNDWA VASTEWAT SOIL DIL SLUDGE	DTHER : ACID/BASE: CE / COOL DTHER :	CL	BTEX TPH				
on red	SW-11 0-4EL		× 6/5/23	1445	۲	٢			
e e			R	1500 🗸	٢	٢			
50:38									
3 PLEASE NOTE: Liability and produces All claims including	d Damages, Cardinal's liability and client's exclusive or those for neolicence and any other cause whatsor	PLEASE NOTE: Liability and Damages. Cardinal's liability and client's exclusive remedy for any claim arising whether based in contract or tort, shall be limited to the amount paid by the client for the applicable and any other cause whatsoever shall be deemed waived unless made in writing and received by Cardinal within 30 days after completion of the applicable	act or tort, shall be limited to the amount paid b and received by Cardinal within 30 days after c	by the client for the applic	able	F			
20 service. In no event shall C affiliates or successors arisi	indinal be liable for incidential or consequential variation ig out of or related to the performance of services he	service. In no event shall Cardinal be lable for incidential or consequential unimages, involving university involving university and the above stated reasons or otherwise.	m is based upon any of the above stated reasons the stated reasons and the stated reasons a	Phone Result:	□ Yes		Add'I Phone #:		
	Time Internet	868	leigner	Fax Result: REMARKS:	⊔ Yes	NO	Add i Fax #.		
by OC Relinquished By:	r: Date: Time:	Received By:	C						
eceived Delivered By Sampler - UPS	Delivered By: (Circle One) 24: (-O. W. Sampler - UPS - Bus - Other:	Sample Cor Cool Inta	rdition CHECKED BY:						
		INO							

k

1 Audient annuat annuat unrhal abannae Blaaca fav urittan abannac ta /RTRI 202.929R

Page 16 of 16

2



June 13, 2023

CHAD HENSLEY

408 W. TEXAS AVE.

ARTESIA, NM 88210

RE: MITCHELLSWD

Enclosed are the results of analyses for samples received by the laboratory on 06/07/23 14:20.

Cardinal Laboratories is accredited through Texas NELAP under certificate number T104704398-22-15. Accreditation applies to drinking water, non-potable water and solid and chemical materials. All accredited analytes are denoted by an asterisk (*). For a complete list of accredited analytes and matrices visit the TCEQ website at www.tceq.texas.gov/field/ga/lab_accred_certif.html.

Cardinal Laboratories is accreditated through the State of Colorado Department of Public Health and Environment for:

Method EPA 552.2	Haloacetic Acids (HAA-5)
Method EPA 524.2	Total Trihalomethanes (TTHM)
Method EPA 524.4	Regulated VOCs (V1, V2, V3)

Accreditation applies to public drinking water matrices.

This report meets NELAP requirements and is made up of a cover page, analytical results, and a copy of the original chain-of-custody. If you have any questions concerning this report, please feel free to contact me.

Sincerely,

Celey D. Keine

Celey D. Keene Lab Director/Quality Manager



TALON LPE CHAD HENSLEY 408 W. TEXAS AVE. ARTESIA NM, 88210 Fax To: (575) 745-8905

Received:	06/07/2023	Sampling Date:	06/06/2023
Reported:	06/13/2023	Sampling Type:	Soil
Project Name:	MITCHELLSWD	Sampling Condition:	Cool & Intact
Project Number:	700438.307.01	Sample Received By:	Shalyn Rodriguez
Project Location:	EOG - EDDY COUNTY		

Sample ID: C - 1 4 1/2' (H232907-01)

BTEX 8021B	mg,	/kg	Analyze	d By: JH/					
Analyte	Result	Reporting Limit	Analyzed	Method Blank	BS	% Recovery	True Value QC	RPD	Qualifier
Benzene*	<0.050	0.050	06/09/2023	ND	2.09	104	2.00	0.426	
Toluene*	<0.050	0.050	06/09/2023	ND	2.08	104	2.00	1.11	
Ethylbenzene*	<0.050	0.050	06/09/2023	ND	2.18	109	2.00	0.0263	
Total Xylenes*	<0.150	0.150	06/09/2023	ND	6.45	108	6.00	0.0931	
Total BTEX	<0.300	0.300	06/09/2023	ND					
Surrogate: 4-Bromofluorobenzene (PID	111 9	% 71.5-13	4						
Chloride, SM4500Cl-B	mg,	/kg	Analyze	d By: AC					
Analyte	Result	Reporting Limit	Analyzed	Method Blank	BS	% Recovery	True Value QC	RPD	Qualifier
Chloride	2200	16.0	06/08/2023	ND	432	108	400	0.00	
TPH 8015M	mg/	/kg	Analyze	d By: MS					
Analyte	Result	Reporting Limit	Analyzed	Method Blank	BS	% Recovery	True Value QC	RPD	Qualifier
GRO C6-C10*	<10.0	10.0	06/08/2023	ND	190	95.2	200	0.208	
DRO >C10-C28*	<10.0	10.0	06/08/2023	ND	177	88.6	200	1.61	
EXT DRO >C28-C36	<10.0	10.0	06/08/2023	ND					
Surrogate: 1-Chlorooctane	105	% 48.2-13	4						
Surrogate: 1-Chlorooctadecane	119 9	% 49.1-14	8						

Cardinal Laboratories

*=Accredited Analyte

Celeg D. Keine

Celey D. Keene, Lab Director/Quality Manager



TALON LPE CHAD HENSLEY 408 W. TEXAS AVE. ARTESIA NM, 88210 Fax To: (575) 745-8905

Received:	06/07/2023	Sampling Date:	06/06/2023
Reported:	06/13/2023	Sampling Type:	Soil
Project Name:	MITCHELLSWD	Sampling Condition:	Cool & Intact
Project Number:	700438.307.01	Sample Received By:	Shalyn Rodriguez
Project Location:	EOG - EDDY COUNTY		

Sample ID: C - 2 4 1/2' (H232907-02)

BTEX 8021B	mg/	/kg	Analyze	d By: JH/					
Analyte	Result	Reporting Limit	Analyzed	Method Blank	BS	% Recovery	True Value QC	RPD	Qualifier
Benzene*	<0.050	0.050	06/09/2023	ND	2.09	104	2.00	0.426	
Toluene*	<0.050	0.050	06/09/2023	ND	2.08	104	2.00	1.11	
Ethylbenzene*	<0.050	0.050	06/09/2023	ND	2.18	109	2.00	0.0263	
Total Xylenes*	<0.150	0.150	06/09/2023	ND	6.45	108	6.00	0.0931	
Total BTEX	<0.300	0.300	06/09/2023	ND					
Surrogate: 4-Bromofluorobenzene (PID	110 9	% 71.5-13	4						
Chloride, SM4500Cl-B	mg/	/kg	Analyze	d By: AC					
Analyte	Result	Reporting Limit	Analyzed	Method Blank	BS	% Recovery	True Value QC	RPD	Qualifier
Chloride	2560	16.0	06/08/2023	ND	432	108	400	0.00	
TPH 8015M	mg/	/kg	Analyze	d By: MS					
Analyte	Result	Reporting Limit	Analyzed	Method Blank	BS	% Recovery	True Value QC	RPD	Qualifier
GRO C6-C10*	<10.0	10.0	06/08/2023	ND	190	95.2	200	0.208	
DRO >C10-C28*	<10.0	10.0	06/08/2023	ND	177	88.6	200	1.61	
EXT DRO >C28-C36	<10.0	10.0	06/08/2023	ND					
Surrogate: 1-Chlorooctane	91.8	% 48.2-13	4						
Surrogate: 1-Chlorooctadecane	103 9	% 49.1-14	8						

Cardinal Laboratories

*=Accredited Analyte

Celez D. Keine

Celey D. Keene, Lab Director/Quality Manager



TALON LPE CHAD HENSLEY 408 W. TEXAS AVE. ARTESIA NM, 88210 Fax To: (575) 745-8905 Received: 06/07/2023 Sampling Date: 06/06/2023 Reported: 06/13/2023 Sampling Type: Soil Project Name: MITCHELLSWD Sampling Condition: Cool & Intact Project Number: 700438.307.01 Sample Received By: Shalyn Rodriguez EOG - EDDY COUNTY Project Location:

Sample ID: C - 3 4 1/2' (H232907-03)

BTEX 8021B	mg/	′kg	Analyze	d By: JH/					
Analyte	Result	Reporting Limit	Analyzed	Method Blank	BS	% Recovery	True Value QC	RPD	Qualifier
Benzene*	<0.050	0.050	06/09/2023	ND	2.09	104	2.00	0.426	
Toluene*	<0.050	0.050	06/09/2023	ND	2.08	104	2.00	1.11	
Ethylbenzene*	<0.050	0.050	06/09/2023	ND	2.18	109	2.00	0.0263	
Total Xylenes*	<0.150	0.150	06/09/2023	ND	6.45	108	6.00	0.0931	
Total BTEX	<0.300	0.300	06/09/2023	ND					
Surrogate: 4-Bromofluorobenzene (PID	113 9	% 71.5-13	4						
Chloride, SM4500Cl-B	mg/	′kg	Analyze	d By: AC					
Analyte	Result	Reporting Limit	Analyzed	Method Blank	BS	% Recovery	True Value QC	RPD	Qualifier
Chloride	2280	16.0	06/08/2023	ND	432	108	400	0.00	
TPH 8015M	mg/	′kg	Analyze	d By: MS					
Analyte	Result	Reporting Limit	Analyzed	Method Blank	BS	% Recovery	True Value QC	RPD	Qualifier
GRO C6-C10*	<10.0	10.0	06/08/2023	ND	190	95.2	200	0.208	
DRO >C10-C28*	<10.0	10.0	06/08/2023	ND	177	88.6	200	1.61	
EXT DRO >C28-C36	<10.0	10.0	06/08/2023	ND					
Surrogate: 1-Chlorooctane	93.3	% 48.2-13	4						
Surrogate: 1-Chlorooctadecane	104 9	% 49.1-14	8						

Cardinal Laboratories

*=Accredited Analyte

Celey D. Keene

Celey D. Keene, Lab Director/Quality Manager



TALON LPE CHAD HENSLEY 408 W. TEXAS AVE. ARTESIA NM, 88210 Fax To: (575) 745-8905

Received:	06/07/2023	Sampling Date:	06/06/2023
Reported:	06/13/2023	Sampling Type:	Soil
Project Name:	MITCHELLSWD	Sampling Condition:	Cool & Intact
Project Number:	700438.307.01	Sample Received By:	Shalyn Rodriguez
Project Location:	EOG - EDDY COUNTY		

Sample ID: C - 4 4 1/2' (H232907-04)

BTEX 8021B	mg	/kg	Analyze	d By: JH/					
Analyte	Result	Reporting Limit	Analyzed	Method Blank	BS	% Recovery	True Value QC	RPD	Qualifier
Benzene*	<0.050	0.050	06/09/2023	ND	2.09	104	2.00	0.426	
Toluene*	<0.050	0.050	06/09/2023	ND	2.08	104	2.00	1.11	
Ethylbenzene*	<0.050	0.050	06/09/2023	ND	2.18	109	2.00	0.0263	
Total Xylenes*	<0.150	0.150	06/09/2023	ND	6.45	108	6.00	0.0931	
Total BTEX	<0.300	0.300	06/09/2023	ND					
Surrogate: 4-Bromofluorobenzene (PID	110 9	% 71.5-13	4						
Chloride, SM4500Cl-B	mg,	/kg	Analyze	d By: AC					
Analyte	Result	Reporting Limit	Analyzed	Method Blank	BS	% Recovery	True Value QC	RPD	Qualifier
Chloride	1440	16.0	06/08/2023	ND	432	108	400	0.00	
TPH 8015M	mg,	/kg	Analyze	d By: MS					
Analyte	Result	Reporting Limit	Analyzed	Method Blank	BS	% Recovery	True Value QC	RPD	Qualifier
GRO C6-C10*	<10.0	10.0	06/08/2023	ND	190	95.2	200	0.208	
DRO >C10-C28*	<10.0	10.0	06/08/2023	ND	177	88.6	200	1.61	
EXT DRO >C28-C36	<10.0	10.0	06/08/2023	ND					
Surrogate: 1-Chlorooctane	109	% 48.2-13	4						
Surrogate: 1-Chlorooctadecane	121	% 49.1-14	8						

Cardinal Laboratories

*=Accredited Analyte

Celez D. Keine

Celey D. Keene, Lab Director/Quality Manager



TALON LPE CHAD HENSLEY 408 W. TEXAS AVE. ARTESIA NM, 88210 Fax To: (575) 745-8905 Received: 06/07/2023 Sampling Date: 06/06/2023 Reported: 06/13/2023 Sampling Type: Soil Project Name: MITCHELLSWD Sampling Condition: Cool & Intact Project Number: 700438.307.01 Sample Received By: Shalyn Rodriguez EOG - EDDY COUNTY Project Location:

Sample ID: C - 5 4 1/2' (H232907-05)

BTEX 8021B	mg/	′kg	Analyze	d By: JH/					
Analyte	Result	Reporting Limit	Analyzed	Method Blank	BS	% Recovery	True Value QC	RPD	Qualifier
Benzene*	<0.050	0.050	06/09/2023	ND	2.09	104	2.00	0.426	
Toluene*	<0.050	0.050	06/09/2023	ND	2.08	104	2.00	1.11	
Ethylbenzene*	<0.050	0.050	06/09/2023	ND	2.18	109	2.00	0.0263	
Total Xylenes*	<0.150	0.150	06/09/2023	ND	6.45	108	6.00	0.0931	
Total BTEX	<0.300	0.300	06/09/2023	ND					
Surrogate: 4-Bromofluorobenzene (PID	113 9	% 71.5-13	4						
Chloride, SM4500Cl-B	mg/	′kg	Analyze	d By: AC					
Analyte	Result	Reporting Limit	Analyzed	Method Blank	BS	% Recovery	True Value QC	RPD	Qualifier
Chloride	1570	16.0	06/08/2023	ND	432	108	400	0.00	
TPH 8015M	mg/	′kg	Analyze	d By: MS					
Analyte	Result	Reporting Limit	Analyzed	Method Blank	BS	% Recovery	True Value QC	RPD	Qualifier
GRO C6-C10*	<10.0	10.0	06/08/2023	ND	190	95.2	200	0.208	
DRO >C10-C28*	<10.0	10.0	06/08/2023	ND	177	88.6	200	1.61	
EXT DRO >C28-C36	<10.0	10.0	06/08/2023	ND					
Surrogate: 1-Chlorooctane	93.2	% 48.2-13	4						
Surrogate: 1-Chlorooctadecane	106 9	% 49.1-14	8						

Cardinal Laboratories

*=Accredited Analyte

Celey D. Keene

Celey D. Keene, Lab Director/Quality Manager



TALON LPE CHAD HENSLEY 408 W. TEXAS AVE. ARTESIA NM, 88210 Fax To: (575) 745-8905

Received:	06/07/2023	Sampling Date:	06/06/2023
Reported:	06/13/2023	Sampling Type:	Soil
Project Name:	MITCHELLSWD	Sampling Condition:	Cool & Intact
Project Number:	700438.307.01	Sample Received By:	Shalyn Rodriguez
Project Location:	EOG - EDDY COUNTY		

Sample ID: C - 6 4 1/2' (H232907-06)

BTEX 8021B	mg/	/kg	Analyze	d By: JH/					
Analyte	Result	Reporting Limit	Analyzed	Method Blank	BS	% Recovery	True Value QC	RPD	Qualifier
Benzene*	<0.050	0.050	06/09/2023	ND	2.09	104	2.00	0.426	
Toluene*	<0.050	0.050	06/09/2023	ND	2.08	104	2.00	1.11	
Ethylbenzene*	<0.050	0.050	06/09/2023	ND	2.18	109	2.00	0.0263	
Total Xylenes*	<0.150	0.150	06/09/2023	ND	6.45	108	6.00	0.0931	
Total BTEX	<0.300	0.300	06/09/2023	ND					
Surrogate: 4-Bromofluorobenzene (PID	111 9	% 71.5-13	4						
Chloride, SM4500Cl-B	mg/	/kg	Analyze	d By: AC					
Analyte	Result	Reporting Limit	Analyzed	Method Blank	BS	% Recovery	True Value QC	RPD	Qualifier
Chloride	1920	16.0	06/08/2023	ND	432	108	400	0.00	
TPH 8015M	mg/	/kg	Analyze	d By: MS					
Analyte	Result	Reporting Limit	Analyzed	Method Blank	BS	% Recovery	True Value QC	RPD	Qualifier
GRO C6-C10*	<10.0	10.0	06/08/2023	ND	190	95.2	200	0.208	
DRO >C10-C28*	21.7	10.0	06/08/2023	ND	177	88.6	200	1.61	
EXT DRO >C28-C36	11.5	10.0	06/08/2023	ND					
Surrogate: 1-Chlorooctane	88.5	% 48.2-13	4						
Surrogate: 1-Chlorooctadecane	99.6	% 49.1-14	8						

Cardinal Laboratories

*=Accredited Analyte

Celez D. Keine

Celey D. Keene, Lab Director/Quality Manager



TALON LPE CHAD HENSLEY 408 W. TEXAS AVE. ARTESIA NM, 88210 Fax To: (575) 745-8905

Received:	06/07/2023	Sampling Date:	06/06/2023
Reported:	06/13/2023	Sampling Type:	Soil
Project Name:	MITCHELLSWD	Sampling Condition:	Cool & Intact
Project Number:	700438.307.01	Sample Received By:	Shalyn Rodriguez
Project Location:	EOG - EDDY COUNTY		

Sample ID: C - 7 4 1/2' (H232907-07)

BTEX 8021B	mg/	′kg	Analyze	d By: JH/					
Analyte	Result	Reporting Limit	Analyzed	Method Blank	BS	% Recovery	True Value QC	RPD	Qualifier
Benzene*	<0.050	0.050	06/09/2023	ND	2.09	104	2.00	0.426	
Toluene*	<0.050	0.050	06/09/2023	ND	2.08	104	2.00	1.11	
Ethylbenzene*	<0.050	0.050	06/09/2023	ND	2.18	109	2.00	0.0263	
Total Xylenes*	<0.150	0.150	06/09/2023	ND	6.45	108	6.00	0.0931	
Total BTEX	<0.300	0.300	06/09/2023	ND					
Surrogate: 4-Bromofluorobenzene (PID	114 9	% 71.5-13	4						
Chloride, SM4500Cl-B	mg/	′kg	Analyze	d By: AC					
Analyte	Result	Reporting Limit	Analyzed	Method Blank	BS	% Recovery	True Value QC	RPD	Qualifier
Chloride	2240	16.0	06/08/2023	ND	432	108	400	0.00	
TPH 8015M	mg/	′kg	Analyze	d By: MS					
Analyte	Result	Reporting Limit	Analyzed	Method Blank	BS	% Recovery	True Value QC	RPD	Qualifier
GRO C6-C10*	<10.0	10.0	06/12/2023	ND	201	101	200	4.85	
DRO >C10-C28*	<10.0	10.0	06/12/2023	ND	197	98.3	200	7.30	
EXT DRO >C28-C36	<10.0	10.0	06/12/2023	ND					
Surrogate: 1-Chlorooctane	105 9	% 48.2-13	4						
Surrogate: 1-Chlorooctadecane	98.0	% 49.1-14	8						

Cardinal Laboratories

*=Accredited Analyte

Celez D. Keine

Celey D. Keene, Lab Director/Quality Manager



TALON LPE CHAD HENSLEY 408 W. TEXAS AVE. ARTESIA NM, 88210 Fax To: (575) 745-8905

Received:	06/07/2023	Sampling Date:	06/06/2023
Reported:	06/13/2023	Sampling Type:	Soil
Project Name:	MITCHELLSWD	Sampling Condition:	Cool & Intact
Project Number:	700438.307.01	Sample Received By:	Shalyn Rodriguez
Project Location:	EOG - EDDY COUNTY		

Sample ID: C - 8 4 1/2' (H232907-08)

BTEX 8021B	mg/	′kg	Analyze	d By: JH/					
Analyte	Result	Reporting Limit	Analyzed	Method Blank	BS	% Recovery	True Value QC	RPD	Qualifier
Benzene*	<0.050	0.050	06/09/2023	ND	2.09	104	2.00	0.426	
Toluene*	<0.050	0.050	06/09/2023	ND	2.08	104	2.00	1.11	
Ethylbenzene*	<0.050	0.050	06/09/2023	ND	2.18	109	2.00	0.0263	
Total Xylenes*	<0.150	0.150	06/09/2023	ND	6.45	108	6.00	0.0931	
Total BTEX	<0.300	0.300	06/09/2023	ND					
Surrogate: 4-Bromofluorobenzene (PID	112 9	% 71.5-13	4						
Chloride, SM4500Cl-B	mg/	′kg	Analyze	d By: AC					
Analyte	Result	Reporting Limit	Analyzed	Method Blank	BS	% Recovery	True Value QC	RPD	Qualifier
Chloride	400	16.0	06/08/2023	ND	432	108	400	0.00	
TPH 8015M	mg/	′kg	Analyze	d By: MS					
Analyte	Result	Reporting Limit	Analyzed	Method Blank	BS	% Recovery	True Value QC	RPD	Qualifier
GRO C6-C10*	<10.0	10.0	06/08/2023	ND	201	101	200	4.85	
DRO >C10-C28*	<10.0	10.0	06/08/2023	ND	197	98.3	200	7.30	
EXT DRO >C28-C36	<10.0	10.0	06/08/2023	ND					
Surrogate: 1-Chlorooctane	64.0	% 48.2-13	4						
Surrogate: 1-Chlorooctadecane	66.6	% 49.1-14	8						

Cardinal Laboratories

*=Accredited Analyte

Celez D. Keine

Celey D. Keene, Lab Director/Quality Manager



TALON LPE CHAD HENSLEY 408 W. TEXAS AVE. ARTESIA NM, 88210 Fax To: (575) 745-8905

Received:	06/07/2023	Sampling Date:	06/06/2023
Reported:	06/13/2023	Sampling Type:	Soil
Project Name:	MITCHELLSWD	Sampling Condition:	Cool & Intact
Project Number:	700438.307.01	Sample Received By:	Shalyn Rodriguez
Project Location:	EOG - EDDY COUNTY		

Sample ID: C - 9 4 1/2' (H232907-09)

BTEX 8021B	mg/	′kg	Analyze	d By: JH/					
Analyte	Result	Reporting Limit	Analyzed	Method Blank	BS	% Recovery	True Value QC	RPD	Qualifier
Benzene*	<0.050	0.050	06/09/2023	ND	2.09	104	2.00	0.426	
Toluene*	<0.050	0.050	06/09/2023	ND	2.08	104	2.00	1.11	
Ethylbenzene*	<0.050	0.050	06/09/2023	ND	2.18	109	2.00	0.0263	
Total Xylenes*	<0.150	0.150	06/09/2023	ND	6.45	108	6.00	0.0931	
Total BTEX	<0.300	0.300	06/09/2023	ND					
Surrogate: 4-Bromofluorobenzene (PID	113 9	% 71.5-13	4						
Chloride, SM4500Cl-B	mg/	′kg	Analyze	d By: AC					
Analyte	Result	Reporting Limit	Analyzed	Method Blank	BS	% Recovery	True Value QC	RPD	Qualifier
Chloride	1230	16.0	06/08/2023	ND	432	108	400	0.00	
TPH 8015M	mg/	′kg	Analyze	d By: MS					
Analyte	Result	Reporting Limit	Analyzed	Method Blank	BS	% Recovery	True Value QC	RPD	Qualifier
GRO C6-C10*	<10.0	10.0	06/08/2023	ND	201	101	200	4.85	
DRO >C10-C28*	<10.0	10.0	06/08/2023	ND	197	98.3	200	7.30	
EXT DRO >C28-C36	<10.0	10.0	06/08/2023	ND					
Surrogate: 1-Chlorooctane	65.3	% 48.2-13	4						
Surrogate: 1-Chlorooctadecane	67.7	% 49.1-14	8						

Cardinal Laboratories

*=Accredited Analyte

Celez D. Keine

Celey D. Keene, Lab Director/Quality Manager



TALON LPE CHAD HENSLEY 408 W. TEXAS AVE. ARTESIA NM, 88210 Fax To: (575) 745-8905 Received: 06/07/2023 Sampling Date: 06/06/2023 Reported: 06/13/2023 Sampling Type: Soil Project Name: MITCHELLSWD Sampling Condition: Cool & Intact Project Number: 700438.307.01 Sample Received By: Shalyn Rodriguez EOG - EDDY COUNTY Project Location:

Sample ID: C - 10 4 1/2' (H232907-10)

BTEX 8021B	mg/	/kg	Analyze	d By: JH/					
Analyte	Result	Reporting Limit	Analyzed	Method Blank	BS	% Recovery	True Value QC	RPD	Qualifier
Benzene*	<0.050	0.050	06/09/2023	ND	2.09	104	2.00	0.426	
Toluene*	<0.050	0.050	06/09/2023	ND	2.08	104	2.00	1.11	
Ethylbenzene*	<0.050	0.050	06/09/2023	ND	2.18	109	2.00	0.0263	
Total Xylenes*	<0.150	0.150	06/09/2023	ND	6.45	108	6.00	0.0931	
Total BTEX	<0.300	0.300	06/09/2023	ND					
Surrogate: 4-Bromofluorobenzene (PID	113 9	% 71.5-13	4						
Chloride, SM4500Cl-B	mg,	/kg	Analyze	d By: AC					
Analyte	Result	Reporting Limit	Analyzed	Method Blank	BS	% Recovery	True Value QC	RPD	Qualifier
Chloride	2560	16.0	06/08/2023	ND	400	100	400	0.00	
TPH 8015M	mg,	/kg	Analyze	d By: MS					
Analyte	Result	Reporting Limit	Analyzed	Method Blank	BS	% Recovery	True Value QC	RPD	Qualifier
GRO C6-C10*	<10.0	10.0	06/08/2023	ND	201	101	200	4.85	
DRO >C10-C28*	<10.0	10.0	06/08/2023	ND	197	98.3	200	7.30	
EXT DRO >C28-C36	<10.0	10.0	06/08/2023	ND					
Surrogate: 1-Chlorooctane	67.1	% 48.2-13	4						
Surrogate: 1-Chlorooctadecane	69.6	% 49.1-14	8						

Cardinal Laboratories

*=Accredited Analyte

Celey D. Keene

Celey D. Keene, Lab Director/Quality Manager



TALON LPE CHAD HENSLEY 408 W. TEXAS AVE. ARTESIA NM, 88210 Fax To: (575) 745-8905

Received:	06/07/2023	Sampling Date:	06/06/2023
Reported:	06/13/2023	Sampling Type:	Soil
Project Name:	MITCHELLSWD	Sampling Condition:	Cool & Intact
Project Number:	700438.307.01	Sample Received By:	Shalyn Rodriguez
Project Location:	EOG - EDDY COUNTY		

Sample ID: C - 11 4 1/2' (H232907-11)

BTEX 8021B	mg,	/kg	Analyze	d By: JH/					
Analyte	Result	Reporting Limit	Analyzed	Method Blank	BS	% Recovery	True Value QC	RPD	Qualifier
Benzene*	<0.050	0.050	06/09/2023	ND	2.09	104	2.00	0.426	
Toluene*	<0.050	0.050	06/09/2023	ND	2.08	104	2.00	1.11	
Ethylbenzene*	<0.050	0.050	06/09/2023	ND	2.18	109	2.00	0.0263	
Total Xylenes*	<0.150	0.150	06/09/2023	ND	6.45	108	6.00	0.0931	
Total BTEX	<0.300	0.300	06/09/2023	ND					
Surrogate: 4-Bromofluorobenzene (PID	113 9	% 71.5-13	4						
Chloride, SM4500Cl-B	mg,	/kg	Analyze	d By: AC					
Analyte	Result	Reporting Limit	Analyzed	Method Blank	BS	% Recovery	True Value QC	RPD	Qualifier
Chloride	1960	16.0	06/08/2023	ND	400	100	400	0.00	
TPH 8015M	mg,	/kg	Analyze	d By: MS					
Analyte	Result	Reporting Limit	Analyzed	Method Blank	BS	% Recovery	True Value QC	RPD	Qualifier
GRO C6-C10*	<10.0	10.0	06/08/2023	ND	201	101	200	4.85	
DRO >C10-C28*	<10.0	10.0	06/08/2023	ND	197	98.3	200	7.30	
EXT DRO >C28-C36	<10.0	10.0	06/08/2023	ND					
Surrogate: 1-Chlorooctane	51.0	% 48.2-13	4						
Surrogate: 1-Chlorooctadecane	53.7	% 49.1-14	8						

Cardinal Laboratories

*=Accredited Analyte

Celez D. Keine

Celey D. Keene, Lab Director/Quality Manager



TALON LPE CHAD HENSLEY 408 W. TEXAS AVE. ARTESIA NM, 88210 Fax To: (575) 745-8905

Received:	06/07/2023	Sampling Date:	06/06/2023
Reported:	06/13/2023	Sampling Type:	Soil
Project Name:	MITCHELLSWD	Sampling Condition:	Cool & Intact
Project Number:	700438.307.01	Sample Received By:	Shalyn Rodriguez
Project Location:	EOG - EDDY COUNTY		

Sample ID: C - 12 4 1/2' (H232907-12)

BTEX 8021B	mg/	/kg	Analyze	d By: JH/					
Analyte	Result	Reporting Limit	Analyzed	Method Blank	BS	% Recovery	True Value QC	RPD	Qualifier
Benzene*	<0.050	0.050	06/09/2023	ND	2.09	104	2.00	0.426	
Toluene*	<0.050	0.050	06/09/2023	ND	2.08	104	2.00	1.11	
Ethylbenzene*	<0.050	0.050	06/09/2023	ND	2.18	109	2.00	0.0263	
Total Xylenes*	<0.150	0.150	06/09/2023	ND	6.45	108	6.00	0.0931	
Total BTEX	<0.300	0.300	06/09/2023	ND					
Surrogate: 4-Bromofluorobenzene (PID	111 9	% 71.5-13	4						
Chloride, SM4500Cl-B	mg/	/kg	Analyze	d By: AC					
Analyte	Result	Reporting Limit	Analyzed	Method Blank	BS	% Recovery	True Value QC	RPD	Qualifier
Chloride	3760	16.0	06/08/2023	ND	400	100	400	0.00	
TPH 8015M	mg/	/kg	Analyze	d By: MS					
Analyte	Result	Reporting Limit	Analyzed	Method Blank	BS	% Recovery	True Value QC	RPD	Qualifier
GRO C6-C10*	<10.0	10.0	06/08/2023	ND	201	101	200	4.85	
DRO >C10-C28*	47.8	10.0	06/08/2023	ND	197	98.3	200	7.30	
EXT DRO >C28-C36	48.4	10.0	06/08/2023	ND					
Surrogate: 1-Chlorooctane	62.1	% 48.2-13	4						
Surrogate: 1-Chlorooctadecane	66.8	% 49.1-14	8						

Cardinal Laboratories

*=Accredited Analyte

Celez D. Keine

Celey D. Keene, Lab Director/Quality Manager



TALON LPE CHAD HENSLEY 408 W. TEXAS AVE. ARTESIA NM, 88210 Fax To: (575) 745-8905

Received:	06/07/2023	Sampling Date:	06/06/2023
Reported:	06/13/2023	Sampling Type:	Soil
Project Name:	MITCHELLSWD	Sampling Condition:	Cool & Intact
Project Number:	700438.307.01	Sample Received By:	Shalyn Rodriguez
Project Location:	EOG - EDDY COUNTY		

Sample ID: C - 13 4 1/2' (H232907-13)

BTEX 8021B	mg/	'kg	Analyze	d By: JH/					
Analyte	Result	Reporting Limit	Analyzed	Method Blank	BS	% Recovery	True Value QC	RPD	Qualifier
Benzene*	<0.050	0.050	06/09/2023	ND	2.02	101	2.00	2.21	
Toluene*	<0.050	0.050	06/09/2023	ND	2.06	103	2.00	1.87	
Ethylbenzene*	<0.050	0.050	06/09/2023	ND	2.14	107	2.00	1.00	
Total Xylenes*	<0.150	0.150	06/09/2023	ND	6.33	105	6.00	0.0478	
Total BTEX	<0.300	0.300	06/09/2023	ND					
Surrogate: 4-Bromofluorobenzene (PID	113 9	% 71.5-13	4						
Chloride, SM4500Cl-B	mg/	'kg	Analyze	d By: AC					
Analyte	Result	Reporting Limit	Analyzed	Method Blank	BS	% Recovery	True Value QC	RPD	Qualifier
Chloride	736	16.0	06/08/2023	ND	400	100	400	0.00	
TPH 8015M	mg/	'kg	Analyze	d By: MS					
Analyte	Result	Reporting Limit	Analyzed	Method Blank	BS	% Recovery	True Value QC	RPD	Qualifier
GRO C6-C10*	<10.0	10.0	06/08/2023	ND	201	101	200	4.85	
DRO >C10-C28*	<10.0	10.0	06/08/2023	ND	197	98.3	200	7.30	
EXT DRO >C28-C36	<10.0	10.0	06/08/2023	ND					
Surrogate: 1-Chlorooctane	55.2	% 48.2-13	4						
Surrogate: 1-Chlorooctadecane	57.4	% 49.1-14	8						

Cardinal Laboratories

*=Accredited Analyte

Celez D. Keine

Celey D. Keene, Lab Director/Quality Manager



TALON LPE CHAD HENSLEY 408 W. TEXAS AVE. ARTESIA NM, 88210 Fax To: (575) 745-8905

Received:	06/07/2023	Sampling Date:	06/06/2023
Reported:	06/13/2023	Sampling Type:	Soil
Project Name:	MITCHELLSWD	Sampling Condition:	Cool & Intact
Project Number:	700438.307.01	Sample Received By:	Shalyn Rodriguez
Project Location:	EOG - EDDY COUNTY		

Sample ID: C - 14 4 1/2' (H232907-14)

BTEX 8021B	mg/	/kg	Analyze	d By: JH/					
Analyte	Result	Reporting Limit	Analyzed	Method Blank	BS	% Recovery	True Value QC	RPD	Qualifier
Benzene*	<0.050	0.050	06/09/2023	ND	2.02	101	2.00	2.21	
Toluene*	<0.050	0.050	06/09/2023	ND	2.06	103	2.00	1.87	
Ethylbenzene*	<0.050	0.050	06/09/2023	ND	2.14	107	2.00	1.00	
Total Xylenes*	<0.150	0.150	06/09/2023	ND	6.33	105	6.00	0.0478	
Total BTEX	<0.300	0.300	06/09/2023	ND					
Surrogate: 4-Bromofluorobenzene (PID	111 9	% 71.5-13	4						
Chloride, SM4500Cl-B	mg/	/kg	Analyze	d By: AC					
Analyte	Result	Reporting Limit	Analyzed	Method Blank	BS	% Recovery	True Value QC	RPD	Qualifier
Chloride	6160	16.0	06/08/2023	ND	400	100	400	0.00	
TPH 8015M	mg/	/kg	Analyze	d By: MS					
Analyte	Result	Reporting Limit	Analyzed	Method Blank	BS	% Recovery	True Value QC	RPD	Qualifier
GRO C6-C10*	<10.0	10.0	06/09/2023	ND	201	101	200	4.85	
DRO >C10-C28*	28.2	10.0	06/09/2023	ND	197	98.3	200	7.30	
EXT DRO >C28-C36	10.6	10.0	06/09/2023	ND					
Surrogate: 1-Chlorooctane	89.4	% 48.2-13	4						
Surrogate: 1-Chlorooctadecane	92.6	% 49.1-14	8						

Cardinal Laboratories

*=Accredited Analyte

Celez D. Keine

Celey D. Keene, Lab Director/Quality Manager



TALON LPE CHAD HENSLEY 408 W. TEXAS AVE. ARTESIA NM, 88210 Fax To: (575) 745-8905

Received:	06/07/2023	Sampling Date:	06/06/2023
Reported:	06/13/2023	Sampling Type:	Soil
Project Name:	MITCHELLSWD	Sampling Condition:	Cool & Intact
Project Number:	700438.307.01	Sample Received By:	Shalyn Rodriguez
Project Location:	EOG - EDDY COUNTY		

Sample ID: C - 15 4 1/2' (H232907-15)

BTEX 8021B	mg,	/kg	Analyze	d By: JH/					
Analyte	Result	Reporting Limit	Analyzed	Method Blank	BS	% Recovery	True Value QC	RPD	Qualifier
Benzene*	<0.050	0.050	06/09/2023	ND	2.02	101	2.00	2.21	
Toluene*	<0.050	0.050	06/09/2023	ND	2.06	103	2.00	1.87	
Ethylbenzene*	<0.050	0.050	06/09/2023	ND	2.14	107	2.00	1.00	
Total Xylenes*	<0.150	0.150	06/09/2023	ND	6.33	105	6.00	0.0478	
Total BTEX	<0.300	0.300	06/09/2023	ND					
Surrogate: 4-Bromofluorobenzene (PID	110 9	% 71.5-13	4						
Chloride, SM4500Cl-B	mg,	/kg	Analyze	d By: AC					
Analyte	Result	Reporting Limit	Analyzed	Method Blank	BS	% Recovery	True Value QC	RPD	Qualifier
Chloride	1490	16.0	06/08/2023	ND	400	100	400	0.00	
TPH 8015M	mg/	/kg	Analyze	d By: MS					
Analyte	Result	Reporting Limit	Analyzed	Method Blank	BS	% Recovery	True Value QC	RPD	Qualifier
GRO C6-C10*	<10.0	10.0	06/08/2023	ND	201	101	200	4.85	
DRO >C10-C28*	130	10.0	06/08/2023	ND	197	98.3	200	7.30	
EXT DRO >C28-C36	42.6	10.0	06/08/2023	ND					
Surrogate: 1-Chlorooctane	49.1	% 48.2-13	4						
Surrogate: 1-Chlorooctadecane	58.4	% 49.1-14	8						

Cardinal Laboratories

*=Accredited Analyte

Celez D. Keine

Celey D. Keene, Lab Director/Quality Manager



TALON LPE CHAD HENSLEY 408 W. TEXAS AVE. ARTESIA NM, 88210 Fax To: (575) 745-8905

Received:	06/07/2023	Sampling Date:	06/06/2023
Reported:	06/13/2023	Sampling Type:	Soil
Project Name:	MITCHELLSWD	Sampling Condition:	Cool & Intact
Project Number:	700438.307.01	Sample Received By:	Shalyn Rodriguez
Project Location:	EOG - EDDY COUNTY		

Sample ID: C - 16 4 1/2' (H232907-16)

BTEX 8021B	mg,	/kg	Analyze	d By: JH/					
Analyte	Result	Reporting Limit	Analyzed	Method Blank	BS	% Recovery	True Value QC	RPD	Qualifier
Benzene*	<0.050	0.050	06/09/2023	ND	2.02	101	2.00	2.21	
Toluene*	<0.050	0.050	06/09/2023	ND	2.06	103	2.00	1.87	
Ethylbenzene*	<0.050	0.050	06/09/2023	ND	2.14	107	2.00	1.00	
Total Xylenes*	<0.150	0.150	06/09/2023	ND	6.33	105	6.00	0.0478	
Total BTEX	<0.300	0.300	06/09/2023	ND					
Surrogate: 4-Bromofluorobenzene (PID	112 9	% 71.5-13	4						
Chloride, SM4500Cl-B	mg,	/kg	Analyze	d By: AC					
Analyte	Result	Reporting Limit	Analyzed	Method Blank	BS	% Recovery	True Value QC	RPD	Qualifier
Chloride	3840	16.0	06/08/2023	ND	400	100	400	0.00	
TPH 8015M	mg,	/kg	Analyze	d By: MS					
Analyte	Result	Reporting Limit	Analyzed	Method Blank	BS	% Recovery	True Value QC	RPD	Qualifier
GRO C6-C10*	<10.0	10.0	06/09/2023	ND	201	101	200	4.85	
DRO >C10-C28*	341	10.0	06/09/2023	ND	197	98.3	200	7.30	
EXT DRO >C28-C36	122	10.0	06/09/2023	ND					
Surrogate: 1-Chlorooctane	90.9	% 48.2-13	4						
Surrogate: 1-Chlorooctadecane	114 9	% 49.1-14	8						

Cardinal Laboratories

*=Accredited Analyte

Celez D. Keine

Celey D. Keene, Lab Director/Quality Manager



TALON LPE CHAD HENSLEY 408 W. TEXAS AVE. ARTESIA NM, 88210 Fax To: (575) 745-8905 Received: 06/07/2023 Sampling Date: 06/06/2023 Reported: 06/13/2023 Sampling Type: Soil Project Name: MITCHELLSWD Sampling Condition: Cool & Intact Project Number: 700438.307.01 Sample Received By: Shalyn Rodriguez Project Location: EOG - EDDY COUNTY

Sample ID: C - 17 4 1/2' (H232907-17)

BTEX 8021B	mg/	/kg	Analyze	d By: JH/					
Analyte	Result	Reporting Limit	Analyzed	Method Blank	BS	% Recovery	True Value QC	RPD	Qualifier
Benzene*	<0.050	0.050	06/09/2023	ND	2.02	101	2.00	2.21	
Toluene*	<0.050	0.050	06/09/2023	ND	2.06	103	2.00	1.87	
Ethylbenzene*	<0.050	0.050	06/09/2023	ND	2.14	107	2.00	1.00	
Total Xylenes*	<0.150	0.150	06/09/2023	ND	6.33	105	6.00	0.0478	
Total BTEX	<0.300	0.300	06/09/2023	ND					
Surrogate: 4-Bromofluorobenzene (PID	112 9	% 71.5-13	4						
Chloride, SM4500Cl-B	mg,	/kg	Analyze	d By: AC					
Analyte	Result	Reporting Limit	Analyzed	Method Blank	BS	% Recovery	True Value QC	RPD	Qualifier
Chloride	6160	16.0	06/08/2023	ND	400	100	400	0.00	
TPH 8015M	mg/	/kg	Analyze	d By: MS					
Analyte	Result	Reporting Limit	Analyzed	Method Blank	BS	% Recovery	True Value QC	RPD	Qualifier
GRO C6-C10*	<10.0	10.0	06/08/2023	ND	201	101	200	4.85	
DRO >C10-C28*	336	10.0	06/08/2023	ND	197	98.3	200	7.30	
EXT DRO >C28-C36	124	10.0	06/08/2023	ND					
Surrogate: 1-Chlorooctane	60.7	% 48.2-13	4						
Surrogate: 1-Chlorooctadecane	81.6	% 49.1-14	8						

Cardinal Laboratories

*=Accredited Analyte

Celey D. Keene

Celey D. Keene, Lab Director/Quality Manager



TALON LPE CHAD HENSLEY 408 W. TEXAS AVE. ARTESIA NM, 88210 Fax To: (575) 745-8905

Received:	06/07/2023	Sampling Date:	06/06/2023
Reported:	06/13/2023	Sampling Type:	Soil
Project Name:	MITCHELLSWD	Sampling Condition:	Cool & Intact
Project Number:	700438.307.01	Sample Received By:	Shalyn Rodriguez
Project Location:	EOG - EDDY COUNTY		

Sample ID: C - 18 4 1/2' (H232907-18)

BTEX 8021B	mg,	/kg	Analyze	d By: JH/					
Analyte	Result	Reporting Limit	Analyzed	Method Blank	BS	% Recovery	True Value QC	RPD	Qualifier
Benzene*	<0.050	0.050	06/09/2023	ND	2.02	101	2.00	2.21	
Toluene*	<0.050	0.050	06/09/2023	ND	2.06	103	2.00	1.87	
Ethylbenzene*	<0.050	0.050	06/09/2023	ND	2.14	107	2.00	1.00	
Total Xylenes*	<0.150	0.150	06/09/2023	ND	6.33	105	6.00	0.0478	
Total BTEX	<0.300	0.300	06/09/2023	ND					
Surrogate: 4-Bromofluorobenzene (PID	109	% 71.5-13	4						
Chloride, SM4500Cl-B	mg/kg		Analyzed By: AC						
Analyte	Result	Reporting Limit	Analyzed	Method Blank	BS	% Recovery	True Value QC	RPD	Qualifier
Chloride	7600	16.0	06/08/2023	ND	400	100	400	0.00	
TPH 8015M	mg/kg		Analyzed By: MS						
Analyte	Result	Reporting Limit	Analyzed	Method Blank	BS	% Recovery	True Value QC	RPD	Qualifier
GRO C6-C10*	<10.0	10.0	06/08/2023	ND	201	101	200	4.85	
DRO >C10-C28*	67.2	10.0	06/08/2023	ND	197	98.3	200	7.30	
EXT DRO >C28-C36	18.9	10.0	06/08/2023	ND					
Surrogate: 1-Chlorooctane	48.8	% 48.2-13	4						
Surrogate: 1-Chlorooctadecane	52.9	% 49.1-14	8						

Cardinal Laboratories

*=Accredited Analyte

Celez D. Keine

Celey D. Keene, Lab Director/Quality Manager



TALON LPE CHAD HENSLEY 408 W. TEXAS AVE. ARTESIA NM, 88210 Fax To: (575) 745-8905

Received:	06/07/2023	Sampling Date:	06/06/2023
Reported:	06/13/2023	Sampling Type:	Soil
Project Name:	MITCHELLSWD	Sampling Condition:	Cool & Intact
Project Number:	700438.307.01	Sample Received By:	Shalyn Rodriguez
Project Location:	EOG - EDDY COUNTY		

Sample ID: C - 19 4 1/2' (H232907-19)

BTEX 8021B	mg/	′kg	Analyze	d By: JH/					
Analyte	Result	Reporting Limit	Analyzed	Method Blank	BS	% Recovery	True Value QC	RPD	Qualifier
Benzene*	<0.050	0.050	06/09/2023	ND	2.02	101	2.00	2.21	
Toluene*	<0.050	0.050	06/09/2023	ND	2.06	103	2.00	1.87	
Ethylbenzene*	<0.050	0.050	06/09/2023	ND	2.14	107	2.00	1.00	
Total Xylenes*	<0.150	0.150	06/09/2023	ND	6.33	105	6.00	0.0478	
Total BTEX	<0.300	0.300	06/09/2023	ND					
Surrogate: 4-Bromofluorobenzene (PID	109 9	% 71.5-13	4						
Chloride, SM4500Cl-B	mg/	′kg	Analyze	d By: AC					
Analyte	Result	Reporting Limit	Analyzed	Method Blank	BS	% Recovery	True Value QC	RPD	Qualifier
Chloride	1720	16.0	06/08/2023	ND	400	100	400	0.00	
TPH 8015M	mg/	′kg	Analyze	d By: MS					
Analyte	Result	Reporting Limit	Analyzed	Method Blank	BS	% Recovery	True Value QC	RPD	Qualifier
GRO C6-C10*	<10.0	10.0	06/08/2023	ND	201	101	200	4.85	
DRO >C10-C28*	<10.0	10.0	06/08/2023	ND	197	98.3	200	7.30	
EXT DRO >C28-C36	<10.0	10.0	06/08/2023	ND					
Surrogate: 1-Chlorooctane	60.3	% 48.2-13	4						
Surrogate: 1-Chlorooctadecane	63.4	% 49.1-14	8						

Cardinal Laboratories

*=Accredited Analyte

Celez D. Keine

Celey D. Keene, Lab Director/Quality Manager



TALON LPE CHAD HENSLEY 408 W. TEXAS AVE. ARTESIA NM, 88210 Fax To: (575) 745-8905 Received: 06/07/2023 Sampling Date: 06/06/2023 Reported: 06/13/2023 Sampling Type: Soil Project Name: MITCHELLSWD Sampling Condition: Cool & Intact Project Number: 700438.307.01 Sample Received By: Shalyn Rodriguez EOG - EDDY COUNTY Project Location:

Sample ID: C - 20 4 1/2' (H232907-20)

BTEX 8021B	mg/	/kg	Analyze	d By: JH/					
Analyte	Result	Reporting Limit	Analyzed	Method Blank	BS	% Recovery	True Value QC	RPD	Qualifier
Benzene*	<0.050	0.050	06/09/2023	ND	2.02	101	2.00	2.21	
Toluene*	<0.050	0.050	06/09/2023	ND	2.06	103	2.00	1.87	
Ethylbenzene*	<0.050	0.050	06/09/2023	ND	2.14	107	2.00	1.00	
Total Xylenes*	<0.150	0.150	06/09/2023	ND	6.33	105	6.00	0.0478	
Total BTEX	<0.300	0.300	06/09/2023	ND					
Surrogate: 4-Bromofluorobenzene (PID	108	% 71.5-13	4						
Chloride, SM4500Cl-B	mg,	/kg	Analyze	d By: AC					
Analyte	Result	Reporting Limit	Analyzed	Method Blank	BS	% Recovery	True Value QC	RPD	Qualifier
Chloride	1800	16.0	06/08/2023	ND	400	100	400	0.00	
TPH 8015M	mg,	/kg	Analyze	d By: MS					
Analyte	Result	Reporting Limit	Analyzed	Method Blank	BS	% Recovery	True Value QC	RPD	Qualifier
GRO C6-C10*	<10.0	10.0	06/08/2023	ND	201	101	200	4.85	
DRO >C10-C28*	<10.0	10.0	06/08/2023	ND	197	98.3	200	7.30	
EXT DRO >C28-C36	<10.0	10.0	06/08/2023	ND					
Surrogate: 1-Chlorooctane	50.2	% 48.2-13	4						
Surrogate: 1-Chlorooctadecane	52.6	% 49.1-14	0						

Cardinal Laboratories

*=Accredited Analyte

Celey D. Keene

Celey D. Keene, Lab Director/Quality Manager



TALON LPE CHAD HENSLEY 408 W. TEXAS AVE. ARTESIA NM, 88210 Fax To: (575) 745-8905 Received: 06/07/2023 Sampling Date: 06/06/2023 Reported: 06/13/2023 Sampling Type: Soil Project Name: MITCHELLSWD Sampling Condition: Cool & Intact Project Number: 700438.307.01 Sample Received By: Shalyn Rodriguez Project Location: EOG - EDDY COUNTY

Sample ID: C - 21 4 1/2' (H232907-21)

BTEX 8021B	mg	/kg	Analyze	d By: JH/					
Analyte	Result	Reporting Limit	Analyzed	Method Blank	BS	% Recovery	True Value QC	RPD	Qualifier
Benzene*	<0.050	0.050	06/09/2023	ND	2.02	101	2.00	2.21	
Toluene*	<0.050	0.050	06/09/2023	ND	2.06	103	2.00	1.87	
Ethylbenzene*	<0.050	0.050	06/09/2023	ND	2.14	107	2.00	1.00	
Total Xylenes*	<0.150	0.150	06/09/2023	ND	6.33	105	6.00	0.0478	
Total BTEX	<0.300	0.300	06/09/2023	ND					
Surrogate: 4-Bromofluorobenzene (PID	111 9	% 71.5-13	4						
Chloride, SM4500Cl-B	mg	/kg	Analyze	d By: AC					
Analyte	Result	Reporting Limit	Analyzed	Method Blank	BS	% Recovery	True Value QC	RPD	Qualifier
Chloride	4440	16.0	06/08/2023	ND	400	100	400	0.00	
TPH 8015M	mg	/kg	Analyze	d By: MS					
Analyte	Result	Reporting Limit	Analyzed	Method Blank	BS	% Recovery	True Value QC	RPD	Qualifier
GRO C6-C10*	<10.0	10.0	06/08/2023	ND	201	101	200	4.85	
DRO >C10-C28*	907	10.0	06/08/2023	ND	197	98.3	200	7.30	
EXT DRO >C28-C36	333	10.0	06/08/2023	ND					
Surrogate: 1-Chlorooctane	69.4	% 48.2-13	4						
Surrogate: 1-Chlorooctadecane	124	% 49.1-14	8						

Cardinal Laboratories

*=Accredited Analyte

Celey D. Keene

Celey D. Keene, Lab Director/Quality Manager



TALON LPE CHAD HENSLEY 408 W. TEXAS AVE. ARTESIA NM, 88210 Fax To: (575) 745-8905

Received:	06/07/2023	Sampling Date:	06/06/2023
Reported:	06/13/2023	Sampling Type:	Soil
Project Name:	MITCHELLSWD	Sampling Condition:	Cool & Intact
Project Number:	700438.307.01	Sample Received By:	Shalyn Rodriguez
Project Location:	EOG - EDDY COUNTY		

Sample ID: C - 22 4 1/2' (H232907-22)

BTEX 8021B	mg/	′kg	Analyze	d By: JH/					
Analyte	Result	Reporting Limit	Analyzed	Method Blank	BS	% Recovery	True Value QC	RPD	Qualifier
Benzene*	<0.050	0.050	06/09/2023	ND	2.02	101	2.00	2.21	
Toluene*	<0.050	0.050	06/09/2023	ND	2.06	103	2.00	1.87	
Ethylbenzene*	<0.050	0.050	06/09/2023	ND	2.14	107	2.00	1.00	
Total Xylenes*	<0.150	0.150	06/09/2023	ND	6.33	105	6.00	0.0478	
Total BTEX	<0.300	0.300	06/09/2023	ND					
Surrogate: 4-Bromofluorobenzene (PID	109 9	% 71.5-13	4						
Chloride, SM4500Cl-B	mg/	′kg	Analyze	d By: AC					
Analyte	Result	Reporting Limit	Analyzed	Method Blank	BS	% Recovery	True Value QC	RPD	Qualifier
Chloride	3160	16.0	06/08/2023	ND	400	100	400	0.00	
TPH 8015M	mg/	′kg	Analyze	d By: MS					
Analyte	Result	Reporting Limit	Analyzed	Method Blank	BS	% Recovery	True Value QC	RPD	Qualifier
GRO C6-C10*	<10.0	10.0	06/08/2023	ND	201	101	200	4.85	
DRO >C10-C28*	138	10.0	06/08/2023	ND	197	98.3	200	7.30	
EXT DRO >C28-C36	42.9	10.0	06/08/2023	ND					
Surrogate: 1-Chlorooctane	53.1	% 48.2-13	4						
Surrogate: 1-Chlorooctadecane	63.3	% 49.1-14	8						

Cardinal Laboratories

*=Accredited Analyte

Celez D. Keine

Celey D. Keene, Lab Director/Quality Manager



TALON LPE CHAD HENSLEY 408 W. TEXAS AVE. ARTESIA NM, 88210 Fax To: (575) 745-8905

Received:	06/07/2023	Sampling Date:	06/06/2023
Reported:	06/13/2023	Sampling Type:	Soil
Project Name:	MITCHELLSWD	Sampling Condition:	Cool & Intact
Project Number:	700438.307.01	Sample Received By:	Shalyn Rodriguez
Project Location:	EOG - EDDY COUNTY		

Sample ID: C - 23 4 1/2' (H232907-23)

BTEX 8021B	mg	′kg	Analyze	d By: JH/					
Analyte	Result	Reporting Limit	Analyzed	Method Blank	BS	% Recovery	True Value QC	RPD	Qualifier
Benzene*	<0.050	0.050	06/09/2023	ND	2.02	101	2.00	2.21	
Toluene*	<0.050	0.050	06/09/2023	ND	2.06	103	2.00	1.87	
Ethylbenzene*	<0.050	0.050	06/09/2023	ND	2.14	107	2.00	1.00	
Total Xylenes*	<0.150	0.150	06/09/2023	ND	6.33	105	6.00	0.0478	
Total BTEX	<0.300	0.300	06/09/2023	ND					
Surrogate: 4-Bromofluorobenzene (PID	109	% 71.5-13	4						
Chloride, SM4500Cl-B	mg,	′kg	Analyze	d By: AC					
Analyte	Result	Reporting Limit	Analyzed	Method Blank	BS	% Recovery	True Value QC	RPD	Qualifier
Chloride	5120	16.0	06/08/2023	ND	400	100	400	0.00	
TPH 8015M	mg,	′kg	Analyze	d By: MS					
Analyte	Result	Reporting Limit	Analyzed	Method Blank	BS	% Recovery	True Value QC	RPD	Qualifier
GRO C6-C10*	<10.0	10.0	06/08/2023	ND	201	101	200	4.85	
DRO >C10-C28*	333	10.0	06/08/2023	ND	197	98.3	200	7.30	
EXT DRO >C28-C36	109	10.0	06/08/2023	ND					
Surrogate: 1-Chlorooctane	54.0	% 48.2-13	4						
Surrogate: 1-Chlorooctadecane	68.8	% 49.1-14	8						

Cardinal Laboratories

*=Accredited Analyte

Celez D. Keine

Celey D. Keene, Lab Director/Quality Manager



TALON LPE CHAD HENSLEY 408 W. TEXAS AVE. ARTESIA NM, 88210 Fax To: (575) 745-8905

Received:	06/07/2023	Sampling Date:	06/06/2023
Reported:	06/13/2023	Sampling Type:	Soil
Project Name:	MITCHELLSWD	Sampling Condition:	Cool & Intact
Project Number:	700438.307.01	Sample Received By:	Shalyn Rodriguez
Project Location:	EOG - EDDY COUNTY		

Sample ID: C - 24 4 1/2' (H232907-24)

BTEX 8021B	mg/	/kg	Analyze	d By: JH/					
Analyte	Result	Reporting Limit	Analyzed	Method Blank	BS	% Recovery	True Value QC	RPD	Qualifier
Benzene*	<0.050	0.050	06/09/2023	ND	2.02	101	2.00	2.21	
Toluene*	<0.050	0.050	06/09/2023	ND	2.06	103	2.00	1.87	
Ethylbenzene*	<0.050	0.050	06/09/2023	ND	2.14	107	2.00	1.00	
Total Xylenes*	<0.150	0.150	06/09/2023	ND	6.33	105	6.00	0.0478	
Total BTEX	<0.300	0.300	06/09/2023	ND					
Surrogate: 4-Bromofluorobenzene (PID	110 9	% 71.5-13	4						
Chloride, SM4500Cl-B	mg/	/kg	Analyze	d By: AC					
Analyte	Result	Reporting Limit	Analyzed	Method Blank	BS	% Recovery	True Value QC	RPD	Qualifier
Chloride	4960	16.0	06/08/2023	ND	400	100	400	0.00	
TPH 8015M	mg/	/kg	Analyze	d By: MS					
Analyte	Result	Reporting Limit	Analyzed	Method Blank	BS	% Recovery	True Value QC	RPD	Qualifier
GRO C6-C10*	<10.0	10.0	06/08/2023	ND	201	101	200	4.85	
DRO >C10-C28*	389	10.0	06/08/2023	ND	197	98.3	200	7.30	
EXT DRO >C28-C36	159	10.0	06/08/2023	ND					
Surrogate: 1-Chlorooctane	53.5	% 48.2-13	4						
Surrogate: 1-Chlorooctadecane	76.9	% 49.1-14	8						

Cardinal Laboratories

*=Accredited Analyte

Celez D. Keine

Celey D. Keene, Lab Director/Quality Manager



TALON LPE CHAD HENSLEY 408 W. TEXAS AVE. ARTESIA NM, 88210 Fax To: (575) 745-8905

Received:	06/07/2023	Sampling Date:	06/06/2023
Reported:	06/13/2023	Sampling Type:	Soil
Project Name:	MITCHELLSWD	Sampling Condition:	Cool & Intact
Project Number:	700438.307.01	Sample Received By:	Shalyn Rodriguez
Project Location:	EOG - EDDY COUNTY		

Sample ID: C - 25 4 1/2' (H232907-25)

BTEX 8021B	mg/	/kg	Analyze	d By: JH/					
Analyte	Result	Reporting Limit	Analyzed	Method Blank	BS	% Recovery	True Value QC	RPD	Qualifier
Benzene*	<0.050	0.050	06/09/2023	ND	2.02	101	2.00	2.21	
Toluene*	<0.050	0.050	06/09/2023	ND	2.06	103	2.00	1.87	
Ethylbenzene*	<0.050	0.050	06/09/2023	ND	2.14	107	2.00	1.00	
Total Xylenes*	<0.150	0.150	06/09/2023	ND	6.33	105	6.00	0.0478	
Total BTEX	<0.300	0.300	06/09/2023	ND					
Surrogate: 4-Bromofluorobenzene (PID	109 9	% 71.5-13	4						
Chloride, SM4500Cl-B	mg/	/kg	Analyze	d By: AC					
Analyte	Result	Reporting Limit	Analyzed	Method Blank	BS	% Recovery	True Value QC	RPD	Qualifier
Chloride	6720	16.0	06/08/2023	ND	400	100	400	0.00	
TPH 8015M	mg/	/kg	Analyze	d By: MS					
Analyte	Result	Reporting Limit	Analyzed	Method Blank	BS	% Recovery	True Value QC	RPD	Qualifier
GRO C6-C10*	<10.0	10.0	06/08/2023	ND	201	101	200	4.85	
DRO >C10-C28*	123	10.0	06/08/2023	ND	197	98.3	200	7.30	
EXT DRO >C28-C36	41.8	10.0	06/08/2023	ND					
Surrogate: 1-Chlorooctane	63.3	% 48.2-13	4						
Surrogate: 1-Chlorooctadecane	70.5	% 49.1-14	8						

Cardinal Laboratories

*=Accredited Analyte

Celez D. Keine

Celey D. Keene, Lab Director/Quality Manager



TALON LPE CHAD HENSLEY 408 W. TEXAS AVE. ARTESIA NM, 88210 Fax To: (575) 745-8905

Received:	06/07/2023	Sampling Date:	06/06/2023
Reported:	06/13/2023	Sampling Type:	Soil
Project Name:	MITCHELLSWD	Sampling Condition:	Cool & Intact
Project Number:	700438.307.01	Sample Received By:	Shalyn Rodriguez
Project Location:	EOG - EDDY COUNTY		

Sample ID: C - 26 4 1/2' (H232907-26)

BTEX 8021B	mg,	′kg	Analyze	d By: JH/					
Analyte	Result	Reporting Limit	Analyzed	Method Blank	BS	% Recovery	True Value QC	RPD	Qualifier
Benzene*	<0.050	0.050	06/09/2023	ND	2.02	101	2.00	2.21	
Toluene*	<0.050	0.050	06/09/2023	ND	2.06	103	2.00	1.87	
Ethylbenzene*	<0.050	0.050	06/09/2023	ND	2.14	107	2.00	1.00	
Total Xylenes*	<0.150	0.150	06/09/2023	ND	6.33	105	6.00	0.0478	
Total BTEX	<0.300	0.300	06/09/2023	ND					
Surrogate: 4-Bromofluorobenzene (PID	106	% 71.5-13	4						
Chloride, SM4500Cl-B	mg/	′kg	Analyze	d By: AC					
Analyte	Result	Reporting Limit	Analyzed	Method Blank	BS	% Recovery	True Value QC	RPD	Qualifier
Chloride	3280	16.0	06/08/2023	ND	400	100	400	0.00	
TPH 8015M	mg/	′kg	Analyze	d By: MS					
Analyte	Result	Reporting Limit	Analyzed	Method Blank	BS	% Recovery	True Value QC	RPD	Qualifier
GRO C6-C10*	<10.0	10.0	06/08/2023	ND	201	101	200	4.85	
DRO >C10-C28*	107	10.0	06/08/2023	ND	197	98.3	200	7.30	
EXT DRO >C28-C36	49.6	10.0	06/08/2023	ND					
Surrogate: 1-Chlorooctane	48.5	% 48.2-13	4						
Surrogate: 1-Chlorooctadecane	55.6	% 49.1-14	8						

Cardinal Laboratories

*=Accredited Analyte

Celez D. Keine

Celey D. Keene, Lab Director/Quality Manager



TALON LPE CHAD HENSLEY 408 W. TEXAS AVE. ARTESIA NM, 88210 Fax To: (575) 745-8905 Received: 06/07/2023 Sampling Date: 06/06/2023 Reported: 06/13/2023 Sampling Type: Soil Project Name: MITCHELLSWD Sampling Condition: Cool & Intact Project Number: 700438.307.01 Sample Received By: Shalyn Rodriguez Project Location: EOG - EDDY COUNTY

Sample ID: C - 31 4 1/2' (H232907-27)

BTEX 8021B	mg,	kg	Analyze	d By: JH/					
Analyte	Result	Reporting Limit	Analyzed	Method Blank	BS	% Recovery	True Value QC	RPD	Qualifier
Benzene*	<0.050	0.050	06/09/2023	ND	2.02	101	2.00	2.21	
Toluene*	<0.050	0.050	06/09/2023	ND	2.06	103	2.00	1.87	
Ethylbenzene*	<0.050	0.050	06/09/2023	ND	2.14	107	2.00	1.00	
Total Xylenes*	<0.150	0.150	06/09/2023	ND	6.33	105	6.00	0.0478	
Total BTEX	<0.300	0.300	06/09/2023	ND					
Surrogate: 4-Bromofluorobenzene (PID	108	% 71.5-13	4						
Chloride, SM4500Cl-B	mg,	'kg	Analyze	d By: AC					
Analyte	Result	Reporting Limit	Analyzed	Method Blank	BS	% Recovery	True Value QC	RPD	Qualifier
Chloride	8240	16.0	06/08/2023	ND	400	100	400	0.00	
TPH 8015M	mg/	'kg	Analyze	d By: MS					
Analyte	Result	Reporting Limit	Analyzed	Method Blank	BS	% Recovery	True Value QC	RPD	Qualifier
GRO C6-C10*	<10.0	10.0	06/08/2023	ND	182	91.1	200	8.88	
DRO >C10-C28*	169	10.0	06/08/2023	ND	184	92.2	200	7.38	QM-07
EXT DRO >C28-C36	34.2	10.0	06/08/2023	ND					
Surrogate: 1-Chlorooctane	97.6	% 48.2-13	4						
Surrogate: 1-Chlorooctadecane	116 9	% 49.1-14	8						

Cardinal Laboratories

*=Accredited Analyte

Celey D. Keene

Celey D. Keene, Lab Director/Quality Manager



TALON LPE CHAD HENSLEY 408 W. TEXAS AVE. ARTESIA NM, 88210 Fax To: (575) 745-8905

Received:	06/07/2023	Sampling Date:	06/06/2023
Reported:	06/13/2023	Sampling Type:	Soil
Project Name:	MITCHELLSWD	Sampling Condition:	Cool & Intact
Project Number:	700438.307.01	Sample Received By:	Shalyn Rodriguez
Project Location:	EOG - EDDY COUNTY		

Sample ID: C - 32 4 1/2' (H232907-28)

BTEX 8021B	mg/	′kg	Analyze	d By: JH/					
Analyte	Result	Reporting Limit	Analyzed	Method Blank	BS	% Recovery	True Value QC	RPD	Qualifier
Benzene*	<0.050	0.050	06/09/2023	ND	2.02	101	2.00	2.21	
Toluene*	<0.050	0.050	06/09/2023	ND	2.06	103	2.00	1.87	
Ethylbenzene*	<0.050	0.050	06/09/2023	ND	2.14	107	2.00	1.00	
Total Xylenes*	<0.150	0.150	06/09/2023	ND	6.33	105	6.00	0.0478	
Total BTEX	<0.300	0.300	06/09/2023	ND					
Surrogate: 4-Bromofluorobenzene (PID	110 9	% 71.5-13	4						
Chloride, SM4500Cl-B	mg/	′kg	Analyze	d By: AC					
Analyte	Result	Reporting Limit	Analyzed	Method Blank	BS	% Recovery	True Value QC	RPD	Qualifier
Chloride	5280	16.0	06/08/2023	ND	400	100	400	0.00	
TPH 8015M	mg/	′kg	Analyze	d By: MS					
Analyte	Result	Reporting Limit	Analyzed	Method Blank	BS	% Recovery	True Value QC	RPD	Qualifier
GRO C6-C10*	<10.0	10.0	06/08/2023	ND	182	91.1	200	8.88	
DRO >C10-C28*	1170	10.0	06/08/2023	ND	184	92.2	200	7.38	
EXT DRO >C28-C36	328	10.0	06/08/2023	ND					
Surrogate: 1-Chlorooctane	92.7	% 48.2-13	4						
Surrogate: 1-Chlorooctadecane	122 9	% 49.1-14	8						

Cardinal Laboratories

*=Accredited Analyte

Celez D. Keine

Celey D. Keene, Lab Director/Quality Manager



TALON LPE CHAD HENSLEY 408 W. TEXAS AVE. ARTESIA NM, 88210 Fax To: (575) 745-8905

Received:	06/07/2023	Sampling Date:	06/06/2023
Reported:	06/13/2023	Sampling Type:	Soil
Project Name:	MITCHELLSWD	Sampling Condition:	Cool & Intact
Project Number:	700438.307.01	Sample Received By:	Shalyn Rodriguez
Project Location:	EOG - EDDY COUNTY		

Sample ID: C - 37 4 1/2' (H232907-29)

BTEX 8021B	mg/	/kg	Analyze	d By: JH/					
Analyte	Result	Reporting Limit	Analyzed	Method Blank	BS	% Recovery	True Value QC	RPD	Qualifier
Benzene*	<0.050	0.050	06/09/2023	ND	2.02	101	2.00	2.21	
Toluene*	<0.050	0.050	06/09/2023	ND	2.06	103	2.00	1.87	
Ethylbenzene*	<0.050	0.050	06/09/2023	ND	2.14	107	2.00	1.00	
Total Xylenes*	<0.150	0.150	06/09/2023	ND	6.33	105	6.00	0.0478	
Total BTEX	<0.300	0.300	06/09/2023	ND					
Surrogate: 4-Bromofluorobenzene (PID	107 9	% 71.5-13	4						
Chloride, SM4500Cl-B	mg/	/kg	Analyze	d By: AC					
Analyte	Result	Reporting Limit	Analyzed	Method Blank	BS	% Recovery	True Value QC	RPD	Qualifier
Chloride	4080	16.0	06/08/2023	ND	400	100	400	0.00	
TPH 8015M	mg/	/kg	Analyze	d By: MS					
Analyte	Result	Reporting Limit	Analyzed	Method Blank	BS	% Recovery	True Value QC	RPD	Qualifier
GRO C6-C10*	<10.0	10.0	06/08/2023	ND	182	91.1	200	8.88	
DRO >C10-C28*	87.2	10.0	06/08/2023	ND	184	92.2	200	7.38	
EXT DRO >C28-C36	20.6	10.0	06/08/2023	ND					
Surrogate: 1-Chlorooctane	93.5	% 48.2-13	4						
Surrogate: 1-Chlorooctadecane	112 9	% 49.1-14	8						

Cardinal Laboratories

*=Accredited Analyte

Celez D. Keine

Celey D. Keene, Lab Director/Quality Manager



TALON LPE CHAD HENSLEY 408 W. TEXAS AVE. ARTESIA NM, 88210 Fax To: (575) 745-8905 Received: 06/07/2023 Sampling Date: 06/06/2023 Reported: 06/13/2023 Sampling Type: Soil Project Name: MITCHELLSWD Sampling Condition: Cool & Intact Project Number: 700438.307.01 Sample Received By: Shalyn Rodriguez Project Location: EOG - EDDY COUNTY

Sample ID: C - 42 4 1/2' (H232907-30)

BTEX 8021B	mg/	/kg	Analyze	d By: JH/					
Analyte	Result	Reporting Limit	Analyzed	Method Blank	BS	% Recovery	True Value QC	RPD	Qualifier
Benzene*	<0.050	0.050	06/09/2023	ND	2.02	101	2.00	2.21	
Toluene*	<0.050	0.050	06/09/2023	ND	2.06	103	2.00	1.87	
Ethylbenzene*	<0.050	0.050	06/09/2023	ND	2.14	107	2.00	1.00	
Total Xylenes*	<0.150	0.150	06/09/2023	ND	6.33	105	6.00	0.0478	
Total BTEX	<0.300	0.300	06/09/2023	ND					
Surrogate: 4-Bromofluorobenzene (PID	108 9	% 71.5-13	4						
Chloride, SM4500Cl-B	mg/	/kg	Analyze	d By: AC					
Analyte	Result	Reporting Limit	Analyzed	Method Blank	BS	% Recovery	True Value QC	RPD	Qualifier
Chloride	2680	16.0	06/08/2023	ND	416	104	400	3.77	QM-07
TPH 8015M	mg/	/kg	Analyze	d By: MS					
Analyte	Result	Reporting Limit	Analyzed	Method Blank	BS	% Recovery	True Value QC	RPD	Qualifier
GRO C6-C10*	<10.0	10.0	06/08/2023	ND	182	91.1	200	8.88	
DRO >C10-C28*	179	10.0	06/08/2023	ND	184	92.2	200	7.38	
EXT DRO >C28-C36	74.4	10.0	06/08/2023	ND					
Surrogate: 1-Chlorooctane	82.0	% 48.2-13	4						
Surrogate: 1-Chlorooctadecane	96.7	% 49.1-14	8						

Cardinal Laboratories

*=Accredited Analyte

Celey D. Keene

Celey D. Keene, Lab Director/Quality Manager



TALON LPE CHAD HENSLEY 408 W. TEXAS AVE. ARTESIA NM, 88210 Fax To: (575) 745-8905

Received:	06/07/2023	Sampling Date:	06/06/2023
Reported:	06/13/2023	Sampling Type:	Soil
Project Name:	MITCHELLSWD	Sampling Condition:	Cool & Intact
Project Number:	700438.307.01	Sample Received By:	Shalyn Rodriguez
Project Location:	EOG - EDDY COUNTY		

Sample ID: C - 38 4 1/2' (H232907-31)

BTEX 8021B	mg,	/kg	Analyze	d By: JH/					
Analyte	Result	Reporting Limit	Analyzed	Method Blank	BS	% Recovery	True Value QC	RPD	Qualifier
Benzene*	<0.050	0.050	06/09/2023	ND	2.02	101	2.00	2.21	
Toluene*	<0.050	0.050	06/09/2023	ND	2.06	103	2.00	1.87	
Ethylbenzene*	<0.050	0.050	06/09/2023	ND	2.14	107	2.00	1.00	
Total Xylenes*	<0.150	0.150	06/09/2023	ND	6.33	105	6.00	0.0478	
Total BTEX	<0.300	0.300	06/09/2023	ND					
Surrogate: 4-Bromofluorobenzene (PID	108	% 71.5-13	4						
Chloride, SM4500Cl-B	mg,	/kg	Analyze	d By: AC					
Analyte	Result	Reporting Limit	Analyzed	Method Blank	BS	% Recovery	True Value QC	RPD	Qualifier
Chloride	9860	16.0	06/08/2023	ND	416	104	400	3.77	
TPH 8015M	mg,	/kg	Analyze	d By: MS					
Analyte	Result	Reporting Limit	Analyzed	Method Blank	BS	% Recovery	True Value QC	RPD	Qualifier
GRO C6-C10*	<10.0	10.0	06/08/2023	ND	182	91.1	200	8.88	
DRO >C10-C28*	23.8	10.0	06/08/2023	ND	184	92.2	200	7.38	
EXT DRO >C28-C36	<10.0	10.0	06/08/2023	ND					
Surrogate: 1-Chlorooctane	77.3	% 48.2-13	4						
Surrogate: 1-Chlorooctadecane	86.6	% 49.1-14	8						

Cardinal Laboratories

*=Accredited Analyte

Celez D. Keine

Celey D. Keene, Lab Director/Quality Manager



TALON LPE CHAD HENSLEY 408 W. TEXAS AVE. ARTESIA NM, 88210 Fax To: (575) 745-8905

Received:	06/07/2023	Sampling Date:	06/06/2023
Reported:	06/13/2023	Sampling Type:	Soil
Project Name:	MITCHELLSWD	Sampling Condition:	Cool & Intact
Project Number:	700438.307.01	Sample Received By:	Shalyn Rodriguez
Project Location:	EOG - EDDY COUNTY		

Sample ID: C - 39 4 1/2' (H232907-32)

BTEX 8021B	mg	′kg	Analyze	d By: JH/					
Analyte	Result	Reporting Limit	Analyzed	Method Blank	BS	% Recovery	True Value QC	RPD	Qualifier
Benzene*	<0.050	0.050	06/09/2023	ND	2.02	101	2.00	2.21	
Toluene*	<0.050	0.050	06/09/2023	ND	2.06	103	2.00	1.87	
Ethylbenzene*	<0.050	0.050	06/09/2023	ND	2.14	107	2.00	1.00	
Total Xylenes*	<0.150	0.150	06/09/2023	ND	6.33	105	6.00	0.0478	
Total BTEX	<0.300	0.300	06/09/2023	ND					
Surrogate: 4-Bromofluorobenzene (PID	109	% 71.5-13	4						
Chloride, SM4500Cl-B	mg,	′kg	Analyze	d By: AC					
Analyte	Result	Reporting Limit	Analyzed	Method Blank	BS	% Recovery	True Value QC	RPD	Qualifier
Chloride	4640	16.0	06/08/2023	ND	416	104	400	3.77	
TPH 8015M	mg,	′kg	Analyze	d By: MS					
Analyte	Result	Reporting Limit	Analyzed	Method Blank	BS	% Recovery	True Value QC	RPD	Qualifier
GRO C6-C10*	<10.0	10.0	06/08/2023	ND	182	91.1	200	8.88	
DRO >C10-C28*	437	10.0	06/08/2023	ND	184	92.2	200	7.38	
EXT DRO >C28-C36	200	10.0	06/08/2023	ND					
Surrogate: 1-Chlorooctane	97.0	% 48.2-13	4						
Surrogate: 1-Chlorooctadecane	127	% 49.1-14	8						

Cardinal Laboratories

*=Accredited Analyte

Celez D. Keine

Celey D. Keene, Lab Director/Quality Manager



TALON LPE CHAD HENSLEY 408 W. TEXAS AVE. ARTESIA NM, 88210 Fax To: (575) 745-8905

Received:	06/07/2023	Sampling Date:	06/06/2023
Reported:	06/13/2023	Sampling Type:	Soil
Project Name:	MITCHELLSWD	Sampling Condition:	Cool & Intact
Project Number:	700438.307.01	Sample Received By:	Shalyn Rodriguez
Project Location:	EOG - EDDY COUNTY		

Sample ID: C - 40 4 1/2' (H232907-33)

BTEX 8021B	mg	/kg	Analyze	d By: MS					
Analyte	Result	Reporting Limit	Analyzed	Method Blank	BS	% Recovery	True Value QC	RPD	Qualifier
Benzene*	<0.050	0.050	06/12/2023	ND	2.32	116	2.00	4.27	QR-03
Toluene*	<0.050	0.050	06/12/2023	ND	2.19	109	2.00	2.49	QR-03
Ethylbenzene*	0.088	0.050	06/12/2023	ND	2.20	110	2.00	1.81	VC1, QM-07, Q
Total Xylenes*	0.701	0.150	06/12/2023	ND	6.55	109	6.00	1.90	√C1, QM-07, Q
Total BTEX	0.789	0.300	06/12/2023	ND					GC-NC1
Surrogate: 4-Bromofluorobenzene (PID	126	% 71.5-13	4						
Chloride, SM4500Cl-B	mg	/kg	Analyze	d By: AC					
Analyte	Result	Reporting Limit	Analyzed	Method Blank	BS	% Recovery	True Value QC	RPD	Qualifier
Chloride	4880	16.0	06/08/2023	ND	416	104	400	3.77	
TPH 8015M	mg	/kg	Analyze	d By: MS					S-06
Analyte	Result	Reporting Limit	Analyzed	Method Blank	BS	% Recovery	True Value QC	RPD	Qualifier
GRO C6-C10*	<100	100	06/09/2023	ND	182	91.1	200	8.88	
DRO >C10-C28*	8480	100	06/09/2023	ND	184	92.2	200	7.38	
EXT DRO >C28-C36	3330	100	06/09/2023	ND					
Surrogate: 1-Chlorooctane	86.8	% 48.2-13	4						
Surrogate: 1-Chlorooctadecane	212	% 49.1-14	8						

Cardinal Laboratories

*=Accredited Analyte

Celez D. Keine

Celey D. Keene, Lab Director/Quality Manager



TALON LPE CHAD HENSLEY 408 W. TEXAS AVE. ARTESIA NM, 88210 Fax To: (575) 745-8905

Received:	06/07/2023	Sampling Date:	06/06/2023
Reported:	06/13/2023	Sampling Type:	Soil
Project Name:	MITCHELLSWD	Sampling Condition:	Cool & Intact
Project Number:	700438.307.01	Sample Received By:	Shalyn Rodriguez
Project Location:	EOG - EDDY COUNTY		

Sample ID: C - 41 4 1/2' (H232907-34)

BTEX 8021B	mg/	kg	Analyze	d By: MS					
Analyte	Result	Reporting Limit	Analyzed	Method Blank	BS	% Recovery	True Value QC	RPD	Qualifier
Benzene*	<0.050	0.050	06/09/2023	ND	2.32	116	2.00	4.27	
Toluene*	<0.050	0.050	06/09/2023	ND	2.19	109	2.00	2.49	
Ethylbenzene*	<0.050	0.050	06/09/2023	ND	2.20	110	2.00	1.81	
Total Xylenes*	<0.150	0.150	06/09/2023	ND	6.55	109	6.00	1.90	
Total BTEX	<0.300	0.300	06/09/2023	ND					
Surrogate: 4-Bromofluorobenzene (PID	96.9	% 71.5-13	4						
Chloride, SM4500Cl-B	mg/	'kg	Analyze	d By: AC					
Analyte	Result	Reporting Limit	Analyzed	Method Blank	BS	% Recovery	True Value QC	RPD	Qualifier
Chloride	4080	16.0	06/08/2023	ND	416	104	400	3.77	
TPH 8015M	mg/	'kg	Analyze	d By: MS					
Analyte	Result	Reporting Limit	Analyzed	Method Blank	BS	% Recovery	True Value QC	RPD	Qualifier
GRO C6-C10*	<10.0	10.0	06/08/2023	ND	182	91.1	200	8.88	
DRO >C10-C28*	301	10.0	06/08/2023	ND	184	92.2	200	7.38	
EXT DRO >C28-C36	117	10.0	06/08/2023	ND					
Surrogate: 1-Chlorooctane	77.1	% 48.2-13	4						
Surrogate: 1-Chlorooctadecane	93.9	% 49.1-14	8						

Cardinal Laboratories

*=Accredited Analyte

Celeg D. Keine

Celey D. Keene, Lab Director/Quality Manager



TALON LPE CHAD HENSLEY 408 W. TEXAS AVE. ARTESIA NM, 88210 Fax To: (575) 745-8905

Received:	06/07/2023	Sampling Date:	06/06/2023
Reported:	06/13/2023	Sampling Type:	Soil
Project Name:	MITCHELLSWD	Sampling Condition:	Cool & Intact
Project Number:	700438.307.01	Sample Received By:	Shalyn Rodriguez
Project Location:	EOG - EDDY COUNTY		

Sample ID: C - 43 4 1/2' (H232907-35)

BTEX 8021B	mg,	/kg	Analyze	d By: MS					
Analyte	Result	Reporting Limit	Analyzed	Method Blank	BS	% Recovery	True Value QC	RPD	Qualifier
Benzene*	<0.050	0.050	06/09/2023	ND	2.32	116	2.00	4.27	
Toluene*	<0.050	0.050	06/09/2023	ND	2.19	109	2.00	2.49	
Ethylbenzene*	<0.050	0.050	06/09/2023	ND	2.20	110	2.00	1.81	
Total Xylenes*	<0.150	0.150	06/09/2023	ND	6.55	109	6.00	1.90	
Total BTEX	<0.300	0.300	06/09/2023	ND					
Surrogate: 4-Bromofluorobenzene (PID	101	% 71.5-13	4						
Chloride, SM4500Cl-B	mg,	/kg	Analyze	d By: AC					
Analyte	Result	Reporting Limit	Analyzed	Method Blank	BS	% Recovery	True Value QC	RPD	Qualifier
Chloride	4960	16.0	06/08/2023	ND	416	104	400	3.77	
TPH 8015M	mg,	/kg	Analyze	d By: MS					
Analyte	Result	Reporting Limit	Analyzed	Method Blank	BS	% Recovery	True Value QC	RPD	Qualifier
GRO C6-C10*	<10.0	10.0	06/08/2023	ND	182	91.1	200	8.88	
DRO >C10-C28*	446	10.0	06/08/2023	ND	184	92.2	200	7.38	
EXT DRO >C28-C36	205	10.0	06/08/2023	ND					
Surrogate: 1-Chlorooctane	88.9	% 48.2-13	4						
Surrogate: 1-Chlorooctadecane	103	% 49.1-14	8						

Cardinal Laboratories

*=Accredited Analyte

Celez D. Keine

Celey D. Keene, Lab Director/Quality Manager



TALON LPE CHAD HENSLEY 408 W. TEXAS AVE. ARTESIA NM, 88210 Fax To: (575) 745-8905

Received:	06/07/2023	Sampling Date:	06/06/2023
Reported:	06/13/2023	Sampling Type:	Soil
Project Name:	MITCHELLSWD	Sampling Condition:	Cool & Intact
Project Number:	700438.307.01	Sample Received By:	Shalyn Rodriguez
Project Location:	EOG - EDDY COUNTY		

Sample ID: C - 44 4 1/2' (H232907-36)

BTEX 8021B	mg,	/kg	Analyze	d By: MS					
Analyte	Result	Reporting Limit	Analyzed	Method Blank	BS	% Recovery	True Value QC	RPD	Qualifier
Benzene*	<0.050	0.050	06/09/2023	ND	2.32	116	2.00	4.27	
Toluene*	<0.050	0.050	06/09/2023	ND	2.19	109	2.00	2.49	
Ethylbenzene*	<0.050	0.050	06/09/2023	ND	2.20	110	2.00	1.81	
Total Xylenes*	<0.150	0.150	06/09/2023	ND	6.55	109	6.00	1.90	
Total BTEX	<0.300	0.300	06/09/2023	ND					
Surrogate: 4-Bromofluorobenzene (PID	96.9	% 71.5-13	4						
Chloride, SM4500Cl-B	mg,	/kg	Analyze	d By: AC					
Analyte	Result	Reporting Limit	Analyzed	Method Blank	BS	% Recovery	True Value QC	RPD	Qualifier
Chloride	6240	16.0	06/08/2023	ND	416	104	400	3.77	
TPH 8015M	mg,	/kg	Analyze	d By: MS					
Analyte	Result	Reporting Limit	Analyzed	Method Blank	BS	% Recovery	True Value QC	RPD	Qualifier
GRO C6-C10*	<10.0	10.0	06/08/2023	ND	182	91.1	200	8.88	
DRO >C10-C28*	<10.0	10.0	06/08/2023	ND	184	92.2	200	7.38	
EXT DRO >C28-C36	<10.0	10.0	06/08/2023	ND					
Surrogate: 1-Chlorooctane	88.1	% 48.2-13	4						
Surrogate: 1-Chlorooctadecane	103	% 49.1-14	8						

Cardinal Laboratories

*=Accredited Analyte

Celez D. Keine

Celey D. Keene, Lab Director/Quality Manager



TALON LPE CHAD HENSLEY 408 W. TEXAS AVE. ARTESIA NM, 88210 Fax To: (575) 745-8905

Received:	06/07/2023	Sampling Date:	06/06/2023
Reported:	06/13/2023	Sampling Type:	Soil
Project Name:	MITCHELLSWD	Sampling Condition:	Cool & Intact
Project Number:	700438.307.01	Sample Received By:	Shalyn Rodriguez
Project Location:	EOG - EDDY COUNTY		

Sample ID: C - 45 4 1/2' (H232907-37)

BTEX 8021B	mg/	/kg	Analyze	d By: MS					
Analyte	Result	Reporting Limit	Analyzed	Method Blank	BS	% Recovery	True Value QC	RPD	Qualifier
Benzene*	<0.050	0.050	06/09/2023	ND	2.32	116	2.00	4.27	
Toluene*	<0.050	0.050	06/09/2023	ND	2.19	109	2.00	2.49	
Ethylbenzene*	<0.050	0.050	06/09/2023	ND	2.20	110	2.00	1.81	
Total Xylenes*	<0.150	0.150	06/09/2023	ND	6.55	109	6.00	1.90	
Total BTEX	<0.300	0.300	06/09/2023	ND					
Surrogate: 4-Bromofluorobenzene (PID	98.5	% 71.5-13	4						
Chloride, SM4500CI-B	mg/	/kg	Analyze	d By: AC					
Analyte	Result	Reporting Limit	Analyzed	Method Blank	BS	% Recovery	True Value QC	RPD	Qualifier
Chloride	32400	16.0	06/08/2023	ND	416	104	400	3.77	
TPH 8015M	mg/	/kg	Analyze	d By: MS					
Analyte	Result	Reporting Limit	Analyzed	Method Blank	BS	% Recovery	True Value QC	RPD	Qualifier
GRO C6-C10*	<10.0	10.0	06/08/2023	ND	182	91.1	200	8.88	
DRO >C10-C28*	349	10.0	06/08/2023	ND	184	92.2	200	7.38	
EXT DRO >C28-C36	142	10.0	06/08/2023	ND					
Surrogate: 1-Chlorooctane	111 9	% 48.2-13	4						
Surrogate: 1-Chlorooctadecane	140 \$	% 49.1-14	8						

Cardinal Laboratories

*=Accredited Analyte

Celeg D. Keine

Celey D. Keene, Lab Director/Quality Manager



TALON LPE CHAD HENSLEY 408 W. TEXAS AVE. ARTESIA NM, 88210 Fax To: (575) 745-8905

Received:	06/07/2023	Sampling Date:	06/06/2023
Reported:	06/13/2023	Sampling Type:	Soil
Project Name:	MITCHELLSWD	Sampling Condition:	Cool & Intact
Project Number:	700438.307.01	Sample Received By:	Shalyn Rodriguez
Project Location:	EOG - EDDY COUNTY		

Sample ID: C - 46 4 1/2' (H232907-38)

BTEX 8021B	mg,	/kg	Analyze	d By: MS					
Analyte	Result	Reporting Limit	Analyzed	Method Blank	BS	% Recovery	True Value QC	RPD	Qualifier
Benzene*	<0.050	0.050	06/09/2023	ND	2.32	116	2.00	4.27	
Toluene*	<0.050	0.050	06/09/2023	ND	2.19	109	2.00	2.49	
Ethylbenzene*	<0.050	0.050	06/09/2023	ND	2.20	110	2.00	1.81	
Total Xylenes*	<0.150	0.150	06/09/2023	ND	6.55	109	6.00	1.90	
Total BTEX	<0.300	0.300	06/09/2023	ND					
Surrogate: 4-Bromofluorobenzene (PID	102	% 71.5-13	4						
Chloride, SM4500Cl-B	mg,	/kg	Analyze	d By: AC					
Analyte	Result	Reporting Limit	Analyzed	Method Blank	BS	% Recovery	True Value QC	RPD	Qualifier
Chloride	14000	16.0	06/08/2023	ND	416	104	400	3.77	
TPH 8015M	mg,	/kg	Analyze	d By: MS					
Analyte	Result	Reporting Limit	Analyzed	Method Blank	BS	% Recovery	True Value QC	RPD	Qualifier
GRO C6-C10*	<10.0	10.0	06/08/2023	ND	182	91.1	200	8.88	
DRO >C10-C28*	<10.0	10.0	06/08/2023	ND	184	92.2	200	7.38	
EXT DRO >C28-C36	<10.0	10.0	06/08/2023	ND					
Surrogate: 1-Chlorooctane	101	% 48.2-13	4						
Surrogate: 1-Chlorooctadecane	111 9	% 49.1-14	8						

Cardinal Laboratories

*=Accredited Analyte

Celez D. Keine

Celey D. Keene, Lab Director/Quality Manager



TALON LPE CHAD HENSLEY 408 W. TEXAS AVE. ARTESIA NM, 88210 Fax To: (575) 745-8905

Received:	06/07/2023	Sampling Date:	06/06/2023
Reported:	06/13/2023	Sampling Type:	Soil
Project Name:	MITCHELLSWD	Sampling Condition:	Cool & Intact
Project Number:	700438.307.01	Sample Received By:	Shalyn Rodriguez
Project Location:	EOG - EDDY COUNTY		

Sample ID: C - 47 4 1/2' (H232907-39)

BTEX 8021B	mg,	/kg	Analyze	d By: MS						
Analyte	Result	Reporting Limit	Analyzed	Method Blank	BS	% Recovery	True Value QC	RPD	Qualifier	
Benzene*	<0.050	0.050	06/09/2023	ND	2.32	116	2.00	4.27		
Toluene*	<0.050	0.050	06/09/2023	ND	2.19	109	2.00	2.49		
Ethylbenzene*	<0.050	0.050	06/09/2023	ND	2.20	110	2.00	1.81		
Total Xylenes*	<0.150	0.150	06/09/2023	ND	6.55	109	6.00	1.90		
Total BTEX	<0.300	0.300	06/09/2023	ND						
Surrogate: 4-Bromofluorobenzene (PID	98.0	% 71.5-13	4							
Chloride, SM4500CI-B	mg,	/kg	Analyze	d By: AC						
Analyte	Result	Reporting Limit	Analyzed	Method Blank	BS	% Recovery	True Value QC	RPD	Qualifier	
Chloride	5760	16.0	06/08/2023	ND	416	104	400	3.77		
TPH 8015M	mg,	/kg	Analyze	d By: MS						
Analyte	Result	Reporting Limit	Analyzed	Method Blank	BS	% Recovery	True Value QC	RPD	Qualifier	
GRO C6-C10*	<10.0	10.0	06/08/2023	ND ND	182	91.1	200	8.88		
DRO >C10-C28*	15.9	10.0	06/08/2023		184	92.2	200	7.38		
EXT DRO >C28-C36	<10.0	10.0	06/08/2023	ND						
Surrogate: 1-Chlorooctane	67.8	% 48.2-13	4							
Surrogate: 1-Chlorooctadecane	73.9	% 49.1-14	8							

Cardinal Laboratories

*=Accredited Analyte

Celez D. Keine

Celey D. Keene, Lab Director/Quality Manager



TALON LPE CHAD HENSLEY 408 W. TEXAS AVE. ARTESIA NM, 88210 Fax To: (575) 745-8905

Received:	06/07/2023	Sampling Date:	06/06/2023
Reported:	06/13/2023	Sampling Type:	Soil
Project Name:	MITCHELLSWD	Sampling Condition:	Cool & Intact
Project Number:	700438.307.01	Sample Received By:	Shalyn Rodriguez
Project Location:	EOG - EDDY COUNTY		

Sample ID: C - 48 4 1/2' (H232907-40)

BTEX 8021B	mg/	/kg	Analyze	d By: MS						
Analyte	Result	Reporting Limit	Analyzed	Method Blank	BS	% Recovery	True Value QC	RPD	Qualifier	
Benzene*	<0.050	0.050	06/09/2023	ND	2.32	116	2.00	4.27		
Toluene*	<0.050	0.050	06/09/2023	ND	2.19	109	2.00	2.49		
Ethylbenzene*	<0.050	0.050	06/09/2023	ND	2.20	110	2.00	1.81		
Total Xylenes*	<0.150	0.150	06/09/2023	ND	6.55	109	6.00	1.90		
Total BTEX	<0.300	0.300	06/09/2023	ND						
Surrogate: 4-Bromofluorobenzene (PID	99.4	% 71.5-13	4							
Chloride, SM4500Cl-B	mg/	/kg	Analyze	d By: AC						
Analyte	Result	Reporting Limit	Analyzed	Method Blank	BS	% Recovery	True Value QC	RPD	Qualifier	
Chloride	4320	16.0	06/08/2023	ND	416	104	400	3.77		
TPH 8015M	mg/	/kg	Analyze	d By: MS						
Analyte	Result	Reporting Limit	Analyzed	Method Blank	BS	% Recovery	True Value QC	RPD	Qualifier	
GRO C6-C10*	<10.0	10.0	06/08/2023	ND	182	91.1	200	8.88		
DRO >C10-C28*	149	10.0	06/08/2023	ND	184	92.2	200	7.38		
EXT DRO >C28-C36	52.7	10.0	06/08/2023	ND						
Surrogate: 1-Chlorooctane	110 9	% 48.2-13	4							
Surrogate: 1-Chlorooctadecane	128 9	% 49.1-14	8							

Cardinal Laboratories

*=Accredited Analyte

Celez D. Keine

Celey D. Keene, Lab Director/Quality Manager



EOG - EDDY COUNTY

Analytical Results For:

TALON LPE CHAD HENSLEY 408 W. TEXAS AVE. ARTESIA NM, 88210 Fax To: (575) 745-8905 06/07/2023 Sampling Date: 06/06/2023 06/13/2023 Sampling Type: Soil Project Name: MITCHELLSWD Sampling Condition: Cool & Intact Project Number: 700438.307.01 Sample Received By: Shalyn Rodriguez

Sample ID: C - 49 4 1/2' (H232907-41)

Received:

Reported:

Project Location:

BTEX 8021B	mg/	/kg	Analyze	d By: MS						
Analyte	Result	Reporting Limit	Analyzed	Method Blank	BS	% Recovery	True Value QC	RPD	Qualifier	
Benzene*	<0.050	0.050	06/09/2023	ND	2.32	116	2.00	4.27		
Toluene*	<0.050	0.050	06/09/2023	ND	2.19	109	2.00	2.49		
Ethylbenzene*	<0.050	0.050	06/09/2023	ND	2.20	110	2.00	1.81		
Total Xylenes*	<0.150	0.150	06/09/2023	ND	6.55	109	6.00	1.90		
Total BTEX	<0.300	0.300	06/09/2023	ND						
Surrogate: 4-Bromofluorobenzene (PID	97.4	% 71.5-13	4							
Chloride, SM4500Cl-B	mg,	/kg	Analyze	d By: AC						
Analyte	Result	Reporting Limit	Analyzed	Method Blank	BS	% Recovery	True Value QC	RPD	Qualifier	
Chloride	2040	16.0	06/08/2023	ND	416	104	400	3.77		
TPH 8015M	mg,	/kg	Analyze	d By: MS						
Analyte	Result	Reporting Limit	Analyzed	Method Blank	BS	% Recovery	True Value QC	RPD	Qualifier	
GRO C6-C10*	<10.0	10.0 10.0	06/08/2023	ND ND	182 184	91.1	200	8.88		
DRO >C10-C28*	<10.0		06/08/2023			92.2	200	7.38		
EXT DRO >C28-C36	<10.0	10.0	06/08/2023	ND						
Surrogate: 1-Chlorooctane	86.1	% 48.2-13	4							
Surrogate: 1-Chlorooctadecane	92.6	% 49.1-14	8							

Cardinal Laboratories

*=Accredited Analyte

Celey D. Keene

Celey D. Keene, Lab Director/Quality Manager



TALON LPE CHAD HENSLEY 408 W. TEXAS AVE. ARTESIA NM, 88210 Fax To: (575) 745-8905

Received:	06/07/2023	Sampling Date:	06/06/2023
Reported:	06/13/2023	Sampling Type:	Soil
Project Name:	MITCHELLSWD	Sampling Condition:	Cool & Intact
Project Number:	700438.307.01	Sample Received By:	Shalyn Rodriguez
Project Location:	EOG - EDDY COUNTY		

Sample ID: C - 50 4 1/2' (H232907-42)

BTEX 8021B	mg/	kg	Analyze	d By: MS						
Analyte	Result	Reporting Limit	Analyzed	Method Blank	BS	% Recovery	True Value QC	RPD	Qualifier	
Benzene*	<0.050	0.050	06/09/2023	ND	2.32	116	2.00	4.27		
Toluene*	<0.050	0.050	06/09/2023	ND	2.19	109	2.00	2.49		
Ethylbenzene*	<0.050	0.050	06/09/2023	ND	2.20	110	2.00	1.81		
Total Xylenes*	<0.150	0.150	06/09/2023	ND	6.55	109	6.00	1.90		
Total BTEX	<0.300	0.300	06/09/2023	ND						
Surrogate: 4-Bromofluorobenzene (PID	97.7	% 71.5-13	4							
Chloride, SM4500Cl-B	mg/	'kg	Analyze	d By: AC						
Analyte	Result	Reporting Limit	Analyzed	Method Blank	BS	% Recovery	True Value QC	RPD	Qualifier	
Chloride	1800	16.0	06/08/2023	ND	416	104	400	3.77		
TPH 8015M	mg/	'kg	Analyze	d By: MS						
Analyte	Result	Reporting Limit	Analyzed	Method Blank	BS	% Recovery	True Value QC	RPD	Qualifier	
GRO C6-C10*	<10.0	10.0	06/08/2023	ND	182	91.1	200	8.88		
DRO >C10-C28*	<10.0	10.0	06/08/2023	ND	184	92.2	200	7.38		
EXT DRO >C28-C36	<10.0	10.0	06/08/2023	ND						
Surrogate: 1-Chlorooctane	102 9	48.2-13	4							
Surrogate: 1-Chlorooctadecane	111 9	% 49.1-14	8							

Cardinal Laboratories

*=Accredited Analyte

Celez D. Keine

Celey D. Keene, Lab Director/Quality Manager



Notes and Definitions

S-06	The recovery of this surrogate is outside control limits due to sample dilution required from high analyte concentration and/or matrix interference's.
QR-03	The RPD value for the sample duplicate or MS/MSD was outside of QC acceptance limits due to matrix interference. QC batch accepted based on LCS and/or LCSD recovery and/or RPD values.
QM-07	The spike recovery was outside acceptance limits for the MS and/or MSD. The batch was accepted based on acceptable LCS recovery.
GC-NC1	8260 confirmation analysis was performed; initial GC results were not supported by GC/MS analysis and are biased high with interfering compounds.
ND	Analyte NOT DETECTED at or above the reporting limit
RPD	Relative Percent Difference
**	Samples not received at proper temperature of 6°C or below.
***	Insufficient time to reach temperature.
-	Chloride by SM4500CI-B does not require samples be received at or below 6°C
	Samples reported on an as received basis (wet) unless otherwise noted on report

Cardinal Laboratories

*=Accredited Analyte

Celeg D. Keine

Celey D. Keene, Lab Director/Quality Manager



S

101 East Marland, Hobbs, NM 88240 (575) 393-2326 FAX (575) 393-2476

			NO NO	100	
CF-CP-CP-C-T-C-T-C-T-C-T-C-T-C-T-C-T-C-T-C		n CHECKED BY:	Cool Intac	Sampler - UPS - Bus - Other	Delivered By ampler - UPS
sighting and another	custon	X	Received By:	y: Date: Time:	d by Cellinquished By
No Add'l Fnone #:	REMARKS:	Fax Result: REMARKS:		Time: 100	: 0/3
	•	ss of use, or loss of profits incurred by client, its subsidiaris based upon any of the above stated reasons or otherwise	Index. In or event snail carunal be label for incidental or consequential damages, including without limitation, business interruptions, loss of use, or loss of profits incurred by client, its substituines interruptions, loss of use, or loss of profits incurred by client, its substituines interruptions, loss of use, or loss of profits incurred by client, its substituines interruptions, loss of use, or loss of profits incurred by client, its substituines interruptions, loss of use, or loss of profits incurred by client, its substituines interruptions, loss of use, or loss of profits incurred by client, its substituines interruptions, loss of use, or loss of profits incurred by client, its substituines interruptions, loss of use, or loss of profits incurred by client, its substituines interruptions, loss of use, or loss of use, or loss of profits incurred by client, its substituines interruptions, loss of use, or loss of use, or loss of profits incurred by client, its substituines interruptions, loss of use, or loss of us	t shall Cardinal be liable for incidental or consequential dama or services he ors arising out of or related to the performance of services he ed BV:	iniates or successors arising
× 50-10-23	in of the applicable	d in contract or tort, shall be limited to the amount paid by the client for the n writing and received by Cardinal within 30 days after completion of the a	"IASE NOTE: Liability and Damages. Cartinal's liability and client's exclusive remedy for any claim arising whether based in contract or tort, shall be limited to the amount paid by the client for the average. All claims including those for negligence and any other cause whatsoever shall be deemed waived unless made in writing and received by Cardinal within 30 days after completion of the applicable	rot Damages. Cardinal's lability and client's exclusive remedy for any claim arising whether ba ing those fores. Cardinal's lability and client's exclusive remedy for any claim arising whether ba- ing those forest in the second	alyses, All claims including
	2	,	C T	C-10 V	
	۲ ۲		-	C-9	50:
2	र र	V 0914	C 	C-8	X
2	۲ ۲			C-7	
<	र र	マ 0900	0	C-6	16
<	۲ ۲		-	C-5	5
5	۲	S 0853		C-4	1-4
<	۲				u
<	6 ९ ९	V 0846		C-2	se.
۲ 	٢	✓ 6/6/23 0842	0 	C-1 4 1/2	>
TPH	CL BTE	ICE / OTHE	# CO GRO WAS SOIL OIL SLUC	Depth	11232907
		/BASE: COOL	NTAIN UNDW TEWAT	Sample I.D.	Lab I.D.
			ATER		
		PRESERV. SAMPLING	MATRIX		FOR LAB USE ONLY
		Fax #:		: N.ROSE	Sampler Name: N.ROSE
		Phone #:		Project Location: EddyCounty	Project Locatio
		State: Zip:		Project Name: MitchellSWD	Project Name:
		City:	Project Owner: EOC	Project #: 700438.307.01 Project	Project #: 700
		Address:		575.746.8768 Fax #:	Phone #: 575
		Attn:J.Haass	NM zip: 88210	ia State:	city: Artesia
		company:EOG		Address: 408 W. Texas Ave	Address: 408
	_	P.O. #:		er:	Project Manager:
ANALYSIS REQUEST		BILL TO		Company Manie I AION LPE	Company Nam

Page	99 of 133
	5
$\overset{\frown}{}$	R
rat	D
0	Z
D S	

R

•

101 East Marland, Hobbs, NM 88240 (575) 393-2326 FAX (575) 393-2476

Received Delivered By Sampler - UPS		Relinquished By:	A) in the second	Relinguished By:	analyses. All claims includin service. In no event shall C	PLEASE NOTE: Liability an	50:	81	17	16	J	4		6	_	H1339007	Lab I.D.	FOR LAB USE ONLY	Sampler Name:	Project Location	Project Name:	Project #: 70	Phone #: 575.746.8768	city: Artesia	Address: 408 W.	Project Manager: C.	Company Name: Talon
Sampler - UPS - Bus - Other: 1.8, #(3)		y:			ssors ansing out of or related to the performa- hed By:	Consider the set of	LEASE NOTE: Liability and Damages. Cardina's liability and client's excl	C-19	C-18	C-17	C-16	C-15	C-14	C-13	C-12	C-11 ()	てっ	Sample I.D.		N. Rose	Project Location: EddyCounty	MitchellSw	7004 38,307,01	746.8768		W. Texas Ave	" C. Hensley	Talon LPE
18: #R	Time:		420		Date:	her cause whatsoever shall be dee onsequental damages, including wi	d client's exclusive remedy for any client		C		0	0	0	0	0	12'	Depth					S	/ Project Owner:	Fax #:	state: NM z			
Sample C Cool Int Yes		Received By:	8		Received By:	amed waived unless made in writin ithout limitation, business interrupti tinal recording of whether such of	any claim arising whether based in con	~	-	-		-		-	-	۲ ۲	# CC GRC WAS SOIL		MATRIX				EOG		zip: 88210			
act No No CHECKED BY: Intials			indura.		Date: Received By:	g and received by Cardinal within 30 ons, loss of use, or loss of profits ind the above and income any of the above and the abov	d in contract or tort, shall be limited to the amount paid by the client for t									X 6/6		DGE IER : D/BASE: / COOL IER :	PRESERV. S.	1	Phone #:	State: Zip:	City:	Address:	Attn:J.Haass	Company: EUG	P.O. #:	BILL TO
37:		(REMARKS:	A Fax Result:) days after completion of the a curred by client, its subsidiaries stated reasons or otherwise.	mount paid by the client for the	1021	1018	1013	1010	9560	0950	8460	11460	6/6/23 0932	TIME		SAMPLING									70
				□ Yes		ipplicable		<u> </u> <	<	۲ ۲	۲ ۲	۲ ۲	۲ ۲	۲ ۲	९ ९	९ ९	BT	EX										
				es 🗆 No				٦	٢	٢		٢		٢	٢	٢	TF	РΗ										
																												ANALYSIS RE
																												REQUEST

+ Cardinal annuat second varial channes Blasca for written channes to /ETEl 202_229E

Re



8

101 East Marland, Hobbs, NM 88240

	(575) 393-2326 FAX (575) 393-2476	0						
Company Name:	Talon LPE		BILL TO		1	ANALYSIS RI	REQUEST	
Project Manager:	Chad Hensley	P	P.O. #:					
Address: 408	408 W. Texas Ave	0	Company: EOG					
city: Artesia	State: NM	zip: 88210 A	Attn:J.Haass					
e #:	575.746.8768 Fax #:	4	Address:					
Project #: 700438.307.01	38.307.01 Project Owner:		City:					
Project Name: EOGMitchell	OGMitchell	0,	State: Zip:					
roject Location:	roject Location: EddyCounty		Phone #:					
Sampler Name: 1	N.ROSE	TT	Fax #:					
		2. MATRIX	PRESERV. SAMPLING					
		ATER						
Lab I.D.	Sample I.D.	NTAINE UNDWA TEWAT	/BASE: COOL					
HQ32907	Depth	# CO GRO WAS SOIL OIL SLUI	ICE / OTH DATE	TIME	ТР			
2	C-21 (1)/2		X 0/0/23 1	1032 X	۲ ۲			
aa	C-22		~	1038				
	0-23	~		1042				
et et	C-24		X	11:10				
201	C-25	0 		11:13	ł			
ale	C-26	-		11/16				
2	C-31	-						
\$	C-32	-	× ×	11:34				
e e	C-37	-		11:31	I-			
PLEASE NOTE: Liability and	IC-42	any claim arising whether based in contract or	ed in contract or tort, shall be limited to the amount paid by the client for	y the client for the				
Service. In no event shall Ca	(ralyses, Al claims including those for negligence and any other cause whatsoever is and or exercise wave unless make in multi-unit wave concerved or consecutive and any any and any	cover state or destined works insolve a more a minung and covered or destination of the ages, including without limitation, business interruptions, loss of use, or loss of profils incurred b hereunder by Cardinal, regardless of whether such claim is based upon any of the above stated	ss of use, or loss of profits incurred by clie based upon any of the above stated reaso	client, its subsidiaries, asons or otherwise.				
Relinquished By:		Received By:	_	Phone Result: Fax Result:	□ Yes □ No	Add'l Phone #: Add'l Fax #:		
	Time: 1430	Spadicic	Mey	REMARKS:	1			
Crelinquished By	Time:	Neceived by:	0					
Delivered By: (Circle One)	(Circle One) J. (L:) (. O. (L)		CHECKED BY:					
Sampler - UPS - Bus - Other:	2/1		g					



24

101 East Marland, Hobbs, NM 88240 (575) 393-2326 FAX (575) 393-2476

	(575) 393-2326 FAX (575) 393-2476		A	ANALYSIS REQUEST
Company Name: Talon LPE	Talon LPE	DIFF	-	
Project Manager: C.	C. Hensley	P.O. #		
Address: 408 W.	Texas Ave	Company: EUG		
city: Artesia	3 state: NM zip: 88210	AttnJ.Haass		
Phone #: 575.746.8768		Address:		
Project #: 700438.307.01	138.307.01 Project Owner: EOG	City:		
Project Name: N	0	State: Zip:		
Project Location	Project Location: EddyCounty	Phone #:		
Sampler Name:		Fax #:		
)OMP. S ER R	MATRIX PRESERV. SAMPLING		
Lab I.D.	S)RAB OR (C CONTAINER ROUNDWAT ASTEWATEI OIL	IL LUDGE THER : CID/BASE: CE / COOL DTHER : DATE	BTEX TPH	
Telsayor	- # G W	x 0 < 2 0 x 6/6/23 1141	۲ ۲	
390		1144		
Se	C-40	1140		
53	C-41	1150		
8	C-43			
es s				
AM 37		1001		
:38				
	Cardinal's liability and client's exclusi regligence and any other cause whats ble for incidental or consequental dan	i in contract or tort, shall be innited to the annount, paid by use users is a writing and received by Cardinal within 30 days after completion of the announce of the subsidiaries erruptions, loss of use, or loss of profits incurred by clarch testing announce or or house of announce of the subsidiaries.	pplicable	
Relinquish	ou di di related to ure performanco Di dete:	VYU T UYY	t: □ Yes □ No	Add'l Fnone #: Add'l Fax #:
OCD: 6 Relinquished By	Time	REIGHT		
	Time:			
10	(Circle One) 2.4.000.02 Bus - Other: 1.8: #1(3	Sample Condition CHECKED D1: Cool Intact (Ipitials)		
R		1		

R

± ^---li--l second constantion hanned Diagon for written channed to /RTRI 202-229R

Laboratories

CHAIN-OF-CUSTODY AND ANALYSIS REQUEST

N

101 East Marland, Hobbs, NM 88240 (575) 393-2326 FAX (575) 393-2476

Company Name: Talon I DE	BILL TO ANALYSIS REQUEST
V	P.O. #:
ve	Company: EUG
state: NM zip: 88210	AttnJ.Haass
e #: 575.746.8768	Address:
1 Project Owner: EOG	City:
	State: Zip:
Project Location: EddyCounty	Phone #:
	1
	PRESERV. SAMPLING
	ER : D/BASE: / COOL IER :
# COI GROU	OTHE ACID ICE / OTHI
41 C-49 Y Y2 C 1 V	. <
4	
analyses. All clai	ct or fort, shall be limited to the amount paid by the client for the nd received by Cardinal within 30 days after completion of the applicable , loss of use, or loss of profits incurred by client, its subsidiaries.
And Provided Provided in the performance of Services Interluter by Carling out of or related to the performance of Services Interluter by Carling Optimized Provided By: Phone Res Relinquished By: Date: Received By: Fax Result Relinquished By: Time: Han 0 Fax Result Fax Result Relinquished By: Date: Received By: Received By:	Phone Result: Yes No Add'l Phone #: Fax Result: Yes No Add'l Fax #: REMARKS:
Time:	
Sample Condition	

R



June 19, 2023

CHAD HENSLEY

TALON LPE

408 W. TEXAS AVE.

ARTESIA, NM 88210

RE: MITCHELLSWD

Enclosed are the results of analyses for samples received by the laboratory on 06/14/23 13:45.

Cardinal Laboratories is accredited through Texas NELAP under certificate number T104704398-22-15. Accreditation applies to drinking water, non-potable water and solid and chemical materials. All accredited analytes are denoted by an asterisk (*). For a complete list of accredited analytes and matrices visit the TCEQ website at www.tceq.texas.gov/field/ga/lab_accred_certif.html.

Cardinal Laboratories is accreditated through the State of Colorado Department of Public Health and Environment for:

Method EPA 552.2	Haloacetic Acids (HAA-5)
Method EPA 524.2	Total Trihalomethanes (TTHM)
Method EPA 524.4	Regulated VOCs (V1, V2, V3)

Accreditation applies to public drinking water matrices.

This report meets NELAP requirements and is made up of a cover page, analytical results, and a copy of the original chain-of-custody. If you have any questions concerning this report, please feel free to contact me.

Sincerely,

Celey D. Keine

Celey D. Keene Lab Director/Quality Manager



TALON LPE CHAD HENSLEY 408 W. TEXAS AVE. ARTESIA NM, 88210 Fax To: (575) 745-8905 Received: 06/14/2023 Sampling Date: 06/13/2023 Reported: 06/19/2023 Sampling Type: Soil Project Name: MITCHELLSWD Sampling Condition: Cool & Intact Project Number: 700438.307.01 Sample Received By: Shalyn Rodriguez Project Location: EOG - EDDY COUNTY

Sample ID: SW - 2 4.5' (H233055-01)

BTEX 8021B	mg/	kg	Analyze	d By: MS					
Analyte	Result	Reporting Limit	Analyzed	Method Blank	BS	% Recovery	True Value QC	RPD	Qualifie
Benzene*	<0.050	0.050	06/15/2023	ND	1.89	94.4	2.00	23.7	
Toluene*	<0.050	0.050	06/15/2023	ND	1.99	99.4	2.00	8.79	
Ethylbenzene*	<0.050	0.050	06/15/2023	ND	2.09	104	2.00	3.19	
Total Xylenes*	<0.150	0.150	06/15/2023	ND	6.23	104	6.00	2.82	
Total BTEX	<0.300	0.300	06/15/2023	ND					
Surrogate: 4-Bromofluorobenzene (PID	95.7	% 71.5-13	4						
Chloride, SM4500Cl-B	mg/kg		Analyzed By: AC						
Analyte	Result	Reporting Limit	Analyzed	Method Blank	BS	% Recovery	True Value QC	RPD	Qualifie
Chloride	320	16.0	06/14/2023	ND	416	104	400	7.41	
TPH 8015M	mg/kg		Analyzed By: MS						
Analyte	Result	Reporting Limit	Analyzed	Method Blank	BS	% Recovery	True Value QC	RPD	Qualifie
GRO C6-C10*	<10.0	10.0	06/15/2023	ND	228	114	200	7.26	
DRO >C10-C28*	<10.0	10.0	06/15/2023	ND	233	116	200	5.54	
EXT DRO >C28-C36	<10.0	10.0	06/15/2023	ND					
Surrogate: 1-Chlorooctane	80.6	% 48.2-13	4						
Surrogate: 1-Chlorooctadecane	87.1	% 49.1-14	0						

Cardinal Laboratories

*=Accredited Analyte

Celez D. Keine

Celey D. Keene, Lab Director/Quality Manager



Notes and Definitions

QR-04	The RPD for the BS/BSD was outside of historical limits.
ND	Analyte NOT DETECTED at or above the reporting limit
RPD	Relative Percent Difference
**	Samples not received at proper temperature of 6°C or below.
***	Insufficient time to reach temperature.
-	Chloride by SM4500Cl-B does not require samples be received at or below 6°C
	Samples reported on an as received basis (wet) unless otherwise noted on report

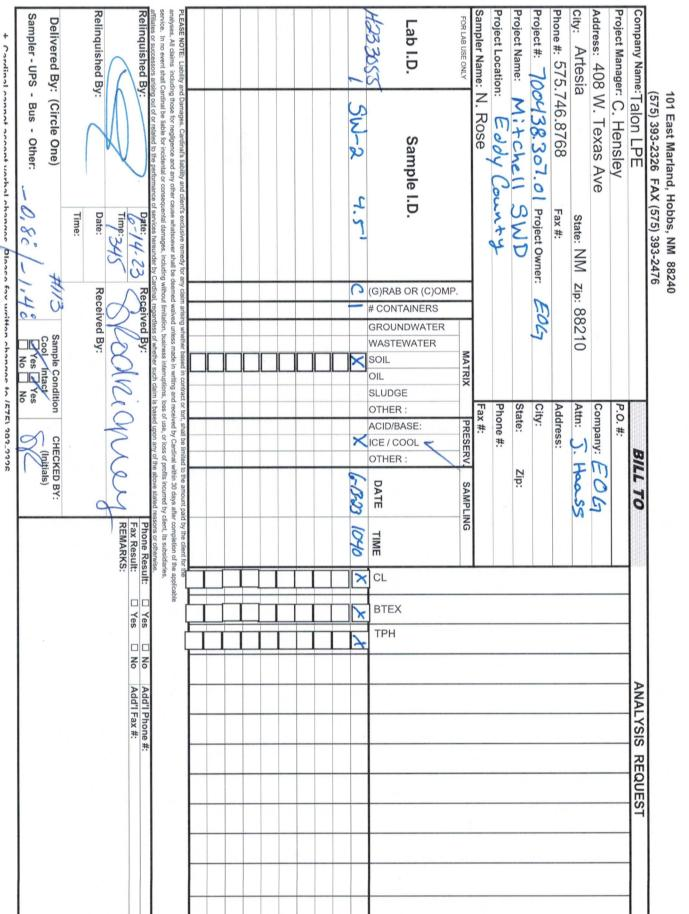
Cardinal Laboratories

*=Accredited Analyte

Celez D. Keine

Celey D. Keene, Lab Director/Quality Manager

Received by OCD: 6/30/2023 10:50:38 AM



aboratories

CHAIN-OF-CUSTODY AND ANALYSIS REQUEST

Page 4 of 4

Page 106 of 133



June 20, 2023

CHAD HENSLEY

TALON LPE

408 W. TEXAS AVE.

ARTESIA, NM 88210

RE: MITCHELL SWD

Enclosed are the results of analyses for samples received by the laboratory on 06/14/23 13:45.

Cardinal Laboratories is accredited through Texas NELAP under certificate number T104704398-22-15. Accreditation applies to drinking water, non-potable water and solid and chemical materials. All accredited analytes are denoted by an asterisk (*). For a complete list of accredited analytes and matrices visit the TCEQ website at www.tceq.texas.gov/field/ga/lab_accred_certif.html.

Cardinal Laboratories is accreditated through the State of Colorado Department of Public Health and Environment for:

Method EPA 552.2	Haloacetic Acids (HAA-5)
Method EPA 524.2	Total Trihalomethanes (TTHM)
Method EPA 524.4	Regulated VOCs (V1, V2, V3)

Accreditation applies to public drinking water matrices.

This report meets NELAP requirements and is made up of a cover page, analytical results, and a copy of the original chain-of-custody. If you have any questions concerning this report, please feel free to contact me.

Sincerely,

Celey D. Keine

Celey D. Keene Lab Director/Quality Manager



TALON LPE CHAD HENSLEY 408 W. TEXAS AVE. ARTESIA NM, 88210 Fax To: (575) 745-8905

Received:	06/14/2023	Sampling Date:	06/12/2023
Reported:	06/20/2023	Sampling Type:	Soil
Project Name:	MITCHELL SWD	Sampling Condition:	Cool & Intact
Project Number:	700438.307.01	Sample Received By:	Shalyn Rodriguez
Project Location:	EOG - EDDY COUNTY		

Sample ID: C - 27 18' (H233058-01)

BTEX 8021B	mg	/kg	Analyze	d By: MS					
Analyte	Result	Reporting Limit	Analyzed	Method Blank	BS	% Recovery	True Value QC	RPD	Qualifier
Benzene*	<0.050	0.050	06/15/2023	ND	1.89	94.4	2.00	23.7	
Toluene*	<0.050	0.050	06/15/2023	ND	1.99	99.4	2.00	8.79	
Ethylbenzene*	<0.050	0.050	06/15/2023	ND	2.09	104	2.00	3.19	
Total Xylenes*	<0.150	0.150	06/15/2023	ND	6.23	104	6.00	2.82	
Total BTEX	<0.300	0.300	06/15/2023	ND					
Surrogate: 4-Bromofluorobenzene (PID	97.7	% 71.5-13	4						
Chloride, SM4500Cl-B	mg/kg		Analyzed By: AC						
Analyte	Result	Reporting Limit	Analyzed	Method Blank	BS	% Recovery	True Value QC	RPD	Qualifier
Chloride	2000	16.0	06/14/2023	ND	416	104	400	7.41	
TPH 8015M	mg,	/kg	Analyze	d By: MS					
Analyte	Result	Reporting Limit	Analyzed	Method Blank	BS	% Recovery	True Value QC	RPD	Qualifier
GRO C6-C10*	<10.0	10.0	06/15/2023	ND	207	104	200	14.3	QM-07
DRO >C10-C28*	64.1	10.0	06/15/2023	ND	188	94.1	200	13.4	
EXT DRO >C28-C36	17.6	10.0	06/15/2023	ND					
Surrogate: 1-Chlorooctane	103	% 48.2-13	4						
Surrogate: 1-Chlorooctadecane	110	% 49.1-14	8						

Cardinal Laboratories

*=Accredited Analyte

Celeg D. Keine

Celey D. Keene, Lab Director/Quality Manager



TALON LPE CHAD HENSLEY 408 W. TEXAS AVE. ARTESIA NM, 88210 Fax To: (575) 745-8905

Received:	06/14/2023	Sampling Date:	06/12/2023
Reported:	06/20/2023	Sampling Type:	Soil
Project Name:	MITCHELL SWD	Sampling Condition:	Cool & Intact
Project Number:	700438.307.01	Sample Received By:	Shalyn Rodriguez
Project Location:	EOG - EDDY COUNTY		

Sample ID: C - 28 18' (H233058-02)

BTEX 8021B	mg/	kg	Analyze	d By: MS					
Analyte	Result	Reporting Limit	Analyzed	Method Blank	BS	% Recovery	True Value QC	RPD	Qualifier
Benzene*	<0.050	0.050	06/15/2023	ND	1.89	94.4	2.00	23.7	
Toluene*	<0.050	0.050	06/15/2023	ND	1.99	99.4	2.00	8.79	
Ethylbenzene*	<0.050	0.050	06/15/2023	ND	2.09	104	2.00	3.19	
Total Xylenes*	<0.150	0.150	06/15/2023	ND	6.23	104	6.00	2.82	
Total BTEX	<0.300	0.300	06/15/2023	ND					
Surrogate: 4-Bromofluorobenzene (PID	<i>99.3</i>	% 71.5-13	4						
Chloride, SM4500Cl-B	mg/	'kg	Analyze	d By: AC					
Analyte	Result	Reporting Limit	Analyzed	Method Blank	BS	% Recovery	True Value QC	RPD	Qualifier
Chloride	2200	16.0	06/14/2023	ND	416	104	400	7.41	
TPH 8015M	mg/	'kg	Analyze	d By: MS					
Analyte	Result	Reporting Limit	Analyzed	Method Blank	BS	% Recovery	True Value QC	RPD	Qualifier
GRO C6-C10*	<10.0	10.0	06/15/2023	ND	207	104	200	14.3	
DRO >C10-C28*	161	10.0	06/15/2023	ND	188	94.1	200	13.4	
EXT DRO >C28-C36	55.6	10.0	06/15/2023	ND					
Surrogate: 1-Chlorooctane	124 9	% 48.2-13	4						
Surrogate: 1-Chlorooctadecane	128 9	% 49.1-14	8						

Cardinal Laboratories

*=Accredited Analyte

Celeg D. Keine

Celey D. Keene, Lab Director/Quality Manager



TALON LPE CHAD HENSLEY 408 W. TEXAS AVE. ARTESIA NM, 88210 Fax To: (575) 745-8905

Received:	06/14/2023	Sampling Date:	06/12/2023
Reported:	06/20/2023	Sampling Type:	Soil
Project Name:	MITCHELL SWD	Sampling Condition:	Cool & Intact
Project Number:	700438.307.01	Sample Received By:	Shalyn Rodriguez
Project Location:	EOG - EDDY COUNTY		

Sample ID: C - 29 18' (H233058-03)

BTEX 8021B	mg/	kg	Analyze	d By: JH/					
Analyte	Result	Reporting Limit	Analyzed	Method Blank	BS	% Recovery	True Value QC	RPD	Qualifier
Benzene*	<0.050	0.050	06/16/2023	ND	2.24	112	2.00	1.59	
Toluene*	<0.050	0.050	06/16/2023	ND	2.18	109	2.00	0.199	
Ethylbenzene*	<0.050	0.050	06/16/2023	ND	2.22	111	2.00	1.25	
Total Xylenes*	<0.150	0.150	06/16/2023	ND	6.54	109	6.00	1.26	
Total BTEX	<0.300	0.300	06/16/2023	ND					
Surrogate: 4-Bromofluorobenzene (PID	115 9	% 71.5-13	4						
Chloride, SM4500Cl-B	mg/	kg	Analyze	d By: AC					
Analyte	Result	Reporting Limit	Analyzed	Method Blank	BS	% Recovery	True Value QC	RPD	Qualifier
Chloride	3360	16.0	06/14/2023	ND	416	104	400	7.41	
TPH 8015M	mg/	kg	Analyze	d By: MS					
Analyte	Result	Reporting Limit	Analyzed	Method Blank	BS	% Recovery	True Value QC	RPD	Qualifier
GRO C6-C10*	<10.0	10.0	06/15/2023	ND	207	104	200	14.3	
DRO >C10-C28*	4170	10.0	06/15/2023	ND	188	94.1	200	13.4	
EXT DRO >C28-C36	1420	10.0	06/15/2023	ND					
Surrogate: 1-Chlorooctane	91.2	% 48.2-13	4						
Surrogate: 1-Chlorooctadecane	132 9	6 49.1-14	8						

Cardinal Laboratories

*=Accredited Analyte

Celeg D. Keine

Celey D. Keene, Lab Director/Quality Manager



TALON LPE CHAD HENSLEY 408 W. TEXAS AVE. ARTESIA NM, 88210 Fax To: (575) 745-8905

Received:	06/14/2023	Sampling Date:	06/12/2023
Reported:	06/20/2023	Sampling Type:	Soil
Project Name:	MITCHELL SWD	Sampling Condition:	Cool & Intact
Project Number:	700438.307.01	Sample Received By:	Shalyn Rodriguez
Project Location:	EOG - EDDY COUNTY		

Sample ID: C - 30 18' (H233058-04)

BTEX 8021B	mg/	kg	Analyze	d By: JH/					
Analyte	Result	Reporting Limit	Analyzed	Method Blank	BS	% Recovery	True Value QC	RPD	Qualifier
Benzene*	<0.050	0.050	06/16/2023	ND	2.24	112	2.00	1.59	
Toluene*	<0.050	0.050	06/16/2023	ND	2.18	109	2.00	0.199	
Ethylbenzene*	<0.050	0.050	06/16/2023	ND	2.22	111	2.00	1.25	
Total Xylenes*	<0.150	0.150	06/16/2023	ND	6.54	109	6.00	1.26	
Total BTEX	<0.300	0.300	06/16/2023	ND					
Surrogate: 4-Bromofluorobenzene (PID	109 9	% 71.5-13	4						
Chloride, SM4500Cl-B	mg/	'kg	Analyze	d By: AC					
Analyte	Result	Reporting Limit	Analyzed	Method Blank	BS	% Recovery	True Value QC	RPD	Qualifier
Chloride	4520	16.0	06/14/2023	ND	416	104	400	7.41	
TPH 8015M	mg/	'kg	Analyze	d By: MS					
Analyte	Result	Reporting Limit	Analyzed	Method Blank	BS	% Recovery	True Value QC	RPD	Qualifier
GRO C6-C10*	<10.0	10.0	06/15/2023	ND	207	104	200	14.3	
DRO >C10-C28*	1010	10.0	06/15/2023	ND	188	94.1	200	13.4	
EXT DRO >C28-C36	313	10.0	06/15/2023	ND					
Surrogate: 1-Chlorooctane	94.4	% 48.2-13	4						
Surrogate: 1-Chlorooctadecane	97.4	% 49.1-14	8						

Cardinal Laboratories

*=Accredited Analyte

Celeg D. Keine

Celey D. Keene, Lab Director/Quality Manager



TALON LPE CHAD HENSLEY 408 W. TEXAS AVE. ARTESIA NM, 88210 Fax To: (575) 745-8905

Received:	06/14/2023	Sampling Date:	06/12/2023
Reported:	06/20/2023	Sampling Type:	Soil
Project Name:	MITCHELL SWD	Sampling Condition:	Cool & Intact
Project Number:	700438.307.01	Sample Received By:	Shalyn Rodriguez
Project Location:	EOG - EDDY COUNTY		

Sample ID: C - 33 18' (H233058-05)

BTEX 8021B	mg/	/kg	Analyze	d By: JH/					
Analyte	Result	Reporting Limit	Analyzed	Method Blank	BS	% Recovery	True Value QC	RPD	Qualifier
Benzene*	<0.050	0.050	06/16/2023	ND	2.24	112	2.00	1.59	
Toluene*	<0.050	0.050	06/16/2023	ND	2.18	109	2.00	0.199	
Ethylbenzene*	<0.050	0.050	06/16/2023	ND	2.22	111	2.00	1.25	
Total Xylenes*	<0.150	0.150	06/16/2023	ND	6.54	109	6.00	1.26	
Total BTEX	<0.300	0.300	06/16/2023	ND					
Surrogate: 4-Bromofluorobenzene (PID	110 9	% 71.5-13	4						
Chloride, SM4500Cl-B	mg,	/kg	Analyze	d By: AC					
Analyte	Result	Reporting Limit	Analyzed	Method Blank	BS	% Recovery	True Value QC	RPD	Qualifier
Chloride	4000	16.0	06/14/2023	ND	416	104	400	7.41	
TPH 8015M	mg,	/kg	Analyze	d By: MS					
Analyte	Result	Reporting Limit	Analyzed	Method Blank	BS	% Recovery	True Value QC	RPD	Qualifier
GRO C6-C10*	<10.0	10.0	06/15/2023	ND	207	104	200	14.3	
DRO >C10-C28*	<10.0	10.0	06/15/2023	ND	188	94.1	200	13.4	
EXT DRO >C28-C36	<10.0	10.0	06/15/2023	ND					
Surrogate: 1-Chlorooctane	80.6	% 48.2-13	4						
Surrogate: 1-Chlorooctadecane	84.2	% 49.1-14	8						

Cardinal Laboratories

*=Accredited Analyte

Celeg D. Keine

Celey D. Keene, Lab Director/Quality Manager



TALON LPE CHAD HENSLEY 408 W. TEXAS AVE. ARTESIA NM, 88210 Fax To: (575) 745-8905

Received:	06/14/2023	Sampling Date:	06/12/2023
Reported:	06/20/2023	Sampling Type:	Soil
Project Name:	MITCHELL SWD	Sampling Condition:	Cool & Intact
Project Number:	700438.307.01	Sample Received By:	Shalyn Rodriguez
Project Location:	EOG - EDDY COUNTY		

Sample ID: C - 34 18' (H233058-06)

BTEX 8021B	mg/	kg	Analyze	d By: JH/					
Analyte	Result	Reporting Limit	Analyzed	Method Blank	BS	% Recovery	True Value QC	RPD	Qualifier
Benzene*	<0.050	0.050	06/16/2023	ND	2.24	112	2.00	1.59	
Toluene*	<0.050	0.050	06/16/2023	ND	2.18	109	2.00	0.199	
Ethylbenzene*	<0.050	0.050	06/16/2023	ND	2.22	111	2.00	1.25	
Total Xylenes*	<0.150	0.150	06/16/2023	ND	6.54	109	6.00	1.26	
Total BTEX	<0.300	0.300	06/16/2023	ND					
Surrogate: 4-Bromofluorobenzene (PID	109 9	% 71.5-13	4						
Chloride, SM4500Cl-B	mg/	'kg	Analyze	d By: AC					
Analyte	Result	Reporting Limit	Analyzed	Method Blank	BS	% Recovery	True Value QC	RPD	Qualifier
Chloride	6240	16.0	06/14/2023	ND	416	104	400	7.41	
TPH 8015M	mg/	'kg	Analyze	d By: MS					
Analyte	Result	Reporting Limit	Analyzed	Method Blank	BS	% Recovery	True Value QC	RPD	Qualifier
GRO C6-C10*	<10.0	10.0	06/15/2023	ND	207	104	200	14.3	
DRO >C10-C28*	83.2	10.0	06/15/2023	ND	188	94.1	200	13.4	
EXT DRO >C28-C36	20.6	10.0	06/15/2023	ND					
Surrogate: 1-Chlorooctane	84.3	% 48.2-13	4						
Surrogate: 1-Chlorooctadecane	91.9	% 49.1-14	8						

Cardinal Laboratories

*=Accredited Analyte

Celeg D. Keine

Celey D. Keene, Lab Director/Quality Manager



TALON LPE CHAD HENSLEY 408 W. TEXAS AVE. ARTESIA NM, 88210 Fax To: (575) 745-8905

Received:	06/14/2023	Sampling Date:	06/12/2023
Reported:	06/20/2023	Sampling Type:	Soil
Project Name:	MITCHELL SWD	Sampling Condition:	Cool & Intact
Project Number:	700438.307.01	Sample Received By:	Shalyn Rodriguez
Project Location:	EOG - EDDY COUNTY		

Sample ID: C - 35 18' (H233058-07)

BTEX 8021B	mg/	kg	Analyze	d By: JH/					
Analyte	Result	Reporting Limit	Analyzed	Method Blank	BS	% Recovery	True Value QC	RPD	Qualifier
Benzene*	<0.050	0.050	06/16/2023	ND	2.24	112	2.00	1.59	
Toluene*	<0.050	0.050	06/16/2023	ND	2.18	109	2.00	0.199	
Ethylbenzene*	<0.050	0.050	06/16/2023	ND	2.22	111	2.00	1.25	
Total Xylenes*	<0.150	0.150	06/16/2023	ND	6.54	109	6.00	1.26	
Total BTEX	<0.300	0.300	06/16/2023	ND					
Surrogate: 4-Bromofluorobenzene (PID	107 9	% 71.5-13	4						
Chloride, SM4500Cl-B	mg/	'kg	Analyze	d By: AC					
Analyte	Result	Reporting Limit	Analyzed	Method Blank	BS	% Recovery	True Value QC	RPD	Qualifier
Chloride	4160	16.0	06/14/2023	ND	416	104	400	7.41	
TPH 8015M	mg/	'kg	Analyze	d By: MS					
Analyte	Result	Reporting Limit	Analyzed	Method Blank	BS	% Recovery	True Value QC	RPD	Qualifier
GRO C6-C10*	<10.0	10.0	06/15/2023	ND	207	104	200	14.3	
DRO >C10-C28*	223	10.0	06/15/2023	ND	188	94.1	200	13.4	
EXT DRO >C28-C36	55.1	10.0	06/15/2023	ND					
Surrogate: 1-Chlorooctane	88.7	% 48.2-13	4						
Surrogate: 1-Chlorooctadecane	94.9	% 49.1-14	8						

Cardinal Laboratories

*=Accredited Analyte

Celeg D. Keine

Celey D. Keene, Lab Director/Quality Manager



TALON LPE CHAD HENSLEY 408 W. TEXAS AVE. ARTESIA NM, 88210 Fax To: (575) 745-8905

Received:	06/14/2023	Sampling Date:	06/12/2023
Reported:	06/20/2023	Sampling Type:	Soil
Project Name:	MITCHELL SWD	Sampling Condition:	Cool & Intact
Project Number:	700438.307.01	Sample Received By:	Shalyn Rodriguez
Project Location:	EOG - EDDY COUNTY		

Sample ID: C - 36 18' (H233058-08)

BTEX 8021B	mg/	kg	Analyze	d By: JH/					
Analyte	Result	Reporting Limit	Analyzed	Method Blank	BS	% Recovery	True Value QC	RPD	Qualifier
Benzene*	<0.050	0.050	06/17/2023	ND	2.24	112	2.00	1.59	
Toluene*	<0.050	0.050	06/17/2023	ND	2.18	109	2.00	0.199	
Ethylbenzene*	<0.050	0.050	06/17/2023	ND	2.22	111	2.00	1.25	
Total Xylenes*	<0.150	0.150	06/17/2023	ND	6.54	109	6.00	1.26	
Total BTEX	<0.300	0.300	06/17/2023	ND					
Surrogate: 4-Bromofluorobenzene (PID	115 9	% 71.5-13	4						
Chloride, SM4500Cl-B	mg/	'kg	Analyze	d By: AC					
Analyte	Result	Reporting Limit	Analyzed	Method Blank	BS	% Recovery	True Value QC	RPD	Qualifier
Chloride	3600	16.0	06/14/2023	ND	416	104	400	7.41	
TPH 8015M	mg/	'kg	Analyze	d By: MS					
Analyte	Result	Reporting Limit	Analyzed	Method Blank	BS	% Recovery	True Value QC	RPD	Qualifier
GRO C6-C10*	17.6	10.0	06/15/2023	ND	207	104	200	14.3	
DRO >C10-C28*	1070	10.0	06/15/2023	ND	188	94.1	200	13.4	
EXT DRO >C28-C36	335	10.0	06/15/2023	ND					
Surrogate: 1-Chlorooctane	93.7	% 48.2-13	4						
Surrogate: 1-Chlorooctadecane	102 9	% 49.1-14	8						

Cardinal Laboratories

*=Accredited Analyte

Celez D. Keine

Celey D. Keene, Lab Director/Quality Manager



Notes and Definitions

QR-04	The RPD for the BS/BSD was outside of historical limits.
QM-07	The spike recovery was outside acceptance limits for the MS and/or MSD. The batch was accepted based on acceptable LCS recovery.
ND	Analyte NOT DETECTED at or above the reporting limit
RPD	Relative Percent Difference
**	Samples not received at proper temperature of 6°C or below.
***	Insufficient time to reach temperature.
-	Chloride by SM4500Cl-B does not require samples be received at or below 6°C
	Samples reported on an as received basis (wet) unless otherwise noted on report

Cardinal Laboratories

*=Accredited Analyte

Celeg D. Keine

Celey D. Keene, Lab Director/Quality Manager

101 East Marland, Hobbs, NM 88240 (575) 393-2326 FAX (575) 393-2476

CHAIN-OF-CUSTODY AND ANALYSIS REQUEST

Refinquished By: Relinquished By Sampler - UPS - Bus - Other: service. In no event shall Cardinal be liable analyses. All claims PLEASE NOTE: Lis Delivered By: (Circle One) Sampler Name: N. Rose Project Location: Eddy County Project Name: SWD Mitchell Phone #: 575.746.8768 Project Manager: C. Hensley Project #: 700438.307.01 city: Artesia Address: 408 W. Texas Ave Company Name: Talon LPE HZ3 305 FOR LAB USE ONLY Lab I.D. including those for negligence and any other F S C-30 C-36 C-35 C-34 C-33 C-29 C-28 C-27 ł Sample I.D. incidental or cor 1epth 0.80 Time: 345cause whatsoever shall be de Date: Time: Date: ental dan Fax #: Project Owner: EOG State: 14-23 ages, including without limitation, business inder by Ca 1-1.40 NM zip: 88210 511# Received By Received By: 0 (G)RAB OR (C)OMP med waived # CONTAINERS unless made in writing and received by Cardinal within 30 days after completion of the applicable GROUNDWATER Cool Intact Sample Condition WASTEWATER 5 77777 MATRIX 5 SOIL > OIL ptions, loss of use, or loss of profits incurred by client, its subsic SLUDGE OTHER Fax #: State: City: P.O. #: Phone #: company: EOG Attn:J.Haass Address ACID/BASE: upon any of the above stated PRESERV. CHECKED BY: ICE / COOL (Initials) OTHER BILL TO 6/12/2:1301 Zip: DATE SAMPLING paid by the client for t Fax Result: REMARKS: 1358 <u>1322</u> 1327 1351 1334 1306 1313 Phone Result: TIME 5 2 5 2 5 2 CL 777 Yes BTEX 2 > 7 2 TPH No Add'l Fax #: Add'l Phone #: ANALYSIS REQUEST

Received by OCD: 6/30/2023 10:50:38 AM

Cardinal rannat arrant varhal rhannar Blaaca fav vrittan

channes to 15751 202_2226

Page 11 of 11

Released to Imaging: 7/3/2023 8:47:08 AM

Page 117 of 133

CARDINAL Laboratories



June 21, 2023

CHAD HENSLEY

408 W. TEXAS AVE.

ARTESIA, NM 88210

RE: MITCHELL SWD

Enclosed are the results of analyses for samples received by the laboratory on 06/20/23 12:58.

Cardinal Laboratories is accredited through Texas NELAP under certificate number T104704398-22-15. Accreditation applies to drinking water, non-potable water and solid and chemical materials. All accredited analytes are denoted by an asterisk (*). For a complete list of accredited analytes and matrices visit the TCEQ website at www.tceq.texas.gov/field/ga/lab_accred_certif.html.

Cardinal Laboratories is accreditated through the State of Colorado Department of Public Health and Environment for:

Method EPA 552.2	Haloacetic Acids (HAA-5)
Method EPA 524.2	Total Trihalomethanes (TTHM)
Method EPA 524.4	Regulated VOCs (V1, V2, V3)

Accreditation applies to public drinking water matrices.

This report meets NELAP requirements and is made up of a cover page, analytical results, and a copy of the original chain-of-custody. If you have any questions concerning this report, please feel free to contact me.

Sincerely,

Celey D. Keine

Celey D. Keene Lab Director/Quality Manager



TALON LPE CHAD HENSLEY 408 W. TEXAS AVE. ARTESIA NM, 88210 Fax To: (575) 745-8905

Received:	06/20/2023	Sampling Date:	06/19/2023
Reported:	06/21/2023	Sampling Type:	Soil
Project Name:	MITCHELL SWD	Sampling Condition:	Cool & Intact
Project Number:	700438.307.01	Sample Received By:	Tamara Oldaker
Project Location:	EOG - EDDY COUNTY		

Sample ID: C - 40 6' (H233190-01)

BTEX 8021B	mg/	′kg	Analyze	d By: MS					
Analyte	Result	Reporting Limit	Analyzed	Method Blank	BS	% Recovery	True Value QC	RPD	Qualifier
Benzene*	<0.050	0.050	06/20/2023	ND	2.04	102	2.00	0.594	GC-NC
Toluene*	<0.050	0.050	06/20/2023	ND	2.33	117	2.00	0.177	
Ethylbenzene*	<0.050	0.050	06/20/2023	ND	2.33	116	2.00	0.770	
Total Xylenes*	<0.150	0.150	06/20/2023	ND	7.21	120	6.00	0.708	
Total BTEX	<0.300	0.300	06/20/2023	ND					
Surrogate: 4-Bromofluorobenzene (PID	105 9	% 71.5-13	4						
Chloride, SM4500Cl-B	mg/	′kg	Analyze	d By: AC					
Analyte	Result	Reporting Limit	Analyzed	Method Blank	BS	% Recovery	True Value QC	RPD	Qualifier
Chloride	560	16.0	06/21/2023	ND	400	100	400	3.92	
TPH 8015M	mg/	′kg	Analyze	d By: MS					
Analyte	Result	Reporting Limit	Analyzed	Method Blank	BS	% Recovery	True Value QC	RPD	Qualifier
GRO C6-C10*	<10.0	10.0	06/20/2023	ND	212	106	200	8.41	
DRO >C10-C28*	13.5	10.0	06/20/2023	ND	194	96.9	200	11.1	
EXT DRO >C28-C36	13.3	10.0	06/20/2023	ND					
Surrogate: 1-Chlorooctane	94.6	% 48.2-13	4						
Surrogate: 1-Chlorooctadecane	95.3	% 49.1-14	8						

Cardinal Laboratories

*=Accredited Analyte

Celez D. Keine

Celey D. Keene, Lab Director/Quality Manager



TALON LPE CHAD HENSLEY 408 W. TEXAS AVE. ARTESIA NM, 88210 Fax To: (575) 745-8905

Received:	06/20/2023	Sampling Date:	06/19/2023
Reported:	06/21/2023	Sampling Type:	Soil
Project Name:	MITCHELL SWD	Sampling Condition:	Cool & Intact
Project Number:	700438.307.01	Sample Received By:	Tamara Oldaker
Project Location:	EOG - EDDY COUNTY		

Sample ID: C - 45 6' (H233190-02)

BTEX 8021B	mg/	/kg	Analyze	d By: MS					
Analyte	Result	Reporting Limit	Analyzed	Method Blank	BS	% Recovery	True Value QC	RPD	Qualifier
Benzene*	<0.050	0.050	06/20/2023	ND	2.04	102	2.00	0.594	
Toluene*	<0.050	0.050	06/20/2023	ND	2.33	117	2.00	0.177	
Ethylbenzene*	<0.050	0.050	06/20/2023	ND	2.33	116	2.00	0.770	
Total Xylenes*	<0.150	0.150	06/20/2023	ND	7.21	120	6.00	0.708	
Total BTEX	<0.300	0.300	06/20/2023	ND					
Surrogate: 4-Bromofluorobenzene (PID	105	% 71.5-13	4						
Chloride, SM4500Cl-B	mg,	/kg	Analyze	d By: AC					
Analyte	Result	Reporting Limit	Analyzed	Method Blank	BS	% Recovery	True Value QC	RPD	Qualifier
Chloride	1090	16.0	06/21/2023	ND	400	100	400	3.92	
TPH 8015M	mg,	/kg	Analyze	d By: MS					
Analyte	Result	Reporting Limit	Analyzed	Method Blank	BS	% Recovery	True Value QC	RPD	Qualifier
GRO C6-C10*	<10.0	10.0	06/20/2023	ND	212	106	200	8.41	
DRO >C10-C28*	<10.0	10.0	06/20/2023	ND	194	96.9	200	11.1	
EXT DRO >C28-C36	<10.0	10.0	06/20/2023	ND					
Surrogate: 1-Chlorooctane	68.7	% 48.2-13	4						
Surrogate: 1-Chlorooctadecane	68.9	% 49.1-14	8						

Cardinal Laboratories

*=Accredited Analyte

Celeg D. Keine

Celey D. Keene, Lab Director/Quality Manager



Notes and Definitions

QM-07	The spike recovery was outside acceptance limits for the MS and/or MSD. The batch was accepted based on acceptable LCS recovery.
GC-NC	8260 confirmation analysis was performed; initial GC results were not supported by GC/MS analysis and are reported as ND.
ND	Analyte NOT DETECTED at or above the reporting limit
RPD	Relative Percent Difference
**	Samples not received at proper temperature of 6°C or below.
***	Insufficient time to reach temperature.
-	Chloride by SM4500Cl-B does not require samples be received at or below 6°C
	Samples reported on an as received basis (wet) unless otherwise noted on report

Cardinal Laboratories

*=Accredited Analyte

Celeg D. Keine

Celey D. Keene, Lab Director/Quality Manager

Received by OCD: 6/30/2023 10:50:38 AM

Rush Image: Cool Intact Observed Temp. °C #113 Image: Pes Yes r -0.6°C Image: Pes Yes Image: No No Corrected Temp. °C Image: No Image: No No Ceene@cardinallabsnm.com Image: No Corrected Temp. °C	(Initials) Thermometer ID #1 Correction Factor .0.	1. 6	her:
Standard 🔲 Bacteria (only) S	CHECKED BY: Turnaround Time:	Observed Temp. °C 2, 2 Sample Condition	Delivered By: (Circle One) 0
29 how Kush			
	REMARKS:	Date: Received By:	Relinquished By:
ailed. Please provi	All Results are em	56,00	d'
T Yes T No Add'I Phone #:	on any of the above stated reasons or otherwise.	ing out of or related to the performance of services hereunder by Cardinal, regardless of whether such claim is based upon	affiliates or successors arising out of or related to the performance Relinguished By:
cable	Cardinal within 30 days after completion of the applic	analyses. All claims including those for negligence and any thor cause whosever shall be deemed waived unless made in writing and received by Cardinal within 30 as after completion of the applicable service. In no event shall be deemed waived unless made in writing and received by Cardinal within 30 as after completion of the applicable service. In no event shall be deemed waived unless made in writing and received by Cardinal within 30 as after completion of the applicable service. In no event shall be deaded in writing and received by Cardinal within 30 as after completion of the applicable service. In no event shall be deaded within 30 actions to a close of rooffs incurred two fields to a sub-offsicion of the applicable service.	analyses. All claims including those for negligence and any othe service. In no event shall Cardinal he liable for incidental or one
	he limited to the amount naid he the client for the	PLEASE NOTE: Liability and Damages. Cardinal's liability and client's exclusive remedy for any claim obsing whether beed in contrast or but shall be limited to the amount raid by the client for the	PLEASE NOTE: Liability and Damages. Cardinal's liability and c
	~		2 5-45 6
-	1111 6-19-23		1-40 M
	OTH DATE TIME	# C0	H233190
	-	OR AINE DW/ WAT	Lab I.D. Sample I.D.
+		ATER	
	PRESERV. SAMPLING	MATRIX	FOR LAB USE ONLY
	1	Fax	Sampler Name: N. V. S.C.
	#:	Phone #:	Project Location: Eddy Cou
	Zip:	State:	Project Name: Mitchell
		Project Owner: 6047 City:	Project #: 700438.307.01
	SS:	Fax #: Address:	Phone #: 575-706-8168
	J.Heass	State: NMZip: 88210 Attn:	City: Artesian
	any: EOG	22	Address: 708 W. Texas
		ey P.O. #	Project Manager: C. Hensi
ANALYSIS REQUEST	BILL TO	30	Talon
		, Hobbs, NM 88240 FAX (575) 393-2476	101 East Marland (575) 393-2326
CUSTODY AND ANALYS'S REQUEST	CHAIN-UF-	ratories	Labora
		INAL	CARD

Page 122 of 133



June 26, 2023

CHAD HENSLEY TALON LPE 408 W. TEXAS AVE.

ARTESIA, NM 88210

RE: EOG MITCHELL SWD

Enclosed are the results of analyses for samples received by the laboratory on 06/23/23 13:00.

Cardinal Laboratories is accredited through Texas NELAP under certificate number T104704398-22-15. Accreditation applies to drinking water, non-potable water and solid and chemical materials. All accredited analytes are denoted by an asterisk (*). For a complete list of accredited analytes and matrices visit the TCEQ website at www.tceq.texas.gov/field/ga/lab_accred_certif.html.

Cardinal Laboratories is accreditated through the State of Colorado Department of Public Health and Environment for:

Method EPA 552.2	Haloacetic Acids (HAA-5)
Method EPA 524.2	Total Trihalomethanes (TTHM)
Method EPA 524.4	Regulated VOCs (V1, V2, V3)

Accreditation applies to public drinking water matrices.

This report meets NELAP requirements and is made up of a cover page, analytical results, and a copy of the original chain-of-custody. If you have any questions concerning this report, please feel free to contact me.

Sincerely,

Celey D. Keine

Celey D. Keene Lab Director/Quality Manager



TALON LPE CHAD HENSLEY 408 W. TEXAS AVE. ARTESIA NM, 88210 Fax To: (575) 745-8905

Received:	06/23/2023	Sampling Date:	06/23/2023
Reported:	06/26/2023	Sampling Type:	Soil
Project Name:	EOG MITCHELL SWD	Sampling Condition:	** (See Notes)
Project Number:	700438.307.01	Sample Received By:	Tamara Oldaker
Project Location:	EDDY COUNTY.RE.CEH		

Sample ID: C - 29 8' (H233281-01)

BTEX 8021B	mg	/kg	Analyze	d By: MS					
Analyte	Result	Reporting Limit	Analyzed	Method Blank	BS	% Recovery	True Value QC	RPD	Qualifier
Benzene*	<0.050	0.050	06/23/2023	ND	2.13	106	2.00	0.00568	
Toluene*	<0.050	0.050	06/23/2023	ND	2.10	105	2.00	0.577	
Ethylbenzene*	<0.050	0.050	06/23/2023	ND	2.06	103	2.00	0.139	
Total Xylenes*	<0.150	0.150	06/23/2023	ND	6.26	104	6.00	0.0488	
Total BTEX	<0.300	0.300	06/23/2023	ND					
Surrogate: 4-Bromofluorobenzene (PID	105	% 71.5-13	4						
Chloride, SM4500Cl-B	mg,	/kg	Analyze	d By: AC					
Analyte	Result	Reporting Limit	Analyzed	Method Blank	BS	% Recovery	True Value QC	RPD	Qualifier
Chloride	1570	16.0	06/26/2023	ND	416	104	400	0.00	
TPH 8015M	mg	/kg	Analyze	d By: MS					
Analyte	Result	Reporting Limit	Analyzed	Method Blank	BS	% Recovery	True Value QC	RPD	Qualifier
GRO C6-C10*	<10.0	10.0	06/24/2023	ND	153	76.7	200	26.0	
DRO >C10-C28*	54.2	10.0	06/24/2023	ND	152	76.2	200	26.9	
EXT DRO >C28-C36	<10.0	10.0	06/24/2023	ND					
Surrogate: 1-Chlorooctane	121	% 48.2-13	4						
Surrogate: 1-Chlorooctadecane	139	% 49.1-14	8						

Cardinal Laboratories

*=Accredited Analyte

Celez D. Keine

Celey D. Keene, Lab Director/Quality Manager



TALON LPE CHAD HENSLEY 408 W. TEXAS AVE. ARTESIA NM, 88210 Fax To: (575) 745-8905

Received:	06/23/2023	Sampling Date:	06/23/2023
Reported:	06/26/2023	Sampling Type:	Soil
Project Name:	EOG MITCHELL SWD	Sampling Condition:	** (See Notes)
Project Number:	700438.307.01	Sample Received By:	Tamara Oldaker
Project Location:	EDDY COUNTY.RE.CEH		

Sample ID: C - 30 4' (H233281-02)

BTEX 8021B	mg/	′kg	Analyze	d By: MS					
Analyte	Result	Reporting Limit	Analyzed	Method Blank	BS	% Recovery	True Value QC	RPD	Qualifier
Benzene*	<0.050	0.050	06/23/2023	ND	2.13	106	2.00	0.00568	
Toluene*	<0.050	0.050	06/23/2023	ND	2.10	105	2.00	0.577	
Ethylbenzene*	<0.050	0.050	06/23/2023	ND	2.06	103	2.00	0.139	
Total Xylenes*	<0.150	0.150	06/23/2023	ND	6.26	104	6.00	0.0488	
Total BTEX	<0.300	0.300	06/23/2023	ND					
Surrogate: 4-Bromofluorobenzene (PID	104 9	% 71.5-13	4						
Chloride, SM4500Cl-B	mg/	′kg	Analyze	d By: AC					
Analyte	Result	Reporting Limit	Analyzed	Method Blank	BS	% Recovery	True Value QC	RPD	Qualifier
Chloride	2320	16.0	06/26/2023	ND	416	104	400	0.00	
TPH 8015M	mg/	′kg	Analyze	d By: MS					
Analyte	Result	Reporting Limit	Analyzed	Method Blank	BS	% Recovery	True Value QC	RPD	Qualifier
GRO C6-C10*	<10.0	10.0	06/24/2023	ND	153	76.7	200	26.0	
DRO >C10-C28*	<10.0	10.0	06/24/2023	ND	152	76.2	200	26.9	
EXT DRO >C28-C36	<10.0	10.0	06/24/2023	ND					
Surrogate: 1-Chlorooctane	108 9	% 48.2-13	4						
Surrogate: 1-Chlorooctadecane	118 9	% 49.1-14	8						

Cardinal Laboratories

*=Accredited Analyte

Celeg D. Keine

Celey D. Keene, Lab Director/Quality Manager



TALON LPE CHAD HENSLEY 408 W. TEXAS AVE. ARTESIA NM, 88210 Fax To: (575) 745-8905

Received:	06/23/2023	Sampling Date:	06/23/2023
Reported:	06/26/2023	Sampling Type:	Soil
Project Name:	EOG MITCHELL SWD	Sampling Condition:	** (See Notes)
Project Number:	700438.307.01	Sample Received By:	Tamara Oldaker
Project Location:	EDDY COUNTY.RE.CEH		

Sample ID: C - 36 8' (H233281-03)

BTEX 8021B	mg/	′kg	Analyze	d By: MS					
Analyte	Result	Reporting Limit	Analyzed	Method Blank	BS	% Recovery	True Value QC	RPD	Qualifier
Benzene*	<0.050	0.050	06/23/2023	ND	2.13	106	2.00	0.00568	
Toluene*	<0.050	0.050	06/23/2023	ND	2.10	105	2.00	0.577	
Ethylbenzene*	<0.050	0.050	06/23/2023	ND	2.06	103	2.00	0.139	
Total Xylenes*	<0.150	0.150	06/23/2023	ND	6.26	104	6.00	0.0488	
Total BTEX	<0.300	0.300	06/23/2023	ND					
Surrogate: 4-Bromofluorobenzene (PID	105 9	% 71.5-13	4						
Chloride, SM4500Cl-B	mg/	′kg	Analyze	d By: AC					
Analyte	Result	Reporting Limit	Analyzed	Method Blank	BS	% Recovery	True Value QC	RPD	Qualifier
Chloride	4920	16.0	06/26/2023	ND	416	104	400	0.00	
TPH 8015M	mg/	′kg	Analyze	d By: MS					
Analyte	Result	Reporting Limit	Analyzed	Method Blank	BS	% Recovery	True Value QC	RPD	Qualifier
GRO C6-C10*	<10.0	10.0	06/24/2023	ND	153	76.7	200	26.0	
DRO >C10-C28*	14.8	10.0	06/24/2023	ND	152	76.2	200	26.9	
EXT DRO >C28-C36	<10.0	10.0	06/24/2023	ND					
Surrogate: 1-Chlorooctane	104 9	48.2-13	4						
Surrogate: 1-Chlorooctadecane	124 9	% 49.1-14	8						

Cardinal Laboratories

*=Accredited Analyte

Celeg D. Keine

Celey D. Keene, Lab Director/Quality Manager



Notes and Definitions

QR-04	The RPD for the BS/BSD was outside of historical limits.
BS-3	Blank spike recovery outside of lab established statistical limits, but still within method limits. Data is not adversely affected.
ND	Analyte NOT DETECTED at or above the reporting limit
RPD	Relative Percent Difference
**	Samples not received at proper temperature of 6°C or below.
***	Insufficient time to reach temperature.
-	Chloride by SM4500Cl-B does not require samples be received at or below 6°C Samples reported on an as received basis (wet) unless otherwise noted on report

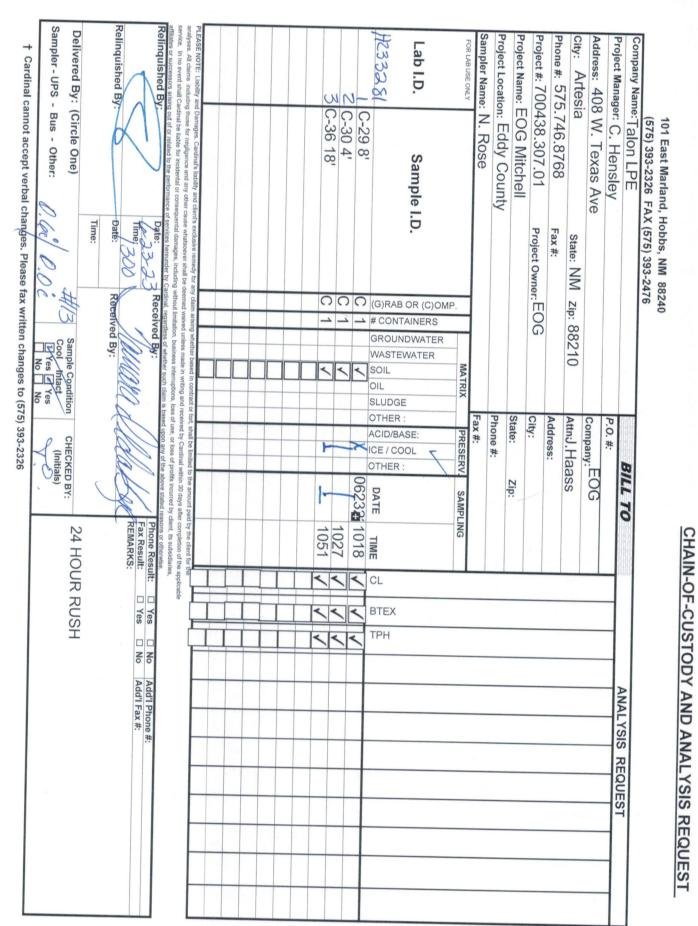
Cardinal Laboratories

*=Accredited Analyte

Celez D. Keine

Celey D. Keene, Lab Director/Quality Manager

Received by OCD: 6/30/2023 10:50:38 AM



Page 128 of 133

Laboratories



June 29, 2023

CHAD HENSLEY TALON LPE 408 W. TEXAS AVE.

ARTESIA, NM 88210

RE: MITCHELL

Enclosed are the results of analyses for samples received by the laboratory on 06/29/23 8:09.

Cardinal Laboratories is accredited through Texas NELAP under certificate number T104704398-22-15. Accreditation applies to drinking water, non-potable water and solid and chemical materials. All accredited analytes are denoted by an asterisk (*). For a complete list of accredited analytes and matrices visit the TCEQ website at www.tceq.texas.gov/field/ga/lab_accred_certif.html.

Cardinal Laboratories is accreditated through the State of Colorado Department of Public Health and Environment for:

Method EPA 552.2	Haloacetic Acids (HAA-5)
Method EPA 524.2	Total Trihalomethanes (TTHM)
Method EPA 524.4	Regulated VOCs (V1, V2, V3)

Accreditation applies to public drinking water matrices.

This report meets NELAP requirements and is made up of a cover page, analytical results, and a copy of the original chain-of-custody. If you have any questions concerning this report, please feel free to contact me.

Sincerely,

Celey D. Keine

Celey D. Keene Lab Director/Quality Manager



TALON LPE CHAD HENSLEY 408 W. TEXAS AVE. ARTESIA NM, 88210 Fax To: (575) 745-8905

Received:	06/29/2023	Sampling Date:	06/28/2023
Reported:	06/29/2023	Sampling Type:	Soil
Project Name:	MITCHELL	Sampling Condition:	Cool & Intact
Project Number:	700438.307.01	Sample Received By:	Shalyn Rodriguez
Project Location:	EOG - EDDY COUNTY		

Sample ID: C - 32 4.5' (H233355-01)

BTEX 8021B	mg/	/kg	Analyze	d By: MS					
Analyte	Result	Reporting Limit	Analyzed	Method Blank	BS	% Recovery	True Value QC	RPD	Qualifier
Benzene*	<0.050	0.050	06/29/2023	ND	2.25	112	2.00	3.93	
Toluene*	<0.050	0.050	06/29/2023	ND	2.26	113	2.00	4.52	
Ethylbenzene*	<0.050	0.050	06/29/2023	ND	2.12	106	2.00	1.67	
Total Xylenes*	<0.150	0.150	06/29/2023	ND	6.55	109	6.00	1.06	
Total BTEX	<0.300	0.300	06/29/2023	ND					
Surrogate: 4-Bromofluorobenzene (PID	110 9	% 71.5-13	4						
Chloride, SM4500Cl-B	mg,	/kg	Analyze	d By: AC					
Analyte	Result	Reporting Limit	Analyzed	Method Blank	BS	% Recovery	True Value QC	RPD	Qualifier
Chloride	1420	16.0	06/29/2023	ND	416	104	400	0.00	
TPH 8015M	mg/	/kg	Analyze	d By: MS					
Analyte	Result	Reporting Limit	Analyzed	Method Blank	BS	% Recovery	True Value QC	RPD	Qualifier
GRO C6-C10*	<10.0	10.0	06/29/2023	ND	164	82.1	200	3.17	
DRO >C10-C28*	15.5	10.0	06/29/2023	ND	169	84.3	200	4.15	
EXT DRO >C28-C36	<10.0	10.0	06/29/2023	ND					
Surrogate: 1-Chlorooctane	91.3	% 48.2-13	4						
Surrogate: 1-Chlorooctadecane	102	% 49.1-14	8						

Cardinal Laboratories

*=Accredited Analyte

Celez D. Keine

Celey D. Keene, Lab Director/Quality Manager



Notes and Definitions

ND	Analyte NOT DETECTED at or above the reporting limit
RPD	Relative Percent Difference
**	Samples not received at proper temperature of 6°C or below.
***	Insufficient time to reach temperature.
-	Chloride by SM4500Cl-B does not require samples be received at or below 6°C

Samples reported on an as received basis (wet) unless otherwise noted on report

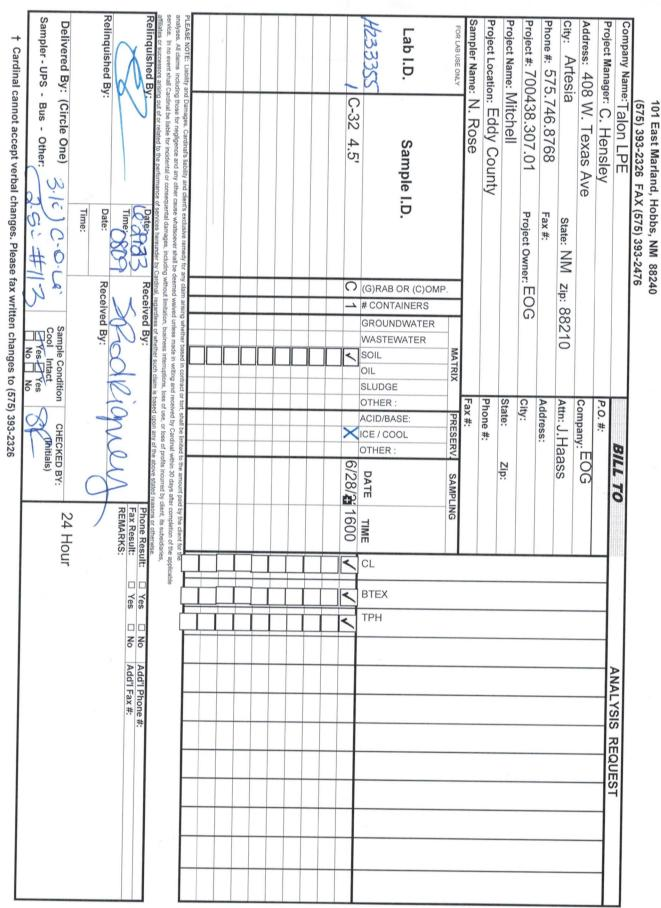
Cardinal Laboratories

*=Accredited Analyte

Celeg D. Keine

Celey D. Keene, Lab Director/Quality Manager

Received by OCD: 6/30/2023 10:50:38 AM



CHAIN-OF-CUSTODY AND ANALYSIS REQUEST

Released to Imaging: 7/3/2023 8:47:08 AM

Page 132 of 133

CARDINAL Laboratories

District I 1625 N. French Dr., Hobbs, NM 88240 Phone:(575) 393-6161 Fax:(575) 393-0720 District II

811 S. First St., Artesia, NM 88210 Phone:(575) 748-1283 Fax:(575) 748-9720

District III

1000 Rio Brazos Rd., Aztec, NM 87410 Phone:(505) 334-6178 Fax:(505) 334-6170

District IV 1220 S. St Francis Dr., Santa Fe, NM 87505 Phone: (505) 476-3470 Fax: (505) 476-3462

State of New Mexico Energy, Minerals and Natural Resources Oil Conservation Division 1220 S. St Francis Dr. Santa Fe, NM 87505

CONDITIONS

Operator: (OGRID:
EOG RESOURCES INC	7377
P.O. Box 2267	Action Number:
Midland, TX 79702	234911
	Action Type:
	[C-141] Release Corrective Action (C-141)

CONDITIONS

Created By	Condition	Condition Date
amaxwell	None	7/3/2023

Page 133 of 133

Action 234911